

# Government Gazette Staatskoerant REPUBLIC OF SOUTH AFRICA REPUBLIEK VAN SUID AFRIKA

	Vol. 639	21 Septembe Septembe		No. 41911	
	$\subset$	Part 1 of 9			
	N.B. The Governmen	t Printing Works will	ISSN 168	32-5843	41911
9	not be held responsi "Hard Copies" or ' submitted for publ	ble for the quality of Electronic Files" ication purposes		32 584003	
	S HELPLINE:	0800-0123-22	Preventio	n is the cur	e

## **IMPORTANT NOTICE:**

The Government Printing Works will not be held responsible for any errors that might occur due to the submission of incomplete / incorrect / illegible copy.

NO FUTURE QUERIES WILL BE HANDLED IN CONNECTION WITH THE ABOVE.

#### Contents

Dogo

	raye
	No.
Transport, Department of	
Cross-Border Road Transport Agency: Applications for Permits	
Menlyn	3
Applications concerning Operating Licences	
East London – G201805other	
East London – G201805taxi	21
Goodwood	
Johannesburg – EKU - AMEND 24	
Johannesburg – EKU - NEW APP 31	
Johannesburg – EKU - NMBT 33	
Johannesburg – EKU - NMBT 33 PART 2	918
Port Elizabeth – GGECWD006(PE6)	
Queenstown—Chris Hani District	1040

#### **CROSS-BORDER ROAD TRANSPORT AGENCY**

#### **APPLICATIONS FOR PERMITS**

Particulars in respect of applications for permits as submitted to the Cross-Border Road Transport Agency, indicating, firstly, the reference number, and then-

- (i) the name of the applicant and the name of the applicant's representative, if applicable;
- (ii) the country of departure, destination and, where applicable, transit;
- (iii) the applicant's postal address or, in the case of a representative applying on behalf of the applicant, the representative's postal address;
- (iv) the number and type of vehicles, including the carrying capacity of each vehicle; and
- (v) a full route description

Particulars concerning any existing authorization of the applicant must be available for scrutiny at the offices of the Agency.

In terms of the regulation 3 of the Cross-Border Road Transport Regulations, 1998, if any interested party wants to object to an application being granted, he or she has to do so by putting the reasons therefor in writing and handing over five copies thereof personally, or by posting them by registered post, to the Regulatory Committee, and so handing over or posting one copy thereof to the applicant or his or her representative, within 21 days of the publication in the Gazette.

#### \_\_\_\_\_

#### MENLYN

Address to which representations must be submitted:

The Chief Executive Officer, PO Box 560, Menlyn, 0063 and the respective applicant.

Full particulars in respect of each applicant are open to inspection at the Regulatory Committee, Glen Manor Office Block, Building No 3, Frikkie de Beer Street, Menlyn, Pretoria, 0063.

**O.P. 972026** (2) NDLOVU S I.N. 7410065907085 (3) Regions: Republic of South Africa/Zimbabwe (4) C/O MOGALE CITY CROSS BORDER TRANSPORT P O BOX 9481 TOEKOMRUS 1739 (5) **New Permit** (6) 1 x 22 passenger Midi-Bus (7) Existing Route Text: Taxi Passengers and their personal effects from Krugersdorp Station Taxi Rank in Mogale City, into Market Street, into Luipaard Street, onto the R28, onto the N14 pass Muldersdrift, onto the N1 pass Pretoria, Hammanskraal, Modimolle, Mookgophong, Mokopane, Polokwane, Makhado and Musina to the RSA/Zimbabwe Border at Beit Bridge border post, onto the A4 pass Bubi, Mwenezi, Ngundu, Masvingo, Chivhu and Beatrice to Harare Taxi Rank. Return via the same route in reverse. Subject to the condition that on the forward journey passengers will be picked up from Krugersdorp Station Taxi Rank in Mogale City and set down at Harare Taxi Rank in Zimbabwe and that on the return journey passengers will be picked up from Harare Taxi Rank in Zimbabwe and set down at Krugersdorp Station Taxi Rank in Mogale City. No intermediate passengers may be conveyed on the route.

**O.P. 972530** (2) TEMBA M I.N. 7201115670082 (3) Regions: Republic of South Africa/Mozambique (4) C/O HLANGANANI SOWETO- MOZAMBIQUE TAXI ASSOCIATION 216 2ND FLOOR CITY CENTRE BUILDING LUTTING STREET ROODEPOORT 1725 (5) (6) 1 x 16 passenger Micro bus (7) Existing Route Text: Taxi Passengers and their personal effects from Ebareni Taxi Rank in Eben Cuyler Drive Diepkloof, into Immink Drive, onto the Soweto Highway, onto the N12, onto the N4 pass Bronkhorstspruit, Witbank, Middelburg, Belfast, Machadodorp, Nelspruit, Kaapmuiden, Malelane, Hectorspruit and Komatipoort to the RSA/Mozambique Border at Lebombo/Ressano Garcia Border Post, onto the EN4 pass Moamba Tollgate, Matola Tollgate and Maputo, onto the EN1 pass Macia, Xai-Xai, Inharrime and Maxixe to Massinga Taxi Rank. Return via the same route in reverse. Subject to the condition that on the forward journey passengers may be picked up only from Ebareni Taxi Rank and set down at Massinga Taxi Rank and that on the return journey passengers may only be picked up from Massinga Taxi Rank and set down at Ebareni Taxi Rank. No intermediate passengers may be conveyed on the route.

**O.P. 972647** (2) MHLONGO E I.N. 7906020601085 (3) Regions: Republic of South Africa/Mozambique (4) C/O BOKSBURG CROSS BORDER TAXI ASSOCIATION KIMAX BUILDING 69 MARKET STREET 1ST FLOOR 2 BOKSBURG 1460 (5) **New Permit** (6) 1 x 14 passenger Micro bus (7) Existing Route Text: Taxi Passengers and their personal effects from East Rand Mall Taxi Rank in Boksburg, onto the R21, onto the N12 pass Benoni, Springs, Delmas, and Ogies, onto the N4 pass Witbank, Middelburg, Belfast, Machadodorp, Waterval-Boven, Ngodwana, Nelspruit, Kaapmuiden, Malelane, Hectorspruit and Komatipoort to the RSA/Mozambique Border at Lebombo/Ressano Garcia Border Post, onto the EN4 pass Moamba Tollgate, Matola Tollgate and Maputo, onto the EN1 pass Macia, Xai-Xai, Inharrime, Maxixe, Massinga , Save River Bridge to Muxungue Taxi Rank. Return the same route. Subject to the condition that on the forward journey passengers will only be picked up from East Rand Mall Taxi Rank in Boksburg and set down at Muxungue Taxi Rank and that on the return journey passengers will only be picked up from Muxungue Taxi Rank and set down at East Rand Mall Taxi Rank in Boksburg. No intermediate passengers may be conveyed on the route.

**O.P. 972657** (2) SEDA J C I.N. 6705155279183 (3) Regions: Republic of South Africa/Mozambique (4) C/O BOKSBURG CROSS BORDER TAXI ASSOCIATION KIMAX BUILDING 69 MARKET STREET 1ST FLOOR 2 BOKSBURG 1460 (5) **New Permit** (6) 1 x 15 passenger Micro bus (7) Existing Route Text: Taxi Passengers and their personal effects from East Rand Mall Taxi Rank in Boksburg, onto the R21, onto the N12 pass Benoni, Springs, Delmas, and Ogies, onto the N4 pass Witbank, Middelburg, Belfast, Machadodorp, Waterval-Boven, Ngodwana, Nelspruit, Kaapmuiden, Malelane, Hectorspruit and Komatipoort to the RSA/Mozambique Border at Lebombo/Ressano Garcia Border Post, onto the EN4 pass Moamba Tollgate, Matola Tollgate and Maputo, onto the EN1 pass Macia, Xai-Xai, Inharrime, Maxixe, Massinga to Beira Taxi Rank in Mozambique. Return via the same route in reverse. Subject to the condition that on the forward journey passengers will be picked up from at East Rand Mall Taxi Rank in Boksburg and set down at Beira Taxi Rank in Mozambique and that on the return journey passengers may be picked up from Beira Taxi Rank in Mozambique and set down at East Rand Mall Taxi Rank in Boksburg. No intermediate passengers may be conveyed on the route.

**O.P. 972753** (2) NDLOVU B M I.N. 7508105097088 (3) Regions: Republic of South Africa/Zimbabwe (4) C/O BOKSBURG CROSS BORDER TAXI ASSOCIATION KIMAX BUILDING 69 MARKET STREET 1ST

FLOOR 2 BOKSBURG 1460 (5) **New Permit** (6) 1 x 16 passenger Micro bus (7) Existing Route Text: Taxi Passengers and their personal effects from East Rand mall Taxi Rank in Boksburg, onto the R21, onto the N1 pass Pretoria, Hammanskraal, Modimolle, Mookgophong, Polokwane, Makhado and Musina to the RSA/Zimbabwe Border at Beit Bridge Border Post, onto the A6, proceed and pass West Nicholson, Gwanda, Esigodini to Bulawayo, turn right into A5, to Kudzanayi Long Distance Terminus Bus/Taxi rank Rank in Gweru, Zimbabwe. Subject to the condition that on the forward journey passengers will only be picked up from East Rand mall Taxi Rank in Boksburg and set down at Kudzanayi Long Distance Terminus Bus/Taxi Rank in Gweru and that on the return journey passengers will only be picked up from Kudzanayi Long Distance Terminus Bus/Taxi Rank and set down at East Rand mall Taxi Rank in Boksburg. No intermediate passengers may be conveyed on the route.

**O.P. 972755** (2) SIBUYI V B I.N. 7503155445089 (3) Regions: Republic of South Africa/Mozambique (4) C/O VAAL MAPUTO TAXI ASSOCIATION P O BOX 357 ZONE 11 SEBOKENG 1982 (5) **New Permit** (6) 1 x 16 passenger Micro bus (7) Existing Route Text: Taxi passengers and their personal effects from Sebokeng Taxi Rank, into Moshoeshoe Road, into Vereeniging Road, onto the Golden Highway, pass Evaton, Palm Springs, Orange Farm, Fine Town, Ennerdale, Lenasia, Zakariya Park and Kliprivier Bridge, onto the N12 East pass Germiston, Boksburg and Benoni, onto the N4 pass Witbank, Middelburg, Belfast, Machadodorp, Nelspruit, Kaapmuiden, Malelane, Hectorspruit and Komatipoort to the RSA/Mozambique Border at Lebombo/ Ressano Garcia Border Post, onto the EN4 pass Moamba Tollgate, Matola Tollgate and Maputo onto EN1 pass Macia, Xai-Xai, Inharrime, and Maxixe to Massinga Taxi Rank. Return via the same route in reverse. Subject to the condition that on the forward journey passengers will be picked up from Sebokeng Taxi Rank and set down at Massinga Taxi Rank and that on the return journey passengers will be picked up from Massinga Taxi Rank and set down at Sebokeng Taxi Rank. No intermediate passengers may be conveyed on the route.

O.P. 972825 (2) INTERCAPE FERREIRA MAINLINER (PTY) T/A INTERCAPE LTD I.N. 199400575807 (3) Regions: Republic of South Africa - Tourism (4) PO BOX 11687 CLUBVIEW CENTURION 0046 (5) New Permit (6) 5 x 74 passenger Bus (Double Deck) 7 x 62 passenger Bus (Single Deck) (7) Existing Route Text: SOUTH AFRICA-SWAZILAND: Tourists and their personal effects from points within South Africa to points within Swaziland through the RSA/Swaziland border at (see list below); and/or tourists from points within Swaziland to points within South Africa through the Swaziland/RSA border at (see border post list below): South Africa/Swaziland: Mananga Border Gate; Jeppe's Reef/Matsamo; Josefsdal/Bulembu; Oshoek/Ngwenya; Waverley/Lunatsi; Nerston/Sandlane; Houtkop; Bothashoop/Gege; Onverwacht/Salitje; Mahamba: Emahlathini/Sicunusa; Golela/Lavumisa. SWAZILAND - MOZAMBIQUE: Tourists and their personal effects from points within Swaziland to points within Mozambigue through the Swaziland/Mozambique border at border post (see list below); and/or tourists and their personal effects from points within Mozambigue to points within Swaziland through the Mozambigue/Swaziland border at (see border post list below): Swaziland/Mozambique: Lomahasha/Namaacha; Mhlumeni/Goba Fronteira. MOZAMBIQUE-MALAWI: Tourists and their personal effects from points within Mozambique to points within Malawi through the Mozambique/Malawi border at (see border post list below); and/or tourists and their personal effects from points within Malawi to points within Mozambique through the Malawi/Mozambique border at (see border post list below): Mozambique/Malawi: Ulongwe/Dedza; Zobue/Mwanza; Milange/Mulanje; Mandimba/Chiponde. MOZAMBIQUE-ZIMBABWE: Tourists and their personal effects from points within Mozambique to points within Zimbabwe through the Mozambique/Zimbabwe border at (see border post list below); and/or tourists and their personal effects from points within Zimbabwe to points within Mozambique through the Mozambique/Zimbabwe border at: (see border post list below): Mozambique/Zimbabwe: Chicualacuala/Sango; Espungabera/Mount Selinda; Machipanda/Forbes-Mutare; Rotanda/Cashel; Cochemane/Nyamapanda; Mukumbura/Mukumbura; Zomba/Kanyemba. SOUTH AFRICA-MOZAMBIQUE: Tourists and their personal effects from points within South Africa to points within Mozambigue through the RSA/Mozambigue border at (see border post list below); and/or tourists and their personal effects from points within Mozambique to points within South Africa through the Mozambigue/RSA border at (see border post list below): South Africa/Mozambigue: Lebombo/Ressano Garcia; Kosi Bay (Tourist use only); Giriyondo (Tourist use only); Pafuri (Tourist use only). SOUTH AFRICA-ZIMBABWE: Tourists and their personal effects from points within South Africa to points within Zimbabwe through the RSA/Zimbabwe border at (see border post list below); and/or tourists and their personal effects from points within Zimbabwe to points within South Africa through the

Zimbabwe/RSA border at (see border post list below): South Africa/Zimbabwe: Beit Bridge/Beit Bridge. ZIMBABWE-ZAMBIA: Tourists and their personal effects from points within Zimbabwe to points within Zambia through the Zimbabwe/Zambia border at (see border post list below); and/or tourists and their personal effects from points within Zambia to points within Zimbabwe through the Zambia/Zimbabwe border at (see border post list below): Zimbabwe/Zambia: Victoria Falls/Livingstone; Kariba; Chirundu. ZAMBIA-MALAWI: Tourists and their personal effects from points within Zambia to points within Malawi through the Zambia/Malawi border at (see border post list below); and/or tourists and their personal effects from points within Malawi to points within Zambia through the Malawi/Zambia border at (see border post list below): Zambia/Malawi: Chipata/Mchinji: Chitipa/Nyika Plateau. ZIMBABWE-BOTSWANA: Tourists and their personal effects from points within Zimbabwe to points within Botswana through the Zimbabwe/Botswana border at (see border post list below); and/or tourists and their personal effects from points within Botswana to points within Zimbabwe through the Botswana/Zimbabwe border at (see border post list below): Zimbabwe/Botswana: Kazungula/Kazungula Road; Pandamatenga; Plumtree/Ramokawebana. SOUTH AFRICA-BOTSWANA: Tourists and their personal effects from points within South Africa to points within Botswana through the RSA/Botswana border at (see border post list below); and/or tourists and their personal effects from points within Botswana to points within South Africa through the Botswana/RSA border at (see border post list below): South Africa/Botswana: Boshoek; Bray; Derdepoort/Sikwane; Gemsbok; Groblersbrug/Martin's Drift; Kopfontein/Tlokweng; Makgobistad; McCarthysrust; Middelputs; Platjan/Baine's Drift; Pontdrift/Mashatu; Ramatlabama; Makopong: Skilpadshek/Pioneer Gate: Stockpoort/Parr's Halt; Swartkoppiesfontein/Ramotswa; Zanzibar. BOTSWANA-ZAMBIA: Tourists and their personal effects from points within Botswana to points within Zambia through the Botswana/Zambia border at (see border post list below); and/or tourists and their personal effects from points within Zambia to points within Botswana through the Zambia/Botswana border at (see border post list below): Botswana/ Zambia: Kazungula Ferry/Kazungula Ferry; Ferry/Kazungula Ferry. BOTSWANA-NAMIBIA: Tourists and their personal effects from points within Botswana to points within Namibia through the Botswana/Namibia border at (see border post list below); and/or tourists and their personal effects from points within Namibia to points within Botswana through the Namibia/Botswana border at (see border post list below): Botswana/Namibia: Ngoma Bridge/Ngoma; Shakawe/Muhembo; Buitepos/Mamuno. NAMIBIA-ZAMBIA: Tourists and their personal effects from points within Namibia to points within Zambia through the Namibia/Zambia border at (see border post list below); and/or tourists and their personal effects from points within Zambia to points within Namibia through the Zambia/Namibia border at (see border post list below): Namibia/Zambia: Katima Mulilo/Sesheke. SOUTH AFRICA-NAMIBIA: Tourists and their personal effects from points within South Africa to points within Namibia through the RSA/Namibia border at: (see border post list below); and/or tourists and their personal effects from points within Namibia to points within South Africa through the Namibia/RSA border at (see border post list below): South Africa/Namibia: Klein Menasse/Rietfontein; Nakop/Ariamsvlei; Noenieput; Onseepkans/Velloorsdrift; Vioolsdrift/Noordoewer; Mata-Mata (Tourist use only); Welverdiend; Sendelingsdrif (Tourist use only). SOUTH AFRICA-LESOTHO: Tourists and their personal effects from points within South Africa to points within Lesotho through the RSA/Lesotho border at: (see border post list below); and/or tourists and their personal effects from points within Lesotho to points within South Africa through the Lesotho/RSA border at (see border post list below): South Africa/Lesotho: Caledonspoort; Ficksburg Bridge/Maputsoe; Makhaleen Bridge; Maseru Bridge; Monantsa's Pass; Ongeluksnek; Peka Bridge; Qacha's Nek; Ramatseliso's Gate; Sani Pass; Sepapu's Gate; Bushman's Nek/Nkonkoana; Tele Bridge; Van Rooyen's Gate/Mafeteng. General Condition: Any tour conducted in terms of this permit and route description must start and/or end within the Republic of South Africa.

**O.P. 972870** (2) MASINGI K I.N. 8102250740087 (3) Regions: Republic of South Africa/Mozambique (4) C/O BOKSBURG CROSS BORDER TAXI ASSOCIATION KIMAX BUILDING 69 MARKET STREET 1ST FLOOR 2 BOKSBURG 1460 (5) **New Permit** (6) 1 x 16 passenger Micro bus (7) Existing Route Text: Taxi Passengers and their personal effects from the East Rand Mall Taxi Rank in Boksburg, onto the N12 pass Benoni, Springs, Delmas, and Ogies, onto the N4 pass Witbank, Middelburg, Belfast, Machadodorp, Waterval-Boven, Ngodwana, Nelspruit, Kaapmuiden, Malelane, Hectorspruit and Komatipoort to the RSA/Mozambique Border at Lebombo/ Ressano Garcia Border Post, onto the EN4 pass Moamba Tollgate, Matola Tollgate and Maputo, onto the EN1 pass Macia, Xai-Xai, Inharrime, and Maxixe to Massinga Taxi Rank. Return via the same route in reverse. Subject to the condition that on the forward journey passengers will be picked up from East Rand Mall Taxi Rank in Boksburg and set down at Massinga Taxi Rank and

that on the return journey passengers will be picked up from Massinga Taxi Rank and set down at East Rand Mall Taxi Rank in Boksburg. No intermediate passengers may be conveyed on the route.

**O.P. 972873** (2) NCUBE J I.N. 8309156458082 T/A N J TRANSPORT (3) Regions: Republic of South Africa/Zimbabwe (4) C/O BOKSBURG CROSS BORDER TAXI ASSOCIATION KIMAX BUILDING 69 MARKET STREET 1ST FLOOR 2 BOKSBURG 1460 (5) **New Permit** (6) 1 x 14 passenger Micro bus 1 x 23 passenger Midi-Bus (7) Existing Route Text: Taxi passengers and their personal effects from East Rand Mall Taxi Rank in Boksburg, onto the R21, onto the N1 pass Pretoria, Hammanskraal, Modimolle, Mookgophong and Polokwane to the RSA/Zimbabwe Border at Beit Bridge Border Post, onto the A6, pass West Nicholson, Gwanda, and Esigodini to Bulawayo Taxi Rank. Return via the same route in reverse. Subject to the condition that on the forward journey passengers will be picked up from East Rand Mall Taxi Rank in Boksburg and set down at Bulawayo Taxi Rank and that on the return journey passengers will only be picked up from Bulawayo Taxi Rank and set down at East Rand Mall Taxi Rank in Boksburg. No intermediate passengers may be conveyed on the route.

**O.P. 972892** (2) KHOZA PI I.N. 5506105485081 (3) Regions: Republic of South Africa/Mozambique (4) C/O MBOMBELA CROSS-BORDER ASSOCIATION PO BOX 5763 NELSPRUIT 1200 (5) **New Permit** (6) 1 x 23 passenger Midi-Bus (7) Existing Route Text: Taxi Passengers and their personal effects from Nelspruit Plaza Taxi Rank in Mbombela, into Henshall Street, onto the N4 Highway pass Kaapmuiden, Malelane, Hectorspruit, and Komatipoort to the RSA/Mozambique Border at Lebombo/Ressano Garcia Border Post, onto the EN4 pass Moamba Tollgate and Matola Tollgate, into Olvero Street, into Junta Street to Junta Taxi Rank in Maputo. Return via the same route in reverse. Subject to the condition that on the forward journey passengers may only be picked up from Nelspruit Plaza Taxi Rank in Mozambique and that on the return journey passengers may only be picked up from Junta Taxi Rank in Maputo and set down at Nelspruit Taxi Rank in Mbombela No intermediate passengers may be conveyed on the route.

**O.P. 973016** (2) NDHLOVU F A I.N. 6607210395089 (3) Regions: Republic of South Africa/Mozambique (4) C/O MALELANE TAXI ASSOCIATION PO BOX 1210 MALELANE 1320 (5) **New Permit** (6) 1 x 16 passenger Micro bus (7) Existing Route Text: Taxi Passengers and their personal effects from Malelane Taxi Rank, onto the N4 pass Hectorspruit and Komatipoort to the RSA/Mozambique Border at Lebombo/Ressano Garcia Border Post, onto the EN4 pass Moamba Tollgate, Matola Tollgate and Maputo, onto the EN1 pass Macia to Xai-Xai Taxi Rank. Return via the same route in reverse. Subject to the condition that on the forward journey passengers will be picked up from Malelane Taxi Rank and set down at Xai-Xai Taxi Rank in Maputo and that on the return journey passengers will be picked up from Xai-Xai Taxi Rank in Maputo and set down at Malelane Taxi Rank. No intermediate passengers may be conveyed on the route.

**O.P. 973297** (2) NUKERI P I.N. 8409246728088 (3) Regions: Republic of South Africa/Mozambique (4) C/O RUNGULANI-SALANI GAZA LONG DISTANCE TAXI ASSOCIATI PO BOX 1410 MOGWASE 0314 (5) **New Permit** (6) 1 x 15 passenger Micro bus (7) Existing Route Text: Taxi Passengers and their personal effects from Mogwase Taxi Rank in Rustenburg, into Station Road, into President Avenue pass Mabelapodi and Sun Village, onto the R556, onto the N4, onto the N1, onto the N4 pass Bronkhorstspruit, Witbank, Middelburg, Waterval Boven, Ngodwana, Nelspruit, Kaapmuiden, Malelane, , Hectorspruit and Komatipoort to the RSA/Mozambique Border at Lebombo/Ressano Garcia Border Post, onto the EN4 pass Moamba Tollgate, Matola Tollgate and Maputo, onto the EN1 pass Macia, Xai-Xai, Inharrime, and Maxixe to Massinga Taxi Rank. Return via the same route in reverse. Subject to the condition that on the forward journey passengers may only be picked up from Mogwase Taxi Rank in Rustenburg and set down at Massinga Taxi Rank and on the return journey passengers may be picked up from Massinga Taxi Rank and set down at Mogwase Taxi Rank in Rustenburg. No intermediate passengers may be conveyed on the route.

**O.P. 973354** (2) NDEBELE B I.N. 6204135723080 (3) Regions: Republic of South Africa/Zimbabwe (4) C/O JBZ TAXI ASSOCIATION PO BOX 763 BRAMLEY 2018 (5) **New Permit** (6) 1 x 23 passenger Midi-Bus (7) Existing Route Text: Taxi Passengers and their personal effects from Alexandra Pan Africa Taxi Rank, into 3rd Street, into Old Pretoria Main Road, into Marlboro Drive, onto the M1 North, onto the N1 pass Pretoria, Hammanskraal, Modimolle, Mookgophong, Mokopane, Polokwane, Makhado and Musina to the RSA/Zimbabwe Border at Beit Bridge Border Post, onto the A6, proceed and pass West Nicholson, Gwanda, Esigodini, Bulawayo, turn left into A7, pass Marula to Plumtree Taxi Rank. Return via the same route in reverse. Subject to the condition that on the forward journey passengers will be picked up only from Alexandra Pan Africa Taxi Rank and set down at Plumtree Taxi Rank in Zimbabwe and that on the return journey passengers will be picked up from Plumtree Taxi Rank in Zimbabwe and set down at Alexandra Pan Africa Taxi Rank. No intermediate passengers may be conveyed on the route.

**O.P. 973503** (2) NDEBELE E I.N. EN830969 (3) Regions: Republic of South Africa/Zimbabwe (4) 3 LUCKYBEAN AVENUE WELTEVREDENPARK EXT 10 1709 (5) **New Permit** (6) 1 x 10 passenger Micro bus (7) Existing Route Text: Group of Family and their personal effects from Newland in Johannesburg, to the RSA/Zimbabwe border at Beit Bridge border post, to Tsholotsho Mahzeni in Zimbabwe. Return via the same route in reverse.

O.P. 973550 (2) KIBOKO SAFARI (PTY) LTD T/A KIBOKO ADVENTURES I.N. 199300021807 (3) Regions: Republic of South Africa - Tourism (4) PO BOX 32163 OTTERY CAPE TOWN 7808 (5) New Permit (6) 2 x 23 passenger Midi-Bus (7) Existing Route Text: SOUTH AFRICA-SWAZILAND: Tourists and their personal effects from points within South Africa to points within Swaziland through the RSA/Swaziland border at (see list below); and/or tourists from points within Swaziland to points within South Africa through the Swaziland/RSA border at (see border post list below): South Africa/Swaziland: Mananga Border Gate; Jeppe's Reef/Matsamo; Josefsdal/Bulembu; Oshoek/Ngwenya; Waverley/Lunatsi; Nerston/Sandlane; Houtkop; Bothashoop/Gege; Onverwacht/Salitje; Mahamba; Emahlathini/Sicunusa; Golela/Lavumisa. SWAZILAND – MOZAMBIQUE: Tourists and their personal effects from points within Swaziland to points within Mozambique through the Swaziland/Mozambique border at border post (see list below); and/or tourists and their personal effects from points within Mozambique to points within Swaziland through the Mozambique/Swaziland border at (see border post list below): Swaziland/Mozambique: Lomahasha/Namaacha; Mhlumeni/Goba Fronteira. MOZAMBIQUE-MALAWI: Tourists and their personal effects from points within Mozambique to points within Malawi through the Mozambique/Malawi border at (see border post list below); and/or tourists and their personal effects from points within Malawi to points within Mozambique through the Malawi/Mozambique border at (see border post list below): Mozambique/Malawi: Ulongwe/Dedza; Zobue/Mwanza; Milange/Mulanje; Mandimba/Chiponde. MOZAMBIQUE-ZIMBABWE: Tourists and their personal effects from points within Mozambique to points within Zimbabwe through the Mozambique/Zimbabwe border at (see border post list below); and/or tourists and their personal effects from points within Zimbabwe to points within Mozambique through the Mozambique/Zimbabwe border at: (see border post list below): Mozambique/Zimbabwe: Chicualacuala/Sango; Espungabera/Mount Selinda; Machipanda/Forbes-Mutare; Rotanda/Cashel; Cochemane/Nyamapanda; Mukumbura/Mukumbura; Zomba/Kanyemba. SOUTH AFRICA-MOZAMBIQUE: Tourists and their personal effects from points within South Africa to points within Mozambigue through the RSA/Mozambigue border at (see border post list below); and/or tourists and their personal effects from points within Mozambique to points within South Africa through the Mozambique/RSA border at (see border post list below): South Africa/Mozambique: Lebombo/Ressano Garcia; Kosi Bay (Tourist use only); Giriyondo (Tourist use only); Pafuri (Tourist use only). SOUTH AFRICA-ZIMBABWE: Tourists and their personal effects from points within South Africa to points within Zimbabwe through the RSA/Zimbabwe border at (see border post list below); and/or tourists and their personal effects from points within Zimbabwe to points within South Africa through the Zimbabwe/RSA border at (see border post list below): South Africa/Zimbabwe: Beit Bridge/Beit Bridge. ZIMBABWE-ZAMBIA: Tourists and their personal effects from points within Zimbabwe to points within Zambia through the Zimbabwe/Zambia border at (see border post list below); and/or tourists and their personal effects from points within Zambia to points within Zimbabwe through the Zambia/Zimbabwe border at (see border post list below): Zimbabwe/Zambia: Victoria Falls/Livingstone; Kariba; Chirundu. ZAMBIA-MALAWI: Tourists and their personal effects from points within Zambia to points within Malawi through the Zambia/Malawi border at (see border post list below); and/or tourists and their personal effects from points within Malawi to points within Zambia through the Malawi/Zambia border at (see border post list below): Zambia/Malawi: Chipata/Mchinji: Chitipa/Nyika Plateau. ZIMBABWE-BOTSWANA: Tourists and their personal effects from points within Zimbabwe to points within Botswana through the Zimbabwe/Botswana border at (see border post list below); and/or tourists and their personal effects from points within Botswana to points within Zimbabwe through the

Botswana/Zimbabwe border at (see border post list below): Zimbabwe/Botswana: Kazungula/Kazungula Road; Pandamatenga; Plumtree/Ramokawebana. SOUTH AFRICA-BOTSWANA: Tourists and their personal effects from points within South Africa to points within Botswana through the RSA/Botswana border at (see border post list below); and/or tourists and their personal effects from points within Botswana to points within South Africa through the Botswana/RSA border at (see border post list below): South Africa/Botswana: Boshoek; Bray; Derdepoort/Sikwane; Gemsbok; Groblersbrug/Martin's Drift: Kopfontein/Tlokweng; Makgobistad; McCarthysrust; Middelputs; Makopong; Platjan/Baine's Drift; Pontdrift/Mashatu; Skilpadshek/Pioneer Ramatlabama; Gate; Stockpoort/Parr's Halt; Swartkoppiesfontein/Ramotswa; Zanzibar. BOTSWANA-ZAMBIA: Tourists and their personal effects from points within Botswana to points within Zambia through the Botswana/Zambia border at (see border post list below): and/or tourists and their personal effects from points within Zambia to points within Botswana through the Zambia/Botswana border at (see border post list below): Botswana/ Zambia: Kazungula Ferry/Kazungula Ferry; Ferry/Kazungula Ferry. BOTSWANA-NAMIBIA: Tourists and their personal effects from points within Botswana to points within Namibia through the Botswana/Namibia border at (see border post list below); and/or tourists and their personal effects from points within Namibia to points within Botswana through the Namibia/Botswana border at (see border post list below): Botswana/Namibia: Ngoma Bridge/Ngoma; Shakawe/Muhembo; Buitepos/Mamuno. NAMIBIA-ZAMBIA: Tourists and their personal effects from points within Namibia to points within Zambia through the Namibia/Zambia border at (see border post list below); and/or tourists and their personal effects from points within Zambia to points within Namibia through the Zambia/Namibia border at (see border post list below): Namibia/Zambia: Katima Mulilo/Sesheke. SOUTH AFRICA-NAMIBIA: Tourists and their personal effects from points within South Africa to points within Namibia through the RSA/Namibia border at: (see border post list below); and/or tourists and their personal effects from points within Namibia to points within South Africa through the Namibia/RSA border at (see border post list below): South Africa/Namibia: Klein Menasse/Rietfontein; Nakop/Ariamsvlei; Noenieput; Onseepkans/Velloorsdrift; Vioolsdrift/Noordoewer; Mata-Mata (Tourist use only); Welverdiend; Sendelingsdrif (Tourist use only). SOUTH AFRICA-LESOTHO: Tourists and their personal effects from points within South Africa to points within Lesotho through the RSA/Lesotho border at: (see border post list below); and/or tourists and their personal effects from points within Lesotho to points within South Africa through the Lesotho/RSA border at (see border post list below): South Africa/Lesotho: Caledonspoort; Ficksburg Bridge/Maputsoe; Makhaleen Bridge; Maseru Bridge; Monantsa's Pass; Ongeluksnek; Peka Bridge; Qacha's Nek; Ramatseliso's Gate; Sani Pass; Sepapu's Gate; Bushman's Nek/Nkonkoana; Tele Bridge; Van Rooyen's Gate/Mafeteng. General Condition: Any tour conducted in terms of this permit and route description must start and/or end within the Republic of South Africa.

**O.P. 973612** (2) NDLOVU B I.N. BN244939 (3) Regions: Republic of South Africa/Zimbabwe (4) C/O VAAL MAPUTO TAXI ASSOCIATION P O BOX 357 ZONE 11 SEBOKENG 1982 (5) **New Permit** (6) 1 x 22 passenger Midi-Bus (7) Existing Route Text: Taxi Passengers and their personal effects from Sebokeng Taxi Rank, into Mashoeshoe Road, into Potchefstroom road, onto the golden highway, onto the N12 pass Johannesburg, onto the M1 pass Midrand, Centurion and Pretoria, onto the N1 pass Zambezi Toll Plaza, Bela-Bela, Mokopane, Polokwane, Makhado and Musina to the RSA/Zimbabwe border at Beit Bridge border post, onto the A6 pass West Nicholson, Gwanda, and Esigodini to Erenkini Bus Terminus in Bulawayo. Return via the same route in reverse. Subject to the condition that on the forward journey passengers will be picked up from Sebokeng Taxi Rank and set down at Erenkini Bus Terminus in Bulawayo and that on the return journey passengers will be picked up from Erenkini Bus Terminus in Bulawayo and set down at Sebokeng Taxi Rank. No intermediate passengers may be conveyed on the route.

**O.P. 973616** (2) KWENDA F I.N. 7703106700182 (3) Regions: Republic of South Africa/Zimbabwe (4) C/O VAAL MAPUTO TAXI ASSOCIATION P O BOX 357 ZONE 11 SEBOKENG 1982 (5) **New Permit** (6) 1 x 16 passenger Micro bus (7) Existing Route Text: Taxi Passengers and their personal effects from Sebokeng Taxi Rank, into Mashoeshoe Road, into Potchefstroom road, onto the golden highway, onto the N12 pass Johannesburg, onto the M1 pass Midrand, Centurion and Pretoria, onto the N1 pass Zambezi Toll Plaza, Bela-Bela, Mokopane, Polokwane, Makhado and Musina to the RSA/Zimbabwe border at Beit Bridge border post, onto the A6 pass West Nicholson, Gwanda, and Esigodini to Erenkini Bus Terminus in Bulawayo. Return via the same route in reverse. Subject to the condition that on the forward journey passengers will be picked up from Sebokeng Taxi Rank and set down at Erenkini Bus Terminus in Bulawayo

and that on the return journey passengers will be picked up from Erenkini Bus Terminus in Bulawayo and set down at Sebokeng Taxi Rank. No intermediate passengers may be conveyed on the route.

**O.P. 973645** (2) COSSA J I.N. 7508106420180 (3) Regions: Republic of South Africa/Mozambique (4) C/O TSHWANE CROSS-BORDER TAXI ASSOCIATION PO BOX 576 DENNEBOOM 0160 (5) **New Permit** (6) 1 x 16 passenger Micro bus (7) Existing Route Text: Taxi Passengers and their personal effects from 7TH Avenue and Barber Street in Marabastad, into Boom Street, into Schubart Street, into Schoeman Street, onto the N4 Highway pass Bronkhorstspruit, Witbank, Middelburg, Belfast, Machadodorp, Nelspruit, Kaapmuiden, Malelane, Hectorspruit and Komatipoort to the RSA/Mozambique Border at Lebombo/ Ressano Garcia Border Post, onto the EN4 pass Moamba Tollgate, Matola Tollgate and Maputo, onto the EN1 pass Macia, Xai-Xai, Inharrime, and Maxixe to Massinga Taxi Rank. Return via the same route in reverse. Subject to the condition that on the forward journey passengers may only be picked up from 7TH Avenue and Barber Street in Marabastad and set down at Massinga Taxi Rank in Mozambique and that on the return journey passengers may only be picked up from Assinga Taxi Rank in Mozambique and set down at 7TH Avenue and Barber Street in Marabastad. No intermediate passengers may be conveyed on the route.

**O.P. 973853** (2) MADONSELA PR I.N. 6408070259089 (3) Regions: Republic of South Africa/Mozambique (4) C/O GREATER KRUGERSDORP TAXI ASSOCIATION P O BOX 157 KAGISO 2 1754 (5) **New Permit** (6) 1 x 16 passenger Micro bus (7) Existing Route Text: Taxi Passengers and their personal effects from Leratong Taxi Rank in Adcock Street in Mogale City, onto the R41, onto the M2, onto the N12 pass Benoni and Boksburg, onto the N4 pass Witbank, Middelburg, Machadodorp, Nelspruit, Kaapmuiden, Malelane, Hectorspruit and Komatipoort to the RSA/Mozambique Border at Lebombo/Ressano Garcia Border Post, onto the EN4 pass Moamba Tollgate, Matola Tollgate and Maputo, onto EN1 pass Macia, Xai-Xai, Inharrime and Maxixe to Massinga Taxi Rank in Mozambique. Return via the same route in reverse. Subject to the condition that on the forward journey passengers may only be picked up from Leratong Taxi Rank in Mogale City and set down at Massinga Taxi Rank in Mozambique and that on the return journey passengers may only be picked up from Leratong Taxi Rank in Mogale City. No intermediate passengers may be conveyed on the route.

**O.P. 973904** (2) DUBE T I.N. 7711050293088 (3) Regions: Republic of South Africa/Zimbabwe (4) C/O BOKSBURG CROSS BORDER TAXI ASSOCIATION KIMAX BUILDING 69 MARKET STREET 1ST FLOOR 2 BOKSBURG 1460 (5) **New Permit** (6) 1 x 15 passenger Micro bus (7) Existing Route Text: Taxi passengers and their personal effects from East Rand Mall Taxi Rank in Boksburg, onto the R21, onto the N1 pass Pretoria, Hammanskraal, Modimolle, Mookgophong and Polokwane to the RSA/Zimbabwe Border at Beit Bridge Border Post, onto the A6, pass West Nicholson, Gwanda, and Esigodini to Bulawayo Taxi Rank. Return via the same route in reverse. Subject to the condition that on the forward journey passengers will be picked up from East Rand Mall Taxi Rank in Boksburg and set down at Bulawayo Taxi Rank and that on the return journey passengers will only be picked up from Bulawayo Taxi Rank and set down at East Rand Mall Taxi Rank in Boksburg. No intermediate passengers may be conveyed on the route.

**O.P. 973932** (2) MANJATE D M I.N. 6703240688088 (3) Regions: Republic of South Africa/Mozambique (4) C/O BOKSBURG CROSS BORDER TAXI ASSOCIATION KIMAX BUILDING 69 MARKET STREET 1ST FLOOR 2 BOKSBURG 1460 (5) **New Permit** (6) 1 x 16 passenger Micro bus (7) Existing Route Text: Taxi Passengers and their personal effects from the East Rand Mall Taxi Rank in Boksburg, onto the N12 pass Benoni, Springs, Delmas, and Ogies, onto the N4 pass Witbank, Middelburg Belfast, Machadodorp, Waterval- Boven, Ngodwana, Nelspruit, Kaapmuiden, Malelane, Hectorspruit and Komatipoort to the RSA/Mozambique Border at Lebombo/ Ressano Garcia Border Post, onto the EN4 pass Moamba Tollgate, Matola Tollgate and Maputo, onto the EN1 pass Macia, Xai-Xai, Inharrime, and Maxixe to Massinga Taxi Rank. Return via the same route in reverse. Subject to the condition that on the forward journey passengers will be picked up from East Rand Mall Taxi Rank in Boksburg and set down at Massinga Taxi Rank and that on the return journey passengers will be picked up from Massinga Taxi Rank and set down at East Rand Mall Taxi Rank in Boksburg. No intermediate passengers may be conveyed on the route.

**O.P. 973938** (2) SIMELANE GP I.N. 8404060654080 (3) Regions: Republic of South Africa/Mozambique (4) C/O BOKSBURG CROSS BORDER TAXI ASSOCIATION KIMAX BUILDING 69 MARKET STREET

1ST FLOOR 2 BOKSBURG 1460 (5) **New Permit** (6) 1 x 22 passenger Midi-Bus (7) Existing Route Text: Taxi Passengers and their personal effects from East Rand Mall Taxi Rank in Boksburg, onto the R21, onto the N12 pass Benoni, Springs, Delmas, and Ogies, onto the N4 pass Witbank, Middelburg, Belfast, Machadodorp, Waterval- Boven, Ngodwana, Nelspruit, Kaapmuiden, Malelane, Hectorspruit and Komatipoort to the RSA/Mozambique Border at Lebombo/ Ressano Garcia Border Post, onto the EN4 pass Moamba Tollgate, Matola Tollgate and Maputo, onto the EN1 pass Macia, Xai-Xai, Inharrime, Maxixe, Massinga, Save River Bridge to Muxungue Taxi Rank. Return the same route. Subject to the condition that on the forward journey passengers will only be picked up from East Rand Mall Taxi Rank in Boksburg and set down at Muxungue Taxi Rank and that on the return journey passengers will only be picked up from Muxungue Taxi Rank and set down at East Rand Mall Taxi Rank in Boksburg. No intermediate passengers may be conveyed on the route.

**O.P. 973947** (2) TEBANE E I.N. 5907110835080 (3) Regions: Republic of South Africa/Mozambique (4) C/O BOKSBURG CROSS BORDER TAXI ASSOCIATION KIMAX BUILDING 69 MARKET STREET 1ST FLOOR 2 BOKSBURG 1460 (5) **New Permit** (6) 1 x 16 passenger Micro bus (7) Existing Route Text: Taxi Passengers and their personal effects from East Rand Mall Taxi Rank in Boksburg, onto the R21, onto the N12 pass Benoni, Springs, Delmas, and Ogies, onto the N4 pass Witbank, Middelburg, Belfast, Machadodorp, Waterval-Boven, Ngodwana, Nelspruit, Kaapmuiden, Malelane, Hectorspruit and Komatipoort to the RSA/Mozambique Border at Lebombo/Ressano Garcia Border Post, onto the EN4 pass Moamba Tollgate, Matola Tollgate and Maputo, onto the EN1 pass Macia, Xai-Xai, Inharrime, Maxixe, Massinga to Beira Taxi Rank in Mozambique. Return via the same route in reverse. Subject to the condition that on the forward journey passengers will be picked up from at East Rand Mall Taxi Rank in Boksburg and set down at Beira Taxi Rank in Mozambique and that on the return journey passengers may be picked up from Beira Taxi Rank in Mozambique and set down at East Rand Mall Taxi Rank in Boksburg. No intermediate passengers may be conveyed on the route.

**O.P. 973965** (2) K GONHI I.N. BN847910 (3) Regions: Republic of South Africa/Zimbabwe (4) C/O BOKSBURG CROSS BORDER TAXI ASSOCIATION KIMAX BUILDING 69 MARKET STREET 1ST FLOOR 2 BOKSBURG 1460 (5) **New Permit** (6) 1 x 17 passenger Midi-Bus (7) Existing Route Text: Taxi Passengers and their personal effects from East Rand Mall Taxi Rank in Boksburg, onto the R21, onto the N1 pass Pretoria, Hammanskraal, Modimolle, Mookgophong, Polokwane Makhado and Musina to the RSA/Zimbabwe Border at Beit Bridge Border Post, onto the A4, proceed and pass Bubi to Ngundu, turn right onto the A10, pass Triangle, Chiredzi, proceed and turn right onto A16 to Chipinge Taxi Rank in Zimbabwe. Return via the same route in reverse. Subject to the condition that on the forward journey passengers will only be picked up from East Rand Mall Taxi Rank in Boksburg and set down at Chipinge Taxi Rank in Zimbabwe and that on the return journey passengers will only be picked up from Chipinge Taxi Rank in Zimbabwe and set down at East Rand Mall Taxi Rank in Boksburg. No intermediate passengers may be conveyed on the route.

**O.P. 973969** (2) MAHLANGU M I.N. 7607285832080 (3) Regions: Republic of South Africa/Zimbabwe (4) C/O BOKSBURG CROSS BORDER TAXI ASSOCIATION KIMAX BUILDING 69 MARKET STREET 1ST FLOOR 2 BOKSBURG 1460 (5) **New Permit** (6) 1 x 15 passenger Micro bus (7) Existing Route Text: Taxi passengers and their personal effects from East Rand Mall Taxi Rank in Boksburg, onto the R21, onto the N1 pass Pretoria, Hammanskraal, Modimolle, Mookgophong and Polokwane to the RSA/Zimbabwe Border at Beit Bridge Border Post, onto the A6, pass West Nicholson, Gwanda, and Esigodini to Bulawayo Taxi Rank. Return via the same route in reverse. Subject to the condition that on the forward journey passengers will be picked up from East Rand Mall Taxi Rank in Boksburg and set down at Bulawayo Taxi Rank and that on the return journey passengers will only be picked up from Bulawayo Taxi Rank and set down at East Rand Mall Taxi Rank in Boksburg. No intermediate passengers may be conveyed on route.

**O.P. 973976** (2) CUNA AJ I.N. 5710215202184 (3) Regions: Republic of South Africa/Mozambique (4) C/O BOKSBURG CROSS BORDER TAXI ASSOCIATION KIMAX BUILDING 69 MARKET STREET 1ST FLOOR 2 BOKSBURG 1460 (5) **New Permit** (6) 1 x 14 passenger Micro bus (7) Existing Route Text: Taxi passengers and their personal effects from East Rand Mall Taxi Rank in Boksburg, onto the R21, onto the N12 pass Benoni, Springs, Delmas and Ogies, onto the N4 pass Witbank, Middelburg, Belfast, Machadodorp, Waterval-Boven, Ngodwana, Nelspruit, Kaapmuiden, Hectorspruit, Malelane, Hectorspruit

and Komatipoort to the RSA/Mozambique border at Lebombo/Ressano Garcia border post, onto the EN4 pass Moamba Tollgate, Matola Tollgate and Maputo, onto the EN1 pass Marraquene and Bobole to Manhica Taxi Rank. Return via the same route in reverse. Subject to the condition that on the forward journey passengers will be picked up from East Rand Mall Taxi Rank in Boksburg and set down at Manhica Taxi Rank and that on the return journey passengers will be picked up from East Rand Mall Taxi Rank in Boksburg and set down at Manhica Taxi Rank and that on the return journey passengers will be picked up from Manhica Taxi Rank and set down at East Rand Mall Taxi Rank in Boksburg. No intermediate passengers may be conveyed on the route.

O.P. 973982 (2) PEAK ADVENTURE TRAVEL (PTY) LTD I.N. 200801078907 (3) Regions: Republic of South Africa - Tourism (4) PO BOX 697 WILGEHEUWEL ROODEPOORT 1736 (5) New Permit (6) 1 x 16 passenger Micro bus (7) Existing Route Text: SOUTH AFRICA-SWAZILAND: Tourists and their personal effects from points within South Africa to points within Swaziland through the RSA/Swaziland border at (see list below); and/or tourists from points within Swaziland to points within South Africa through the Swaziland/RSA border at (see border post list below): South Africa/Swaziland: Mananga Border Gate; Jeppe's Reef/Matsamo; Josefsdal/Bulembu; Oshoek/Ngwenya; Waverley/Lunatsi; Nerston/Sandlane; Houtkop; Bothashoop/Gege; Onverwacht/Salitje; Mahamba; Emahlathini/Sicunusa; Golela/Lavumisa. SWAZILAND – MOZAMBIQUE: Tourists and their personal effects from points within Swaziland to points within Mozambigue through the Swaziland/Mozambigue border at border post (see list below); and/or tourists and their personal effects from points within Mozambique to points within Swaziland through the Mozambigue/Swaziland border at (see border post list below): Swaziland/Mozambigue: Lomahasha/Namaacha; Mhlumeni/Goba Fronteira. MOZAMBIQUE-MALAWI: Tourists and their personal effects from points within Mozambique to points within Malawi through the Mozambique/Malawi border at (see border post list below); and/or tourists and their personal effects from points within Malawi to points within Mozambique through the Malawi/Mozambique border at (see border post list below): Mozambique/Malawi: Ulongwe/Dedza; Zobue/Mwanza; Milange/Mulanje; Mandimba/Chiponde. MOZAMBIQUE-ZIMBABWE: Tourists and their personal effects from points within Mozambique to points within Zimbabwe through the Mozambique/Zimbabwe border at (see border post list below); and/or tourists and their personal effects from points within Zimbabwe to points within Mozambique through the Mozambique/Zimbabwe border at: (see border post list below): Mozambique/Zimbabwe: Chicualacuala/Sango; Espungabera/Mount Selinda; Machipanda/Forbes-Mutare; Rotanda/Cashel; Cochemane/Nyamapanda; Mukumbura/Mukumbura; Zomba/Kanyemba. SOUTH AFRICA-MOZAMBIQUE: Tourists and their personal effects from points within South Africa to points within Mozambigue through the RSA/Mozambigue border at (see border post list below); and/or tourists and their personal effects from points within Mozambique to points within South Africa through the Mozambique/RSA border at (see border post list below): South Africa/Mozambique: Lebombo/Ressano Garcia; Kosi Bay (Tourist use only); Giriyondo (Tourist use only); Pafuri (Tourist use only). SOUTH AFRICA-ZIMBABWE: Tourists and their personal effects from points within South Africa to points within Zimbabwe through the RSA/Zimbabwe border at (see border post list below); and/or tourists and their personal effects from points within Zimbabwe to points within South Africa through the Zimbabwe/RSA border at (see border post list below): South Africa/Zimbabwe: Beit Bridge/Beit Bridge. ZIMBABWE-ZAMBIA: Tourists and their personal effects from points within Zimbabwe to points within Zambia through the Zimbabwe/Zambia border at (see border post list below); and/or tourists and their personal effects from points within Zambia to points within Zimbabwe through the Zambia/Zimbabwe border at (see border post list below): Zimbabwe/Zambia: Victoria Falls/Livingstone; Kariba; Chirundu. ZAMBIA-MALAWI: Tourists and their personal effects from points within Zambia to points within Malawi through the Zambia/Malawi border at (see border post list below); and/or tourists and their personal effects from points within Malawi to points within Zambia through the Malawi/Zambia border at (see border post list below): Zambia/Malawi: Chipata/Mchinji: Chitipa/Nyika Plateau. ZIMBABWE-BOTSWANA: Tourists and their personal effects from points within Zimbabwe to points within Botswana through the Zimbabwe/Botswana border at (see border post list below); and/or tourists and their personal effects from points within Botswana to points within Zimbabwe through the Botswana/Zimbabwe border at (see border post list below): Zimbabwe/Botswana: Kazungula/Kazungula Road; Pandamatenga; Plumtree/Ramokawebana. SOUTH AFRICA-BOTSWANA: Tourists and their personal effects from points within South Africa to points within Botswana through the RSA/Botswana border at (see border post list below); and/or tourists and their personal effects from points within Botswana to points within South Africa through the Botswana/RSA border at (see border post list below): South Africa/Botswana: Boshoek; Bray; Derdepoort/Sikwane; Gemsbok; Groblersbrug/Martin's Drift;

Kopfontein/Tlokweng; Makgobistad; McCarthysrust; Middelputs; Makopong; Platjan/Baine's Drift; Pontdrift/Mashatu; Ramatlabama; Skilpadshek/Pioneer Gate: Stockpoort/Parr's Halt: Swartkoppiesfontein/Ramotswa; Zanzibar. BOTSWANA-ZAMBIA: Tourists and their personal effects from points within Botswana to points within Zambia through the Botswana/Zambia border at (see border post list below); and/or tourists and their personal effects from points within Zambia to points within Botswana through the Zambia/Botswana border at (see border post list below): Botswana/ Zambia: Kazungula Ferry/Kazungula Ferry; Ferry/Kazungula Ferry. BOTSWANA-NAMIBIA: Tourists and their personal effects from points within Botswana to points within Namibia through the Botswana/Namibia border at (see border post list below); and/or tourists and their personal effects from points within Namibia to points within Botswana through the Namibia/Botswana border at (see border post list below): Botswana/Namibia: Ngoma Bridge/Ngoma; Shakawe/Muhembo; Buitepos/Mamuno. NAMIBIA-ZAMBIA: Tourists and their personal effects from points within Namibia to points within Zambia through the Namibia/Zambia border at (see border post list below); and/or tourists and their personal effects from points within Zambia to points within Namibia through the Zambia/Namibia border at (see border post list below): Namibia/Zambia: Katima Mulilo/Sesheke. SOUTH AFRICA-NAMIBIA: Tourists and their personal effects from points within South Africa to points within Namibia through the RSA/Namibia border at: (see border post list below); and/or tourists and their personal effects from points within Namibia to points within South Africa through the Namibia/RSA border at (see border post list below): South Africa/Namibia: Klein Menasse/Rietfontein; Nakop/Ariamsvlei; Noenieput; Onseepkans/Velloorsdrift; Vioolsdrift/Noordoewer; Mata-Mata (Tourist use only); Welverdiend; Sendelingsdrif (Tourist use only). SOUTH AFRICA-LESOTHO: Tourists and their personal effects from points within South Africa to points within Lesotho through the RSA/Lesotho border at: (see border post list below); and/or tourists and their personal effects from points within Lesotho to points within South Africa through the Lesotho/RSA border at (see border post list below): South Africa/Lesotho: Caledonspoort; Ficksburg Bridge/Maputsoe; Makhaleen Bridge; Maseru Bridge; Monantsa's Pass; Ongeluksnek; Peka Bridge; Qacha's Nek; Ramatseliso's Gate; Sani Pass; Sepapu's Gate; Bushman's Nek/Nkonkoana; Tele Bridge; Van Rooyen's Gate/Mafeteng. General Condition: Any tour conducted in terms of this permit and route description must start and/or end within the Republic of South Africa.

**O.P. 973983** (2) MINDU A F I.N. 5511105029186 (3) Regions: Republic of South Africa/Mozambique (4) C/O BOKSBURG CROSS BORDER TAXI ASSOCIATION KIMAX BUILDING 69 MARKET STREET 1ST FLOOR 2 BOKSBURG 1460 (5) **New Permit** (6) 1 x 16 passenger Micro bus (7) Existing Route Text: Taxi Passengers and their personal effects from the East Rand Mall Taxi Rank in Boksburg, onto the N12 pass Benoni, Springs, Delmas, and Ogies, onto the N4 pass Witbank, Midddelburg Belfast, Machadodorp, Waterval- Boven, Ngodwana, Nelspruit, Kaapmuiden, Malelane, Hectorspruit and Komatipoort to the RSA/Mozambique Border at Lebombo/ Ressano Garcia Border Post, onto the EN4 pass Moamba Tollgate, Matola Tollgate and Maputo, onto the EN1 pass Macia, Xai-Xai, Inharrime, and Maxixe to Massinga Taxi Rank. Return via the same route in reverse. Subject to the condition that on the forward journey passengers will be picked up from East Rand Mall Taxi Rank in Boksburg and set down at Massinga Taxi Rank and that on the return journey passengers will be picked up from Massinga Taxi Rank and set down at East Rand Mall Taxi Rank in Boksburg. No intermediate passengers may be conveyed on the route.

O.P. 973984 (2) PEAK ADVENTURE TRAVEL (PTY) LTD I.N. 200801078907 (3) Regions: Republic of South Africa - Tourism (4) PO BOX 697 WILGEHEUWEL ROODEPOORT 1736 (5) New Permit (6) 1 x 16 passenger Micro bus (7) Existing Route Text: SOUTH AFRICA-SWAZILAND: Tourists and their personal effects from points within South Africa to points within Swaziland through the RSA/Swaziland border at (see list below); and/or tourists from points within Swaziland to points within South Africa through the Swaziland/RSA border at (see border post list below): South Africa/Swaziland: Mananga Border Gate; Jeppe's Reef/Matsamo; Josefsdal/Bulembu; Oshoek/Ngwenya; Waverley/Lunatsi; Nerston/Sandlane; Houtkop; Bothashoop/Gege; Onverwacht/Salitje; Mahamba; Emahlathini/Sicunusa; Golela/Lavumisa. SWAZILAND - MOZAMBIQUE: Tourists and their personal effects from points within Swaziland to points within Mozambique through the Swaziland/Mozambique border at border post (see list below); and/or tourists and their personal effects from points within Mozambigue to points within Swaziland through the Mozambique/Swaziland border at (see border post list below): Swaziland/Mozambique: Lomahasha/Namaacha; Mhlumeni/Goba Fronteira. MOZAMBIQUE-MALAWI: Tourists and their personal effects from points within Mozambigue to points within Malawi through the Mozambigue/Malawi border at (see border post list below); and/or tourists and their personal effects from points within Malawi to points

within Mozambique through the Malawi/Mozambique border at (see border post list below): Mozambique/Malawi: Ulongwe/Dedza; Zobue/Mwanza; Milange/Mulanje; Mandimba/Chiponde. MOZAMBIQUE-ZIMBABWE: Tourists and their personal effects from points within Mozambique to points within Zimbabwe through the Mozambique/Zimbabwe border at (see border post list below); and/or tourists and their personal effects from points within Zimbabwe to points within Mozambique through the Mozambique/Zimbabwe border at: (see border post list below): Mozambique/Zimbabwe: Chicualacuala/Sango; Espungabera/Mount Selinda; Machipanda/Forbes-Mutare; Rotanda/Cashel; Cochemane/Nyamapanda; Mukumbura/Mukumbura; Zomba/Kanyemba. SOUTH AFRICA-MOZAMBIQUE: Tourists and their personal effects from points within South Africa to points within Mozambique through the RSA/Mozambique border at (see border post list below); and/or tourists and their personal effects from points within Mozambique to points within South Africa through the Mozambique/RSA border at (see border post list below): South Africa/Mozambique: Lebombo/Ressano Garcia; Kosi Bay (Tourist use only); Giriyondo (Tourist use only); Pafuri (Tourist use only). SOUTH AFRICA-ZIMBABWE: Tourists and their personal effects from points within South Africa to points within Zimbabwe through the RSA/Zimbabwe border at (see border post list below); and/or tourists and their personal effects from points within Zimbabwe to points within South Africa through the Zimbabwe/RSA border at (see border post list below): South Africa/Zimbabwe: Beit Bridge/Beit Bridge. ZIMBABWE-ZAMBIA: Tourists and their personal effects from points within Zimbabwe to points within Zambia through the Zimbabwe/Zambia border at (see border post list below); and/or tourists and their personal effects from points within Zambia to points within Zimbabwe through the Zambia/Zimbabwe border at (see border post list below): Zimbabwe/Zambia: Victoria Falls/Livingstone: Kariba; Chirundu. ZAMBIA-MALAWI: Tourists and their personal effects from points within Zambia to points within Malawi through the Zambia/Malawi border at (see border post list below); and/or tourists and their personal effects from points within Malawi to points within Zambia through the Malawi/Zambia border at (see border post list below): Zambia/Malawi: Chipata/Mchinji: Chitipa/Nyika Plateau. ZIMBABWE-BOTSWANA: Tourists and their personal effects from points within Zimbabwe to points within Botswana through the Zimbabwe/Botswana border at (see border post list below); and/or tourists and their personal effects from points within Botswana to points within Zimbabwe through the Botswana/Zimbabwe border at (see border post list below): Zimbabwe/Botswana: Kazungula/Kazungula Road; Pandamatenga; Plumtree/Ramokawebana. SOUTH AFRICA-BOTSWANA: Tourists and their personal effects from points within South Africa to points within Botswana through the RSA/Botswana border at (see border post list below); and/or tourists and their personal effects from points within Botswana to points within South Africa through the Botswana/RSA border at (see border post list below): South Africa/Botswana: Boshoek: Bray; Derdepoort/Sikwane; Gemsbok; Groblersbrug/Martin's Drift; Kopfontein/Tlokweng; Makgobistad; McCarthysrust; Middelputs; Makopong; Platjan/Baine's Drift; Pontdrift/Mashatu; Ramatlabama; Skilpadshek/Pioneer Gate: Stockpoort/Parr's Halt: Swartkoppiesfontein/Ramotswa; Zanzibar. BOTSWANA-ZAMBIA: Tourists and their personal effects from points within Botswana to points within Zambia through the Botswana/Zambia border at (see border post list below); and/or tourists and their personal effects from points within Zambia to points within Botswana through the Zambia/Botswana border at (see border post list below): Botswana/ Zambia: Kazungula Ferry/Kazungula Ferry; Ferry/Kazungula Ferry. BOTSWANA-NAMIBIA: Tourists and their personal effects from points within Botswana to points within Namibia through the Botswana/Namibia border at (see border post list below); and/or tourists and their personal effects from points within Namibia to points within Botswana through the Namibia/Botswana border at (see border post list below): Botswana/Namibia: Ngoma Bridge/Ngoma; Shakawe/Muhembo; Buitepos/Mamuno. NAMIBIA-ZAMBIA: Tourists and their personal effects from points within Namibia to points within Zambia through the Namibia/Zambia border at (see border post list below); and/or tourists and their personal effects from points within Zambia to points within Namibia through the Zambia/Namibia border at (see border post list below): Namibia/Zambia: Katima Mulilo/Sesheke. SOUTH AFRICA-NAMIBIA: Tourists and their personal effects from points within South Africa to points within Namibia through the RSA/Namibia border at: (see border post list below); and/or tourists and their personal effects from points within Namibia to points within South Africa through the Namibia/RSA border at (see border post list below): South Africa/Namibia: Klein Menasse/Rietfontein; Nakop/Ariamsvlei; Noenieput; Onseepkans/Velloorsdrift; Vioolsdrift/Noordoewer; Mata-Mata (Tourist use only); Welverdiend; Sendelingsdrif (Tourist use only). SOUTH AFRICA-LESOTHO: Tourists and their personal effects from points within South Africa to points within Lesotho through the RSA/Lesotho border at: (see border post list below); and/or tourists and their personal effects from points within Lesotho to points within South Africa through the Lesotho/RSA border at (see border post list below): South Africa/Lesotho:

Caledonspoort; Ficksburg Bridge/Maputsoe; Makhaleen Bridge; Maseru Bridge; Monantsa's Pass; Ongeluksnek; Peka Bridge; Qacha's Nek; Ramatseliso's Gate; Sani Pass; Sepapu's Gate; Bushman's Nek/Nkonkoana; Tele Bridge; Van Rooyen's Gate/Mafeteng. General Condition: Any tour conducted in terms of this permit and route description must start and/or end within the Republic of South Africa.

**O.P. 974181** (2) SITHOLE TJ I.N. 6206125116183 (3) Regions: Republic of South Africa/Mozambique (4) C/O BOKSBURG CROSS BORDER TAXI ASSOCIATION KIMAX BUILDING 69 MARKET STREET 1ST FLOOR 2 BOKSBURG 1460 (5) **New Permit** (6) 1 x 23 passenger Midi-Bus (7) Existing Route Text: Taxi Passengers and their personal effects from East Rand Mall Taxi Rank in Boksburg, onto the R21, onto the N12 pass Benoni, Springs, Delmas, and Ogies, onto the N4 pass Witbank, Middelburg, Belfast, Machadodorp, Waterval-Boven, Ngodwana, Nelspruit, Kaapmuiden, Malelane, Hectorspruit and Komatipoort to the RSA/Mozambique Border at Lebombo/Ressano Garcia Border Post, onto the EN4 pass Moamba Tollgate, Matola Tollgate and Maputo, onto the EN1 pass Macia, Xai-Xai, Inharrime, Maxixe, Massinga to Beira Taxi Rank in Mozambique. Return via the same route in reverse. Subject to the condition that on the forward journey passengers will be picked up from at East Rand Mall Taxi Rank in Boksburg and set down at Beira Taxi Rank in Mozambique and that on the return journey passengers may be picked up from Beira Taxi Rank in Mozambique and set down at East Rand Mall Taxi Rank in Boksburg. No intermediate passengers may be conveyed on the route.

#### APPLICATIONS CONCERNING OPERATING LICENCES

Particulars in respect of applications concerning operating licences and permits (as submitted to the respective Provincial Regulatory Entities/Operating Licensing Boards or the National Public Transport Regulator) indicating, firstly, the reference number, and then—

- (a) the name of the applicant;
- (b) the place where the applicant conducts his/her/its business or wishes to conduct such business, as well as his/her/its postal address;
- (c) the nature of the application, that is whether it is an application for-
  - (i) the granting of an operating licence;
  - (ii) the granting of additional authority;
  - (iii) the amendment of a route;
  - (iv) the amendment of a time-table;
  - (v) the amendment of tariffs;
  - (vi) the transfer of an operating licence or permit;
  - (vii) the change of the name of the undertaking concerned;
  - (viii) an additional vehicle with existing authorisation; or,
  - (ix) the conversion of a permit to an operating licence (conversion from radius/area based permit to route specific operating licence in case of a minibus taxi-type or scheduled service);

as well as, in the case of an application contemplated in (ii) to (ix)-

- (x) the number of the operating licence or permit concerned.
- (d) the number and type of the vehicle or vehicles, including the passenger carrying capacity of the vehicle or vehicles involved in the application;
- (e) the nature of the public transport or proposed public transport; and
- (f) the points between or the route or routes along or the area or areas within which the public transport is conducted or the proposed public transport is to be conducted,

where any of (a) to (f) above are applicable, are published below in terms of section 59 of the National Land Transport Act, 2009 (Act No. 5 of 2009).

In terms of regulation 17 (4) of the National Land Transport Regulations, 2009, written representations supporting or opposing these applications must be lodged by hand with, or sent by registered post, electronic mail (e-mail) or fax to, the Provincial Regulatory Entity/Operating Licensing Board concerned/Public Transport Regulatory Entity, in quadruplicate and lodged by hand with, or sent by registered post, e-mail or fax to, the applicant at his/her/its advertised address [see (b) above], in single copy, within 21 (twenty-one) days from the date of this publication.

## APPLICATIONS CONCERNING OPERATING LICENCES

Particulars in respect of applications concerning operating licences and permits (as submitted to the respective Provincial Regulatory Entities/Operating Licensing Boards or the National Public Transport Regulator) indicating, firstly, the reference number, and then—

- (a) the name of the applicant;
- (b) the place where the applicant conducts his/her/its business or wishes to conduct such business, as well as his/her/its postal address;
- (c) the nature of the application, that is whether it is an application for-
  - (i) the granting of an operating licence;
  - (ii) the granting of additional authority;
  - (iii) the amendment of a route;
  - (iv) the amendment of a time-table;
  - (v) the amendment of tariffs;
  - (vi) the transfer of an operating licence or permit;
  - (vii) the change of the name of the undertaking concerned;
  - (viii) an additional vehicle with existing authorisation; or,
  - (ix) the conversion of a permit to an operating licence (conversion from radius/area based permit to route specific operating licence in case of a minibus taxi-type or scheduled service);

as well as, in the case of an application contemplated in (ii) to (ix)-

- (x) the number of the operating licence or permit concerned.
- (d) the number and type of the vehicle or vehicles, including the passenger carrying capacity of the vehicle or vehicles involved in the application;
- (e) the nature of the public transport or proposed public transport; and
- (f) the points between or the route or routes along or the area or areas within which the public transport is conducted or the proposed public transport is to be conducted,

where any of (a) to (f) above are applicable, are published below in terms of section 59 of the National Land Transport Act, 2009 (Act No. 5 of 2009).

In terms of regulation 17 (4) of the National Land Transport Regulations, 2009, written representations supporting or opposing these applications must be lodged by hand with, or sent by registered post, electronic mail (e-mail) or fax to, the Provincial Regulatory Entity/Operating Licensing Board concerned/Public Transport Regulatory Entity, in quadruplicate and lodged by hand with, or sent by registered post, e-mail or fax to, the applicant at his/her/its advertised address [see (b) above], in single copy, within 21 (twenty-one) days from the date of this publication.

#### **EAST LONDON • OOS-LONDEN**

Address to which representations must be submitted: The Secretary, Local Road Transportation Board, Private Bag X9009, East London, 5200, and the respective applicant.

Adres waarheen vertoë gerig moet word: Die Sekretaris, Plaaslike Padvervoerraad, Privaat Sak X9009, Oos-Londen, 5200, en die betrokke applikant.

Full particulars in respect of each application are open to inspection at the Local Road Transportation Board's office.

Volle besonderhede ten opsigte van elke aansoek lê ter insae by die Plaaslike Padvervoerraad se kantoor.

G201805other

1

1) AOECALB149604 2) PM Pendu 5910155814085 4) not available New OL 6)	3) 17 Circle Road, Amalinda, EAST LONDON, 5247 5) 1 x 21 (Seating) Gazette Number: G201805 (20 Sep 2018)					
7.1.) Proposed List of Routes 7.1.1.) Charter service						
<ul> <li>7.1.1.7 Charlet Service</li> <li>7.1.1.1 East London (Origin), East London (Destination) - ecbrcadchar0005(31004U31004U00125825)The conveyence of persons and their personal effect on pre-arranged trips from East London to points situated within the Republic of South Africa and return with the same persons, subject to specified conditions.</li> </ul>						
1) AOECALB149689 2) MBUSO MBEBE 8003255660082 4) not available New OL 6)	<ul> <li>3) PO Box 1821, Idutywa, 5000</li> <li>5) 1 x 13 (Seating)</li> <li>Gazette Number: G201805 (20 Sep 2018)</li> </ul>					
<ul><li>7.1.) Proposed List of Routes</li><li>7.1.1.) Charter service</li></ul>						
7.1.1.1. Idutywa (Origin), Idutywa (Destination) - ecbrcadchar0015(31008B31008B00126497)The conveyence of persons and their personal effect on pre-arranged trip from Dutywa to points situated within the Republic of South Africa and return with the same persons, subject to specified conditions.						
1) AOECALB149691 2) SAMKELO MVUNDLELA 89061263080833) 57700 Mxina Street, Nompomelelo Beacon Bay, East London, 5241						
4) not available New OL 6)	5) 1 x 6 (Seating) Gazette Number: G201805 (20 Sep 2018)					
<ul><li>7.1.) Proposed List of Routes</li><li>7.1.1.) Charter service</li></ul>						
<ul> <li>7.1.1.1. East London (Origin), East London (Destination) - ecbro persons and their personal effect on pre-arranged trips Africa and return with the same persons, subject to spe</li> </ul>	from East London to points situated within the Republic of South					
1) AOECALB149708 2) M September 7103305486081 4) not available New OL 6)	<ul> <li>3) 71 Bongweni A/A, Ndabakazi, BUTTERWORTH, 4960</li> <li>5) 1 x 32 (Seating)</li> <li>Gazette Number: G201805 (20 Sep 2018)</li> </ul>					
<ul><li>7.1.) Proposed List of Routes</li><li>7.1.1.) Scheduled service</li></ul>						
<ul> <li>1.1.) Scheduled service</li> <li>1.1.1. Butterworth AA (Mnquma Rural) (Origin), Sebokeng (Vereeniging Rural) (Destination) -         ecbrcadbus0120(3202OR1205S810199713)Persons and their personal effects on a particular bus route from Butterworth         Bus Rank, join R68 to via Nqamakwe, along R409 to Tsomo, along R61 via Cofimvaba, join N6 via Queenstown and         Aliwal North, bypass Bloemfontein along the N1 via Kroonstad to Sebokeng Hostel, Vereeniging. Return along same         route in reverse direction.</li> </ul>						
<ol> <li>AOECALB150062 2) TOKOZANI BELENI 8406246259080</li> <li>not available New OL</li> <li>6)</li> </ol>	<ul> <li>3) 123 Sunnyside Road, Amalinda, East London, 5247</li> <li>5) 1 x 6 (Seating)</li> <li>Gazette Number: G201805 (20 Sep 2018)</li> </ul>					
7.1.) Proposed List of Routes 7.1.1.) Charter service						
7.1.1.1. East London (Origin), East London (Destination) - ecbrcadchar0005(31004U31004U00125825)The conveyence of persons and their personal effect on pre-arranged trips from East London to points situated within the Republic of South Africa and return with the same persons, subject to specified conditions.						
1) AOECALB150184 2) Fezile Ngobo 4908165708082	3) 523 NU 9, MDANTSANE, 5219 5) 1 x 60 (Seating)					
4) not available New OL	J) I X UU (Sealing)					

Gazette Number: G201805 (20 Sep 2018)

3) 4 Lobelia Place, Sunnyridge, East London, 5201

Gazette Number: G201805 (20 Sep 2018)

6)

7.1.) Proposed List of Routes

7.1.1.) Scheduled service

7.1.1.1. East London (East London) (Origin), Mdantsane (East London) (Stopping Point 1), King Williams Town (Stopping Point 2), Cape Central (Ebenezer / Hout Bay) (Destination) - ecbrcadbus0070(320AEU4200OG10149253)Persons and their personal effects on a particular bus route from Buffalo City Bus Rank, turn left into Buffalo Street, continue straight onto the Black Road and proceed to Mdantsane Bus Rank. Proceed along R54 to King Williams Town Bus Rank. Proceed, turning left to Wellington Street to the robot at Cathcart Street, proceed to the R63 turn-off, proceed via Alice, Somerset East and Pearston, join R75 to Graaff-Reinet, along N9 to Aberdeen, join R61 to Beaufort West, join N1 via Laingsburg, then along R300 (Kuils River Freeway), which becomes Cape Flats Freeway, then turn left into Stock Road to Joe Gqabi Bus Rank Terminus and return via the same route.

5) 1 x 13 (Seating)

1) AOECALB150227 2) N Mkhanzana 7407030449086 4) not available New OL

6)

7.1.) Proposed List of Routes

7.1.1.) Charter service

7.1.1.1. East London (Origin), East London (Destination) - ecbrcadchar0005(31004U31004U00125825)The conveyence of persons and their personal effect on pre-arranged trips from East London to points situated within the Republic of South Africa and return with the same persons, subject to specified conditions.

#### **EAST LONDON • OOS-LONDEN**

Address to which representations must be submitted: The Secretary, Local Road Transportation Board, Private Bag X9009, East London, 5200, and the respective applicant.

Adres waarheen vertoë gerig moet word: Die Sekretaris, Plaaslike Padvervoerraad, Privaat Sak X9009, Oos-Londen, 5200, en die betrokke applikant.

Full particulars in respect of each application are open to inspection at the Local Road Transportation Board's office.

Volle besonderhede ten opsigte van elke aansoek lê ter insae by die Plaaslike Padvervoerraad se kantoor.

## G201805taxi ANNEXURE BIKITA

- 1. King Williams Town (Origin), King Williams Town (Destination) ecbrcad198(31009P31009P00045028)From authorized King Williams Town Rank to any designated Taxi Stop/Rank within King Williams Town and return.
- King Williams Town (Origin), King Williams Town (Destination) ecbrcad199(31009P31009P00045029)From authorized King Williams Town Rank to Ndakana, Peelton, Skobeni, Rhamyiba, Luphondweni, Cwengcwe, Kwamxhalanga, Mxhalanga, Zinyoka, Kwanyande, Balazi, Ethembeni, Liefeld, Nkqantosi, Debe Nek, Gubevu, Bulembu, Kwaqwele, Mamata, Handasi, Masingata, Pirrie, Modaka, Zigodlo, Bonke, Godidi, Kwajubisa, Zimbaba, Mtyolo, Kwalini, Rhayi, Noncampa, Gwaba, Gxwalane, Bhele, Qaga, Masele, Qugqwala, Tyata, Kalana, Tamarha, Dolomba, Zalarha, Mtati, Dubu, Zwelitsha, Machibini, Mimosa Park, Welcome Wood, Gwili-Gwili, Qongqotha, Gwethu, Twecu, Mlakalaka, Phakamisa, Breidbach, Mount Coke and Ndileka return.
- King Williams Town (Origin), Berlin (East London) (Destination) ecbrcad200(31009P3204K500045030)From authorized King Williams Town Rank, along N2 to Berlin Rank and return.
- King Williams Town (Origin), Border Technikon (East London) (Destination) ecbrcad201(31009P320AFK00045031)From authorized King Williams Town Rank, along N2 to Border Technikon, Berlin and return.
- King Williams Town (Origin), Mdantsane (East London) (Destination) ecbrcad203(31009P3204IW00045033)From authorized King Williams Town Rank, along R102 to authorized Mdantsane Rank and return.
- King Williams Town (Origin), East London Taxi Rank (Destination) ecbrcad204(31009P30012M00045034)From authorized King Williams Town Rank along N2 to authorized East London Rank and return.
- 7. King Williams Town (Origin), Bisho (Destination) ecbrcad206(31009P3100NQ00045037)From authorized King Williams Town Rank, along Maitland Road into R63 to authorized Bisho Rank and return.
- King Williams Town (Origin), Stutterheim (Destination) ecbrcad210(31009P3100KA10045042)From authorized King Williams Town Rank, along R346 to join N6, continue to authorized Stutterheim Rank and return.
- King Williams Town (Origin), Whittlesea/Sada (Destination) ecbrcad211(31009P3100MO10045044)From authorized King Williams Town Rank, along R346 to join N6, continue via Stutterheim and Cathcart, turn left into R345 to authorized Whittlesea Rank and return.
- King Williams Town (Origin), Queenstown Taxi Rank (Destination) ecbrcad213(31009P30012K10045046)From authorized King Williams Town Rank, along R346 to join N6, continue via Stutterheim and Cathcart to authorized Queenstown Rank and return.
- 11. King Williams Town (Origin), Queenstown Taxi Rank (Destination) ecbrcad214(31009P30012K10045048)From authorized King Williams Town Rank, along R346 to join N6, continue via Stutterheim and Cathcart, turn left into R345 to Whittlesea, along R67 to authorized Queenstown Rank and return.
- 12. King Williams Town (Origin), Butterworth (Destination) ecbrcad215(31009P31002F10045049)From authorized King Williams Town Rank, along R63 to Komga, along N2 to authorized Butterworth Rank and return.
- King Williams Town (Origin), Keiskammahoek (Amahlati Rural) (Destination) ecbrcad216(31009P3203WN10045050)From authorized King Williams Town Rank, along R63, turn off to authorized Keiskammahoek Rank and return.
- 14. King Williams Town (Origin), Alice (Destination) ecbrcad217(31009P31000B10045051)From authorized King Williams Town Rank, along R63 to authorized Alice Rank and return.
- King Williams Town (Origin), Middeldrift (Middeldrift) (Destination) ecbrcad219(31009P3204EF10045053)From authorized King Williams Town Rank, along R63 to Middledrift and return.
- King Williams Town (Origin), Peddie (Destination) ecbrcad220(31009P3100GP10045055)From authorized King Williams Town Rank, along N2 to authorized Peddie Rank and return.
- 17. King Williams Town (Origin), Port Elizabeth (Destination) ecbrcad222(31009P3100NP10045057)From authorized King Williams Town Rank, along N2 via Grahamstown to authorized Port Elizabeth Rank and return.
- King Williams Town (Origin), Cape Town Taxi Rank(Cape Town) (Destination) ecbrcad223(31009P4000WB10045058)From authorized King Williams Town Rank, along N2 via Port Elizabeth, George, Riversdale and Somerset West to authorized Cape Town Rank and return.
- King Williams Town (Origin), Cape Town Taxi Rank(Cape Town) (Destination) ecbrcad224(31009P4000WB10045059)From authorized King Williams Town Rank, join R63, continue along R63 via Fort Beaufort, Cookhouse and Somerset East to N9, along N9 to Aberdeen, along R61 to Beaufort West, along N1 through Laingsburg and Paarl to authorized Cape Town Rank and return.
- King Williams Town (Origin), Welkom (Destination) ecbrcad226(31009P7100MF10045061)From authorized King Williams Town Rank, along R346 to join N6, along the N6 to Bloemfontein, join R30 to authorized Welkom Rank and return.
- 21. King Williams Town (Origin), Carletonville (Destination) ecbrcad228(31009P11002P10045063)From authorized King Williams Town Rank, along R346 to join N6, along the N6 to Bloemfontein, join R30 to Klerksdorp, join N12 to

Potchefstroom, turn right to authorized Carletonville Rank and return.

- 22. King Williams Town (Origin), Johannesburg Taxi Rank (Destination) ecbrcad231(31009P1000Z310045066)From authorized King Williams Town Rank, along R346 to join N6, along the N6 to Bloemfontein, join R30 to Klerksdorp, join N12 to Potchefstroom, turn right to Carletonville, then right to authorized Johannesburg Rank and return.
- 23. King Williams Town (Origin), Johannesburg Taxi Rank (Destination) ecbrcad233(31009P1000Z310045068)From authorized King Williams Town Rank, along R346 to Stutterheim, along N6 to Bloemfontein, join N1 via Kroonstad to authorized Johannesburg Rank and return.
- 24. King Williams Town (Origin), Durban Taxi Rank (Destination) ecbrcad237(31009P20018410045072)From authorized King Williams Town Rank, along R63 via Komga to join N2, along N2 authorized Durban Rank and return.
- 25. King Williams Town (Origin), Secunda (Highveld Ridge) (Destination) ecbrcad229(31009P12059J10047709)From authorized King Williams Town Rank, along R346 to join N6, along the N6 to Bloemfontein, join R30 to Klerksdorp, join N12 to Potchefstroom, turn right to Carletonville and Johannesburg, join N3 to authorized Secunda Rank and return.
- 26. King Williams Town Taxi Rank (Origin), Standerton NU (Lekwa Rural) (Destination) ecbrcad580(30012U8203DL10148567)From authorized King William's Town along R346 towards Stutterheim, join N6 towards Queenstown, Jamestown, Alwal North, Rouxville turn right towards Zastron, Wepennar, turn right towards Hobhouse, turn right towards Ladybrandt, Forriesburg, Chlocolan, Bethlehem, join N3 towards Wadden, Vrede, Standarton to Secunda authorised rank and return the same direction (off-loading without loading en route both directions).
- 1) AOECALB149844 2) Mncedisi Mazinyo 8109065492085 3) 1213 Zone 6, Zwelitsha, 5608 Bisho King Taxi Association 4) New OL 5) 1 x 13 (Seating) 6) Gazette Number: G201805
- 7.1.) Proposed List of Routes ANNEXURE BIKITA

7.1.1.) Minibus taxi-type service

1) AOECALB150173 2) MTHETHO MAKAPELA 79070955720863) 305 ZONE 2, ZWELITSHA, 5608 Bisho King Taxi Association 4) New OL 5) 1 x 13 (Seating) 6) Bisho King Taxi Association Box 2035, King Williams Town, 5600 Gazette Number: G201805 7.1.) Proposed List of Routes – ANNEXURE BIKITA

7.1.1.) Minibus taxi-type service

1) AOECALB150071 2) LEONARD LWAZI SIXOLO 6609125347080 3) 261 BAVUMA STREET, GINSBERG, KING WILLIAM'S TOWN, 5601 Bisho King Taxi Association 4) New OL 5) 1 x 13 (Seating) 6) Gazette Number: G201805 7.1.) Proposed List of Routes – ANNEXURE BIKITA

7.1.1.) Minibus taxi-type service

1) AOECALB150156 2) FUNDILE NAKUPI 8608185493089 3) P.O. BOX 1656, KING WILLIAM'S TOWN, 5600 Bisho King Taxi Association 4) New OL 5) 1 x 15 (Seating) 6) Bisho King Taxi Association Box 2035, King Williams Town, 5600 Gazette Number: G201805 7.1.) Proposed List of Routes – ANNEXURE BIKITA

7.1.1.) Minibus taxi-type service

1) AOECALB150216 2) ZANOXOLO BEN MALO 8011225419083) P.O. BOX 3187, KING WILLIAM'S TOWN, 5605 Bisho King Taxi Association 4) New OL 5) 1 x 15 (Seating) 6) Gazette Number: G201805 7.1.) Proposed List of Routes

7.1.1.) Minibus taxi-type service

## ANNEXURE BTTA

- Butterworth (Origin), Siwalala Taxi Rank (Destination) ecbrcad098(31002F30014I10044839)From authorized 1. Butterworth Rank, along N2 to authorized Umtata Rank and return.
- 2. Butterworth (Origin), Ngqeleni (Destination) - ecbrcad099(31002F3100F710044840)From authorized Butterworth Rank, along N2 to Umtata, along R61, turn right to Ngqeleni and return.
- Butterworth (Origin), Ngamakwe (Destination) ecbrcad094(31002F3100FQ00044831)From authorized Butterworth 3. Rank, along N2, join R409 to Nqamakwe and return.
- Butterworth (Origin), Mazeppa Bay (Destination) ecbrcad095(31002F3100NR00044836)From authorized Butterworth 4. Rank, along N2, turn right at Ibika Junction via Tafalofefe to Mazeppa Bay and return.
- Butterworth (Origin), Durban Taxi Rank (Destination) ecbrcad0928(31002F20018410207953)From Butterworth taxi rank 5. via Idutywa join N2 proceed to Umtata drop and pickup, Tsolo, Qumbu, Mt. Frere drop and pickup, proceed to Mt Ayliff, Kokstad, drop and pickup, proceed to Harding, PortSherpstone, drop and pickup or along R61 via Port St. Johns,Lusikisiki, Flagstaff, Bizana,drop and pickup proceed to Port Edward, or along R56 via Umzimkhulu, Ixopo, Richmond, drop and pickup, proceed to Pietermaritzburg, drop and pickup, join N3 to Durban and return on the same route
- Butterworth (Origin), Johannesburg Taxi Rank (Destination) ecbrcad0929(31002F1000Z310207956)From Butterworth 6. taxi rank via Idutywa join R408 towards Engcobo join R61 via Cofimvaba, Queenstown drop and pickup proceed to N6 via Jamestown, aliwal North, drop and pickup proceed to Rouxville, Smithfield, Reddensburg, Bloemfonterin drop and pickup join N1 via Kroonstad or join R30 via Bramfort, Theunissen, Virginia, Welkom, drop and pickup proceed to
- Odendaalsrus,Bothaville, Orkney, Klerksdorp drop and pickup proceed to Ventersdorp drop and pickup proceed to Derby, 7. Rustenballing, drop and pickup proceed to join R510 towards Northham join N12 Potchstroom take R26 via Zastron, Wepener, Hobhouse, join N8 towards LadyBrand via Bethlehem join N8 towards Ladybrand, via Bethlehem join R417

towards Warden along N3 join R103 towards Vrede join R546 via Standerton, Secunda join N17 or along N2 via Umtata, Mt.Frere, Kokstad, join R617 via Franklin, Underberg, Bulweni join N3 via Howick, Mooi Rver, Escourt, Van Reneen, Harrismith, Warden, villiers, or joinR393 towards Elliot via Barkly east alon R58 turn off R392 towards Sterkspruit join R726 towards Sterkspruit join N5 via Winburg, Senekal to Johannesburg and return on the same route.

- Butterworth (Origin), Kentani (Destination) ecbrcad093(31002F31009G00044830)From authorized Butterworth Rank, along unmarked road to Kentani Rank and return.
- 9. Butterworth (Origin), Tsomo (Destination) ecbrcad100(31002F3100L210044842)From authorized Butterworth Rank, along N2, join R409 via Nqamakwe to Tsomo and return.
- 10. Butterworth (Origin), Engcobo (Destination) ecbrcad101(31002F31005D10044843)From Butterworth Rank, along N2, right along R409 via Ngqamakwe, Tsomo, join R61 to Engcobo and return.
- 11. Butterworth (Origin), King Williams Town Taxi Rank (Destination) ecbrcad103(31002F30012U10044846)From authorized Butterworth Rank, along N2 to Komga, along R63 via Kei Road to authorized King Williams Town Rank and return.
- 12. Butterworth (Origin), East London Taxi Rank (Destination) ecbrcad104(31002F30012M10044848)From authorized Butterworth Rank, along N2, join Northeast Expressway to authorized East London Rank and return.
- 13. Butterworth (Origin), Port Elizabeth (Destination) ecbrcad105(31002F3100NP10044850)From authorized Butterworth Rank, along N2 to East London, join R72 via Port Alfred, join N2 to authorized Port Elizabeth Rank and return.
- 14. Butterworth (Origin), Port Elizabeth (Destination) ecbrcad106(31002F3100NP10044851)From authorized Butterworth Rank, along N2 to Komga, join R63 to King Williams Town, join N2 to authorized Port Elizabeth Rank and return.
- Butterworth (Origin), Graaff-Reinet (Destination) ecbrcad107(31002F31006B10044853)From authorized Butterworth Rank, along N2 to Komga, join R63 via King Williams Town Somerset East, join R75 to N9, along N9 to authorized Graaff-Reinet Rank and return.
- Butterworth (Origin), Cape Town Taxi Rank(Cape Town) (Destination) ecbrcad108(31002F4000WB10044854)From authorized Butterworth Rank, along N2 to East London, join R72 via Port Alfred, join N2 via Port Elizabeth and Somerset West to authorized Cape Town Rank and return.
- 17. Butterworth (Origin), Cape Town Taxi Rank(Cape Town) (Destination) ecbrcad109(31002F4000WB10044855)From authorized Butterworth Rank, along N2 to Komga, join R63 via King Williams Town and Somerset East, join R75 to N9, along N9 to Aberdeen, along R61 to Beaufort West, along N1 through Laingsburg and Paarl to authorized Cape Town Rank and return.
- Butterworth (Origin), Bloemfontein (Destination) ecbrcad110(31002F71001G10044856)From Butterworth Rank, along N2, right along R409 via Nqamakwe, join R61 to Engcobo, along R50 to Elliot, along R58 via Barkly East, right along R392, R393, then R726 via Zastron, join R26 and R702 via Dewetsdorp to authorized Bloemfontein Rank and return.
- Butterworth (Origin), Johannesburg Taxi Rank (Destination) ecbrcad114(31002F1000Z310044864)From authorized Butterworth Rank, join R409 via Nqamakwe to R61, along R61, join N6 via Queenstown, join N1 bypassing Bloemfontein via Kroonstad to authorized Johannesburg Rank and return.
- 20. Butterworth (Origin), Johannesburg Taxi Rank (Destination) ecbrcad115(31002F1000Z310044866)From authorized Butterworth Rank, join R409 via Nqamakwe to R61, along R61, join N6 to Bloemfontein, join R30 to Klerksdorp, join N12 to Potchefstroom, turn right to Carletonville, then right to authorized Johannesburg Rank and return.
- Butterworth (Origin), Johannesburg Taxi Rank (Destination) ecbrcad116(31002F1000Z310044872)From authorized Butterworth Rank, along N2 through Mount Frere, join R56 to Kokstad, then along R617 via Franklin and Edendale towards Pietermaritzburg, join N3 via Howick, join R34, then R26 via Frankfort to Heilbron, along R57 via Sasolburg to authorized Johannesburg Rank and return.
- 22. Butterworth (Origin), Port St. Johns (Destination) ecbrcad117(31002F3100NS10044878)From authorized Butterworth Rank, along N2 to Umtata, along R61 to Libode and Port St Johns and return.
- 23. Butterworth (Origin), Durban Taxi Rank (Destination) ecbrcad118(31002F20018410044879)From authorized Butterworth Rank, along N2 to authorized Durban Rank and return.
- Butterworth (Origin), Durban Taxi Rank (Destination) ecbrcad119(31002F20018410044881)From authorized Butterworth Rank, along N2 through Mount Frere, join R56 to Kokstad, turn back to N2, join R56 via Umzimkulu and Richmond to Pietermaritzburg, join N3 to authorized Durban Rank and return.
- Butterworth (Origin), Mnquma Rural (Destination) ecbrcad092a(31002F3100DZ00162693)From authorized Butterworth Rank to Locations within 15 km, as well as to Msobomvu, Cuba, Ibika, Ndabakazi, Mission Location and Zagwityi and return.
- 26. Butterworth (Origin), Cape Town Taxi Rank(Cape Town) (Destination) ecbrcad0924(31002F4000WB10201454)From Butterworth Taxi Rank join N2 via East London, join R72 via Port Alfred, Alendria, or take R63 via Komga, Bisho, King William's Town, Peddie, Grahamstown, Port Elizabeth, Humansdorp, Plettenbergbay, Knysna, Wilderness, George, Mosselbay, Albertina, Riversdale, Heidelberg, Swellendam, Riversonderend, Caledon, Botrivier, Grabouw, Strand, Somerset West, Khayelitsha, or via Hermanus along R320 or along N2 join R60 via Ashton, Robertson, Worcester, or along R43 via Villersdorp, or towards Alice, Fort Beautfort, Adelaide, Bedford, Cookhouse, Somerset East, Pearston, Graaff-Reinet, join N9 towards Aberdeen, join R61 via Beaufort West, join N1 via Laingsburg, Touws River, Worcester, Paarl, Bellville, or towards Ndabakazi Junction, join R409 via Ngqamakwe, Tsomo, join R61 via Queenstown, Tarkastad,

Cradock, join N10 take R61 and join N9 towards Graaff-Reinet to Cape Town and return either way on the same route.

- 27. Butterworth (Origin), Durban Taxi Rank (Destination) ecbrcad0925(31002F20018410201455)From Butterworth Taxi Rank via Idutywa join N2 via Mthatha, Tsolo, Qumbu, Mount Frere, Mount Ayliff, Kokstad, Harding, Port Shepstone, or along R61 via Port st Johns, Lusikisiki, Flagstaff, Bizana, Port Edward, or along R56 via UMzimkhulu, Ixopo, Richmond, Pietermaritzburg, join N3 to Durban and return either way on the same route.
- 28. Butterworth (Origin), Johannesburg Taxi Rank (Destination) ecbrcad0926(31002F1000Z310201456)From Butterworth Taxi Rank via Idutywa, join R408 towards Ngcobo, join R61 via Cofimvaba, Queenstown, join N6 via Jamestown, Aliwal North, Rouxville, Smithfield, Reddersburg, Bloemfontein, join N1 via Kroonstad, or join R30 via Braamfort, Theunissen, Virginia, Welkom, Odendaalsrus, Bothaville, Orkney, Klerksdorp, Ventersdorp, Derby, Rustenburg, join R510 towards, Northam, join N12 or via Potchefstroom, take R26 via Zastron, Wepener, Hobhouse, join N8 towards Ladybrand, via Bethlehem, join R714 towards Warden, along N3 join R103 towards Vrede, join R546 via Standerton, Secunda, join N17 or along N2 via Mthatha, Mount Frere, Kokstad, join R617 via Franklin, Underberg, Bulwer, join N3 via Howick, Mooi River, Escourt, Van Renen, Harrismith, Warden, Villiers, or join R393 towards Elliot, via Barkly East, Along R58 turn off R392 towards Sterkspruit, join R726 towards N1 join N5 via Winburg, Senekal to Johannesburg and return either on the same route.
- 29. Butterworth (Origin), Bellville taxi rank (Destination) ecbrcad0927(31002F4000S610207952)From Butterworth taxi rank join N2 via East London drop and pickup, proceed and join R72 via Port Alfred drop and pickup proceed to Alexandria or take R63 via Komga,Bisho,KingWilliamstown, Peddie, Grahamstown, drop and pickup proceed to Port Elizabeth drop and pickup proceed to Humansdorp, Plettenburgbay drop and pickup proceed to Knysna, Wilderness, George drop and pickup,Mosselbay drop and pickup proceed to Albertina, Riversondered,Caledon,Botrivier, Grabowdrp[ amd [ocli [rpceed to Strand ,Somerset West,Khayelitsha drop and pickup via Hermanus along R320 or along N2 join R60 via Ashton,Robertson,Worcester, or alongR43 via Villiersdorp, or towards Alice, FortBeaufort,Adelaide Bedford, Cookhouse, Somerset East, drop and pickup proceed to Pearson,GraafReinet drop and pickup,proceed or join N9 towards Aberdeen, join R61 via Beaufort West, join N1 via Lainsburg, TouwsRiver, Worcester, Paarl drop and pickup, proceed to Belville drop and pickup and return on the same route

1) AOECALB149717 2) ZA NTONZIMA 6206165959088 3) 1326 Mchubakazi Township, BUTTERWORTH, 4960 Butterworth Taxi Association 4) New OL 5) 1 x 15 (Seating) 6) Gazette Number: G201805

7.1.) Proposed List of Routes – ANNEXURE BTTA

7.1.1.) Minibus taxi-type service

1) AOECALB149596 2) Andile Mabija 7210245465081 3) 448 Msobomvu Township, Butterworth, 4960 Butterworth Taxi Association

- 4) New OL 5) 1 x 6 (Seating) 6) Gazette Number: G201805 7.1.) Proposed List of Routes – ANNEXURE BTTA
- 7.1.1.) Minibus taxi-type service

1) AOECALB149999 2) DAVID NABO MATANGA 75022562340837) 223 Tbika T/ship, BUTTERWORTH, 4960 Butterworth Taxi Association 4) New OL 5) 1 x 15 (Seating) 6) Butterworth Taxi Association Box 190, Butterworth, 4960 Gazette Number: G201805 7.1.) Proposed List of Routes – ANNEXURE BTTA

7.1.1.) Minibus taxi-type service

1) AOECALB150000 2) DAVID NABO MATANGA 75022562340837) 223 Tbika T/ship, BUTTERWORTH, 4960 Butterworth Taxi Association 4) New OL 5) 1 x 13 (Seating) 6) Butterworth Taxi Association Box 190, Butterworth, 4960 Gazette Number: G201805 7.1.) Proposed List of Routes – ANNEXURE BTTA

7.1.1.) Minibus taxi-type service

1) AOECALB150001 2) DAVID NABO MATANGA 75022562340837) 223 Tbika T/ship, BUTTERWORTH, 4960 Butterworth Taxi Association 4) New OL 5) 1 x 14 (Seating) 6) Butterworth Taxi Association Box 190, Butterworth, 4960 Gazette Number: G201805 7.1.) Proposed List of Routes – ANNEXURE BTTA

7.1.1.) Minibus taxi-type service

1) AOECALB150083 2) NOBUHLE TANA 7405061273086 3) NO. 81 ZITULELE TOWNSHIP, BUTTERWORTH, 4960 Butterworth Taxi Association 4) New OL 5) 1 x 15 (Seating) 6) Butterworth Taxi Association Box 190, Butterworth, 4960 Gazette Number: G201805 7.1.) Proposed List of Routes – ANNEXURE BTTA 7.1.2 Proposed List of Routes – ANNEXURE BTTA

7.1.1.) Minibus taxi-type service

1) AOECALB150215 2) G Mathole 7001036918085 3) 2530 Cuba Township, BUTTERWORTH, 4960 Butterworth Taxi Association 4) New OL 5) 1 x 15 (Seating) 6) Gazette Number: G201805

7.1.) Proposed List of Routes - ANNEXURE BTTA

7.1.1.) Minibus taxi-type service

### **ANNEXURE DIDITA**

- King Williams Town (Origin), Secunda (Highveld Ridge) (Destination) ecbrcad229(31009P12059J10047709)From authorized King Williams Town Rank, along R346 to join N6, along the N6 to Bloemfontein, join R30 to Klerksdorp, join N12 to Potchefstroom, turn right to Carletonville and Johannesburg, join N3 to authorized Secunda Rank and return.
- Bisho (Origin), Mdantsane (East London) (Destination) ecbrcad083(3100NQ3204IW00044809)From authorized Bisho Rank, along N2 and R102 to authorized Mdantsane Rank and return.
- Bisho (Origin), Berlin (East London) (Destination) ecbrcad084(3100NQ3204K500044810)From authorized Bisho Rank, along N2 to authorized Berlin Rank and return.

- 4. Bisho (Origin), Border Technikon (Buffalo City Rural) (Destination) ecbrcad085(3100NQ3204KD00044812)From authorized Bisho Rank, along N2 to Border Technikon, Berlin and return.
- Dimbaza (Buffalo City Rural) (Origin), Dimbaza (Buffalo City Rural) (Destination) ecbrcad120(3203T43203T400044882)From authorized Dimbaza Rank to any designated Taxi Stop/Rank within Dimbaza and return.
- 6. Dimbaza (Buffalo City Rural) (Origin), King Williams Town (Destination) ecbrcad121(3203T431009P00044883)From authorized Dimbaza Rank, along R63 to authorized King Williams Town Rank and return.
- 7. King Williams Town (Origin), Bethlehem (Destination) ecbrcad230(31009P71001B10047726)From authorised King William's Rank, along R346 to join N6, along N6 to Rouxville along R26 via Wepener and Bethlehem to 57, along 57 via Heilbron to authorised Secunda rank and return.
- 8. Dimbaza (Buffalo City Rural) (Origin), Buffalo City Rural (Destination) ecbrcad122a(3203T431002A00162703)From authorized Dimbaza Rank, along R63 to Zihlaleni and return.
- 9. King Williams Town (Origin), King Williams Town (Destination) ecbrcad198(31009P31009P00045028)From authorized King Williams Town Rank to any designated Taxi Stop/Rank within King Williams Town and return.
- 10. King Williams Town (Origin), King Williams Town (Destination) ecbrcad199(31009P31009P00045029)From authorized King Williams Town Rank to Ndakana, Peelton, Skobeni, Rhamyiba, Luphondweni, Cwengcwe, Kwamxhalanga, Mxhalanga, Zinyoka, Kwanyande, Balazi, Ethembeni, Liefeld, Nkqantosi, Debe Nek, Gubevu, Bulembu, Kwaqwele, Mamata, Handasi, Masingata, Pirrie, Modaka, Zigodlo, Bonke, Godidi, Kwajubisa, Zimbaba, Mtyolo, Kwalini, Rhayi, Noncampa, Gwaba, Gxwalane, Bhele, Qaga, Masele, Qugqwala, Tyata, Kalana, Tamarha, Dolomba, Zalarha, Mtati, Dubu, Zwelitsha, Machibini, Mimosa Park, Welcome Wood, Gwili-Gwili, Qongqotha, Gwethu, Twecu, Mlakalaka, Phakamisa, Breidbach, Mount Coke and Ndileka return.
- 11. King Williams Town (Origin), Berlin (East London) (Destination) ecbrcad200(31009P3204K500045030)From authorized King Williams Town Rank, along N2 to Berlin Rank and return.
- King Williams Town (Origin), Border Technikon (East London) (Destination) ecbrcad201(31009P320AFK00045031)From authorized King Williams Town Rank, along N2 to Border Technikon, Berlin and return.
- 13. King Williams Town (Origin), Mdantsane (East London) (Destination) ecbrcad203(31009P3204IW00045033)From authorized King Williams Town Rank, along R102 to authorized Mdantsane Rank and return.
- 14. King Williams Town (Origin), East London Taxi Rank (Destination) ecbrcad204(31009P30012M00045034)From authorized King Williams Town Rank along N2 to authorized East London Rank and return.
- 15. King Williams Town (Origin), East London Taxi Rank (Destination) ecbrcad205(31009P30012M00045035)From authorized King Williams Town Rank, along N2 to Berlin, then proceed along N2 to authorized East London Rank and return.
- 16. King Williams Town (Origin), Bisho (Destination) ecbrcad206(31009P3100NQ00045037)From authorized King Williams Town Rank, along Maitland Road into R63 to authorized Bisho Rank and return.
- 17. King Williams Town (Origin), Stutterheim (Destination) ecbrcad210(31009P3100KA10045042)From authorized King Williams Town Rank, along R346 to join N6, continue to authorized Stutterheim Rank and return.
- King Williams Town (Origin), Whittlesea/Sada (Destination) ecbrcad211(31009P3100MO10045044)From authorized King Williams Town Rank, along R346 to join N6, continue via Stutterheim and Cathcart, turn left into R345 to authorized Whittlesea Rank and return.
- King Williams Town (Origin), Queenstown Taxi Rank (Destination) ecbrcad213(31009P30012K10045046)From authorized King Williams Town Rank, along R346 to join N6, continue via Stutterheim and Cathcart to authorized Queenstown Rank and return.
- King Williams Town (Origin), Queenstown Taxi Rank (Destination) ecbrcad214(31009P30012K10045048)From authorized King Williams Town Rank, along R346 to join N6, continue via Stutterheim and Cathcart, turn left into R345 to Whittlesea, along R67 to authorized Queenstown Rank and return.
- 21. King Williams Town (Origin), Butterworth (Destination) ecbrcad215(31009P31002F10045049)From authorized King Williams Town Rank, along R63 to Komga, along N2 to authorized Butterworth Rank and return.
- King Williams Town (Origin), Keiskammahoek (Amahlati Rural) (Destination) ecbrcad216(31009P3203WN10045050)From authorized King Williams Town Rank, along R63, turn off to authorized Keiskammahoek Rank and return.
- 23. King Williams Town (Origin), Alice (Destination) ecbrcad217(31009P31000B10045051)From authorized King Williams Town Rank, along R63 to authorized Alice Rank and return.
- King Williams Town (Origin), Middeldrift (Middeldrift) (Destination) ecbrcad219(31009P3204EF10045053)From authorized King Williams Town Rank, along R63 to Middledrift and return.
- King Williams Town (Origin), Peddie (Destination) ecbrcad220(31009P3100GP10045055)From authorized King Williams Town Rank, along N2 to authorized Peddie Rank and return.

- King Williams Town (Origin), Grahamstown (Destination) ecbrcad221(31009P31006E10045056)From authorized King Williams Town Rank, along N2 via Peddie to authorized Grahamstown Rank and return.
- 27. King Williams Town (Origin), Port Elizabeth (Destination) ecbrcad222(31009P3100NP10045057)From authorized King Williams Town Rank, along N2 via Grahamstown to authorized Port Elizabeth Rank and return.
- King Williams Town (Origin), Cape Town Taxi Rank(Cape Town) (Destination) ecbrcad223(31009P4000WB10045058)From authorized King Williams Town Rank, along N2 via Port Elizabeth, George, Riversdale and Somerset West to authorized Cape Town Rank and return.
- 29. King Williams Town (Origin), Cape Town Taxi Rank(Cape Town) (Destination) ecbrcad224(31009P4000WB10045059)From authorized King Williams Town Rank, join R63, continue along R63 via Fort Beaufort, Cookhouse and Somerset East to N9, along N9 to Aberdeen, along R61 to Beaufort West, along N1 through Laingsburg and Paarl to authorized Cape Town Rank and return.
- King Williams Town (Origin), Welkom (Destination) ecbrcad226(31009P7100MF10045061)From authorized King Williams Town Rank, along R346 to join N6, along the N6 to Bloemfontein, join R30 to authorized Welkom Rank and return.
- 31. King Williams Town (Origin), Johannesburg Taxi Rank (Destination) ecbrcad231(31009P1000Z310045066)From authorized King Williams Town Rank, along R346 to join N6, along the N6 to Bloemfontein, join R30 to Klerksdorp, join N12 to Potchefstroom, turn right to Carletonville, then right to authorized Johannesburg Rank and return.
- 32. King Williams Town (Origin), Johannesburg Taxi Rank (Destination) ecbrcad232(31009P1000Z310045067)From authorized King Williams Town Rank, along R346 to join N6, along the N6 to Rouxville, along R26 via Bethlehem, Vanderbijlpark and Vereeniging to authorized Johannesburg Rank and return.
- 33. King Williams Town (Origin), Johannesburg Taxi Rank (Destination) ecbrcad233(31009P1000Z310045068)From authorized King Williams Town Rank, along R346 to Stutterheim, along N6 to Bloemfontein, join N1 via Kroonstad to authorized Johannesburg Rank and return.
- 34. King Williams Town (Origin), Siwalala Taxi Rank (Destination) ecbrcad236(31009P30014I10045071)From authorized King Williams Town Rank, along R63 via Komga to join N2, along N2 authorized Umtata Rank and return.
- 35. King Williams Town (Origin), Durban Taxi Rank (Destination) ecbrcad237(31009P20018410045072)From authorized King Williams Town Rank, along R63 via Komga to join N2, along N2 authorized Durban Rank and return.

1) AOECALB149964 2) NT SONDLO 7011240874081 3) 6857 Pola park, DIMBAZA, 5671 Dimbaza and Districts Taxi Association

4) LECOLBEC9782 Transfer of OL 5) 1 x 14 (Seating) 6) Gazette Number: G201805 7.1.) Proposed List of Routes – AS PER EXISTING ROUTES - DIDITA

7.1.1) Proposed List of Roules – AS PER EXI-7.1.1.) Minibus taxi-type service

1) AOECALB149956 2) SN KLAAS 6708165676083 3) 1026, DIMBAZA, KING WILLIAMS TOWN, 5671 Dimbaza and Districts Taxi Association 4) New OL 5) 1 x 15 (Seating) 6) Gazette Number: G201805

7.1.) Proposed List of Routes - ANNEXURE DIDITA

7.1.1.) Minibus taxi-type service

1) AOECALB150161 2) THEMBILE MBANGCOLO 5512126019081 3) PIRIE MISSION, P.O BOX 1138, KING WILLIAM'S TOWN, 5600 Dimbaza and Districts Taxi Association 4) New OL 5) 1 x 13 (Seating) 6) Dimbaza and Districts Taxi Association P.O. Box 212, Kwa-DIMBAZA, KING WILLIAM'S TOWN, 5671 Gazette Number: G201805 7.1.) Proposed List of Routes – ANNEXURE DIDITA

7.1.1.) Minibus taxi-type service

1) AOECALB150240 2) NW Mnyaka 6301315596086 3) P.O. Box 213, Dimbaza, 5671 Dimbaza and Districts Taxi Association 4) LECALB64453 Additional Authority 5) 1 x 21 (Seating) 6) Dimbaza and Districts Taxi Association P.O. Box 212, Kwa-DIMBAZA, KING WILLIAM'S TOWN, 5671 Gazette Number: G201805

7.1.) Proposed List of Routes – ANNEXURE DIDITA

7.1.1.) Minibus taxi-type service

7.2.) Current List of Routes

7.2.1.) Minibus taxi-type service

King Williams Town (Origin), Durban Taxi Rank (Destination) - ecbrcad237(31009P20018410045072)From authorized King Williams Town Rank, along R63 via Komga to join N2, along N2 authorized Durban Rank and return.

7.2.1.1. King Williams Town (Origin), Grahamstown (Destination) - ecbrcad221(31009P31006E10045056)From authorized King Williams Town Rank, along N2 via Peddie to authorized Grahamstown Rank and return.

7.2.1.2. King Williams Town (Origin), Johannesburg Taxi Rank (Destination) - ecbrcad231(31009P1000Z310045066)From authorized King Williams Town Rank, along R346 to join N6, along the N6 to Bloemfontein, join R30 to Klerksdorp, join N12 to Potchefstroom, turn right to Carletonville, then right to authorized Johannesburg Rank and return.

7.2.1.3. King Williams Town (Origin), Johannesburg Taxi Rank (Destination) - ecbrcad232(31009P1000Z310045067)From authorized King Williams Town Rank, along R346 to join N6, along the N6 to Rouxville, along R26 via Bethlehem, Vanderbijlpark and Vereeniging to authorized Johannesburg Rank and return.

7.2.1.4. King Williams Town (Origin), Johannesburg Taxi Rank (Destination) - ecbrcad233(31009P1000Z310045068)From authorized King Williams Town Rank, along R346 to Stutterheim, along N6 to Bloemfontein, join N1 via Kroonstad to authorized Johannesburg Rank and return.

7.2.1.5. King Williams Town (Origin), Welkom (Destination) - ecbrcad226(31009P7100MF10045061)From authorized King Williams Town Rank, along R346 to join N6, along the N6 to Bloemfontein, join R30 to authorized Welkom Rank and return.

7.2.1.6. King Williams Town (Origin), Middeldrift (Middeldrift) (Destination) - ecbrcad219(31009P3204EF10045053)From authorized King Williams Town Rank, along R63 to Middledrift and return.

7.2.1.7. King Williams Town (Origin), Peddie (Destination) - ecbrcad220(31009P3100GP10045055)From authorized King Williams Town Rank, along N2 to authorized Peddie Rank and return.

7.2.1.8. King Williams Town (Origin), Keiskammahoek (Amahlati Rural) (Destination) -

ecbrcad216(31009P3203WN10045050)From authorized King Williams Town Rank, along R63, turn off to authorized Keiskammahoek Rank and return.

7.2.1.9. King Williams Town (Origin), Alice (Destination) - ecbrcad217(31009P31000B10045051)From authorized King Williams Town Rank, along R63 to authorized Alice Rank and return.

7.2.1.1 King Williams Town (Origin), Queenstown Taxi Rank (Destination) - ecbrcad214(31009P30012K10045048)From authorized King Williams Town Rank, along R346 to join N6, continue via Stutterheim and Cathcart, turn left into R345 to Whittlesea, along R67 to authorized Queenstown Rank and return.

7.2.1.1 King Williams Town (Origin), Butterworth (Destination) - ecbrcad215(31009P31002F10045049)From authorized King Williams Town Rank, along R63 to Komga, along N2 to authorized Butterworth Rank and return.

7.2.1.1 King Williams Town (Origin), Whittlesea/Sada (Destination) - ecbrcad211(31009P3100MO10045044)From authorized King Williams Town Rank, along R346 to join N6, continue via Stutterheim and Cathcart, turn left into R345 to authorized Whittlesea Rank and return.

7.2.1.1 King Williams Town (Origin), Queenstown Taxi Rank (Destination) - ecbrcad213(31009P30012K10045046)From authorized King Williams Town Rank, along R346 to join N6, continue via Stutterheim and Cathcart to authorized Queenstown Rank and return.

## **ANNEXURE ELTA**

- 1. East London Taxi Rank (Origin), Mooiplaas (Great Kei Rural) (Destination) ecbrcad011(30012M3204DA10043045)From authorized East London Rank, along Northeast Expressway, join N2 to Mooiplaas and return.
- 2. East London Taxi Rank (Origin), Port Elizabeth (Destination) ecbrcad024(30012M3100NP10043046)From authorized East London Rank, along R72 via Port Alfred, then along N2 to authorized Port Elizabeth Rank and return.
- East London Taxi Rank (Origin), Port Elizabeth (Destination) ecbrcad025(30012M3100NP10043047)From authorized East London Rank to Western Ave, left into Grenville Road, right onto the N2 to authorized Port Elizabeth Rank and return.
- 4. East London Taxi Rank (Origin), Cape Town Taxi Rank(Cape Town) (Destination) ecbrcad026(30012M4000WB10043048)From authorized East London Rank, along R72 via Port Alfred, then along N2 via Port Elizabeth and Somerset West to authorized Cape Town Rank and return.
- East London Taxi Rank (Origin), Siwalala Taxi Rank (Destination) ecbrcad029(30012M30014l10043051)From authorized East London Rank to Commercial Road, left into North East Expressway, right onto the N2 to authorized Umtata Rank and return.
- East London Taxi Rank (Origin), Cape Town Taxi Rank(Cape Town) (Destination) ecbrcad027(30012M4000WB10043049)From authorized East London Rank to Western Ave, left into Grenville Road, right onto the N2 via King Williams Town and Somerset West to authorized Cape Town Rank and return.
- East London Taxi Rank (Origin), Durban Taxi Rank (Destination) ecbrcad030(30012M20018410043052)From authorized East London Rank to Commercial Road, left into North East Expressway, right onto the N2 to authorized Durban Rank and return.
- East London Taxi Rank (Origin), Bloemfontein (Destination) ecbrcad031(30012M71001G10043053)From authorized East London Rank to Commercial Road, left onto the North East Expressway, left at the Traffic Circle, along the N6 to authorized Bloemfontein Rank and return.
- East London Taxi Rank (Origin), Bloemfontein (Destination) ecbrcad032(30012M71001G10043054)From authorized East London Rank to Western Ave, left into Grenville Road, right onto the N2 to King Williams Town, along R346 to join N6, continue via Stutterheim to authorized Bloemfontein Rank and return.
- 10. East London Taxi Rank (Origin), Johannesburg Taxi Rank (Destination) ecbrcad034(30012M1000Z310043056)From authorized East London Rank to Commercial Road, left onto the North East Expressway, left at the Traffic Circle, along the N6 towards Bloemfontein, join N1 and bypass Bloemfontein to authorized Johannesburg Rank and return.
- East London Taxi Rank (Origin), Johannesburg Taxi Rank (Destination) ecbrcad035(30012M1000Z310043057)From authorized East London Rank to Commercial Road, left onto the North East Expressway, left at the Traffic Circle, along the N6 to Bloemfontein, join R30 through Welkom to Klerksdorp, join N12 via Potchefstroom, turn right to Carletonville, then right to authorized Johannesburg Rank and return.
- East London (Origin), Buffalo City Rural (Destination) ECBRCAD002a(31004U31002A00162660)From authorized East London Rank any Location/Squater Camp within 20 km of East London, incl. Kwelera, Esanthini, Kwetyana, Grey Hospital, Needs Camp, Mount Coke and Newlands and return.
- East London Taxi Rank (Origin), East London (Stopping Point 1), East London (Destination) ecbrcad001(30012M31004U00042984)From authorized East London Rank to any designated Taxi Stops within East London and return.
- East London Taxi Rank (Origin), East London (Via Point 1), East London (Destination) ecbrcad003(30012M31004U00042997)From authorized East London Rank, along Northeast Expressway, join N2 and Old Transkei Road to Gonubie and return.

- 15. East London Taxi Rank (Origin), East London (Destination) ecbrcad005(30012M31004U00042999)From authorized East London Rank, along Mdantsane Access Road to Mdantsane Rank and return.
- 16. East London Taxi Rank (Origin), East London Taxi Rank (Destination) ecbrcad006(30012M30012M00043000)From authorized East London Rank, along Ziphunzana Bypass to Mdantsane Rank and return
- 17. East London Taxi Rank (Origin), East London (Destination) ecbrcad008(30012M31004U00043002)From East London Rank, along Western Ave, Grenville Road and N2 to Berlin and return.
- 18. East London Taxi Rank (Origin), East London Taxi Rank (Destination) ecbrcad009(30012M30012M00043003)From authorized East London Rank, along N2 to authorized King Williams Town Rank and return.
- East London Taxi Rank (Origin), North East Expressway (East London) (Via Point 1), N2 (East London) (Via Point 2), Cintsa (East London) (Stopping Point 1), East London Taxi Rank (Destination) ecbrcad010(30012M30012M00043012)From authorized East London Rank, along Northeast Expressway, join N2 and East Coast Resorts Road to Cintsa and return.
- East London Taxi Rank (Origin), COMMERCIAL (Quigney) (Via Point 1), North East Expressway (East London) (Via Point 2), N2 (East London) (Via Point 3), Butterworth (Destination) - ecbrcad013(30012M31002F10043027)From authorized East London Rank, along Commercial Road, join Northeast Expressway, along N2 to Butterworth Taxi Rank and return
- 21. East London Taxi Rank (Origin), Queenstown Taxi Rank (Destination) ecbrcad016(30012M30012K10043031)From authorized East London Rank to Commercial Road, left onto the North East Expressway, left at the Traffic Circle, along the N6 to authorized Queenstown Rank and return.
- 22. East London Taxi Rank (Origin), Queenstown Taxi Rank (Destination) ecbrcad017(30012M30012K10043032)From authorized East London Rank to Western Ave, left into Grenville Road, right onto the N2 to King Williams Town, along R346 to join N6, continue via Stutterheim and Cathcart, turn left into R345 to Whittlesea, along R67 to authorized Queenstown Rank and return.
- 23. East London Taxi Rank (Origin), Queenstown Taxi Rank (Destination) ecbrcad018(30012M30012K10043033)From authorized East London Rank to Western Ave, left into Grenville Road, right onto the N2 to King Williams Town, along R346 to join N6, continue via Stutterheim and Cathcart to authorized Queenstown Rank and return.
- 24. East London Taxi Rank (Origin), Port Alfred (Destination) ecbrcad019(30012M3100HC10043034)From authorized East London Rank, along R72 to authorized Port Alfred Rank and return

1) AOECALB149598 2) PASIKA HLWEMPU 6903255807082 3) 1504 C Section, Duncan Village, EAST LONDON, 5201 East London Taxi Association 4) New OL 5) 1 x 6 (Seating) 6) Gazette Number: G201805 7.1.) Proposed List of Routes – ANNEXURE ELTA 7.1.1.) Minibus taxi-type service

1) AOECALB149597 2) PASIKA HLWEMPU 6903255807082 3) 1504 C Section, Duncan Village, EAST LONDON, 5201 East London Taxi Association 4) New OL 5) 1 x 6 (Seating) 6) Gazette Number: G201805 7.1.) Proposed List of Routes – ANNEXURE ELTA 7.1.) Minibus taxis two service

7.1.1.) Minibus taxi-type service

1) AOECALB149830 2) EBENEZER METH 7602145123085 3) 11 Krugar street, CC llyod township, EAST LONDON, 5200 East London Taxi Association 4) New OL 5) 1 x 13 (Seating) 6) East London Taxi Association P OBOX 847, EAST LONDON, 5200 Gazette Number: G201805 7.1.) Proposed List of Routes – ANNEXURE ELTA 7.1.1.) Minibus taxi-type service

1) AOECALB150105 2) RAYMOND CLIVE LEWIS 7202045123085 3) 7 Coralwood Place, Egerton Road, Baysville, 5241 East London Taxi Association 4) New OL 5) 1 x 15 (Seating) 6) East London Taxi Association P OBOX 847, EAST LONDON, 5200 Gazette Number: G201805 7.1.) Proposed List of Routes – ANNEXURE ELTA

7.1.1.) Minibus taxi-type service

1) AOECALB150175 2) NOMANDE PATIENCE NDLELA 7101290330082 3) 40188 PHASE 2, SCENERY PARK, EAST LONDON, 5201 East London Taxi Association 4) New OL 5) 1 x 6 (Seating) 6) East London Taxi Association P OBOX 847, EAST LONDON, 5200 Gazette Number: G201805

7.1.) Proposed List of Routes – ANNEXURE ELTA

7.1.1.) Minibus taxi-type service

1) AOECALB150260 2) Mita Ndlela 4902155222089 3) 548 NU 9, MDANTSANE, 5219 East London Taxi Association

4) New OL 5) 1 x 13 (Seating) 6) East London Taxi Association P OBOX 847, EAST LONDON, 5200 Gazette Number: G201805

7.1.) Proposed List of Routes – ANNEXURE ELTA

7.1.1.) Minibus taxi-type service

## **ANNEXURE IDTA**

 Idutywa (Origin), Cape Town Taxi Rank(Cape Town) (Destination) - ecbrcad163(31008B4000WB10044979)From authorized Idutywa Rank, along N2 to East London, join R72 via Port Alfred, join N2 via Port Elizabeth, Plettenberg Bay,Knysna,by-pass George, Mossel Bay, and Somerset West to Cape Town Taxi Rank and return.

- Idutywa (Origin), Cape Town Taxi Rank(Cape Town) (Destination) ecbrcad164(31008B4000WB10044981)From Idutywa Taxi Rank, join N2 towards Butterworth, turn right at Ndabakazi at the junction towards Ngqamakwe, pass Tsomo, join R61 towards Queenstown, along R61 towards Tarkastad, Cradock, Graaf-Reinet, Aberdeen,join N1 at Beaufort West, pass through Laingsburg, Worcester, Paarl to Cape Town Taxi Rank and return the same route.
- 3. Idutywa (Origin), Cape Town Taxi Rank(Cape Town) (Destination) ECBRCAD01667(31008B4000WB10192694)From Dutywa Taxi Rank join N2 via Butterworth, East London, join R72 via Port Alfred, Alexandria, join N2 via Port Elizabeth, Humansdorp, Plettenberg Bay, Knysna, George, Mossel Bay, Albertinia, Riversdale, Heidelberg, Swellendam, Riviersonderend, Caledon, Botrivier, Grabouw, Strand, Somerset West, Khayelitsha, or via Hermanus along R320 or along N2 join R60 via Ashton, Robertson, Worceter, or along R43 via Villisdorp, or along N2 join R63 via Komga, King William's Town, Alice, Fort Beautfort, Adelaide, Bedford, Cookhouse, Somerset East, Pearston, Graaff-Reinet, join N9 towards Aberdeen, join R61 towards Beaufort West, join N1 via Lainsburg, Touws Rivier, Poarl, Bellville, or along N2 via Peddie, Grahamstown or at Ndabakazi Junction join R409 via Ngqamakhwe, Tsomo, join R61 via Queenstown, Tarkastad, Cradock, join N10, take R61 and join N9 towards Graaff-Reinet to Cape Town Taxi Rank and return either way on the same routes.
- 4. Idutywa (Origin), Durban Taxi Rank (Destination) ECBRCAD01668(31008B20018410192695)From Dutywa Taxi Rank join N2 via Mthatha, Tsolo, Qumbu, Mount Frere, Mount Ayliff, Kokstad, Harding, Port Shepstone, or along R61 via Port St. Johns, Lusikisiki, Flagstaff, Bizana, Port Edward, or along R56 via Umzimkhulu, Ixopo, Richmond, Pietermaritzburg, join N3 to Durban and return either way on the same routes
- Idutywa (Origin), Elliotdale (Destination) ECBRCAD01669(31008B31005500192697)From Dutywa Taxi Rank join N2 via Viedgesville, Mqanduli, or along N2 turn right at Bityi Junction to Elliotdale Taxi Rank and return either way on the same route.
- 6. Idutywa (Origin), JOHANNESBURG PARK CITY MAIN TAXI RANK (Destination) -ECBRCAD01700(31008B1001S010192698)From Dutywa Taxi Rank join R408 towards Ngcobo, join R61 via Cofimvaba, Queenstown, join N6 via Jamestown, Aliwal North, Rouxville, Smithvield, Reddersburg, Bloemfontein, join N1 via Kroonstad, or join R721 via Parys, join R500 via Fochville, Carletonville, join N12 or jon R30 via Braandfort, Theunissen, Virginia, Welkom, Odendaaalsrus, Bothaville, Orkney, Klerksdorp, Ventersdorp, Derby, Rustenburg, join R510 towards Northam, join N12 or via Klerksdorp, join N12 via Pochefstroom, or via Rouxville along R26 via Zastron, Wepener, Hobhouse, join N8 towards Ladybrand via Bethlehem, join R714 towards Warden along N3 join R103 towards Vrede join R546 via Standerton, Seccunda, join N17 or along N2 via Mthatha, Mount Frere, Kokstad, join R617 via Franklin, Underberg, Bulwer, join N3 via Howick, Mooi River, Escourt, Van Reenen, Harrismith, Warden, Villiers, or join R393 towards Elliot via Barkly East along R58 turn off R392 towards Sterkspruit, join R726 towards Zastron or along N1 join N5 via Winburg, Senekal, Bethlehem to Johannesburg Taxi Rank and return either way on the same routes.
- Idutywa AA (Idutywa) (Origin), Idutywa (Destination) ECBRCAD01701(3203Y131008B00192700)From Doti, Colosa, Govan Mbeki, Timane, Xhomo, Mazwayi, Candu, Mtentu, Chizele, Collywobles or via Goodhope, Sofute, Ngcingwana, Malingatshoni, Taleni, Bobeni, or via Ggxakaxa, Wakeni, Emgcwe, Qhorha, or via Mputi, Zingcuka, Mapipa, Xeni, Sinqumeni, Hlobo, Mbewuleni, Ziwundwana, Kukhethi, Sikhobeni, Kumlindini, Mqonci, Ngonyama, Tshazibana, Gwadana, Dadamba, Clarkebury to Dutywa and return.
- 8. Idutywa (Origin), Idutywa (Destination) ecbrcad153(31008B31008B00044928)From authorized Idutywa Rank to any point within Idutywa and return.
- Idutywa (Origin), Willowvale AA (Willowvale) (Destination) ecbrcad155(31008B3203XT00044930)From authorized Idutywa Rank, along unmarked road to Willowvale Rank and return.
- 10. Idutywa (Origin), East London Taxi Rank (Destination) ecbrcad158(31008B30012M10044933)From authorized Idutywa Rank, along N2, join Northeast Expressway to authorized East London Rank and return.
- 11. Idutywa (Origin), Siwalala Taxi Rank (Destination) ecbrcad159(31008B30014I10044934)From authorized Idutywa Rank, along N2 to authorized Umtata Rank and return.
- 12. Idutywa (Origin), Butterworth (Destination) ecbrcad156(31008B31002F10044931)From authorized Idutywa Rank, along N2 to Butterworth Rank and return.
- Idutywa (Origin), Engcobo (Destination) ecbrcad160(31008B31005D10044935)From Idutywa Rank, along N2, right along R409 via Ngqamakwe to R61, along R61 to Engcobo Rank and return.
- Idutywa (Origin), Johannesburg Taxi Rank (Destination) ecbrcad165(31008B1000Z310044982)From authorized Idutywa Rank, turn-off via Nqamakwe and Tsomo to R61, along R61, join N6 via Queenstown, join N1 bypassing Bloemfontein via Kroonstad to authorized Johannesburg Rank and return.
- 15. Idutywa (Origin), Durban Taxi Rank (Destination) ecbrcad166(31008B20018410044984)From authorized Idutywa Rank, along N2 to authorized Durban Rank and return.
- 16. Idutywa (Origin), Mbhashe Rural (Destination) ecbrcad154a(31008B3100DA00162690)From authorized Idutywa Rank to Locations within 15 km, as well as to Xhora(Elliotdale), Coughlan, Weza, Gwadana, Cizele and Mputi and return.

1) AOECALB149690 2) SIMPIWE NICHOLAS MALASHE 5805065835081 3) P.O. BOX 157, IDUTYWA, 5000 Idutywa Taxi Association 4) New OL 5) 1 x 15 (Seating) 6) Gazette Number: G201805

7.1.) Proposed List of Routes - ANNEXURE IDTA

7.1.1.) Minibus taxi-type service

1) AOECALB149725 2) Sinethemba Gobinamba 71101067180833) P. O. Box 1821, DUTYWA, 5000 Idutywa Taxi Association 4) New OL 5) 1 x 13 (Seating) 6) Gazette Number: G201805 7.1.) Proposed List of Routes – ANNEXURE IDTA

7.1.1.) Minibus taxi-type service

- 1) AOECALB149726 2) Sinethemba Gobinamba 71101067180833) P. O. Box 1821, DUTYWA, 5000 Idutywa Taxi Association
- 4) New OL 5) 1 x 21 (Seating) 6) Gazette Number: G201805
- 7.1.) Proposed List of Routes ANNEXURE IDTA

7.1.1.) Minibus taxi-type service

1) AOECALB149856 2) Samfumfu MANYISANA 56122754720893) P.O. Box 675, STUTTERHIEM, 4930 Stutterheim Taxi Association 4) New OL 5) 1 x 6 (Seating) 6) Stutterheim Taxi Association P.O Box 249, Stutterheim, 4930 Gazette Number: G201805 7.1.) Proposed List of Routes – ANNEXURE IDTA

7.1.1.) Minibus taxi-type service

## **ANNEXURE IDUTA**

- 1. Idutywa (Origin), Port Elizabeth (Destination) ecbrcad161(31008B3100NP10044977)From authorized Idutywa Rank, along N2 to East London, join R72 via Port Alfred, join N2 to authorized Port Elizabeth Rank and return.
- 2. Idutywa (Origin), Port Elizabeth (Destination) ecbrcad162(31008B3100NP10044978)From authorized Idutywa Rank, along N2 to Komga, join R63 via King Williams Town, along N2 to authorized Port Elizabeth Rank and return.
- Idutywa (Origin), Cape Town Taxi Rank(Cape Town) (Destination) ecbrcad163(31008B4000WB10044979)From authorized Idutywa Rank, along N2 to East London, join R72 via Port Alfred, join N2 via Port Elizabeth, Plettenberg Bay,Knysna,by-pass George, Mossel Bay, and Somerset West to Cape Town Taxi Rank and return.
- 4. Idutywa (Origin), Idutywa AA (Idutywa) (Destination) ecbrcad0173(31008B3203Y100209225) From Idutywa taxi rank to Doti,Colosa, Govan Mbeki,drop and pickup, Timane,Xhomo, Mazwai,Candy,Mthentu drop and pickup, chizele, Collywobbles or towards Goodhope, Sofute,Ngcingwana drop and pickup, Malingatshoni,Taleni,Bobenior towards Ngxakaxa, Wakeni Emgcwe, Sinqumeni,Hlobo, Mbewuleni Ziwundwane drop and pickup, Khethu,Sikhobeni,Lindini,Mqonci drop and pickup,Ngonyama, Tshazibana, Khothana,Gwadana drop and pickup Dodamba, Clarkbury or towards Bende,Fort Malan,Auckland, Lubomvini drop and pickup and return on the same route
- 5. Idutywa (Origin), Klerksdorp (Destination) ecbrcad0169(31008B61009S10209218)From Idutywa taxi rank along R408to Engcobo and joinR393 to Elliot take R58 to Barkly East, proceed to Aliwal North join N6 to Rouxville,Smithfield,Reddersburg to Bloemfontein drop and pickup, join N1 and take R30 to Brandfort,Thennissen,Virginia to Welkom proceed to Odendaalsrus along R30 to Orkney proceed to R30 to Klerksdorp pick and drop and return at the same route.
- 6. Idutywa (Origin), Rustenburg (Destination) ecbrcad0165(31008B6100IN10209213)From Idutywa taxi rank along R408 to Engcobo join R393 at Cala junction to Elliot,take R58 to Barkly East proceed to Aliwal North, join N6 to Rouxville,Smithfield,Reddersburg,to Bloemfontein drop and pickup take N1 by-pass join R30 to Karee, Brandfort,Thennissen,Virginia to Virginia to Welkom,take R70 to Reebeckstad,proceed to R30 to Odendaalsrus,Bothaville along R30 to Orkney to Klerksdorp proceed to R30 to Brakspruit,bypass N14 to Ventersdorp,Swartplaas, Derby cross R509 to Rustenburg, join R510 to Northam drop and pickup and return on the same route
- 7. Idutywa (Origin), Johannesburg South (Destination) ecbrcad0168(31008B11008Z10209217)From Idutywa taxi rank along R408 to Engcobo, proceed to Cala junction join R58 to Elliot, proceed to R508 tp Barkly East,Aliwal North, join N6 to Rouxville,Smithfiels, Reddrsburg to Bloemfontein join R30 tp Brandford, Thennissen, Virginia, proceed to R30 Welkom, Reenecstad and join R721 to Vredefort and join R59 to Parys and join R500 to Foschville and join N12 to Johannesburg drop and pickup and return on the same route. Or From Idutywa taxi along N2 to Butterworth join R409 to Nqamakwe, Tsomo join R61 to Cofimvaba join N6 to Queenstown proceed to N6 Jamestown,Aliwal North Rouxville,Smithfield, Redderburg to Bloemfontein and join Ventersburg,Kroonstad to Johannesburg drop and pickup and return on the same route
- Idutywa (Origin), Carletonville (Destination) ecbrcad0167(31008B11002P10209215)From Idutywa taxi rank along r408 to Engcobo proceed to r393 at Cala join r56 tp Elliot. Take R58 to Barkly East proceed to Aliwal North join N6 to Rouxville,Smithfield,Reddersburg to Bloemfontein take N1 by-passing join R30 tp Karee,Brandfort Thennissen, Virginia to Kroonstad join r721 to Vredefort join R59 to Parys.take R500 tp Foschivlle to Carletonville drop and pickup and return on the same route
- 9. Idutywa (Origin), Johannesburg Taxi Rank (Destination) ecbrcad0156(31008B1000Z310186185)From Dutywa Taxi Rank along R408 towards Ngcobo and join R61 via Cofimvaba, Queenstown, join N6 via Jamestown, Aliwal North, Rouxbille, Smithfield, Reddersburg, Bloemfontein, join N1 via Kroonstad or join R721 via Parys, join R500 via Fochville, Carletonville, join N12 or join R30 via Brandfort, Theunissen, Virginia, Welkom, Odendaalsrus, Bothaville, Orkney, Klerksdorp, Ventersdorp, Derby, Rustenburg, join R510 via Northam, join N12 via Klerksdorp, Potchefstroom or via Rouxville along R26 via Zastron, Wepenaar, Hobhouse, join N8 towards Ladybrand, via Bethlehem, join R714 towards Warden, along N3 join R103 towards Vrede join R546 via Standerton, Secuunda, join N17 or along N2 via Mthatha, Mount Frere, Kokstad, join R617,via Franklin, Underberg, Bulwer, join N3 via Howick, Mooi River, Escourt, Van Reenen, Harrismith, Warden, Villiers or along R393 towards Elliot via Barkly East, join R58 and turn off along R392 towards Sterkspruit, join R726 towards Zastron or along N1, join N5 via Winburg, Senekal, Bethlehem to Johannesburg Taxi Rank and return either way on the same routes.
- Idutywa (Origin), Durban Taxi Rank (Destination) ecbrcad0155(31008B20018410186184)From Dutywa Taxi Rank along N2 via Mthatha, Tsolo, Qumbu, Mount Frere, Mount Ayliff, Kokstad, Harding, Port Shepstone or along R61 via Port st. Johns, Lusikisiki, Flagstaff, Bizana, Port Edward or along R56 via Umzimkhulu, Ixopo, Richmond, Pietermaritzburg, join N3 to Durban and return either way on the same routes.
- Idutywa (Origin), Willowvale (Destination) ecbrcad0157(31008B3100MS00209127)From Dutywa Taxi Rank along unmarked road to Willowvale Taxi Rank and return the same route.
- 12. Idutywa (Origin), East London (Destination) ecbrcad0159(31008B31004U10209196)From Idutywa taxi along N2 to

Butterworth join North East Expres to East London drop and pick up and return on the same route.

- Idutywa (Origin), Elliotdale (Destination) ecbrcad0158(31008B31005500209128)From Dutywa Taxi Rank join N2 via Viedgesville, Mqanduli or turn right at Bityi Junction to Elliotdale Taxi Rank, drop off and pick up and return either way on the same routes.
- 14. Idutywa (Origin), Durban Metro (Destination) ecbrcad0161(31008B21004R10209201)from Idutywa taxi rank along N2 to Umtata,Tsolo Qumbu,Mt.Frere,Mt.Ayliff,Kokstad Harding, Port Shepstone or along R1 tp Port St. Johns, Lusikisiki,Flagstaff,Bizana, Port Edward or along R56 to Mzimkhulu,Ixopo,Richmond,Pietermaritzburg,join N3 to Durban drop and pickup and return on the same route
- Idutywa (Origin), Port Elizabeth (Destination) ecbrcad0163(31008B3100NP10209210)From Idutywa taxi rank along N2 to Butterworth,East London join N2 at Ncanara,Colchester,Cogega to Port Elizabeth drop and pick up and return on the same route
- Idutywa (Origin), Port Elizabeth (Destination) ecbrcad0164(31008B3100NP10209211)From Idutywa taxi rank along N2 to Butterworth,join R63 to Komga, Bisho,King Williamstown, join N2 to Peddie, Grahamstown,Colchester,Coega to Port Elizabeth drop and pickup and return on the same route
- 17. Idutywa (Origin), King Williams Town (Destination) ecbrcad0162(31008B31009P10209209)From Idutywa taxi rank along N2 to Butterworth turn off R63 to Komga, King Williamstown drop and pickup and return on the same route
- Idutywa (Origin), Elliotdale (Destination) ecbrcad0160(31008B31005500209197)From Idutywa taxi rand along N2 to by
  passing to Elliotdale drop and pickup and return on the same route
- 19. Idutywa (Origin), Mbhashe Rural (Destination) ecbrcad154a(31008B3100DA00162690)From authorized Idutywa Rank to Locations within 15 km, as well as to Xhora(Elliotdale),Coughlan, Weza, Gwadana, Cizele and Mputi and return.
- 20. Idutywa (Origin), Cape Town Taxi Rank(Cape Town) (Destination) ecbrcad164(31008B4000WB10044981)From Idutywa Taxi Rank, join N2 towards Butterworth, turn right at Ndabakazi at the junction towards Ngqamakwe, pass Tsomo, join R61 towards Queenstown, along R61 towards Tarkastad, Cradock, Graaf-Reinet, Aberdeen,join N1 at Beaufort West, pass through Laingsburg, Worcester, Paarl to Cape Town Taxi Rank and return the same route.
- Idutywa (Origin), Johannesburg Taxi Rank (Destination) ecbrcad165(31008B1000Z310044982)From authorized Idutywa Rank, turn-off via Nqamakwe and Tsomo to R61, along R61, join N6 via Queenstown, join N1 bypassing Bloemfontein via Kroonstad to authorized Johannesburg Rank and return.
- 22. Idutywa AA (Idutywa) (Origin), Idutywa (Destination) ecbrcad0153(3203Y131008B00186182)From Doti,Colosa, Govan Mbeki, Timane, Xhomo, Mazwayi, Candu, Mtentu, Chizele, Collywobles or towards Good Hope, Sofute, Ngcingwana, Malingatshoni, Taleni, Bobeni, or towards Ngxakaxa, Wakeni, emgcwe, Sinqumeni, Hlobo, Mbewuleni, Ziwundwana, Kukhethi, Sikhobeni, Kulindini, Mqonci, Ngonyama, Tshazibana, Khothana, Gwadand, Dadamba, Clarkebury, or towards Bende, Fort Malan, Dakland, Lubomvini to Dutywa Taxi Rank and return either way on the same routes.
- 23. Idutywa (Origin), Cape Town Taxi Rank(Cape Town) (Destination) ecbrcad0154(31008B4000WB10186183)From Dutywa Taxi Rank along N2 via Butterworth, East London, join R72 via Port Alfred, Alexandria, join N2 via Port Elizabeth, Humansdorp, Plettenberg Bay, Knysna, George, Mossel Bay, Albertinia, Riversdale, Heidelberg, Swellendam, Riverssonderend, Caledon, Botrivier, Grabouw, Strand, Somerset West, Khayelitsha or via Hermanus along R320 or alond N2 join R60 via Ashton, Robertson, Worceter, or along R43 via Villiesdorp or along N2 jon R63 via Komga, King William's Town, Alice, Fort Beautfort, Adelaide, Bedford, Cookhouse, Somerset East, Pearston, Graaff-Reinet, join N9 towards Aberdee, join R61 towards Beaufort West, join N1 via Lainsburg, Touws Rivier, Worceter, Paarl, Bellville, or along N2 via Peddie, Grahamstown or towards Ndabakazi Junction join R409 via Ngqamakhwe, Tsomo, join R61 via Queenstown, Tarkastad, Cradock, join N10 and take R61 and join N9 to Cape Town Taxi Rank and return either way on the same routes.
- 24. Idutywa (Origin), Durban Taxi Rank (Destination) ecbrcad166(31008B20018410044984)From authorized Idutywa Rank, along N2 to authorized Durban Rank and return.
- Idutywa (Origin), Engcobo (Destination) ecbrcad0170(31008B31005D10209219)From Idutywa taxi rank along R61 to Engcobo drop and pick up and return on the same route
- 26. Idutywa (Origin), Secunda Taxi Rank(Secunda) (Destination) ecbrcad0172(31008B8000RL10209224)From Idutywa taxi rank take R408 to Engcobo and proceed to join R393 to Elliot,take R58 t[ Barkly East,Aliwal North, Take N6 to Rouxville,take r26 and join N8 to Ladybrand proceed along R26 to Ficksburg,Fourisburg to Bethelehem take R714 to Kransfontein proceed to Warden join R103 and proceed to Vrede,take R546 to Mayorville,Standerton,Charlescillirs to Secunda drop and pickup and return on the same route. Or From Idutywa taxi rank take r408 to Engcobo proceed along R408 and join R393 to Elliot.From Elliot take R58 tp Barkly East and proceed Lady Grey, Hersche,Blue Gums, Sterkspruit,proceed to R726 to Zastron,join R26 to Vanstandensrus Wepener, Hobhouse proceed along R26 join N8 to Ladybrand,proceed along R26 to Ficksburg,Fourisburg to Bethlehem,take R741 to Kransfontein proceed to Warden along N3 from WardenjoinR103 and turn to Vrede,take R546 to Mayorville,Standerton,Charlescillirs to Secunda drop and pickup and return on the same route
- Idutywa (Origin), Willowvale (Destination) ecbrcad0171(31008B3100MS00209220)From Idutywa taxi rank along unmarked road to Willowvale drop and pickup and return on the same route.
- 28. Idutywa (Origin), Idutywa (Destination) ecbrcad153(31008B31008B00044928)From authorized Idutywa Rank to any point within Idutywa and return.
- Idutywa (Origin), Willowvale AA (Willowvale) (Destination) ecbrcad155(31008B3203XT00044930)From authorized Idutywa Rank, along unmarked road to Willowvale Rank and return.

- Idutywa (Origin), Butterworth (Destination) ecbrcad156(31008B31002F10044931)From authorized Idutywa Rank, along N2 to Butterworth Rank and return.
- Idutywa (Origin), King Williams Town (Destination) ecbrcad157(31008B31009P10044932)From authorized Idutywa Rank, along N2 to Komga, along R63 via Kei Road to authorized King Williams Town Rank and return.
- 32. Idutywa (Origin), East London Taxi Rank (Destination) ecbrcad158(31008B30012M10044933)From authorized Idutywa Rank, along N2, join Northeast Expressway to authorized East London Rank and return.
- Idutywa (Origin), Siwalala Taxi Rank (Destination) ecbrcad159(31008B30014I10044934)From authorized Idutywa Rank, along N2 to authorized Umtata Rank and return.
- Idutywa (Origin), Engcobo (Destination) ecbrcad160(31008B31005D10044935)From Idutywa Rank, along N2, right along R409 via Ngqamakwe to R61, along R61 to Engcobo Rank and return.

1) AOECALB150081 2) NANDIPHA ELTER JACK-MHAMBI 7709020798087 3) P O Box 1844, IDUTYWA, 5000 IDUTYWA Uncedo Service Taxi Association 4) New OL 5) 1 x 15 (Seating) 6) IDUTYWA Uncedo Service Taxi Association P.O Box 125, Idutywa, 5000 Gazette Number: G201805

7.1.) Proposed List of Routes – ANNEXURE IDUTA

7.1.1.) Minibus taxi-type service

1) AOECALB150171 2) B. MGQALELO 8505215588088 3) P.O. Box 88, IDUTYWA, 4960 IDUTYWA Uncedo Service Taxi Association 4) New OL 5) 1 x 22 (Seating) 6) IDUTYWA Uncedo Service Taxi Association P.O Box 125, Idutywa, 5000 Gazette Number: G201805 7.1.) Proposed List of Routes – ANNEXURE IDUTA

7.1.1.) Minibus taxi-type service

1) AOECALB150172 2) B. MGQALELO 8505215588088 3) P.O. Box 88, IDUTYWA, 4960 IDUTYWA Uncedo Service Taxi Association 4) New OL 5) 1 x 14 (Seating) 6) Gazette Number: G201805

7.1.) Proposed List of Routes - ANNEXURE IDUTA

7.1.1.) Minibus taxi-type service

1) AOECALB150079 2) NANDIPHA ELTER JACK-MHAMBI 7709020798087 3) P O Box 1844, DUTYWA, 5000 IDUTYWA Uncedo Service Taxi Association 4) New OL 5) 1 x 6 (Seating) 6) IDUTYWA Uncedo Service Taxi Association P.O Box 125, Idutywa, 5000 Gazette Number: G201805

7.1.) Proposed List of Routes – ANNEXURE IDUTA

7.1.1.) Minibus taxi-type service

## **ANNEXURE IVTA**

- King Williams Town (Origin), Carletonville (Destination) ecbrcad228(31009P11002P10045063)From authorized King Williams Town Rank, along R346 to join N6, along the N6 to Bloemfontein, join R30 to Klerksdorp, join N12 to Potchefstroom, turn right to authorized Carletonville Rank and return.
- King Williams Town (Origin), Johannesburg Taxi Rank (Destination) ecbrcad231(31009P1000Z310045066)From authorized King Williams Town Rank, along R346 to join N6, along the N6 to Bloemfontein, join R30 to Klerksdorp, join N12 to Potchefstroom, turn right to Carletonville, then right to authorized Johannesburg Rank and return.
- 3. King Williams Town (Origin), Johannesburg Taxi Rank (Destination) ecbrcad233(31009P1000Z310045068)From authorized King Williams Town Rank, along R346 to Stutterheim, along N6 to Bloemfontein, join N1 via Kroonstad to authorized Johannesburg Rank and return.
- 4. King Williams Town (Origin), Pretorius & Van Der Waldt (Pretorius & Van Der Waldt) (Destination) ecbrcad234(31009P1000L810045069)From authorized King Williams Town Rank, along R346 to join N6, along the N6 to Bloemfontein, join R30 to Klerksdorp, join N12 to Potchefstroom, turn right to Carletonville and Johannesburg, along N1 to authorized Pretoria Rank and return.
- King Williams Town (Origin), Pietersburg (Destination) ecbrcad235(31009P5100H410045070)From authorized King Williams Town Rank, along R346 to join N6, along the N6 to Bloemfontein, join R30 to Klerksdorp, join N12 to Potchefstroom, turn right to Carletonville and Johannesburg, along N1 via Pretoria and Potgietersrus to authorized Pietersburg Rank and return.
- 6. King Williams Town (Origin), Siwalala Taxi Rank (Destination) ecbrcad236(31009P30014I10045071)From authorized King Williams Town Rank, along R63 via Komga to join N2, along N2 authorized Umtata Rank and return.
- 7. King Williams Town (Origin), Durban Taxi Rank (Destination) ecbrcad237(31009P20018410045072)From authorized King Williams Town Rank, along R63 via Komga to join N2, along N2 authorized Durban Rank and return.
- 8. Berlin (East London) (Origin), Buffalo City Rural (Destination) ecbrcad077a(3204K531002A00162682)From Berlin Rank to locations along R102, incl. Dongwe, Nkqonkqweni, Mncotsho and Pakamisa and return.
- 9. Border Technikon (East London) (Origin), Buffalo City Rural (Destination) ecbrcad086a(320AFK31002A00162687)From Border Technikon to locations along R102, incl. Dongwe, Nkqonkqweni, Mncotsho and Pakamisa and return.
- 10. King Williams Town (Origin), Mdantsane (East London) (Destination) ecbrcad203(31009P3204IW00045033)From authorized King Williams Town Rank, along R102 to authorized Mdantsane Rank and return.

- Ilitha Township (Buffalo City Rural) (Origin), Mdantsane (East London) (Destination) ecbrcad172(3204K43204IW00044990)From authorized Ilitha-Ndevana Rank, along R102 to authorized Mdantsane Rank and return.
- Ilitha Township (Buffalo City Rural) (Origin), King Williams Town (Destination) ecbrcad171(3204K431009P00044989)From authorized Ilitha-Ndevana Rank, along R346, along Buffalo Road to authorized King Williams Town Rank and return.
- Ilitha Township (Buffalo City Rural) (Origin), East London Taxi Rank (Destination) ecbrcad170(3204K430012M00044988)From authorized Ilitha-Ndevana Rank, along N2 and Western Ave to authorized East London Rank and return.
- Ilitha Township (Buffalo City Rural) (Origin), Berlin (East London) (Destination) ecbrcad169(3204K43204K500044987)From authorized llitha-Ndevana Rank, along R346, along N2 up to Berlin.
- Ilitha Township (Buffalo City Rural) (Origin), Phakamisa (Buffalo City Rural) (Destination) ecbrcad168(3204K43204DU00044986)From authorized Ilitha-Ndevana Rank to Tshabo, Mncotsho, Fort Maree and along R346 to Phakamisa and return.
- Ilitha Township (Buffalo City Rural) (Origin), Ilitha Township (Buffalo City Rural) (Destination) ecbrcad167(3204K43204K400044985)From authorized Ilitha-Ndevana Rank to any point within Ilitha-Ndevana and return.
- 17. Border Technikon (Buffalo City Rural) (Origin), Bisho (Destination) ecbrcad091(3204KD3100NQ00044824)From Border Technikon, along N2 and R63 to authorized Bisho Rank and return.
- Border Technikon (Buffalo City Rural) (Origin), King Williams Town (Destination) ecbrcad090(3204KD31009P00044822)From Border Techikon, along N2 to authorized King Williams Town Rank and return.
- Border Technikon (Buffalo City Rural) (Origin), East London Taxi Rank (Destination) ecbrcad089(3204KD30012M00044821)From Border Technikon, along N2 and Western Ave to authorized East London Rank and return.
- Border Technikon (Buffalo City Rural) (Origin), Mdantsane (East London) (Destination) ecbrcad088(3204KD3204IW00044820)From Border Technikon, along N2 to authorized Mdantsane Rank and return.
- Border Technikon (Buffalo City Rural) (Origin), Potsdam (East London) (Destination) ecbrcad087(3204KD320AFC00044815)From Border Technikon, along R102 to Potsdam and return.
- 22. Berlin (East London) (Origin), Bisho (Destination) ecbrcad082(3204K53100NQ00044807)From authorized Berlin Rank, along N2 and R63 to authorized Bisho Rank and return.
- 23. Berlin (East London) (Origin), King Williams Town Taxi Rank (Destination) ecbrcad081(3204K530012U00044806)From authorized Berlin Rank, along N2 to authorized King Williams Town Rank and return.
- 24. Berlin (East London) (Origin), East London Taxi Rank (Destination) ecbrcad080(3204K530012M00044805)From authorized Berlin Rank, along N2 and Western Ave to authorized East London Rank and return.
- Berlin (East London) (Origin), Mdantsane Taxi Rank (Destination) ecbrcad079(3204K530014X00044804)From authorized Berlin Rank, along N2 to authorized Mdantsane Rank and return.
- 26. Berlin (East London) (Origin), Potsdam (East London) (Destination) ecbrcad078(3204K5320AFC00044802)From Berlin Rank, along R102 to Potsdam and return.
- 27. King Williams Town (Origin), East London Taxi Rank (Destination) ecbrcad204(31009P30012M00045034)From authorized King Williams Town Rank along N2 to authorized East London Rank and return.
- King Williams Town (Origin), East London Taxi Rank (Destination) ecbrcad205(31009P30012M00045035)From authorized King Williams Town Rank, along N2 to Berlin, then proceed along N2 to authorized East London Rank and return.
- 29. King Williams Town (Origin), Stutterheim (Destination) ecbrcad210(31009P3100KA10045042)From authorized King Williams Town Rank, along R346 to join N6, continue to authorized Stutterheim Rank and return.
- King Williams Town (Origin), Queenstown Taxi Rank (Destination) ecbrcad213(31009P30012K10045046)From authorized King Williams Town Rank, along R346 to join N6, continue via Stutterheim and Cathcart to authorized Queenstown Rank and return.
- 31. King Williams Town (Origin), Queenstown Taxi Rank (Destination) ecbrcad214(31009P30012K10045048)From authorized King Williams Town Rank, along R346 to join N6, continue via Stutterheim and Cathcart, turn left into R345 to Whittlesea, along R67 to authorized Queenstown Rank and return.
- 32. King Williams Town (Origin), Butterworth (Destination) ecbrcad215(31009P31002F10045049)From authorized King Williams Town Rank, along R63 to Komga, along N2 to authorized Butterworth Rank and return.
- King Williams Town (Origin), Port Elizabeth (Destination) ecbrcad222(31009P3100NP10045057)From authorized King Williams Town Rank, along N2 via Grahamstown to authorized Port Elizabeth Rank and return.

- 34. King Williams Town (Origin), Cape Town Taxi Rank(Cape Town) (Destination) ecbrcad223(31009P4000WB10045058)From authorized King Williams Town Rank, along N2 via Port Elizabeth, George, Riversdale and Somerset West to authorized Cape Town Rank and return.
- 35. King Williams Town (Origin), Cape Town Taxi Rank(Cape Town) (Destination) ecbrcad224(31009P4000WB10045059)From authorized King Williams Town Rank, join R63, continue along R63 via Fort Beaufort, Cookhouse and Somerset East to N9, along N9 to Aberdeen, along R61 to Beaufort West, along N1 through Laingsburg and Paarl to authorized Cape Town Rank and return.
- 36. King Williams Town (Origin), Bloemfontein (Destination) ecbrcad225(31009P71001G10045060)From authorized King Williams Town Rank, along R346 to join N6, along the N6 to authorized Bloemfontein Rank and return.
- King Williams Town (Origin), Welkom (Destination) ecbrcad226(31009P7100MF10045061)From authorized King Williams Town Rank, along R346 to join N6, along the N6 to Bloemfontein, join R30 to authorized Welkom Rank and return.

1) AOECALB149728 2) B.E. Ntamo 6412115681083 3) P.O. Box 5159, PAKAMISA, 5602 ILITHA NDEVANA TAXI ASSOCIATION 4) New OL 5) 1 x 15 (Seating) 6) ILITHA NDEVANA TAXI ASSOCIATION P.O. Box 116, Ilitha Township, Berlin, 5660 Gazette Number: G201805

7.1.) Proposed List of Routes - ANNEXURE IVTA

7.1.1.) Minibus taxi-type service

## **ANNEXURE KHTA**

- Keiskammahoek (Origin), Keiskammahoek (Destination) ecbrcad173(31009D31009D00044993)From Keiskammahoek Rank to Gxulu, Mnyamneni, Cata, Mqukwana, Kom, Mthwaku, Gwili Gwili, Zingcuka, Ngqumeya, Zanyokwe, Lenye Burnshill, Tshoxa, Rabula, Magcumeni and Gongqo.
- 2. Keiskammahoek (Origin), Queenstown Taxi Rank (Destination) ecbrcad174(31009D30012K10044995)From Keiskammahoek Rank, along R352 to Stutterheim, join N6 to authorized Queenstown Rank and return.
- Keiskammahoek (Origin), Queenstown Taxi Rank (Destination) ecbrcad175(31009D30012K10044997)From authorized Keiskammahoek Rank, along R352, along R63 to King Williams Town, where passengers may be picked up, along R346, join N6 to authorized Queenstown Rank and return.
- 4. Keiskammahoek (Origin), King Williams Town (Destination) ecbrcad176(31009D31009P10044998)From Keiskammahoek Rank, along R352, join R63 to authorized King Williams Town Rank and return.
- Keiskammahoek (Origin), Port Elizabeth (Destination) ecbrcad177(31009D3100NP10045000)From authorized Keiskammahoek Rank, along R352, along R63 to authorized King Williams Town Rank, where more passengers may be picked up (no drop offs), then along N2 via Grahamstown to authorized Port Elizabeth Rank and return.
- Keiskammahoek (Origin), Cape Town Taxi Rank(Cape Town) (Destination) ecbrcad178(31009D4000WB10045001)From authorized Keiskammahoek Rank, along R352, along R63 to authorized King Williams Town Rank, where more passengers may be picked up (no drop offs), then along N2 via Port Elizabeth and Somerset West to authorized Cape Town Rank and return.
- Keiskammahoek (Origin), Cape Town Taxi Rank(Cape Town) (Destination) ecbrcad179(31009D4000WB10045002)From authorized Keiskammahoek Rank, along R352, along R63 to via Cookhouse and Pearston to Graaff-Reinet, along N9 to Aberdeen, along R61 to Beaufort West, along N1 through Laingsburg and Paarl to authorized Cape Town and Rank and return.
- 8. Keiskammahoek (Origin), Johannesburg Taxi Rank (Destination) ecbrcad180(31009D1000Z310045003)From authorized Keiskammahoek Rank, along R352, along R63 to authorized King Williams Town Rank, where more passengers may be picked up (no drop offs), then along R346, join N6 via Queenstown and Aliwal North, join N1 and bypass Bloemfontein via Kroonstad to authorized Johannesburg Rank and return.

1) AOECALB150059 2) DUMANI SYDWELL TONTSI 6601018470087 3) P O Box 39, KEISKAMMAHOEK, 5670 KEISKAMMAHOEK TAXI ASSOCIATION 4) New OL 5) 1 x 15 (Seating) 6) KEISKAMMAHOEK TAXI ASSOCIATION P O BOX 327, KEISKAMMAHOEK, 5670 Gazette Number: G201805

7.1.) Proposed List of Routes – ANNEXURE KHTA

7.1.1.) Minibus taxi-type service

## **ANNEXURE MELTA**

- 1. East London Taxi Rank (Origin), Mooiplaas (Great Kei Rural) (Destination) ecbrcad011(30012M3204DA10043045)From authorized East London Rank, along Northeast Expressway, join N2 to Mooiplaas and return.
- 2. East London Taxi Rank (Origin), Peddie (Destination) ecbrcad022(30012M3100GP10043043)From authorized East London Rank, along R72 to Peddie Rank and return.
- East London Taxi Rank (Origin), Queenstown Taxi Rank (Destination) ecbrcad018(30012M30012K10043033)From authorized East London Rank to Western Ave, left into Grenville Road, right onto the N2 to King Williams Town, along R346 to join N6, continue via Stutterheim and Cathcart to authorized Queenstown Rank and return.
- 4. East London Taxi Rank (Origin), Idutywa (Destination) ecbrcad015(30012M31008B10043030)From authorized East London Rank, along Commercial Road, join Northeast Expressway, along N2 to Butterworth to Idutywa Rank and return.

- 5. East London Taxi Rank (Origin), East London Taxi Rank (Destination) ecbrcad009(30012M30012M00043003)From authorized East London Rank, along N2 to authorized King Williams Town Rank and return.
- East London Taxi Rank (Origin), N2 (East London) (Via Point 1), Kei Mouth (East London) (Destination) ecbrcad012(30012M320AEV00043023)From authorized East London Rank, along N2 to Kei Mouth and return.
- East London Taxi Rank (Origin), COMMERCIAL (Quigney) (Via Point 1), North East Expressway (East London) (Via Point 2), N2 (East London) (Via Point 3), Butterworth (Via Point 4), Kentani (Destination) ecbrcad014(30012M31009G10043029)From authorized East London Rank, along Commercial Road, join Northeast Expressway, along N2 to Butterworth, along Kentani Road to Kentani Rank and return.
- East London Taxi Rank (Origin), COMMERCIAL (Quigney) (Via Point 1), North East Expressway (East London) (Via Point 2), N2 (East London) (Via Point 3), Butterworth (Destination) - ecbrcad013(30012M31002F10043027)From authorized East London Rank, along Commercial Road, join Northeast Expressway, along N2 to Butterworth Taxi Rank and return
- 9. East London Taxi Rank (Origin), East London (Destination) ecbrcad004(30012M31004U00042998)From authorized East London Rank, along Settlersway and R72 to Ncera and/or Chalumna and return.
- 10. East London Taxi Rank (Origin), East London Taxi Rank (Destination) ecbrcad006(30012M30012M00043000)From authorized East London Rank, along Ziphunzana Bypass to Mdantsane Rank and return
- 11. East London Taxi Rank (Origin), East London (Destination) ecbrcad005(30012M31004U00042999)From authorized East London Rank, along Mdantsane Access Road to Mdantsane Rank and return.
- 12. East London Taxi Rank (Origin), East London Taxi Rank (Destination) ecbrcad007(30012M30012M00043001)From authorized East London Rank, along Amalinda Main Road and Voortrekker Road, join R102 to Mdantsane Rank and return.
- 13. Mdantsane (East London) (Origin), Durban Taxi Rank (Destination) ecbrcad268(3204IW20018410045112)From Mdantsane Rank, along R102 to Voortrekker Road, along N2 to authorized Durban Rank and return.
- Mdantsane (East London) (Origin), Johannesburg Taxi Rank (Destination) ecbrcad269(3204IW1000Z310045113)From Mdantsane Rank, along N2 to King Williams Town, along R346 to Stutterheim, along N6 to Bloemfontein, join N1 to authorized Johannesburg Rank and return.
- East London (Origin), Buffalo City Rural (Destination) ECBRCAD002a(31004U31002A00162660)From authorized East London Rank any Location/Squater Camp within 20 km of East London, incl. Kwelera, Esanthini, Kwetyana, Grey Hospital, Needs Camp, Mount Coke and Newlands and return.
- 16. Berlin (East London) (Origin), Buffalo City Rural (Destination) ecbrcad077a(3204K531002A00162682)From Berlin Rank to locations along R102, incl. Dongwe, Nkqonkqweni, Mncotsho and Pakamisa and return.
- 17. Gonubie (East London) (Origin), Buffalo City Rural (Destination) ecbrcad152a(3204CX31002A00162689)From any designated Taxi Stop in Gonubie to locations/resorts within 20 km and return.
- 18. Border Technikon (East London) (Origin), Buffalo City Rural (Destination) ecbrcad086a(320AFK31002A00162687)From Border Technikon to locations along R102, incl. Dongwe, Nkqonkqweni, Mncotsho and Pakamisa and return.
- Mdantsane (East London) (Origin), Cape Town Taxi Rank(Cape Town) (Destination) ecbrcad266(3204IW4000WB10045110)From Mdantsane Rank, along N2 to King Williams Town, join R63 via Somerset East, along R75, join N9 to Aberdeen, along R61 to Beaufort West, along N1 through Paarl to authorized Taxi Rank in Cape Town and return.
- 20. Mdantsane (East London) (Origin), Siwalala Taxi Rank (Destination) ecbrcad267(3204IW30014I10045111)From Mdantsane Rank, along R102 to Voortrekker Road, along N2 to Umtata Rank and return.
- Mdantsane (East London) (Origin), Cape Town Taxi Rank(Cape Town) (Destination) ecbrcad265(3204IW4000WB10045109)From Mdantsane Rank, along N2 via King Williams Town and Somerset West to authorized Taxi Rank in Cape Town and return.
- 22. Mdantsane (East London) (Origin), Port Elizabeth (Destination) ecbrcad264(3204IW3100NP10045106)From Mdantsane Rank, along N2 to authorized Taxi Rank in Port Elizabeth and return.
- 23. Mdantsane (East London) (Origin), Kentani (Destination) ecbrcad262(3204IW31009G10045104)From Mdantsane Rank, along R102 to Voortrekker Road, along N2 to Butterworth, along Kentani Road to Kentani Taxi Rank and return.
- Mdantsane (East London) (Origin), Idutywa (Destination) ecbrcad263(3204IW31008B10045105)From Mdantsane Rank, along R102 to Voortrekker Road, along N2 to Idutywa Taxi Rank and return.
- 25. Mdantsane (East London) (Origin), Queenstown (Destination) ecbrcad260(3204IW3100HT10045102)From authorized Mdantsane Rank, along N2 to King Williams Town, along R346 to Stutterheim, along N6 to authorized Queenstown Rank and return.
- 26. Mdantsane (East London) (Origin), Butterworth (Destination) ecbrcad261(3204IW31002F10045103)From Mdantsane Rank, along R102 to Voortrekker Road, along N2 to Butterworth Taxi Rank and return.
- 27. Mdantsane (East London) (Origin), Ilitha Township (Buffalo City Rural) (Destination) -

ecbrcad256(3204IW3204K400045097)From authorized Mdantsane Rank, along R102 to Ilitha/Ndevana and return.

- Mdantsane (East London) (Origin), Berlin (East London) (Destination) ecbrcad257(3204IW3204K500045099)From authorized Mdantsane Rank, along N2 to Berlin Rank/Border Technikon and return.
- 29. Mdantsane (East London) (Origin), King Williams Town (Destination) ecbrcad259(3204IW31009P00045101)From authorized Mdantsane Rank, along R102 and N2 to authorized Taxi Rank in King Williams Town and return.
- East London Taxi Rank (Origin), Siwalala Taxi Rank (Destination) ecbrcad029(30012M30014l10043051)From authorized East London Rank to Commercial Road, left into North East Expressway, right onto the N2 to authorized Umtata Rank and return.
- East London Taxi Rank (Origin), Port Elizabeth (Destination) ecbrcad025(30012M3100NP10043047)From authorized East London Rank to Western Ave, left into Grenville Road, right onto the N2 to authorized Port Elizabeth Rank and return.
- East London Taxi Rank (Origin), East London (Stopping Point 1), East London (Destination) ecbrcad001(30012M31004U00042984)From authorized East London Rank to any designated Taxi Stops within East London and return.
- Mdantsane (East London) (Origin), Mdantsane (East London) (Destination) ecbrcad238(3204IW3204IW00045073)From authorized Mdantsane Rank to any point within Mdantsane and return.
- 34. Mdantsane (East London) (Origin), Mdantsane (East London) (Destination) ecbrcad239(3204IW3204IW00045075)From Mdantsane Rank to any location within 20 km, incl. Emncotsho, Noncedo, Liberty, Mount Ruth, Kewuti and Newlands.
- 35. Mdantsane (East London) (Origin), East London (Destination) ecbrcad247(3204IW31004U00045084)From authorized Mdantsane Rank, along Ziphunzana Bypass to any authorized Taxi Rank/Taxi Stop in East London and return.
- Mdantsane (East London) (Origin), Mdantsane (East London) (Destination) ecbrcad246(3204IW3204IW00045083)From authorized Mdantsane Rank, along Mdantsane Access Road to any authorized Taxi Rank/Taxi Stop in East London and return.
- 37. Mdantsane (East London) (Origin), East London (Destination) ecbrcad248(3204IW31004U00045085)From authorized Mdantsane Rank, along R102 to any authorized Taxi Rank/Taxi Stop in East London and return.
- Mdantsane (East London) (Origin), Gonubie (East London) (Destination) ecbrcad250(3204IW3204CX00045088)From authorized Mdantsane Rank, along R102, Western Ave. and N2 to Gonubie Main Road to authorized Taxi Rank/Taxi Stop in Gonubie and return.

1) AOECALB149709 2) K. MBONJENI 6503300066088 3) NO.45 NU.16, MDANTSANE, EAST LONDON, 5201 MDANTSANE EAST LONDON AND DISTRICTS TAXI ASSOCIATION 4) New OL 5) 1 x 14 (Seating) 6) MDANTSANE EAST LONDON AND DISTRICTS TAXI ASSOCIATION 117 OXFORD STREET, EAST LONDON, 5200 Gazette Number: G201805 7.1.) Proposed List of Routes – ANNEXURE MELTA

7.1.1.) Minibus taxi-type service

1) AOECALB149723 2) K. MBONJENI 6503300066088 3) NO.45 NU.16, MDANTSANE, EAST LONDON, 5201 MDANTSANE EAST LONDON AND DISTRICTS TAXI ASSOCIATION 4) LECALB108408 Transfer of OL 5) 1 x 15 (Seating) 6) Gazette Number: G201805 7.1.) Proposed List of Routes – AS PER EXISTING MELTA ROUTES 7.1.1.) Minibus taxi-type service

1) AOECALB149724 2) K. MBONJENI 6503300066088 3) NO.45 NU.16, MDANTSANE, EAST LONDON, 5201 MDANTSANE EAST LONDON AND DISTRICTS TAXI ASSOCIATION 4) LECALB60709 Transfer of OL 5) 1 x 15 (Seating) 6) Gazette Number: G201805 7.1.) Proposed List of Routes – AS PER EXISTING MELTA ROUTES 7.1.1.) Minibus taxi-type service

1) AOECALB149743 2) NV Nunwana 6803131157084 3) 773 E Section, Needs Camp, East London, 5201 MDANTSANE EAST LONDON AND DISTRICTS TAXI ASSOCIATION 4) New OL 5) 1 x 15 (Seating) 6) MDANTSANE EAST LONDON AND DISTRICTS TAXI ASSOCIATION 117 OXFORD STREET, EAST LONDON, 5200 Gazette Number: G201805 7.1.) Proposed List of Routes – ANNEXURE MELTA 7.1.1.) Minibus taxi-type service

1) AOECALB149746 2) NV Nunwana 6803131157084 3) 773 E Section, Needs Camp, East London, 5201 MDANTSANE EAST LONDON AND DISTRICTS TAXI ASSOCIATION 4) New OL 5) 1 x 15 (Seating) 6) MDANTSANE EAST LONDON AND DISTRICTS TAXI ASSOCIATION 117 OXFORD STREET, EAST LONDON, 5200 Gazette Number: G201805 7.1.) Proposed List of Routes – ANNEXURE MELTA

7.1.1.) Minibus taxi-type service

1) AOECALB149869 2) Sigingxi Mboto 5710065291089 3) 1387 NEEDS CAMP, KIDDS BEACH, EAST LONDON, 5201 MDANTSANE EAST LONDON AND DISTRICTS TAXI ASSOCIATION 4) New OL 5) 1 x 15 (Seating) 6) Gazette Number: G201805 7.1.) Proposed List of Routes – ANNEXURE MELTA

7.1.1.) Minibus taxi-type service

1) AOECALB149975 2) BB Boti 7205120810088 3) 11 Hawkes Head Drive, Beacon Bay, EAST LONDON, 5241 MDANTSANE EAST LONDON AND DISTRICTS TAXI ASSOCIATION 4) New OL 5) 1 x 15 (Seating) 6) MDANTSANE EAST LONDON AND DISTRICTS TAXI ASSOCIATION 117 OXFORD STREET, EAST LONDON, 5200 Gazette Number: G201805

7.1.) Proposed List of Routes – ANNEXURE MELTA

7.1.1.) Minibus taxi-type service

1) AOECALB150019 2) M. MSUTHU 8006195477087 3) 55473 NOMPUMELELO, BONZA BAY, EAST LONDON, 5201 MDANTSANE UNCEDO SERVICE TÁXI ASSOCIATION 4) New OL 5) 1 x 15 (Seating) 6) Gazette Number: G201805 7.1.) Proposed List of Routes - ANNEXURE MELTA

7.1.1.) Minibus taxi-type service

#### ANNEXURE META

- East London Taxi Rank (Origin), Cape Town Taxi Rank(Cape Town) (Destination) ecbrcad026(30012M4000WB10043048)From 1. authorized East London Rank, along R72 via Port Alfred, then along N2 via Port Elizabeth and Somerset West to authorized Cape Town Rank and return.
- East London Taxi Rank (Origin), Cape Town Taxi Rank(Cape Town) (Destination) ecbrcad027(30012M4000WB10043049)From 2 authorized East London Rank to Western Ave, left into Grenville Road, right onto the N2 via King Williams Town and Somerset West to authorized Cape Town Rank and return.
- East London Taxi Rank (Origin), Durban Taxi Rank (Destination) ecbrcad030(30012M20018410043052)From authorized East 3 London Rank to Commercial Road, left into North East Expressway, right onto the N2 to authorized Durban Rank and return.
- East London Taxi Rank (Origin), Bloemfontein (Destination) ecbrcad031(30012M71001G10043053)From authorized East London Rank to Commercial Road, left onto the North East Expressway, left at the Traffic Circle, along the N6 to authorized Bloemfontein Rank and return.
- East London Taxi Rank (Origin), Johannesburg Taxi Rank (Destination) ecbrcad035(30012M1000Z310043057)From 5. authorized East London Rank to Commercial Road, left onto the North East Expressway, left at the Traffic Circle, along the N6 to Bloemfontein, join R30 through Welkom to Klerksdorp, join N12 via Potchefstroom, turn right to Carletonville, then right to authorized Johannesburg Rank and return.
- Mdantsane (East London) (Origin), East London (Destination) ecbrcad248(3204IW31004U00045085)From authorized 6. Mdantsane Rank, along R102 to any authorized Taxi Rank/Taxi Stop in East London and return.
- Berlin (East London) (Origin), Buffalo City Rural (Destination) ecbrcad077a(3204K531002A00162682)From Berlin Rank 7. to locations along R102, incl. Dongwe, Nkqonkqweni, Mncotsho and Pakamisa and return.
- 8. Border Technikon (East London) (Origin), Buffalo City Rural (Destination) - ecbrcad086a(320AFK31002A00162687)From Border Technikon to locations along R102, incl. Dongwe, Nkqonkqweni, Mncotsho and Pakamisa and return.
- Gonubie (East London) (Origin), Buffalo City Rural (Destination) ecbrcad152a(3204CX31002A00162689)From any 9. designated Taxi Stop in Gonubie to locations/resorts within 20 km and return.
- 10. East London Taxi Rank (Origin), COMMERCIAL (Quigney) (Via Point 1), North East Expressway (East London) (Via Point 2), N2 (East London) (Via Point 3), Butterworth (Destination) - ecbrcad013(30012M31002F10043027)From authorized East London Rank, along Commercial Road, join Northeast Expressway, along N2 to Butterworth Taxi Rank and return
- 11. East London Taxi Rank (Origin), Queenstown Taxi Rank (Destination) ecbrcad016(30012M30012K10043031)From authorized East London Rank to Commercial Road, left onto the North East Expressway, left at the Traffic Circle, along the N6 to authorized Queenstown Rank and return.
- 12. East London Taxi Rank (Origin), Port Elizabeth (Destination) ecbrcad024(30012M3100NP10043046)From authorized East London Rank, along R72 via Port Alfred, then along N2 to authorized Port Elizabeth Rank and return.
- 13. East London Taxi Rank (Origin), Port Elizabeth (Destination) ecbrcad025(30012M3100NP10043047)From authorized East London Rank to Western Ave, left into Grenville Road, right onto the N2 to authorized Port Elizabeth Rank and return.
- 14. East London Taxi Rank (Origin), Siwalala Taxi Rank (Destination) ecbrcad029(30012M30014l10043051)From authorized East London Rank to Commercial Road, left into North East Expressway, right onto the N2 to authorized Umtata Rank and return.
- 15. return. ecbrcad077(EC0ecbrcad0770044800)From Berlin Rank to locations along R102, incl. Dongwe, Nkgonkgweni, Mncotsho and Pakamisa and return
- 16. Area of Operation From any designated Taxi Stop in Gonubie to locations/resorts within 20 km and return. ecbrcad152(EC0ecbrcad1520044927)From any designated Taxi Stop in Gonubie to locations/resorts within 20 km and return
- 17. Mdantsane (East London) (Origin), Mdantsane (East London) (Destination) ecbrcad238(3204IW3204IW00045073)From authorized Mdantsane Rank to any point within Mdantsane and return.
- 18. Mdantsane (East London) (Origin), Mdantsane (East London) (Destination) ecbrcad239(3204IW3204IW00045075)From Mdantsane Rank to any location within 20 km, incl. Emncotsho, Noncedo, Liberty, Mount Ruth, Kewuti and Newlands.
- 19. Mdantsane (East London) (Origin), Mdantsane (East London) (Destination) ecbrcad240(3204IW3204IW00045076)From authorized Mdantsane Rank, along Mdantsane Access Road to East London, join Buffalo Street, Parkgates Road, Settlersway and R72 to Gulu, Kidds Beach, Charlton Kiwane Shelford, Sandile, Ncera, Tyushu, Bodiam, Hamburg, Openshaw, Xesi-B, Twecana, Mpongo, Tsaba, Twecu, Cwecweni-B, Thafeni, Altile, Hill, Gqala, Enkampini, Xhama, Zikhova, Ngqinisa, Mazikhanya, Dow, Dyam Dyam and KwaPhozi and return.

- 20. Mdantsane (East London) (Origin), Potsdam (East London) (Destination) ecbrcad241(3204IW320AFC00045077)From Mdantsane Rank, along R102 to Potsdam and return.
- 21. Mdantsane (East London) (Origin), Fort Jackson (East London) (Destination) - ecbrcad242(3204IW3204IS00045078)From Mdantsane Rank, along R102 and N2 to Fort Jackson and return.
- 22. Mdantsane (East London) (Origin), Da Gama (East London) (Destination) ecbrcad243(3204IW320AFX00045080)From Mdantsane Rank, along R102 to Da Gama and return.
- Mdantsane (East London) (Origin), Mouberg (East London) (Destination) ecbrcad244(3204IW320AFY00045081)From 23 Mdantsane Rank, along R102 to Mouberg and return.
- 24. Mdantsane (East London) (Origin), Embekweni (King Williams Town) (Destination) ecbrcad245(3204IW320AFZ00045082)From Mdantsane Rank, along N2 to King Williams Town, join R63 to Embekweni and return.
- 25. Mdantsane (East London) (Origin), Mdantsane (East London) (Destination) ecbrcad246(3204IW3204IW00045083)From authorized Mdantsane Rank, along Mdantsane Access Road to any authorized Taxi Rank/Taxi Stop in East London and return.
- 26. Mdantsane (East London) (Origin), East London (Destination) ecbrcad249(3204IW31004U00045086)From authorized Mdantsane Rank, along N2 to any authorized Taxi Rank/Taxi Stop in East London and return.
- 27. Mdantsane (East London) (Origin), Gonubie (East London) (Destination) ecbrcad250(3204IW3204CX00045088)From authorized Mdantsane Rank, along R102, Western Ave. and N2 to Gonubie Main Road to authorized Taxi Rank/Taxi Stop in Gonubie and return.
- 28. Mdantsane (East London) (Origin), Gonubie (East London) (Destination) ecbrcad251(3204IW3204CX00045089)From authorized Mdantsane Rank, along R102, Western Ave., N2, Northeast Expressway, Old Transkei Road, which becomes Gonubie Main Road to authorized Taxi Rank/Taxi Stop in Gonubie and return.
- 29. Mdantsane (East London) (Origin), Chalumna (Buffalo City Rural) (Destination) ecbrcad252(3204IW32048L00045090)From authorized Mdantsane Rank, along Mdantsane Access Road to Settlersway, proceed to Chalumna and return.
- 30. Mdantsane (East London) (Origin), Macleantown (Buffalo City Rural) (Destination) ecbrcad253(3204IW3204KJ00045093)From authorized Mdantsane Rank, along N6 to Macleantown/Kwetyana and return.
- 31. Mdantsane (East London) (Origin), Mooiplaas (Great Kei Rural) (Destination) ecbrcad254(3204IW3204DA10045095)From authorized Mdantsane Rank, along R102 and N2 to Mooiplaas and return.
- 32. Mdantsane (East London) (Origin), Mdantsane (East London) (Destination) ecbrcad255(3204IW3204IW00045096)From authorized Mdantsane Rank, along R102 and N2 to East Coast resorts/locations and return.
- 33. Mdantsane (East London) (Origin), Ilitha Township (Buffalo City Rural) (Destination) ecbrcad256(3204IW3204K400045097)From authorized Mdantsane Rank, along R102 to Ilitha/Ndevana and return.
- 34. Mdantsane (East London) (Origin), Berlin (East London) (Destination) ecbrcad257(3204IW3204K500045099)From authorized Mdantsane Rank, along N2 to Berlin Rank/Border Technikon and return.
- 35. Mdantsane (East London) (Origin), Berlin (East London) (Destination) ecbrcad258(3204IW3204K500045100)From authorized Mdantsane Rank, along R102 to Berlin Rank/Border Technikon and return.
- 36. Mdantsane (East London) (Origin), King Williams Town (Destination) ecbrcad259(3204IW31009P00045101)From authorized Mdantsane Rank, along R102 and N2 to authorized Taxi Rank in King Williams Town and return.

1) AOECALB149958 2) SE Manyoli 5005155824083 3) 73 Lombard Street, Saxilby, East London, 5247 Mdantsane East London taxi Association 4) New OL 5) 1 x 15 (Seating) 6) Mdantsane East London taxi Association Enothole Building, Room 6 Mdantsane Highway, Mdantsane, 5219 Gazette Number: G201805

7.1.) Proposed List of Routes – ANNEXURE META

7.1.1.) Minibus taxi-type service

1) AOECALB150022 2) LULAMA FIGLAN 7803170491088 3) 19 Lagoon View Drive, Beacon Bay, EAST LONDON, 5247 Mdantsane East London taxi Association 4) New OL 5) 1 x 6 (Seating) 6) Gazette Number: G201805 7.1.) Proposed List of Routes - ANNEXURE META

7.1.1.) Minibus taxi-type service

1) AOECALB150021 2) LULAMA FIGLAN 7803170491088 3) 19 Lagoon View Drive, Beacon Bay, EAST LONDON, 5247 Mdantsane East London taxi Association 4) New OL 5) 1 x 6 (Seating) 6) Gazette Number: G201805 7.1.) Proposed List of Routes - ANNEXURE META

7.1.1.) Minibus taxi-type service

1) AOECALB150162 2) V A Hulushe 5902105930087 3) 85 CROYDEN RD, CHISELHURST, EAST LONDON, 5247 Mdantsane East London taxi Association 4) New OL 5) 1 x 15 (Seating) 6) Mdantsane East London taxi Association Enothole Building, Room 6 Mdantsane Highway, Mdantsane, 5219 Gazette Number: G201805 7.1.) Proposed List of Routes - ANNEXURE META

7.1.1.) Minibus taxi-type service

1) AOECALB150097 2) K NXAFANI 6306025856084 3) 1837 NU 11 A, MDANTSANE, EAST LONDON, 5219 Mdantsane East London taxi Association 4) New OL 5) 1 x 15 (Seating) 6) Mdantsane East London taxi Association Enothole Building, Room 6 Mdantsane Highway, Mdantsane, 5219 Gazette Number: G201805 7.1.) Proposed List of Routes – ANNEXURE META

7.1.1.) Minibus taxi-type service

#### **ANNEXURE MUSTA**

- 1. East London (Origin), Cape Town CBD (City of Cape Town) (Destination) ecbrcad373(31004U4209SS10049924)From authorized East London Rank to Western Ave, left into Grenville Road, right onto the N2 via King Williams Town, Port Elizabeth, George, Riversdale and Somerset West to authorized Cape Town Rank and return.
- East London Taxi Rank (Origin), COMMERCIAL (Quigney) (Via Point 1), North East Expressway (East London) (Via Point 2), N2 (East London) (Via Point 3), Butterworth (Destination) - ecbrcad013(30012M31002F10043027)From authorized East London Rank, along Commercial Road, join Northeast Expressway, along N2 to Butterworth Taxi Rank and return
- East London (Origin), Cape Town CBD (City of Cape Town) (Destination) ecbrcad372(31004U4209SS10049923)From authorized East London Rank, along R72 via Port Alfred, then along N2 via Port Elizabeth, George, Riversdale and Somerset West to authorized Cape Town Rank and return.
- Mdantsane (East London) (Origin), Berlin (East London) (Destination) ecbrcad258(3204IW3204K500045100)From authorized Mdantsane Rank, along R102 to Berlin Rank/Border Technikon and return.
- Mdantsane (East London) (Origin), King Williams Town (Destination) ecbrcad259(3204IW31009P00045101)From authorized Mdantsane Rank, along R102 and N2 to authorized Taxi Rank in King Williams Town and return.
- 6. Mdantsane (East London) (Origin), Potsdam (East London) (Destination) ecbrcad241(3204IW320AFC00045077)From Mdantsane Rank, along R102 to Potsdam and return.
- Mdantsane (East London) (Origin), Fort Jackson (East London) (Destination) ecbrcad242(3204IW3204IS00045078)From Mdantsane Rank, along R102 and N2 to Fort Jackson and return.
- Mdantsane (East London) (Origin), Embekweni (King Williams Town) (Destination) ecbrcad245(3204IW320AFZ00045082)From Mdantsane Rank, along N2 to King Williams Town, join R63 to Embekweni and return.
- Mdantsane (East London) (Origin), Mdantsane (East London) (Destination) ecbrcad246(3204IW3204IW00045083)From authorized Mdantsane Rank, along Mdantsane Access Road to any authorized Taxi Rank/Taxi Stop in East London and return.
- Mdantsane (East London) (Origin), Ilitha Township (Buffalo City Rural) (Destination) ecbrcad256(3204IW3204K400045097)From authorized Mdantsane Rank, along R102 to llitha/Ndevana and return.
- 11. Mdantsane (East London) (Origin), Mdantsane (East London) (Destination) ecbrcad238(3204IW3204IW00045073)From authorized Mdantsane Rank to any point within Mdantsane and return.
- 12. Mdantsane (East London) (Origin), Mdantsane (East London) (Destination) ecbrcad239(3204IW3204IW00045075)From Mdantsane Rank to any location within 20 km, incl. Emncotsho, Noncedo, Liberty, Mount Ruth, Kewuti and Newlands.
- East London Taxi Rank (Origin), Johannesburg Taxi Rank (Destination) ecbrcad035(30012M1000Z310043057)From authorized East London Rank to Commercial Road, left onto the North East Expressway, left at the Traffic Circle, along the N6 to Bloemfontein, join R30 through Welkom to Klerksdorp, join N12 via Potchefstroom, turn right to Carletonville, then right to authorized Johannesburg Rank and return.
- East London Taxi Rank (Origin), Fort Beaufort (Destination) ecbrcad020(30012M31005Q10043041)From authorized East London Rank to Western Ave, left into Grenville Road, right onto the N2 to King Williams Town, join R63 to authorized Fort Beaufort Rank and return.
- 15. East London Taxi Rank (Origin), Peddie (Destination) ecbrcad021(30012M3100GP10043042)From authorized East London Rank, along N2 to Peddie Rank and return.
- East London Taxi Rank (Origin), Grahamstown (Destination) ecbrcad023(30012M31006E10043044)From authorized East London Rank to Western Ave, left into Grenville Road, right onto the N2 to authorized Grahamstown Rank and return.
- 17. East London Taxi Rank (Origin), Port Elizabeth (Destination) ecbrcad024(30012M3100NP10043046)From authorized East London Rank, along R72 via Port Alfred, then along N2 to authorized Port Elizabeth Rank and return.
- East London Taxi Rank (Origin), Port Elizabeth (Destination) ecbrcad025(30012M3100NP10043047)From authorized East London Rank to Western Ave, left into Grenville Road, right onto the N2 to authorized Port Elizabeth Rank and return.
- 19. East London Taxi Rank (Origin), Cape Town Taxi Rank(Cape Town) (Destination) -

ecbrcad028(30012M4000WB10043050)From authorized East London Rank to Western Ave, left into Grenville Road, right onto the N2 to King Williams Town, join R63 via Fort Beaufort and Somerset East to N9, along N9 to Aberdeen, along R61 to Beaufort West, along N1 through Laingsburg and Paarl to authorized Cape Town Rank and return.

- 20. East London Taxi Rank (Origin), Siwalala Taxi Rank (Destination) ecbrcad029(30012M30014l10043051)From authorized East London Rank to Commercial Road, left into North East Expressway, right onto the N2 to authorized Umtata Rank and return.
- 21. East London Taxi Rank (Origin), Durban Taxi Rank (Destination) ecbrcad030(30012M20018410043052)From authorized East London Rank to Commercial Road, left into North East Expressway, right onto the N2 to authorized Durban Rank and return.
- 22. East London Taxi Rank (Origin), Bloemfontein (Destination) ecbrcad031(30012M71001G10043053)From authorized East London Rank to Commercial Road, left onto the North East Expressway, left at the Traffic Circle, along the N6 to authorized Bloemfontein Rank and return.
- 23. East London Taxi Rank (Origin), Bloemfontein (Destination) ecbrcad032(30012M71001G10043054)From authorized East London Rank to Western Ave, left into Grenville Road, right onto the N2 to King Williams Town, along R346 to join N6, continue via Stutterheim to authorized Bloemfontein Rank and return.
- 24. East London Taxi Rank (Origin), Welkom (Destination) ecbrcad033(30012M7100MF10043055)From authorized East London Rank to Commercial Road, left onto the North East Expressway, left at the Traffic Circle, along the N6 to Bloemfontein, join R30 through Theunissen to authorized Welkom Rank and return.
- 25. East London Taxi Rank (Origin), Idutywa (Destination) ecbrcad015(30012M31008B10043030)From authorized East London Rank, along Commercial Road, join Northeast Expressway, along N2 to Butterworth to Idutywa Rank and return.
- 26. East London Taxi Rank (Origin), Queenstown Taxi Rank (Destination) ecbrcad016(30012M30012K10043031)From authorized East London Rank to Commercial Road, left onto the North East Expressway, left at the Traffic Circle, along the N6 to authorized Queenstown Rank and return.
- 27. East London Taxi Rank (Origin), Queenstown Taxi Rank (Destination) ecbrcad017(30012M30012K10043032)From authorized East London Rank to Western Ave, left into Grenville Road, right onto the N2 to King Williams Town, along R346 to join N6, continue via Stutterheim and Cathcart, turn left into R345 to Whittlesea, along R67 to authorized Queenstown Rank and return.
- East London Taxi Rank (Origin), Queenstown Taxi Rank (Destination) ecbrcad018(30012M30012K10043033)From authorized East London Rank to Western Ave, left into Grenville Road, right onto the N2 to King Williams Town, along R346 to join N6, continue via Stutterheim and Cathcart to authorized Queenstown Rank and return.
- 29. East London Taxi Rank (Origin), Port Alfred (Destination) ecbrcad019(30012M3100HC10043034)From authorized East London Rank, along R72 to authorized Port Alfred Rank and return.

1) AOECALB149727 2) S.W. Rani 6107185548085 3) 2801 Nu.7, Mdantsane, 5219 MDANTSANE UNCEDO SERVICE TAXI ASSOCIATION 4) New OL 5) 1 x 14 (Seating) 6) Gazette Number: G201805 7.1.) Proposed List of Routes – ANNEXURE MUSTA 7.1.1.) Minibus taxi-type service

1) AOECALB149797 2) M MANDLA 6303195885084 3) 1568 NU 6, MDANTSANE, EAST LONDON, 5219 MDANTSANE UNCEDO SERVICE TAXI ASSOCIATION 4) New OL 5) 1 x 6 (Seating) 6) MDANTSANE UNCEDO SERVICE TAXI ASSOCIATION ROOM I 4TH FLOOR, MDANTSANE, 5219 Gazette Number: G201805 7.1.) Proposed List of Routes – ANNEXURE MUSTA

7.1.1.) Minibus taxi-type service

1) AOECALB150164 2) L. LAWANA 8812256269085 3) 3317 NU2, MDANTSANE, EAST LONDON, 5200 MDANTSANE UNCEDO SERVICE TAXI ASSOCIATION 4) New OL 5) 1 x 15 (Seating) 6) MDANTSANE UNCEDO SERVICE TAXI ASSOCIATION ROOM I 4TH FLOOR, MDANTSANE, 5219 Gazette Number: G201805 7.1.) Proposed List of Routes – ANNEXURE MUSTA

7.1.1.) Minibus taxi-type service

1) AOECALB150160 2) N. NGXOKELA 8110090504084 3) 494 NU9, MDANTSANE, 5219 MDANTSANE UNCEDO SERVICE TAXI ASSOCIATION 4) New OL 5) 1 x 15 (Seating) 6) MDANTSANE UNCEDO SERVICE TAXI ASSOCIATION ROOM I 4TH FLOOR, MDANTSANE, 5219 Gazette Number: G201805

7.1.) Proposed List of Routes – ANNEXURE MUSTA

7.1.1.) Minibus taxi-type service

1) AOECALB150211 2) M. QONDO 7006245799085 3) 241, MBOLOMPENI LOCATION, BERLIN, 5200 MDANTSANE UNCEDO SERVICE TAXI ASSOCIATION 4) New OL 5) 1 x 15 (Seating) 6) MDANTSANE UNCEDO SERVICE TAXI ASSOCIATION ROOM I 4TH FLOOR, MDANTSANE, 5219 Gazette Number: G201805 7.1.) Proposed List of Routes – ANNEXURE MUSTA

7.1.1.) Minibus taxi-type service

1) AOECALB150217 2) Mzodumo Godfree Sijadu 65070158710838) 653 NU 15, Mdantsane, 5219 MDANTSANE UNCEDO SERVICE TAXI ASSOCIATION 4) New OL 5) 1 x 21 (Seating) 6) Gazette Number: G201805 7.1.) Proposed List of Routes – ANNEXURE MUSTA

7.1.1) Proposed List of Routes – ANNEXOR 7.1.1.) Minibus taxi-type service

(.1.1.) Millibus taxi-type service

1) AOECALB150218 2) Mzodumo Godfree Sijadu 65070158710838) 653 NU 15, Mdantsane, 5219 MDANTSANE UNCEDO SERVICE TAXI ASSOCIATION 4) New OL 5) 1 x 15 (Seating) 6) Gazette Number: G201805

7.1.) Proposed List of Routes - ANNEXURE MUSTA

7.1.1.) Minibus taxi-type service

#### ANNEXURE NQTA

- 1. Nqamakwe (Origin), Nqamakwe (Destination) ecbrcad282(3100FQ3100FQ00045130)From Nqamakwe Rank to Locations within 15 km, including Hlobo, Nyidlana and Kotane and return.
- Nqamakwe (Origin), Butterworth (Destination) ecbrcad283(3100FQ31002F00045131)From Nqamakwe Rank, along R409, join N2 to Butterworth and return.
- 3. Nqamakwe (Origin), Idutywa (Destination) ecbrcad284(3100FQ31008B10045133)From Nqamakwe Rank, along R409, join N2 to Idutywa Rank and return.
- 4. Nqamakwe (Origin), Tsomo (Destination) ecbrcad285(3100FQ3100L210045134)From Nqamakwe Rank, along R409 to Tsomo and return.
- 5. Nqamakwe (Origin), Stutterheim (Destination) ecbrcad286(3100FQ3100KA10045135)From Nqamakwe Rank, along R409 to Tsomo, join unmarked road via Bolo Reserve to Stutterheim Rank and return.
- 6. Nqamakwe (Origin), East London Taxi Rank (Destination) ecbrcad287(3100FQ30012M10045136)From Nqamakwe Rank, along R409, along N2, join Northeast Expressway to authorized East London Rank and return.
- 7. Nqamakwe (Origin), Port Elizabeth (Destination) ecbrcad288(3100FQ3100NP10045169)From Nqamakwe Rank, along R409, join N2 to East London, join R72 via Port Alfred, join N2 to authorized Port Elizabeth Rank and return.
- 8. Nqamakwe (Origin), Port Elizabeth (Destination) ecbrcad289(3100FQ3100NP10045170)From Nqamakwe Rank, along R409, join N2 to Komga, along R63 to King Williams Town, join N2 to authorized Port Elizabeth Rank and return.
- Nqamakwe (Origin), Cape Town Taxi Rank(Cape Town) (Destination) ecbrcad290(3100FQ4000WB10045171)From Nqamakwe Rank, along R409, join N2 to Komga, join R63 via King Williams Town, join R63 via Somerset East, join R75 to N9, along N9 to Aberdeen, along R61 to Beaufort West, along N1 via Paarl to authorized Cape Town Rank and return.
- Nqamakwe (Origin), Johannesburg Taxi Rank (Destination) ecbrcad291(3100FQ1000Z310045172)From Nqamakwe Rank, along R409 via Tsomo to R61, along R61, join N6 via Aliwal North, join N1 bypassing Bloemfontein via Kroonstad to authorized Johannesburg Rank and return.
- 11. Nqamakwe (Origin), Johannesburg Taxi Rank (Destination) ecbrcad292(3100FQ1000Z310045173)From Nqamakwe Rank, along R409 via Tsomo to R61, along R61, join N6 via Aliwal North to Bloemfontein, join R30 to Klerksdorp, join N12 to Potchefstroom, turn right to Carletonville, then right to authorized Johannesburg Rank and return.
- 12. Nqamakwe (Origin), Johannesburg Taxi Rank (Destination) ecbrcad2870(3100FQ1000Z310216143)From Ngqamakwe taxi rank proceed straight to N6 to Tsomo, Cofimvaba, Queenstown, Jamestown, drop and pickup proceed to Aliwal North drop and pickup proceed to M2 Rouxville drop and pickup, Smithfield drop and pickup, Riedersburg, drop and pickup, Bloemfontein station, drop and pickup,Wynburg,M2 East, turn left into Rissik street and turn left in N1 into Ventersburg, Kroonstad proceed straight and join De Villiers street into Johannesburg Park city taxi rank and return on the same route.Or from Ngqamakwe taxi rank turn left to Ndabakazi to join N2 to Butterworth, proceed to Idutywa, Umtata,Tsolo, Qumbu, Mt.Frere, Mt.Ayliff, Kokstad, Mzimkhulu, Xopo, proceed straight and turn left into R52 in Richmond, turn left into Duncan street proceed straight into Mooi river Escort, Harrismith,Warden, Villers,Heidelburg,or Along R393 towards Elliot via Barkly East, join R58 and turn off along R392 towards Sterkspruit, join R726 towards Zastron or along N1 join N5 via Winburg, Senekal, Bethlehem to Johannesburg taxi rank and return on the same route
- 1) AOECALB150170 2) Mandla Elphingstone Gijana 6308245903084 3) P.O. Box 28, Nqamakwe, 4990 Ngqamakwe Taxi Association 4) New OL 5) 1 x 15 (Seating) 6) Gazette Number: G201805
- 7.1.) Proposed List of Routes ANNEXURE NQTA
- 7.1.1.) Minibus taxi-type service

# **ANNEXURE PDTA**

- 1. Peddie (Origin), Cape Town Taxi Rank(Cape Town) (Destination) ecbrcad302(3100GP4000WB10045185)From authorized Peddie Rank, along N2 via Port Elizabeth and Somerset West to authorized Cape Town Rank and return.
- Peddie (Origin), Johannesburg Taxi Rank (Destination) ecbrcad309(3100GP1000Z310045193)From authorized Peddie Rank, along N2 to King Williams Town Rank, along R346 to join N6 via Queenstown, join N1 bypassing Bloemfontein via Kroonstad to authorized Johannesburg Rank and return.
- Peddie (Origin), Johannesburg Taxi Rank (Destination) ecbrcad310(3100GP1000Z310045194)From authorized Peddie Rank, along N2 to King Williams Town, along R346, along N6 to Bloemfontein, join R30 to Klerksdorp, join N12 to Potchefstroom, turn right to Carletonville, then right to authorized Johannesburg Rank and return.
- 4. Peddie (Origin), Durban Taxi Rank (Destination) ecbrcad314(3100GP20018410045200)From authorized Peddie Rank, along N2 to King Williams Town Rank, along R63 via Komga, join N2 to authorized Durban Rank and return.

- Peddie (Origin), Cape Town Taxi Rank(Cape Town) (Destination) ecbrcad303(3100GP4000WB10045186)From authorized Peddie Rank, along N2, join R67 to Fort Beaufort, along R63 via Cookhouse and Somerset East, join N9 to Aberdeen, along R61 to Beaufort West, along N1 via Paarl to authorized Cape Town Rank and return.
- Peddie (Origin), King Williams Town (Destination) ecbrcad297(3100GP31009P10045178)From authorized Peddie Rank, along N2 to King Williams Town and return.
- 7. Peddie (Origin), Peddie (Destination) ecbrcad294(3100GP3100GP00045175)From authorized Peddie Rank to Jaman Village, Runlets, Hlosini, Mqwashu, Mankone, Horton, Rufa, Lubalele, Breadfast Vley, Qomnyena, Baltein, Gciniso, Lewiswood, Qeto, Lower, Gwalana, Mpeko, Mgebaba, Prudhoe, Sigingqini, Nggowa, Nyeleni, Tuba, Benton, Soweto, Neer, Mahlubini, Dabane, Feni, Nompumelelo Hosp., Nobumba, Lewiswood, Woodlands, Pikoli, Ndalmbe, Ndweyana, Glenmore, Ntoloko, Moxhegweni, Ntshamanzi, Lujiko, Mission, Cisirha, Crossmana, Nggwenerhana, NtsinekanaTuku and Wesley and return.
- 8. Peddie (Origin), Langa Taxi Rank (Destination) ecbrcad29791(3100GP40013910218930)From Peddie taxi rank via N2 to King Williamstown taxi rank drop and pickup to Alice taxi rank,drop and pickup to FortBeafort taxi rank,drop and pickup to Adelaide proceed to to Bedford,Cookhouse,Peaston,Graaf-Reinet drop and pickup to Beaufort West drop and pickup to Prince Albert,Laingsbergdropo and pickup to Touwsriver,proceed to Worcester drop and pickup to Paarl drop and pickup to Stellenbosch taxi rank drop and pickup to Bellville drop and pickup to Langa taxi rank and return on the same route
- 9. Peddie (Origin), Ixopo (Destination) ecbrcad29790(3100GP21008Q10218923)From Peddie taxi rank via N2 to King Williamstown drop and pickup to Komga, proceed to Butterworth taxi rank drop and pickup to Idutywa taxi rank,proceed to Mtata taxi rank drop and pickup to Qumbu, proceed to Mount Frere,MountAyliff,Kokstad drop and pickup to Wezo, Harding drop and pickup to Mzimkhulu, drop and pickup, Port Shepstone proceed to Durban taxi rank drop and pickup to Pietermaritzberg,Richmond,Ixopo drop and pickup and return on the same route
- 10. Peddie (Origin), Langa Taxi Rank (Destination) ecbrcad2999(3100GP40013910218917)From Peddie taxi rank via N2 to Grahamstown taxi rank drop and pickup to Port Port Elizabeth, drop and pickup to Jeffreys Bay proceed to Humansdorp, Plettenberg Bay drop and pickup to Knysna, George, Mossellbay drop and pickup to Albertinia, Riversdale drop and pickup to Swellendam Heidelburg Riversonderende, Caledon proceed to Grabou taxi rank drop and pickup to Strand and Somerset West, proceed to Mfuleni taxi rank drop and pickup to Khayelitsha taxi rank drop and pickup to Nyanga East taxi rank, proceed to Gugulethu taxi rank drop and pickup to Phillip taxi rank to Langa taxi rank in stock road, proceed to Fishoek taxi rank drop and pickup and return on the same hoek
- 11. Peddie (Origin), Peddie (Destination) ecbrcad293(3100GP3100GP00045174)From Peddie Rank to any point whithin Peddie, including Peddie Extension and return.

1) AOECALB149921 2) Ncedo MAGILINDANE 8406275569086 3) P.O. Box 233, PEDDIE, 5640 PEDDIE TAXI ASSOCIATION 4) New OL 5) 1 x 13 (Seating) 6) Gazette Number: G201805

7.1.) Proposed List of Routes – ANNEXURE PDTA

7.1.1.) Minibus taxi-type service

# **ANNEXURE SHTA**

- 1. Stutterheim (Origin), Stutterheim (Destination) ecbrcad318(3100KA3100KA00045204)From authorized Stutterheim Rank, Freshwater, Stanhope, Jersyvalle, Ezizeni, Ndlovini, Ndumangeni, Bamvana, Bongweni, Rawini, Ngqanda, Dohne, Heckel Villages, Joe Lentz Forest Products, Izidengu New Sites, Kubusie and Nothenga Villages and return.
- 2. Stutterheim (Origin), Cathcart (Destination) ecbrcad319(3100KA31002T00045206)From authorized Stutterheim Rank, along N6 to Cathcart Rank and return.
- 3. Stutterheim (Origin), Queenstown Taxi Rank (Destination) ecbrcad320(3100KA30012K10045207)From authorized Stutterheim Rank, along N6 to authorized Queenstown Rank and return.
- 4. Stutterheim (Origin), King Williams Town (Destination) ecbrcad321(3100KA31009P10045208)From authorized Stutterheim Rank, along R346 to authorized King Williams Town Rank and return.
- 5. Stutterheim (Origin), East London Taxi Rank (Destination) ecbrcad322(3100KA30012M10045210)From authorized Stutterheim Rank, along N6, join Northeast Expressway to authorized East London Rank and return.
- 6. Stutterheim (Origin), Grahamstown (Destination) ecbrcad323(3100KA31006E10045211)From authorized Stutterheim Rank, along R346 to King Williams Town Rank, along N2 to authorized Grahamstown Rank and return.
- 7. Stutterheim (Origin), Port Elizabeth (Destination) ecbrcad324(3100KA3100NP10045212)From authorized Stutterheim Rank, along R346 to King Williams Town, along N2 to authorized Port Elizabeth Rank and return.
- 8. Stutterheim (Origin), George (Destination) ecbrcad325(3100KA41006410045213)From authorized Stutterheim Rank, along R346 to King Williams Town, along N2 via Port Elizabeth to authorized George Rank and return.
- Stutterheim (Origin), Cape Town Taxi Rank(Cape Town) (Destination) ecbrcad326(3100KA4000WB10045215)From authorized Stutterheim Rank, along R346 to King Williams Town, along N2 via Port Elizabeth and Somerset West to authorized Cape Town Rank and return.
- 10. Stutterheim (Origin), Aliwal North (Destination) ecbrcad327(3100KA31000D10045216)From authorized Stutterheim Rank, along N6 to authorized Aliwal North Rank and return.

- 11. Stutterheim (Origin), Bloemfontein (Destination) ecbrcad328(3100KA71001G10045217)From authorized Stutterheim Rank, along N6 to authorized Bloemfontein Rank and return.
- 12. Stutterheim (Origin), Welkom (Destination) ecbrcad329(3100KA7100MF10045218)From authorized Stutterheim Rank, along N6 via to Bloemfontein, join N1, along R30 to authorized Welkom Rank and return.
- Stutterheim (Origin), Johannesburg Taxi Rank (Destination) ecbrcad330(3100KA1000Z310045220)From authorized Stutterheim Rank, along N6 towards Bloemfontein, join the N1 and bypass Bloemfontein, along N1 via Kroonstad and the Kroonval Toll Gate to authorized Johannesburg Rank and return.
- 14. Stutterheim (Origin), Johannesburg Taxi Rank (Destination) ECBRC1129(3100KA1000Z310207759)From Stutterheim taxi rank along N6 to Cathcart, Queenstown, Jamestown, Aliwal North, Rouxville, Smithfield, Reddensburg, via Bloemfontein drop and pickup join N1 to Kroonstad, Parys, Sasolburg drop and pickup,Klerksdorp,drop and pickup,Portchefstroom drop and pickup, Caltonville,drop and pickup,to Johannesburg Park Station, drop and pickup and return on the same route
- 15. Stutterheim (Origin), Rustenburg Taxi Rank(Rustenburg) (Destination) ECBRC11221(3100KA6000YJ10207760)From Stutterheim taxi rank join N6 to Cathcart,Queenstown,Jamestown Aliwal North,drop and pickup, Rouxville, Smithfield, Reddensburg, via Bloemfontein, Randfort, Theunissen, Welkom, Odendaalsrus,drop and pickup, Bothaville, Orkney, drop and pickup, Klerksdorp, Ventersdorp, drop and pickup, derby,join R24 to N4 to Rustenburg drop and pickup and return in the same route
- 16. Stutterheim (Origin), Cape Town Taxi Rank(Cape Town) (Destination) ECBRC11222(3100KA4000WB10207761)From Stutterheim taxi rank join R346 to KingWilliamstown,join N2 to Peddie,Grahamstown,Port Elizabeth taxi rank,drop and pickup,Hermanus, JeffreysBay,Knysna, Plettenburg Bay drop and pickup,Mosselbay drop and pickup,Riversdale, Hieldeburg,Swellendam,Riviersonderend,Caledon drop and pickup,Strand, Somerset west,drop and pickup,to Cape Town taxi rank drop and pickup and return in the same route
- 17. Stutterheim (Origin), Durban Taxi Rank (Destination) ECBRC11223(3100KA20018410207762)From Stutterheim taxi rank join R63 to Komga join N2 to Butterworth,drop and pickup,ldutywa, Umtata,drop and pickup, Tsolo, Qumbu,drop and pickup, Mt.Frere, Mt.Ayliff,Kokstad drop and pickup,Harding, PortSherpston drop and pickup,Scottburg, drop and pickup, Amanzimtoti, drop and pickup,Port Edward, drop and pickup,to Durban taxi rank drop and pickup to Stanger, drop and pickup to Mpangeni drop and pickup to RichardsBay, drop and pickup to Hluhluwe, drop and pickup to Bhayela, drop and pickup to Nongoma drop and pickup to Vryheid, drop and pickup to Nongoma drop and pickup to Vryheid, drop and pickup to Join R33 and join N2 to Piet Retief drop and pickup and return in the same route
- 1) AOECALB149856 2) Samfumfu MANYISANA 56122754720893) P.O. Box 675, STUTTERHIEM, 4930 Stutterheim Taxi Association 4) New OL 5) 1 x 6 (Seating) 6) Stutterheim Taxi Association P.O Box 249, Stutterheim, 4930 Gazette Number: G201805
- 7.1.) Proposed List of Routes ANNEXURE SHTA

7.1.1.) Minibus taxi-type service

# ANNEXURE WVUTA

- Willowvale (Origin), Johannesburg Taxi Rank (Destination) ecbrcad341(3100MS1000Z310045232)From Willowvale Rank, along R408 to Idutywa, along N2 via Butterworth, along R409 via Nqamakwe, along R61 to Engcobo, along road via Cala Pass to Elliot, along R58 via Barkly East and Lady Grey, along R392 via Sterkspruit, along R726 via Zastron, along R26 via Wepener, Hobhouse, Lady Brand to Clocolan, along R708 to Marquard, along R707 to Senekal, along R720 via Steynsrus, along R34 to Heilbron, along R57 to authorized Johannesburg Rank and return.
- Idutywa (Origin), Pretorius & Van Der Waldt (Pretorius & Van Der Waldt) (Destination) ecbrcad342(31008B1000L810045233)From Willowvale Rank, along R408 to Idutywa, along N2 via Butterworth, right along R409 via Nqamakwe, along R61, along N6 via Queenstown, bypass Bloemfontein along N1 to Kroonstad, along R76 via Orkney to Klerksdorp, along N12 via Potchefstroom to Johannesburg, along N1 to authorized Pretoria Rank and return.
- Willowvale (Origin), Durban Taxi Rank (Destination) ecbrcad343(3100MS20018410045236)From Willowvale Rank, along R408 to Idutywa, along N2 via Mount Frere, along R56 via Richmond to Pietermaritzburg, along N3 to authorized Durban Rank and return.
- 4. Willowvale (Origin), Willowvale (Destination) ecbrcad331(3100MS3100MS00045221)From Willowvale Rank to any point within Willowvale and return.
- 5. Willowvale (Origin), Willowvale (Destination) ecbrcad332(3100MS3100MS00045222)From Willowvale Rank to Locations within the Mbashe/Mnquma Municipal area and return.
- Willowvale (Origin), Butterworth (Destination) ecbrcad333(3100MS31002F10045223)From Willowvale Rank, along R408 to Idutywa, along N2 to Butterworth Rank and return.
- 7. Willowvale (Origin), Butterworth (Destination) ecbrcad334(3100MS31002F10045224)From Willowvale Rank, along unmarked roads via Weza, Nqadu, Quaninge, Cofutweni, Qora, Magalakengqe and Bika to Butterowrth Rank and return.
- Willowvale (Origin), Port Elizabeth (Destination) ecbrcad337(3100MS3100NP10045227)From Willowvale Rank, along R408 to Idutywa, along N2 to Komga, join R63 via King Williams Town, along N2 to authorized Port Elizabeth Rank and return.
- 9. Willowvale (Origin), Cape Town Taxi Rank(Cape Town) (Destination) ecbrcad338(3100MS4000WB10045228)From Willowvale Rank, along R408 to Idutywa, along N2 to Komga, along R63 to King Williams Town, along N2 via Port

Elizabeth and Somerset West to authorized Cape Town Rank and return.

- Willowvale (Origin), King Williams Town (Destination) ecbrcad336(3100MS31009P10045226)From Willowvale Rank, along R408 to Idutywa, along N2 to Komga, along R63 via Kei Road to authorized King Williams Town Rank and return.
- 11. Willowvale (Origin), Idutywa (Destination) ecbrcad335(3100MS31008B00045225)From Willowvale Rank, along R408 via Townships to Idutywa Rank and return.
- 12. Willowvale (Origin), Cape Town Taxi Rank(Cape Town) (Destination) ecbrcad339(3100MS4000WB10045229)From Willowvale Rank, along R408 to Idutywa, along N2 via Butterworth, right along R409 via Nqamakwe, along R61, along N6 to Queenstown, along R61 via Cradock, along N9 to Aberdeen, along R61 to Beaufort West, along N1 via Paarl to authorized Cape Town Rank and return.
- 13. Willowvale (Origin), Saldanha Taxi Rank(Saldanha Road) (Destination) ecbrcad340(3100MS40014G10045231)From Willowvale Rank, along R408 to Idutywa, along N2 to Komga, along R63 to King Williams Town, along N2 via Port Elizabeth and Somerset West to Cape Town, along N7 to Malmesbury, along R45 to Vredenburg, along R27 to authorized Saldanha Bay Rank and return.

1) AOECALB150024 2) SM NDINISA 5310065166082 3) P.O BOX 194, MAHASA A/A, WILLOWVALE, 5040 WILLOWVALE UNCEDO SERVICE TAXI ASSOCIATION 4) New OL 5) 1 x 15 (Seating) 6) Gazette Number: G201805 7.1.) Proposed List of Routes – ANNEXURE WVUTA 7.1.1) Minibus taxi-type service

#### **ANNEXURE XDTA**

- Middeldrift (Middeldrift) (Origin), Port Elizabeth (Destination) ecbrcad276(3204EF3100NP10045121)From Middeldrift Rank, along R63 to Fort Beaufort Rank, along R67, along N2 via Grahamstown to authorized Port Elizabeth Rank and return.
- Middeldrift (Middeldrift) (Origin), Queenstown Taxi Rank (Destination) ecbrcad273(3204EF30012K10045118)From Middeldrift Rank, along R63 to Fort Beaufort, along R67 via Whittlesea, along R61 to authorized Queenstown Rank and return.
- Middeldrift (Middeldrift) (Origin), Queenstown Taxi Rank (Destination) ecbrcad274(3204EF30012K10045119)From Middeldrift Rank, along R63 to King Williams Town, along R346 to Stutterheim, along N6 to authorized Queenstown Rank and return.
- Middeldrift (Middeldrift) (Origin), Middeldrift (Middeldrift) (Destination) ecbrcad270(3204EF3204EF00045114)From Middeldrift Rank, along R63 and unmarked gravel roads to Cildara, Burnshill, Amatola Basin, Ngcabasa, Debe Marele, Gqadushe, Cwaru, Ngcwazi, Dikidikana and Saki Villages and return.
- 5. Middeldrift (Middeldrift) (Origin), Alice (Destination) ecbrcad271(3204EF31000B00045115)From Middeldrift Rank, along R63 to Alice Rank and return.
- 6. Middeldrift (Middeldrift) (Origin), King Williams Town (Destination) ecbrcad272(3204EF31009P10045116)From Middeldrift Rank, along R63 to authorized King Williams Town Rank and return.
- 7. Middeldrift (Middeldrift) (Origin), Durban Taxi Rank (Destination) ecbrcad281(3204EF20018410045129)From Middeldrift Rank, along R63 via King Williams Town and Kei Road to Komga, along N2 to authorized Durban Rank and return.
- 8. Middeldrift (Middeldrift) (Origin), Port Elizabeth (Destination) ecbrcad275(3204EF3100NP10045120)From Middeldrift Rank, along R63, along N10 via Cookhouse, along N2 to authorized Port Elizabeth Rank and return.
- Middeldrift (Middeldrift) (Origin), Cape Town Taxi Rank(Cape Town) (Destination) ecbrcad277(3204EF4000WB10045122)From Middeldrift Rank, along R63 to Fort Beaufort, along R67, along N2 via Grahamstown and Somerset West to authorized Cape Town Rank and return.
- Middeldrift (Middeldrift) (Origin), Cape Town Taxi Rank(Cape Town) (Destination) ecbrcad278(3204EF4000WB10045124)From Middeldrift Rank, along R63, along N10 via Cookhouse, along N2 via Port Elizabeth and Somerset West to authorized Cape Town Rank and return.
- Middeldrift (Middeldrift) (Origin), Johannesburg Taxi Rank (Destination) ecbrcad279(3204EF1000Z310045125)From Middeldrift Rank, R63 to Alice, along R67, along R61 to Queenstown, along N6 via Aliwal North, along N1 bypassing Bloemfontein via Kroonstad and Vanderbijlpark to authorized Johannesburg Rank and return.
- Middeldrift (Middeldrift) (Origin), Siwalala Taxi Rank (Destination) ecbrcad280(3204EF30014I10045128)From Middeldrift Rank, along R63 via King Williams Town to Komga, along N2 to authorized Umtata Rank and return.
- 13. King Williams Town (Origin), Middeldrift (Middeldrift) (Destination) ecbrcad23(31009P3204EF10208134)From KingWilliamstown along R63 to Debe Nek, Nonaliti, Xhukwane, and return on the same route
- King Williams Town (Origin), Qibira (Nkonkobe Rural) (Destination) ecbrcad2810(31009P3203QK10208136)From KingWilliamstown along R63 to Debe Nek, Trust no1,Trust no.2, James,to Khulile,Phewuleni Qhibira and return on the same route
- 15. King Williams Town (Origin), Middeldrift (Middeldrift) (Destination) ecbrcad2011(31009P3204EF10208138)From KingWilliamstown join R63 to Ngcamngeni via Rabe and return on the same route

- 16. Middeldrift (Middeldrift) (Origin), Mayipase (Nkonkobe Rural) (Destination) ecbrcad2012(3204EF3203T300208139)From Xesi Debe join R63 proceed to Ezihlahleni, Mayipase, Ntonga and return on the same route
- 17. Middeldrift (Origin), Nyanga (Mitchells Plain) (Destination) ecbrcad2013(3100DP4200SE10208140)From Xesi Debe join R63 towards Alice, Fortbeaufort, Adelaide, Bedford, Cookhouse, Somerset East, Pearston, GraafReinet, join N9 towards Abedeen, via Beaufort West, join N1 via Lainsburg, TouwsRiver, Worcester, Paarl,drop and pickup proceed to Kraaifontein,Bellville, drop and pickup proceed to Nyanga drop and pickup and return on the same route

1) AOECALB149716 2) WINKIE NGWEYE 6308175868083 3) P.O. BOX 3694, King williams Town, 5600 XESI DEBE TAXI ASSOCIATION 4) New OL 5) 1 x 15 (Seating) 6) Gazette Number: G201805 7.1.) Proposed List of Routes – ANNEXURE XDTA

7.1.1.) Minibus taxi-type service

1) AOECALB149866 2) Mcebisi Mbangi 7601165824085 3) P.O. Box 30, Debenek, MIDDLEDRIFT, 5604 XESI DEBE TAXI ASSOCIATION 4) New OL 5) 1 x 15 (Seating) 6) XESI DEBE TAXI ASSOCIATION MANGCONDE MAIN STREET, MIDDLEDRIFT, 5685 Gazette Number: G201805

7.1.) Proposed List of Routes - ANNEXURE XDTA

7.1.1.) Minibus taxi-type service

#### GOODWOOD

Address to which representations must be submitted: The Secretary, Local Road Transportation Board, Private Bag X8, Goodwood, 7460, and the respective applicant.

Adres waarheen vertoë gerig moet word: Die Sekretaris, Plaaslike Padvervoerraad, Privaat Sak X8, Goodwood, 7460, en die betrokke applikant.

Full particulars in respect of each application are open to inspection at the Local Road Transportation Board's Office, 5 Magnolia, Valencia Park, 1201.

Volle besonderhede ten opsigte van elke aansoek lê ter insae by die Plaaslike Padvervoerraad se Kantoor, Magnolia 5, Valencia Park, 1201.

FROM/VAN: 2018/09/21 FROM/VAN: 2018/09/21 TO/TOT: 2018/09/21 TO/TOT: 2018/09/21 OP.8407321. (2) WILLIAMS BELMONT VERNON BV ID NO 7507115182088. (3) DISTRICT: KNYSNA. POSTAL ADDRESS: 39 MANTJY STREET, KWANOKUTHULA, PLETTENBERG BAY, 6600. (4) NEW APPLICATION. (5) 1 X 16 PASSENGERS. (6) THE CONVEYANCE OF OTHER. (7) AUTHORITY: MINIBUS TAXI SERVICES

\_\_\_\_\_

777 KWANONKUTHULA - PLETTENBERG BAY

FROM TAXI RANK AT CORNER OF SKOSANA AND SISHUBU STREETS KWANONKUTHULA, INTO SISHUBA STREET, RIGHT ONTO THE N2, ALONG N2, RIGHT INTO MARINE DRIVE, LEFT INTO SEAWITCH AVENUE TO THE TAXI RANK IN PLETTENBERG BAY AND RETURN ALONG THE SAME ROUTE.

826 PLETTENBERG BAY - KNYSNA

FROM TAXI RANK AT PLETTENBERG BAY INTO HOOG STREET RIGHT INTO MARINE ROAD LEFT INTO N2 LINK TO MAIN STREET KNYSNA LEFT INTO GREY STREET LEFT INTO NELSON STREET TO TAXI RANK AT KNYSNA DROP OFF ONLY AND RETURN ALONG THE SAME ROUTE.

**O89 KWANOKUTHULA - EAST LONDON** 

FROM KWANOKUTHULA TAXI RANK TURN LEFT INTO SKOSANA STREET THEN RIGHT INTO SISHUBA STREET PROCEED TOWARDS N2 AND TURN RIGHT AT THE N2, PROCEED ON N2 VIA HUMANSDORP VIA NJOLI SQUARE, THROUGH GRAHAMSTOWN, VIA PEDDIE THROUGH KING WILLIAM'S TOWN, PROCEED PAST BERLIN AND PROCEED TO EMTHINI TAXI RANK IN EAST LONDON AND RETURN VIA SAME ROUTE. 090 KWANOKUTHULA - UMTHATHA

FROM KWANOKUTHULA TAXI RANK, LEFT INTO SKOSANA STREET, RIGHT INTO SISHUBA STREET, RIGHT AT N2, PROCEED VIA HUMANSDORP VIA NJOLI SQUARE, VIA GRAHAMSTOWN, VIA PEDDIE, THROUGH KING WILLIAM'S TOWN, THROUGH KOMGA, VIA BUTTERWORTH TAXI RANK, VIA IDUTYWA, PROCEED TO UMTHATHA TAXI RANK AND RETURN BY THE SAME ROUTE.

**O91 KWANOKUTHULA - QUEENSTOWN** 

\_\_\_\_\_

FROM KWANOKUTHULA TAXI RANK, LEFT INTO SKOSANA STREET, RIGHT INTO SISHUBA STREET, RIGHT INTO N2, PROCEED VIA HUMANSDORP, VIA NJOLI SQUARE, VIA GRAHAMSTOWN, VIA FORT BEAUFORT, VIA SEYMORE, VIA WHITTLESEA AND PROCEED TO QUEENSTOWN TAXI RANK, DROP OFF AND PICK UP AND RETURN VIA SAME ROUTE. 092 KWANOKUTHULA - MIDDLEBURG CAPE

\_\_\_\_\_

FROM KWANOKUTHULA TAXI RANK, LEFT INTO SKOSANA STREET, RIGHT INTO SKOSANA STREET LEFT AT N2, PASS KNYSNA VIA GEORGE, PASS WILLOWMORE, PASS ABERDEEN, PASS GRAAFF REINET AND PROCEED TO MIDDELBURG CAPE TAXI RANK AND RETURN BY THE SAME ROUTE.

**093 KWANOKUTHULA - LADY FRERE** 

FROM KWANOKUTHULA TAXI RANK, LEFT INTO SKOSANA STREET, RIGHT INTO SISHUBA STREET, RIGHT AT N2, PASS HUMANSDORP VIA NJOLI SQUARE, VIA GRAHAMSTOWN, VIA FORT BEAUFORT, VIA SADA / WHITTLESEA VIA QUEENSTOWN PROCEED TO LADY FRERE AND RETURN VIA SAME ROUTE. 094 KWANOKUTHULA - LUSIKISIKI

FROM KWANOKUTHULA TAXI RANK, LEFT INTO SKOSANA STREET, RIGHT INTO SISHUBA STREET, RIGHT ON THE N2, PROCEED PAST HUMANSDORP, VIA NJOLI SQUARE, VIA GRAHAMSTOWN, VIA PEDDIE, THROUGH KING WILLIAM'S TOWN, PASS KOMGA, THROUGH BUTTERWORTH, VIA IDUTYWA, THROUGH PASS THROUGH UMTATA, LIBODE AND PORT ST JOHNS, PROCEED TO LUSIKISIKI TAXI RANK AND RETURN VIA SAME ROUTE. O96 KWANOKUTHULA - EAST LONDON

FROM KWANOKUTHULA TAXI RANK, LEFT INTO SKOSANA STREET, RIGHT INTO SISHUBA STREET, RIGHT ON N2, PROCEED VIA HUMANSDORP, VIA NJOLI SQUARE, PROCEED TO ALEXANDRIA PASS THROUGH ALEXANDRIA PROCEED TOWARDS PORT ALFRED, PROCEED TO EAST LONDON, TURN LEFT AT BUFFOLO STREET AND AGAIN LEFT TO EMTHINI TAXI RANK IN EAST LONDON AND RETURN ALONG THE SAME ROUTE. 097 KWANOKUTHULA - MDANTSANE

FROM KWANOKUTHULA TAXI RANK, LEFT INTO SKOSANA STREET, RIGHT INTO SKOSANA RIGHT ON N2, PROCEED VIA HUMANSDORP, VIA NJOLI SQUARE, VIA GRAHAMSTOWN, VIA PEDDIE, THROUGH KING WILLIAM'S TOWN, PASS BERLIN PROCEED TO MDANTSANE TAXI RANK AND RETURN ALONG THE SAME ROUTE.

OP.8408991. (2) BEAUFORT WEST LUXURY COACHES (PTY)LTD ID NO 201214172207. (3) DISTRICT: BEAUFORT WEST. POSTAL ADDRESS: 56 BLYTH STREET, LANDE, BEAUFORT WEST, 6970. (4) NEW APPLICATION. (5) 1 X 60 PASSENGERS. (6) THE CONVEYANCE OF OTHER. (7) AUTHORITY: CHARTER SERVICE

FROM THE HOLDER'S PLACE OF BUSINESS SITUATED AT NO. 56 BLYTH STREET, BEAUFORT WEST TO POINTS WITHIN THE REPUBLIC OF SOUTH AFRICA AND RETURN. SCHOLAR SERVICES

THE CONVEYANCE OF LEANERS FROM THEIR RESIDENCES IN HILLSIDE, TOEKOMSRUS, RUSTDENE AND PRINCE VALLEY TO THEIR RESPECTIVE SCHOOLS NAMELY TESKE MEMORIAL PRIMARY SCHOOL AND ST MATTEWS PRIMARY SCHOOL AND RETURN.

OP.8409141. (2) HERRINGER KEITH CHARLES KC ID NO 6104165140082. (3) DISTRICT: CAPE TOWN. POSTAL ADDRESS: HILLSTRAAT 64, OUDTSHOORN, OUDTSHOORN, 6620. (4) NEW APPLICATION (LATE RENEWAL). (5) 1 X 76 PASSENGERS. (6) THE CONVEYANCE OF OTHER. (7) AUTHORITY: CHARTER SERVICE

FROM PLACE OF BUSINESS SITUATED AT 64 HILL STREET, OUDTSHOORN TO POINTS WITHIN THE REPUBLIC OF SOUTH AFRICA AND RETURN. SCHOLAR SERVICE

THE CONVEYANCE OF LEANERS FROM THEIR RESIDENTIAL AREAS IN THE MUNICIPAL AREA OF OUDTSHOORN TO DE VILLIERS PRIMARY AND SACRED HEART PRIMARY SCHOOLS AMD RETURN. TIME TABLE

------MORININGS: 06H00 - 07H30 AFTERNOONS: 14H00 - 16H00

OP.8410337. (2) MBEKILE VUYISA V ID NO 7806056147088. (3) DISTRICT: CAPE TOWN. POSTAL ADDRESS: 163 CURRY STREET, DUNOON, MILNERTON, 7441. (4) NEW APPLICATION. (5) 1 X 7 PASSENGERS. (6) THE CONVEYANCE OF OTHER. (7) AUTHORITY: SCHOLAR SERVICE

THE CONVEYANCE OF LEARNERS FROM THEIR RESIDENCES SITUATED AT DU NOON AND JOE SLOVO TO THEIR SCHOOL NAMELY WINDMERE PRIMARY SCHOOL AND RETURN. TIMETABLE

MORNINGS: 05H00 - 08H30 AFTERNOONS: 12H00 - 16H30 CHARTER SERVICE

FROM PLACE OF BUSINESS SITUATED AT 163 CURRY STREET, DU NOON, MILNERTON TO POINTS WITHIN THE REPUBLIC OF SOUTH AFRICA AND RETURN.

OP.8410338. (2) MBEKILE VUYISA V ID NO 7806056147088. (3) DISTRICT: CAPE TOWN. POSTAL ADDRESS: 163 CURRY STREET, DUNOON, MILNERTON, 7441. (4) NEW APPLICATION. (5) 1 X 16 PASSENGERS. (6) THE CONVEYANCE OF OTHER. (7) AUTHORITY: SCHOLAR SERVICE

THE CONVEYANCE OF LEARNERS FROM THEIR RESIDENCES SITUATED AT DU NOON AND JOE SLOVO TO THEIR SCHOOL NAMELY WINDMERE PRIMARY SCHOOL AND RETURN. TIMETABLE

MORNINGS: 05H00 - 08H30 AFTERNOONS: 12H00 - 16H30 CHARTER SERVICE

FROM PLACE OF BUSINESS SITUATED AT 163 CURRY STREET, DU NOON, MILNERTON TO POINTS WITHIN THE REPUBLIC OF SOUTH AFRICA AND RETURN.

OP.8410703. (2) PIETER PATRICK ENGELBRECHT PP ID NO 8208145202082. (3) DISTRIK: PIKETBERG. POSADRES: KAMEELDORING1, MOORREESBURG, MOORREESBURG, 7310. (4) NUWE AANSOEK. (5) 1 X 15 PASSASIERS. (6) DIE VERVOER VAN ANDER. (7) MAGTIGING: CHARTER SERVICE FROM PLACE OF BUSINESS SITUATED AT PIKETBERG TO POINTS WITHIN THE REPUBLIC OF SOUTH AFRICA AND RETURN. OP.8410743. (2) LANGEBERG MINI-BUS DIENSTE ID NO 200903924823. (3) DISTRICT: MOSSELBAAI. POSTAL ADDRESS: POSBUS 974, HARTENBOS, HARTENBOS, 6520. (4) ADDITIONAL AUTHORITY, PERMIT NO. 1887427/0 FROM LANGEBERG MINI-BUS DIENSTE (22 X PASSENGERS, DISTRICT: MOSSELBAAI). (5) 1 X 22 PASSENGERS. (6) THE CONVEYANCE OF OTHER. (7) AUTHORITY: Permit No. 1887427/0 ADDITIONAL AUTHORITY SCHEDULED BUS SERVICE ROUTE 1: MOSSEL BAY -BLOEMFONTEIN - MOSSEL BAY DEPART CITY LANDMARK 06H00 MOSSEL BAY SHELL GARAGE, VOORBAAI TRUCKPORT GROOT BRAKRIVIER TOTAL GARAGE, DE DEKKE 06H15 06H40 GEORGE CHECKERS CENTRE, YORK STREET, NEXT TO KFC 07H40 OUDTSHOORN OXIGIM, QUEENS MALL, VOORTREKKER ROAD 08H20 HERRIE SE PLEK RESTAURANT, SCHOEMAN STREET DE RUST 09H20 WILLOWMORE PEPI'S TAKEAWAY, KNYSNA STREET POLICE STATION, ANDRIES PRETORIUS STREET 10H35 ABERDEEN GRAAF REINET GEM ENGEN GARAGE, CHURCH STREET 11H15 12H10 MIDDELBURG VOLKSTAD MOTORS, EXCEL GARAGE, MEINTJIES STREET 13H20 COLESBERG MERINO 1-STOP, ENGEN GARAGE, N1 15H40 BLOEMFONTEIN TOURIST CENTRE, PARK ROAD DEPART CITY LANDMARK 06H00 BLOEMFONTEIN TOURIST CENTRE, PARK ROAD MERINO 1-STOP, ENGEN GARAGE, N1 08H20 COLESBERG VOLKSTAD MOTORS, EXCEL GARAGE, MEINTJIES STREET 09H30 MIDDELBURG 10H35 GRAAF REINET GEM ENGEN GARAGE, CHURCH STREET 11H05 ABERDEEN POLICE STATION, ANDRIES PRETORIUS STREET WILLOWMORE 12H05 PEPI'S TAKEAWAY, KNYSNA STREET 13H20 DE RUST HERRIE SE PLEK RESTAURANT, SCHOEMAN STREET OUDTSHOORN 14H00 OXIGIM, QUEENS MALL, VOORTREKKER ROAD 15H00 GEORGE CHECKERS CENTRE, YORK STREET, NEXT TO KFC GROOT BRAKRIVIER TOTAL GARAGE, DE DEKKE 15H25 SHELL GARAGE, VOORBAAI TRUCKPORT 15H40 MOSSEL BAY ROUTE 2: MOSSEL BAY - PORT ELIZABETH - MOSSEL BAY DEPART CITY LANDMARK 06H00 MOSSEL BAY SHELL GARAGE, VOORBAAI TRUCKPORT 06H20 GROOT BRAKRIVIER TOTAL GARAGE, DE DEKKE 06H50 GEORGE SASOL GARAGE, N2 07H00 WILDERNIS CALTEX GARAGE, THE PEARL 07H15 SEDGEFIELD CALTEX GARAGE, MAIN ROAD, SPAR 08H35 KNYSNA SHELL GARAGE, MAIN ROAD PLETTENBERG BAY SHELL ULTRA CITY, STEERS 09H15 STORMRIVIER TOTAL GARAGE 10H20 11H30 HUMANSDORP ENGEN GARAGE 11H50 JEFFREY'S BAY MENTORS PLAZA, N2 PORT ELIZABETH MC DONALDS, GREEN ACRES 12H30 12H50 P.E. AIRPORT DROP & GO DEPART CITY LANDMARK 12H50 P.E. AIRPORT DROP & GO PORT ELIZABETH MC DONALDS, GREEN ACRES 13H00 13H30 JEFFREY'S BAY MENTORS PLAZA, N2 13H55 HUMANSDORP ENGEN GARAGE

14H45 STORMRIVIER TOTAL GARAGE 15H50 PLETTENBERG BAY SHELL ULTRA CITY, STEERS SHELL GARAGE, MAIN ROAD 16H20 **KNYSNA** 16H40 SEDGEFIELD CALTEX GARAGE, MAIN ROAD, SPAR CALTEX GARAGE, THE PEARL 16H55 WILDERNIS 17H10 GEORGE SASOL GARAGE, N2 17H50 GROOT BRAKRIVIER TOTAL GARAGE, DE DEKKE MOSSEL BAY SHELL GARAGE, VOORBAAI TRUCKPORT 18H00 ROUTE 3: GEORGE - CAPE TOWN (MON/WED/FRI) \_\_\_\_\_ DEPART CITY LANDMARK ------06H00 GEORGE CHECKERS CENTRE, YORK STREET, NEXT TO KFC GROOT BRAKRIVIER TOTAL GARAGE, DE DEKKE 06H20 06H45 MOSSEL BAY SHELL GARAGE, VOORBAAI TRUCKPORT 07H25 ALBERTINIA ENGEN 1-STOP, N2 07H35 STILBAAI **OPPI PLAAS PADSTAL** SHELL GARAGE, NIBBLING SQUIRREL 07H50 RIVERSDAL 08H10 HEIDELBERG ENGEN GARAGE, WIMPY 08H30 BP GARAGE, 11KM - SWELLENDAM BUFFELJAGS RIVIERSONDEREND SHELL ULTRA CITY, N2 09H25 10H00 CALEDON CALTEX GARAGE, FRESH STOP 10H15 BOTRIVIER HOTEL PARKING AREA 10H20 GRABOUW THE ORCHARDS PADSTAL SOMERSET WEST LORD CHARLES BP GARAGE 11H05 STELLENBOSCH OPPOSITE NEELSIE, CAMPUS SECURITY, MERIMAN STR 11H25 12H00 CAPE TOWN AIRPORT DOMESTIC DROP & GO MOWBRAY / UCT CALTEX GARAGE, DURBAN ROAD 12H15 12H30 WATERFRONT CALTEX GARAGE, DOCK ROAD 13H00 BELLVILLE STARLITE DINER - 14 MISPEL ROAD PAARL / KLAPMUTS BUTTERFLY WORLD 13H25 ROUTE 4: GEORGE - CAPE TOWN (TUE/THURS) DEPART CITY LANDMARK CHECKERS CENTRE, YORK STREET, NEXT TO KFC GEORGE 06H00 GROOT BRAKRIVIER TOTAL GARAGE, DE DEKKE 06H20 06H45 MOSSEL BAY SHELL GARAGE, VOORBAAI TRUCKPORT 07H25 ALBERTINIA ENGEN 1-STOP, N2 07H35 STILBAAI **OPPI PLAAS PADSTAL** 07H50 RIVERSDAL SHELL GARAGE, NIBBLING SQUIRREL HEIDELBERG 08H10 ENGEN GARAGE, WIMPY 09H00 SWELLENDAM SWELLENGREBEL STREET, SEEFF TOTAL GARAGE 09H30 ASHTON 09H45 ROBERTSON TOTAL GARAGE 10H15 WORCESTOR SHELL ULTRA CITY, N1 11H25 STELLENBOSCH OPPOSITE NEELSIE, CAMPUS SECURITY, MERIMAN STR CAPE TOWN AIRPORT DOMESTIC DROP & GO 12H00 12H15 MOWBRAY / UCT CALTEX GARAGE, DURBAN ROAD WATERFRONT 12H30 CALTEX GARAGE, DOCK ROAD 13H00 BELLVILLE STARLITE DINER - 14 MISPEL ROAD 11H00 PAARL CENTRAL SHALL GARAGE, MAIN ROAD ROUTE 5: GEORGE - CAPE TOWN (SATURDAYS) DEPART CITY LANDMARK 07H00 GEORGE CHECKERS CENTRE, YORK STREET, NEXT TO KFC 07H20 GROOT BRAKRIVIER TOTAL GARAGE, DE DEKKE 07H45 MOSSEL BAY SHELL GARAGE, VOORBAAI TRUCKPORT 08H25 ALBERTINIA ENGEN 1-STOP, N2 08H35 **OPPI PLAAS PADSTAL** STILBAAI 08H50 RIVERSDAL SHELL GARAGE, NIBBLING SQUIRREL 09H10 ENGEN GARAGE, WIMPY HEIDELBERG 09H30 BUFFELJAGS BP GARAGE, 11KM - SWELLENDAM RIVIERSONDEREND SHELL ULTRA CITY, N2 10H25 11H00 CALEDON CALTEX GARAGE, FRESH STOP 11H15 BOTRIVIER HOTEL PARKING AREA

11H20 GRABOUW THE ORCHARDS PADSTAL 12H05 SOMERSET WEST LORD CHARLES BP GARAGE 12H20 CAPE TOWN AIRPORT DOMESTIC DROP & GO 12H35 MOWBRAY / UCT CALTEX GARAGE, DURBAN ROAD 12H50 WATERFRONT CALTEX GARAGE, DOCK ROAD 13H15 BELLVILLE STARLITE DINER - 14 MISPEL ROAD 13H40 PAARL / KLAPMUTS BUTTERFLY WORLD ROUTE 6: GEORGE - CAPE TOWN (SUNDAYS)
DEPART CITY LANDMARK
07H00GEORGECHECKERS CENTRE, YORK STREET, NEXT TO KFC07H20GROOT BRAKRIVIER TOTAL GARAGE, DE DEKKE07H45MOSSEL BAYSHELL GARAGE, VOORBAAI TRUCKPORT08H25ALBERTINIAENGEN 1-STOP, N208H35STILBAAIOPPI PLAAS PADSTAL08H50RIVERSDALSHELL GARAGE, NIBBLING SQUIRREL09H10HEIDELBERGENGEN GARAGE, WIMPY09H30BUFFELJAGSBP GARAGE, 11KM - SWELLENDAM10H25RIVIERSONDERENDSHELL ULTRA CITY, N211H00CALEDONCALTEX GARAGE, FRESH STOP11H15BOTRIVIERHOTEL PARKING AREA11H20GRABOUWTHE ORCHARDS PADSTAL12H05SOMERSET WESTLORD CHARLES BP GARAGE12H25STELLENBOSCHOPPOSITE NEELSIE, CAMPUS SECURITY, MERIMAN STR13H00CAPE TOWN AIRPORT DOMESTIC DROP & GO13H15MOWBRAY / UCTCALTEX GARAGE, DURBAN ROAD13H30WATERFRONTCALTEX GARAGE, DOCK ROAD14H00BELLVILLESTARLITE DINER - 14 MISPEL ROAD14H25PAARL / KLAPMUTS BUTTERFLY WORLDROUTE 7: CAPE TOWN - GEORGE (MON/WED/FRI)
DEPART CITY LANDMARK
<ul> <li>THE STARL / KLAPMUTS BUTTERFLY WORLD</li> <li>13H25 PAARL / KLAPMUTS BUTTERFLY WORLD</li> <li>13H00 BELLVILLE STARLITE DINER - 14 MISPEL ROAD</li> <li>12H15 MOWBAY / UCT CALTEX GARAGE, DURBAN ROAD</li> <li>12H30 WATERFRONT CALTEX GARAGE, DOCK ROAD</li> <li>12H00 CAPE TOWN AIRPORT DOMESTIC DROP &amp; GO</li> <li>13H40 STELLENBOSCH OPPOSITE NEELSIE, CAMPUS SECURITY, MERIMAN STR</li> <li>14H05 SOMERSET WEST LORD CHARLES BP GARAGE</li> <li>15H30 GRABOUW THE ORCHARDS PADSTAL</li> <li>14H45 BOTRIVIER HOTEL PARKING AREA</li> <li>15H00 CALEDON CALTEX GARAGE, FRESH STOP</li> <li>15H30 RIVIERSONDEREND SHELL ULTRA CITY, N2</li> <li>16H30 BUFFELJAGS BP GARAGE, 11KM - SWELLENDAM</li> <li>17H00 HEIDELBERG ENGEN GARAGE, NIBBLING SQUIRREL</li> <li>17H00 STILBAAI OPPI PLAAS PADSTAL</li> <li>17H45 ALBERTINIA ENGEN 1-STOP, N2</li> <li>18H20 MOSSEL BAY SHELL GARAGE, VOORBAAI TRUCKPORT</li> <li>18H40 GROOT BRAKRIVIER TOTAL GARAGE, DE DEKKE</li> <li>19H00 GEORGE CHECKERS CENTRE, YORK STREET, NEXT TO KFC</li> <li>ROUTE 8: CAPE TOWN - GEORGE (TUE/THURS)</li> </ul>
DEPART CITY LANDMARK
<ul> <li>13H50 PAARL CENTRAL SHELL GARAGE, MAIN ROAD</li> <li>13H00 BELLVILLE STARLITE DINER - 14 MISPEL ROAD</li> <li>12H15 MOWBRAY / UCT CALTEX GARAGE, DURBAN ROAD</li> <li>12H30 WATERFRONT CALTEX GARAGE, DOCK ROAD</li> <li>12H00 CAPE TOWN AIRPORT DOMESTIC DROP &amp; GO</li> <li>13H25 STELLENBOSCH OPPOSITE NEELSIE, CAMPUS SECURITY, MERIMAN STR</li> <li>14H30 WORCESTOR SHELL ULTRA CITY, N1</li> <li>15H00 ROBERTSON TOTAL GARAGE</li> <li>15H30 ASHTON TOTAL GARAGE</li> <li>16H00 SWELLENDAM SWELLENGREBEL STREET, SEEFF</li> </ul>

16H30 HEIDELBERG ENGEN GARAGE, WIMPY 16H45 RIVERSDAL SHELL GARAGE, NIBBLING SQUIRREL **OPPI PLAAS PADSTAL** 17H00 STILBAAI 17H10 ALBERTINIA ENGEN 1-STOP, N2 17H50 MOSSEL BAY SHELL GARAGE, VOORBAAI TRUCKPORT GROOT BRAKRIVIER TOTAL GARAGE, DE DEKKE 18H05 18H30 GEORGE CHECKERS CENTRE, YORK STREET, NEXT TO KFC ROUTE 9: CAPE TOWN - GEORGE (SATURDAYS) DEPART CITY LANDMARK 13H40 PAARL / KLAPMUTS BUTTERFLY WORLD 13H15 BELLVILLE STARLITE DINER - 14 MISPEL ROAD MOWBRAY / UCT CALTEX GARAGE, DURBAN ROAD 12H35 12H50 WATERFRONT CALTEX GARAGE, DOCK ROAD CAPE TOWN AIRPORT DOMESTIC DROP & GO 12H20 14H40 WORCESTOR SHELL ULTRA CITY, N1 15H10 TOTAL GARAGE ROBERTSON 15H40 ASHTON TOTAL GARAGE SOMERSET WEST LORD CHARLES BP GARAGE 12H05 SWELLENGREBEL STREET, SEEFF 16H10 SWELLENDAM 16H50 HEIDELBERG ENGEN GARAGE, WIMPY 17H05 RIVERSDAL SHELL GARAGE, NIBBLING SQUIRREL **OPPI PLAAS PADSTAL** 17H15 STILBAAI 17H30 ALBERTINIA ENGEN 1-STOP, N2 MOSSEL BAY SHELL GARAGE, VOORBAAI TRUCKPORT 18H00 18H10 GROOT BRAKRIVIER TOTAL GARAGE, DE DEKKE CHECKERS CENTRE, YORK STREET, NEXT TO KFC 18H30 GEORGE ROUTE 10: CAPE TOWN - GEORGE (SUNDAYS) DEPART CITY LANDMARK 14H25 PAARL / KLAPMUTS BUTTERFLY WORLD 14H00 BELLVILLE STARLITE DINER - 14 MISPEL ROAD 13H15 MOWBRAY / UCT CALTEX GARAGE, DURBAN ROAD 13H30 WATERFRONT CALTEX GARAGE, DOCK ROAD CAPE TOWN AIRPORT DOMESTIC DROP & GO 13H00 STELLENBOSCH OPPOSITE NEELSIE, CAMPUS SECURITY, MERIMAN STR 14H40 SOMERSET WEST LORD CHARLES BP GARAGE 15H05 15H30 GRABOUW THE ORCHARDS PADSTAL 15H45 BOTRIVIER HOTEL PARKING AREA 16H00 CALEDON CALTEX GARAGE, FRESH STOP 16H30 RIVIERSONDEREND SHELL ULTRA CITY, N2 17H30 BUFFELSJAG BP GARAGE, 11KM - SWELLENDAM 18H00 HEIDELBERG ENGEN GARAGE, WIMPY 18H15 RIVERSDAL SHELL GARAGE, NIBBLING SQUIRREL 17H20 STILBAAI **OPPI PLAAS PADSTAL** 18H45 ALBERTINIA ENGEN 1-STOP, N2 19H20 MOSSEL BAY SHELL GARAGE, VOORBAAI TRUCKPORT GROOT BRAKRIVIER TOTAL GARAGE, DE DEKKE 19H40 20H00 GEORGE CHECKERS CENTRE, YORK STREET, NEXT TO KFC OP.8410745. (2) LANGEBERG MINI-BUS DIENSTE ID NO 200903924823. (3) DISTRICT: MOSSELBAAI. POSTAL ADDRESS: POSBUS 974, HARTENBOS, HARTENBOS, 6520. (4) ADDITIONAL AUTHORITY, PERMIT NO. 1892589/0 FROM LANGEBERG MINI-BUS DIENSTE (18 X PASSENGERS, DISTRICT: MOSSELBAAI). (5) 1 X 18 PASSENGERS. (6) THE CONVEYANCE OF OTHER. (7) AUTHORITY: Permit No. 1892589/0 ADDITIONAL AUTHORITY SCHEDULED BUS SERVICE ROUTE 1: MOSSEL BAY -BLOEMFONTEIN - MOSSEL BAY DEPART CITY LANDMARK 06H00 MOSSEL BAY SHELL GARAGE, VOORBAAI TRUCKPORT

06H15 GROOT BRAKRIVIER TOTAL GARAGE, DE DEKKE

06H40GEORGECHECKERS CENTRE, YORK STREET, NEXT TO KFC07H40OUDTSHOORNOXIGIM, QUEENS MALL, VOORTREKKER ROAD08H20DE RUSTHERRIE SE PLEK RESTAURANT, SCHOEMAN STREET09H20WILLOWMOREPEPI'S TAKEAWAY, KNYSNA STREET10H35ABERDEENPOLICE STATION, ANDRIES PRETORIUS STREET11H15GRAAF REINETGEM ENGEN GARAGE, CHURCH STREET12H10MIDDELBURGVOLKSTAD MOTORS, EXCEL GARAGE, MEINTJIES STREET13H20COLESBERGMERINO 1-STOP, ENGEN GARAGE, N115H40BLOEMFONTEINTOURIST CENTRE, PARK ROADDEPARTCITYLANDMARK
06H00BLOEMFONTEINTOURIST CENTRE, PARK ROAD08H20COLESBERGMERINO 1-STOP, ENGEN GARAGE, N109H30MIDDELBURGVOLKSTAD MOTORS, EXCEL GARAGE, MEINTJIES STREET10H35GRAAF REINETGEM ENGEN GARAGE, CHURCH STREET11H05ABERDEENPOLICE STATION, ANDRIES PRETORIUS STREET12H05WILLOWMOREPEPI'S TAKEAWAY, KNYSNA STREET13H20DE RUSTHERRIE SE PLEK RESTAURANT, SCHOEMAN STREET14H00OUDTSHOORNOXIGIM, QUEENS MALL, VOORTREKKER ROAD15H00GEORGECHECKERS CENTRE, YORK STREET, NEXT TO KFC15H25GROOT BRAKRIVIER TOTAL GARAGE, DE DEKKE15H40MOSSEL BAYSHELL GARAGE, VOORBAAI TRUCKPORTROUTE 2: MOSSEL BAY - PORT ELIZABETH - MOSSEL BAY
DEPART CITY LANDMARK
12H50 P.E. AIRPORT DROP & GO 13H00 PORT ELIZABETH MC DONALDS, GREEN ACRES 13H30 JEFFREY'S BAY MENTORS PLAZA, N2 13H55 HUMANSDORP ENGEN GARAGE 14H45 STORMRIVIER TOTAL GARAGE 15H50 PLETTENBERG BAY SHELL ULTRA CITY, STEERS 16H20 KNYSNA SHELL GARAGE, MAIN ROAD 16H40 SEDGEFIELD CALTEX GARAGE, MAIN ROAD, SPAR 16H55 WILDERNIS CALTEX GARAGE, THE PEARL 17H10 GEORGE SASOL GARAGE, N2 17H50 GROOT BRAKRIVIER TOTAL GARAGE, DE DEKKE 18H00 MOSSEL BAY SHELL GARAGE, VOORBAAI TRUCKPORT ROUTE 3: GEORGE - CAPE TOWN (MON/WED/FRI)
DEPART CITY LANDMARK
06H00GEORGECHECKERS CENTRE, YORK STREET, NEXT TO KFC06H00GROOT BRAKRIVIER TOTAL GARAGE, DE DEKKE06H45MOSSEL BAY06H45MOSSEL BAY07H25ALBERTINIAENGEN 1-STOP, N207H35STILBAAI07H50RIVERSDALSHELL GARAGE, NIBBLING SQUIRREL08H10HEIDELBERG08H30BUFFELJAGSBP GARAGE, 11KM - SWELLENDAM09H25RIVIERSONDEREND10H00CALEDONCALTEX GARAGE, FRESH STOP10H15BOTRIVIERHOTEL PARKING AREA

12H00 12H15 12H30 13H00 13H25 ROUTE					
	GEORGE CHECKERS CENTRE, YORK STREET, NEXT TO KFC GROOT BRAKRIVIER TOTAL GARAGE, DE DEKKE				
07H25	MOSSEL BAY SHELL GARAGE, VOORBAAI TRUCKPORT ALBERTINIA ENGEN 1-STOP, N2				
07H35	STILBAAI OPPI PLAAS PADSTAL				
07H50	RIVERSDAL SHELL GARAGE, NIBBLING SQUIRREL				
08H10	RIVERSDAL SHELL GARAGE, NIBBLING SQUIRREL HEIDELBERG ENGEN GARAGE, WIMPY SWELLENDAM SWELLENGREBEL STREET, SEEFF				
09000	ASHTON TOTAL GARAGE				
09H45	ROBERTSON TOTAL GARAGE				
10H15	WORCESTOR SHELL ULTRA CITY, N1				
11H25	STELLENBOSCH OPPOSITE NEELSIE, CAMPUS SECURITY, MERIMAN STR				
12H00	CAPE TOWN AIRPORT DOMESTIC DROP & GO				
	MOWBRAY / UCT CALTEX GARAGE, DURBAN ROAD				
12H30	WATERFRONT CALTEX GARAGE, DOCK ROAD				
	BELLVILLE STARLITE DINER - 14 MISPEL ROAD PAARL CENTRAL SHALL GARAGE, MAIN ROAD				
	5: GEORGE - CAPE TOWN (SATURDAYS)				
	DEPART CITY LANDMARK				
07H00	GEORGE CHECKERS CENTRE, YORK STREET, NEXT TO KFC				
07H20	GROOT BRAKRIVIER TOTAL GARAGE, DE DEKKE				
	MOSSEL BAY SHELL GARAGE, VOORBAAI TRUCKPORT				
08H25					
000000	STILBAAI OPPI PLAAS PADSTAL RIVERSDAL SHELL GARAGE, NIBBLING SQUIRREL				
09H10					
	BUFFELJAGS BP GARAGE, 11KM - SWELLENDAM				
10H25	RIVIERSONDEREND SHELL ULTRA CITY, N2				
11H00	CALEDON CALTEX GARAGE, FRESH STOP BOTRIVIER HOTEL PARKING AREA				
11H20					
12H05 12H20	SOMERSET WEST LORD CHARLES BP GARAGE CAPE TOWN AIRPORT DOMESTIC DROP & GO				
	MOWBRAY / UCT CALTEX GARAGE, DURBAN ROAD				
	WATERFRONT CALTEX GARAGE, DOCK ROAD				
	BELLVILLE STARLITE DINER - 14 MISPEL ROAD				
	PAARL / KLAPMUTS BUTTERFLY WORLD				
	6: GEORGE - CAPE TOWN (SUNDAYS)				
	T CITY LANDMARK				
	GEORGE CHECKERS CENTRE, YORK STREET, NEXT TO KFC				
07H00 07H20					
08H25	MOSSEL BAY SHELL GARAGE, VOORBAAI TRUCKPORT				
08H25 08H35	MOSSEL BAY SHELL GARAGE, VOORBAAI TRUCKPORT ALBERTINIA ENGEN 1-STOP, N2 STILBAAI OPPI PLAAS PADSTAL				
08H35 08H50	MOSSEL BAY SHELL GARAGE, VOORBAAI TRUCKPORT ALBERTINIA ENGEN 1-STOP, N2 STILBAAI OPPI PLAAS PADSTAL RIVERSDAL SHELL GARAGE, NIBBLING SQUIRREL				
08H35 08H50 09H10	MOSSEL BAYSHELL GARAGE, VOORBAAI TRUCKPORTALBERTINIAENGEN 1-STOP, N2STILBAAIOPPI PLAAS PADSTALRIVERSDALSHELL GARAGE, NIBBLING SQUIRRELHEIDELBERGENGEN GARAGE, WIMPY				
08H35 08H50 09H10 09H30	MOSSEL BAYSHELL GARAGE, VOORBAAI TRUCKPORTALBERTINIAENGEN 1-STOP, N2STILBAAIOPPI PLAAS PADSTALRIVERSDALSHELL GARAGE, NIBBLING SQUIRRELHEIDELBERGENGEN GARAGE, WIMPYBUFFELJAGSBP GARAGE, 11KM - SWELLENDAM				
08H35 08H50 09H10 09H30 10H25	MOSSEL BAYSHELL GARAGE, VOORBAAI TRUCKPORTALBERTINIAENGEN 1-STOP, N2STILBAAIOPPI PLAAS PADSTALRIVERSDALSHELL GARAGE, NIBBLING SQUIRRELHEIDELBERGENGEN GARAGE, WIMPYBUFFELJAGSBP GARAGE, 11KM - SWELLENDAMRIVIERSONDERENDSHELL ULTRA CITY, N2				
08H35 08H50 09H10 09H30 10H25 11H00	MOSSEL BAYSHELL GARAGE, VOORBAAI TRUCKPORTALBERTINIAENGEN 1-STOP, N2STILBAAIOPPI PLAAS PADSTALRIVERSDALSHELL GARAGE, NIBBLING SQUIRRELHEIDELBERGENGEN GARAGE, WIMPYBUFFELJAGSBP GARAGE, 11KM - SWELLENDAMRIVIERSONDERENDSHELL ULTRA CITY, N2CALEDONCALTEX GARAGE, FRESH STOP				
08H35 08H50 09H10 09H30 10H25	MOSSEL BAYSHELL GARAGE, VOORBAAI TRUCKPORTALBERTINIAENGEN 1-STOP, N2STILBAAIOPPI PLAAS PADSTALRIVERSDALSHELL GARAGE, NIBBLING SQUIRRELHEIDELBERGENGEN GARAGE, WIMPYBUFFELJAGSBP GARAGE, 11KM - SWELLENDAMRIVIERSONDERENDSHELL ULTRA CITY, N2CALEDONCALTEX GARAGE, FRESH STOPBOTRIVIERHOTEL PARKING AREA				

SOMERSET WEST LORD CHARLES BP GARAGE 12H05 12H25 STELLENBOSCH OPPOSITE NEELSIE, CAMPUS SECURITY, MERIMAN STR CAPE TOWN AIRPORT DOMESTIC DROP & GO 13H00 13H15 MOWBRAY / UCT CALTEX GARAGE, DURBAN ROAD CALTEX GARAGE, DOCK ROAD 13H30 WATERFRONT STARLITE DINER - 14 MISPEL ROAD 14H00 BELLVILLE PAARL / KLAPMUTS BUTTERFLY WORLD 14H25 ROUTE 7: CAPE TOWN - GEORGE (MON/WED/FRI) DEPART CITY LANDMARK 13H25 PAARL / KLAPMUTS BUTTERFLY WORLD BELLVILLE STARLITE DINER - 14 MISPEL ROAD 13H00 MOWBRAY / UCT CALTEX GARAGE, DURBAN ROAD 12H15 12H30 WATERFRONT CALTEX GARAGE, DOCK ROAD CAPE TOWN AIRPORT DOMESTIC DROP & GO 12H00 STELLENBOSCH OPPOSITE NEELSIE, CAMPUS SECURITY, MERIMAN STR 13H40 SOMERSET WEST LORD CHARLES BP GARAGE 14H05 15H30 GRABOUW THE ORCHARDS PADSTAL 14H45 BOTRIVIER HOTEL PARKING AREA CALTEX GARAGE, FRESH STOP 15H00 CALEDON 15H30 RIVIERSONDEREND SHELL ULTRA CITY, N2 16H30 BUFFELJAGS BP GARAGE, 11KM - SWELLENDAM 17H00 HEIDELBERG ENGEN GARAGE, WIMPY 17H15 RIVERSDAL SHELL GARAGE, NIBBLING SQUIRREL 17H00 **OPPI PLAAS PADSTAL** STILBAAI 17H45 ALBERTINIA ENGEN 1-STOP, N2 MOSSEL BAY SHELL GARAGE, VOORBAAI TRUCKPORT 18H20 GROOT BRAKRIVIER TOTAL GARAGE, DE DEKKE 18H40 19H00 GEORGE CHECKERS CENTRE, YORK STREET, NEXT TO KFC ROUTE 8: CAPE TOWN - GEORGE (TUE/THURS) DEPART CITY LANDMARK 13H50 PAARL CENTRAL SHELL GARAGE, MAIN ROAD BELLVILLE STARLITE DINER - 14 MISPEL ROAD 13H00 MOWBRAY / UCT CALTEX GARAGE, DURBAN ROAD 12H15 12H30 WATERFRONT CALTEX GARAGE, DOCK ROAD 12H00 CAPE TOWN AIRPORT DOMESTIC DROP & GO STELLENBOSCH OPPOSITE NEELSIE, CAMPUS SECURITY, MERIMAN STR 13H25 14H30 WORCESTOR SHELL ULTRA CITY, N1 15H00 ROBERTSON TOTAL GARAGE 15H30 ASHTON TOTAL GARAGE SWELLENDAM 16H00 SWELLENGREBEL STREET, SEEFF 16H30 HEIDELBERG ENGEN GARAGE, WIMPY 16H45 RIVERSDAL SHELL GARAGE, NIBBLING SQUIRREL 17H00 STILBAAI **OPPI PLAAS PADSTAL** 17H10 ALBERTINIA ENGEN 1-STOP, N2 17H50 MOSSEL BAY SHELL GARAGE, VOORBAAI TRUCKPORT GROOT BRAKRIVIER TOTAL GARAGE, DE DEKKE 18H05 18H30 GEORGE CHECKERS CENTRE, YORK STREET, NEXT TO KFC ROUTE 9: CAPE TOWN - GEORGE (SATURDAYS) DEPART CITY LANDMARK 13H40 PAARL / KLAPMUTS BUTTERFLY WORLD 13H15 BELLVILLE STARLITE DINER - 14 MISPEL ROAD MOWBRAY / UCT 12H35 CALTEX GARAGE, DURBAN ROAD 12H50 WATERFRONT CALTEX GARAGE, DOCK ROAD CAPE TOWN AIRPORT DOMESTIC DROP & GO 12H20 14H40 WORCESTOR SHELL ULTRA CITY, N1 15H10 ROBERTSON TOTAL GARAGE 15H40 ASHTON TOTAL GARAGE 12H05 SOMERSET WEST LORD CHARLES BP GARAGE SWELLENGREBEL STREET, SEEFF 16H10 SWELLENDAM 16H50 HEIDELBERG ENGEN GARAGE, WIMPY 17H05 RIVERSDAL SHELL GARAGE. NIBBLING SQUIRREL

17H15 STILBAAI OPPI PLAAS PADSTAL 17H30 ALBERTINIA ENGEN 1-STOP, N2 18H00 MOSSEL BAY SHELL GARAGE, VOORBAAI TRUCKPORT 18H10 GROOT BRAKRIVIER TOTAL GARAGE, DE DEKKE 18H30 GEORGE CHECKERS CENTRE, YORK STREET, NEXT TO KFC ROUTE 10: CAPE TOWN - GEORGE (SUNDAYS) 
DEPART CITY LANDMARK
<ul> <li>14H25 PAARL / KLAPMUTS BUTTERFLY WORLD</li> <li>14H00 BELLVILLE STARLITE DINER - 14 MISPEL ROAD</li> <li>13H15 MOWBRAY / UCT CALTEX GARAGE, DURBAN ROAD</li> <li>13H30 WATERFRONT CALTEX GARAGE, DOCK ROAD</li> <li>13H00 CAPE TOWN AIRPORT DOMESTIC DROP &amp; GO</li> <li>14H40 STELLENBOSCH OPPOSITE NEELSIE, CAMPUS SECURITY, MERIMAN STR</li> <li>15H05 SOMERSET WEST LORD CHARLES BP GARAGE</li> <li>15H30 GRABOUW THE ORCHARDS PADSTAL</li> <li>15H45 BOTRIVIER HOTEL PARKING AREA</li> <li>16H00 CALEDON CALTEX GARAGE, FRESH STOP</li> <li>16H30 RIVIERSONDEREND SHELL ULTRA CITY, N2</li> <li>17H30 BUFFELSJAG BP GARAGE, NIBBLING SQUIRREL</li> <li>17H20 STILBAAI OPPI PLAAS PADSTAL</li> <li>18H45 ALBERTINIA ENGEN 1-STOP, N2</li> <li>19H20 MOSSEL BAY SHELL GARAGE, VOORBAAI TRUCKPORT</li> <li>19H40 GROOT BRAKRIVIER TOTAL GARAGE, DE DEKKE</li> <li>20H00 GEORGE CHECKERS CENTRE, YORK STREET, NEXT TO KFC</li> </ul>
OP.8410746. (2) LANGEBERG MINI-BUS DIENSTE ID NO 200903924823. (3) DISTRICT: MOSSELBAAI. POSTAL ADDRESS: POSBUS 974, HARTENBOS, HARTENBOS, 6520. (4) ADDITIONAL AUTHORITY, PERMIT NO. 1887429/0 FROM LANGEBERG MINI-BUS DIENSTE (22 X PASSENGERS, DISTRICT: MOSSELBAAI). (5) 1 X 22 PASSENGERS. (6) THE CONVEYANCE OF OTHER. (7) AUTHORITY: Permit No. 1887429/0 ADDITIONAL AUTHORITY
SCHEDULED BUS SERVICE
ROUTE 1: MOSSEL BAY -BLOEMFONTEIN - MOSSEL BAY
DEPART CITY LANDMARK
06H00MOSSEL BAYSHELL GARAGE, VOORBAAI TRUCKPORT06H15GROOT BRAKRIVIER TOTAL GARAGE, DE DEKKE06H40GEORGE06H40GEORGE07H40OUDTSHOORN0XIGIM, QUEENS MALL, VOORTREKKER ROAD08H20DE RUSTHERRIE SE PLEK RESTAURANT, SCHOEMAN STREET09H20WILLOWMOREPEPI'S TAKEAWAY, KNYSNA STREET10H35ABERDEENPOLICE STATION, ANDRIES PRETORIUS STREET11H15GRAAF REINETGEM ENGEN GARAGE, CHURCH STREET12H10MIDDELBURGVOLKSTAD MOTORS, EXCEL GARAGE, MEINTJIES STREET13H20COLESBERGMERINO 1-STOP, ENGEN GARAGE, N115H40BLOEMFONTEINTOURIST CENTRE, PARK ROADDEPARTCITYLANDMARK
06H00BLOEMFONTEINTOURIST CENTRE, PARK ROAD08H20COLESBERGMERINO 1-STOP, ENGEN GARAGE, N109H30MIDDELBURGVOLKSTAD MOTORS, EXCEL GARAGE, MEINTJIES STREET10H35GRAAF REINETGEM ENGEN GARAGE, CHURCH STREET11H05ABERDEENPOLICE STATION, ANDRIES PRETORIUS STREET12H05WILLOWMOREPEPI'S TAKEAWAY, KNYSNA STREET13H20DE RUSTHERRIE SE PLEK RESTAURANT, SCHOEMAN STREET14H00OUDTSHOORNOXIGIM, QUEENS MALL, VOORTREKKER ROAD15H00GEORGECHECKERS CENTRE, YORK STREET, NEXT TO KFC15H25GROOT BRAKRIVIER TOTAL GARAGE, DE DEKKE15H40MOSSEL BAYSHELL GARAGE, VOORBAAI TRUCKPORTROUTE 2: MOSSEL BAY - PORT ELIZABETH - MOSSEL BAY

-----

DEPART	CITY	LANDMARK
		SHELL GARAGE, VOORBAAI TRUCKPORT
00H50 07H00		SASOL GARAGE, N2 CALTEX GARAGE, THE PEARL
07H15	SEDGEFIEI D	CALTEX GARAGE, MAIN ROAD, SPAR
		SHELL GARAGE, MAIN ROAD
09H15	PLETTENBEF	RG BAY SHELL ULTRA CITY, STEERS
10H20	STORMRIVIE	R TOTAL GARAGE RP ENGEN GARAGE
11H30	HUMANSDOF	
		AY MENTORS PLAZA, N2 BETH MC DONALDS, GREEN ACRES
12H50		T DROP & GO
	CITY	
 12H50	P.E. AIRPOR	 T DROP & GO
13H00	PORT ELIZAE	BETH MC DONALDS, GREEN ACRES
13H30	JEFEREY'S B	AY MENTORS PLAZA, N2
13H55	HUMANSDOF	RP ENGEN GARAGE
		R TOTAL GARAGE RG BAY SHELL ULTRA CITY, STEERS
		SHELL GARAGE, MAIN ROAD
16H40	SEDGEFIELD	CALTEX GARAGE, MAIN ROAD, SPAR
16H55	WILDERNIS	CALTEX GARAGE, MAIN ROAD, SPAR CALTEX GARAGE, THE PEARL SASOL GARAGE, N2
17H10	GEORGE	SASOL GARAGE, N2
17H50	GROOT BRAN	KRIVIER TOTAL GARAGE, DE DEKKE SHELL GARAGE, VOORBAAI TRUCKPORT
ROUTE	3. GEORGE - (	CAPE TOWN (MON/WED/FRI)
	CITY	
		CHECKERS CENTRE, YORK STREET, NEXT TO KFC
06H20	GROOT BRAN	KRIVIER TOTAL GARAGE, DE DEKKE
06H45	MOSSEL BAY	SHELL GARAGE, VOORBAAI TRUCKPORT ENGEN 1-STOP, N2
07H25 07H35	STIL BAAL	OPPI PLAAS PADSTAL
07H50	RIVERSDAL	SHELL GARAGE. NIBBLING SQUIRREL
08H10	HEIDELBERG	SHELL GARAGE, NIBBLING SQUIRREL ENGEN GARAGE, WIMPY BP GARAGE, 11KM - SWELLENDAM
08H30	BUFFELJAGS	BP GARAGE, 11KM - SWELLENDAM
		EREND SHELL ULTRA CITY, N2
		CALTEX GARAGE, FRESH STOP HOTEL PARKING AREA
10H20	GRABOUW	THE ORCHARDS PADSTAL
11H05		VEST LORD CHARLES BP GARAGE
11H25		SCH OPPOSITE NEELSIE, CAMPUS SECURITY, MERIMAN STR
		AIRPORT DOMESTIC DROP & GO
		UCT CALTEX GARAGE, DURBAN ROAD
	WATERFRON BELLVILLE	
		PMUTS BUTTERFLY WORLD
		CAPE TOWN (TUE/THURS)
	CITY	
06H00	GEORGE	CHECKERS CENTRE, YORK STREET, NEXT TO KFC
06H20		
06H45	MOSSEL BAY	
07H25 07H35	ALBERTINIA STILBAAI	ENGEN 1-STOP, N2 OPPI PLAAS PADSTAL
07H50	RIVERSDAL	SHELL GARAGE, NIBBLING SQUIRREL
	HEIDELBERG	
09H00	SWELLENDA	
	ASHTON	TOTAL GARAGE
09H45 10H15	ROBERTSON	I TOTAL GARAGE R SHELL ULTRA CITY, N1
10113	VUNCESIUN	

OPPOSITE NEELSIE, CAMPUS SECURITY, MERIMAN STR 11H25 STELLENBOSCH CAPE TOWN AIRPORT DOMESTIC DROP & GO 12H00 MOWBRAY / UCT CALTEX GARAGE, DURBAN ROAD 12H15 12H30 WATERFRONT CALTEX GARAGE, DOCK ROAD STARLITE DINER - 14 MISPEL ROAD 13H00 BELLVILLE PAARL CENTRAL 11H00 SHALL GARAGE, MAIN ROAD ROUTE 5: GEORGE - CAPE TOWN (SATURDAYS) DEPART CITY LANDMARK 07H00 GEORGE CHECKERS CENTRE, YORK STREET, NEXT TO KFC GROOT BRAKRIVIER TOTAL GARAGE, DE DEKKE 07H20 SHELL GARAGE, VOORBAAI TRUCKPORT 07H45 MOSSEL BAY 08H25 ALBERTINIA ENGEN 1-STOP, N2 08H35 STILBAAI **OPPI PLAAS PADSTAL** SHELL GARAGE, NIBBLING SQUIRREL 08H50 RIVERSDAL 09H10 HEIDELBERG ENGEN GARAGE, WIMPY 09H30 BUFFELJAGS BP GARAGE, 11KM - SWELLENDAM 10H25 RIVIERSONDEREND SHELL ULTRA CITY, N2 CALTEX GARAGE, FRESH STOP 11H00 CALEDON HOTEL PARKING AREA 11H15 BOTRIVIER 11H20 GRABOUW THE ORCHARDS PADSTAL SOMERSET WEST LORD CHARLES BP GARAGE 12H05 CAPE TOWN AIRPORT DOMESTIC DROP & GO 12H20 12H35 MOWBRAY / UCT CALTEX GARAGE, DURBAN ROAD WATERFRONT CALTEX GARAGE, DOCK ROAD 12H50 13H15 BELLVILLE STARLITE DINER - 14 MISPEL ROAD PAARL / KLAPMUTS BUTTERFLY WORLD 13H40 ROUTE 6: GEORGE - CAPE TOWN (SUNDAYS) DEPART CITY LANDMARK 07H00 GEORGE CHECKERS CENTRE, YORK STREET, NEXT TO KFC 07H20 GROOT BRAKRIVIER TOTAL GARAGE, DE DEKKE 07H45 MOSSEL BAY SHELL GARAGE, VOORBAAI TRUCKPORT 08H25 ALBERTINIA ENGEN 1-STOP, N2 08H35 STILBAAI **OPPI PLAAS PADSTAL** SHELL GARAGE, NIBBLING SQUIRREL 08H50 RIVERSDAL 09H10 HEIDELBERG ENGEN GARAGE, WIMPY 09H30 BUFFELJAGS BP GARAGE, 11KM - SWELLENDAM 10H25 RIVIERSONDEREND SHELL ULTRA CITY, N2 11H00 CALEDON CALTEX GARAGE, FRESH STOP 11H15 BOTRIVIER HOTEL PARKING AREA 11H20 GRABOUW THE ORCHARDS PADSTAL SOMERSET WEST LORD CHARLES BP GARAGE 12H05 12H25 STELLENBOSCH OPPOSITE NEELSIE, CAMPUS SECURITY, MERIMAN STR 13H00 CAPE TOWN AIRPORT DOMESTIC DROP & GO 13H15 MOWBRAY / UCT CALTEX GARAGE, DURBAN ROAD 13H30 WATERFRONT CALTEX GARAGE, DOCK ROAD STARLITE DINER - 14 MISPEL ROAD 14H00 BELLVILLE PAARL / KLAPMUTS BUTTERFLY WORLD 14H25 ROUTE 7: CAPE TOWN - GEORGE (MON/WED/FRI) DEPART CITY LANDMARK 13H25 PAARL / KLAPMUTS BUTTERFLY WORLD 13H00 BELLVILLE STARLITE DINER - 14 MISPEL ROAD MOWBRAY / UCT 12H15 CALTEX GARAGE, DURBAN ROAD 12H30 WATERFRONT CALTEX GARAGE, DOCK ROAD CAPE TOWN AIRPORT DOMESTIC DROP & GO 12H00 13H40 STELLENBOSCH OPPOSITE NEELSIE, CAMPUS SECURITY, MERIMAN STR 14H05 SOMERSET WEST LORD CHARLES BP GARAGE 15H30 GRABOUW THE ORCHARDS PADSTAL 14H45 BOTRIVIER HOTEL PARKING AREA 15H00 CALEDON CALTEX GARAGE, FRESH STOP RIVIERSONDEREND SHELL ULTRA CITY, N2 15H30 16H30 BUFFELJAGS BP GARAGE, 11KM - SWELLENDAM

17H00 HEIDELBERG ENGEN GARAGE, WIMPY 17H15 RIVERSDAL SHELL GARAGE, NIBBLING SQUIRREL 17H00 STILBAAI OPPI PLAAS PADSTAL 17H45 ALBERTINIA ENGEN 1-STOP, N2 18H20 MOSSEL BAY SHELL GARAGE, VOORBAAI TRUCKPORT 18H40 GROOT BRAKRIVIER TOTAL GARAGE, DE DEKKE 19H00 GEORGE CHECKERS CENTRE, YORK STREET, NEXT TO KFC ROUTE 8: CAPE TOWN - GEORGE (TUE/THURS)
DEPART CITY LANDMARK
<ul> <li>13H50 PAARL CENTRAL SHELL GARAGE, MAIN ROAD</li> <li>13H50 PAARL CENTRAL SHELL GARAGE, MAIN ROAD</li> <li>13H00 BELLVILLE STARLITE DINER - 14 MISPEL ROAD</li> <li>12H15 MOWBRAY / UCT CALTEX GARAGE, DURBAN ROAD</li> <li>12H30 WATERFRONT CALTEX GARAGE, DOCK ROAD</li> <li>12H00 CAPE TOWN AIRPORT DOMESTIC DROP &amp; GO</li> <li>13H25 STELLENBOSCH OPPOSITE NEELSIE, CAMPUS SECURITY, MERIMAN STR</li> <li>14H30 WORCESTOR SHELL ULTRA CITY, N1</li> <li>15H00 ROBERTSON TOTAL GARAGE</li> <li>16H00 SWELLENDAM SWELLENGREBEL STREET, SEEFF</li> <li>16H30 HEIDELBERG ENGEN GARAGE, WIMPY</li> <li>16H45 RIVERSDAL SHELL GARAGE, NIBBLING SQUIRREL</li> <li>17H00 STILBAAI OPPI PLAAS PADSTAL</li> <li>17H10 ALBERTINIA ENGEN 1-STOP, N2</li> <li>17H50 MOSSEL BAY SHELL GARAGE, VOORBAAI TRUCKPORT</li> <li>18H05 GROOT BRAKRIVIER TOTAL GARAGE, DE DEKKE</li> <li>18H30 GEORGE CHECKERS CENTRE, YORK STREET, NEXT TO KFC</li> <li>ROUTE 9: CAPE TOWN - GEORGE (SATURDAYS)</li> </ul>
DEPART CITY LANDMARK
13H40 PAARL / KLAPMUTS BUTTERFLY WORLD 13H15 BELLVILLE STARLITE DINER - 14 MISPEL ROAD 12H35 MOWBRAY / UCT CALTEX GARAGE, DURBAN ROAD 12H30 WATERFRONT CALTEX GARAGE, DUCK ROAD 12H20 CAPE TOWN AIRPORT DOMESTIC DROP & GO 14H40 WORCESTOR SHELL ULTRA CITY, N1 15H10 ROBERTSON TOTAL GARAGE 15H40 ASHTON TOTAL GARAGE 12H05 SOMERSET WEST LORD CHARLES BP GARAGE 16H10 SWELLENDAM SWELLENGREBEL STREET, SEEFF 16H50 HEIDELBERG ENGEN GARAGE, NIBBLING SQUIRREL 17H15 RIVERSDAL SHELL GARAGE, NIBBLING SQUIRREL 17H15 STILBAAI OPPI PLAAS PADSTAL 17H30 ALBERTINIA ENGEN 1-STOP, N2 18H00 MOSSEL BAY SHELL GARAGE, VOORBAAI TRUCKPORT 18H10 GROOT BRAKRIVIER TOTAL GARAGE, DE DEKKE 18H30 GEORGE CHECKERS CENTRE, YORK STREET, NEXT TO KFC ROUTE 10: CAPE TOWN - GEORGE (SUNDAYS)
DEPART CITY LANDMARK
<ul> <li>14H25 PAARL / KLAPMUTS BUTTERFLY WORLD</li> <li>14H00 BELLVILLE STARLITE DINER - 14 MISPEL ROAD</li> <li>13H15 MOWBRAY / UCT CALTEX GARAGE, DURBAN ROAD</li> <li>13H30 WATERFRONT CALTEX GARAGE, DOCK ROAD</li> <li>13H00 CAPE TOWN AIRPORT DOMESTIC DROP &amp; GO</li> <li>14H40 STELLENBOSCH OPPOSITE NEELSIE, CAMPUS SECURITY, MERIMAN STR</li> <li>15H05 SOMERSET WEST LORD CHARLES BP GARAGE</li> <li>15H30 GRABOUW THE ORCHARDS PADSTAL</li> <li>15H45 BOTRIVIER HOTEL PARKING AREA</li> <li>16H00 CALEDON CALTEX GARAGE, FRESH STOP</li> <li>16H30 RIVIERSONDEREND SHELL ULTRA CITY, N2</li> <li>17H30 BUFFELSJAG BP GARAGE, 11KM - SWELLENDAM</li> <li>18H00 HEIDELBERG ENGEN GARAGE, NIBBLING SQUIRREL</li> </ul>

17H20 STILBAAI OPPI PLAAS PADSTAL 18H45 ALBERTINIA ENGEN 1-STOP, N2 19H20 MOSSEL BAY SHELL GARAGE, VOORBAAI TRUCKPORT 19H40 GROOT BRAKRIVIER TOTAL GARAGE, DE DEKKE 20H00 GEORGE CHECKERS CENTRE, YORK STREET, NEXT TO KFC					
OP.8410747. (2) LANGEBERG MINI-BUS DIENSTE ID NO 200903924823. (3) DISTRICT: MOSSELBAAI. POSTAL ADDRESS: POSBUS 974, HARTENBOS, HARTENBOS, 6520. (4) ADDITIONAL AUTHORITY, PERMIT NO. 1887430/1 FROM LANGEBERG MINI-BUS DIENSTE (8 X PASSENGERS, DISTRICT: MOSSELBAAI). (5) 1 X 8 PASSENGERS. (6) THE CONVEYANCE OF OTHER. (7) AUTHORITY: Permit No. 1887430/1 ADDITIONAL AUTHORITY					
SCHEDULED BUS SERVICE					
ROUTE 1: MOSSEL BAY -BLOEMFONTEIN - MOSSEL BAY					
DEPART CITY LANDMARK					
06H00MOSSEL BAYSHELL GARAGE, VOORBAAI TRUCKPORT06H15GROOT BRAKRIVIER TOTAL GARAGE, DE DEKKE06H40GEORGECHECKERS CENTRE, YORK STREET, NEXT TO KFC07H40OUDTSHOORNOXIGIM, QUEENS MALL, VOORTREKKER ROAD08H20DE RUSTHERRIE SE PLEK RESTAURANT, SCHOEMAN STREET09H20WILLOWMOREPEPI'S TAKEAWAY, KNYSNA STREET10H35ABERDEENPOLICE STATION, ANDRIES PRETORIUS STREET11H15GRAAF REINETGEM ENGEN GARAGE, CHURCH STREET12H10MIDDELBURGVOLKSTAD MOTORS, EXCEL GARAGE, MEINTJIES STREET13H20COLESBERGMERINO 1-STOP, ENGEN GARAGE, N115H40BLOEMFONTEINTOURIST CENTRE, PARK ROADDEPARTCITYLANDMARK					
06H00 BLOEMFONTEIN TOURIST CENTRE, PARK ROAD 08H20 COLESBERG MERINO 1-STOP, ENGEN GARAGE, N1 09H30 MIDDELBURG VOLKSTAD MOTORS, EXCEL GARAGE, MEINTJIES STREET 10H35 GRAAF REINET GEM ENGEN GARAGE, CHURCH STREET 11H05 ABERDEEN POLICE STATION, ANDRIES PRETORIUS STREET 12H05 WILLOWMORE PEPI'S TAKEAWAY, KNYSNA STREET 13H20 DE RUST HERRIE SE PLEK RESTAURANT, SCHOEMAN STREET 14H00 OUDTSHOORN OXIGIM, QUEENS MALL, VOORTREKKER ROAD 15H00 GEORGE CHECKERS CENTRE, YORK STREET, NEXT TO KFC 15H25 GROOT BRAKRIVIER TOTAL GARAGE, DE DEKKE 15H40 MOSSEL BAY SHELL GARAGE, VOORBAAI TRUCKPORT ROUTE 2: MOSSEL BAY - PORT ELIZABETH - MOSSEL BAY					
DEPART CITY LANDMARK					
12H50 P.E. AIRPORT DROP & GO 13H00 PORT ELIZABETH MC DONALDS, GREEN ACRES 13H30 JEFFREY'S BAY MENTORS PLAZA, N2 13H55 HUMANSDORP ENGEN GARAGE 14H45 STORMRIVIER TOTAL GARAGE 15H50 PLETTENBERG BAY SHELL ULTRA CITY, STEERS					

16H20 **KNYSNA** SHELL GARAGE, MAIN ROAD 16H40 SEDGEFIELD CALTEX GARAGE, MAIN ROAD, SPAR WILDERNIS CALTEX GARAGE, THE PEARL 16H55 17H10 GEORGE SASOL GARAGE, N2 17H50 GROOT BRAKRIVIER TOTAL GARAGE, DE DEKKE MOSSEL BAY SHELL GARAGE, VOORBAAI TRUCKPORT 18H00 ROUTE 3: GEORGE - CAPE TOWN (MON/WED/FRI) DEPART CITY LANDMARK 06H00 GEORGE CHECKERS CENTRE, YORK STREET, NEXT TO KFC GROOT BRAKRIVIER TOTAL GARAGE, DE DEKKE 06H20 SHELL GARAGE, VOORBAAI TRUCKPORT 06H45 MOSSEL BAY 07H25 ALBERTINIA ENGEN 1-STOP, N2 07H35 STILBAAI **OPPI PLAAS PADSTAL** SHELL GARAGE, NIBBLING SQUIRREL 07H50 RIVERSDAL 08H10 HEIDELBERG ENGEN GARAGE, WIMPY 08H30 BUFFELJAGS BP GARAGE, 11KM - SWELLENDAM 09H25 RIVIERSONDEREND SHELL ULTRA CITY, N2 10H00 CALTEX GARAGE, FRESH STOP CALEDON HOTEL PARKING AREA 10H15 BOTRIVIER 10H20 GRABOUW THE ORCHARDS PADSTAL 11H05 SOMERSET WEST LORD CHARLES BP GARAGE STELLENBOSCH OPPOSITE NEELSIE, CAMPUS SECURITY, MERIMAN STR 11H25 12H00 CAPE TOWN AIRPORT DOMESTIC DROP & GO MOWBRAY / UCT CALTEX GARAGE, DURBAN ROAD 12H15 12H30 WATERFRONT CALTEX GARAGE, DOCK ROAD STARLITE DINER - 14 MISPEL ROAD 13H00 BELLVILLE PAARL / KLAPMUTS BUTTERFLY WORLD 13H25 ROUTE 4: GEORGE - CAPE TOWN (TUE/THURS) DEPART CITY LANDMARK 06H00 GEORGE CHECKERS CENTRE, YORK STREET, NEXT TO KFC 06H20 GROOT BRAKRIVIER TOTAL GARAGE, DE DEKKE SHELL GARAGE, VOORBAAI TRUCKPORT 06H45 MOSSEL BAY 07H25 ALBERTINIA ENGEN 1-STOP, N2 07H35 STILBAAI **OPPI PLAAS PADSTAL** 07H50 RIVERSDAL SHELL GARAGE, NIBBLING SQUIRREL 08H10 HEIDELBERG ENGEN GARAGE, WIMPY 09H00 SWELLENDAM SWELLENGREBEL STREET, SEEFF TOTAL GARAGE 09H30 ASHTON 09H45 ROBERTSON TOTAL GARAGE 10H15 WORCESTOR SHELL ULTRA CITY, N1 STELLENBOSCH 11H25 OPPOSITE NEELSIE, CAMPUS SECURITY, MERIMAN STR CAPE TOWN AIRPORT DOMESTIC DROP & GO 12H00 12H15 MOWBRAY / UCT CALTEX GARAGE, DURBAN ROAD 12H30 WATERFRONT CALTEX GARAGE, DOCK ROAD 13H00 BELLVILLE STARLITE DINER - 14 MISPEL ROAD PAARL CENTRAL SHALL GARAGE, MAIN ROAD 11H00 ROUTE 5: GEORGE - CAPE TOWN (SATURDAYS) DEPART CITY LANDMARK CHECKERS CENTRE, YORK STREET, NEXT TO KFC 07H00 GFORGE 07H20 GROOT BRAKRIVIER TOTAL GARAGE, DE DEKKE SHELL GARAGE, VOORBAAI TRUCKPORT 07H45 MOSSEL BAY 08H25 ALBERTINIA ENGEN 1-STOP, N2 08H35 STILBAAI **OPPI PLAAS PADSTAL** 08H50 RIVERSDAL SHELL GARAGE, NIBBLING SQUIRREL 09H10 HEIDELBERG ENGEN GARAGE, WIMPY 09H30 BUFFELJAGS **BP GARAGE, 11KM - SWELLENDAM** 10H25 RIVIERSONDEREND SHELL ULTRA CITY, N2 11H00 CALEDON CALTEX GARAGE, FRESH STOP 11H15 BOTRIVIER HOTEL PARKING AREA 11H20 GRABOUW THE ORCHARDS PADSTAL 12H05 SOMERSET WEST LORD CHARLES BP GARAGE

CAPE TOWN AIRPORT DOMESTIC DROP & GO 12H20 12H35 MOWBRAY / UCT CALTEX GARAGE, DURBAN ROAD CALTEX GARAGE, DOCK ROAD 12H50 WATERFRONT 13H15 BELLVILLE STARLITE DINER - 14 MISPEL ROAD PAARL / KLAPMUTS BUTTERFLY WORLD 13H40 ROUTE 6: GEORGE - CAPE TOWN (SUNDAYS) DEPART CITY LANDMARK CHECKERS CENTRE, YORK STREET, NEXT TO KFC 07H00 GEORGE 07H20 GROOT BRAKRIVIER TOTAL GARAGE, DE DEKKE MOSSEL BAY SHELL GARAGE, VOORBAAI TRUCKPORT 07H45 08H25 ALBERTINIA ENGEN 1-STOP, N2 **OPPI PLAAS PADSTAL** 08H35 STILBAAI 08H50 RIVERSDAL SHELL GARAGE, NIBBLING SQUIRREL 09H10 HEIDELBERG ENGEN GARAGE, WIMPY 09H30 BUFFELJAGS **BP GARAGE, 11KM - SWELLENDAM** RIVIERSONDEREND SHELL ULTRA CITY, N2 10H25 11H00 CALEDON CALTEX GARAGE, FRESH STOP HOTEL PARKING AREA 11H15 BOTRIVIER 11H20 GRABOUW THE ORCHARDS PADSTAL 12H05 SOMERSET WEST LORD CHARLES BP GARAGE STELLENBOSCH 12H25 OPPOSITE NEELSIE, CAMPUS SECURITY, MERIMAN STR CAPE TOWN AIRPORT DOMESTIC DROP & GO 13H00 13H15 MOWBRAY / UCT CALTEX GARAGE, DURBAN ROAD WATERFRONT 13H30 CALTEX GARAGE, DOCK ROAD 14H00 BELLVILLE STARLITE DINER - 14 MISPEL ROAD PAARL / KLAPMUTS BUTTERFLY WORLD 14H25 ROUTE 7: CAPE TOWN - GEORGE (MON/WED/FRI) DEPART CITY LANDMARK 13H25 PAARL / KLAPMUTS BUTTERFLY WORLD 13H00 BELLVILLE STARLITE DINER - 14 MISPEL ROAD MOWBRAY / UCT CALTEX GARAGE, DURBAN ROAD 12H15 WATERFRONT 12H30 CALTEX GARAGE, DOCK ROAD CAPE TOWN AIRPORT DOMESTIC DROP & GO 12H00 STELLENBOSCH OPPOSITE NEELSIE, CAMPUS SECURITY, MERIMAN STR 13H40 SOMERSET WEST LORD CHARLES BP GARAGE 14H05 15H30 GRABOUW THE ORCHARDS PADSTAL 14H45 BOTRIVIER HOTEL PARKING AREA 15H00 CALEDON CALTEX GARAGE, FRESH STOP 15H30 RIVIERSONDEREND SHELL ULTRA CITY, N2 16H30 BUFFELJAGS BP GARAGE, 11KM - SWELLENDAM 17H00 HEIDELBERG ENGEN GARAGE, WIMPY 17H15 RIVERSDAL SHELL GARAGE, NIBBLING SQUIRREL 17H00 STILBAAI **OPPI PLAAS PADSTAL** 17H45 ALBERTINIA ENGEN 1-STOP, N2 18H20 MOSSEL BAY SHELL GARAGE, VOORBAAI TRUCKPORT GROOT BRAKRIVIER TOTAL GARAGE, DE DEKKE 18H40 19H00 GEORGE CHECKERS CENTRE, YORK STREET, NEXT TO KFC ROUTE 8: CAPE TOWN - GEORGE (TUE/THURS) DEPART CITY LANDMARK 13H50 PAARL CENTRAL SHELL GARAGE, MAIN ROAD 13H00 BELLVILLE STARLITE DINER - 14 MISPEL ROAD MOWBRAY / UCT CALTEX GARAGE, DURBAN ROAD 12H15 12H30 WATERFRONT CALTEX GARAGE, DOCK ROAD CAPE TOWN AIRPORT DOMESTIC DROP & GO 12H00 13H25 STELLENBOSCH OPPOSITE NEELSIE, CAMPUS SECURITY, MERIMAN STR 14H30 WORCESTOR SHELL ULTRA CITY, N1 15H00 ROBERTSON TOTAL GARAGE 15H30 ASHTON TOTAL GARAGE 16H00 SWELLENDAM SWELLENGREBEL STREET, SEEFF 16H30 HEIDELBERG ENGEN GARAGE, WIMPY 16H45 RIVERSDAL SHELL GARAGE, NIBBLING SQUIRREL

**OPPI PLAAS PADSTAL** 17H00 STILBAAI ALBERTINIA 17H10 ENGEN 1-STOP, N2 MOSSEL BAY SHELL GARAGE, VOORBAAI TRUCKPORT 17H50 18H05 GROOT BRAKRIVIER TOTAL GARAGE, DE DEKKE CHECKERS CENTRE, YORK STREET, NEXT TO KFC 18H30 GEORGE ROUTE 9: CAPE TOWN - GEORGE (SATURDAYS) DEPART CITY LANDMARK 13H40 PAARL / KLAPMUTS BUTTERFLY WORLD 13H15 BELLVILLE STARLITE DINER - 14 MISPEL ROAD MOWBRAY / UCT CALTEX GARAGE, DURBAN ROAD 12H35 CALTEX GARAGE, DOCK ROAD 12H50 WATERFRONT CAPE TOWN AIRPORT DOMESTIC DROP & GO 12H20 14H40 WORCESTOR SHELL ULTRA CITY, N1 15H10 ROBERTSON TOTAL GARAGE TOTAL GARAGE 15H40 ASHTON SOMERSET WEST LORD CHARLES BP GARAGE 12H05 16H10 SWELLENDAM SWELLENGREBEL STREET, SEEFF 16H50 ENGEN GARAGE, WIMPY HEIDELBERG 17H05 RIVERSDAL SHELL GARAGE, NIBBLING SQUIRREL **OPPI PLAAS PADSTAL** 17H15 STILBAAI 17H30 ALBERTINIA ENGEN 1-STOP, N2 SHELL GARAGE, VOORBAAI TRUCKPORT MOSSEL BAY 18H00 GROOT BRAKRIVIER TOTAL GARAGE, DE DEKKE 18H10 CHECKERS CENTRE, YORK STREET, NEXT TO KFC 18H30 GEORGE ROUTE 10: CAPE TOWN - GEORGE (SUNDAYS) DEPART CITY LANDMARK 14H25 PAARL / KLAPMUTS BUTTERFLY WORLD 14H00 BELLVILLE STARLITE DINER - 14 MISPEL ROAD MOWBRAY / UCT CALTEX GARAGE, DURBAN ROAD 13H15 13H30 WATERFRONT CALTEX GARAGE, DOCK ROAD 13H00 CAPE TOWN AIRPORT DOMESTIC DROP & GO STELLENBOSCH OPPOSITE NEELSIE, CAMPUS SECURITY, MERIMAN STR SOMERSET WEST LORD CHARLES BP GARAGE 14H40 15H05 15H30 GRABOUW THE ORCHARDS PADSTAL 15H45 BOTRIVIER HOTEL PARKING AREA 16H00 CALEDON CALTEX GARAGE, FRESH STOP RIVIERSONDEREND SHELL ULTRA CITY, N2 16H30 BP GARAGE, 11KM - SWELLENDAM 17H30 BUFFELSJAG 18H00 HEIDELBERG ENGEN GARAGE, WIMPY 18H15 RIVERSDAL SHELL GARAGE, NIBBLING SQUIRREL 17H20 STILBAAI **OPPI PLAAS PADSTAL** 18H45 ALBERTINIA ENGEN 1-STOP, N2 19H20 MOSSEL BAY SHELL GARAGE, VOORBAAI TRUCKPORT GROOT BRAKRIVIER TOTAL GARAGE, DE DEKKE 19H40 CHECKERS CENTRE, YORK STREET, NEXT TO KFC 20H00 GEORGE OP.8410794. (2) MANDILAKHE WISEMAN NOTUKU MW ID NO 8507116085081. (3) DISTRICT: KNYSNA. POSTAL ADDRESS: KNYSNA, 6570. (4) NEW APPLICATION. (5) 1 X 4 PASSENGERS. (6) THE CONVEYANCE

OF OTHER. (7) AUTHORITY: MINIBUS TAXI SERVICES:

996 KNYSNA - HORNLEE

FROM TAXI RANK AT NELSON STREET KNYSNA RIGHT INTO ST GEORGE STREET LEFT INTO MARKET STREET RIGHT INTO MAIN STREET TO INTERSECTION WITH N2 RIGHT WITH TURN OFF TO HORNLEE LEFT INTO SUNRIDGE STREET LEFT INTO DAVIDSON STREET HORNLEE AND RETURN ALONG THE SAME ROUTE. 997 KNYSNA - NEKKIES

FROM TAXI RANK AT NELSON STREET KNYSNA RIGHT INTO ST GEORGE STREET LEFT INTO MARKET STREET RIGHT INTO MAIN STREET TO INTERSECTION WITH N2 ALONG THE N2 LEFT WITH TURN OFF TO NEKKIES LEFT INTO UNION ROAD TILL DROP OFF POINT INTO NEKKIES AND RETURN ALONG THE SAME ROUTE. 998 KNYSNA - CONCORDIA (KNYSNA)

FROM TAXI RANK AT NELSON STREET KNYSNA RIGHT INTO ST GEORGE STREET RIGHT INTO GREY STREET STRAIGHT PASS WHITE INFORMAL SETTLEMENT TO CONCARDIA (KNYSNA) AND RETURN ALONG THE SAME ROUTE. 999 KNYSNA - KEURHOEK

FROM TAXI RANK AT NELSON STREET KNYSNA RIGHT INTO ST GEORGE STREET RIGHT INTO GREY STREET LEFT INTO INTERSECTION WITH N2 ALONG N2 FOR 8KM TILL TURN OFF TO KEURHOEK SUBURB AND RETURN ALONG THE SAME ROUTE. 867 KNYSNA - KNYSNA

FROM TAXI RANK AT KNYSNA TO POINTS WITHIN THE MUNICIPAL AREA OF KNYSNA AND RETURN.

974 KNYSNA - DAMSEBOS

FROM TAXI RANK IN NELSON STREET KNYSNA, RIGHT INTO GEORGE STREET, LEFT INTO MARKET STREET, RIGHT INTO MAIN ROAD, STRAIGHT ONTO THE N2 PROCEED TO TURN-OFF FOR DAMSEBOS TO DAMSEBOS AND RETURN ALONG THE SAME ROUTE. H81 KNYSNA - WITLOKASIE

FROM TAXI RANK AT NELSON STREET, KNYSNA RIGHT INTO ST. GEORGE STREET RIGHT INTO RAWSON STREET RIGHT INTO GRAY STREET WHICH BECOMES CONDORDIA ROAD AND PROCEED TO THE FINAL DROP OF POINT WHICH A TURN POINT IS STRAIGHT OPPOSITE THE MUNICIPAL SUB FIRE STATION, WITLOKASIE AND RETURN ALONG THE SAME ROUTE. P10 KNYSNA - GEORGE

FROM THE RANK IN NELSON STREET ONTO THE N2 TOWARDS GEORGE ONTO COURTNAY STREET LEFT INTO MEADE STREET RIGHT INTO DONNERAILLE SQUARE, DROP OFF ONLY AND RETURN ALONG THE SAME ROUTE. P24 KNYSNA - PLETTENBERG BAY

FROM TAXI RANK IN NELSON STREET, KNYSNA ALONG THE N2 TO PLETTENBERG BAY, TURN OFF FOR KWANOKUTHULA, RIGHT TO SHUBA STREET DROP OFF IN KWANOKUTHULA TAXI RANK AND RETURN TO KNYSNA WITH THE SAME ROUTE, NO PASSENGERS TO BE PICKED UP, ONLY DROP OFF AND RETURN ALONG THE SAME ROUTE. P80 KNYSNA SANLAM TAXI RANK - CAPE TOWN

FROM SANLAM TAXI RANK IN KNYSNA JOIN THE N2 VIA SEDGEFIELD VIA WILDERNESS VIA GEORGE VIA MOSSEL BAY VIA ALBERTINA VIA RIVERSDALE VIA SWELLENDAM VIA RIVIERSONDEREND VIA SOMERSET WEST PROCEED TO CAPE TOWN TAXI RANK DROP OFF, NYANGA TAXI RANK DROP OFF, KHAYELITHSA RANK DROP OFF AND BELLVILLE TAXI RANK DROP OFF AND COME BACK SAME ROUTE. P88 GEORGE - SEDGEFIELD

FROM SEDGEFIELD TAXI RANK TO N2 VIA KLEINKRANS VIA WILDERNESS PROCEED TO CRADOCK STREET. GEORGE TAXI RANK DROP OFF AND PICK UP AND RETURN VIA THE SAME ROUTE. T88 KNYSNA - KHAYELITSHA, SITE B

FROM SANLAM TAXI RANK IN KNYSNA TURN LEFT JOIN N2 VIA SEDGEFIELD VIA WILDERNESS VIA GEORGE VIA MOSSELBAY VIA ALBERTINIA VIA RIVERSDALE VIA SWELLENDAM VIA RIVIERSONDEREND VIA SOMERSET WEST AND PROCEED TO KHAYALITSHA TAXI RANK, SITE B, DROP OFF AND RETURN. W42 KNYSNA - SEDGEFIELD

FROM KNYSNA TAXI RANK IN NELSON STREET ONTO N2 TO SEDGEFIELD TAXI RANK IN VINK STREET AND RETURN. X25 KNYSNA - MOSSEL BAY

FROM SANLAM TAXI RANK VIA KNYSNA TOWN, SEDGEFIELD, WILDERNESS, GEORGE TO LONG DISTANCE TAXI RANK KWANONQUABA AND MIKEVA LONG DISTANCE TAXI RANK AND RETURN VIA SAME ROUTE. Y04 KNYSNA - OUDTSHOORN

FROM SANLAM TAXI RANK IN KNYSNA, ONTO N2, VIA WILDERNESS, VIA GEORGE, OVER OUTENIQUA PASS. PROCEED TO UNION SQUARE OUDTSHOORN TAXI RANK AND RETURN ALONG THE SAME ROUTE. N14 KNYSNA - KING WILLIAMS TOWN

FROM THE TAXI RANK TO NELSON STREET, TURN RIGHT AT THE ROBOT, TURN RIGHT AGAIN OUT OF TOWN, ON N2, VIA PLETTENBERGBAY, VIA HUMANSDORP, PORT ELIZABETH, GRAHAMSTOWN, PEDDIE AND KING WILLIAMS TOWN, DROP OFF AT THE RANK IN KING WILLIAMS TOWN, COME BACK TO PORT ELIZABETH, LOAD AT THE RANK AND RETURN TO KNYSNA.

P81 KNYSNA SANLAM TAXI RANK - EAST LONDON

FROM SANLAM TAXI RANK IN KNYSNA JOIN THE N2 VIA PLETTENEBRG BAY VIA HUMANSDORP VIA JEFFREYS BAY VIA PORT ELIZABETH VIA PORT ALFRED PROCEED TO EAST LONDON TAXI RANK DROP OFF. P82 KNYSNA SANLAM TAXI RANK - KEISKAMMAHOEK

FROM SANLAM TAXI RANK IN KNYSNA TURN LEFT JOIN N2, PASS PLETTENBERG BAY, PASS HUMANSDORP, PASS JEFFREYS BAY, PASS PORT ELIZABETH, PASS GRAHAMSTOWN, PASS FORT BEAUFORT, PASS ALICE, PASS MIDDLEDRIFT, PASS DEBENEK, TURN LEFT PASS NTABAKANDODA AND PROCEED TO KEISKAMMAHOEK TAXI RANK DROP OFF AND RETURN.

P83 KNYSNA SANLAM TAXI RANK - QUEENSTOWN

FROM SANLAM TAXI RANK IN KNYSNA JOIN N2 PASS PLETTENBERG BAY PASS HUMANSDORP PASS JEFFREYS BAY PASS PORT ELIZABETH PASS GRAHAMSTOWN PASS FORT BEAUFORT PASS SEYMOUR PASS WHITTLESEA PROCEED TO QUEENSTOWN TAXI RANK DROP OFF

P84 SANLAM TAXI RANK - LUSIKISIKI

FROM SANLAM TAXI RANK IN KNYSNA TURN LEFT TO JOIN N2 VIA PLETTENBERG BAY VIA HUMANSDORP VIA JEFFREYS BAY VIA PORT ELIZABETH VIA GRAHAMSTOWN VIA PEDDIE VIA KING WILLIAMS TOWN VIA KOMGA VIA BUTTERWORTH VIA IDUTYWA VIA UMTATA VIA LIBODE VIA PORT ST. JOHNS PROCEED TO LUSIKISIKI TAXI RANK DROP OFF.

P85 KNYSNA SANLAM TAXI RANK - UMTATA

FROM SANLAM TAXI RANK IN KNYSNA TURN LEFT JOIN N2 PASS PLETTENBERG BAY PASS HUMANSDORP PASS JEFFREYS BAY PASS PORT ELIZABETH PASS GRAHAMSTOWN PASS FORT BEAUFORT PASS CATH CART PASS COFIMVABA PASS ENGCOBO PROCEED TO UMATA TAXI RANK DROP OFF AND RETURN.

P86 KNYSNA SANLAM TAXI RANK - PORT ELIZABETH

FROM SANLAM TAXI RANK IN KNYSNA TURN LEFT TO N2 VIA PLETTENBERG BAY VIA HUMANSDORP VIA JEFFREYS BAY PROCEED TO PORT ELIZABETH TURN LEFT TO STRUANDALE ROAD TO DAKU ROAD TO NJOLI SQUARE TAXI RANK DROP OFF U46 SANLAM TAXI RANK - MATATIELE

FROM SANLAM TAXI RANK IN KNYSNA TURN LEFT JOIN N2 PASS PLETTENBERG BAY PASS HUMANSDORP PASS JEFFREYS BAY PASS PORT ELIZABETH PASS FORT BEAUFORT PASS SEYMOUR PASS WHITTLESEA PASS QUEENSTOWN PASS LADY FRERE PASS CALA PASS ELLIOT PASS UGIE PASS MACLEAR PASS MOUNT FLETCHER AND PROCEED TO MATATIELE DROP - OFF AND PICK- UP AND RETURN ALONG THE SAME ROUTE. U47 SANLAM TAXI RANK - QUMBU

FROM SANLAM TAXI RANK IN KNYSNA TURN LEFT JOIN N2 PASS PLETTENBERG BAY PASS HUMANSDORP PASS JEFFREYS BAY PASS PORT ELIZABETH PASS GRAHAMSTOWN PASS PEDDIE PASS KING WILLIAMS TOWN PASS KOMGA PASS BUTTERWORTH PASS IDUTYWA PASS UMTATA PASS TSOLO PROCEED TO QUMBU DROP-OFF AND PICK- UP AND RETURN ALONG THE SAME ROUTE. U48 SANLAM TAXI RANK - ELLIOT

FROM SANLAM TAXI RANK IN KNYSNA TURN RIGHT JOIN N2 PASS WILDERNESS PASS GEORGE PASS UNIONDALE PASS WILLOWMORE PASS ABERDEEN PASS GRAAFF REINET PASS CRADOCK PASS TARKASTAD PASS QUEENSTOWN PASS LADY FRERE PASS CALA PROCEED TO ELLIOT DROP-OFF AND PICK-UP AND RETURN ALONG THE SAME ROUTE. **U49 SANLAM TAXI RANK - LADY FRERE** 

FROM SANLAM TAXI RANK IN KNYSNA TURN RIGHT JOIN N2 PASS WILDERNESS PASS

GEORGE PASS UNIONDALE PASS WILLOWMORE PASS ABERDEEN PASS GRAAFF-REINET PASS CRADOCK PASS TARKASTAD PASS QUEENSTOWN PROCEED TO LADY FRERE DROP-OFF AND PICK-UP AND RETURN ALONG THE SAME ROUTE.

OP.8410809. (2) TYOBEKA ARCHIE A ID NO 8202285668087. POSADRES: 33 PHUMLA AVENUE, NDULI, CERES, 0000. (4) OORDRAG VAN PERMIT , PERMIT NO. 1824898/1 VAN TYHOBEKA A. A. (15 X PASSASIERS, DISTRIK: CERES). (7) MAGTIGING SOOS IN LAASGENOEMDE PERMIT(TE).

OP.8410810. (2) MALESHWANA MOKALAKALA MM ID NO 8501271047085. (3) DISTRICT: CERES. POSTAL ADDRESS: 6 ZIMESA STREET, NDULI,CERES, NDULI,CERES, 6835. (4) NEW APPLICATION. (5) 1 X 16 PASSENGERS. (6) THE CONVEYANCE OF TAXI PASSENGERS. (7) AUTHORITY: Q99 OP-DIE-BERG, DISTRIK CERES - CERES

\_\_\_\_\_

FROM TAXI RANK STAND AT BERGSIG STREET, ONTO THE MOUNTAIN INTO R303, WADRIF, DE HOEK, ROCKLANDS, PARYS, EBENENZER, DE KRUIS, MOLENRIVERM ESPERNATOM ELANDSFONTEIN, DRIEFONTEIN, DIE ERF, MALABAR FARM, LONG ACRES, LOCH LYNNE, ODESSA, WINKELHAAK, APPELKLOOF, BOKVELDSKLOOFM NOOITGEDACHT, TO TAXI RANK STAND IN VOS STREET, CERES AND RETURN ALONG THE SAME ROUTE. R1 OP-DIE-BERG, DISTRICT CERES - VISGAT, AGTER WITZENBERG

FROM TAXI RANK STAND AT BERGSIG STREET, ONTO THE MOUNTAIN, RIGHT INTO R303, LEFT INTO 1468 TO SLANGBOOM, STRERKWATER, DE VLAKTE, WELGEMEEN, EBENHAEZER, BOKVELDS KWEKERY, ROASENDALFONTEIN, KLEIN BEGINM DENNEKRUIN, DIE EIKE PANORAMA, PAARDEKLOOF, WAKERSTROOM, VASTRAP, OU PLAAS, DOORINGKRAAL, VISGAT AND RETURN ALONG THE SAME ROUTE. R2 OP-DIE-BERG, DISTRIK CERES - KAGGA KAMMA, KOUE BOKKEVELD

FROM TAXI RANK STAND AT BERGSIG STREET, ONTO MOUNTAIN, LEFT INTO R355, REMHOOGTE, KLEIN FONTEIN, WELBEDAG, WESLAND, OU MUUR, ROTSTUIN, BRONAAR, BO-PLAAS, WELTEVREDE, MORESTER, SANDRIVIER, ROSENDAL, STARGROW, JONKERSHOEK, SNEEUKOP, GROOTRIVIER, GROENFONTEIN, RIETVLEI, KAGGA KAMMA AND RETURN ALONG THE SAME ROUTE. J85 CERES - STERKSPRUIT

#### \_\_\_\_\_

FROM CERES NDULI TAXI RANK, CHRIS HANI STREET, LEFT INTO CERES UNTIL WORCESTER TO N1, DE DOORNS, TOUWSRIVER, LAINGSBURG, LEEU GAMKA, BEAUFORT WEST, RIGHT INTO R61, ABERDEEN (N9), GRAAFF-REINET, BETHESDAWEG, ALONG R61 UNTIL QUEENSTOWN, LEFT INTO N6, ALONG N6 UNTIL ALIWAL NORTH, RIGHT INTO LADY GREY, LEFT TO STERKSPRUIT AND RETURN TO ALIWAL NORTH, RIGHT TO R58, ALONG R58 UNTIL COLESBERG, LEFT TO N1, BEAUFORT WEST AND RETURN. T77 CERES - STERKSPRUIT

-----

FROM TAXI RANK IN VOS STREET, CERES RIGHT INTO VOORTREKKER ROAD, THROUGH MITCHELL'S PASS, TURN LEFT ONTO R43 TO WORCESTER, LEFT ONTO THE N1 TO WORCESTER, TOUWSRIVER, LAINGSBURGG, LEEU GAMKA, BEAUFORT WES, RIGHT ONTO R61 TO ABERDEEN, GRAAF REINET, CRADOCK TO QUEENSTOWN, LEFT ONTO N6 TO ALIWAL NORTH, LADY GREY ONTO THE R58 UNTIL STERKSPRUIT AND RETURN ALONG THE SAME ROUTE.

T87 CERES - STERKSPRUIT

FROM THE TAXI RANK IN VOS STREET, CERES, ALONG THE R46 THROUGH THERONSBERG PASS, ONTO THE N1 TOWARDS TOUWSRIVIER, LAINGSBURG, LEEU GAMKA, BEAUFORT WEST, THREE SISTERS, RICHMOND, HANOVER, COLESBERG, TURN LEFT WITH R58 TO VENTERSTAD, BURGERSDORP, ALIWAL NORTH, LADY GREY TO STERKSPRUIT AND RETURN ALONG THE SAME ROUTE.

CHARTER SERVICE

FROM OP DIE BERG TO POINTS WITHIN THE REPUBLIC OF SOUTH AFRICA AND RETURN.

OP.8410923. (2) SIVUYILE JAMNGANA S ID NO 8306156336086. (3) DISTRICT: HEIDELBERG (CAPE). POSTAL ADDRESS: 11 DOLLA SQUARE, OOS-DORP, HEIDELBERG, 6665. (4) NEW APPLICATION. (5) 1 X 16 PASSENGERS. (6) THE CONVEYANCE OF OTHER. (7) AUTHORITY: CHARTER SERVICE

FROM THE HOLDER'S PLACE OF BUSINESS SITUATED AT NO.11 DOLLOS SQUARE, OOS-DORP, HEIDELBERG, WESTERN CAPE TO POINTS WITHIN THE REPUBLIC OF SOUTH AFRICA AND RETURN.

#### SCHOLAR SERVICE

THE CONVEYANCE OF LEARNERS FROM RESIDENCES IN DOLLOS SQUARE TO HEIDELBERG HIGH SCHOOL. STAFF SERVICE

\_\_\_\_\_

THE CONVEYANCE OF STAFF FROM RESIDENCES IN HEIDELBERG TO INDIGO FRUIT FARMING IN HEIDELBERG.

OP.8410982. (2) MANGALI ANDILE A ID NO 7303037610087. (3) DISTRICT: KUILSRIVIER. POSTAL ADDRESS: 28 JACANE CRESCENT, ELECTRIC CITY, EERSTE RIVIER, 7100 C/O XOLISWA LAMANI NO 53 GREAT DUTCH STR, NYANGA, 7755. (4) ADDITIONAL AUTHORITY, PERMIT NO. 1791118/7 FROM MANGALI ANDILE A (15 X PASSENGERS, DISTRICT: KUILSRIVIER). (5) 1 X 15 PASSENGERS. (6) THE CONVEYANCE OF TAXI PASSENGERS. (7) AUTHORITY:

Permit No. 1791118/7 ADDITIONAL AUTHORITY

CHARTER SERVICE

-----

FROM THE HOLDER'S PLACE OF BUSINESS SITUATED AT NO. 28 JACANA CRESCENT, ELECTRIC CITY, EERSTE RIVER TO POINTS WITHIN THE REPUBLIC OF SOUTH AFRICA AND RETURN.

\* COMBINE OLB 1869225/01 WITH OLB 179118/07

OP.8411018. (2) MASIZA ZWELIDUMILE JOSEPH ZJ ID NO 7206245890088. (3) DISTRIK: CAPE TOWN. POSADRES: STEVE BIKO 3874, VREDENDAL - NOORD, VREDENDAL - NOORD, 8160. (4) VERANDERING VAN BESONDERHEDE, PERMIT NO. 1815631/5 VAN MASIZA ZWELIDUMILE JOSEPH ZJ (15 X PASSASIERS, DISTRIK: CAPE TOWN). (5) 1 X 15 PASSASIERS. (6) DIE VERVOER VAN TAXI PASSASIERS. (7) MAGTIGING: Permit No. 1815631/5

ADDITIONAL AUTHORITY

SCHOLAR SERVICE

-----

THE CONVEYANCE OF LEARNERS FROM THEIR RESIDENCES SITUATED IN VANRHYNSDORP TO THEIR SCHOOLS NAMELY VREDENDAL HIGH SCHOOL, VREDENDAL PRIMARY SCHOOL AND NOUVAE COLLEGE AND RETURN. TIMETABLE

MORNINGS: 06H00 - 08H00 AFTERNOONS: 13H00 - 15H00

OP.8411019. (2) MASIZA ZWELIDUMILE JOSEPH ZJ ID NO 7206245890088. (3) DISTRIK: VREDENDAL. POSADRES: STEVE BIKO 3874, VREDENDAL - NOORD, VREDENDAL - NOORD, 8160. (4) VERANDERING VAN BESONDERHEDE, PERMIT NO. 1829476/4 VAN MASIZA ZWELIDUMILE JOSEPH ZJ (15 X PASSASIERS, DISTRIK: VREDENDAL). (5) 1 X 15 PASSASIERS. (6) DIE VERVOER VAN TAXI PASSASIERS. (7) MAGTIGING: Permit No. 1829476/4

ADDITIONAL AUTHORITY

-----

SCHOLAR SERVICE

THE CONVEYANCE OF LEARNERS FROM THEIR RESIDENCES SITUATED IN VANRHYNSDORP TO THEIR SCHOOLS NAMELY VREDENDAL HIGH SCHOOL, VREDENDAL PRIMARY SCHOOL AND NOUVAE COLLEGE AND RETURN. TIMETABLE

MORNINGS: 06H00 - 08H00 AFTERNOONS: 13H00 - 15H00

OP.8411024. (2) BROOKS T.J. ID NO 7209115111080. (3) DISTRICT: WYNBERG. POSTAL ADDRESS: 50 VIA APPIA, SAN REMO, STRANDFONTEIN, 7798 C/O J J D TAXI ASSOCIATION 3A WALTON ROAD, RETREAT, 7945. (4) NEW APPLICATION. (5) 1 X 15 PASSENGERS. (6) THE CONVEYANCE OF OTHER. (7) AUTHORITY: CHARTER SERVICE

FROM A PLACE OF BUSINESS SITUATED AT 50 VIA APPIA WAY, SAN REMO, STRANDFONTEIN TO POINTS WITHIN THE REPUBLIC OF SOUTH AFRICA AND RETURN. STAFF SERVICE THE CONVEYANCE OF EMPLOYEES FROM THEIR PLACE OF PLACE OF RESIDENCE AT FISH HOEK, OCEAN VIEW, MUIZENBERG, STRANDFONTEIN, SOMERSET WEST, MITCHELL'S PLAIN, EERSTE RIVER, BULE DOWNS, BELHAR, DELFT, KRAAIFONTEIN, KUILSRIVER, BLOEKOMBOS, WALLACEDENE, DURBANVILLE, KLAPMUTS, EDGMEAD, BOTHASIG, MILNERTON, PARKLANDS, TABLE VIEW, MELKBOS STRAND, BROOKLAIN, PHOENIX, WOODSTOCK, SALT RIVER, KENSINGTON, GOODWOOD, PAROW, ELSIES RIVER, RUYTERWAGCHT, BISHOP LAVIS, GUGULETHU, NYANGA, PHILLIPI, MANDALAY, LOWER CROSSROADS, SAMORA MACHELL, MANEBERG, HANOVER PARK, HEIDEVELD, BONTEUHEWEL, LANGA, PINELANDS, ATHLONE, LOTUS RIVER, PELICAN PARK, HUEWS PARK, STEENBERG, GRASSY PARK, PLUMSTEAD, TOKAI, DIEP RIVER, WYNBERG, KENILWORTH, RONDEBOSCH, OBSERVATORY, WESTLAKE, CAPE TOWN CBD, SEA POINT, GREEN POINT, CAMPS BAY, HOUT BAY, MAITLAND, SURREY ESTATE, ZONNEBLOEM TO THEIR PLACE OF EMPLOYMENT AT ALPHEN HOTEL, WOODLANDS EATERY, PARK INN RADDISSON, MR.D., EDEL, CASABELLA, AWESTRUCK NETWORK, MR DELIVERY, RADISSON BLU, CARLSON REZIDOR AND RETURN THE SAME ROUTE. TIME TABLE

MORNINGS - 04H00 - 08H30 EVENINGS - 18H00 - 02H30

OP.8411025. (2) BROOKS T.J. ID NO 7209115111080. (3) DISTRICT: WYNBERG. POSTAL ADDRESS: 50 VIA APPIA, SAN REMO, STRANDFONTEIN, 7798 C/O J J D TAXI ASSOCIATION 3A WALTON ROAD, RETREAT, 7945. (4) NEW APPLICATION. (5) 1 X 15 PASSENGERS. (6) THE CONVEYANCE OF OTHER. (7) AUTHORITY: CHARTER SERVICE

FROM A PLACE OF BUSINESS SITUATED AT 50 VIA APPIA WAY, SAN REMO, STRANDFONTEIN TO POINTS WITHIN THE REPUBLIC OF SOUTH AFRICA AND RETURN. STAFF SERVICE

THE CONVEYANCE OF EMPLOYEES FROM THEIR PLACE OF PLACE OF RESIDENCE AT FISH HOEK, OCEAN VIEW, MUIZENBERG, STRANDFONTEIN, SOMERSET WEST, MITCHELL'S PLAIN, EERSTE RIVER, BULE DOWNS, BELHAR, DELFT, KRAAIFONTEIN, KUILSRIVER, BLOEKOMBOS, WALLACEDENE, DURBANVILLE, KLAPMUTS, EDGMEAD, BOTHASIG, MILNERTON, PARKLANDS, TABLE VIEW, MELKBOS STRAND, BROOKLAIN, PHOENIX, WOODSTOCK, SALT RIVER, KENSINGTON, GOODWOOD, PAROW, ELSIES RIVER, RUYTERWAGCHT, BISHOP LAVIS, GUGULETHU, NYANGA, PHILLIPI, MANDALAY, LOWER CROSSROADS, SAMORA MACHELL, MANEBERG, HANOVER PARK, HEIDEVELD, BONTEUHEWEL, LANGA, PINELANDS, ATHLONE, LOTUS RIVER, PELICAN PARK, HUEWS PARK, STEENBERG, GRASSY PARK, PLUMSTEAD, TOKAI, DIEP RIVER, WYNBERG, KENILWORTH, RONDEBOSCH, OBSERVATORY, WESTLAKE, CAPE TOWN CBD, SEA POINT, GREEN POINT, CAMPS BAY, HOUT BAY, MAITLAND, SURREY ESTATE, ZONNEBLOEM TO THEIR PLACE OF EMPLOYMENT AT ALPHEN HOTEL, WOODLANDS EATERY, PARK INN RADDISSON, MR.D, EDEL, CASABELLA, AWESTRUCK NETWORK, MR DELIVERY, RADISSON BLU, CARLSON REZIDOR AND RETURN THE SAME ROUTE. TIME TABLE

MORNINGS - 04H00 - 08H30 EVENINGS - 18H00 - 02H30

OP.8411026. (2) BROOKS T.J. ID NO 7209115111080. (3) DISTRICT: WYNBERG. POSTAL ADDRESS: 50 VIA APPIA, SAN REMO, STRANDFONTEIN, 7798 C/O J J D TAXI ASSOCIATION 3A WALTON ROAD, RETREAT, 7945. (4) NEW APPLICATION. (5) 1 X 15 PASSENGERS. (6) THE CONVEYANCE OF OTHER. (7) AUTHORITY: CHARTER SERVICE

FROM A PLACE OF BUSINESS SITUATED AT 50 VIA APPIA WAY, SAN REMO, STRANDFONTEIN TO POINTS WITHIN THE REPUBLIC OF SOUTH AFRICA AND RETURN. STAFF SERVICE

THE CONVEYANCE OF EMPLOYEES FROM THEIR PLACE OF PLACE OF RESIDENCE AT FISH HOEK, OCEAN VIEW, MUIZENBERG, STRANDFONTEIN, SOMERSET WEST, MITCHELL'S PLAIN, EERSTE RIVER, BULE DOWNS, BELHAR, DELFT, KRAAIFONTEIN, KUILSRIVER, BLOEKOMBOS, WALLACEDENE, DURBANVILLE, KLAPMUTS, EDGMEAD, BOTHASIG, MILNERTON, PARKLANDS, TABLE VIEW, MELKBOS STRAND, BROOKLAIN, PHOENIX, WOODSTOCK, SALT RIVER, KENSINGTON, GOODWOOD, PAROW, ELSIES RIVER, RUYTERWAGCHT, BISHOP LAVIS, GUGULETHU, NYANGA, PHILLIPI, MANDALAY, LOWER CROSSROADS, SAMORA MACHELL, MANEBERG, HANOVER PARK, HEIDEVELD, BONTEUHEWEL, LANGA, PINELANDS, ATHLONE, LOTUS RIVER, PELICAN PARK, HUEWS PARK, STEENBERG, GRASSY PARK, PLUMSTEAD, TOKAI, DIEP RIVER, WYNBERG, KENILWORTH, RONDEBOSCH, OBSERVATORY, WESTLAKE, CAPE TOWN CBD, SEA POINT, GREEN POINT, CAMPS BAY, HOUT BAY, MAITLAND, SURREY ESTATE, ZONNEBLOEM TO THEIR PLACE OF EMPLOYMENT AT ALPHEN HOTEL, WOODLANDS EATERY, PARK INN RADDISSON, MR.D, EDEL, CASABELLA, AWESTRUCK NETWORK, MR DELIVERY, RADISSON BLU, CARLSON REZIDOR AND RETURN THE SAME ROUTE. TIME TABLE

MORNINGS - 04H00 - 08H30 EVENINGS - 18H00 - 02H30

OP.8411027. (2) NQABAYI NELISWA N ID NO 8502210387087. (3) DISTRICT: BELLVILLE. POSTAL ADDRESS: 20574 MLENZANA STREET, BLOEKOMBOS, KRAAIFONTEIN, 7570. (4) NEW APP (LATE RENEWAL). (5) 1 X 16 PASSENGERS. (6) THE CONVEYANCE OF TAXI PASSENGERS. (7) AUTHORITY: MINIBUS TAXI SERVICE

E89 WALLACEDENE - DURBANVILLE

FROM TAXI RANK IN BOESAK STREET WALLACEDENE, RIGHT INTO LA BOHEME STREET, RIGHT INTO BOTFONTEIN ROAD, INTO VAN RIEBEECK ROAD, INTO BRIGHTON ROAD, INTO LANGEBERG ROAD, LEFT INTO WELLINGTON ROAD TO TAXI RANK IN NUWE STREET DURBANVILLE AND RETURN ALONG THE SAME ROUTE. N84 WALLACEDENE - CAPE GATE

FROM WALLACEDENE TAXI RANK IN BOESAK STREET, RIGHT INTO BOTFONTEIN STREET, JOIN VAN RIEBEECK ROAD, LEFT INTO N1 AND TURN OFF OKAVANGO ROAD, RIGHT INTO CAPE GATE SHOPPING CENTRE AND RETURN ALONG THE SAME ROUTE. K92 BELLVILLE - STELLENBOSCH

FROM BELLVILLE INTERCHANGE LEFT INTO MODDERDAM ROAD, RIGHT INTO VOORTREKKER ROAD, THAT BECOMES STRAND STREET, LEFT INTO LABELLA ROAD, RIGHT INTO BOTTELARY ROAD, RIGHT INTO R304, JOINS BIRD ROAD, TO TAXI RANK AND RETURN ALONG THE SAME ROUTE. Q74 BELLVILLE - CERES

FROM BELLVILLE TAXI RANK CHARL MALAN ROAD, VOORTREKKER ROAD, R300, N1, KLAPMUTS ROAD TO WELLINGTON ROAD, R303 PAST HERMON, TULBAGH, WOLSELY TO CERES AND RETURN ALONG THE SAME ROUTE. DROP OFF ONLY. R94 BELLVILLE - ROBERTSON

-----

FROM BELLVILLE STATION TRANSPORT INTERCHANGE OFF BELLRAIL ROAD, LEFT INTO BELLRAIL ROAD, RIGHT INTO CHARL MALAN STREET, LEFT INTO VOORTREKKER ROAD, RIGHT INTO DURBAN ROAD (NO PICK UP & DROP OFFS) RIGHT ONTO N1 OFF-RAMP ONTO THE N1 VIA HOOG STREET, LEFT INTO HOOG STREET VIA WORCESTER VIA R60 RIGHT INTO ROBERTSON TAXI RANK AND RETURN ALONG THE SAME ROUTE. N88 BELLVILLE - WORCESTER

FROM BELLVILLE INTERCHANGE, VOORTREKKER, RIGHT DURBAN ROAD VIA N1, PAARL, WORCESTER, ROBERTSON, MONTAGUE TO ASHTON TAXI RANK AND RETURN ALONG THE SAME ROUTE. U58 BELLVILLE - VILLIERSDORP

FROM BELLVILLE STATION TRANSPORT, RIGHT INTO BELLRAIL ROAD, LEFT INTO ROBERT SOBUKWE ROAD, RIGHT INTO VOORTREKKER ROAD WHICH BECOMES STRAND ROAD, WHICH BECOMES VAN RIEBEECK ROAD (R102) LEFT ONTO THE N2 PROCEED STRAIGHT ALONG THE N2 TO GRABOUW TO VILLIERSDORP AND RETURN ALONG THE SAME ROUTE. H57 BELLVILLE - WORCESTER

FROM TAXI RANK AT BELLVILLE LEFT INTO CHARL MALAN STREET RIGHT INTO VOORTREKKER STREET LEFT INTO R300 KUILSRIVER NATIONAL ROAD RIGHT N1 PASS PAARL TILL FIRST ROBOT TILL WORCESTER TURN RIGHT INTO BRANDWEG ROAD ALONG RABIE AVENUE LEFT INTO TULBACH STREET TILL TAXI RANK AT THE CORNER OF BARING AND TULBACH STREET AT WORCESTER AND RETURN ALONG THE SAME ROUTE. U61 BELLVILLE - BONNIEVALE

FROM BELLVILLE STATION TRANSPORT, LEFT INTO BELLRAIL ROAD, RIGHT CHARL MALAN, LEFT INTO VOORTREKKER ROAD, RIGHT INTO DURBAN ROAD, RIGHT ONTO N1

OFF - RAMP ONTO N1 PROCEED STRAIGHT ALONG THE N1 TO PAARL, WORCESTER, ROBERTSON PAST ASHTON TURN RIGHT TO BONNIEVALE AND RETURN ALONG THE SAME ROUTE.

V89 BELLVILLE - VREDENDAL

FROM BELLVILLE STATION TRANSPORT INTERCHANGE OFF BELLRAIL ROAD, LEFT INTO BELLRAIL ROAD, RIGHT INTO CHARL MALAN STREET, LEFT INTO VOORTREKKER ROAD, RIGHT INTO DURBAN ROAD, (NO PICK UP & DROP OFFS) LEFT ONTO N1 OFF- RAMP ONTO THE N1, PROCEED ALONG THE N1 RIGHT ONTO N7 OFF-RAMP ONTO N7 PROCEED STRAIGHT ALONG THE N7 TOWARDS MALMESBURY, MOORREESBURG, PIKETBERG, CITRUSDAL, CLANWILLIAMS TOWN, KLAWER TO VREDENDAL AND RETURN ALONG THE SAMEROUTE.

K91 BELLVILLE - GEORGE

FROM BELLVILLE INTERCHANGE, RIGHT INTO VOORTREKKER ROAD, R300, N2, SOMERSET WEST, GRABOUW, CALEDON, HEIDELBERG, MOSSEL BAY TO GEORGE TAXI RANK AND RETURN ALONG THE SAME ROUTE.

X72 WALLACEDENE - WALLACEDENE VIA GLENGARRY MALL, COBBLE WALK, PINEHURST, GRAANENDAL, UITZICHT

FROM WALLACEDENE TAXI RANK IN BOESAK STREETRIGHT INTO BOTFONTEIN STREET, JOIN VAN RIEBEECK ROAD, LEFT ONTO N1, OFF RAMP INTO OKAVANGO ROAD, RIGHT INTO CAPE GATE SHOPPING CENTRE DROP OFF AND PICK UP,LEFT INTO DEBRON STREET, ALONG THE ROAD DROP OFF AND PICK-UP AT GLENGARRY SHOPPING CENTRE,FROM GLENGARRY BACK INTO DEBRON STREET, LEFT INTO BRACKENFELL BOULEVARD, LEFT INTO BELAMI ROAD TO COBBLE WALK DROP OFF AND PICK-UP, RIGHT INTO DR LEGATO, LEFT INTO KLIPHEUWEL ROAD TO PINEHURST DRIVE DROP OFF AND PICK-UP, STRAINGHT INTO BRACKENFELL BOULEVARD INTO GRAANENDAL SHOPPING CENTRE, DROP OFF AND PICK-UP, BACK TO BRACKENFELL BOULEVARD, LEFT WILDERBEES STREET, INTO VETICAN STREET, ALONG UITSIG MALL DROP OFF AND PICK-UP AND RETURN ALONG THE SAME ROUTE TO WALLACEDENE TAXI RANK. T8 BELLVILLE - LADY FRERE

FROM BELLVILLE STATION TRANSPORT INTERCHANGE OFF BELLRAIL ROAD, LEFT INTO BELLRAIL ROAD, RIGHT INTO CHARL MALAN STREET, LEFT INTO VOORTREKKER ROAD, RIGHT INTO DURBAN ROAD, (NO PICK UP AND DROP OFFS) RIGHT ONTO N1 OFF-RAMP ONTO THE N1, VIA PAARL, WORCESTER, LAINGSBURG, BEAUFORT WEST, ABERDEEN, GRAAFF REINET, CRADOCK, TARKASTAD, QUEENSTOWN TO LADY FRERE AND RETURN ALONG THE SAME ROUTE.

#### T12 BELLVILLE - CALA

FROM BELLVILLE STATION TRANSPORT INTERCHANGE OFF BELLRAIL ROAD, LEFT INTO BELLRAIL ROAD, RIGHT INTO CHARL MALAN STREET, LEFT INTO VOORTREKKER ROAD, RIGHT INTO DURBAN ROAD, (NO PICK UP AND DROP OFFS) RIGHT ONTO N1 OFF-RAMP ONTO THE N1, VIA PAARL, WORCESTER, LAINGSBURG, BEAUFORT WEST, ABERDEEN, GRAAFF REINET, CRADOCK, TARKASTAD, QUEENSTOWN, LADY FRERE TO CALA AND RETURN ALONG THE SAME ROUTE. T3 BELLVILLE - MATATIELE

FROM BELLVILLE STATION TRANSPORT INTERCHANGE OFF BELLRAIL ROAD, LEFT INTO BELLRAIL ROAD, RIGHT INTO CHARL MALAN STREET, LEFT INTO VOORTREKKER ROAD, RIGHT INTO DURBAN ROAD, (NO PICK UP AND DROP OFFS) RIGHT ONTO N1 OFF-RAMP ONTO THE N1 VIA PAARL, WORCESTER, LAINGSBURG, BEAUFORT WEST, ABERDEEN, GRAAFF REINET, MIDDELBURG, STEYNSBURG, MOLTENO,DORDRECHT, INDWE, ELLIOT, UGIE, MACLEAR, MOUNT FLETCHER TO MATATIELE AND RETURN ALONG THE SAME ROUTE. T4 BELLVILLE - MATATIELE

FROM BELLVILLE STATION TRANSPORT INTERCHANGE OFF BELLRAIL ROAD, LEFT INTO BELLRAIL ROAD, RIGHT INTO CHARL MALAN STREET, LEFT INTO VOORTREKKER ROAD, RIGHT INTO DURBAN ROAD, (NO PICK UP AND DROP OFFS) RIGHT ONTO N1 OFF-RAMP ONTO THE N1, VIA PAARL, WORCESTER, LAINGSBURG, BEAUFORT WEST, ABERDEEN, GRAAFF REINET, CRADOCK, TARKASTAD, QUEENSTOWN, LADY FRERE, CALA, ELLIOT, UGIE, MACLEAR, MOUNT FLETCHER TO MATATIELE AND RETURN ALONG THE SAME ROUTE. T11 BELLVILLE - MATATIELE

FROM BELLVILLE STATION TRANSPORT INTERCHANGE OFF BELLRAIL ROAD, LEFT INTO BELLRAIL ROAD, RIGHT INTO CHARL MALAN STREET, LEFT INTO VOORTREKKER ROAD,

RIGHT INTO DURBAN ROAD, ( NO PICK UP AND DROP OFFS) RIGHT ONTO N1 OFF-RAMP ONTO N1, VIA PAARL, WORCESTER, LAINGSBURG, BEAUFORT WEST, THREE SISTERS, RICHMOND, HANOVER, MIDDELBURG, STEYNSBURG, MOLTENO, DORDRECHT, ELLIOT, UGIE, MACLEAR, MOUNT FLETCHER TO MATATIELE AND RETURN ALONG THE SAME ROUTE. T5 BELLVILLE - UMTATA

FROM BELLVILLE STATION TRANSPORT INTERCHANGE OFF BELLRAIL ROAD, LEFT INTO BELLRAIL ROAD, RIGHT INTO CHARL MALAN STREET, LEFT INTO VOORTREKKER ROAD, RIGHT INTO DURBAN ROAD, (NO PICK UP AND DROP OFFS) RIGHT ONTO N1 OFF-RAMP ONTO THE N1, VIA PAARL, WORCESTER, LAINGSBURG, BEAUFORT WEST, ABERDEEN, GRAAFF REINET, MIDDELBURG, STEYNSBURG, CRADOCK, SADA, QUEENSTOWN, LADY FRERE, COFIMVABA, TSOMO, ENGCOBO, DORDRECHT, INDWE, UGIE, MACLEAR, TSOLO, QUMBU, MOUNT FRERE, MOUNT FLETCHER, MATATIELE, KOKSTAD, PEARSTON, ADELAIDE, FORT BEAUFORT, ALICE, PEDDIE, KING WILLIAMSTOWN, EAST LONDON, BUTTERWORTH, CENTANE, IDUTYWA, WILLOWVALE TO UMTATA AND RETURN ALONG THE SAME ROUTE. T14 BELLVILLE - UMTATA

FROM BELLVILLE STATION TRANSPORT INTERCHANGE OFF BELLRAIL ROAD, LEFT INTO BELLRAIL ROAD, RIGHT INTO CHARL MALAN STREET, LEFT INTO VOORTREKKER ROAD, RIGHT INTO DURBAN ROAD, (NO PICK UP AND DROP OFFS) RIGHT ONTO N1 OFF-RAMP ONTO THE N1, VIA PAARL, WORCESTER, LAINGSBURG, BEAUFORT WEST, ABERDEEN, GRAAFF REINET, CRADOCK, TARKASTAD, QUEENSTOWN, COFIMVABA, TSOMO, NGQAMAKWE, CENTANE, WILLOWVALE, IDUTYWA, ELLIOTDALE, MQANDULI TO UMTATA AND RETURN ALONG THE SAME ROUTE. T13 BELLVILLE - WILLOWVALE

FROM BELLVILLE STATIONTRANSPORT INTERCHANGE OFF BELLRAIL ROAD, LEFT INTO BELLRAIL ROAD, RIGHT INTO CHARL MALAN STREET, LEFT INTO VOORTREKKER ROAD, RIGHT INTO DURBAN ROAD, (NO PICK UP AND DROP OFFS) RIGHT ONTO N1 OFF-RAMP ONTO THE N1, VIA PAARL, WORCESTER, LAINGSBURG, BEAUFORT WEST, ABERDEEN, GRAAFF REINET, CRADOCK, TARKASTAD, QUEENSTOWN, COFIMVABA, TSOMO, NGQAMKWE, CENTANE TO WILLOWVALE AND RETURN ALONG THE SAME ROUTE. T10 BELLVILLE - IDUTYWA

FROM BELLVILLE STATION TRANSPORT INTERCHANGE OFF BELLRAIL ROAD, LEFT INTO BELLRAIL ROAD, RIGHT INTO CHARL MALAN STREET, LEFT INTO VOORTREKKER ROAD, RIGHT INTO DURBAN ROAD, ( NO PICK UP AND DROP OFFS ) RIGHT ONTO N1 OFF-RAMP ONTO THE N1, VIA PAARL, WORCESTER, LAINGSBURG, BEAUFORT WEST, ABERDEEN, GRAAFF REINET, CRADOCK, TARKASTAD, QUEENSTOWN, COFIMVABA, TSOMO, NGQAMAKWE, BUTTERWORTH TO IDUTYWA AND RETURN ALONG THE SAME ROUTE. T7 BELLVILLE - STERKSPRUIT

FROM BELLVILLE STATION TRANSPORT INTERCHANGE OFF BELLRAIL ROAD, LEFT INTO BELLRAIL ROAD, RIGHT INTO CHARL MALAN STREET, LEFT INTO VOORTREKKER ROAD, RIGHT INTO DURBAN ROAD ( NO PICK UP AND DROP OFFS) RIGHT ONTO N1 OFF-RAMP ONTO THE N1, VIA PAARL, WORCESTER, LAINGSBURG, BEAUFORT WEST, THREE SISTERS, RICHMOND, HANOVER, VENTERSTAD, BURGERSDORP, ALIWAL NORTH TO STERKSPRUIT AND RETURN ALONG THE SAME ROUTE. T16 BELLVILLE - PORT ELIZABETH

FROM BELLVILLE STATION TRANSPORT INTERCHANGE OFF BELLRAIL ROAD, LEFT INTO BELLRAIL ROAD, RIGHT INTO CHARL MALAN STREET, LEFT INTO VOORTREKKER ROAD, RIGHT INTO DURBAN ROAD, ( NO PICK UP AND DROP OFFS ) RIGHT ONTO N1 OFF-RAMP ONTO THE N1, VIA PAARL, WORCESTER, ASHTON, SWELLENDAM, HEIDELBERG, GEORGE, KNYSNA, PLETTENBERG BAY TO PORT ELIZABETH AND RETURN ALONG THE SAME ROUTE. T6 BELLVILLE - KING WILLIAMS TOWN

FROM BELLVILLE STATION TRANSPORT INTERCHANGE OFF BELLRAIL ROAD, LEFT INTO BELLRAIL ROAD, RIGHT INTO CHARL MALAN STREET, LEFT INTO VOORTREKKER ROAD, RIGHT INTO DURBAN ROAD, ( NO PICK UP AND DROP OFFS) RIGHT ONTO N1 OFF-RAMP ONTO THE N1, VIA PAARL, WORCESTER, LAINGSBURG, BEAUFORT WEST, ABERDEEN, GRAAFF REINET, CRADOCK, TARKASTAD, QUEENSTOWN, CATHACART, STUTTERHEIM TO KING WILLIAMS TOWN AND RETURN ALONG THE SAME ROUTE. K90 BELLVILLE - KING WILLIAM'S TOWN

FROM BELLVILLE - CHARL MALAN (RT) VOORTREKKER ROAD (LT) R300 - (RT) N1 PROCEED OVER N1 PAST PAARL, WORCESTER, DE DOORNS, TOUWSRIVER, LAINGSBURG, BEAUFORT WEST, (RT) INTO R61 PAST ABERDEEN, GRAAFF REINET, PROCEED PAST BEDFORD, ADELAIDE, FORT BEAUFORT, PROCEED OVER R63 TURN - (LT) HIGH STREET TO ALICE TAXI RANK. (LT) R63 TO KEISKAMMAHOEK TAXI RANK OPPOSITE POST OFFICE, PROCEED WITH R352 TO TANDALA - (LT) N2. PROCEED ALONG N2 (RT) TO WELLINGTON STREET TO KING WILLIAM'S TOWN TAXI RANK AND RETURN ALONG THE SAME ROUTE.

OP.8411029. (2) BROOKS T.J. ID NO 7209115111080. (3) DISTRICT: WYNBERG. POSTAL ADDRESS: 50 VIA APPIA, SAN REMO, STRANDFONTEIN, 7798 C/O J J D TAXI ASSOCIATION 3A WALTON ROAD, RETREAT, 7945. (4) NEW APPLICATION. (5) 1 X 15 PASSENGERS. (6) THE CONVEYANCE OF OTHER. (7) AUTHORITY: CHARTER SERVICE

FROM A PLACE OF BUSINESS SITUATED AT 50 VIA APPIA WAY, SAN REMO, STRANDFONTEIN TO POINTS WITHIN THE REPUBLIC OF SOUTH AFRICA AND RETURN. STAFF SERVICE

THE CONVEYANCE OF EMPLOYEES FROM THEIR PLACE OF PLACE OF RESIDENCE AT FISH HOEK, OCEAN VIEW, MUIZENBERG, STRANDFONTEIN, SOMERSET WEST, MITCHELL'S PLAIN, EERSTE RIVER, BULE DOWNS, BELHAR, DELFT, KRAAIFONTEIN, KUILSRIVER, BLOEKOMBOS, WALLACEDENE, DURBANVILLE, KLAPMUTS, EDGMEAD, BOTHASIG, MILNERTON, PARKLANDS, TABLE VIEW, MELKBOS STRAND, BROOKLAIN, PHOENIX, WOODSTOCK, SALT RIVER, KENSINGTON, GOODWOOD, PAROW, ELSIES RIVER, RUYTERWAGCHT, BISHOP LAVIS, GUGULETHU, NYANGA, PHILLIPI, MANDALAY, LOWER CROSSROADS, SAMORA MACHELL, MANEBERG, HANOVER PARK, HEIDEVELD, BONTEUHEWEL, LANGA, PINELANDS, ATHLONE, LOTUS RIVER, PELICAN PARK, HUEWS PARK, STEENBERG, GRASSY PARK, PLUMSTEAD, TOKAI, DIEP RIVER, WYNBERG, KENILWORTH, RONDEBOSCH, OBSERVATORY, WESTLAKE, CAPE TOWN CBD, SEA POINT, GREEN POINT, CAMPS BAY, HOUT BAY, MAITLAND, SURREY ESTATE, ZONNEBLOEM TO THEIR PLACE OF EMPLOYMENT AT ALPHEN HOTEL, WOODLANDS EATERY, PARK INN RADDISSON, MR.D, EDEL, CASABELLA, AWESTRUCK NETWORK, MR DELIVERY, RADISSON BLU, CARLSON REZIDOR AND RETURN THE SAME ROUTE. TIME TABLE

MORNINGS - 04H00 - 08H30

EVENINGS - 18H00 - 02H30

OP.8411030. (2) BROOKS T.J. ID NO 7209115111080. (3) DISTRICT: WYNBERG. POSTAL ADDRESS: 50 VIA APPIA, SAN REMO, STRANDFONTEIN, 7798 C/O J J D TAXI ASSOCIATION 3A WALTON ROAD, RETREAT, 7945. (4) NEW APPLICATION. (5) 1 X 15 PASSENGERS. (6) THE CONVEYANCE OF OTHER. (7) AUTHORITY: CHARTER SERVICE

FROM A PLACE OF BUSINESS SITUATED AT 50 VIA APPIA WAY, SAN REMO, STRANDFONTEIN TO POINTS WITHIN THE REPUBLIC OF SOUTH AFRICA AND RETURN. STAFF SERVICE

THE CONVEYANCE OF EMPLOYEES FROM THEIR PLACE OF PLACE OF RESIDENCE AT FISH HOEK, OCEAN VIEW, MUIZENBERG, STRANDFONTEIN, SOMERSET WEST, MITCHELL'S PLAIN, EERSTE RIVER, BULE DOWNS, BELHAR, DELFT, KRAAIFONTEIN, KUILSRIVER, BLOEKOMBOS, WALLACEDENE, DURBANVILLE, KLAPMUTS, EDGMEAD, BOTHASIG, MILNERTON, PARKLANDS, TABLE VIEW, MELKBOS STRAND, BROOKLAIN, PHOENIX, WOODSTOCK, SALT RIVER, KENSINGTON, GOODWOOD, PAROW, ELSIES RIVER, RUYTERWAGCHT, BISHOP LAVIS, GUGULETHU, NYANGA, PHILLIPI, MANDALAY, LOWER CROSSROADS, SAMORA MACHELL, MANEBERG, HANOVER PARK, HEIDEVELD, BONTEUHEWEL, LANGA, PINELANDS, ATHLONE, LOTUS RIVER, PELICAN PARK, HUEWS PARK, STEENBERG, GRASSY PARK, PLUMSTEAD, TOKAI, DIEP RIVER, WYNBERG, KENILWORTH, RONDEBOSCH, OBSERVATORY, WESTLAKE, CAPE TOWN CBD, SEA POINT, GREEN POINT, CAMPS BAY, HOUT BAY, MAITLAND, SURREY ESTATE, ZONNEBLOEM TO THEIR PLACE OF EMPLOYMENT AT ALPHEN HOTEL, WOODLANDS EATERY, PARK INN RADDISSON, MR.D, EDEL, CASABELLA, AWESTRUCK NETWORK, MR DELIVERY, RADISSON BLU, CARLSON REZIDOR AND RETURN THE SAME ROUTE. TIME TABLE

MORNINGS - 04H00 - 08H30 EVENINGS - 18H00 - 02H30 OP.8411054. (2) THEYS MARIA M ID NO 6002040018087. (3) DISTRICT: STRAND. POSTAL ADDRESS: 59 BAYWATCH TERRACE, MOUNTAINSIDE BVLD, GORDON'S BAY, 7140. (4) NEW APPLICATION. (5) 1 X 12 PASSENGERS. (6) THE CONVEYANCE OF OTHER. (7) AUTHORITY: SCHOLAR SERVICE THE CONVEYANCE OF LEARNERS FROM THEIR PLACE OF RESIDENCES IN GORDONS BAY TO THEIR RESPECTIVE SCHOOL NAMELY GORDONS BAY PRIMARY SCHOOL AND RETURN. TIME TABLE MORNINGS - 06H30-07H30 AFTERNOONS - 12H45-16H00 OP.8411069. (2) SODINGA PHUMZILE P ID NO 7710305516087. (3) DISTRICT: CAPE TOWN. POSTAL ADDRESS: N0 47 ZONE 20, LANGA, 7455 C/O KHAYA KENQA CATA LANGA MOMBRAY, 34 JUNGLE WALK, LANGA, 7455. (4) NEW APPLICATION. (5) 1 X 16 PASSENGERS. (6) THE CONVEYANCE OF OTHER. (7) AUTHORITY: SCHOLAR SERVICE THE CONVEYANCE OF LEARNERS FROM THEIR PLACE OF RESIDENCES IN JOE SLOVO TO THEIR RESPECTIVE SCHOOL NAMELY TABLE VIEW HIGH SCHOOL AND RETURN. TIME TABLE MORNINGS - 06H30-08H00 AFTERNOONS - 14H45-16H00 OP.8411076. (2) MANUEL SHAFIEK S ID NO 7302245287084. (3) DISTRICT: WYNBERG. POSTAL ADDRESS: 4 PRINAH CLOSE, EAGLE PARK, PELICAN PARK, 7764. (4) NEW APPLICATION. (5) 1 X 15 PASSENGERS. (6) THE CONVEYANCE OF OTHER. (7) AUTHORITY: SCHOLAR SERVICE THE CONVEYANCE OF LEARNERS FROM RESIDENCES IN PELICAN PARK, EAGLE PARK, OTTERY, GRASSY PARK, PARKWOOD, FAIRWAYS, SOUTHFIELD AND PLUMSTEAD TO ST. ANNE'S RC PRIMARY SCHOOL, SOUTHFIELD PRIMARY SCHOOL, JOHN GRAHAM PRIMARY SCHOOL, PLUMSTEAD HIGH SCHOOL AND PLUMSTEAD PREPARATORY SCHOOL AND RETURN AS PER TIMETABLE. TIMETABLE: MORNINGS: 05H00 TO 08H00 AFTERNOONS: 12H00 TO 16H30 OP.8411079. (2) LOUBSER RANDALL JAMES RJ ID NO 7808215104083. (3) DISTRIK: HOPEFIELD. POSADRES: RESERVIOR STREET 1, HOPEFIELD, 7355. (4) NEW APPLICATION. (5) 1 X 22 PASSASIERS. (6) DIE VERVOER VAN ANDER. (7) MAGTIGING: CHARTER SERVICE FROM PLACE OF BUSINESS SITUATED AT 1 RESERVOIR STREET, HOPEFIELD TO POINTS WITHIN THE REPUBLIC OF SOUTH AFRICA AND RETURN. STAFF SERVICE THE CONVEYANCE OF STAFF FROM THEIR PLACE OF RESIDENCES SITUATED IN HOPEFIELD TO THEIR PLACE OF EMPLOYMENT NAMELY SPAR SITUATED IN LANGEBAAN AND RETURN. TIMETABLE MORNING: 05H45 - 06H30 AFTERNOON: 16H30 - 17H15 EVENING: 20H30 - 21H15 OP.8411086. (2) AHMED ABDULLAH MUHAMED AM AM ID NO 8301018489181. (3) DISTRICT: BELLVILLE. POSTAL ADDRESS: 106 CHIAPPINI STREET, BO KAAP, CAPE TOWN, 8001. (4) NEW APPLICATION. (5) 1 X 4 PASSENGERS. (6) THE CONVEYANCE OF OTHER. (7) AUTHORITY: METERED TAXI SERVICE FROM THE HOLDER'S BASE SITUATED AT SLANEY CENTRE, NO. 39 DURBAN ROAD, BELLVILLE TO POINTS WITHIN A 35 KILOMETRE RADIUS AND RETURN. TARIFF INFORMATION:

------

FLAG FALL : R15.00 RATE PER KILOMETRE : R13.00 WAITING TIME PER HOUR : R60.00

OP.8411087. (2) AHMED ABDULLAH MUHAMED AM AM ID NO 8301018489181. (3) DISTRICT: BELLVILLE. POSTAL ADDRESS: 106 CHIAPPINI STREET, BO KAAP, CAPE TOWN, 8001. (4) NEW APPLICATION. (5) 1 X 6 PASSENGERS. (6) THE CONVEYANCE OF OTHER. (7) AUTHORITY: METERED TAXI SERVICE

FROM THE HOLDER'S BASE SITUATED AT SLANEY CENTRE, NO. 39 DURBAN ROAD, BELLVILLE TO POINTS WITHIN A 35 KILOMETRE RADIUS AND RETURN. TARIFF INFORMATION:

FLAG FALL : R15.00 RATE PER KILOMETRE : R13.00 WAITING TIME PER HOUR : R60.00

OP.8411089. (2) NKOPE NTULI N ID NO 7212125263081. (3) DISTRICT: KUILSRIVIER. POSTAL ADDRESS: 55 TOHALIS STREET, EXT 4, MFULENI, 7100. (4) ADDITIONAL AUTHORITY, PERMIT NO. 1791912/4 FROM NKOPE NTULI N (13 X PASSENGERS, DISTRICT: KUILSRIVIER). (5) 1 X 13 PASSENGERS. (6) THE CONVEYANCE OF TAXI PASSENGERS. (7) AUTHORITY:

Permit No. 1791912/4 ADDITIONAL AUTHORITY

MINIBUS TAXI SERVICE

K69 MFULENI - KUILSRIVER

FROM MFULENI TAXI RANK, TURN RIGHT INTO MAIN ROAD, TURN LEFT INTO EERSTE RIVER WAY TO THREE WAY STOP, TURN LEFT INTO BUTTSKOP ROAD, TURN LEFT INTO RANGE ROAD, RIGHT INTO BLACKHEATH RAILWAY STATION DROP OFF PASSENGERS, TURN RIGHT INTO RANGE ROAD, TURN RIGHT INTO STELLENBOSCH ARTERIAL, TURN LEFT INTO STRAND ROAD WHICH BECOMES VAN RIEBEECK ROAD, TURN LEFT INTO CARINUS STREET TO KUILSRIVER TAXI RANK AND RETURN. X58 MFULENI - KUILSRIVER CBD

FROM MFULENI PTI, RIGHT INTO MAIN STREET, LEFT INTO EERSTERIVER WAY, LEFT INTO WIMBLEDON ROAD, RIGHT INTO SCHOOL ROAD, LEFT INTO RANGE ROAD, RIGHT INTO STATION ROAD, RIGHT INTO RANGE ROAD, RIGHT INTO STELLENBOSCH ARTERIAL, WHICH BECOMES POLKADRAAI DRIVE, TO STELLENBOSCH KLOOF ROAD, BACK ONTO POLKADRAAI DRIVE, RIGHT INTO VAN RIEBEECK ROAD, LEFT INTO COMPAGNE STREET, LEFT INTO FABRIEK STREET, WHICH BECOMES MURRAY STREET, RIGHT INTO DE KUILEN STREET, LEFT INTO CARINUS ROAD, RIGHT INTO NOOIENSFONTEIN ROAD, LEFT INTO VAN RIEBEECK ROAD, RIGHT INTO ANNENDALE ROAD, LEFT INTO BOSMAN ROAD, RIGHT INTO PIONEER STREET, LEFT INTO LANGEHOVEN STREET, RIGHT INTO GLADIOLI CRESCENT, LEFT INTO COBIA STREET AND RETURN ALONG THE SAME ROUTE. X59 MFULENI - ZEVENWACHT MALL

FROM MFULENI PTI, ALONG MFULENI MAIN ROAD, LEFT INTO EERSTERIVER WAY, PROCEED ALONG EERSTERIVER WAY TO THE FOUR WAY STOP, LEFT INTO WIMBLEDON ROAD, RIGHT INTO SCHOOL STREET, LEFT INTO RANGE ROAD, RIGHT TO BLACKHEAT STATION TAXI RANK, DROP OFF PASSENGERS, PROCEED ALONG RANGE ROAD, RIGHT INTO STELLENBOSCH ARTERIAL, ACROSS THE R102 INTO POLKADRAAI ROAD, PROCEED ALONG POLKADRAAI ROAD AND RETURN TO ZEVENWACHT MALL TAXI RANK AND RETURN ALONG THE SAME ROUTE.

L16 MFULENI - TOP DECK CAPE TOWN RAILWAY STATION, CAPE TOWN

FROM TAXI RANK IN MAIN ROAD, TURN RIGHT INTO LOYOLO STREET, TURN LEFT INTO NKOHLA STREET, TURN LEFT INTO SCHOOL STREET, TURN RIGHT INTO INCINIBA STREET, TURN LEFT INTO INQILO STREET, TURN RIGHT INTO OLD FAURE ROAD, TURN LEFT INTO MEWAY ROAD, TURN RIGHT INTO OFF RAMP TO N2, TURN LEFT INTO SIR LOWRY ROAD, TURN RIGHT INTO STATION TOP DECK CAPE TOWN RAILWAY STATION, CAPE TOWN AND RETURN ALONG THE SAME ROUTE. LONG DISTANCE SERVICE

D89 MFULENI - EAST LONDON

FROM TAXI RANK IN MAIN ROAD MFULENI, INTO MAIN ROAD, LEFT INTO EERSTE RIVER WAY, LEFT INTO ROTTERDAM ROAD, LEFT INTO HINDLE ROAD, RIGHT ONTO R300, ONTO N1, ALONG N1 TO BEAUFORT WEST, RIGHT INTO R61, ALONG R61 TO EAST LONDON AND RETURN ALONG THE SAME ROUTE. E57 MFULENI - PORT ELIZABETH

- - -

FROM TAXI RANK IN MFULENI, INTO MAIN ROAD, RIGHT INTO EERSTE RIVER WAY, LEFT ONTO N2, ALONG N2 TO PORT ELIZABETH, LEFT INTO IBHAYI, OVER UITENHAGE ROAD, INTO NTSHEKISA ROAD, LEFT INTO NORBONGO ROAD TO TAXI RANK AT NJOLI SQUARE PORT ELIZABETH AND RETURN ALONG THE SAME ROUTE. E56 MFULENI - MACLEAR

FROM TAXI RANK IN MFULENI, INTO MAIN ROAD, LEFT INTO EERSTE RIVER WAY, LEFT INTO ROTTERDAM ROAD, LEFT INTO HINDLE ROAD, RIGHT ONTO R300, ONTO N1, ALONG N1 TO HANOVER, RIGHT INTO R56, ALONG R56 TO TAXI RANK IN MACLEAR AND RETURN ALONG THE SAME ROUTE. E55 MFULENI - UMTATA

\_\_\_\_\_

FROM TAXI RANK IN MFULENI, INTO MAIN ROAD, LEFT INTO EERSTE RIVER WAY, LEFT INTO ROTTERDAM ROAD, LEFT INTO HINDLE ROAD, RIGHT ONTO R300, ONTO N1, ALONG N1 TO BEAUFORT WEST, RIGHT INTO R61, ALONG R61 TO UMTATA WHICH BECOMES MAIN ROAD UMTATA, TO TAXI RANK IN MAIN ROAD UMTATA AND RETURN ALONG THE SAME ROUTE.

**T83 MFULENI - EAST LONDON** 

FROM MFULENI PUBLIC TRANSPORT INTERCHANGE, SITUATED C/O MFULENI MAIN ROAD AND NQUBELANI ROAD, RIGHT INTO MFULENI MAIN ROAD, LEFT INTO EERSTE RIVER WAY, LEFT INTO FAURE - KLIPFONTEIN ROAD, LEFT INTO HINDLE ROAD, RIGHT ONTO THE R300, ONTO THE N1 PROCEED ALONG THE N1 TO BEAUFORT WEST, RIGHT INTO R61 TOWARDS GRAAFF - REINET, TURN RIGHT INTO PORT ELIZABETH, THROUGH JANSENVILLE, SOMERSET EAST, ADELAIDE, ALICE, FORT BEAUFORT, MADALA, KING WILLIAMS TOWN, BISHO, MDANTSHANE, EAST LONDON AND RETURN ALONG THE SAME ROUTE.

T84 MFULENI - WILLOWVALE

FROM MFULENI PUBLIC TRANSPORT INTERCHANGE, SITUATED C/O MFULENI MAIN ROAD AND NQUBELANI ROAD, RIGHT INTO MFULENI MAIN ROAD, LEFT INTO EERSTE RIVER WAY, LEFT INTO FAURE - KLIPFONTEIN ROAD,LEFT INTO HINDLE ROAD, RIGHT ONTO THE R300, ONTO THE N1 PROCEED ALONG THE N1 TO BEAUFORT WEST, RIGHT INTO R61 COFIMVABA, TURN RIGHT INTO TSOMO, NGQAMAKWE, BUTTERWORTH, IDUTYWA, TURN RIGHT R410 GATYANE, SHUNSHINE RAND WILLOWVALE AND RETURN. M56 MFULENI - TSOLO

FROM MFULENI VIA PAARL, WORCESTER, TOUWSRIVER, LAINGSBURG, LEEU-GAMKA, BEAUFORT-WEST, THREE SISTERS, RICHMOND, MIDDLEBURG, STEYNSBURG, MOLTENO, DORDRECHT, INDWE, ELLIOT, MACLEAR TO REPUBLIC OF SOUTH AFRICAS/TRANSKEI BORDER AT TSOLO AND RETURN: SUBJECT TO THE CONDITION THAT NO PERSONS MAY BE PICKED UP ON THE FORWARD JOURNEY AFTER LEAVING MFULENI AND ON THE RETURN JOURNEY NO PERSONS MAY BE SET DOWN BEFORE REACHING MFULENI. M54 MFULENI - EAST LONDON VIA KING WILLIAM'S TOWN

FROM MFULENI VIA SOMERSET WEST, SWELLENDAM, RIVERSDALE, GEORGE, KNYSNA, HUMANSDORP, PORT ELIZABETH, GRAHAMSTOWN TO RSA/CISKEI BORDER AT FISH RIVER NEAR PEDDIE AND FROM RSA/CISKEI BORDER AT RAYI TO EAST LONDON VIA KING WILLIAM'S TOWN AND RETURN SUBJECT TO THE CONDITION THAT NO PERSONS MAY BE PICKED UP ON THE FORWARD JOURNEY AFTER LEAVING MFULENI AND ON THE RETURN JOURNEY NO PERSONS MAY BE SET DOWN BEFORE REACHING MFULENI. P95 MFULENI - GATYANA

\_\_\_\_\_

FROM MFULENI TAXI RANK IN EERSTE RIVER THEN LEFT INTO HINDLE ROAD RIGHT ONTO R300 ONTO N1 ALONG GRAAFF REINET, CRADOCK, TARKASTAD, QUEENSTOWN PASS THROUGH TURN LEFT OVER THE BRIDGE INTO COFIMVABA RIGHT INTO TSOMO ALONG NGQAMAKHWE, NDABKAZI, GCUMA, IDUTYWA UNTIL GATYANA AND RETURN TO THE SAME PLACE.

Q78 MFULENI - IDUTYWA

-----

FROM MFULENI TAXI RANK IN MAIN ROAD LEFT INTO EERSTERIVER WAY LEFT INTO

ROTTERDAM ROAD LEFT INTO MIDDLE ROAD RIGHT ONTO R300 ONTO N1 ALONG INTO BEAUFORT WEST RIGHT ONTO R61, COFIMVABA TURN RIGHT TO TSOMO, MGQAMAKWE, BUTTERWORTH, IDUTYWA AND RETURN ALONG THE SAME ROUTE.

OP.8411094. (2) MALINDI BUZILE B ID NO 8309066111086. (3) DISTRICT: WYNBERG. POSTAL ADDRESS: 18 LEE BOZALEK, KTC, GUGULETU, 7750. (4) ADDITIONAL AUTHORITY, PERMIT NO. 522344/4 FROM MALINDI BUZILE B (15 X PASSENGERS, DISTRICT: WYNBERG). (5) 1 X 15 PASSENGERS. (6) THE CONVEYANCE OF TAXI PASSENGERS. (7) AUTHORITY:

Permit No. 522344/4 ADDITIONAL AUTHORITY

MINIBUS TAXI-TYPE SERVICE

T28 NYANGA - LUSIKISIKI

\_\_\_\_\_

FROM THE TAXI RANK IN NYANGA, INTO SITHANDATHU AVENUE, LEFT INTO NTLANGANO CRESCENT, INTO BORCHERDS QUARRY ROAD, RIGHT INTO SETTLERS WAY, LEFT ONTO N2, LEFT ONTO R300, RIGHT ONTO N1 ALONG N1 TO BEAUFORT WEST, RIGHT ONTO R61, LEFT ONTO N9 TO GRAAFF - REINET, RIGHT ONTO N10 TO CRADOCK, FROM N10 RIGHT ONTO R61 TO TARKASTAD RIGHT ONTO N6 TO QUEENSTOWN INTO CATHCART RIGHT INTO COFIMVABE INTO ENGCOBO INTO UMTATA, LEFT INTO N2 TO QUMBU, INTO MOUNT FLETCHER, INTO FLAGSTAFF TO LUSISKISIKI AND RETURN ALONG THE SAME ROUTE. T29 NYANGA - PORT ST. JOHNS

FROM THE TAXI RANK IN NYANGA, INTO SITHANDATHU AVENUE, LEFT INTO NTLANGANO CRESCENT, INTO BORCHERDS QUARRY ROAD, RIGHT INTO SETTLERS WAY, LEFT INTO R300, RIGHT ONTO N1 ALONG N1 TO BEAUFORT WEST, RIGHT INTO R61, LEFT ONTO N9 TO GRAAF - REINET, RIGHT INTO N10 TO CRADOCK, FROM N10 RIGHT INTO R61 TO TARKASTAD RIGHT ONTO N6 TO QUEENSTOWN INTO CATHCART ROAD, RIGHT INTO R61 TO COFIMVABA INTO ENGCOBO INTO UMTATA INTO BANDINGVILLE INTO LIBODE VIA NTLAZA TO PORT ST. JOHNS AND RETURN ALONG THE SAME ROUTE. T30 NYANGA - COFFI BAY

\_\_\_\_\_

FROM THE TAXI RANK IN NYANGA, INTO SITHANDU AVENUE, LEFT INTO NTLANGANO CRESCENT, INTO BORCHERDS QUARRY ROAD, RIGHT INTO SETTLERS WAY, LEFT ONTO N2, LEFT ONTO R300, RIGHT ONTO N1 ALONG N1 TO BEAUFORT WEST, RIGHT INTO R61 LEFT ONTO N9 TO GRAAFF - REINET, RIGHT ONTO N10 TO CRADOCK, FROM N10 RIGHT INTO R61 TO TARKASTAD RIGHT ONTO N6 TO QUEENSTOWN INTO CATHCART ROAD, RIGHT INTO COFIMVABA, INTO ENGCOBO INTO UMTATA LEFT INTO N2 LEFT INTO VIEDGERSVILLE ROAD TO MQUANDULI TO COFFI BAY AND RETURN ALONG THE SAME ROUTE.

T31 NYANGA - BHIZANA

FROM THE TAXI RANK IN NYANGA, INTO SITHANDATHU AVENUE, LEFT INTO NTLANGANO CRESCENT, INTO BORCHERDS QUARRY ROAD, RIGHT INTO SETTLERS WAY, LEFT ONTO N2, LEFT ONTO R300, RIGHT ONTO N1 ALONG N1 TO BEAUFORT WEST, RIGHT ONTO R61, LEFT ONTO N9 GRAAFF - REINET, RIGHT ONTO N10 TO CRADOCK, FROM N10 RIGHT ONTO R61 TO UMTATA, LEFT ONTO N2 TO MOUNT AYLIFF RIGHT ONTO R61 TO BHIZANA AND RETURN ALONG THE SAME ROUTE. T32 NYANGA - ELLIOTDALE (XHORHA)

FROM THE TAXI RANK IN NYANGA, INTO SITHANDATHU AVENUE, LEFT INTO NTLANGANO CRESCENT, INTO BORCHERDS QUARRY ROAD, RIGHT INTO SETTLERS WAY, LEFT ONTO N2, LEFT ONTO R300, RIGHT ONTO N1 ALONG N1 TO BEAUFORT WEST, RIGHT ONTO R61, LEFT ONTO N9 TO GRAAFF - REINET, RIGHT ONTO N10 TO CRADOCK, FROM N10 RIGHT ONTO R61 TO TARKASTAD RIGHT ONTO N6 TO QUEENSTOWN INTO CATHCART ROAD, RIGHT INTO R61 TO COFIMVABA RIGHT TO TSOMO INTO NGQAMAKHWE TO NDABAKAZI LEFT ONTO N2 TO B UTTERWORTH INTO IDUTYWA ALONG N2 RIGHT INTO VIEDGESVILLE INTO MQUANDULI TO ELLIOTDALE AND RETURN ALONG THE SAME ROUTE V51 NYANGA - PORT ELIZABETH

FROM NYANGA CENTRAL MINIBUS TAXI TERMINUS SITUATED AT THE CORNER OF EMMS DRIVE, RIGHT INTO EMMS DRIVE, LEFT INTO TERMINUS ROAD, LEFT INTO GREAT DUTCH STREET, WHICH BECOMES NTLANGANO CRESCENT STRAIGHT INTO BORCHERDS QUARRY ROAD, RIGHT ONTO THE N2 PROCEED STRAIGHT ALONG THE N2 TO RIVIERSONDEREND, SWELLENDAM, HEIDELBERG, RIVERSDALE, GEORGE, KNYSNA, PLETTENBERG BAY TO PORT ELIZABETH AND RETURN ALONG THE SAME ROUTE.

## V52 NYANGA - HERMANUS

FROM NYANGA CENTRAL MINIBUS TAXI TERMINUS SITUATED AT THE CORNER OF EMMS DRIVE, RIGHT INTO EMMS DRIVE, LEFT INTO TERMINUS ROAD, LEFT INTO GREAT DUTCH STREET, WHICH BECOMES NTLANGANO CRESCENT STRAIGHT INTO BORCHERDS QUARRY ROAD, RIGHT ONTO THE N2 PROCEED STRAIGHT ALONG THE N2 TO HERMANUS AND RETURN ALONG THE SAME ROUTE. V53 NYANGA - DURBAN

### \_\_\_\_\_

FROM NYANGA CENTRAL MINIBUS TAXI TERMINUS SITUATED AT THE CORNER OF EMMS DRIVE, RIGHT INTO EMMS DRIVE, LEFT INTO TERMINUS ROAD, LEFT INTO GREAT DUTCH STREET, WHICH BECOMES NTLANGANO CRESCENT STRAIGHT INTO BORCHERDS QUARRY ROAD, RIGHT ONTO THE N2 PROCEED STRAIGHT ALONG THE N2 LEFT ONTO R300 OFF-RAMP ONTO R300 RIGHT ONTO N1 PROCEED STRAIGHT ALONG THE N1 TO PAARL, WORCESTER, LAINGSBURG, BEAUFORT WEST, ABERDEEN, GRAAFF-REINET, CRADOCK,TARKASTAD, QUEENSTOWN, COFIMVABA, ENGCOBO, UMTATA, QUMBU, MOUNT FRERE, MOUNT AYLIFF, BROOKS NEK, HARDING, PORT SHEPSTONE TO DURBAN AND RETURN ALONG THE SAME ROUTE. V54 NYANGA - BUTTERWORTH

FROM THE TAXI RANK IN NYANGA INTO SITHANDATHU AVENUE, LEFT INTO NTLANGANO CRESCENT INTO BORCHERDS QUARRY ROAD, RIGHT INTO SETTLERS WAY LEFT ONTO N2, LEFT ONTO R300 RIGHT ONTO N1 ALONG N1 TO PAARL, WORCESTER, LAINGSBURG, PRINCE ALBERT, LEEU GAMKA, BEAUFORT WEST, ABERDEEN, GRAAFF-REINET, SOMERSET EAST, FORT BEAUFORT, ALICE, KING WILLIAMS TOWN, BISHO TO BUTTERWORTH AND RETURN ALONG THE SAME ROUTE. V55 OUDTSHOORN - GEORGE

FROM TAXI RANK AT UNION SQUARE OUDTSHOORN INTO BONDSTREET RIGHT INTO ADDERLEY STREET, RIGHT INTO VOORTREKKER ROAD, LEFT INTO HIGH STREET, LEFT INTO LANGENHOVEN ROAD, OVER THE OUTENIQUA PASS INTO HIBERNIA STREET, RIGHT INTO CRADOCK STREET TAXI RANK IN GEORGE AND RETURN. V87 NYANGA - TELLE BRIDGE

FROM NYANGA CENTRAL MINIBUS TAXI TERMINUS SITUATED AT THE CORNER OF EMMS DRIVE, RIGHT INTO EMMS DRIVE, LEFT INTO TERMINUS ROAD, LEFT INTO GREAT DUTCH STREET, WHICH BECOMES NTLANGANO CRESCENT STRAIGHT INTO BORCHERDS QUARRY ROAD, RIGHT ONTO THE N2 TURN LEFT INTO R300 PROCEED STRAIGHT ALONG THE R300, RIGHT ONTO N1 OFF-RAMP ONTO THE N1 TOWARDS PAARL, WORCESTER, LAINGSBURG, BEAUFORT WEST, THREE SISTERS, RICHMOND, HANOVER, COLESBURG, VENTERSTAD, BURGERSDORP, ALIWAL NORTH, STERKSPRUIT TO TELLE BRIDGE AND RETURN ALONG THE SAME ROUTE. V88 NYANGA - BHIZANA

FROM NYANGA CENTRAL MINIBUS TAXI TERMINUS SITUATED AT THE CORNER OF EMMS DRIVE, RIGHT INTO EMMS DRIVE, LEFT INTO TERMINUS ROAD, LEFT INTO GREAT DUTCH STREET, WHICH BECOMES NTLANGANO CRESCENT STRAIGHT INTO BORCHERDS QUARRY ROAD, RIGHT ONTO THE N2 TURN LEFT INTO R300 PROCEED STRAIGHT ALONG THE R300, RIGHT ONTO N1 OFF-RAMP ONTO THE N1 TOWARDS PAARL, WORCESTER, LAINGSBURG, BEAUFORT WEST, ABERDEEN, GRAAFF-REINET, CRADOCK, TARKASTAD, QUEENSTOWN, COFIMVABA, ENGCOBO, UMTATA, QUMBU, MOUNT FRERE, MOUNT FLETCHER, MOUNT AYLIFF TO BHIZANA AND RETURN ALONG THE SAME ROUTE. T33 NYANGA - PORT ELIZABETH

FROM THE TAXI RANK IN NYANGA, INTO SITHANDATHU AVENUE, LEFT INTO NTLANGANO CRESCENT, INTO BORCHERDS QUARRY ROAD, RIGHT INTO SETTLERS WAY (N2) VIA GRABOUW VIA CALEDON ALONG N2 INTO RIVIERSENDEREND INTO SWELLENDAM INTO RIVERSDALE VIA MOSSEL BAY BACK TO N2 VIA GEORGE BACK TO N2 INTO UITENHAGE TO PORT ELIZABETH AND RETURN ALONG THE SAME ROUTE T34 NYANGA - EAST LONDON

FROM THE TAXI RANK IN NYANGA, INTO SITHANDATHU AVENUE, LEFT INTO NLANGANO CRESCENT, INTO BORCHERDS QUARRY ROAD, RIGHT INTO SETTLERS WAY (N2) ALONG N2 TO PORT ELIZABETH INTO GRAHAMSTOWN, SETTLERS WAY, BACK TO N2 ALONG N2 INTO PEDDIE IN KING WILLIAMS TOWN INTO MDANTSANE INTO EAST LONDON AND RETURN ALONG THE SAME ROUTE. T27 - NYANGA - TSOLO

### -----

FROM THE TAXI RANK NYANGA, INTO SITHANDATHU AVENUE, LEFT INTO NTLANGANO CRESCENT, INTO BORCHERDS QUARRY ROAD, RIGHT INTO SETTLERS WAY, LEFT ONTO N2, LEFT ONTO R300, RIGHT ONTO N1 ALONG N1 TO BEAUFORT WEST, RIGHT INTO R61, LEFT ONTO N9 TO GRAAFF - REINET ALONG N9 ONTO R56 TO STEYNSBURG INTO MOLTENO, INTO DODRECHT, INTO INDWE, INTO UGIE INTO MCLEAR TO TSOLO AND RETURN ALONG THE SAME ROUTE. V50 NYANGA - GEORGE

FROM NYANGA CENTRAL MINIBUS TAXI TERMINUS SITUATED AT THE CORNER OF EMMS DRIVE, RIGHT INTO EMMS DRIVE, LEFT INTO TERMINUS ROAD, LEFT INTO GREAT DUTCH STREET, WHICH BECOMES NTLANGANO CRESCENT STRAIGHT INTO BORCHERDS QUARRY ROAD, RIGHT ONTO THE N2 PROCEED STRAIGHT ALONG THE N2 TO SWELLENDAM, HEIDELBERG, RIVERSDALE AND MOSSEL BAY TOWARDS GEORGE AND RETURN ALONG THE SAME ROUTE.

V78 NYANGA - EAST LONDON

FROM NYANGA CENTRAL MINIBUS TAXI TERMINUS SITUATED AT THE CORNER OF EMMS DRIVE, RIGHT INTO EMMS DRIVE, LEFT INTO TERMINUS ROAD, LEFT INTO GREAT DUTCH STREET, WHICH BECOMES NTLANGANO CRESCENT STRAIGHT INTO BORCHERDS QUARRY ROAD, RIGHT ONTO THE N2 PROCEED STRAIGHT ALONG THE N2 TO GRABOUW, CALEDON, SWELLENDAM, RIVIERSONDEREND, MOSSEL BAY, GEORGE, KNYSNA, PORT ELIZABETH, PORT ALFRED, GRAHAMSTOWN, PEDDIE TO EAST LONDON AND RETURN ALONG THE SAME ROUTE.

V79 NYANGA - EAST LONDON

FROM NYANGA CENTRAL MINIBUS TAXI TERMINUS SITUATED AT THE CORNER OF EMMS DRIVE, RIGHT INTO EMMS DRIVE, LEFT INTO TERMINUS ROAD, LEFT INTO GREAT DUTCH STREET, WHICH BECOMES NTLANGANO CRESCENT STRAIGHT INTO BORCHERDS QUARRY ROAD, RIGHT ONTO THE N2 TURN LEFT INTO R300 PROCEED STRAIGHT ALONG THE R300, RIGHT ONTO N1 OFF-RAMP ONTO THE N1 TOWARDS PAARL, WORCESTER, ASHTON, SWELLENDAM, HEIDELBERG, GEORGE, KNYSNA, PLETTENBERG BAY,PORT ELIZABETH, PORT ALFRED TO EAST LONDON AND RETURN ALONG THE SAME ROUTE. V80 NYANGA - MATATIELE

FROM NYANGA CENTRAL MINIBUS TAXI TERMINUS SITUATED AT THE CORNER OF EMMS DRIVE, RIGHT INTO EMMS DRIVE, LEFT INTO TERMINUS ROAD, LEFT INTO GREAT DUTCH STREET, WHICH BECOMES NTLANGANO CRESCENT STRAIGHT INTO BORCHERDS QUARRY ROAD, RIGHT ONTO THE N2 TURN LEFT INTO R300 PROCEED STRAIGHT ALONG THE R300, RIGHT ONTO N1 OFF-RAMP ONTO THE N1 TOWARDS PAARL, WORCESTER, LAINGSBURG, BEAUFORT WEST, ABERDEEN, GRAAFF-REINET, MIDDLEBURG, STEYNSBERG, MOLTENO, DORDRECHT, INDWE, ELLIOT, UGIE, MACLEAR, MOUNT FLETCHER TO MATATIELE AND RETURN ALONG THE SAME ROUTE. V81 NYANGA - MATATIELE

FROM NYANGA CENTRAL MINIBUS TAXI TERMINUS SITUATED AT THE CORNER OF EMMS DRIVE, RIGHT INTO EMMS DRIVE, LEFT INTO TERMINUS ROAD, LEFT INTO GREAT DUTCH STREET, WHICH BECOMES NTLANGANO CRESCENT STRAIGHT INTO BORCHERDS QUARRY ROAD, RIGHT ONTO THE N2 TURN LEFT INTO R300 PROCEED STRAIGHT ALONG THE R300, RIGHT ONTO N1 OFF-RAMP ONTO THE N1 TOWARDS PAARL, WORCESTER, LAINGSBURG, BEAUFORT WEST, ABERDEEN, GRAAFF-REINET, CRADOCK, TARKASTAD, QUEENSTOWN, LADY FRERE, CALLA, ELLIOT, UGIE, MACLEAR, MOUNT FLETCHER TO MATATIELE AND RETURN ALONG THE SAME ROUTE. V82 NYANGA - KEISKAMMAHOEK

FROM NYANGA CENTRAL MINIBUS TAXI TERMINUS SITUATED AT THE CORNER OF EMMS DRIVE, RIGHT INTO EMMS DRIVE, LEFT INTO TERMINUS ROAD, LEFT INTO GREAT DUTCH STREET, WHICH BECOMES NTLANGANO CRESCENT STRAIGHT INTO BORCHERDS QUARRY ROAD, RIGHT ONTO THE N2 TURN LEFT INTO R300 PROCEED STRAIGHT ALONG THE R300, RIGHT ONTO N1 OFF-RAMP ONTO THE N1 TOWARDS PAARL, WORCESTER, LAINGSBURG, BEAUFORT WEST, ABERDEEN, GRAAFF-REINET, PEARSTON, COOKHOUSE, FORT BEAUFORT, ALICE, PEDDIE TO KEISKAMMAHOEK AND RETURN ALONG THE SAME ROUTE.

OP.8411096. (2) MALINDI BUZILE B ID NO 8309066111086. (3) DISTRICT: WYNBERG. POSTAL ADDRESS: 18 LEE BOZALEK, KTC, GUGULETU, 7750. (4) ADDITIONAL AUTHORITY, PERMIT NO. 1798892/6 FROM MALINDI

BUZILE B (15 X PASSENGERS, DISTRICT: WYNBERG). (5) 1 X 15 PASSENGERS. (6) THE CONVEYANCE OF TAXI PASSENGERS. (7) AUTHORITY:

Permit No. 1798892/6 ADDITIONAL AUTHORITY

LONG DISTANCE SERVICE

-----

# T28 NYANGA - LUSIKISIKI

FROM THE TAXI RANK IN NYANGA, INTO SITHANDATHU AVENUE, LEFT INTO NTLANGANO CRESCENT, INTO BORCHERDS QUARRY ROAD, RIGHT INTO SETTLERS WAY, LEFT ONTO N2, LEFT ONTO R300, RIGHT ONTO N1 ALONG N1 TO BEAUFORT WEST, RIGHT ONTO R61, LEFT ONTO N9 TO GRAAFF - REINET, RIGHT ONTO N10 TO CRADOCK, FROM N10 RIGHT ONTO R61 TO TARKASTAD RIGHT ONTO N6 TO QUEENSTOWN INTO CATHCART RIGHT INTO COFIMVABE INTO ENGCOBO INTO UMTATA, LEFT INTO N2 TO QUMBU, INTO MOUNT FLETCHER, INTO FLAGSTAFF TO LUSISKISIKI AND RETURN ALONG THE SAME ROUTE. T29 NYANGA - PORT ST. JOHNS

FROM THE TAXI RANK IN NYANGA, INTO SITHANDATHU AVENUE, LEFT INTO NTLANGANO CRESCENT, INTO BORCHERDS QUARRY ROAD, RIGHT INTO SETTLERS WAY, LEFT INTO R300, RIGHT ONTO N1 ALONG N1 TO BEAUFORT WEST, RIGHT INTO R61, LEFT ONTO N9 TO GRAAF - REINET, RIGHT INTO N10 TO CRADOCK, FROM N10 RIGHT INTO R61 TO TARKASTAD RIGHT ONTO N6 TO QUEENSTOWN INTO CATHCART ROAD, RIGHT INTO R61 TO COFIMVABA INTO ENGCOBO INTO UMTATA INTO BANDINGVILLE INTO LIBODE VIA NTLAZA TO PORT ST.JOHNS AND RETURN ALONG THE SAME ROUTE. T30 NYANGA - COFFI BAY

FROM THE TAXI RANK IN NYANGA, INTO SITHANDU AVENUE, LEFT INTO NTLANGANO CRESCENT, INTO BORCHERDS QUARRY ROAD, RIGHT INTO SETTLERS WAY, LEFT ONTO N2, LEFT ONTO R300, RIGHT ONTO N1 ALONG N1 TO BEAUFORT WEST, RIGHT INTO R61 LEFT ONTO N9 TO GRAAFF - REINET, RIGHT ONTO N10 TO CRADOCK, FROM N10 RIGHT INTO R61 TO TARKASTAD RIGHT ONTO N6 TO QUEENSTOWN INTO CATHCART ROAD, RIGHT INTO COFIMVABA, INTO ENGCOBO INTO UMTATA LEFT INTO N2 LEFT INTO VIEDGERSVILLE ROAD TO MQUANDULI TO COFFI BAY AND RETURN ALONG THE SAME ROUTE.

T31 NYANGA - BHIZANA

FROM THE TAXI RANK IN NYANGA, INTO SITHANDATHU AVENUE, LEFT INTO NTLANGANO CRESCENT, INTO BORCHERDS QUARRY ROAD, RIGHT INTO SETTLERS WAY, LEFT ONTO N2, LEFT ONTO R300, RIGHT ONTO N1 ALONG N1 TO BEAUFORT WEST, RIGHT ONTO R61, LEFT ONTO N9 GRAAFF - REINET, RIGHT ONTO N10 TO CRADOCK, FROM N10 RIGHT ONTO R61 TO UMTATA, LEFT ONTO N2 TO MOUNT AYLIFF RIGHT ONTO R61 TO BHIZANA AND RETURN ALONG THE SAME ROUTE. T32 NYANGA - ELLIOTDALE (XHORHA)

FROM THE TAXI RANK IN NYANGA, INTO SITHANDATHU AVENUE, LEFT INTO NTLANGANO CRESCENT, INTO BORCHERDS QUARRY ROAD, RIGHT INTO SETTLERS WAY, LEFT ONTO N2, LEFT ONTO R300, RIGHT ONTO N1 ALONG N1 TO BEAUFORT WEST, RIGHT ONTO R61, LEFT ONTO N9 TO GRAAFF - REINET, RIGHT ONTO N10 TO CRADOCK, FROM N10 RIGHT ONTO R61 TO TARKASTAD RIGHT ONTO N6 TO QUEENSTOWN INTO CATHCART ROAD, RIGHT INTO R61 TO COFIMVABA RIGHT TO TSOMO INTO NGQAMAKHWE TO NDABAKAZI LEFT ONTO N2 TO B UTTERWORTH INTO IDUTYWA ALONG N2 RIGHT INTO VIEDGESVILLE INTO MQUANDULI TO ELLIOTDALE AND RETURN ALONG THE SAME ROUTE. V51 NYANGA - PORT ELIZABETH

FROM NYANGA CENTRAL MINIBUS TAXI TERMINUS SITUATED AT THE CORNER OF EMMS DRIVE, RIGHT INTO EMMS DRIVE, LEFT INTO TERMINUS ROAD, LEFT INTO GREAT DUTCH STREET, WHICH BECOMES NTLANGANO CRESCENT STRAIGHT INTO BORCHERDS QUARRY ROAD, RIGHT ONTO THE N2 PROCEED STRAIGHT ALONG THE N2 TO RIVIERSONDEREND, SWELLENDAM, HEIDELBERG, RIVERSDALE, GEORGE, KNYSNA, PLETTENBERG BAY TO PORT ELIZABETH AND RETURN ALONG THE SAME ROUTE. V52 NYANGA - HERMANUS

FROM NYANGA CENTRAL MINIBUS TAXI TERMINUS SITUATED AT THE CORNER OF EMMS DRIVE, RIGHT INTO EMMS DRIVE, LEFT INTO TERMINUS ROAD, LEFT INTO GREAT DUTCH STREET, WHICH BECOMES NTLANGANO CRESCENT STRAIGHT INTO BORCHERDS QUARRY ROAD, RIGHT ONTO THE N2 PROCEED STRAIGHT ALONG THE N2 TO HERMANUS AND RETURN ALONG THE SAME ROUTE. V53 NYANGA - DURBAN

FROM NYANGA CENTRAL MINIBUS TAXI TERMINUS SITUATED AT THE CORNER OF EMMS DRIVE, RIGHT INTO EMMS DRIVE, LEFT INTO TERMINUS ROAD, LEFT INTO GREAT DUTCH STREET, WHICH BECOMES NTLANGANO CRESCENT STRAIGHT INTO BORCHERDS QUARRY ROAD, RIGHT ONTO THE N2 PROCEED STRAIGHT ALONG THE N2 LEFT ONTO R300 OFF-RAMP ONTO R300 RIGHT ONTO N1 PROCEED STRAIGHT ALONG THE N1 TO PAARL, WORCESTER, LAINGSBURG, BEAUFORT WEST, ABERDEEN, GRAAFF-REINET, CRADOCK, TARKASTAD, QUEENSTOWN, COFIMVABA, ENGCOBO, UMTATA, QUMBU, MOUNT FRERE, MOUNT AYLIFF, BROOKS NEK, HARDING, PORT SHEPSTONE TO DURBAN AND RETURN ALONG THE SAME ROUTE.

V54 NYANGA - BUTTERWORTH

FROM THE TAXI RANK IN NYANGA INTO SITHANDATHU AVENUE, LEFT INTO NTLANGANO CRESCENT INTO BORCHERDS QUARRY ROAD, RIGHT INTO SETTLERS WAY LEFT ONTO N2, LEFT ONTO R300 RIGHT ONTO N1 ALONG N1 TO PAARL, WORCESTER, LAINGSBURG, PRINCE ALBERT, LEEU GAMKA, BEAUFORT WEST, ABERDEEN, GRAAFF-REINET, SOMERSET EAST, FORT BEAUFORT, ALICE, KING WILLIAMS TOWN, BISHO TO BUTTERWORTH AND RETURN ALONG THE SAME ROUTE. **V55 OUDTSHOORN - GEORGE** 

FROM TAXI RANK AT UNION SQUARE OUDTSHOORN INTO BONDSTREET RIGHT INTO ADDERLEY STREET, RIGHT INTO VOORTREKKER ROAD, LEFT INTO HIGH STREET, LEFT INTO LANGENHOVEN ROAD, OVER THE OUTENIQUA PASS INTO HIBERNIA STREET, RIGHT INTO CRADOCK STREET TAXI RANK IN GEORGE AND RETURN. V78 NYANGA - EAST LONDON

FROM NYANGA CENTRAL MINIBUS TAXI TERMINUS SITUATED AT THE CORNER OF EMMS DRIVE, RIGHT INTO EMMS DRIVE, LEFT INTO TERMINUS ROAD, LEFT INTO GREAT DUTCH STREET, WHICH BECOMES NTLANGANO CRESCENT STRAIGHT INTO BORCHERDS QUARRY ROAD, RIGHT ONTO THE N2 PROCEED STRAIGHT ALONG THE N2 TO GRABOUW, CALEDON, SWELLENDAM, RIVIERSONDEREND, MOSSEL BAY, GEORGE, KNYSNA, PORT ELIZABETH, PORT ALFRED, GRAHAMSTOWN, PEDDIE TO EAST LONDON AND RETURN ALONG THE SAME ROUTE.

V79 NYANGA - EAST LONDON

FROM NYANGA CENTRAL MINIBUS TAXI TERMINUS SITUATED AT THE CORNER OF EMMS DRIVE, RIGHT INTO EMMS DRIVE, LEFT INTO TERMINUS ROAD, LEFT INTO GREAT DUTCH STREET, WHICH BECOMES NTLANGANO CRESCENT STRAIGHT INTO BORCHERDS QUARRY ROAD, RIGHT ONTO THE N2 TURN LEFT INTO R300 PROCEED STRAIGHT ALONG THE R300, RIGHT ONTO N1 OFF-RAMP ONTO THE N1 TOWARDS PAARL, WORCESTER, ASHTON, SWELLENDAM, HEIDELBERG, GEORGE, KNYSNA, PLETTENBERG BAY, PORT ELIZABETH, PORT ALFRED TO EAST LONDON AND RETURN ALONG THE SAME ROUTE. **V80 NYANGA - MATATIELE** 

FROM NYANGA CENTRAL MINIBUS TAXI TERMINUS SITUATED AT THE CORNER OF EMMS DRIVE, RIGHT INTO EMMS DRIVE, LEFT INTO TERMINUS ROAD, LEFT INTO GREAT DUTCH STREET, WHICH BECOMES NTLANGANO CRESCENT STRAIGHT INTO BORCHERDS QUARRY ROAD, RIGHT ONTO THE N2 TURN LEFT INTO R300 PROCEED STRAIGHT ALONG THE R300, RIGHT ONTO N1 OFF-RAMP ONTO THE N1 TOWARDS PAARL, WORCESTER, LAINGSBURG, BEAUFORT WEST, ABERDEEN, GRAAFF-REINET, MIDDLEBURG, STEYNSBERG, MOLTENO, DORDRECHT, INDWE, ELLIOT, UGIE, MACLEAR, MOUNT FLETCHER TO MATATIELE AND RETURN ALONG THE SAME ROUTE. V81 NYANGA - MATATIELE

FROM NYANGA CENTRAL MINIBUS TAXI TERMINUS SITUATED AT THE CORNER OF EMMS DRIVE, RIGHT INTO EMMS DRIVE, LEFT INTO TERMINUS ROAD, LEFT INTO GREAT DUTCH STREET, WHICH BECOMES NTLANGANO CRESCENT STRAIGHT INTO BORCHERDS QUARRY ROAD, RIGHT ONTO THE N2 TURN LEFT INTO R300 PROCEED STRAIGHT ALONG THE R300, RIGHT ONTO N1 OFF-RAMP ONTO THE N1 TOWARDS PAARL, WORCESTER, LAINGSBURG, BEAUFORT WEST, ABERDEEN, GRAAFF-REINET, CRADOCK, TARKASTAD, QUEENSTOWN, LADY FRERE, CALLA, ELLIOT, UGIE, MACLEAR, MOUNT FLETCHER TO MATATIELE AND RETURN ALONG THE SAME ROUTE.

V82 NYANGA - KEISKAMMAHOEK

FROM NYANGA CENTRAL MINIBUS TAXI TERMINUS SITUATED AT THE CORNER OF EMMS

DRIVE, RIGHT INTO EMMS DRIVE, LEFT INTO TERMINUS ROAD, LEFT INTO GREAT DUTCH STREET, WHICH BECOMES NTLANGANO CRESCENT STRAIGHT INTO BORCHERDS QUARRY ROAD, RIGHT ONTO THE N2 TURN LEFT INTO R300 PROCEED STRAIGHT ALONG THE R300, RIGHT ONTO N1 OFF-RAMP ONTO THE N1 TOWARDS PAARL, WORCESTER, LAINGSBURG, BEAUFORT WEST, ABERDEEN, GRAAFF-REINET, PEARSTON, COOKHOUSE, FORT BEAUFORT, ALICE, PEDDIE TO KEISKAMMAHOEK AND RETURN ALONG THE SAME ROUTE.

V87 NYANGA - TELLE BRIDGE

FROM NYANGA CENTRAL MINIBUS TAXI TERMINUS SITUATED AT THE CORNER OF EMMS DRIVE, RIGHT INTO EMMS DRIVE, LEFT INTO TERMINUS ROAD, LEFT INTO GREAT DUTCH STREET, WHICH BECOMES NTLANGANO CRESCENT STRAIGHT INTO BORCHERDS QUARRY ROAD, RIGHT ONTO THE N2 TURN LEFT INTO R300 PROCEED STRAIGHT ALONG THE R300, RIGHT ONTO N1 OFF-RAMP ONTO THE N1 TOWARDS PAARL, WORCESTER, LAINGSBURG, BEAUFORT WEST, THREE SISTERS, RICHMOND, HANOVER, COLESBURG, VENTERSTAD, BURGERSDORP, ALIWAL NORTH, STERKSPRUIT TO TELLE BRIDGE AND RETURN ALONG THE SAME ROUTE. V88 NYANGA - BHIZANA

VOO NITANGA - DII

FROM NYANGA CENTRAL MINIBUS TAXI TERMINUS SITUATED AT THE CORNER OF EMMS DRIVE, RIGHT INTO EMMS DRIVE, LEFT INTO TERMINUS ROAD, LEFT INTO GREAT DUTCH STREET, WHICH BECOMES NTLANGANO CRESCENT STRAIGHT INTO BORCHERDS QUARRY ROAD, RIGHT ONTO THE N2 TURN LEFT INTO R300 PROCEED STRAIGHT ALONG THE R300, RIGHT ONTO N1 OFF-RAMP ONTO THE N1 TOWARDS PAARL, WORCESTER, LAINGSBURG, BEAUFORT WEST, ABERDEEN, GRAAFF-REINET, CRADOCK, TARKASTAD, QUEENSTOWN, COFIMVABA, ENGCOBO, UMTATA, QUMBU, MOUNT FRERE, MOUNT FLETCHER, MOUNT AYLIFF TO BHIZANA AND RETURN ALONG THE SAME ROUTE. T33 NYANGA - PORT ELIZABETH

FROM THE TAXI RANK IN NYANGA, INTO SITHANDATHU AVENUE, LEFT INTO NTLANGANO CRESCENT, INTO BORCHERDS QUARRY ROAD, RIGHT INTO SETTLERS WAY (N2) VIA GRABOUW VIA CALEDON ALONG N2 INTO RIVIERSENDEREND INTO SWELLENDAM INTO RIVERSDALE VIA MOSSEL BAY BACK TO N2 VIA GEORGE BACK TO N2 INTO UITENHAGE TO PORT ELIZABETH AND RETURN ALONG THE SAME ROUTE. T34 NYANGA - EAST LONDON

FROM THE TAXI RANK IN NYANGA, INTO SITHANDATHU AVENUE, LEFT INTO NLANGANO CRESCENT, INTO BORCHERDS QUARRY ROAD, RIGHT INTO SETTLERS WAY (N2) ALONG N2 TO PORT ELIZABETH INTO GRAHAMSTOWN, SETTLERS WAY, BACK TO N2 ALONG N2 INTO PEDDIE IN KING WILLIAMS TOWN INTO MDANTSANE INTO EAST LONDON AND RETURN ALONG THE SAME ROUTE. T27 NYANGA - TSOLO

FROM THE TAXI RANK NYANGA, INTO SITHANDATHU AVENUE, LEFT INTO NTLANGANO CRESCENT, INTO BORCHERDS QUARRY ROAD, RIGHT INTO SETTLERS WAY, LEFT ONTO N2, LEFT ONTO R300, RIGHT ONTO N1 ALONG N1 TO BEAUFORT WEST, RIGHT INTO R61, LEFT ONTO N9 TO GRAAFF - REINET ALONG N9 ONTO R56 TO STEYNSBURG INTO MOLTENO, INTO DODRECHT, INTO INDWE, INTO UGIE INTO MCLEAR TO TSOLO AND RETURN ALONG THE SAME ROUTE. V50 NYANGA - GEORGE

-----

FROM NYANGA CENTRAL MINIBUS TAXI TERMINUS SITUATED AT THE CORNER OF EMMS DRIVE, RIGHT INTO EMMS DRIVE, LEFT INTO TERMINUS ROAD, LEFT INTO GREAT DUTCH STREET, WHICH BECOMES NTLANGANO CRESCENT STRAIGHT INTO BORCHERDS QUARRY ROAD, RIGHT ONTO THE N2 PROCEED STRAIGHT ALONG THE N2 TO SWELLENDAM, HEIDELBERG, RIVERSDALE AND MOSSEL BAY TOWARDS GEORGE AND RETURN ALONG THE SAME ROUTE.

THIS OPERATING LICENCE HAS ALREADY BEEN USED FOR SCRAPPING/RECAPITALISATION AND A SECOND APPLICATION FOR SCRAPPING MAY NOT BE MADE WITH THIS OPERATING LICENCE.

OP.8411098. (2) MALINDI BUZILE B ID NO 8309066111086. (3) DISTRICT: WYNBERG. POSTAL ADDRESS: 18 LEE BOZALEK, KTC, GUGULETU, 7750. (4) ADDITIONAL AUTHORITY, PERMIT NO. 1806484/4 FROM MALINDI BUZILE B (13 X PASSENGERS, DISTRICT: WYNBERG). (5) 1 X 13 PASSENGERS. (6) THE CONVEYANCE OF TAXI PASSENGERS. (7) AUTHORITY:

Permit No. 1806484/4 ADDITIONAL AUTHORITY

LONG DISTANCE SERVICE

T28 NYANGA - LUSIKISIKI

FROM THE TAXI RANK IN NYANGA, INTO SITHANDATHU AVENUE, LEFT INTO NTLANGANO CRESCENT, INTO BORCHERDS QUARRY ROAD, RIGHT INTO SETTLERS WAY, LEFT ONTO N2, LEFT ONTO R300, RIGHT ONTO N1 ALONG N1 TO BEAUFORT WEST, RIGHT ONTO R61, LEFT ONTO N9 TO GRAAFF - REINET, RIGHT ONTO N10 TO CRADOCK, FROM N10 RIGHT ONTO R61 TO TARKASTAD RIGHT ONTO N6 TO QUEENSTOWN INTO CATHCART RIGHT INTO COFIMVABE INTO ENGCOBO INTO UMTATA, LEFT INTO N2 TO QUMBU, INTO MOUNT FLETCHER, INTO FLAGSTAFF TO LUSISKISIKI AND RETURN ALONG THE SAME ROUTE. T29 NYANGA - PORT ST. JOHNS

FROM THE TAXI RANK IN NYANGA, INTO SITHANDATHU AVENUE, LEFT INTO NTLANGANO CRESCENT, INTO BORCHERDS QUARRY ROAD, RIGHT INTO SETTLERS WAY, LEFT INTO R300, RIGHT ONTO N1 ALONG N1 TO BEAUFORT WEST, RIGHT INTO R61, LEFT ONTO N9 TO GRAAF - REINET, RIGHT INTO N10 TO CRADOCK, FROM N10 RIGHT INTO R61 TO TARKASTAD RIGHT ONTO N6 TO QUEENSTOWN INTO CATHCART ROAD, RIGHT INTO R61 TO COFIMVABA INTO ENGCOBO INTO UMTATA INTO BANDINGVILLE INTO LIBODE VIA NTLAZA TO PORT ST.JOHNS AND RETURN ALONG THE SAME ROUTE. T30 NYANGA - COFFI BAY

\_\_\_\_\_

FROM THE TAXI RANK IN NYANGA, INTO SITHANDU AVENUE, LEFT INTO NTLANGANO CRESCENT, INTO BORCHERDS QUARRY ROAD, RIGHT INTO SETTLERS WAY, LEFT ONTO N2, LEFT ONTO R300, RIGHT ONTO N1 ALONG N1 TO BEAUFORT WEST, RIGHT INTO R61 LEFT ONTO N9 TO GRAAFF - REINET, RIGHT ONTO N10 TO CRADOCK, FROM N10 RIGHT INTO R61 TO TARKASTAD RIGHT ONTO N6 TO QUEENSTOWN INTO CATHCART ROAD, RIGHT INTO COFIMVABA, INTO ENGCOBO INTO UMTATA LEFT INTO N2 LEFT INTO VIEDGERSVILLE ROAD TO MQUANDULI TO COFFI BAY AND RETURN ALONG THE SAME ROUTE.

T31 NYANGA - BHIZANA

FROM THE TAXI RANK IN NYANGA, INTO SITHANDATHU AVENUE, LEFT INTO NTLANGANO CRESCENT, INTO BORCHERDS QUARRY ROAD, RIGHT INTO SETTLERS WAY, LEFT ONTO N2, LEFT ONTO R300, RIGHT ONTO N1 ALONG N1 TO BEAUFORT WEST, RIGHT ONTO R61, LEFT ONTO N9 GRAAFF - REINET, RIGHT ONTO N10 TO CRADOCK, FROM N10 RIGHT ONTO R61 TO UMTATA, LEFT ONTO N2 TO MOUNT AYLIFF RIGHT ONTO R61 TO BHIZANA AND RETURN ALONG THE SAME ROUTE. T32 NYANGA - ELLIOTDALE (XHORHA)

FROM THE TAXI RANK IN NYANGA, INTO SITHANDATHU AVENUE, LEFT INTO NTLANGANO CRESCENT, INTO BORCHERDS QUARRY ROAD, RIGHT INTO SETTLERS WAY, LEFT ONTO N2, LEFT ONTO R300, RIGHT ONTO N1 ALONG N1 TO BEAUFORT WEST, RIGHT ONTO R61, LEFT ONTO N9 TO GRAAFF - REINET, RIGHT ONTO N10 TO CRADOCK, FROM N10 RIGHT ONTO R61 TO TARKASTAD RIGHT ONTO N6 TO QUEENSTOWN INTO CATHCART ROAD, RIGHT INTO R61 TO COFIMVABA RIGHT TO TSOMO INTO NGQAMAKHWE TO NDABAKAZI LEFT ONTO N2 TO B UTTERWORTH INTO IDUTYWA ALONG N2 RIGHT INTO VIEDGESVILLE INTO MQUANDULI TO ELLIOTDALE AND RETURN ALONG THE SAME ROUTE. V51 NYANGA - PORT ELIZABETH

FROM NYANGA CENTRAL MINIBUS TAXI TERMINUS SITUATED AT THE CORNER OF EMMS DRIVE, RIGHT INTO EMMS DRIVE, LEFT INTO TERMINUS ROAD, LEFT INTO GREAT DUTCH STREET, WHICH BECOMES NTLANGANO CRESCENT STRAIGHT INTO BORCHERDS QUARRY ROAD, RIGHT ONTO THE N2 PROCEED STRAIGHT ALONG THE N2 TO RIVIERSONDEREND, SWELLENDAM, HEIDELBERG, RIVERSDALE, GEORGE, KNYSNA, PLETTENBERG BAY TO PORT ELIZABETH AND RETURN ALONG THE SAME ROUTE. V52 NYANGA - HERMANUS

FROM NYANGA CENTRAL MINIBUS TAXI TERMINUS SITUATED AT THE CORNER OF EMMS DRIVE, RIGHT INTO EMMS DRIVE, LEFT INTO TERMINUS ROAD, LEFT INTO GREAT DUTCH STREET, WHICH BECOMES NTLANGANO CRESCENT STRAIGHT INTO BORCHERDS QUARRY ROAD, RIGHT ONTO THE N2 PROCEED STRAIGHT ALONG THE N2 TO HERMANUS AND RETURN ALONG THE SAME ROUTE. V53 NYANGA - DURBAN FROM NYANGA CENTRAL MINIBUS TAXI TERMINUS SITUATED AT THE CORNER OF EMMS DRIVE, RIGHT INTO EMMS DRIVE, LEFT INTO TERMINUS ROAD, LEFT INTO GREAT DUTCH STREET, WHICH BECOMES NTLANGANO CRESCENT STRAIGHT INTO BORCHERDS QUARRY ROAD, RIGHT ONTO THE N2 PROCEED STRAIGHT ALONG THE N2 LEFT ONTO R300 OFF-RAMP ONTO R300 RIGHT ONTO N1 PROCEED STRAIGHT ALONG THE N1 TO PAARL, WORCESTER, LAINGSBURG, BEAUFORT WEST, ABERDEEN, GRAAFF-REINET, CRADOCK,TARKASTAD, QUEENSTOWN, COFIMVABA, ENGCOBO, UMTATA, QUMBU, MOUNT FRERE, MOUNT AYLIFF, BROOKS NEK, HARDING, PORT SHEPSTONE TO DURBAN AND RETURN ALONG THE SAME ROUTE. V54 NYANGA - BUTTERWORTH

FROM THE TAXI RANK IN NYANGA INTO SITHANDATHU AVENUE, LEFT INTO NTLANGANO CRESCENT INTO BORCHERDS QUARRY ROAD, RIGHT INTO SETTLERS WAY LEFT ONTO N2, LEFT ONTO R300 RIGHT ONTO N1 ALONG N1 TO PAARL, WORCESTER, LAINGSBURG, PRINCE ALBERT, LEEU GAMKA, BEAUFORT WEST, ABERDEEN, GRAAFF-REINET, SOMERSET EAST, FORT BEAUFORT, ALICE, KING WILLIAMS TOWN, BISHO TO BUTTERWORTH AND RETURN ALONG THE SAME ROUTE. V55 OUDTSHOORN - GEORGE

FROM TAXI RANK AT UNION SQUARE OUDTSHOORN INTO BONDSTREET RIGHT INTO ADDERLEY STREET, RIGHT INTO VOORTREKKER ROAD, LEFT INTO HIGH STREET, LEFT INTO LANGENHOVEN ROAD, OVER THE OUTENIQUA PASS INTO HIBERNIA STREET, RIGHT INTO CRADOCK STREET TAXI RANK IN GEORGE AND RETURN. V78 NYANGA - EAST LONDON

FROM NYANGA CENTRAL MINIBUS TAXI TERMINUS SITUATED AT THE CORNER OF EMMS DRIVE, RIGHT INTO EMMS DRIVE, LEFT INTO TERMINUS ROAD, LEFT INTO GREAT DUTCH STREET, WHICH BECOMES NTLANGANO CRESCENT STRAIGHT INTO BORCHERDS QUARRY ROAD, RIGHT ONTO THE N2 PROCEED STRAIGHT ALONG THE N2 TO GRABOUW, CALEDON, SWELLENDAM, RIVIERSONDEREND, MOSSEL BAY, GEORGE, KNYSNA, PORT ELIZABETH, PORT ALFRED, GRAHAMSTOWN, PEDDIE TO EAST LONDON AND RETURN ALONG THE SAME ROUTE.

V79 NYANGA - EAST LONDON

FROM NYANGA CENTRAL MINIBUS TAXI TERMINUS SITUATED AT THE CORNER OF EMMS DRIVE, RIGHT INTO EMMS DRIVE, LEFT INTO TERMINUS ROAD, LEFT INTO GREAT DUTCH STREET, WHICH BECOMES NTLANGANO CRESCENT STRAIGHT INTO BORCHERDS QUARRY ROAD, RIGHT ONTO THE N2 TURN LEFT INTO R300 PROCEED STRAIGHT ALONG THE R300, RIGHT ONTO N1 OFF-RAMP ONTO THE N1 TOWARDS PAARL, WORCESTER, ASHTON, SWELLENDAM, HEIDELBERG, GEORGE, KNYSNA, PLETTENBERG BAY,PORT ELIZABETH, PORT ALFRED TO EAST LONDON AND RETURN ALONG THE SAME ROUTE. V80 NYANGA - MATATIELE

FROM NYANGA CENTRAL MINIBUS TAXI TERMINUS SITUATED AT THE CORNER OF EMMS DRIVE, RIGHT INTO EMMS DRIVE, LEFT INTO TERMINUS ROAD, LEFT INTO GREAT DUTCH STREET, WHICH BECOMES NTLANGANO CRESCENT STRAIGHT INTO BORCHERDS QUARRY ROAD, RIGHT ONTO THE N2 TURN LEFT INTO R300 PROCEED STRAIGHT ALONG THE R300, RIGHT ONTO N1 OFF-RAMP ONTO THE N1 TOWARDS PAARL, WORCESTER, LAINGSBURG, BEAUFORT WEST, ABERDEEN, GRAAFF-REINET, MIDDLEBURG, STEYNSBERG, MOLTENO, DORDRECHT, INDWE, ELLIOT, UGIE, MACLEAR, MOUNT FLETCHER TO MATATIELE AND RETURN ALONG THE SAME ROUTE. V81 NYANGA - MATATIELE

FROM NYANGA CENTRAL MINIBUS TAXI TERMINUS SITUATED AT THE CORNER OF EMMS DRIVE, RIGHT INTO EMMS DRIVE, LEFT INTO TERMINUS ROAD, LEFT INTO GREAT DUTCH STREET, WHICH BECOMES NTLANGANO CRESCENT STRAIGHT INTO BORCHERDS QUARRY ROAD, RIGHT ONTO THE N2 TURN LEFT INTO R300 PROCEED STRAIGHT ALONG THE R300, RIGHT ONTO N1 OFF-RAMP ONTO THE N1 TOWARDS PAARL, WORCESTER, LAINGSBURG, BEAUFORT WEST, ABERDEEN, GRAAFF-REINET, CRADOCK, TARKASTAD, QUEENSTOWN, LADY FRERE, CALLA, ELLIOT, UGIE, MACLEAR, MOUNT FLETCHER TO MATATIELE AND RETURN ALONG THE SAME ROUTE. V82 NYANGA - KEISKAMMAHOEK

FROM NYANGA CENTRAL MINIBUS TAXI TERMINUS SITUATED AT THE CORNER OF EMMS DRIVE, RIGHT INTO EMMS DRIVE, LEFT INTO TERMINUS ROAD, LEFT INTO GREAT DUTCH STREET, WHICH BECOMES NTLANGANO CRESCENT STRAIGHT INTO BORCHERDS QUARRY ROAD, RIGHT ONTO THE N2 TURN LEFT INTO R300 PROCEED STRAIGHT ALONG THE R300, RIGHT ONTO N1 OFF-RAMP ONTO THE N1 TOWARDS PAARL, WORCESTER, LAINGSBURG, BEAUFORT WEST, ABERDEEN, GRAAFF-REINET, PEARSTON, COOKHOUSE, FORT BEAUFORT, ALICE, PEDDIE TO KEISKAMMAHOEK AND RETURN ALONG THE SAME ROUTE.

V87 NYANGA - TELLE BRIDGE

FROM NYANGA CENTRAL MINIBUS TAXI TERMINUS SITUATED AT THE CORNER OF EMMS DRIVE, RIGHT INTO EMMS DRIVE, LEFT INTO TERMINUS ROAD, LEFT INTO GREAT DUTCH STREET, WHICH BECOMES NTLANGANO CRESCENT STRAIGHT INTO BORCHERDS QUARRY ROAD, RIGHT ONTO THE N2 TURN LEFT INTO R300 PROCEED STRAIGHT ALONG THE R300, RIGHT ONTO N1 OFF-RAMP ONTO THE N1 TOWARDS PAARL, WORCESTER, LAINGSBURG, BEAUFORT WEST, THREE SISTERS, RICHMOND, HANOVER, COLESBURG, VENTERSTAD, BURGERSDORP, ALIWAL NORTH, STERKSPRUIT TO TELLE BRIDGE AND RETURN ALONG THE SAME ROUTE. V88 NYANGA - BHIZANA

VOO INTANGA - D

FROM NYANGA CENTRAL MINIBUS TAXI TERMINUS SITUATED AT THE CORNER OF EMMS DRIVE, RIGHT INTO EMMS DRIVE, LEFT INTO TERMINUS ROAD, LEFT INTO GREAT DUTCH STREET, WHICH BECOMES NTLANGANO CRESCENT STRAIGHT INTO BORCHERDS QUARRY ROAD, RIGHT ONTO THE N2 TURN LEFT INTO R300 PROCEED STRAIGHT ALONG THE R300, RIGHT ONTO N1 OFF-RAMP ONTO THE N1 TOWARDS PAARL, WORCESTER, LAINGSBURG, BEAUFORT WEST, ABERDEEN, GRAAFF-REINET, CRADOCK, TARKASTAD, QUEENSTOWN, COFIMVABA, ENGCOBO, UMTATA, QUMBU, MOUNT FRERE, MOUNT FLETCHER, MOUNT AYLIFF TO BHIZANA AND RETURN ALONG THE SAME ROUTE. T33 NYANGA - PORT ELIZABETH

FROM THE TAXI RANK IN NYANGA, INTO SITHANDATHU AVENUE, LEFT INTO NTLANGANO CRESCENT, INTO BORCHERDS QUARRY ROAD, RIGHT INTO SETTLERS WAY (N2) VIA GRABOUW VIA CALEDON ALONG N2 INTO RIVIERSENDEREND INTO SWELLENDAM INTO RIVERSDALE VIA MOSSEL BAY BACK TO N2 VIA GEORGE BACK TO N2 INTO UITENHAGE TO PORT ELIZABETH AND RETURN ALONG THE SAME ROUTE. T34 NYANGA - EAST LONDON

FROM THE TAXI RANK IN NYANGA, INTO SITHANDATHU AVENUE, LEFT INTO NLANGANO CRESCENT, INTO BORCHERDS QUARRY ROAD, RIGHT INTO SETTLERS WAY (N2) ALONG N2 TO PORT ELIZABETH INTO GRAHAMSTOWN, SETTLERS WAY, BACK TO N2 ALONG N2 INTO PEDDIE IN KING WILLIAMS TOWN INTO MDANTSANE INTO EAST LONDON AND RETURN ALONG THE SAME ROUTE. T27 NYANGA - TSOLO

\_\_\_\_\_

FROM THE TAXI RANK NYANGA, INTO SITHANDATHU AVENUE, LEFT INTO NTLANGANO CRESCENT, INTO BORCHERDS QUARRY ROAD, RIGHT INTO SETTLERS WAY, LEFT ONTO N2, LEFT ONTO R300, RIGHT ONTO N1 ALONG N1 TO BEAUFORT WEST, RIGHT INTO R61, LEFT ONTO N9 TO GRAAFF - REINET ALONG N9 ONTO R56 TO STEYNSBURG INTO MOLTENO, INTO DODRECHT, INTO INDWE, INTO UGIE INTO MCLEAR TO TSOLO AND RETURN ALONG THE SAME ROUTE. V50 NYANGA - GEORGE

\_\_\_\_\_

FROM NYANGA CENTRAL MINIBUS TAXI TERMINUS SITUATED AT THE CORNER OF EMMS DRIVE, RIGHT INTO EMMS DRIVE, LEFT INTO TERMINUS ROAD, LEFT INTO GREAT DUTCH STREET, WHICH BECOMES NTLANGANO CRESCENT STRAIGHT INTO BORCHERDS QUARRY ROAD, RIGHT ONTO THE N2 PROCEED STRAIGHT ALONG THE N2 TO SWELLENDAM, HEIDELBERG, RIVERSDALE AND MOSSEL BAY TOWARDS GEORGE AND RETURN ALONG THE SAME ROUTE.

THIS OPERATING LICENCE HAS ALREADY BEEN USED FOR SCRAPPING/RECAPITALISATION AND A SECOND APPLICATION FOR SCRAPPING MAY NOT BE MADE WITH THIS OPERATING LICENCE.

-----

OP.8411099. (2) HENDRICKS ANDREW ARTHUR AA ID NO 8606285220089. (3) DISTRICT: WYNBERG. POSTAL ADDRESS: 5 LETABO ROAD, MANNENBERG, ATHLONE, 7764. (4) ADDITIONAL AUTHORITY, PERMIT NO. 506032/12 FROM HENDRICKS ANDREW ARTHUR AA (15 X PASSENGERS, DISTRICT: WYNBERG). (5) 1 X 15 PASSENGERS. (6) THE CONVEYANCE OF TAXI PASSENGERS. (7) AUTHORITY: Permit No. 506032/12 ADDITIONAL AUTHORITY MINIBUS TAXI-TYPE SERVICE

**477 MANENBERG - CLAREMONT** 

\_\_\_\_\_

FROM TAXI RANK AT THE DOWNS MANENBERG, INTO THE DOWNS ROAD, INTO MANENBERG AVENUE, LEFT INTO RUIMTE ROAD, LEFT INTO ORION ROAD, RIGHT INTO TURFHALL ROAD, RIGHT INTO PRINCE ARTHUR ROAD, LEFT INTO LANSDOWNE ROAD WHICH BECOMES STANHOPE ROAD, RIGHT INTO STATION ROAD TO TAXI RANK AT CLAREMONT RAILWAY STATION CLAREMONT AND RETURN ALONG THE SAME ROUTE. 531 MANENBERG - MOWBRAY

FROM THE TAXI RANK AT NYANGA JUNCTION MANENBERG, RIGHT INTO MANENBERG AVENUE, LEFT INTO RUIMTE AVENUE, RIGHT INTO JORDAN STREET, LEFT INTO DUINEFONTEIN ROAD, ALONG DUINEFONTEIN ROAD, LEFT INTO KLIPFONTEIN ROAD, ALONG KLIPFONTEIN ROAD, WHICH BECOMES DURBAN ROAD TO MOWBRAY TAXI RANK MOWBRAY AND RETURN ALONG THE SAME ROUTE SUBJECT TO THE CONDITION THAT NO PASSENGERS ARE PICKED UP AT MOWBRAY. 224 MANENBERG - CAPE TOWN

FROM THE TAXI RANK AT THE DOWNS MANENBERG, INTO THE DOWNS ROAD, INTO MANENBERG AVENUE, ALONG MANENBERG AVENUE, LEFT INTO RUIMTE AVENUE, RIGHT INTO JORDAN STREET, LEFT INTO DUINEFONTEIN STREET, ALONG DUINEFONTEIN STREET, LEFT INTO KLIPFONTEIN ROAD, ALONG KLIPFONTEIN ROAD WHICH BECOMES DURBAN ROAD, MOWBRAY, RIGHT INTO MAIN ROAD WHICH BECOMES VICTORIA ROAD, WHICH BECOMES SIR LOWRY ROAD, RIGHT INTO OSWALD PIROW ROAD, LEFT INTO TOP DECK CAPE TOWN RAILWAY STATION AND RETURN ALONG THE SAME ROUTE. A89 MANENBERG - CAPE TOWN

FROM TAXI RANK AT THE DOWNS MANENBERG, INTO THE DOWNS ROAD, INTO MANENBERG AVENUE, ALONG MANENBERG AVENUE, LEFT INTO RUIMTE AVENUE, RIGHT INTO JORDAN STREET, LEFT INTO DUINEFONTEIN STREET, ALONG DUINEFONTEIN STREET, LEFT ONTO N2, ALONG N2 WHICH BECOMES SETTLERS WAY, ALONG SETTLERS WAY INTO EASTERN BOULEVARD, ALONG EASTERN BOULEVARD, LEFT INTO OSWALD PIROW STREET, RIGHT INTO TOP DECK CAPE TOWN RAILWAY STATION CAPE TOWN AND RETURN ALONG THE SAME ROUTE SUBJECT TO THE CONDITION THAT NO PASSENGERS ARE PICKED-UP AT TOP DECK CAPE TOWN RAILWAY STATION CAPE TOWN.

OP.8411114. (2) GEORGE ALIVA A ID NO 6711245408089. (3) DISTRICT: GEORGE. POSTAL ADDRESS: 10 JAKARANDA STREET, CAMPHERSDRIFT, GEORGE, 6510. (4) NEW APPLICATION. (5) 1 X 23 PASSENGERS. (6) THE CONVEYANCE OF OTHER. (7) AUTHORITY: CHARTER SERVICE

FROM PLACE OF BUSINESS SITUATED IN GEORGE TO POINTS WITHIN THE REPUBLIC OF SOUTH AFRICA AND RETURN.

OP.8411116. (2) HEATHCOTE EDWARD JOHN EJ ID NO 6410105062082. (3) DISTRICT: GEORGE. POSTAL ADDRESS: 03 KAMEELDORING SINGEL, HEATHERPARK, GEORGE, 6510. (4) NEW APPLICATION. (5) 1 X 23 PASSENGERS. (6) THE CONVEYANCE OF OTHER. (7) AUTHORITY: CHARTER SERVICE

FROM PLACE OF BUSINESS SITUATED AT GEORGE TO POINTS WITHIN THE REPUBLIC OF SOUTH AFRICA AND RETURN.

OP.8411121. (2) FONKOLI CLOTHING RETAIL FC ID NO 201108021523. (3) DISTRICT: PAARL. POSTAL ADDRESS: 181 LADY GREY STREET, PAARL, PAARL, 7646. (4) NEW APPLICATION. (5) 1 X 6 PASSENGERS. (6) THE CONVEYANCE OF OTHER. (7) AUTHORITY:

OP.8411126. (2) JACOBS KAREL CORNEELS KC KC ID NO 7306155127081. (3) DISTRIK: VREDENDAL. POSADRES: 1254 JAKARANDA STREET, LUTZVILLE, 8165. (4) VERANDERING VAN BESONDERHEDE, PERMIT NO. 1618849/12 VAN JACOBS KAREL CORNEELS KC KC (22 X PASSASIERS, DISTRIK: VREDENDAL). (5) 1 X 22 PASSASIERS. (6) DIE VERVOER VAN TAXI PASSASIERS. (7) MAGTIGING:

Permit No. 1618849/12 ADDITIONAL AUTHORITY

SCHOLAR SERVICE

-----

THE CONVEYANCE OF LEARNERS FROM THEIR RESIDENCES IN LUTZVILLE, KOEKENAAP AND EBENHAESER TO THEIR SCHOOL NAMELY WEST COAST COLLEGE IN VREDENDAL AND RETURN. TIMETABLE MORNINGS: 07H00 - 07H30 AFTERNOONS: 15H00 - 15H30 ADDITIONAL AUTHORITY MINIBUS **Z88 LUTZVILLE - DORINGBAAI** VANAF LUTZVILLE TAXI STAANPLEK, DRAAI LINKS IN VERKEERSTRAAT, REGS IN STASIEWEG IN DIE R362 NA LUTZVILLE - WES, NA EBERHAESER NA PAPENDORP, NA STRANDFONTEIN, NA DORINGBAAI EN WEER TERUG OP DIESELFDE ROETE. **Z89 LUTZVILLE - SPRINGBOK** VANAF LUTZVILLE TAXI STAANPLEK, DRAAI LINKS IN VERKEERSTRAAT, REGS IN STASIEWEG, DRAAI REGS IN DIE R363 NA VREDENDAL TAXI STAANPLEK, NA DIE R27, OP DIE R27 NA KLAWER, LINKS OP DIE N7 NA VANRHYNSDORP, REGS NA NUWERUS, BITTERFONTEIN, NA GARIES, NA KAMMIESKROON, NA SPRINGBOK EN WEER TERUG OP DIESELFDE ROETE. F34 LUTZVILLE - BRAND SE BAAI VANAF STAANPLEK TE LUTZVILLE POSKANTOOR LUTZVILLE, LINKS IN MATSIKAMASTRAAT, REGS IN STASIEWEG, LINKS IN R363, LANGS R363 VERBY KOEKENAAP NA BRAND SE BAAI EN TERUG OOR DIESELFDE ROETE. CHARTER SERVICE FROM PLACE OF BUSINESS SITUATED AT 1254 JAKARANDA STREET, LUTZVILLE TO POINTS WITHIN THE MATZIKAMA AREA AND THE REPUBLIC OF SOUTH AFRICA AND RETURN. OP.8411127. (2) ENGELBRECHT MARK ANDREW MA ID NO 6609135267088. (3) DISTRICT: TULBAGH. POSTAL ADDRESS: 9 ORANGE STREET, WOLSELEY, 6830. (4) NEW APPLICATION. (5) 1 X 16 PASSENGERS. (6) THE CONVEYANCE OF OTHER. (7) AUTHORITY: CHARTER SERVICE FROM THE HOLDER'S PLACE OF BUSINESS SITUATED AT NO. 9 ORANJE STREET, WOLSELEY TO POINTS WITHIN THE REPUBLIC OF SOUTH AFRICA AND RETURN. STAFF SERVICE THE CONVEYANCE OF STAFF FROM RESIDENCES IN GOUDA, WOLSELEY AND TULBAGH TO THEIR PLACE OF WORK AT RHODES FOOD GROUP AND RETURN AS PER TIMETABLE. TIMETABLE: SHIFT 1: 06H00 TO 14H00 SHIFT 2: 14H00 TO 22H00 SHIFT 3: 22H00 TO 06H00 OP.8411128. (2) ENGELBRECHT MARK ANDREW MA ID NO 6609135267088. (3) DISTRICT: TULBAGH. POSTAL ADDRESS: 9 ORANGE STREET, WOLSELEY, 6830. (4) NEW APP (LATE RENEWAL). (5) 1 X 15 PASSENGERS. (6) THE CONVEYANCE OF OTHER. (7) AUTHORITY: CHARTER SERVICE FROM THE HOLDER'S PLACE OF BUSINESS SITUATED AT NO. 9 ORANJE STREET. WOLSELEY TO POINTS WITHIN THE REPUBLIC OF SOUTH AFRICA AND RETURN. STAFF SERVICE THE CONVEYANCE OF STAFF FROM RESIDENCES IN GOUDA, WOLSELEY AND TULBAGH TO THEIR PLACE OF WORK AT RHODES FOOD GROUP AND RETURN AS PER TIMETABLE. TIMETABLE: SHIFT 1: 06H00 TO 14H00 SHIFT 2: 14H00 TO 22H00

SHIFT 3: 22H00 TO 06H00

OP.8411130. (2) TSHISA ZUKISA Z ID NO 8307276457083. (3) DISTRICT: KUILSRIVIER. POSTAL ADDRESS: 77 BABA STREET, EXT 4, MFULENI, 7100. (4) ADDITIONAL AUTHORITY, PERMIT NO. 1814517/6 FROM TSHISA ZUKISA Z (15 X PASSENGERS, DISTRICT: KUILSRIVIER). (5) 1 X 15 PASSENGERS. (6) THE CONVEYANCE OF TAXI PASSENGERS. (7) AUTHORITY:

Permit No. 1814517/6 ADDITIONAL AUTHORITY

MINIBUS TAXI-TYPE SERVICE

Q78 MFULENI - IDUTYWA

\_\_\_\_\_

FROM MFULENI TAXI RANK IN MAIN ROAD LEFT INTO EERSTERIVER WAY LEFT INTO ROTTERDAM ROAD LEFT INTO MIDDLE ROAD RIGHT ONTO R300 ONTO N1 ALONG INTO BEAUFORT WEST RIGHT ONTO R61, COFIMVABA TURN RIGHT TO TSOMO, MGQAMAKWE, BUTTERWORTH, IDUTYWA AND RETURN ALONG THE SAME ROUTE. P95 MFULENI - GATYANA

FROM MFULENI TAXI RANK IN EERSTE RIVER THEN LEFT INTO HINDLE ROAD RIGHT ONTO R300 ONTO N1 ALONG GRAAFF REINET, CRADOCK, TARKASTAD, QUEENSTOWN PASS THROUGH TURN LEFT OVER THE BRIDGE INTO COFIMVABA RIGHT INTO TSOMO ALONG NGQAMAKHWE, NDABKAZI, GCUMA, IDUTYWA UNTIL GATYANA AND RETURN TO THE SAME PLACE.

**D89 MFULENI - EAST LONDON** 

FROM TAXI RANK IN MAIN ROAD MFULENI, INTO MAIN ROAD, LEFT INTO EERSTE RIVER WAY, LEFT INTO ROTTERDAM ROAD, LEFT INTO HINDLE ROAD, RIGHT ONTO R300, ONTO N1, ALONG N1 TO BEAUFORT WEST, RIGHT INTO R61, ALONG R61 TO EAST LONDON AND RETURN ALONG THE SAME ROUTE. E57 MFULENI - PORT ELIZABETH

\_\_\_\_\_

FROM TAXI RANK IN MFULENI, INTO MAIN ROAD, RIGHT INTO EERSTE RIVER WAY, LEFT ONTO N2, ALONG N2 TO PORT ELIZABETH, LEFT INTO IBHAYI, OVER UITENHAGE ROAD, INTO NTSHEKISA ROAD, LEFT INTO NORBONGO ROAD TO TAXI RANK AT NJOLI SQUARE PORT ELIZABETH AND RETURN ALONG THE SAME ROUTE. E56 MFULENI - MACLEAR

FROM TAXI RANK IN MFULENI, INTO MAIN ROAD, LEFT INTO EERSTE RIVER WAY, LEFT INTO ROTTERDAM ROAD, LEFT INTO HINDLE ROAD, RIGHT ONTO R300, ONTO N1, ALONG N1 TO HANOVER, RIGHT INTO R56, ALONG R56 TO TAXI RANK IN MACLEAR AND RETURN ALONG THE SAME ROUTE. E55 MFULENI - UMTATA

ESS MFOLENI - OMTAT

FROM TAXI RANK IN MFULENI, INTO MAIN ROAD, LEFT INTO EERSTE RIVER WAY, LEFT INTO ROTTERDAM ROAD, LEFT INTO HINDLE ROAD, RIGHT ONTO R300, ONTO N1, ALONG N1 TO BEAUFORT WEST, RIGHT INTO R61, ALONG R61 TO UMTATA WHICH BECOMES MAIN ROAD UMTATA, TO TAXI RANK IN MAIN ROAD UMTATA AND RETURN ALONG THE SAME ROUTE.

T83 MFULENI - EAST LONDON

FROM MFULENI PUBLIC TRANSPORT INTERCHANGE, SITUATED C/O MFULENI MAIN ROAD AND NQUBELANI ROAD, RIGHT INTO MFULENI MAIN ROAD, LEFT INTO EERSTE RIVER WAY, LEFT INTO FAURE - KLIPFONTEIN ROAD, LEFT INTO HINDLE ROAD, RIGHT ONTO THE R300, ONTO THE N1 PROCEED ALONG THE N1 TO BEAUFORT WEST, RIGHT INTO R61 TOWARDS GRAAFF - REINET, TURN RIGHT INTO PORT ELIZABETH, THROUGH JANSENVILLE, SOMERSET EAST, ADELAIDE, ALICE, FORT BEAUFORT, MADALA, KING WILLIAMS TOWN, BISHO, MDANTSHANE, EAST LONDON AND RETURN ALONG THE SAME ROUTE.

**T84 MFULENI - WILLOWVALE** 

\_\_\_\_\_

FROM MFULENI PUBLIC TRANSPORT INTERCHANGE, SITUATED C/O MFULENI MAIN ROAD AND NQUBELANI ROAD, RIGHT INTO MFULENI MAIN ROAD, LEFT INTO EERSTE RIVER WAY, LEFT INTO FAURE - KLIPFONTEIN ROAD,LEFT INTO HINDLE ROAD, RIGHT ONTO THE R300, ONTO THE N1 PROCEED ALONG THE N1 TO BEAUFORT WEST, RIGHT INTO R61 COFIMVABA, TURN RIGHT INTO TSOMO, NGQAMAKWE, BUTTERWORTH, IDUTYWA, TURN RIGHT R410 GATYANE, SHUNSHINE RAND WILLOWVALE AND RETURN. M56 MFULENI - TSOLO FROM MFULENI VIA PAARL, WORCESTER, TOUWSRIVER, LAINGSBURG, LEEU-GAMKA, BEAUFORT-WEST, THREE SISTERS, RICHMOND, MIDDLEBURG, STEYNSBURG, MOLTENO, DORDRECHT, INDWE, ELLIOT, MACLEAR TO REPUBLIC OF SOUTH AFRICAS/TRANSKEI BORDER AT TSOLO AND RETURN: SUBJECT TO THE CONDITION THAT NO PERSONS MAY BE PICKED UP ON THE FORWARD JOURNEY AFTER LEAVING MFULENI AND ON THE RETURN JOURNEY NO PERSONS MAY BE SET DOWN BEFORE REACHING MFULENI. N54 GREAT-BRAK RIVER - BEAUFORT WEST FROM GREEN HAVENUEN BUSSTOP IN MAY SEARLE STREET LEFT IN LONG STREET INTO STATION ROAD LEFT R102, LEFT TR101 TO BLANCO PROCEED OVER OUTENIQUA PASS LEFT TO OUDTSHOORN, LEFT TO OUDTSHOORN INTO LANGENHOVEN ROAD RIGHT IN BARON VAN RHEEDER STREET, TRAFFIC LIGHT STRAIGHT TO R62 RIGHT IN N1, STRAIGHT IN DONKIN STREET TO TAXI RANK AT DONKIN STREET BEAUFORT WEST AND BACK SUBJECT TO THE CONDITION THAT NO PASSENGERS ARE PICKED UP OR DROPPED OFF AFTER LEAVING GREAT-BRAK RIVER AND NO PASSENGERS PICKED UP OR DROPPED OFF ON THE RETURN OP.8411131. (2) QWAYI MBONGENI M ID NO 7202205797082. (3) DISTRICT: STRAND. POSTAL ADDRESS: 30610 MAGQÀŹA STREET ASANDA VILLAGE, 7104. (4) NEW ÀPPLICATION. (5) 1 X 15 PASSENGERS. (6) THE CONVEYANCE OF OTHER. (7) AUTHORITY: CHARTER SERVICE FROM A PLACE OF BUSINESS SITUATED AT 30610 MAGQAZA STREET, ASANDA VILLAGE, STRAND, 7140 TO POINTS WITHIN THE REPUBLIC OF SOUTH AFRICA AND RETURN. SCHOLAR SERVICE THE CONVEYANCE OF LEARNERS FROM THEIR PLACE OF RESIDENCES IN LWANDLE, NOMZAMO, GREENFIELDS, ASANDA VILLAGE TO THEIR RESPECTIVE SCHOOL NAMELY ALTENA PRIMARY SCHOOL AND RETURN. TIME TABLE MORNINGS - 06H00-08H00 AFTERNOONS - 12H00-16H00 OP.8411132. (2) J AND Q ARENDSE CHARTER SERVICES ID NO 201702678007. (3) DISTRICT: WYNBERG. POSTAL ADDRESS: 1 FLINTDALE ROAD, SOUTH FIELD, 7800. (4) NEW APPLICATION. (5) 1 X 22 PASSENGERS. (6) THE CONVEYANCE OF OTHER. (7) AUTHORITY: ROUTE 1 SOUTH FIELD CAPE TOWN TO OUDTSHOORN FROM PLACE OF BUSINESS SITUATED AT ALUTDALE ROAD SOUTH FIELD RIGHT INTO DE WAAL ROAD, LEFT IN M5 THEN ONTO N1 ONTO GOODWOOD TO PICK UP SANDF PASSENGERS AT IKAPA FROM GOODWOOD, TOWNSAND STREET ONTO FRANS CONRADIE THEN RIGHT INTO JAKES GERWEL ONTO N1 HEADING FOR WORCESTER ONTO R60 TO MONTAGU THEN ONTO ROUTE 62 ONTO OUDTSHOORN TIME TABLE WEEK DAYS: 07:00 - 11:00 ARRIVAL TIME APPROXIMATELY: 16:00 - 17:00 **ROUTE 2** SOUTH FIELD CAPE TOWN TO OUDTSHOORN FROM FLINTDALE ROAD SOUTH FIELD RIGHT INTO DE WAAL ROAD, ONTO N2 ONTO GOODWOOD TO PICK UP SANDF PASSENGERS AT IKAPA FROM GOODWOOD TOWNSAND STREET LEFT INTO FRANS CONRADIE THEN LEFT INTO JAKES GERWEL ONTO THE N2 TO MOSSEL BAY THEN ONTO OUDTSHOORN VIA R328. TIME TABLE WEEK DAYS: 07:00 - 12:00 ARRIVAL TIME APPROXIMATELY: 16:00 - 18:00

OP.8411133. (2) DESTINATION RESTAURANTS ID NO 199800694807. (3) DISTRICT: SIMONSTAD. POSTAL ADDRESS: 1 REDHILL ROAD, CAPE OF GOOD HOPE NATURE RES, CAPE POINT, 7976. (4) NEW APPLICATION. (5) 1 X 22 PASSENGERS. (6) THE CONVEYANCE OF OTHER. (7) AUTHORITY:

# STAFF SERVICE

THE CONVEYANCE OF EMPLOYEES FROM THEIR PLACE OF PLACE OF RESIDENCE AT FISH HOEK TO THEIR PLACE OF EMPLOYMENT AT TWO OCEANS RESTAURANT, CAPE POINT NATIONAL PARK AND RETURN THE SAME ROUTE. TIME TABLE

MORNINGS - 07H30 - 10H45 AFTERNOONS - 16H00 - 17H45

OP.8411134. (2) DESTINATION RESTAURANTS ID NO 199800694807. (3) DISTRICT: SIMONSTAD. POSTAL ADDRESS: 1 REDHILL ROAD, CAPE OF GOOD HOPE NATURE RES, CAPE POINT, 7976. (4) NEW APPLICATION. (5) 1 X 22 PASSENGERS. (6) THE CONVEYANCE OF OTHER. (7) AUTHORITY: STAFF SERVICE

THE CONVEYANCE OF EMPLOYEES FROM THEIR PLACE OF PLACE OF RESIDENCE AT FISH HOEK TO THEIR PLACE OF EMPLOYMENT AT TWO OCEANS RESTAURANT, CAPE POINT NATIONAL PARK AND RETURN THE SAME ROUTE. TIME TABLE

MORNINGS - 07H30 - 08H45 AFTERNOONS - 16H30 - 17H45

OP.8411137. (2) ZENDA COLLIN C ID NO 8005076190181. (3) DISTRICT: WYNBERG. POSTAL ADDRESS: 5 ANTIPOLIS WAY, PLATTERKLOOF GLEN, GOODWOOD, 7460 C/O HUMAN RIGHTS CONSULTANCY D MILLER, POSTNET SUITE NO 156, PRIVATE BAG X103, N1 CITY, 7463. (4) NEW APPLICATION. (5) 1 X 4 PASSENGERS. (6) THE CONVEYANCE OF OTHER. (7) AUTHORITY: METERED TAXI SERVICE

FROM THE HOLDER'S PLACE OF BUSINESS SITUATED AT MJAYELI HOUSE, 217 ROSEMEAD AVENUE, WYNBERG, CAPE TOWN 8001 TO PLACES WITHIN A RADIUS OF 35 KILOMETRES AND RETURN. TARIFFS

START (FLAG FALL).....R15.00 RATE PER KILOMETRE.....R13.00 WAITING RATE PER HOUR.....R60.00

OP.8411138. (2) ZENDA COLLIN C ID NO 8005076190181. (3) DISTRICT: WYNBERG. POSTAL ADDRESS: 5 ANTIPOLIS WAY, PLATTERKLOOF GLEN, GOODWOOD, 7460 C/O HUMAN RIGHTS CONSULTANCY D MILLER, POSTNET SUITE NO 156, PRIVATE BAG X103, N1 CITY, 7463. (4) NEW APPLICATION. (5) 1 X 4 PASSENGERS. (6) THE CONVEYANCE OF OTHER. (7) AUTHORITY: METERED TAXI SERVICE

FROM THE HOLDER'S PLACE OF BUSINESS SITUATED AT MJAYELI HOUSE, 217 ROSEMEAD AVENUE, WYNBERG, CAPE TOWN 8001 TO PLACES WITHIN A RADIUS OF 35 KILOMETRES AND RETURN. TARIFFS

IANIFF

START (FLAG FALL).....R15.00 RATE PER KILOMETRE.....R13.00 WAITING RATE PER HOUR.....R60.00

OP.8411156. (2) MNYANZELI NKOSEKHAYA N ID NO 8404035887088. (3) DISTRICT: KUILSRIVIER. POSTAL ADDRESS: 28708 STOCK COURT, DELFT, 7100. (4) NEW APPLICATION. (5) 1 X 16 PASSENGERS. (6) THE CONVEYANCE OF OTHER. (7) AUTHORITY: SCHOLAR SERVICE

-----

THE CONVEYANCE OF LEARNERS FROM THEIR RESIDENCES SITUATED IN DELFT TO THEIR SCHOOL NAMELY BELHAR ISLAMIC PRIMARY SCHOOL AND RETURN. TIMETABLE

MORNINGS: 07H00 - 08H00 AFTERNOONS: 13H30 - 14H30 OP.8411157. (2) KHETHELO SOMIKAZI S ID NO 6901040549084. (3) DISTRICT: WYNBERG. POSTAL ADDRESS: 1548 PHASE 2 WAY, CROSS ROAD, NYANGA, 7756. (4) NEW APPLICATION. (5) 1 X 16 PASSENGERS. (6) THE CONVEYANCE OF OTHER. (7) AUTHORITY: SCHOLAR SERVICE THE CONVEYANCE OF LEARNERS FROM THEIR RESIDENCES IN NYANGA AND CROSS ROADS TO THEIR SCHOOL NAMELY SETTLERS HIGH SCHOOL AND RETURN. TIMETABLE MORNINGS: 07H00 - 08H00 AFTERNOONS: 13H00 - 14H30 OP.8411158. (2) MUGEBE MOSES M ID NO BN662143. (3) DISTRICT: CAPE TOWN. POSTAL ADDRESS: 101 ROCHESTER ROAD, OBSEVRVATORY, 8000. (4) NEW APPLICATION. (5) 1 X 5 PASSENGERS. (6) THE CONVEYANCE OF OTHER. (7) AUTHORITY: CHARTER SERVICE FROM PLACE OF BUSINESS SITUATED AT 101 ROCHESTER ROAD, OBSERVATORY TO POINTS WITHIN THE REPUBLIC OF SOUTH AFRICA AND RETURN. OP.8411160. (2) IBNOUF MOHAMED M ID NO 6209095304086. (3) DISTRICT: GOODWOOD. POSTAL ADDRESS: 1159TH AVENUE SQUARE, KENSINGTON, CAPE TOWN, 8001. (4) NEW APPLICATION. (5) 1 X 16 PASSENGERS. (6) THE CONVEYANCE OF OTHER. (7) AUTHORITY: SCHOLAR SERVICE THE CONVEYANCE OF LEARNERS FROM THEIR RESIDENCES SITUATED IN KENSINGTON TO THEIR SCHOOL NAMELY MAITLAND HIGH SCHOOL AND RETURN. TIMETABLE MORNINGS: 07H00 - 08H00 AFTERNOONS:13H30 - 14H45 OP.8411161. (2) NCUBE DANNY TSHEPO DT ID NO 8505136182086. (3) DISTRICT: WYNBERG. POSTAL ADDRESS: 302 PROTEA PLACE, CULM ROAD, PLUMSTEAD, 7800. (4) NEW APPLICATION. (5) 1 X 5 PASSENGERS. (6) THE CONVEYANCE OF OTHER. (7) AUTHORITY: METERED TAXI SERVICE FROM HOLDERS PLACE OF BUSINESS SITUATED AT 302 CULM ROAD, PLUMSTEAD TO PLACES WITHIN A RADIUS OF 35 KILOMETRES AND RETURN. OP.8411162. (2) NCUBE DANNY TSHEPO DT ID NO 8505136182086. (3) DISTRICT: WYNBERG. POSTAL ADDRESS: 302 PROTEA PLACE, CULM ROAD, PLUMSTEAD, 7800. (4) NEW APPLICATION. (5) 1 X 7 PASSENGERS. (6) THE CONVEYANCE OF OTHER. (7) AUTHORITY: METERED TAXI SERVICE FROM HOLDERS PLACE OF BUSINESS SITUATED AT 302 CULM ROAD, PLUMSTEAD TO PLACES WITHIN A RADIUS OF 35 KILOMETRES AND RETURN. OP.8411163. (2) GAFFLEY'S TRANSPORT (PTY)LTD ID NO 200302220107. (3) DISTRICT: CALEDON. POSTAL ADDRESS: P O BOX 145, GRABOUW, 7160. (4) ADDITIONAL AUTHORITY, PERMIT NO. 508791/5 FROM GAFFLEY'S TRANSPORT (PTY)LTD (22 X PASSENGERS, DISTRICT: CALEDON). (5) 1 X 22 PASSENGERS. (6) THE CONVEYANCE OF PERSONS ON A PARTICULAR BUS ROUTE. (7) AUTHORITY: Permit No. 508791/5 ADDITIONAL AUTHORITY SCHOLAR SERVICE THE CONVEYANCE OF LEARNERS FROM THEIR RESIDENCE IN GRABOUW TO THEIR SCHOOLS NAMELY LOCHNERSHOF PRIMARY SCHOOL, STRAND HIGH SCHOOL AND PAREL VALLEI HIGH SCHOOL AND RETURN ALONG THE SAME ROUTE. TIMETABLE MORNINGS: 06H00 - 08H00 AFTERNOONS: 12H00 - 16H00

OP.8411166. (2) TYHILI FIKILE WILLIAM FW ID NO 7309165973080. (3) DISTRICT: WYNBERG. POSTAL ADDRESS: 3254 STEVE BIKO STREET, SAMORA MICHELL, NYANGA, 7750. (4) NEW APPLICATION. (5) 1 X 6 PASSENGERS. (6) THE CONVEYANCE OF TAXI PASSENGERS. (7) AUTHORITY: MINIBUS TAXI TYPE OF SERVICE:

# S98 NYANGA - PHILLIPI STATION

FROM NYANGA STATION TAXI RANK (EASTERN SIDE) SITUATED OFF STATION ROAD,RIGHT INTO NY3, RIGHT INTO NY1 PROCEED STRAIGHT ALONG NY1,LEFT INTO NY3 WHICH BECOMES KOORNHOF STREET, WHICH BECOMES 3RD AVENUE, RIGHT INTO EMMS DRIVE, PROCEED STRAIGHT OVER LANSDOWNE ROAD STRAIGHT INTO AMSTERDAM STREET, PROCEED STRAIGHT ALONG AMSTERDAM STREET WHICH BECOMES INGULUBE STREET TO PHILLIPI STATION TAXI RANK AND RETURN ALONG THE SAME ROUTE. S99 NYANGA - LOWER CROSS ROADS

FROM NYANGA STATION TAXI RANK (EASTERN SIDE) SITUATED OFF STATION ROAD,RIGHT INTO NY3, RIGHT INTO NY1 PROCEED STRAIGHT ALONG NY1,LEFT INTO NY3 WHICH BECOMES KOORNHOF STREET, WHICH BECOMES 3RD AVENUE, RIGHT INTO EMMS DRIVE, PROCEED STRAIGHT OVER LANSDOWNE ROAD INTO AMSTERDAM STREET,LEFT INTO SHEFFIELD ROAD OR FROM EMMS DRIVE,LEFT INTO LANSDOWNE ROAD,RIGHT INTO NEW EISLEBEN ROAD,RIGHT INTO SHEFFIELD ROAD PROCEED ALONG SHEFFIELD ROAD,RIGHT INTO STOCK ROAD PROCEED ALONG SHEFFIELD ROAD,RIGHT INTO STOCK ROAD,LEFT INTO MARKET STREET,LEFT INTO NTLOYIYA STREET,RIGHT INTO NGQWANGI STREET,WHICH BECOMES UMYEZO DRIVE,LEFT INTO LUZUKO DRIVE,LEFT INTO LANSDOWNE ROAD,LEFT INTO SHEFFIELD ROAD,RIGHT STOCK ROAD ,LEFT INTO LANSDOWNE ROAD,RIGHT INTO NY72,LEFT NY75, RIGHT INTO NY1 PROCEED ALONG NY1 ,LEFT NY3 PROCEED ALONG NY3 TO NYANGA STATION TAXI RANK(EASTERN SIDE). T01 NYANGA STATION VIA PHILLIPI - HEIDEVELD

FROM NYANGA STATION TAXI RANK (EASTERN SIDE) SITUATED OFF STATION ROAD,RIGHT INTO NY3, RIGHT INTO NY1 PROCEED STRAIGHT ALONG NY1,LEFT INTO NY3 WHICH BECOMES KOORNHOF STREET, WHICH BECOMES 3RD AVENUE, RIGHT INTO EMMS DRIVE, PROCEED STRAIGHT OVER LANSDOWNE ROAD INTO AMSTERDAM STREET, WHICH BECOMES INGULUBE STREET TO PHILLIPI STATION TAXI RANK,LEFT INTO NQWEBESA STREET,LEFT INTO SINGOLAMTHI STREET,LEFT SHEFFIELD STREET,LEFT LANSDOWNE STREET,RIGHT INTO NY72,LEFT NY75 RIGHT INTO NY1 PROCEED ALONG NY1,LEFT INTO NY109 TO HEIDEVELD STATION(PICK UP AND DROP OFF ONLY) LEFT INTO NY109,RIGHT INTO NY1 PROCEED ALONG NY1,RIGHT INTO NY3 TO NYANGA STATION TAXI RANK (EASTERN SIDE). T02 NYANGA BOYSTOWN. CROSS POADS

T02 NYANGA - BOYSTOWN - CROSS ROADS

FROM NYANGA STATION TAXI RANK (EASTERN SIDE) SITUATED OFF STATION ROAD,RIGHT INTO NY3 PROCEED STRAIGHT ALONG NY3 WHICH BECOMES TERMINUS ROAD,WHICH BECOMES SITHANDATU AVENUE,LEFT INTO NEW EISLEBEN ROAD,RIGHT INTO MILLER STREET,RIGHT INTO KLIPFONTEIN EXTENTION ROAD OR SITHANDATU AVENUE STRAIGHT OVER NEW EISLEBEN ROAD INTO STULO STREET,LEFT INTO JOYCE NDINISA STREET,LEFT INTO KLIPFONTEIN EXTENTION ROAD,RIGHT INTO BOYSTOWN LOCATION,LEFT INTO KLIPFONTEIN EXTENTION ROAD,RIGHT INTO GWAYI STREET PROCEED ALONG GWAYI STREET,RIGHT INTO TONY YENGENI STREET,LEFT INTO STULO STREET,PROCEED STRAIGHT OVER NEW EISLEBEN ROAD INTO SITHANDATU AVENUE,LEFT INTO EMMS DRIVE (PICK UP AND DROP OFF ONLY AT NYANGA CENTRAL MINIBUS TAXI TERMINUS) LEFT INTO 3RD AVENUE WHICH BECOMES KOORNHOF STREET. RIGHT INTO ELIJAH LOZA STREET,LEFT INTO NY3 PROCEED STRAIGHT ALONG NY3 TO NYANGA STATION TAXI RANK (EASTERN SIDE).

OP.8411170. (2) MOTORCOACH CAPE TOWN ID NO 201001456223. (3) DISTRICT: WYNBERG. POSTAL ADDRESS: 23 STUART ROAD, RONDEBOSCH, 7700. (4) NEW APPLICATION. (5) 1 X 16 PASSENGERS. (6) THE CONVEYANCE OF OTHER. (7) AUTHORITY: STAFF SERVICE

THE CONVEYANCE OF STAFF FROM THEIR RESIDENCES SITUATED IN KHAYELITSHA, GUGULETHU, DU NOON, PHILIPPI, BLOEKOMBOS AND CLAREMONT TO THEIR WORKPLACE AT THE TWELVE APOSTELS HOTEL AND SPA AND RETURN ALONG THE SAME ROUTE. TIMETABLE

DEPARTURE TIME FROM CBD: 05H35 - ARRIVAL TIME AT HOTEL: 05H50 DEPARTURE TIME FROM CBD: 06H35 - ARRIVAL TIME AT HOTEL: 06H50 DEPARTURE TIME FROM CBD: 07H35 - ARRIVAL TIME AT HOTEL: 07H50 DEPARTURE TIME FROM CBD: 08H35 - ARRIVAL TIME AT HOTEL: 08H50 DEPARTURE TIME FROM CBD: 11H35 - ARRIVAL TIME AT HOTEL: 11H50 DEPARTURE TIME FROM CBD: 13H35 - ARRIVAL TIME AT HOTEL: 13H50 DEPARTURE TIME FROM CBD: 14H35 - ARRIVAL TIME AT HOTEL: 14H50 SHUTTLE HOTEL TO CBD DEPARTURE TIME FROM HOTEL: 08H15 - ARRIVAL TIME IN CBD: 08H30 DEPARTURE TIME FROM HOTEL: 14H15 - ARRIVAL TIME IN CBD: 14H30 DEPARTURE TIME FROM HOTEL: 15H15 - ARRIVAL TIME IN CBD: 15H30 DEPARTURE TIME FROM HOTEL: 16H15 - ARRIVAL TIME IN CBD: 16H30 DEPARTURE TIME FROM HOTEL: 17H15 - ARRIVAL TIME IN CBD: 17H30 DEPARTURE TIME FROM HOTEL: 18H15 - ARRIVAL TIME IN CBD: 18H30 TRANSPORT HOME TO HOTEL STAFF TO BE AVAILABLE FROM HOME PICK UP FROM FOR HOTEL ARRIVAL AT 05H50 STAFF TO BE AVAILABLE FROM HOME PICK UP FROM 20H30 FRO HOTEL ARRIVAL AT 22H50 TRANSPORT HOTEL TO HOME **DEPARTURE TIME FROM HOTEL: 21H15** DEPARTURE TIME FROM HOTEL: 23H30 DEPARTURE TIME FROM HOTEL: WHEN LAST PERSON IS OFF DUTY IN EARLY HOURS OF MORNING OP.8411172. (2) SYCE TRANSPORT (PTY) LTD ID NO 201831485307. (3) DISTRICT: WYNBERG. POSTAL ADDRESS: 36 ÓBERON STREET, EAST RIDGE, MITCHELLS PLAIN, 7785. (4) NEW APPLICATION. (5) 1 X 16 PASSENGERS. (6) THE CONVEYANCE OF OTHER. (7) AUTHORITY: CHARTER SERVICE FROM PLACE OF BUSINESS SITUATED AT 36 CHERON STREET, EASTRIDGE, MITCHELLS PLAIN TO POINTS WITHIN THE REPUBLIC OF SOUTH AFRICA AND RETURN. STAFF SERVICE THE CONVEYANCE OF STAFF FROM THEIR RESIDENCES SITUATED IN OTTERY, SAMORA MACHEL, CAPRICORN, STEENBERG TO THEIR PLACE OF EMPLOYMENT TAZZ LINEN AND TOWELS IN RETREAT AND RETURN. TIMETABLE MORNINGS: 07H00 - 08H30 AFTERNOONS: 16H30 - 18H00 MONDAYS TO FRIDAYS BETWEEN 09H00 - 16H30 SATURDAYS FROM 09H00 - 13H00 OP.8411173. (2) GAMALDIEN CASSIEM C ID NO 7507025188084. (3) DISTRICT: WYNBERG. POSTAL ADDRESS: 9 WATERCRESS LANE, ZEEKOEVLEI, GRASSY PARK, 7941. (4) NEW APPLICATION. (5) 1 X 5 PASSENGERS. (6) THE CONVEYANCE OF OTHER. (7) AUTHORITY: METERED TAXI SERVICE FROM HOLDERS PLACE OF BUSINESS SITUATED AT 9 WATERCRESS LANE, ZEEKOEIVLEI, GRASSY PARK TO POINTS WITHIN A RADIUS OF 35 KILOMETRES AND RETURN. OP.8411174. (2) SITU NTSIKELELO N ID NO 8407156020082. (3) DISTRICT: CALEDON. POSTAL ADDRESS: B 205 MAKOPANE STREET, BERVERL HILLS, GRABOUW, 7160. (4) NEW APPLICATION. (5) 1 X 15 PASSENGERS. (6) THE CONVEYANCE OF OTHER. (7) AUTHORITY: SCHOLAR SERVICE THE CONVEYANCE OF LEARNERS FROM THEIR RESIDENCES SITUATED IN GRABOUW TO THEIR SCHOOL NAMELY UMYEZO WAMA APILE PRIMARY SCHOOL AND RETURN. TIMETABLE MORNINGS: 06H00 - 08H00 AFTERNOONS: 12H00 - 16H00 OP.8411176. (2) MQHAKAZA MABOYISANA M M ID NO 7112245720087. (3) DISTRICT: HERMANUS. POSTAL ADDRESS: BOX 783 THEMBELIHLE, STANFORD, HERMANUS, 7210. (4) NEW APPLICATION. (5) 1 X 22 PASSENGERS. (6) THE CONVEYANCE OF OTHER. (7) AUTHORITY:

CHARTER SERVICE

FROM PLACE OF BUSINESS SITUATED AT 1622 COMPACTA STREET, STANFORD TO POINTS WITHIN THE REPUBLIC OF SOUTH AFRICA AND RETURN. SCHOLAR SERVICE THE CONVEYANCE OF LEARNERS FROM THEIR RESIDENCES IN ZWELIHLE, MOUNT PLEASANT, SANDBAY AND HERMANUS TO THEIR SCHOOL NAMELY GANSBAAI ACADEMIA AND RETURN. TIMETABLE MORNINGS: 06H45 - 08H00 AFTERNOONS: 14H30 - 16H30 OP.8411178. (2) MATYATYA WALLACE W ID NO BN959193. (3) DISTRICT: BELLVILLE. POSTAL ADDRESS: 4 VAN EEDEN HOF COMPLEX, LOUIS TRITCHARD STREET, PAROW, CAPE TOWN, 8001. (4) NEW APPLICATION. (5) 1 X 7 PASSENGERS. (6) THE CONVEYANCE OF OTHER. (7) AUTHORITY: METERED TAXI SERVICE FROM THE HOLDER'S BASE SITUATED AT NO. 4 VAN EEDEN HOF COMPLEX, LOUIS TRICHARDT STREET, PAROW TO POINTS WITHIN A 35 KILOMETRE RADIUS AND RETURN. TARIFF INFORMATION: FLAG FALL : R15.00 RATE PER KILOMETRE : R13.00 WAITING TIME PER HOUR : R60.00 OP.8411181. (2) MBEKWA MLUNGISI M ID NO 6508045823081. (3) DISTRICT: PAARL. POSTAL ADDRESS: 9 PANSY STRAAT, PAARL, 7646. (4) NEW APPLICATION. (5) 1 X 7 PASSENGERS. (6) THE CONVEYANCE OF OTHER. (7) AUTHORITY: SCHOLAR SERVICE THE CONVEYANCE OF LEARNERS FROM THEIR PLACE OF RESIDENCES SITUATED IN MBEKWENI, PAARL AND PAARL EAST TO THEIR RESPECTIVE SCHOOLS NAMELY CHARLESTON HILL SECONDARY AND NEW ORLEANS PRIMARY SCHOOL AND RETURN ALONG THE SAME ROUTE. TIME TABLE MORNINGS: 06H00-08H00 AFTERNOONS: 14H00-16H00 CHARTER SERVICE FROM HOLDER'S PLACE OF BUSINESS SITUATED AT 9 PANSY STREET PAARL TO POINTS WITHIN THE REPUBLIC OF SOUTH AFRICA AND RETURN ALONG THE SAME ROUTE. OP.8411189. (2) LUSINDISO NTANGA L ID NO 8809106314087. (3) DISTRICT: MALMESBURY. POSTAL ADDRESS: 6315 HIBUSKUS STREET, ILINGETHU, MALMESBURY, 7300. (4) NEW APPLICATION. (5) 1 X 7 PASSENGERS. (6) THE CONVEYANCE OF OTHER. (7) AUTHORITY: CHARTER SERVICE FROM PLACE OF BUSINESS SITUATED AT 6315 HIBISKUS STREET, MALMESBURY TO POINTS WITHIN THE REPUBLIC OF SOUTH AFRICA AND RETURN. OP.8411190. (2) R.S CHAUFFEUR SERVICES CC ID NO 200723399423. (3) DISTRICT: BELLVILLE. POSTAL ADDRESS: 23 TOBRUKLINK, STRANDFONTEIN, 7798. (4) NEW APPLICATION. (5) 1 X 3 PASSENGERS. (6) THE CONVEYANCE OF OTHER. (7) AUTHORITY: CHARTER SERVICE FROM THE HOLDER'S PLACE OF BUSINESS SITUATED AT NO. 22 10TH AVENUE, RAVENSMEAD, CAPE TOWN TO POINTS WITHIN THE REPUBLIC OF SOUTH AFRICA AND RETURN.

OP.8411191. (2) R.S CHAUFFEUR SERVICES CC ID NO 200723399423. (3) DISTRICT: BELLVILLE. POSTAL ADDRESS: 23 TOBRUKLINK, STRANDFONTEIN, 7798. (4) NEW APPLICATION. (5) 1 X 13 PASSENGERS. (6) THE CONVEYANCE OF OTHER. (7) AUTHORITY: CHARTER SERVICE

This gazette is also available free online at www.gpwonline.co.za

FROM THE HOLDER'S PLACE OF BUSINESS SITUATED AT NO. 22 10TH AVENUE, RAVENSMEAD, CAPE TOWN TO POINTS WITHIN THE REPUBLIC OF SOUTH AFRICA AND RETURN. OP.8411192. (2) R.S CHAUFFEUR SERVICES CC ID NO 200723399423. (3) DISTRICT: BELLVILLE. POSTAL ADDRESS: 23 TOBRUKLINK, STRANDFONTEIN, 7798. (4) NEW APPLICATION. (5) 1 X 4 PASSENGERS. (6) THE CONVEYANCE OF OTHER. (7) AUTHORITY: CHARTER SERVICE FROM THE HOLDER'S PLACE OF BUSINESS SITUATED AT NO. 22 10TH AVENUE, RAVENSMEAD, CAPE TOWN TO POINTS WITHIN THE REPUBLIC OF SOUTH AFRICA AND RETURN. OP.8411193. (2) LIMETYENI (PTY) LTD ID NO 201427530207. (3) DISTRICT: GANYESA. POSTAL ADDRESS: 406 CONSTITUTIONAL STREET SCHI, CAPE TOWN, 8001. (4) NEW APPLICATION. (5) 1 X 16 PASSENGERS. (6) THE CONVEYANCE OF OTHER. (7) AUTHORITY: STAFF SERVICE THE CONVEYANCE OF STAFF FROM RESIDENCES SITUATED AT 1303 MARK HEIGHTS. WALLACEDENE STREET, GOODWOOD TO THEIR PLACE OF EMPLOYMENT AT DELOITTE AND RETURN AS PER TIMETABLE. TIMETABLE: MORNINGS: 07H00 TO 09H00 AFTERNOONS: 13H00 TO 17H00 OP.8411195. (2) VAN DALEN CARMENITA DC ID NO 8002070113087. (3) DISTRICT: WYNBERG. POSTAL ADDRESS: 10A ERICS WK, PARK WOOD, 7945. (4) NEW APPLICATION. (5) 1 X 15 PASSENGERS. (6) THE CONVEYANCE OF OTHER. (7) AUTHORITY: CHARTER SERVICE FROM THE HOLDER'S PLACE OF BUSINESS SITUATED AT 10A ERICS WK, PARKWOOD ESTATE, GRASSY PARK TO POINTS WITHIN THE REPUBLIC OF SOUTH AFRICA AND RETURN. SCHOLAR SERVICE FROM RESIDENCES IN OTTERY, KENILWORTH, GRASSY PARK, SOUTHFIELD AND PARKWOOD TO VOORTREKKER HIGH SCHOOL, HYDE PARK PRIMARY SCHOOL AND FAIRMOUNT SECONDARY SCHOOL AND RETURN AS PER TIMETABLE. TIMETABLE: MORNINGS: 06H00 TO 08H30 AFTERNOONS: 12H30 TO 17H30 OP.8411196. (2) VAN DALEN CARMENITA DC ID NO 8002070113087. (3) DISTRICT: WYNBERG. POSTAL ADDRESS: 10A ERICS WK, PARK WOOD, 7945. (4) NEW APPLICATION. (5) 1 X 15 PASSENGERS. (6) THE CONVEYANCE OF OTHER. (7) AUTHORITY: CHARTER SERVICE FROM THE HOLDER'S PLACE OF BUSINESS SITUATED AT 10A ERICS WK, PARKWOOD ESTATE, GRASSY PARK TO POINTS WITHIN THE REPUBLIC OF SOUTH AFRICA AND RETURN. SCHOLAR SERVICE FROM RESIDENCES IN OTTERY, KENILWORTH, GRASSY PARK, SOUTHFIELD AND PARKWOOD TO VOORTREKKER HIGH SCHOOL, HYDE PARK PRIMARY SCHOOL AND FAIRMOUNT SECONDARY SCHOOL AND RETURN AS PER TIMETABLE. TIMETABLE: MORNINGS: 06H00 TO 08H30 AFTERNOONS: 12H30 TO 17H30 OP.8411197. (2) NTSANGANI SANDILE BENEFIT SB ID NO 7311305656088. (3) DISTRICT: WYNBERG. POSTAL ADDRESS: 129 NY63, GUGULETHU, GUGULETHU, 7750. (4) NEW APP (LAPSED DECISION). (5) 1 X 16 PASSENGERS. (6) THE CONVEYANCE OF TAXI PASSENGERS. (7) AUTHORITY:

D90 LANGA - NYANGA

FROM TAXI RANK AT WASHINGTON STREET LANGA, INTO WASHINGTON STREET, RIGHT INTO VANGUARD DRIVE, LEFT ONTO N2, ALONG N2, LEFT INTO MODDERDAM ROAD, RIGHT INTO VALHALLA DRIVE, INTO NY1, ALONG NY1, LEFT INTO NY3A, INTO KORNHOFF ROAD, LEFT INTO EMMS DRIVE, RIGHT INTO NYANGA TAXI RANK. A94 LANGA - NYANGA

FROM TAXI RANK IN LANGA, INTO WASHINGTON ROAD, RIGHT INTO VANGUARD DRIVE, LEFT ONTO N2, LEFT ONTO MODDERDAM ROAD, RIGHT INTO NY1, LEFT INTO NY3A, NY3A BECOMES KOORNHOF ROAD, LEFT INTO EMMS DRIVE TO TAXI RANK AT NYANGA AND RETURN ALONG THE SAME ROUTE. E4 LANGA - HARARI

\_\_\_\_\_

FROM TAXI RANK IN WASHINGTON STREET LANGA, INTO WASHINGTON STREET, RIGHT INTO VANGUARD DRIVE, LEFT ONTO N2, ALONG N2, RIGHT INTO BORCHARDS QUARRY ROAD, LEFT INTO KLIPFONTEIN ROAD, INTO MAHOVE DRIVE, LEFT INTO LANSDOWNE ROAD, RIGHT INTO SWARTKLIP ROAD, LEFT INTO PAMA ROAD, RIGHT INTO MAKABENI ROAD, RIGHT INTO NCWADI CRESENT, LEFT INTO SPINE ROAD, LEFT INTO LWANDLE ROAD, RIGHT INTO MONDISI ROAD, TURN AROUND IN MONDISI ROAD, INTO LWANDLE ROAD, RIGHT INTO HLONELA STREET, RIGHT INTO FUNZA STREET, LEFT INTO NCUMO ROAD, LEFT INTO BUKWAYO ROAD HARARI AND RETURN ALONG THE SAME ROUTE. E5 LANGA - MAKHASA

FROM TAXI RANK IN WASHINGTON STREET LANGA, INTO WASHINGTON STREET, RIGHT INTO VANGUARD DRIVE, LEFT ONTO N2, ALONG N2, LEFT INTO OFF-RAMP TO MEW WAY, ALONG MEW WAY, INTO SWARTKLIP ROAD, LEFT INTO PAMA ROAD, LEFT INTO LANSDOWNE ROAD, ALONG LANSDOWNE ROAD, RIGHT INTO HLIKA ROAD, LEFT INTO SISULU ROAD MAKHASA AND RETURN ALONG THE SAME ROUTE. F19 LANGA - GUGULETU

FROM TAXI RANK IN WASHINGTON STREET LANGA, LEFT INTO WASHINGTON STREET, RIGHT INTO VANGUARD DRIVE, LEFT ONTO N2, ALONG N2, LEFT INTO MODDERDAM ROAD, RIGHT INTO VALHALLA DRIVE, INTO NY1, LEFT INTO NY3A, INTO KOORNHOF ROAD, LEFT INTO EMMS DRIVE TO TAXI RANK IN NYANGA AND RETURN ALONG THE SAME ROUTE.

420 LANGA - KHAYELITSHA

FROM TAXI RANK IN LANGA, RIGHT INTO WASHINGTON ROAD, RIGHT INTO VANGUARD DRIVE, LEFT INTO SETTLERS WAY FREE WAY, LEFT INTO BORCHARDS QUARRY ROAD, LEFT INTO NY108, LEFT INTO LANSDOWNE ROAD TO TAXI RANK AT KHAYELITSHA AND RETURN ALONG THE SAME ROUTE.

OP.8411202. (2) RUSI SIYABULELA WELCOME SW ID NO 7407295745087. (3) DISTRICT: PAARL. POSTAL ADDRESS: 29356 KELELA STREET, DROMMEDARIS, MBEKWENI, 7646. (4) NEW APPLICATION. (5) 1 X 15 PASSENGERS. (6) THE CONVEYANCE OF OTHER. (7) AUTHORITY: CHARTER SERVICE

-----

FROM THE HOLDER'S PLACE OF BUSINESS SITUATED AT NO. 29356 KELELA STREET, DROMEDARIS, MBEKWENI, PAARL TO POINTS WITHIN THE REPUBLIC OF SOUTH AFRICA AND RETURN. SCHOLAR SERVICE

FROM RESIDENCES IN NYANGA, GUGULETHU, LANGA, LOWER CROSROADS, DRIFTSANDS, KHAYELITSHA, PAARL AND MBEKWENI TO WEST COAST COLLEGE IN ATLANTIS AND LANGABUYA PRIMARY SCHOOL IN MBEKWENI AND RETURN AS PER TIMETABLE. TIMETABLE:

MORNINGS: 06H00 TO 07H50 AFTERNOONS: 14H30 TO 15H30 STAFF SERVICE

FROM RESIDENCES IN NYANGA, GUGULETHU AND LANGA TO VALHALLA PARK IN MONTANA TIMETABLE:

MORNINGS: 06H00 TO 08H00 AFTERNOONS: 12H00 TO 16H00 OP.8411206. (2) GONGOTA SISANDA ZIZIPO SZ ID NO 8908290345087. (3) DISTRICT: KUILSRIVIER. POSTAL ADDRESS: 98 LEIDEN AVENUE, DELFT, 7100. (4) NEW APPLICATION. (5) 1 X 16 PASSENGERS. (6) THE CONVEYANCE OF OTHER. (7) AUTHORITY: SCHOLAR SERVICE THE CONVEYANCE OF LEARNERS FROM RESIDENCES IN DELFT TO SYMPHONY PRIMARY SCHOOL. OP.8411207. (2) MOERATS DELUXE TRAVEL ID NO 200812626223. (3) DISTRICT: WYNBERG. POSTAL ADDRESS: 5 ENDEAVOUR ROAD, ATHLONE INDUSTRIA 2, ATHLONE INDUSTRIA 2, 7764. (4) NEW APP (LAPSED DECISION). (5) 1 X 45 PASSENGERS. (6) THE CONVEYANCE OF OTHER. (7) AUTHORITY: CHARTER SERVICE FROM PICK UP POINTS WITHIN A RADIUS OF 30 KILOMETRES FROM PLACE OF BUSINESS SITUATED AT ATHLONE INDUSTRIAL 2 TO POINTS IN THE REPUBLIC OF SOUTH AFRICA AND RETURN. OP.8411216. (2) PRUDENT FOOD(PTY)LTD ID NO 201640036807. (3) DISTRICT: CAPE TOWN. POSTAL ADDRESS: 38 NOTTINGHAM CLOSE PARKLANDS, 7441. (4) NEW APPLICATION. (5) 1 X 9 PASSENGERS. (6) THE CONVEYANCE OF OTHER. (7) AUTHORITY: CHARTER SERVICE FROM PLACE OF BUSINESS SITUATED AT 38 NOTTINGHAM CLOSE, PARKLANDS TO POINTS WITHIN THE REPUBLIC OF SOUTH AFRICA AND RETURN. OP.8411217. (2) STRYDOM MERRYL M ID NO 6905220170082. (3) DISTRIK: MALMESBURY. POSADRES: 14 LANTANA STREET, WESBANK, MALMESBURY, 7300. (4) NUWE AANSOEK. (5) 1 X 8 PASSASIERS. (6) DIE VERVOER VAN ANDER. (7) MAGTIGING: SCHOLAR SERVICE THE CONVEYANCE OF LEARNERS FROM THEIR RESIDENCES SITUATED IN WESBANK AND MALMESBURY TO THEIR SCHOOLS NAMELY LIEBENBERG PRIMARY SCHOOL, ST. THOMAS PRIMARY SCHOOL, SWARTLAND PRIMARY SCHOOL AND CHRISTIAN PRIVATE SCHOOL MALMESBURY AND RETURN. TIMETABLE MORNINGS: 06H00 - 08H00 AFTERNOONS: 12H00 - 17H00 OP.8411218. (2) STRYDOM MERRYL M ID NO 6905220170082. (3) DISTRIK: MALMESBURY. POSADRES: 14 LANTANA STREET, WESBANK, MALMESBURY, 7300. (4) VERANDERING VAN BESONDERHEDE, PERMIT NO. 1885065/0 VAN STRYDOM MERRYL M (6 X PASSASIERS, DISTRIK: MALMESBURY). (5) 1 X 6 PASSASIERS. (6) DIE VERVOER VAN ANDER. (7) MAGTIGING: Permit No. 1885065/0 ADDITIONAL AUTHORITY SCHOLAR SERVICE THE CONVEYANCE OF LEARNERS FROM THEIR RESIDENCES SITUATED IN WESBANK AND MALMESBURY TO THEIR SCHOOLS NAMELY LIEBENBERG PRIMARY SCHOOL, ST. THOMAS PRIMARY SCHOOL, SWARTLAND PRIMARY SCHOOL AND CHRISTIAN PRIVATE SCHOOL MALMESBURY AND RETURN. TIMETABLE MORNINGS: 06H00 - 08H00 AFTERNOONS: 12H00 - 17H00 OP.8411237. (2) MAKHUYANA TRYMORE T ID NO FN702832. (3) DISTRICT: CAPE TOWN. POSTAL ADDRESS: 9 NELSON ROAD, OBSERVATORY, OBSERVATORY, 7701. (4) NEW APPLICATION. (5) 1 X 5 PASSENGERS. (6) THE CONVEYANCE OF OTHER. (7) AUTHORITY: METERED TAXI SERVICE FROM HOLDERS PLACE OF BUSINESS SITUATED AT 9 NELSON ROAD, OBSERVATORY TO PLACES WITHIN A RADIUS OF 35 KILOMETRES AND RETURN. TARIFF

-----

FLAGFALL.....R15 RATE PER KILOMETRE.....R13 WAITING TIME PER HOUR .....R60

OP.8411240. (2) NTLOMBINI MKHANYISI M ID NO 7102145960081. (3) DISTRICT: WYNBERG. POSTAL ADDRESS: 16475 DYUSHU ROAD, NYANGA, 7750. (4) NEW APPLICATION. (5) 1 X 16 PASSENGERS. (6) THE CONVEYANCE OF TAXI PASSENGERS. (7) AUTHORITY: Q58 NYANGA - MITCHELLS PLAIN

FROM NYANGA JUNCTION TURN RIGHT INTO NY21, TURN RIGHT INTO NY 1, TURN LEFT INTO LANSDOWNE ROAD TURN RIGHT INTO EISLEBEN ROAD, TURN LEFT INTO WESPOORT ROAD, TURN INTO 3RD AVENUE, STRAIGHT INTO NORTHERN TERMINAL TAXI DESTINATION AND RETURN. Q37 NYANGA - VIA SAMORA MACHEL - MITCHELLS PLAIN

FROM NYANGA RANK, TURN INTO EMMS DRIVE, TURN RIGHT INTO LANSDOWNE ROAD, TURN LEFT INTO VANGUARD DRIVE, LEFT INTO OR TAMBO DRIVE, LEFT INTO HIGHLANDS DRIVE, RIGHT INTO EISLEBEN ROAD LEFT INTO WESPOORT ROAD, RIGHT INTO 3RD AVENUE, STRAIGHT INTO NOTHERN TERMINAL RANK AND RETURN. V50 NYANGA - GEORGE

FROM NYANGA CENTRAL MINIBUS TAXI TERMINUS SITUATED AT THE CORNER OF EMMS DRIVE, RIGHT INTO EMMS DRIVE, LEFT INTO TERMINUS ROAD, LEFT INTO GREAT DUTCH STREET, WHICH BECOMES NTLANGANO CRESCENT STRAIGHT INTO BORCHERDS QUARRY ROAD, RIGHT ONTO THE N2 PROCEED STRAIGHT ALONG THE N2 TO SWELLENDAM, HEIDELBERG, RIVERSDALE AND MOSSEL BAY TOWARDS GEORGE AND RETURN ALONG THE SAME ROUTE.

Q62 NYANGA - MITCHELLS PLAIN

FROM NYANGA RANK TURN RIGHT INTO EMMS DRIVE TURN LEFT INTO EISLEBEN ROAD, LEFT INTO WESPOORT ROAD, RIGHT 1ST AVENUE DESTINATION NORTHERN TERMINAL TAXI RANK AND RETURN BACK.

Q72 NYANGA- VIA LOWER CROSS ROADS - MITCHELLS PLAIN

FROM NYANGA TAXI RANK, TURN RIGHT INTO EMMS DRIVE, TURN LEFT INTO LANSDOWNE ROAD, TURN RIGHT INTO A Z BERMAN DRIVE, TURN LEFT INTO SYMPHONY WAY, TURN RIGHT INTO MONOLWANA DRIVE, TURN LEFT INTO THEKMANA ROAD, TURN RIGHT INTO NGQWANG ROAD, TURN LEFT INTO A Z BERMAN DRIVE, TURN RIGHT INTO 3RD AVENUE RIGHT INTO NORTHERN TERMINAL TAXI RANK AND RETURN BACK. Q73 NYANGA - VIA LOWER CROSS ROADS - MITCHELLS PLAIN

FROM NYANGA TAXI RANK TURN RIGHT INTO EMMS DRIVE AND JOIN NGCLUDE ROAD, TURN LEFT INTO SHEDFIELD ROAD, JOIN SYMPHONY WAY, TURN RIGHT INTO NONDLWANA DRIVE, TURN RIGHT INTO NTLOYIYA ROAD, RIGHT INTO NGQWANG DRIVE, TURN LEFT INTO A Z BERMAN DRIVE, TURN RIGHT INTO WESPOORT ROAD, TURN LEFT INTO 3RD AVENUE NORTHERN TERMINAL TAXI RANK DESTINATION AND RETURN. V54 NYANGA - BUTTERWORTH

FROM THE TAXI RANK IN NYANGA INTO SITHANDATHU AVENUE, LEFT INTO NTLANGANO CRESCENT INTO BORCHARDS QUARRY ROAD, RIGHT INTO SETTLERS WAY LEFT INTO N2, LEFT INTO R300 RIGHT INTO N1 ALONG N1 TO PAARL, WORCESTER, LAINGSBURG, PRINCE ALBERT, LEEU GAMKA, BEAUFORT WEST, ABERDEEN, GRAAFF-REINET, SOMERSET EAST, FORT BEAUFORT, ALICE, KING WILLIAMS TOWN, BISHO TO BUTTERWORTH AND RETURN ALONG THE SAME ROUTE. V79 NYANGA - EAST LONDON

VISINIANOA - LAST LONI

FROM NYANGA CENTRAL MINIBUS TAXI TERMINUS SITUATED AT THE CORNER OF EMMS DRIVE, RIGHT INTO EMMS DRIVE, LEFT INTO TERMINUS ROAD, LEFT INTO GREAT DUTCH STREET, WHICH BECOMES NTLANGANO CRESCENT STRAIGHT INTO BORCHERDS QUARRY ROAD, RIGHT ONTO THE N2 TURN LEFT INTO R300 PROCEED STRAIGHT ALONG THE R300, RIGHT ONTO N1 OFF-RAMP ONTO THE N1 TOWARDS PAARL, WORCESTER, ASHTON, SWELLENDAM, HEIDELBERG, GEORGE, KNYSNA, PLETTENBERG BAY,PORT ELIZABETH, PORT ALFRED TO EAST LONDON AND RETURN ALONG THE SAME ROUTE. V78 NYANGA - EAST LONDON

FROM NYANGA CENTRAL MINIBUS TAXI TERMINUS SITUATED AT THE CORNER OF EMMS DRIVE, RIGHT INTO EMMS DRIVE, LEFT INTO TERMINUS ROAD, LEFT INTO GREAT

DUTCH STREET, WHICH BECOMES NTLANGANO CRESCENT STRAIGHT INTO BORCHERDS QUARRY ROAD, RIGHT ONTO THE N2 PROCEED STRAIGHT ALONG THE N2 TO GRABOUW, CALEDON, SWELLENDAM, RIVIERSONDEREND, MOSSEL BAY, GEORGE, KNYSNA, PORT ELIZABETH, PORT ALFRED, GRAHAMSTOWN, PEDDIE TO EAST LONDON AND RETURN ALONG THE SAME ROUTE.

V80 NYANGA - MATATIELE

FROM NYANGA CENTRAL MINIBUS TAXI TERMINUS SITUATED AT THE CORNER OF EMMS DRIVE, RIGHT INTO EMMS DRIVE, LEFT INTO TERMINUS ROAD, LEFT INTO GREAT DUTCH STREET, WHICH BECOMES NTLANGANO CRESCENT STRAIGHT INTO BORCHERDS QUARRY ROAD, RIGHT ONTO THE N2 TURN LEFT INTO R300 PROCEED STRAIGHT ALONG THE R300, RIGHT ONTO N1 OFF-RAMP ONTO THE N1 TOWARDS PAARL, WORCESTER, LAINGSBURG, BEAUFORT WEST, ABERDEEN, GRAAFF-REINET, MIDDLEBURG, STEYNSBERG, MOLTENO, DORDRECHT, INDWE, ELLIOT, UGIE, MACLEAR, MOUNT FLETCHER TO MATATIELE AND RETURN ALONG THE SAME ROUTE. V81 NYANGA - MATATIELE

\_\_\_\_\_

FROM NYANGA CENTRAL MINIBUS TAXI TERMINUS SITUATED AT THE CORNER OF EMMS DRIVE, RIGHT INTO EMMS DRIVE, LEFT INTO TERMINUS ROAD, LEFT INTO GREAT DUTCH STREET, WHICH BECOMES NTLANGANO CRESCENT STRAIGHT INTO BORCHERDS QUARRY ROAD, RIGHT ONTO THE N2 TURN LEFT INTO R300 PROCEED STRAIGHT ALONG THE R300, RIGHT ONTO N1 OFF-RAMP ONTO THE N1 TOWARDS PAARL, WORCESTER, LAINGSBURG, BEAUFORT WEST, ABERDEEN, GRAAFF-REINET, CRADOCK, TARKASTAD, QUEENSTOWN, LADY FRERE, CALLA, ELLIOT, UGIE, MACLEAR, MOUNT FLETCHER TO MATATIELE AND RETURN ALONG THE SAME ROUTE. V82 NYANGA - KEISKAMMAHOEK

FROM NYANGA CENTRAL MINIBUS TAXI TERMINUS SITUATED AT THE CORNER OF EMMS DRIVE, RIGHT INTO EMMS DRIVE, LEFT INTO TERMINUS ROAD, LEFT INTO GREAT DUTCH STREET, WHICH BECOMES NTLANGANO CRESCENT STRAIGHT INTO BORCHERDS QUARRY ROAD, RIGHT ONTO THE N2 TURN LEFT INTO R300 PROCEED STRAIGHT ALONG THE R300, RIGHT ONTO N1 OFF-RAMP ONTO THE N1 TOWARDS PAARL, WORCESTER, LAINGSBURG, BEAUFORT WEST, ABERDEEN, GRAAFF-REINET, PEARSTON, COOKHOUSE, FORT BEAUFORT, ALICE, PEDDIE TO KEISKAMMAHOEK AND RETURN ALONG THE SAME ROUTE.

V83 NYANGA - CALA

FROM NYANGA CENTRAL MINIBUS TAXI TERMINUS SITUATED AT THE CORNER OF EMMS DRIVE, RIGHT INTO EMMS DRIVE, LEFT INTO TERMINUS ROAD, LEFT INTO GREAT DUTCH STREET, WHICH BECOMES NTLANGANO CRESCENT STRAIGHT INTO BORCHERDS QUARRY ROAD, RIGHT ONTO THE N2 TURN LEFT INTO R300 PROCEED STRAIGHT ALONG THE R300, RIGHT ONTO N1 OFF-RAMP ONTO THE N1 TOWARDS PAARL, WORCESTER, LAINGSBURG, BEAUFORT WEST, ABERDEEN, GRAAFF-REINET, CRADOCK, TARKASTAD, QUEENSTOWN, LADY FRERE TO CALA AND RETURN ALONG THE SAME ROUTE. V84 NYANGA - UMTATA

FROM NYANGA CENTRAL MINIBUS TAXI TERMINUS SITUATED AT THE CORNER OF EMMS DRIVE, RIGHT INTO EMMS DRIVE, LEFT INTO TERMINUS ROAD, LEFT INTO GREAT DUTCH STREET, WHICH BECOMES NTLANGANO CRESCENT STRAIGHT INTO BORCHERDS QUARRY ROAD, RIGHT ONTO THE N2 TURN LEFT INTO R300 PROCEED STRAIGHT ALONG THE R300, RIGHT ONTO N1 OFF-RAMP ONTO THE N1 TOWARDS PAARL, WORCESTER, LAINGSBURG, BEAUFORT WEST, ABERDEEN, GRAAFF-REINET, CRADOCK, TARKASTAD, QUEENSTOWN, COFIMVABA, TSOMO, NGQAMAKWE, BUTTERWORTH, CENTANE, IDUTYWA, ELLIOTSDALE, MQANDULI TO UMTATA AND RETURN ALONG THE SAME ROUTE. V85 NYANGA - WILLOWVALE

FROM NYANGA CENTRAL MINIBUS TAXI TERMINUS SITUATED AT THE CORNER OF EMMS DRIVE, RIGHT INTO EMMS DRIVE, LEFT INTO TERMINUS ROAD, LEFT INTO GREAT DUTCH STREET, WHICH BECOMES NTLANGANO CRESCENT STRAIGHT INTO BORCHERDS QUARRY ROAD, RIGHT ONTO THE N2 TURN LEFT INTO R300 PROCEED STRAIGHT ALONG THE R300, RIGHT ONTO N1 OFF-RAMP ONTO THE N1 TOWARDS PAARL, WORCESTER, LAINGSBURG, BEAUFORT WEST, ABERDEEN, GRAAFF-REINET, CRADOCK, TARKASTAD, QUEENSTOWN, COFIMVABA, TSOMO, NGQAMAKWE, BUTTERWORTH, CENTANE TO WILLOWVALE AND RETURN ALONG THE SAME ROUTE.

V51 NYANGA - PORT ELIZABETH

FROM NYANGA CENTRAL MINIBUS TAXI TERMINUS SITUATED AT THE CORNER OF EMMS

DRIVE, RIGHT INTO EMMS DRIVE, LEFT INTO TERMINUS ROAD, LEFT INTO GREAT DUTCH STREET, WHICH BECOMES NTLANGANO CRESCENT STRAIGHT INTO BORCHERDS QUARRY ROAD, RIGHT ONTO THE N2 PROCEED STRAIGHT ALONG THE N2 TO RIVIERSONDEREND, SWELLENDAM, HEIDELBERG, RIVERSDALE, GEORGE, KNYSNA, PLETTENBERG BAY TO PORT ELIZABETH AND RETURN ALONG THE SAME ROUTE. V86 NYANGA - UMTATA

FROM NYANGA CENTRAL MINIBUS TAXI TERMINUS SITUATED AT THE CORNER OF EMMS DRIVE, RIGHT INTO EMMS DRIVE, LEFT INTO TERMINUS ROAD, LEFT INTO GREAT DUTCH STREET, WHICH BECOMES NTLANGANO CRESCENT STRAIGHT INTO BORCHERDS QUARRY ROAD, RIGHT ONTO THE N2 TURN LEFT INTO R300 PROCEED STRAIGHT ALONG THE R300, RIGHT ONTO N1 OFF-RAMP ONTO THE N1 TOWARDS PAARL, WORCESTER, LAINGSBURG, BEAUFORT WEST, ABERDEEN, GRAAFF-REINET, MIDDLEBURG, STEYNSBURG, THREE SISTERS, HANOVER, COLESBURG, BURGERSDORP, ALIWAL NORTH, STERKSPRUIT, CRADOCK, SADA, QUEENSTOWN, LADY FRERE, COFIMVABA, TSOMO, ENGCOBO, DORDRECHT, INDWE, UGIE, MACLEAR, TSOLO, QUMBU, MOUNT FRERE, MOUNT FLETCHER, MATATIELE, KOKSTAD, PEARSTON, ADELAIDE, FORT BEAUFORT, ALICE, PEDDIE, KING WTOWN, EAST LONDON, BUTTERWORTH, CENTANE, IDUTYWA, WILLOWVALE TO UMTATA AND RETURN ALONG THE SAME ROUTE.

V88 NYANGA - BHIZANA

FROM NYANGA CENTRAL MINIBUS TAXI TERMINUS SITUATED AT THE CORNER OF EMMS DRIVE, RIGHT INTO EMMS DRIVE, LEFT INTO TERMINUS ROAD, LEFT INTO GREAT DUTCH STREET, WHICH BECOMES NTLANGANO CRESCENT STRAIGHT INTO BORCHERDS QUARRY ROAD, RIGHT ONTO THE N2 TURN LEFT INTO R300 PROCEED STRAIGHT ALONG THE R300, RIGHT ONTO N1 OFF-RAMP ONTO THE N1 TOWARDS PAARL, WORCESTER, LAINGSBURG, BEAUFORT WEST, ABERDEEN, GRAAFF-REINET, CRADOCK, TARKASTAD, QUEENSTOWN, COFIMVABA, ENGCOBO, UMTATA, QUMBU, MOUNT FRERE, MOUNT FLETCHER, MOUNT AYLIFF TO BHIZANA AND RETURN ALONG THE SAME ROUTE.

OP.8411242. (2) ARIEFDIEN WAHEEB W ID NO 7601285109086. (3) DISTRICT: WYNBERG. POSTAL ADDRESS: 22 BLOEMENDAL WAY, WESTRIDGE, MITCHELLS PLAIN, 7785. (4) NEW APPLICATION. (5) 1 X 5 PASSENGERS. (6) THE CONVEYANCE OF OTHER. (7) AUTHORITY: CHARTER SERVICE

FROM PLACE OF BUSINESS SITUATED AT 22 BLOEMENDAL WAY, WESTRIDGE, MITCHELLS PLAIN TO POINTS WITHIN THE WESTERN CAPE AND RETURN.

OP.8411243. (2) TYIBA FLORENCE NTOMBEKAYA FN ID NO 7405170769081. (3) DISTRICT: WYNBERG. POSTAL ADDRESS: N60 SITHANDATHU AVENUE, NYANGA EAST, 7750. (4) NEW APPLICATION. (5) 1 X 7 PASSENGERS. (6) THE CONVEYANCE OF OTHER. (7) AUTHORITY: SCHOLAR SERVICE

THE CONVEYANCE OF LEARNERS FROM THEIR RESIDENCES SITUATED IN DELFT, PHILPPI AND SAMORA MACHEL TO THEIR SCHOOL NAMELY BUSY BEES DAY CARE AND EDUCARE CENTRE AND RETURN. TIMETABLE

\_\_\_\_\_

MORNINGS: 06H00 - 08H00 AFTERNOONS: 12H00 - 16H00 CHARTER SERVICE

FROM PLACE OF BUSINESS SITUATED AT N60 SITHANDATHU AVENUE, NYANGA EAST TO POINTS WITHIN THE REPUBLIC OF SOUTH AFRICA AND RETURN.

OP.8411245. (2) THE GRAND VOYAGE (PTY) LTD ID NO 201800133907. (3) DISTRICT: GOODWOOD. POSTAL ADDRESS: 6 HOLDERNESS ROAD, KENWYN, KENWYN, 7780. (4) NEW APPLICATION. (5) 1 X 5 PASSENGERS. (6) THE CONVEYANCE OF OTHER. (7) AUTHORITY: CHARTER SERVICE

FROM HOLDER'S PLACE OF BUSINESS SITUATED AT 6 HOLDERNESS ROAD KENWYN TO POINTS WITHIN THE REPUBLIC OF SOUTH AFRICA AND RETURN ALONG THE SAME ROUTE.

OP.8411248. (2) HARNEKAR RIYAAZ R ID NO 8107235198087. (3) DISTRICT: CAPE TOWN. POSTAL ADDRESS: 27 CURLEW STREET, ZEEKOEIVLEI, ZEEKOEIVLEI, 7945. (4) NEW APPLICATION. (5) 1 X 6 PASSENGERS. (6) THE CONVEYANCE OF OTHER. (7) AUTHORITY:

## METERED TAXI SERVICE

\_\_\_\_\_

WITHIN AN AREA WITH A RADIUS OF 35 KILOMETRE OF CENTRAL AREA TAXI RANK,

INTO TUSCANY GLEN, INTO KEEROM STREET UNTIL PICK 'N PAY AND SHOPRITE EERSTE RIVER AND RETURN ALONG THE SAME ROUTE. 98 MELTON ROSE - DELFT

FROM TAXI RANK AT MELTON ROSE RAILWAY STATION, INTO ALBERT PHILANDER STREET, INTO RAYMOND ACKERMAN AVENUE, INTO HINDLE DRIVE TO TAXI RANK AT DELFT AND RETURN ALONG THE SAME ROUTE. 550 MELTON ROSE - TUSCANY GLEN

FROM MELTON ROSE RAILWAY STATION RIGHT INTO ALBERT PHILANDER ROAD LEFT INTO KEEROM ROAD RIGHT INTO RAYMOND ACKERMOND ROAD INTO BLUE DOWNS ROAD TILL SEVEN ELEVEN TUSCANY GLEN AND RETURN ALONG THE SAME ROUTE. 70 MELTON ROSE - BELLVILLE

FROM TAXI RANK AT MELTON ROSE RAILWAY STATION INTO ALBERT PHILANDER STREET, RIGHT INTO ROGER ROAD, LEFT INTO FREDERICKS DRIVE, RIGHT INTO BUTTSKOP DRIVE, LEFT INTO STRAND ROAD, LEFT TO BLACKHEATH RAILWAY STATION, BACK INTO STRAND ROAD, STRAIGHT INTO VAN RIEBEECK DRIVE, LEFT INTO BELLRAIL ROAD UNTIL THE BELLVILLE RAILWAY STATION BELLVILLE AND RETURN ALONG THE SAME ROUTE.

OP.8411252. (2) KIDS LIFTS SOUTH AFRICA (PTY)LTD ID NO 201745556407. (3) DISTRICT: BOCHUM. POSTAL ADDRESS: 37 BLAAUWBERG ROAD, BLOUBERG, CAPE TOWN, 7441. (4) NEW APPLICATION. (5) 1 X 14 PASSENGERS. (6) THE CONVEYANCE OF OTHER. (7) AUTHORITY: CHARTER SERVICE

FROM PLACE OF BUSINESS SITUATED AT TIME BUSINESS PARK,UNIT 11, 37 BLAAUBERG ROAD, BLOUBERG TO POINTS WITHIN THE WESTERN CAPE AND RETURN. SCHOLAR SERVICE

THE CONVEYANCE OF LEARNERS FROM THEIR RESIDENCES SITUATED IN BLOUBERG AND TABLE VIEW TO THEIR SCHOOLS NAMELY HUG- A- BUGS NURSERY SCHOOL, BLOUBERGRANDT PRE-PRIMARY SCHOOL ST JOHN PRE, JUNIOR AND SENIOR SCHOOL, SUNNINGDALE PRIMARY SCHOOL AND PRIVATE SCHOOL AND RETURN ALONG THE SAME ROUTE.

TIMETABLE ------MORNINGS: 06H00 - 08H30

AFTERNOONS: 12H00 - 17H30

OP.8411254. (2) BAM MZUVUMILE THEOD MT ID NO 6709105813083. (3) DISTRICT: CALEDON. POSTAL ADDRESS: 62 MBEKA STREET, XOLA NALEDI, GRABOUW, 7160 C/O GRABOUW TAXI ASSOCIATION P.O. BOX 514, GRABOUW, 7160. (4) ADDITIONAL AUTHORITY, PERMIT NO. 1852133/1 FROM BAM MZUVUMILE THEOD MT (15 X PASSENGERS, DISTRICT: CALEDON). (5) 1 X 15 PASSENGERS. (6) THE CONVEYANCE OF TAXI PASSENGERS. (7) AUTHORITY:

Permit No. 1852133/1 ADDITIONAL AUTHORITY

T52 GRABOUW - ELLIOTDALE

\_\_\_\_\_

FROM GRABOUW PROCEED TO VILLIERSDORP LEFT ONTO R321 ALONG R321 THROUGH VILLIERSDOPR ALONG R43 RIGHT ONTO N1, R61, LIANGSBURG, BEAUFORT WEST, GRAAF REINET, PEARSTON, SOMERSET EAST, BEDFORT, ADELAIDE, FORT BEAUFORT, ALICE, QONCE, QUMRHA, BUTTERWORTH, IDUTYWA, UMTATA, MQAUNDULI, ELLIOTDALE AND RETURN VIA THE SAME ROUTE. F46 GRABOUW - BOTRIVER

-----

FROM TAXI RANK ON THE PLAIN GRABOUW, LEFT INTO WORCESTER STREET, LEFT INTO MAIN ROAD, ALONG MAIN ROAD, LEFT ONTO N2, ALONG N2, LEFT AT TURN-OFF TO BOTRIVER INTO GRAVENUEL ROAD (R43), INTO PLANTATION ROAD, INTO RANKING FACILITY AT BOTRIVER AND RETURN ALONG THE SAME ROUTE. N57 GRABOUW - UMTATA

FROM GRABOUW TAXI RANK TO WORCESTER STREET, LEFT TO MAIN ROAD, LEFT ONTO R321 TO VILLIERSDORP TO WORCESTER AND RIGHT ONTO N1 TO BEAUFORT WEST TURN RIGHT ONTO R61 TO ABEDEEN LEFT ONTO N10 TO GRAAFF-REINET, THROUGH TO CRADOCK TO TARKASTAD TO QUEENSTOWN TO COFIMVABA TO NGCOBO TO UMTATA AND RETURN ON THE SAME ROUTE. G32 GRABOUW - MATATIELE

\_\_\_\_\_

FROM TAXI RANK IN GRABOUW, INTO MAIN ROAD, ALONG MAIN ROAD, LEFT ONTO N2, ALONG N2 TO KOKSTAD, LEFT INTO R56 TO TAXI RANK IN MATATIELE AND RETURN ALONG THE SAME ROUTE. 698 GRABOUW - HERMANUS

FROM TAXI RANK AT SHOPRITE GRABOUW LEFT INTO MAIN ROAD RIGHT ONTO N2 RIGHT TO HELDERFONTEIN RIGHT TO GLEM FRUIN FARM LEFT TO KROMCO FACTORY AND DE RUST FARM RETURN TO N2 LEFT INTO LEBANON RETURN TO N2 LEFT TO HOUWHOEK RETRUN TO N2 LEFT TO BOTRIVER RETURN TO N2 LEFT TO HERMANUS ROAD ALONG HERMANUS ROAD TILL HERMANUS AND RETURN ALONG THE SAME ROUTE. F32 GRABOUW - GRABOUW

### -----

FROM SITE VIEW GRABOUW RIGHT INTO TEN BRINK STREET LEFT INTO STANLEY SHUMA STREET RIGHT INTO BOS STREET LEFT INTO GAFFLEY STREET RIGHT INTO OU KAAPSE ROAD LEFT INTO MAIN ROAD LEFT INTO WORCESTER STREET RIGHT TILL THE SQUARE GRABOUW AND RETURN ALONG THE SAME ROUTE. H71 GRABOUW - MQANDULI

\_\_\_\_\_

FROM GRABOUW TAXI RANK, TURN LEFT TO MAIN ROAD AND THEN TURN LEFT TO N2 TO CALEDON, SWELLENDAM, RIVERSDAL, MOSSEL BAY, GEORGE, KNYSNA, PORT ELIZABETH, GRAHAMSTOWN, KING WILLIAMSTOWN TO R63 KOMGA, TURN LEFT TO N2 TO BUTTERWORTH, INDUTYWA THEN TURN RIGHT VIEDGESVILLE, ALONG UNKNOWN ROAD TO MQANDULI AT TAXI RANK AND RETURN. 981 GRABOUW - KLEINMOND

-----

FROM TAXI RANK IN GRABOUW, LEFT INTO WORCESTER STREET, LEFT INTO MAIN ROAD, ONTO N2, LEFT AT GRAVEL ROAD AT BOTRIVER (R43), RIGHT ONTO R44, ALONG R44 TO MAIN ROAD KLEINMOND, RIGHT INTO FYNBOS STREET TO SQUATTER CAMP AT KLEINMOND AND RETURN ALONG THE SAME ROUTE. 800 GRABOUW - HOUW HOEK

FROM TAXI RANK ON THE LEFT SIDE OF MAIN STREET GRABOUW, ALONG MAIN ROAD, LEFT AT THE ROBOT TO THE N2, LEFT ONTO N2, ALONG N2 TO THE TURN-OFF TO GLEN FRUIN, RIGHT TO GLEN FRUIN, TURN AROUND AT GLEN FRUIN AND RETURN TO N2, RIGHT ONTO N2, ALONG N2 TO PATRYSLAAGTE TURN-OFF, LEFT AT PATRYSLAAGTE, TO PATRYSLAAGTE AND RETURN TO N2, LEFT ONTO N2, ALONG N2 TO TURN-OFF TO THE VALLEY, RIGHT TO THE VALLEY AND RETURN TO N2, RIGHT INTO N2 TO HOUW HOEK FARM STALL HOUW HOEK AND RETURN ALONG THE SAME ROUTE. 699 GRABOUW - VILLIERSDORP

FROM TAXI RANK AT SHOPRITE GRABOUW LEFT INTO MAIN ROAD LEFT TO ELGIN STATION AND OAK VALLEY FARM RETURN TO VILLIERSDORP ROAD RIGHT INTO GLEN ELGIN FARM RIGHT TO MARA FARM LEFT TO EIKENHOF FARM RETURN TO VILLIERSDORP ROAD TO VILLIERSDORP AND RETURN ALONG THE SAME ROUTE. F31 GRABOUW - GRABOUW

FROM MBEKI STREET GRABOUW RIGHT INTO DZUVHUHO STREET RIGHT INTO JAN VAN ECK STREET RIGHT INTO OU KAAPSE ROAD LEFT INTO MAIN ROAD LEFT INTO WORCESTER STREET RIGHT TILL THE SQUARE GRABOUW AND RETURN ALONG THE SAME ROUTE. D92 GRABOUW - CALEDON

FROM TAXI RANK ON THE PLAIN GRABOUW, LEFT INTO WORCESTER STREET, LEFT INTO MAIN ROAD, ALONG MAIN ROAD, LEFT ONTO N2, ALONG N2 TO CALEDON, RIGHT INTO HOOP STREET TURN-OFF, ALONG HOOP STREET TO POST OFFICE IN HOOP STREET

CALEDON AND RETURN ALONG THE SAME ROUTE. E92 MOLTENO FARM GRABOUW - GRABOUW

FROM MOLTENO FARM GRABOUW, LEFT ONTO R321 RIGHT INTO MAIN STREET GRABOUW RIGHT INTO WORCESTER STREET RIGHT INTO TAXI RANK AT GRABOUW AND RETURN ALONG THE SAME ROUTE. V23 GRABOUW - CLANWILLIAM

FROM TAXI RANK AT THE PLAIN TO WORCESTER STREET INTO MAIN ROAD TO THE N2 PROCEED ALONG THE N2 TO SOMERSET WEST THEN TURN LEFT ONTO THE R44 TO STELLENBOSCH ALONG THE R44 TO WELLINGTON, MALAN, SOETENDAL, HERMON, HALE, MANSHOF, PORTERVILLE PROCEED ALONG THE R44 TO THE N7 THEN RIGHT TO CITRUSDAL TO CLAIN WILLIAM AND RETURN SAME ALONG THE ROUTE. V24 GRABOUW - SWELLENDAM

FROM TAXI RANK IN GRABOUW INTO MAIN ROAD ALONG MAIN ROAD ONTO THE N2 PROCEED TO CALEDON, RIVERSONDEREND, TO SWELLENDAM THEN RIGHT TO THE MALL AND RETURN ALONG THE SAME ROUTE. V25 GRABOUW - RIVERSONDEREND

FROM TAXI RANK IN GRABOUW INTO MAIN ROAD LEFT ONTO THE N2 ALONG THE N2 TO CALEDON PROCEED TO THE MAIN ROAD IN RIVIERSONDEREND AND RETURN ALONG THE SAME ROUTE.

V26 GRABOUW - TSOLO

FROM TAXI RANK AT THE PLAIN GRABOUW LEFT INTO THE MAIN ROAD, ALONG THE MAIN ROAD PROCEED TO THE N2 RIGHT ONTO THE N2 THEN LEFT AT THE R300 ALONG JOINING THE N1 TOLL GATE ALONG TO WORCESTER, DE DOORNS, TOUWSRIVER, LAINGSBURG, PRINCE ALBERT ROAD, LEEU GAMKA, BEAUFORT WEST TURN RIGHT ONTO THE R621 TO ABERDEEN LEFT ONTO THE N9/10 TO GRAAFF REINET PROCEED TO CRADOCK, TARKASTAD, QUEENSTOWN TURN LEFT TO R396 ALONG TO LADY FRERE, ASKEATON, CALA, ELLIOT JOIN THE R56 TO UGIE PROCEED TO MACLEAR AND TURN RIGHT TO R396 TO TSOLO AND RETURN ALONG THE SAME ROUTE. N57 GRABOUW - UMTATA

FROM GRABOUW TAXI RANK TO WORCESTER STREET, LEFT TO MAIN ROAD, LEFT ONTO R321 TO VILLIERSDORP TO WORCESTER AND RIGHT ONTO N1 TO BEAUFORT WEST TURN RIGHT ONTO R61 TO ABEDEEN LEFT ONTO N10 TO GRAAFF-REINET, THROUGH TO CRADOCK TO TARKASTAD TO QUEENSTOWN TO COFIMVABA TO NGCOBO TO UMTATA AND RETURN ON THE SAME ROUTE. W89 GRABOUW - STERKSPRUIT

\_\_\_\_\_

FROM GRABOUW PROCEED TO VILLIERSDORP LEFT ONTO R321 THROUGH VILLIERSDORP ALONG R43 RIGHT ONTO N1, R61 LAINGSBURG, BEAUFORT WEST THROUGH TO N1 TO THREE SISTERS ALONG TO RICHMOND THROUGH HANOVER ALONG COLESBURG AND TURN RIGHT TO JOIN R58 ALONG VENTERSTAD TO ALIWAL NORTH THROUGH TO LADY GREY TURN LEFT TO JOIN R392 TO HERSCHEL TO BLUEGUMS TO STERKSPRUIT AND RETURN SAME ROUTE ONLY DROP OFF.

W99 GRABOUW - WILLOWVALE FROM GRABOUW THROUGH R43 TO VILLIERSDORP TO OVER HEX TURN RIGHT TO ROBERTSON R60 TO ASHTON TO TURN LEFT TO MONTAGU ALONG R62 TO BERRYDALE ALONG LADISMITH TO OUDTSHOORN THROUGH WILLOWMORE ALONG N9 TO ABERDEEN THROUGH GRAAFF REINET ALONG N9 TURN RIGHT TO CRADOCK, QUEENSTOWN, COFIMVABA TO R409 TO TSOMO THROUGH NGQAMAKHWE TURN LEFT TO N2 TO BUTTERWORTH ALONG TO DUTYWA AND TURN RIGHT TO WILLOWVALE AND RETURN ON THE SAME ROUTE ONLY DROP OFF.

SCHOLAR SERVICE

-----

THE CONVEYANCE OF LEARNERS FROM THEIR RESIDENCE IN EIKONHOF AND APPLEGARTH FARM TO THEIR SCHOOLS NAMELY PINEVIEW PRIMARY SCHOOL AND GROENBERG SECONDARY SCHOOL AND RETURN. TIMETABLE

MORNINGS: 06H00 - 08H00 AFTERNOONS: 13H00 - 15H30 OP.8411255. (2) ALEXANDRE TRANS ID NO 201736510807. (3) DISTRICT: KUILSRIVIER. POSTAL ADDRESS: ARAGNA, BRACKENFELL, BRACKENFELL, 7560. (4) ADDITIONAL AUTHORITY, PERMIT NO. 1894557/0 FROM ALEXANDRE TRANS (13 X PASSENGERS, DISTRICT: KUILSRIVIER). (5) 1 X 13 PASSENGERS. (6) THE CONVEYANCE OF OTHER. (7) AUTHORITY: Permit No. 1894557/0 ADDITIONAL AUTHORITY STAFF SERVICE THE CONVEYANCE OF STAFF FROM THEIR RESIDENCES SITUATED IN KRAAIFONTEIN, BRACKENFELL, BELLVILLE, KUILSRIVER, STIKLAND AND BLACKHEATH TO THEIR PLACE OF EMPLOYMENT GOMETRO AND RETURN. TIMETABLE MORNINGS: 06H00 - 08H00 EVENINGS: 17H00 - 19H00 OP.8411256. (2) VUYANI JEROM BOOI VJB ID NO 6607065901080. (3) DISTRICT: CALEDON. POSTAL ADDRESS: NO 2846 MOUNTAIN HILL, VILLIERSDORP, WESTERNCAPE, 6848. (4) ADDITIONAL AUTHORITY, PERMIT NO. 1892568/0 FROM VUYANI JEROM BOOI VJB (15 X PASSENGERS, DISTRICT: CALEDON). (5) 1 X 15 PASSENGERS. (6) THE CONVEYANCE OF TAXI PASSENGERS. (7) AUTHORITY: Permit No. 1892568/0 ADDITIONAL AUTHORITY SCHOLAR SERVICE THE CONVEYANCE OF LEARNERS FROM THEIR RESIDENCES IN GONIWE PARK TO THEIR SCHOOL NAMELY KOSIE DE WET PRIMARY SCHOOL AND RETURN. TIMETABLE MORNINGS: 07H00 - 08H00 AFTERNOONS: 13H00 - 15H00 OP.8411258. (2) ALL ABOUT CARS ID NO 201702045607. (3) DISTRICT: CAPE TOWN. POSTAL ADDRESS: 55 ASCOT VILLAGE, 25 GRANT NATIONAL BOULEVARD, MILNERTON, 7441. (4) NEW APPLICATION. (5) 1 X 5 PASSENGERS. (6) THE CONVEYANCE OF OTHER. (7) AUTHORITY: CHARTER SERVICE FROM PLACE OF BUSINESS SITUATED AT 55 ASCOT VILLAGE, 25 GRAND NATIONAL BLVD, MILNERTON TO POINTS WITHIN THE REPUBLIC OF SOUTH AFRICA AND RETURN. OP.8411260. (2) STELLIES SHUTTLE SERVICES (PTY) LTD ID NO 201541434207. (3) DISTRICT: STELLENBOSCH. POSTAL ADDRESS: 21 WAAIERPALM STREET, CLOETESVILLE, STELLENBOSCH, 7600. (4) NEW APPLICATION. (5) 1 X 8 PASSENGERS. (6) THE CONVEYANCE OF OTHER. (7) AUTHORITY: CHARTER SERVICE FROM PLACE OF BUSINESS SITUATED AT STELLENBOSCH TO POINTS WITHIN THE WESTERN CAPE AND RETURN. OP.8411261. (2) VUYANI JEROM BOOI VJB ID NO 6607065901080. (3) DISTRICT: CALEDON. POSTAL ADDRESS: NO 2846 MOUNTAIN HILL, VILLIERSDORP, WESTERNCAPE, 6848. (4) NEW APPLICATION. (5) 1 X 15 PASSENGERS. (6) THE CONVEYANCE OF TAXI PASSENGERS. (7) AUTHORITY: 965 VILLIERSDORP - GRABOUW VIA VYEBOOM FROM TAXI RANK IN VILLIERSDORP ALONG THE VYEBOOM ROAD TO VYEBOOM BACK ALONG THE VYEBOOM ROAD TO GRABOUW AND RETURN ALONG THE SAME ROUTE. Y31 VILLIERSDORP - SWELLENDAM FROM TAXI RANK IN VILLIERSDORP INTO MAIN ROAD LEFT INTO THEEWATERSKLOOFDAM ONTO N2 PROCEED TO CALEDON, RIVIERSONDEREND TO SWELLENDAM THEN RIGHT TO THE MALL AND RETURN ALONG THE SAME ROUTE. Y33 VILLIERSDORP - VYEBOOM FROM TAXI RANK TURN LEFT INTO MAIN ROAD R321 INTO NUWEBERG ROAD TO R321 ALONG TO DROSTERSNES, OUFOLL FARM, RETIEF FARM AND PIERRE FARM THEN TURN LEFT TO DIECRF FARM, MORESON TRUST FARM, CIRAYMEAD FARM AND VYEBOOM CO-OPERATION THEN TURN RIGHT ONTO THE R321 TO RUSTFONTEIN FARM. HOUTVELD

FARM, STILLEHOOP FARM, TWAALFONTEIN FARM AND ROOIDAKKE FARM, THEN TURN RIGHT TO QUEEN-ANNE FARM, LEFT TO VYEBOOM WINKEL ON R321 AND RETURN ALONG THE SAME ROUTE. Y32 VILLIERSDORP - CLANWILLIAM FROM TAXI RANK IN VILLIERSDORP TO GRABOUW STREET, INTO MAIN ROAD ONTO THE N2 PROCEED ALONG TO SOMERSET WEST THEN TURN LEFT ONTO R44 TO STELLENBOSCH ALONG THE R44 TO WELLINGTON, MALAN, SOETENDAL, HERMON, HALE, MANSHOF, PORTERVILLE ALONG THE R44 TO THE N7 THEN RIGHT TO CITRUSDAL TO CLANWILLIAM AND RETURN ALONG THE SAME ROUTE. **D82 VILLIERSDORP - GONIWE PARK** FROM TAXI RANK AT MAIN STREET VILLIERSDORP INTO MAIN STREET LEFT INTO VAN RINEBBECK STREET LEFT INTO VICTORIA STRET RIGHT INTO BUITEKANT STREET LEFT INTO GRAAFF STREET RIGHT INTO PROTEA STREET RIGHT INTO BEGONIA STREET LEFT INTO SERRURIA STREET INTO SERRURIA STREET TILL TELEPHONE BOOTH OUTSIDE GONIWE PARK AND RETURN ALONG THE SAME ROUTE. E38 VILLIERSDORP - HIGH NOON FROM TAXI RANK IN MAIN ROAD VILLIERSDORP, ONTO R43, ALONG R43 TO TURN-OFF TO HIGH NOON, LEFT AT TURN-OFF TO FARM HIGH NOON AND RETURN ALONG THE SAME ROUTE. J47 VILLIERSDORP - GRABOUW FROM TAXI RANK IN MAIN STREET, VILLIERSDORP ONTO R43 PROCEED TO TAXI RANK AT GRABOUW AND RETURN EMPTY. **K94 GONIWE PARK VILLIERSDORP - GRABOUW** FROM TAXI RANK IN BEGONIA STREET, GONIWE PARK, VILLIERSDORP ALONG BUITEKANT STREET, RIGHT INTO R321, ALONG R321 TO GRABOUW IN TAXI RANK DROP OFF RETURN ALONG THE SAME ROUTE TO VILLIERSDORP TAXI RANK. K95 GONIWE PARK VILLIERSDORP - CALEDON FROM TAXI RANK VILLIERSDORP ALONG RIGHT SIDE R43, LEFT THEEWATERSKLOOFDAM TO N2 ALONG N2 LEFT SIDE TO CALEDON TAXI RANK DROP OFF AND RETURN ALONG THE SAME ROUTE TO VILLIERSDORP. 965 VILLIERSDORP - GRABOUW VIA VYEBOOM FROM TAXI RANK IN VILLIERSDORP ALONG THE VYEBOOM ROAD TO VYEBOOM BACK ALONG THE VYEBOOM ROAD TO GRABOUW AND RETURN ALONG THE SAME ROUTE. E18 GONIWE PARK VILLIERSDORP - SOMERSET WEST FROM TAXI RANK IN BEGONIA STREET GONIWE PARK VILLIERSDORP, ALONG BUITEKANT STREET, RIGHT INTO R321, ALONG R321 TO GRABOUW, RIGHT INTO MAIN ROAD GRABOUW, ALONG MAIN ROAD WHICH BECOMES OU KAAPSE ROAD, RIGHT INTO N2, ALONG N2, RIGHT INTO VICTORIA ROAD SOMERSET WEST, INTO ANDRIES PRETORIUS STREET, INTO CHURCH STREET TO TAXI RANK AT OK BAZAARS SOMERSET WEST AND RETURN ALONG THE SAME ROUTE. E38 VILLIERSDORP - HIGH NOON FROM TAXI RANK IN MAIN ROAD VILLIERSDORP, ONTO R43, ALONG R43 TO TURN-OFF TO HIGH NOON, LEFT AT TURN-OFF TO FARM HIGH NOON AND RETURN ALONG THE SAME ROUTE. G29 GONIWE PARK VILLIERSDORP - WORCESTER FROM TAXI RANK AT TELEPHONE BOOTH AT GONIWE PARK VILLIERSDORP RIGHT INTO MAMESILLA STREET LEFT INTO BUITEKANT STREET ALONG VILLIERSDORP ROAD (R43) ALONG MAIN ROAD 298 (OLD RAWSONVILLE ROAD ALONG DURBAN STREET RIGHT INTO LESUER STREET TILL TAXI RANK AT LESUEUR STREET WORCESTER AND RETURN ALONG THE SAME ROUTE. J47 VILLIERSDORP - GRABOUW VANAF TAXI STAANPLEK IN HOOFSTRAAT, VILLIERSDORP OP R43 NA TAXI STAANPLEK IN GRABOUW EN LEEG TERUG. K94 GONIWE PARK VILLIERSDORP - GRABOUW FROM TAXI RANK IN BEGONIA STREET. GONIWE PARK, VILLIERSDORP ALONG BUITEKANT

STREET, RIGHT INTO R321, ALONG R321 TO GRABOUW IN TAXI RANK DROP OFF. RETURN ALONG THE SAME ROUTE TO VILLIERSDORP TAXI RANK. **K95 GONIWE PARK VILLIERSDORP - CALEDON** 

FROM TAXI RANK VILLIERSDORP ALONG RIGHT SIDE R43, LEFT THEEWATERSKLOOFDAM TO N2 ALONG N2 LEFT SIDE TO CALEDON TAXI RANK DROP OFF AND RETURN ALONG THE SAME ROUTE TO VILLIERSDORP. N59 VILLIERSDORP - HERMANUS AND KLEINMOND

FROM TAXI RANK RIGHT SIDE INTO R43, TURN LEFT SIDE TO CALEDON ROAD, RIGHT

TO HERMANUS IN ZWELITSHA DROP OFF. N60 VILLIERSDORP - FRANSHOEK

FROM TAXI RANK RIGHT R43 TURN RIGHT TO FRANSHOEK DROP OFF AND RETURN TO SAME ROAD VILLIERSDORP. D74 GONIWE PARK VILLIERSDORP - MATATIELE

FROM TAXI RANK IN GONIWE PARK VILLIERSDORP, INTO TAXI RANK AT VILLIERSDORP, LEFT INTO R43, ALONG R43 INTO DURBAN STREET WORCESTER, INTO N1, ALONG N1 TO BEAUFORT WEST, RIGHT INTO R61, ALONG R61 TO QUEENSTOWN, LEFT INTO R396 TO INDWE, RIGHT INTO R56 TO MACLEAR, RIGHT INTO R396 TO TSOLO, INTO N2, ALONG N2 TO KOKSTAD, LEFT INTO R56 TO TAXI RANK AT MATATIELE AND RETURN ALONG THE SAME ROUTE.

V39 VILLIERSDORP - MQANDULI

FROM TAXI RANK IN VILLIERSDORP LEFT ONTO R321 TO N2 TO CALEDON, SWELLENDAM, GEORGE, KNYSNA, PORT ELIZABETH, GRAHAMSTOWN, KING WILLIAMSTOWN TO R63, KOMGA, TURN LEFT TO N2 TO BUTTERWORTH, INDUTWA TURN RIGHT TO VIEDGESVILLE ONTO UNKNOWN ROAD TO MQANDULI TAXI RANK AND RETURN ALONG SAME ROUTE. V40 VILLIERSDORP - UMTATA

FROM TAXI RANK IN VILLIERSDORP ALONG THE R321 TO WORCESTER AND RIGHT ONTO THE N1 TO BEAUFORT WEST, RIGHT ONTO R61 TO ABERDEEN, LEFT ONTO N10 TO GRAAFF-REINET PROCEED TO CRADOCK, COFIMVABA, NGCOBO, UMTATA AND RETURN ALONG THE SAME ROUTE. V41 VILLIERSDORP - MOUNT FLETCHER

FROM TAXI RANK IN VILLIERSDORP ALONG THE R43 ONTO THE N1ALONG THE N1 TO BEAUFORT WEST RIGHT ONTO R61 THROUGH GRAAFF REINET ALONG THE N9 TO MIDDELBURG TO R56 THROUGH STEYNSBURG, MOLTENO, DORDRECHT, INDWE, ELLIOT, UGIE, MACLEAR TO MOUNT FLETCHER AND RETURN ALONG THE SAME ROUTE. V42 VILLIERSDORP - ELLIOTSDALE

FROM TAXI RANK IN VILLIERSDORP RIGHT ONTO R43 TO N1, R61, LAINGSBURG, BEAUFORT WEST, GRAAFF REINET, PEARSON, SOMERSET EAST, ADELAINE, FORT BEAUFORT, ALICE, QONCE, QUMRHA, BUTTERWORTH, IDUTYWA, UMTATA, MQANDULI, ELLIOTDALE AND RETURN ALONG THE SAME ROUTE. V43 VILLIERSDORP - MATATIELE

FROM TAXI RANK IN VILLIERSDORP ONTO R43 TO N1, R61, LAINGSBURG, BEAUFORT WEST, GRAAFF-REINET ALONG THE N9 TO MIDDELBURG, ALONG R56 THROUGH STEYNSBURG, MOLTENO, DORDRECHT, INDWE, ELLIOT, UGIE, MACLEAR, MOUNT FLETCHER TO MATATIELE AND RETURN ALONG THE SAME ROUTE. Y34 VILLIERSDORP - STERKSPRUIT

FROM VILLIERSDORP TO WORCESTER ALONG R43 RIGHT ONTO N1, R61 LAINSBURG, BEAUFORT WEST. THROUGH TO N1 TO THREE SISTERS ALONG TO RICHMOND THROUGH HANOVER ALONG COLESBURG AND TURN RIGHT TO JOIN R58 ALONG VENTERSTAAL TO ALIWAL NORTH THROUGH TO LADY CREY TURN LEFT TO JOIN R392 TO HERSCHEL TO BLUEGUMS TO STERKSPRUIT AND RETURN ALONG THE SAME ROUTE.

Y35 VILLIERSDORP - WILLOWVALE

FROM VILLIERSDORP THROUGH R43 TO OVER HEX TURN RIGHT TO ROBERTSON R60 TO ASHTON TURN LEFT TO MONTAGU ALONG R62 TO BERRYDALE TO LADYSMITH TO OUDTSHOORN THROUGH WILLOWMORE ALONG N9 TO ABERDEEN THROUGH GRAAF REINET ALONG N9 TURN RIGHT TO CRADOCK, QUEENSTOWN, COFIMVABA TO R409 TO TSOMO THROUGH NGQAMAKHWE TURN LEFT TO N2 TO BUTTERWORTH ALONG TO IDUTYWA AND TURN RIGHT TO WILLOWVALE AND RETURN ALONG THE SAME ROUTE ONLY DROP OFF.

OP.8411269. (2) QHOKOLE ZIDUBILE Z ID NO 7208156385082. (3) DISTRICT: PAARL. POSTAL ADDRESS: 258 NJOLA STREET, WHITE CITY, PAARL, 7626. (4) NEW APPLICATION. (5) 1 X 15 PASSENGERS. (6) THE CONVEYANCE OF OTHER. (7) AUTHORITY: CHARTER SERVICE

FROM PLACE OF BUSINESS SITUATED AT 258A WHITE CITY, NJOLA STREET, MBEKWENI, PAARL TO POINTS WITHIN THE REPUBLIC OF SOUTH AFRICA AND RETURN. SCHOLAR SERVICE

THE CONVEYANCE OF LEARNERS FROM THEIR RESIDENCES SITUATED IN MBEKWENI, DROMMEDARIS AND NEW REST TO THEIR SCHOOLS NAMELY NOORDER- PAARL HIGH SCHOOL, CHARLESTON HILL PRIMARY SCHOOL AND MARY HELP OF CHRISTIANS PRIMARY SCHOOL AND RETURN. TIMETABLE

MORNINGS: 06H00 - 08H00 AFTERNOONS: 14H30 - 16H00

OP.8411270. (2) MUNYANTWANI JACQUE J ID NO 00221101. (3) DISTRICT: KUILSRIVIER. POSTAL ADDRESS: 101 ANISE STREET, BARDALE VILLAGE, KUILSRIVER, 7580. (4) NEW APP (LATE RENEWAL). (5) 1 X 4 PASSENGERS. (6) THE CONVEYANCE OF OTHER. (7) AUTHORITY: THE PROVISION OF METERED TAXI SERVICES USING A PROPRIETARY SOFTWARE APPLICATION THAT ENABLES ELECTRONIC HAILING (E-HAILING):

FROM THE HOLDERS PLACE OF BUSINESS SITUATED AT 101 ANISE STREET, BARDALE VILLAGE, KUILS RIVER TO POINTS WITHIN A RADIUS OF 35 KILOMETRES AND RETURN. TARIFF INFORMATION:

FLAG FALL : R15.00 RATE PER KILOMETRE : R13.00 WAITING TIME PER HOUR : R60.00

OP.8411275. (2) RAINERS MELVYN WARREN MW ID NO 6603155114080. (3) DISTRICT: GANYESA. POSTAL ADDRESS: 4 FLORA WAY, BISHOP LAVIS, BISHOP LAVIS, 7490. (4) NEW APPLICATION. (5) 1 X 15 PASSENGERS. (6) THE CONVEYANCE OF OTHER. (7) AUTHORITY: STAFF SERVICE

THE CONVEYANCE OF EMPLOYEES/STAFF FROM THEIR PLACES OF RESIDENCE SITUATED IN BISHOP LAVIS, DELFT AND EERSTERIVIER TO THEIR PLACES OF EMPLOYMENT AT CAPE TOWN (CBD) AND RETURN ALONG THE SAME ROUTE. TIMETABLE

MORNING: 05H30-07H00 AFTERNOON; 16H30-19H00 CHARTER SERVICE

FROM HOLDER'S PLACE OF BUSINESS SITUATED AT 4 FLORA WAY BISHOP LAVIS TO POINTS WITHIN THE REPUBLIC OF SOUTH AFRICA AND RETURN ALONG THE SAME ROUTE.

OP.8411292. (2) NTSALUBA XOLISILE DAVID XD ID NO 7704076020080. (3) DISTRICT: MALMESBURY. POSTAL ADDRESS: 17122 NTETHE STREET, SAXONWOLD, ATLANTIS, 7349. (4) NEW APPLICATION. (5) 1 X 7 PASSENGERS. (6) THE CONVEYANCE OF OTHER. (7) AUTHORITY: SCHOLAR SERVICE

FROM RESIDENCES IN ATLANTIS, DUNOON AND MORNING STAR TO MEULENHOF PRIMARY SCHOOL, PROTEUS TECHNICAL HIGH SCHOOL AND SAXONSEA PRIMARY SCHOOL AND RETURN AS PER TIMETABLE. TIMETABLE:

MORNINGS: 05H00 TO 08H30 AFTERNOONS: 12H00 TO 16H30

OP.8411307. (2) BLESSINGS MANTO TRADING (PTY) LTD ID NO 201621055707. (3) DISTRICT: WYNBERG. POSTAL ADDRESS: 100 RAYMOND MHLABA CRESCENT, MANDELA PARK, KHAYELITSHA, 7784. (4) NEW APP (LATE RENEWAL). (5) 1 X 9 PASSENGERS. (6) THE CONVEYANCE OF OTHER. (7) AUTHORITY:

SCHOLAR SERVICE

THE CONVEYANCE OF LEARNERS FROM THEIR RESIDENCES SITUATED IN KHAYELITSHA TO THEIR RESPECTIVE SCHOOL NAMELY SIVUYISENI PRIMARY AND RETURN. TIMETABLE

MORNING : 06H00 - 08H00 AFTERNOON : 14H30 - 16H00 CHARTER SERVICE

FROM PICK UP POINTS WITHIN A RADIUS OF 35 KILOMETRES FROM PLACE OF BUSINESS SITUATED AT 100 RAYMOND MHLABA CRESCENT, MANDELA PARK TO POINTS WITHIN THE REPUBLIC OF SOUTH AFRICA AND RETURN.

OP.8411308. (2) BLESSINGS MANTO TRADING (PTY) LTD ID NO 201621055707. (3) DISTRICT: WYNBERG. POSTAL ADDRESS: 100 RAYMOND MHLABA CRESCENT, MANDELA PARK, KHAYELITSHA, 7784. (4) NEW APP (LATE RENEWAL). (5) 1 X 9 PASSENGERS. (6) THE CONVEYANCE OF OTHER. (7) AUTHORITY: SCHOLAR SERVICE

THE CONVEYANCE OF LEARNERS FROM THEIR RESIDENCES SITUATED IN KHAYELITSHA TO THEIR RESPECTIVE SCHOOL NAMELY SIVUYISENI PRIMARY AND RETURN. TIMETABLE

MORNING : 06H00 - 08H00 AFTERNOON : 14H30 - 16H00 CHARTER SERVICE

FROM PICK UP POINTS WITHIN A RADIUS OF 35 KILOMETRES FROM PLACE OF BUSINESS SITUATED AT 100 RAYMOND MHLABA CRESCENT, MANDELA PARK TO POINTS WITHIN THE REPUBLIC OF SOUTH AFRICA AND RETURN.

OP.8411309. (2) RYKLIEF FAROUK F ID NO 7806115206081. (3) DISTRICT: WYNBERG. POSTAL ADDRESS: 17 WARBRECK STREET, LANSDOWNE, 8001. (4) NEW APPLICATION. (5) 1 X 10 PASSENGERS. (6) THE CONVEYANCE OF OTHER. (7) AUTHORITY: CHARTER SERVICE

FROM THE HOLDER'S PLACE OF BUSINESS SITUATED AT NO. 17 WARBRECK STREET, LANSDOWNE TO POINTS WITHIN THE REPUBLIC OF SOUTH AFRICA AND RETURN. STAFF SERVICE

FROM RESIDENCES IN PHILLIPPI, SAMORA MACHEL, MANENBERG, HANOVER PARK, GRASSY PARK, MITCHELL'S PLAIN, LANGA, HEINZPARK, WOODSTOCK, SALT RIVER, DELFT, VALHALLA PARK, ELSIES RIVER, CAPRICORN AND MAITLAND TO ATLANTIC LAUNDRY SOLUTTIONS IN SALT RIVER AND RETURN AS PER TIMETABLE. TIMETABLE:

MORNINGS: 03H00 TO 05H00 AFTERNOONS: 10H00 TO 12H00 SCHOLAR SERVICE

FROM RESIDENCES IN WYNBERG, OTTERY, PLUMSTEAD, RETREAT AND TOKAI TO DARUL-IHSAAN TAHFEETH IN OTTERY AND RETURN AS PER TIMETABLE. TIMETABLE:

MORNINGS: 06H30 TO 08H00 AFTERNOONS: 14H30 TO 15H00 FRIDAYS: 12H30 TO 13H00

OP.8411314. (2) ISAACS GHURSWIN AMBROSE GA ID NO 9205035166087. (3) DISTRICT: WYNBERG. POSTAL ADDRESS: 1 CHESTNUT STREET, BONTEHEUWEL, 7764. (4) NEW APPLICATION. (5) 1 X 16 PASSENGERS. (6) THE CONVEYANCE OF OTHER. (7) AUTHORITY: STAFF SERVICE

THE CONVEYANCE OF STAFF FROM RESIDENCES IN KHAYELITSHA, PHILLIPI, LANGA, GUGULETHU AND DELFT TO THEIR PLACE OF EMPLOYMENT AND RETURN. TIMETABLE:

MORNINGS: 06H00 TO 18H00 AFTERNOONS: 18H00 TO 06H00

SAME ROUTE.

OP.8411315. (2) BOMVANA BUYISILE B ID NO 7305115640084. (3) DISTRICT: BELLVILLE. POSTAL ADDRESS: 14482 DAZA STREET, BLOEKOMBOS, KRAAIFONTEIN, 7570. (4) NEW APPLICATION. (5) 1 X 16 PASSENGERS. (6) THE CONVEYANCE OF OTHER. (7) AUTHORITY: CHARTER SERVICE FROM THE HOLDER'S PLACE OF BUSINESS SITUATED AT NO. 14482 DAZA STREET, BLOEKOMBOS, KRAAIFONTEIN TO POINTS WITHIN THE REPUBLIC OF SOUTH AFRICA AND RETURN. OP.8411316. (2) BOMVANA BUYISILE B ID NO 7305115640084. (3) DISTRICT: BELLVILLE. POSTAL ADDRESS: 14482 DAZA STREET, BLOEKOMBOS, KRAAIFONTEIN, 7570. (4) NEW APPLICATION. (5) 1 X 16 PASSENGERS. (6) THE CONVEYANCE OF OTHER. (7) AUTHORITY: CHARTER SERVICE FROM THE HOLDER'S PLACE OF BUSINESS SITUATED AT NO. 14482 DAZA STREET, BLOEKOMBOS, KRAAIFONTEIN TO POINTS WITHIN THE REPUBLIC OF SOUTH AFRICA AND RETURN. OP.8411331. (2) CAIN NATASHA RENE NR ID NO 7611090137081. (3) DISTRICT: BELLVILLE. POSTAL ADDRESS: 55 LAIN STREET, LEIDEN, DELFT, 7100. (4) NEW APPLICATION. (5) 1 X 16 PASSENGERS. (6) THE CONVEYANCE OF OTHER. (7) AUTHORITY: SCHOLAR SERVICE THE CONVEYANCE OF LEARNERS FROM RESIDENCES IN BELHAR TO BARDALE PRIMARY SCHOOL AND RETURN AS PER TIMETABLE. TIMETABLE: MORNINGS: 06H00 TO 08H00 AFTERNOONS: 13H00 TO 14H45 OP.8411333. (2) NERO JACOBUS J ID NO 7408075198083. (3) DISTRICT: BELLVILLE. POSTAL ADDRESS: POSBUS 22, MOLSVLEI, 8202. (4) NEW APPLICATION. (5) 1 X 16 PASSENGERS. (6) THE CONVEYANCE OF OTHER. (7) AUTHORITY: SCHOLAR SERVICE THE CONVEYANCE OF LEARNERS FROM RESIDENCES IN BELHAR TO BELHAR ISLAMIC PRIMARY SCHOOL AND RETURN AS PERR TIMETABLE. TIMETABLE: MORNINGS: 07H00 TO 08H00 AFTERNOONS; 13H30 TO 14H00 OP.8411335. (2) ADAM NAMHLA CYNTHIA NC ID NO 8404230263085. (3) DISTRICT: EERSTE RIVER. POSTAL ADDRESS: 38 NAPIER STREET, EESTER RIVER, EESTER RIVER, 7100. (4) NEW APPLICATION. (5) 1 X 16 PASSENGERS. (6) THE CONVEYANCE OF OTHER. (7) AUTHORITY: SCHOLAR SERVICE THE CONVEYANCE OF LEARNERS FROM RESIDENCES IN EERSTE RIVER TO REGINA COELI CATHOLIC PRIMARY SCHOOL AND RETURN AS PER TIMETABLE. TIMEATBLE: MORNINGS: 05H00 TO 08H00 AFTERNOONS: 13H30 TO 15H00 OP.8411337. (2) YOYO MZUKISI M ID NO 8610235837083. (3) DISTRICT: VREDENBURG. POSTAL ADDRESS: 83 HANNA PARK STREET, ONGEGUND LOUWVILLE, VREDENBURG, 7380. (4) NEW APPLICATION. (5) 1 X 15 PASSENGERS. (6) THE CONVEYANCE OF OTHER. (7) AUTHORITY: CHARTER SERVICE FROM HOLDER'S PLACE OF BUSINESS SITUATED AT 15811 HANNA PARK LOUWVILLE. SALDANHA TO POINTS WITHIN THE REPUBLIC OF SOUTH AFRICA AND RETURN ALONG THE

OP.8411338. (2) MINIYEZA SOKOMENI MS ID NO 7607076147086. (3) DISTRICT: KUILSRIVIER. POSTAL ADDRESS: 22356 INYANGA STREET, NO 7, DELFT, 7100. (4) NEW APPLICATION. (5) 1 X 16 PASSENGERS. (6) THE CONVEYANCE OF OTHER. (7) AUTHORITY: SCHOLAR SERVICE

THE CONVEYANCE OF LEARNERS FROM RESIDENCES IN DELT TO BELVUE PRIMARY SCHOOL AND RETURN AS PER TIMETABLE. TIMETABLE:

MORNINGS: 07H00 TO 08H00 AFTERNOONS: 14H00 TO 15H00

OP.8411344. (2) TSHANDA VELILE V ID NO 7010295361085. (3) DISTRICT: KUILSRIVIER. POSTAL ADDRESS: NO.3 MGOGOSHE STREET, EXT. 4, MFULENI, 7100. (4) NEW APPLICATION. (5) 1 X 15 PASSENGERS. (6) THE CONVEYANCE OF OTHER. (7) AUTHORITY: MINIBUS TAXI SERVICE

-----

408 MFULENI - BELLVILLE

FROM TAXI RANK IN MAIN ROAD MFULENI, LEFT INTO EERSTE RIVER WAY, LEFT INTO ROTTERDAM ROAD, LEFT INTO HINDLE ROAD, RIGHT INTO SILVERSAND, LEFT INTO NELSON MANDELA DRIVE, RIGHT ONTO OFF-RAMP R300, ONTO R300, LEFT INTO STRAND ROAD WHICH BECOMES VOORTREKKER ROAD, LEFT INTO BELLRAIL ROAD AT STIKLAND, ALONG BELLRAIL ROAD OVER MODDERDAM ROAD INTO BELLVILLE TAXI RANK BELLVILLE AND RETURN ALONG THE SAME ROUTE. M18 MFULENI - SOMERSET WEST

FROM TAXI RANK MAIN ROAD, MFULENI, TURN RIGHT INTO EERSTE RIVER WAY, TURN LEFT INTO OLD FAURE ROAD, TURN RIGHT ALONG BADEN POWELL DRIVE, TURN LEFT INTO N2, TURN LEFT INTO VICTORIA ROAD, TURN RIGHT INTO ANDRIES PRETORIUS STREET, TURN LEFT INTO CHURCH STREET INTO OK BAZAAR TAXI RANK, SOMERSET WEST AND RETURN VIA THE SAME ROUTE. U99 MFULENI - STELLENBOSCH

FROM MFULENI TRANSPORT INTERCHANGE SITUATED OFF O.NGUBELANI STREET, LEFT INTO MTAMVUNA STREET, RIGHT O. NGUBELANI STREET, PROCEED STRAIGHT ALONG O. NGUBELANI STREET LEFT INTO MFULENI MAIN ROAD RIGHT INTO EERSTE RIVER WAY LEFT INTO OLD FAURE ROAD, LEFT INTO BADEN POWELL DRIVE (R310) PROCEED STRAIGHT ALONG BADEN POWELL DRIVE (R310) RIGHT INTO POLKADRAAI WHICH BECOMES ADAM TAS DRIVE RIGHT INTO DORP STREET LEFT INTO R44 LEFT INTO ADAM TAS ROAD, LEFT INTO PARKING AREA (EAST) AT STELLENBOSCH RAILWAY STATION AND RETURN ALONG THE SAME ROUTE. Q78 MFULENI - IDUTYWA

FROM MFULENI TAXI RANK IN MAIN ROAD LEFT INTO EERSTERIVER WAY LEFT INTO ROTTERDAM ROAD LEFT INTO MIDDLE ROAD RIGHT ONTO R300 ONTO N1 ALONG INTO BEAUFORT WEST RIGHT ONTO R61, COFIMVABA TURN RIGHT TO TSOMO, MGQAMAKWE, BUTTERWORTH, IDUTYWA AND RETURN ALONG THE SAME ROUTE. P95 MFULENI - GATYANA

FROM MFULENI TAXI RANK IN EERSTE RIVER THEN LEFT INTO HINDLE ROAD RIGHT ONTO R300 ONTO N1 ALONG GRAAFF REINET, CRADOCK, TARKASTAD, QUEENSTOWN PASS THROUGH TURN LEFT OVER THE BRIDGE INTO COFIMVABA RIGHT INTO TSOMO ALONG NGQAMAKHWE, NDABKAZI, GCUMA, IDUTYWA UNTIL GATYANA AND RETURN TO THE SAME PLACE

D89 MFULENI - EAST LONDON

FROM TAXI RANK IN MAIN ROAD MFULENI, INTO MAIN ROAD, LEFT INTO EERSTE RIVER WAY, LEFT INTO ROTTERDAM ROAD, LEFT INTO HINDLE ROAD, RIGHT ONTO R300, ONTO N1, ALONG N1 TO BEAUFORT WEST, RIGHT INTO R61, ALONG R61 TO EAST LONDON AND RETURN ALONG THE SAME ROUTE. E57 MFULENI - PORT ELIZABETH

\_\_\_\_\_

FROM TAXI RANK IN MFULENI, INTO MAIN ROAD, RIGHT INTO EERSTE RIVER WAY, LEFT ONTO N2, ALONG N2 TO PORT ELIZABETH, LEFT INTO IBHAYI, OVER UITENHAGE ROAD, INTO NTSHEKISA ROAD, LEFT INTO NORBONGO ROAD TO TAXI RANK AT NJOLI SQUARE PORT ELIZABETH AND RETURN ALONG THE SAME ROUTE. E56 MFULENI - MACLEAR

FROM TAXI RANK IN MFULENI, INTO MAIN ROAD, LEFT INTO EERSTE RIVER WAY, LEFT INTO ROTTERDAM ROAD, LEFT INTO HINDLE ROAD, RIGHT ONTO R300, ONTO N1, ALONG N1 TO HANOVER, RIGHT INTO R56, ALONG R56 TO TAXI RANK IN MACLEAR AND RETURN ALONG THE SAME ROUTE. E55 MFULENI - UMTATA

FROM TAXI RANK IN MFULENI, INTO MAIN ROAD, LEFT INTO EERSTE RIVER WAY, LEFT INTO ROTTERDAM ROAD, LEFT INTO HINDLE ROAD, RIGHT ONTO R300, ONTO N1, ALONG N1 TO BEAUFORT WEST, RIGHT INTO R61, ALONG R61 TO UMTATA WHICH BECOMES MAIN ROAD UMTATA, TO TAXI RANK IN MAIN ROAD UMTATA AND RETURN ALONG THE SAME ROUTE.

**T83 MFULENI - EAST LONDON** 

FROM MFULENI PUBLIC TRANSPORT INTERCHANGE, SITUATED C/O MFULENI MAIN ROAD AND NQUBELANI ROAD, RIGHT INTO MFULENI MAIN ROAD, LEFT INTO EERSTE RIVER WAY, LEFT INTO FAURE - KLIPFONTEIN ROAD, LEFT INTO HINDLE ROAD, RIGHT ONTO THE R300, ONTO THE N1 PROCEED ALONG THE N1 TO BEAUFORT WEST, RIGHT INTO R61 TOWARDS GRAAFF - REINET, TURN RIGHT INTO PORT ELIZABETH, THROUGH JANSENVILLE, SOMERSET EAST, ADELAIDE, ALICE, FORT BEAUFORT, MADALA, KING WILLIAMS TOWN, BISHO, MDANTSHANE, EAST LONDON AND RETURN ALONG THE SAME ROUTE.

**T84 MFULENI - WILLOWVALE** 

FROM MFULENI PUBLIC TRANSPORT INTERCHANGE, SITUATED C/O MFULENI MAIN ROAD AND NQUBELANI ROAD, RIGHT INTO MFULENI MAIN ROAD, LEFT INTO EERSTE RIVER WAY, LEFT INTO FAURE - KLIPFONTEIN ROAD,LEFT INTO HINDLE ROAD, RIGHT ONTO THE R300, ONTO THE N1 PROCEED ALONG THE N1 TO BEAUFORT WEST, RIGHT INTO R61 COFIMVABA, TURN RIGHT INTO TSOMO, NGQAMAKWE, BUTTERWORTH, IDUTYWA, TURN RIGHT R410 GATYANE, SHUNSHINE RAND WILLOWVALE AND RETURN. M56 MFULENI - TSOLO

-----

FROM MFULENI VIA PAARL, WORCESTER, TOUWSRIVER, LAINGSBURG, LEEU-GAMKA, BEAUFORT-WEST, THREE SISTERS, RICHMOND, MIDDLEBURG, STEYNSBURG, MOLTENO, DORDRECHT, INDWE, ELLIOT, MACLEAR TO REPUBLIC OF SOUTH AFRICAS/TRANSKEI BORDER AT TSOLO AND RETURN: SUBJECT TO THE CONDITION THAT NO PERSONS MAY BE PICKED UP ON THE FORWARD JOURNEY AFTER LEAVING MFULENI AND ON THE RETURN JOURNEY NO PERSONS MAY BE SET DOWN BEFORE REACHING MFULENI. M54 MFULENI - EAST LONDON VIA KING WILLIAM'S TOWN

FROM MFULENI VIA SOMERSET WEST, SWELLENDAM, RIVERSDALE, GEORGE, KNYSNA, HUMANSDORP, PORT ELIZABETH, GRAHAMSTOWN TO RSA/CISKEI BORDER AT FISH RIVER NEAR PEDDIE AND FROM RSA/CISKEI BORDER AT RAYI TO EAST LONDON VIA KING WILLIAM'S TOWN AND RETURN SUBJECT TO THE CONDITION THAT NO PERSONS MAY BE PICKED UP ON THE FORWARD JOURNEY AFTER LEAVING MFULENI AND ON THE RETURN JOURNEY NO PERSONS MAY BE SET DOWN BEFORE REACHING MFULENI.

OP.8411345. (2) TSHANDA VELILE V ID NO 7010295361085. (3) DISTRICT: KUILSRIVIER. POSTAL ADDRESS: NO.3 MGOGOSHE STREET, EXT. 4, MFULENI, 7100. (4) NEW APPLICATION. (5) 1 X 15 PASSENGERS. (6) THE CONVEYANCE OF OTHER. (7) AUTHORITY: MINIBUS TAXI SERVICE

#### 408 MFULENI - BELLVILLE

-----

FROM TAXI RANK IN MAIN ROAD MFULENI, LEFT INTO EERSTE RIVER WAY, LEFT INTO ROTTERDAM ROAD, LEFT INTO HINDLE ROAD, RIGHT INTO SILVERSAND, LEFT INTO NELSON MANDELA DRIVE, RIGHT ONTO OFF-RAMP R300, ONTO R300, LEFT INTO STRAND ROAD WHICH BECOMES VOORTREKKER ROAD, LEFT INTO BELLRAIL ROAD AT STIKLAND, ALONG BELLRAIL ROAD OVER MODDERDAM ROAD INTO BELLVILLE TAXI RANK BELLVILLE AND RETURN ALONG THE SAME ROUTE. M18 MFULENI - SOMERSET WEST

-----

FROM TAXI RANK MAIN ROAD, MFULENI, TURN RIGHT INTO EERSTE RIVER WAY, TURN LEFT INTO OLD FAURE ROAD, TURN RIGHT ALONG BADEN POWELL DRIVE, TURN LEFT INTO N2, TURN LEFT INTO VICTORIA ROAD, TURN RIGHT INTO ANDRIES PRETORIUS STREET, TURN LEFT INTO CHURCH STREET INTO OK BAZAAR TAXI RANK, SOMERSET WEST AND RETURN VIA THE SAME ROUTE. U99 MFULENI - STELLENBOSCH

FROM MFULENI TRANSPORT INTERCHANGE SITUATED OFF O.NGUBELANI STREET, LEFT INTO MTAMVUNA STREET, RIGHT O. NGUBELANI STREET, PROCEED STRAIGHT ALONG O. NGUBELANI STREET LEFT INTO MFULENI MAIN ROAD RIGHT INTO EERSTE RIVER WAY LEFT INTO OLD FAURE ROAD, LEFT INTO BADEN POWELL DRIVE (R310) PROCEED STRAIGHT ALONG BADEN POWELL DRIVE (R310) RIGHT INTO POLKADRAAI WHICH BECOMES ADAM TAS DRIVE RIGHT INTO DORP STREET LEFT INTO R44 LEFT INTO ADAM TAS ROAD, LEFT INTO PARKING AREA (EAST) AT STELLENBOSCH RAILWAY STATION AND RETURN ALONG THE SAME ROUTE. Q78 MFULENI - IDUTYWA

-----

FROM MFULENI TAXI RANK IN MAIN ROAD LEFT INTO EERSTERIVER WAY LEFT INTO ROTTERDAM ROAD LEFT INTO MIDDLE ROAD RIGHT ONTO R300 ONTO N1 ALONG INTO BEAUFORT WEST RIGHT ONTO R61, COFIMVABA TURN RIGHT TO TSOMO, MGQAMAKWE, BUTTERWORTH, IDUTYWA AND RETURN ALONG THE SAME ROUTE. P95 MFULENI - GATYANA

FROM MFULENI TAXI RANK IN EERSTE RIVER THEN LEFT INTO HINDLE ROAD RIGHT ONTO R300 ONTO N1 ALONG GRAAFF REINET, CRADOCK, TARKASTAD, QUEENSTOWN PASS THROUGH TURN LEFT OVER THE BRIDGE INTO COFIMVABA RIGHT INTO TSOMO ALONG NGQAMAKHWE, NDABKAZI, GCUMA, IDUTYWA UNTIL GATYANA AND RETURN TO THE SAME PLACE

**D89 MFULENI - EAST LONDON** 

FROM TAXI RANK IN MAIN ROAD MFULENI, INTO MAIN ROAD, LEFT INTO EERSTE RIVER WAY, LEFT INTO ROTTERDAM ROAD, LEFT INTO HINDLE ROAD, RIGHT ONTO R300, ONTO N1, ALONG N1 TO BEAUFORT WEST, RIGHT INTO R61, ALONG R61 TO EAST LONDON AND RETURN ALONG THE SAME ROUTE. E57 MFULENI - PORT ELIZABETH

EST MFULENI - PURT ELIZA

FROM TAXI RANK IN MFULENI, INTO MAIN ROAD, RIGHT INTO EERSTE RIVER WAY, LEFT ONTO N2, ALONG N2 TO PORT ELIZABETH, LEFT INTO IBHAYI, OVER UITENHAGE ROAD, INTO NTSHEKISA ROAD, LEFT INTO NORBONGO ROAD TO TAXI RANK AT NJOLI SQUARE PORT ELIZABETH AND RETURN ALONG THE SAME ROUTE. E56 MFULENI - MACLEAR

\_\_\_\_\_

FROM TAXI RANK IN MFULENI, INTO MAIN ROAD, LEFT INTO EERSTE RIVER WAY, LEFT INTO ROTTERDAM ROAD, LEFT INTO HINDLE ROAD, RIGHT ONTO R300, ONTO N1, ALONG N1 TO HANOVER, RIGHT INTO R56, ALONG R56 TO TAXI RANK IN MACLEAR AND RETURN ALONG THE SAME ROUTE. E55 MFULENI - UMTATA

FROM TAXI RANK IN MFULENI, INTO MAIN ROAD, LEFT INTO EERSTE RIVER WAY, LEFT INTO ROTTERDAM ROAD, LEFT INTO HINDLE ROAD, RIGHT ONTO R300, ONTO N1, ALONG N1 TO BEAUFORT WEST, RIGHT INTO R61, ALONG R61 TO UMTATA WHICH BECOMES MAIN ROAD UMTATA, TO TAXI RANK IN MAIN ROAD UMTATA AND RETURN ALONG THE SAME ROUTE.

**T83 MFULENI - EAST LONDON** 

FROM MFULENI PUBLIC TRANSPORT INTERCHANGE, SITUATED C/O MFULENI MAIN ROAD AND NQUBELANI ROAD, RIGHT INTO MFULENI MAIN ROAD, LEFT INTO EERSTE RIVER WAY, LEFT INTO FAURE - KLIPFONTEIN ROAD, LEFT INTO HINDLE ROAD, RIGHT ONTO THE R300, ONTO THE N1 PROCEED ALONG THE N1 TO BEAUFORT WEST, RIGHT INTO R61 TOWARDS GRAAFF - REINET, TURN RIGHT INTO PORT ELIZABETH, THROUGH JANSENVILLE, SOMERSET EAST, ADELAIDE, ALICE, FORT BEAUFORT, MADALA, KING WILLIAMS TOWN, BISHO, MDANTSHANE, EAST LONDON AND RETURN ALONG THE SAME ROUTE.

T84 MFULENI - WILLOWVALE

FROM MFULENI PUBLIC TRANSPORT INTERCHANGE, SITUATED C/O MFULENI MAIN ROAD AND NQUBELANI ROAD, RIGHT INTO MFULENI MAIN ROAD, LEFT INTO EERSTE RIVER WAY, LEFT INTO FAURE - KLIPFONTEIN ROAD,LEFT INTO HINDLE ROAD, RIGHT ONTO THE R300, ONTO THE N1 PROCEED ALONG THE N1 TO BEAUFORT WEST, RIGHT INTO R61 COFIMVABA, TURN RIGHT INTO TSOMO, NGQAMAKWE, BUTTERWORTH, IDUTYWA, TURN RIGHT R410 GATYANE, SHUNSHINE RAND WILLOWVALE AND RETURN. M56 MFULENI - TSOLO

FROM MFULENI VIA PAARL, WORCESTER, TOUWSRIVER, LAINGSBURG, LEEU-GAMKA, BEAUFORT-WEST, THREE SISTERS, RICHMOND, MIDDLEBURG, STEYNSBURG, MOLTENO, DORDRECHT, INDWE, ELLIOT, MACLEAR TO REPUBLIC OF SOUTH AFRICAS/TRANSKEI BORDER AT TSOLO AND RETURN: SUBJECT TO THE CONDITION THAT NO PERSONS MAY BE PICKED UP ON THE FORWARD JOURNEY AFTER LEAVING MFULENI AND ON THE RETURN JOURNEY NO PERSONS MAY BE SET DOWN BEFORE REACHING MFULENI. M54 MFULENI - EAST LONDON VIA KING WILLIAM'S TOWN

FROM MFULENI VIA SOMERSET WEST, SWELLENDAM, RIVERSDALE, GEORGE, KNYSNA, HUMANSDORP, PORT ELIZABETH, GRAHAMSTOWN TO RSA/CISKEI BORDER AT FISH RIVER NEAR PEDDIE AND FROM RSA/CISKEI BORDER AT RAYI TO EAST LONDON VIA KING WILLIAM'S TOWN AND RETURN SUBJECT TO THE CONDITION THAT NO PERSONS MAY BE PICKED UP ON THE FORWARD JOURNEY AFTER LEAVING MFULENI AND ON THE RETURN JOURNEY NO PERSONS MAY BE SET DOWN BEFORE REACHING MFULENI.

OP.8411356. (2) PITA MFUNDO M ID NO 7902286000088. (3) DISTRICT: WYNBERG. POSTAL ADDRESS: 59534 MOLEFE STREET, KUYASA, KUYASA, 7784. (4) NEW APPLICATION. (5) 1 X 13 PASSENGERS. (6) THE CONVEYANCE OF OTHER. (7) AUTHORITY: CHARTER SERVICE

-----

FROM PICK UP POINTS WITHIN A RADIUS OF 20 KILOMETRES FROM PLACE OF BUSINESS SITUATED IN 59534 MOLEFE STREET, KUYASA, KHAYELITSHA TO POINTS WITHIN THE REPUBLIC OF SOUTH AFRICA AND RETURN. SCHOLAR SERVICE

THE CONVEYANCE OF LEARNERS FROM THEIR RESIDENCES SITUATED AT KHAYELITSHA, SITE C, SITE B, MAKAZA, DELFT, KUYASA AND LUZUKO TO THEIR RESPECTIVE SCHOOLS NAMELY WALMER ESTATE PRIMARY SCHOOL, HOLY CROSS RC SCHOOL AND PRESTWICH STREET PRIMARY SCHOOL AND RETURN. TIMETABLE

MORNING: 05H00 - 07H50 AFTERNOON: 15H00 - 17H30

OP.8411357. (2) LAKAY MOGAMAT GANIEF MG ID NO 7904175236088. (3) DISTRICT: WYNBERG. POSTAL ADDRESS: 25 COLESBURG CIRCLE, HEIDEVELD, ATHLONE, 7764. (4) NEW APPLICATION. (5) 1 X 22 PASSENGERS. (6) THE CONVEYANCE OF OTHER. (7) AUTHORITY: CHARTER SERVICE

-----

FROM HOLDER'S PLACE OF BUSINESS SITUATED AT 25 COLESBURG CIRCLE HEIDEVELD, ATHLONE TO POINTS WITHIN THE REPUBLIC OF SOUTH AFRICA AND RETURN ALONG THE SAME ROUTE.

OP.8411361. (2) CANDA NTOMBOXOLO N ID NO 7505290431080. (3) DISTRICT: WYNBERG. POSTAL ADDRESS: NO 19 BLOCK G, OLD FLATS, LANGA, 7455. (4) NEW APPLICATION. (5) 1 X 15 PASSENGERS. (6) THE CONVEYANCE OF OTHER. (7) AUTHORITY: SCHOLAR SERVICE

THE CONVEYANCE OF LEARNERS FROM THEIR PLACE OF RESIDENCES SITUATED IN DELFT TO THEIR RESPECTIVE SCHOOLS NAMELY FACTRETON PRIMARY AND WINDERMERE PRIMARY SCHOOLS AND RETURN ALONG THE SAME ROUTE. TIME TABLE

MORNINGS: 06H00-08H00 AFTERNOONS: 13H30-16H00

OP.8411362. (2) MBOLOMPO ZOLA Z ID NO 6710055855082. (3) DISTRICT: WYNBERG. POSTAL ADDRESS: 482 NDLELA STREET, NEW CROSS ROADS, GUGULETU, 7755. (4) NEW APPLICATION. (5) 1 X 15 PASSENGERS. (6) THE CONVEYANCE OF OTHER. (7) AUTHORITY: E43 SAMORA MACHEL - CAPE TOWN

-----

FROM SAMORA MACHEL, INTO CHRIS HANI CRESCENT, RIGHT INTO OLIVER THAMBO DRIVE, RIGHT INTO VANGUARD DRIVE, LEFT ONTO N2, ALONG N2 WHICH BECOMES SETTLERS WAY, WHICH BECOMES EASTERN BOULEVARD, LEFT INTO OSWALD PIROW STREET, RIGHT ONTO TOP DECK CAPE TOWN RAILWAY STATION CAPE TOWN AND RETURN ALONG THE SAME ROUTE SUBJECT TO THE CONDITION THAT ON THE FORWARD JOURNEY NO PASSENGERS ARE PICKED -UP AFTER LEAVING SAMORA MACHEL AND ON THE RETURN JOURNEY NO PASSENGERS ARE DROPPED -OFF BEFORE REACHING SAMORA MACHEL. N77 SAMORA MACHEL - CAPE TOWN

#### \_\_\_\_\_

FROM SAMORA MACHEL, INTO CHRIS HANI CRESCENT, RIGHT INTO OLIVER TAMBO DRIVE, RIGHT INTO VANGUARD DRIVE, LEFT ONTO KLIPFONTEIN ROAD, INTO DURBAN ROAD, INTO ST PETERS ROAD, RIGHT INTO MAIN ROAD MOWBRAY, ALONG MAIN ROAD WHICH BECOMES VICTORIA ROAD, WHICH BECOMES SIR LOWRY ROAD, RIGHT INTO OSWALD PIROW STREET, LEFT INTO TOP DECK, CAPE TOWN RAILWAY STATION CAPE TOWN AND RETURN ALONG THE SAME ROUTE.

125 SAMORA MACHEL - MELKBOSSTRAND - KILLARNEY

FROM SAMORA MACHEL TAXI RANK INITO CHRIS HANI CRESCENT, RIGHT INTO OLIVER DRIVE, RIGHT INTO VANGUARD DRIVE, LEFT ONTO N2, RIGHT INTO VANGUARD DRIVE, LEFT AT OFF-RAMP TO BOSMANSDAM ROAD, PROCEED ALONG BOSMANSDAM ROAD, RIGHT INTO MONTAGU DRIVE, RIGHT AT KOEBERG ROAD, LEFT INTO BLAAUWBERG ROAD, RIGHT INTO MARINE DRIVE TO BLUE PETER HOTEL, PROCEED ALONG OTTO DU PLESSIS DRIVE TO MELKBOSSTRAND AND PROCEED OVER THE R27, WEST COAST ROAD TO N7, RIGHT INTO N7 ALONG N7 TO POTSDAM ROAD, RIGHT INTO POTSDAM ROAD ALONG POTSDAM ROAD TO TAXI RANK AT KILLARNEY AND RETURN ALONG THE SAME ROUTE SUBJECT TO THE CONDITION ONCE THE VEHICLE LEAVES SAMORA MACHEL NO PASSENGERS ARE PICKED UP AND ON THE RETURN JOURNEY NO PASSENGERS SET DOWN BEFORE SAMORA MACHEL IS REACHED. U74 GUGULETHU - UMTATA

#### \_\_\_\_\_

FROM GUGULETHU EYONA PUBLIC INTERCHANGE, RIGHT INTO STEVE BIKO STREET, LEFT INTO KLIPFONTEIN ROAD, RIGHT INTO DUINEFONTEIN ROAD, RIGHT INTO N2 ALONG N2 TO TAXI RANK UMTATA AND RETURN ALONG THE SAME ROUTE. U75 GUGULETHU - QUEENSTOWN

\_\_\_\_\_

FROM GUGULETHU EYONA PUBLIC INTERCHANGE, RIGHT INTO STEVE BIKO STREET, LEFT INTO KLIPFONTEIN ROAD, RIGHT INTO DUINEFONTEIN ROAD, RIGHT INTO N2 ALONG N2, LEFT ONTO R300 PROCEED STRAIGHT ALONG THE R300, RIGHT INTO N1, ALONG N1 TO BEAUFORT WEST, RIGHT INTO R61 ALONG R61 TO ABERDEEN, LEFT ONTO R57 TO GRAAFF - REINET RIGHT TO QUEENSTOWN, RIGHTONTO R61 TO QUEENSTOWN RIGHT INTO ROBINSON STREET, RIGHT INTO CALDEWOOD STREET TO TAXI RANK IN CALDERWOOD STREET, QUEENSTOWN AND RETURN ALONG THE SAME ROUTE. U76 GUGULETHU - TSOLO

#### -----

FROM GUGULETHU EYONA PUBLIC INTERCHANGE, RIGHT INTO STEVE BIKO STREET, LEFT INTO KLIPFONTEIN ROAD, RIGHT INTO DUINEFONTEIN ROAD, RIGHT INTO N2 ALONG N2 LEFT ONTO R300 PROCEED STRAIGHT ALONG THE R300 RIGHT INTO N1 ALONG N1 TO BEAUFORT WEST RIGHT INTO R61, LEFT ONTO N9 TO GRAAFF - REINET ALONG N9 TO MIDDELBURG RIGHT AT R56 TO STEYNSBURG ALONG R56 TO INDWE VIA MACLEAR ALONG R56 TO TSOLO AND RETURN ALONG THE SAME ROUTE. U77 GUGULETHU - TSOLO

\_\_\_\_\_

FROM GUGULETHU EYONA PUBLIC INTERCHANGE, RIGHT INTO STEVE BIKO STREET, LEFT INTO KLIPFONTEIN ROAD, RIGHT INTO DUINEFONTEIN ROAD, RIGHT INTO N2 ALONG N2 LEFT ONTO R300 PROCEED STRAIGHT ALONG THE R300 RIGHT INTO N1 ALONG N1 TO BEAUFORT WEST RIGHT INTO R61, LEFT ONTO N9 TO GRAAFF - REINET ALONG N9 TO MIDDELBURG LEFT INTO R56 TO STEYNBURG INTO MOLTENO, INTO DODRECHT INTO INDWE INTO UGIE INTO MACLEAR TO TSOLO AND RETURN ALONG THE SAME ROUTE. U78 GUGULETHU - MOUNT FLETCHER

FROM GUGULETHU EYONA PUBLIC INTERCHANGE, RIGHT INTO STEVE BIKO STREET, LEFT INTO KLIPFONTEIN ROAD, RIGHT INTO DUINEFONTEIN ROAD, RIGHT INTO N2 ALONG N2 LEFT ONTO R300 PROCEED STRAIGHT ALONG THE R300 RIGHT INTO N1 ALONG N1 TO BEAUFORT WEST RIGHT INTO R61, LEFT ONTO N9 TO GRAAFF - REINET, RIGHT INTO N10 TO CRADOCK, LEFT INTO R61 TO TARKASTAD, RIGHT INTO N6 TO QUEENSTOWN, RIGHT INTO ROBINSON STREET, RIGHT INTO CALDERWOOD STREET, INTO LADY FRERE INTO CALA RIGHT INTO R56 TO ELLIOT INTO MACLEAR, LEFT TO MOUNT FLETCHER AND RETURN ALONG THE SAME ROUTE.

U79 GUGULETHU - KING WILLIAMS TOWN

FROM GUGULETHU EYONA PUBLIC INTERCHANGE, RIGHT INTO STEVE BIKO STREET, LEFT

INTO KLIPFONTEIN ROAD, RIGHT INTO DUINEFONTEIN ROAD, RIGHT INTO N2 ALONG N2 TO KING WILLIAMS TOWN AND RETURN ALONG THE SAME ROUTE. U80 GUGULETHU - LUSIKISIKI

FROM GUGULETHU EYONA PUBLIC INTERCHANGE, RIGHT INTO STEVE BIKO STREET, LEFT INTO KLIPFONTEIN ROAD, RIGHT INTO DUINEFONTEIN ROAD, RIGHT INTO N2 ALONG N2 LEFT ONTO R300 PROCEED STRAIGHT ALONG THE R300 RIGHT INTO N1 ALONG N1 TO BEAUFORT WEST, RIGHT INTO R61, LEFT ONTO N9 TO GRAAF-REINET, RIGHT INTO N10 TO CRADOCK, LEFT INTO R61 TO TARKASTAD, RIGHT INTO N6 TO QUEENSTWON INTO CATHCART RIGHT INTO COFIMVABA INTO ENGCOBO INTO UMTATA LEFT INTO N2 TO QUMBU INTO MOUNT AYLIFF, MOUNT FLETCHER INTO FLAGSTAFF TO LUSIKISIKI AND RETURN ALONG THE SAME ROUTE.

U81 GUGULETHU - PORT ST.JOHNS

FROM GUGULETHU EYONA PUBLIC INTERCHANGE, RIGHT INTO STEVE BIKO STREET, LEFT INTO KLIPFONTEIN ROAD, RIGHT INTO DUINEFONTEIN ROAD, RIGHT INTO N2 ALONG N2 LEFT ONTO R300 PROCEED STRAIGHT ALONG THE R300 RIGHT INTO N1 ALONG N1 TO BEAUFORT WEST RIGHT INTO R61, LEFT ONTO N9 TO GRAAFF - REINET RIGHT INTO N10 TO CRADOCK FROM N10 RIGHT INTO R61 TO TARKASTAD RIGHT INTO N6 TO QUEENSTOWN INTO CATHCART RIGHT INTO COFIMVABA INTO ENGCOBO INTO UMTATA RIGHT INTO BANDINGVILLE INTO LIBODE VIA NTLAZA TO PORT ST.JOHN AND RETURN ALONG THE SAME ROUTE.

U82 GUGULETHU - COFFEE BAY

FROM GUGULETHU EYONA PUBLIC INTERCHANGE, RIGHT INTO STEVE BIKO STREET, LEFT INTO KLIPFONTEIN ROAD, RIGHT INTO DUINEFONTEIN ROAD, RIGHT INTO N2 ALONG N2 LEFT ONTO R300 PROCEED STRAIGHT ALONG THE R300 RIGHT INTO N1 ALONG N1 TO BEAUFORT WEST RIGHT INTO R61, LEFT ONTO N9 TO GRAAFF - REINET, RIGHT INTO N10 TO CRADOCK FROM N10 RIGHT INTO R61 TO TARKASTAD, RIGHT INTO N6 TO QUEENSTOWN INTO CATHCART RIGHT INTO COFIMVABA INTO ENGCOBO INTO UMTATA RIGHT INTO N2 LEFT INTO VIEDGERSVILLE ROAD TO COFFEE BAY AND RETURN ALONG THE SAME ROUTE.

U83 GUGULETHU - LADY FRERE

FROM GUGULETHU EYONA PUBLIC INTERCHANGE, RIGHT INTO STEVE BIKO STREET, LEFT INTO KLIPFONTEIN ROAD, RIGHT INTO DUINEFONTEIN ROAD, RIGHT INTO N2 ALONG N2 LEFT ONTO R300 PROCEED STRAIGHT ALONG THE R300 RIGHT INTO N1 ALONG N1 TO BEAUFORT WEST RIGHT INTO R61 TO ABERDEEN, LEFT ONTO R57 TO GRAAF REINET RIGHT ONTO R61 TO QUEENSTOWN INTO CALDERWOOD STREET TO TAXI RANK IN CALDERWOOD STREET, QUEENSTOWN RIGHT INTO CATHCART STREET ALONG R61 TO TAXI RANK IN LADY FRERE AND RETURN ALONG THE SAME ROUTE. U84 GUGULETHU - BHIZANA

FROM GUGULETHU EYONA PUBLIC INTERCHANGE, RIGHT INTO STEVE BIKO STREET, LEFT INTO KLIPFONTEIN ROAD, RIGHT INTO DUINEFONTEIN ROAD, RIGHT INTO N2 ALONG N2 LEFT ONTO R300 PROCEED STRAIGHT ALONG THE R300 RIGHT INTO N1 ALONG N1 TO BEAUFORT WEST RIGHT INTO R61, LEFT ONTO N9 TO GRAAFF - REINET RIGHT INTO N10 TO CRADOCK FROM N10 RIGHT INTO R61 TO TARKASTAD RIGHT INTO N6 TO QUEENSTOWN INTO CATHCART RIGHT INTO COFIMVABA INTO ENGCOBO INTO UMTATA LEFT INTO N2 TO MOUNT AYLIFF RIGHT INTO R61 TO BHIZANA AND RETURN ALONG THE SAME ROUTE.

U85 GUGULETHU - ELLIOTDALE (XHORHA)

FROM GUGULETHU EYONA PUBLIC INTERCHANGE, RIGHT INTO STEVE BIKO STREET, LEFT INTO KLIPFONTEIN ROAD, RIGHT INTO DUINEFONTEIN ROAD, RIGHT INTO N2 ALONG N2 LEFT ONTO R300 PROCEED STRAIGHT ALONG THE R300 RIGHT INTO N1 ALONG N1 TO BEAUFORT WEST RIGHT INTO R61, LEFT ONTO N9 TO GRAAFF - REINET RIGHT INTO N10 TO CRADOCK FROM N10 RIGHT INTO R61 TO TARKASTAD RIGHT INTO N6 TO QUEENSTOWN INTO CATHCART RIGHT INTO R61 TO COFIMVABA RIGHT TO TSOMO INTO NGQAMAKHWE TO NDABAKAZI LEFT INTO N2 TO BUTTERWORTH INTO IDUTYWA ALONG N2 RIGHT INTO VIEDGERSVILLE INTO MQANDULI TO ELLIOTDALE AND RETURN ALONG THE SAME ROUTE.

**U86 GUGULETHU - MDANTSANE** 

FROM GUGULETHU EYONA PUBLIC INTERCHANGE, RIGHT INTO STEVE BIKO STREET, LEFT INTO KLIPFONTEIN ROAD, RIGHT INTO DUINEFONTEIN ROAD, RIGHT INTO N2 ALONG N2 LTO MDANTSANE AND RETURN ALONG THE SAME ROUTE.

# **U87 GUGULETHU - MDANTSANE**

FROM GUGULETHU EYONA PUBLIC INTERCHANGE, RIGHT INTO STEVE BIKO STREET, LEFT INTO KLIPFONTEIN ROAD, RIGHT INTO DUINEFONTEIN ROAD, RIGHT INTO N2 ALONG N2 LEFT ONTO R300 PROCEED STRAIGHT ALONG THE R300 RIGHT INTO N1 ALONG N1 TO BEAUFORT WEST RIGHT INTO R61, RIGHT INTO R61 TO ABERDEEN RIGHT ONTO R63 TO KEISKAMMAHOEK PROCEED ALONG R352 TO TANDALA LEFT INTO N2 TO KING WILLIAMS TOWN, MDANTSANE AND RETURN ALONG THE SAME ROUTE. U88 GUGULETHU - MATATIELE

FROM GUGULETHU EYONA PUBLIC INTERCHANGE, RIGHT INTO STEVE BIKO STREET, LEFT INTO KLIPFONTEIN ROAD, RIGHT INTO DUINEFONTEIN ROAD, RIGHT INTO N2 ALONG N2 LEFT ONTO R300 PROCEED STRAIGHT ALONG THE R300 RIGHT INTO N1 ALONG N1 TO BEAUFORT WEST RIGHT INTO R61, LEFT ONTO N9 TO GRAAFF - REINET ALONG N9 TO MIDDELBURG LEFT INTO R56 TO STEYNBURG INTO MOLTENO INTO DODRECHT INTO INDWE INTO UGIE INTO MACLEAR LEFT INTO R410 TO MOUNT FLETCHER TO MATATIELE AND RETURN ALONG THE SAME ROUTE. U89 GUGULETHU - TELLE BRIDGE

005 0000EE1110 - 1

FROM GUGULETHU EYONA PUBLIC INTERCHANGE, RIGHT INTO STEVE BIKO STREET, LEFT INTO KLIPFONTEIN ROAD, RIGHT INTO DUINEFONTEIN ROAD, RIGHT INTO N2 ALONG N2 LEFT ONTO R300 PROCEED STRAIGHT ALONG THE R300 RIGHT INTO N1 ALONG N1 TO BEAUFORT WEST, THREE SISTERS, RICHMOND, COLESBERG, VENTERSTAD, BURGERSDORP, ALIWAL NORTH, LADY GREY RIGHT ONTO R393 TO STERKSPRUIT, PALMIET TO TELLE BRIDGE AND RETURN ALONG THE SAME ROUTE. U90 GUGULETHU - JOHANNESBURG

FROM GUGULETHU EYONA PUBLIC INTERCHANGE, RIGHT INTO STEVE BIKO STREET, LEFT INTO KLIPFONTEIN ROAD, RIGHT INTO DUINEFONTEIN ROAD, RIGHT INTO N2 ALONG N2 LEFT ONTO R300 PROCEED STRAIGHT ALONG THE R300 RIGHT INTO N1 ALONG N1 TO BEAUFORT WEST, THREE SISTERS LEFT N12 VICTORIA WEST, BRITSTOWN, HOPE TOWN, KIMBERLEY, WARENTON, BLOEMHOF, VENTERSDORP, POTCHEFSTROOM, JOHANNESBURG STRAIGHT TO PRETORIA AND RETURN ALONG THE SAME ROUTE. U91 GUGULETHU - DURBAN

FROM GUGULETHU EYONA PUBLIC INTERCHANGE, RIGHT INTO STEVE BIKO STREET, LEFT INTO KLIPFONTEIN ROAD, RIGHT INTO DUINEFONTEIN ROAD, RIGHT INTO N2 ALONG N2 LEFT ONTO R300 PROCEED STRAIGHT ALONG THE R300 RIGHT INTO N1 ALONG N1 TO BEAUFORT WEST INTO COLESBURG TO BLOEMFONTEIN INTO KOPIES INTO PARYS INTO VILLIERS INTO SPRINGS INTO N3 INTO HARRISMITH ALONG N3 TO PIETERMARITZBURG INTO N3 VIA ETHEKWINI TO DURBAN AND RETURN ALONG THE SAME ROUTE. U92 GUGULETHU - DURBAN

FROM GUGULETHU EYONA PUBLIC INTERCHANGE, RIGHT INTO STEVE BIKO STREET, LEFT INTO KLIPFONTEIN ROAD, RIGHT INTO DUINEFONTEIN ROAD, RIGHT INTO N2 ALONG N2 LEFT ONTO R300 PROCEED STRAIGHT ALONG THE R300 RIGHT INTO N1 ALONG N1 TO BEAUFORT WEST RIGHT INTO R61 ALONG R61 TO UMTATA LEFT INTO N2 TO KOKSTAD INTO PORT SHEPSTONE ALONG N2 VIA XOPO INTO PIETERMARITZBURG TO DURBAN AND RETURN ALONG THE SAME ROUTE.

OP.8411366. (2) NDOKO NOPHELO PRIMROSE NP ID NO 5909260674087. (3) DISTRICT: WYNBERG. POSTAL ADDRESS: NY126 NO.27, GUGULETU, 7750. (4) ADDITIONAL AUTHORITY, PERMIT NO. 1854495/2 FROM NDOKO NOPHELO PRIMROSE NP (15 X PASSENGERS, DISTRICT: WYNBERG). (5) 1 X 15 PASSENGERS. (6) THE CONVEYANCE OF TAXI PASSENGERS. (7) AUTHORITY: Permit No. 1854495/2

ADDITIONAL AUTHORITY

MINIBUS TAXI SERVICE

P28 GUGULETU - CENTURY CITY

FROM GUGULETU TAXI RANK, INTO NY1 LEFT INTO KLIPFONTEIN ROAD, RIGHT INTO DUINEFONTEIN ROAD, LEFT INTO N2, RIGHT INTO VANGUARD DRIVE, PROCEED TO N7, LEFT BOSMANSDAM, TURN LEFT INTO RATANGA ROAD, LEFT INTO CENTURY CITY RANK BACK TO RATANGA ROAD LEFT BOSMANSDAM TO N7 PROCEED TO VANGUARD DRIVE, LEFT DUINEFONTEIN ROAD RIGHT VALHALLA DRIVE, PROCEED TO NY1, LEFT INTO NY108 RIGHT NY6. LEFT NY5, RIGHT NY78, RIGHT INTO NY3A, RIGHT INTO NY1, RIGHT INTO EYONA RANK.

OP.8411368. (2) AFRICAN HOOPOE TOURS CC ID NO 200209571323. (3) DISTRICT: CAPE TOWN. POSTAL ADDRESS: 10409 HOWARD HAMLET, UNIVERSITY DRIVE, PINELANDS, 7405 C/O HUMAN RIGHTS CONSULTANCY D MILLER, POSTNET SUITE NO 156, PRIVATE BAG X103, N1 CITY, 7463. (4) NEW APPLICATION. (5) 1 X 19 PASSENGERS. (6) THE CONVEYANCE OF OTHER. (7) AUTHORITY: CHARTER SERVICE

FROM PLACE OF BUSINESS SITUATED AT SKY PARK MUNICH AND MANHATTEN ROADS, AIRPORT INDUSTRIA TO POINTS WITHIN THE REPUBLIC OF SOUTH AFRICA AND RETURN.

OP.8411369. (2) VAN NIEL SEBASTIAN CHRISTOPHER SC ID NO 7703235135086. (3) DISTRICT: GANYESA. POSTAL ADDRESS: 35 ASTRA AVENUE, ELSIES RIVER, ELSIES RIVER, 7490. (4) NEW APPLICATION. (5) 1 X 5 PASSENGERS. (6) THE CONVEYANCE OF OTHER. (7) AUTHORITY: METERED TAXI SERVICE

WITH A PICK UP RADIUS OF 35 KILOMETRES FROM PLACE OF BUSINESS SITUATED AT 35 ASTRA AVENUE, RIVERTON, ELSIES RIVER AND RETURN.

OP.8411381. (2) AGULHAS SCHOOL OF SKILLS ID NO 1155002800004. (3) DISTRICT: BREDASDORP. POSTAL ADDRESS: P.O. BOX 17, NAPIER, 7270 C/O J J D TAXI ASSOCIATION 3A WALTON ROAD, RETREAT, 7945. (4) ADDITIONAL AUTHORITY, PERMIT NO. 1900285/0 FROM AGULHAS SCHOOL OF SKILLS (50 X PASSENGERS, DISTRICT: BREDASDORP). (5) 1 X 50 PASSENGERS. (6) THE CONVEYANCE OF OTHER. (7) AUTHORITY:

Permit No. 1900285/0 ADDITIONAL AUTHORITY

### CHARTER SERVICE

FROM PLACE OF BUSINESS SITUATED AT NAPIER TO POINTS WITHIN THE REPUBLIC OF SOUTH AFRICA AND RETURN.

OP.8411385. (2) AGULHAS SCHOOL OF SKILLS ID NO 1155002800004. (3) DISTRICT: BREDASDORP. POSTAL ADDRESS: P.O. BOX 17, NAPIER, 7270 C/O J J D TAXI ASSOCIATION 3A WALTON ROAD, RETREAT, 7945. (4) ADDITIONAL AUTHORITY, PERMIT NO. 1902608/0 FROM AGULHAS SCHOOL OF SKILLS (22 X PASSENGERS, DISTRICT: BREDASDORP). (5) 1 X 22 PASSENGERS. (6) THE CONVEYANCE OF OTHER. (7) AUTHORITY:

Permit No. 1902608/0 ADDITIONAL AUTHORITY

CHARTER SERVICE

\_\_\_\_\_

FROM PLACE OF BUSINESS SITUATED AT NAPIER TO POINTS WITHIN THE REPUBLIC OF SOUTH AFRICA AND RETURN.

OP.8411387. (2) AGULHAS SCHOOL OF SKILLS ID NO 1155002800004. (3) DISTRICT: CAPE TOWN. POSTAL ADDRESS: P.O. BOX 17, NAPIER, 7270 C/O J J D TAXI ASSOCIATION 3A WALTON ROAD, RETREAT, 7945. (4) ADDITIONAL AUTHORITY, PERMIT NO. 1900284/0 FROM AGULHAS SCHOOL OF SKILLS (51 X PASSENGERS, DISTRICT: CAPE TOWN). (5) 1 X 51 PASSENGERS. (6) THE CONVEYANCE OF OTHER. (7) AUTHORITY:

Permit No. 1900284/0 ADDITIONAL AUTHORITY

CHARTER SERVICE

FROM PLACE OF BUSINESS SITUATED AT NAPIER TO POINTS WITHIN THE REPUBLIC OF SOUTH AFRICA AND RETURN.

OP.8411388. (2) MATROSS MALEBO PHENEAS MP ID NO 5001016383088. (3) DISTRICT: WYNBERG. POSTAL ADDRESS: ICE CREAM PARLOUR SHOP NO 29, CHARLESVILLE SHOPPING CENTRE, MONTANA, 7490. (4) NEW APPLICATION. (5) 1 X 15 PASSENGERS. (6) THE CONVEYANCE OF OTHER. (7) AUTHORITY: CHARTER SERVICE

FROM A PLACE OF BUSINESS SITUATED AT DAIRY MAID HOSTEL, NY 111, SECTION 3 ROOM F4, GUGULETHU TO POINTS WITHIN THE REPUBLIC OF SOUTH AFRICA AND RETURN. SCHOLAR SERVICE THE CONVEYANCE OF LEARNERS FROM THEIR PLACE OF RESIDENCES IN MONTANA,V CHARLSEVILLE, GUGULETHU, NEW CROSS, NYANGA, ZWELITSHA DRIVE TO THEIR RESPECTIVE SCHOOL NAMELY HILLCREST PRIMARY SCHOOL, OBSERVATORY JUNIOR SCHOOL, WESLEY PRACTISING SCHOOL, KIDDIES COLLEGE PRESCHOOL PLAIN PRIMARY SCHOOL AND RETURN. TIME TABLE MORNINGS - 05H30-08H00 AFTERNOONS - 13H30-16H00 OP.8411404. (2) SOLOMONS SHAMEEG S ID NO 7803065179087. (3) DISTRICT: WYNBERG. POSTAL ADDRESS: 10A PERIVALE ROAD, LOTUS RIVER, 7941. (4) NEW APPLICATION. (5) 1 X 4 PASSENGERS. (6) THE CONVEYANCE OF OTHER. (7) AUTHORITY: METERED TAXI SERVICE FROM THE HOLDER'S PLACE OF BUSINESS SITUATED AT 10A PERIVALE ROAD LOTUS RIVER TO PLACES WITHIN ARADIUS OF 35 KILOMETRES AND RETURN ALONG THE SAME ROUTE. TARIFFS START (FLAG FALL): R15.00 RATE - PER KILOMETRE: R13.00 WAITING RATE - PER HOUR: R60.00 OP.8411409. (2) LEEKE MOOTLI PAULOS MP ID NO 8305155574085. (3) DISTRICT: CALEDON. POSTAL ADDRESS: PO BOX 424, VILLIERSDORP, 6848. (4) NEW APPLICATION. (5) 1 X 16 PASSENGERS. (6) THE CONVEYANCE OF OTHER. (7) AUTHORITY: 965 VILLIERSDORP - GRABOUW VIA VYEBOOM FROM TAXI RANK IN VILLIERSDORP ALONG THE VYEBOOM ROAD TO VYEBOOM BACK ALONG THE VYEBOOM ROAD TO GRABOUW AND RETURN ALONG THE SAME ROUTE. K94 GONIWE PARK VILLIERSDORP - GRABOUW FROM TAXI RANK IN BEGONIA STREET, GONIWE PARK, VILLIERSDORP ALONG BUITEKANT STREET, RIGHT ONTO R321ALONG R321 TO GRABOUW IN TAXI RANK DROP OFF AND RETURN ALONG THE SAME ROUTE TO VILLIERSDORP TAXI RANK. **K95 GONIWE PARK VILLIERSDORP - CALEDON** FROM TAXI RANK VILLIERSDORP ALONG RIGHT SIDE R43, LEFT THEEWATERSKLOOFDAM TO N2 ALONG N2 LEFT SIDE TO CALEDON TAXI RANK DROP OFF AND RETURN ALONG THE SAME ROUTE TO VILLIERSDORP. E18 GONIWE PARK VILLIERSDORP - SOMERSET WEST FROM TAXI RANK IN BEGONIA STREET GONIWE PARK VILLIERSDORP, ALONG BUITEKANT STREET, RIGHT INTO R321, ALONG R321 TO GRABOUW, RIGHT INTO MAIN ROAD GRABOUW, ALONG MAIN ROAD WHICH BECOMES OU KAAPSE ROAD, RIGHT INTO N2, ALONG N2, RIGHT INTO VICTORIA ROAD SOMERSET WEST, INTO ANDRIES PRETORIUS STREET, INTO CHURCH STREET TO TAXI RANK AT O K BAZAARS SOMERSET WEST AND RETURN ALONG THE SAME ROUTE. E7 GONIWE PARK VILLIERSDORP - BELLVILLE FROM TAXI RANK IN BEGONIA STREET GONIWE PARK VILLIERSDORP, ALONG BUITEKANT STREET, RIGHT INTO R321, ALONG R321 TO GRABOUW, RIGHT INTO MAIN ROAD GRABOUW, ALONG MAIN ROAD WHICH BECOMES OU KAAPSE ROAD, RIGHT INTO N2, ALONG N2, RIGHT INTO VICTORIA ROAD SOMERSET WEST, INTO ANDRIES PRETORIUS STREET, INTO CHURCH STREET TO TAXI RANK AT O K BAZAARS SOMERSET WEST, INTO ANDRIES PRETORIUS STREET, INTO VICTORIA STREET, RIGHT INTO N2, ALOONG N2, RIGHT INTO R102, ALONG R102 WHICH BECOMES STRAND ROAD, WHICH BECOMES RIEBEECK ROAD KUILSRIVER, WHICH BECOMES STRAND ROAD BELLVILLE, INTO INTO VOORTREKKER ROAD, LEFT INTO BELLRAIL ROAD TO TAXI RANK IN BELLVILLE AND RETURN ALONG THE SAME ROUTE. E38 VILLIERSDORP - HIGH NOON FROM TAXI RANK IN MAIN ROAD VILLIERSDORP, ONTO R43, ALONG R43 TO TURN-OFF

TO HIGH NOON, LEFT AT TURN-OFF TO FARM HIGH NOON AND RETURN ALONG THE SAME ROUTE.

G29 GONIWE PARK VILLIERSDORP - WORCESTER

VANAF TAXI STAANPLEK TE TELEFOONHOKKIES TE GONIWE PARK VILLIERSDORP, REGS IN MAMESILLASTRAAT, LINKS IN BUITEKANTSTRAAT, LANGS VILLIERSDORP PAD (R43), LANGS HOOF PAD 298 (OU RAWSONVILLE PAD), LANGS DURBANSTRAAT, REGS IN LESUEURSTRAAT TOT BY TAXI STAANPLEK TE LESUEURSTRAAT WORCESTER EN TERUG OOR OOR DIESELFDE ROETE. J47 VILLIERSDORP - GRABOUW

VANAF TAXI STAANPLEK IN HOOFSTRAAT, VILLIERSDORP OP R43 NA TAXI STAANPLEK IN GRABOUW EN LEEG TERUG. N59 VILLIERSDORP - HERMANUS AND KLEINMOND

FROM TAXI RANK RIGHT SIDE INTO R43, TURN LEFT SIDE TO CALEDON ROAD RIGHT TO HERMANUS IN ZWELITSHA DROP OFF. N60 VILLIERSDORP - FRANSCHHOEK

FROM TAXI RANK RIGHT R43 TURN RIGHT TO FRANSCHHOEK DROP OFF AND RETURN TO SAME ROAD VILLIERSDORP. Y32 VILLIERSDORP - CLANWILLIAM

FROM TAXI RANK IN VILLIERSDORP TO GRABOUW STREET, INTO MAIN ROAD, ONTO THE N2, PROCEED TO SOMERSET WEST, LEFT ONTO THE R44 TO STELLENBOSCH, ALONG THE R44 TO WELLINGTON, MALAN STOENDAL, HERMON, HALE, MANSHOF AND RETURN ALONG THE R44 TO THE N7 TO CITRUSDAL, TO CLANWILLIAM. 627 GRABOUW - MOUNT FLETCHER

FROM TAXI RANK IN GRABOUW, INTO MAIN ROAD, LEFT INTO R321, ALONG R321 THROUGH VILLIERSDORP, ALONG R43, RIGHT INTO N1, ALONG N1 TO BEAUFORT WEST, RIGHT INTO R61 THROUGH GRAAFF REINETTE, ALONG N9 TO MIDDLEBURG, ALONG R56 THROUGH STEYNSBURG, MOLTENO, DORDRECHT, INDWE, ELLIOT, UGIE, MACLEAR TO MOUNT FLETCHER AND RETURN ALONG THE SAME ROUTE. D74 GONIWE PARK VILLIERSDORP - MATATIELE

\_\_\_\_\_

FROM TAXI RANK IN GONIWE PARK VILLIERSDORP, INTO TAXI RANK AT VILLIERSDORP, LEFT ONTO R43, ALONG R43 INTO DURBAN STREET WORCESTER, ONTO N1, ALONG N1 TO BEAUFORT WEST, RIGHT ONTO R61, ALONG R61 TO QUEENSTOWN, LEFT ONTO R396 TO INDWE, RIGHT ONTO R56 TO MACLEAR, RIGHT ONTO R396 TO TSOLO, ONTO N2, ALONG N2 TO KOKSTAD, LEFT ONTO R56 TO TAXI RANK AT MATATIELE AND RETURN ALONG THE SAME ROUTE.

H71 GRABOUW - MQANDULI

------

FROM GRABOUW TAXI RANK, TURN LEFT TO MAIN ROAD AND THEN TURN LEFT TO N2 TO CALEDON, SWELLENDAM, RIVERSDAL, MOSSEL BAY, GEORGE, KNYSNA, PORT ELIZABETH, GRAHAMSTOWN, KING WILLIAMSTOWN TO R63 KOMGA, TURN LEFT TO N2 TO BUTTERWORTH, INDUTYWA THEN TURN RIGHT VIEDGESVILLE, ALONG UNKNOWN ROAD TO MQANDULI AT TAXI RANK AND RETURN. N57 GRABOUW - UMTATA

N37 GILABOUW - U

FROM GRABOUW TAXI RANK TO WORCESTER STREET, LEFT TO MAIN ROAD, LEFT ONTO R321 TO VILLIERSDORP TO WORCESTER AND RIGHT ONTO N1 TO BEAUFORT WEST TURN RIGHT ONTO R61 TO ABERDEEN LEFT ONTO N10 TO GRAAFF-REINET, THROUGH TO CRADOCK TO TARKASTAD TO QUEENSTOWN TO COFIMVABA TO NGCOBO TO UMTATA AND RETURN ON THE SAME ROUTE.

T52 GRABOUW - ELLIOTDALE

FROM GRABOUW PROCEED TO VILLIERSDORP LEFT ONTO R321 ALONG R321 THROUGH VILLIERSDORP ALONG R43 RIGHT ONTO N1, R61, LAINGSBURG, BEAUFORT WEST, GRAAF REINET, PEARSTON, SOMERSET EAST, BEDFORT, ADELAIDE, FORT BEAUFORT, ALICE, QONCE, QUMRHA, BUTTERWORTH, IDUTYWA, UMTATA, MQAUNDULI, ELLIOTDALE AND RETURN VIA THE SAME ROUTE.

V39 VILLIERSDORP - MQANDULI

FROM TAXI RANK IN VILLIERSDORP LEFT ONTO R321 TO N2 TO CALEDON, SWELLENDAM, GEORGE, KNYSNA, PORT ELIZABETH, GRAHAMSTOWN, KING WILLIAMSTOWN TO R63, KOMGA, TURN LEFT TO N2 TO BUTTERWORTH, INDUTWA TURN RIGHT TO VIEDGESVILLE ONTO UNKNOWN ROAD TO MQANDULI TAXI RANK AND RETURN ALONG SAME ROUTE. V40 VILLIERSDORP - UMTATA

FROM TAXI RANK IN VILLIERSDORP ALONG THE R321 TO WORCESTER AND RIGHT ONTO THE N1 TO BEAUFORT WEST, RIGHT ONTO R61 TO ABERDEEN, LEFT ONTO N10 TO GRAAFF-REINET PROCEED TO CRADOCK, COFIMVABA, NGCOBO, UMTATA AND RETURN ALONG THE SAME ROUTE.

V41 VILLIERSDORP - MOUNT FLETCHER

FROM TAXI RANK IN VILLIERSDORP ALONG THE R43 ONTO THE N1ALONG THE N1 TO BEAUFORT WEST RIGHT ONTO R61 THROUGH GRAAFF REINET ALONG THE N9 TO MIDDELBURG TO R56 THROUGH STEYNSBURG, MOLTENO, DORDRECHT, INDWE, ELLIOT, UGIE, MACLEAR TO MOUNT FLETCHER AND RETURN ALONG THE SAME ROUTE. V42 VILLIERSDORP - ELLIOTSDALE

FROM TAXI RANK IN VILLIERSDORP RIGHT ONTO R43 TO N1, R61, LAINGSBURG, BEAUFORT WEST, GRAAFF REINET, PEARSON, SOMERSET EAST, ADELAINE, FORT BEAUFORT, ALICE, QONCE, QUMRHA, BUTTERWORTH, IDUTYWA, UMTATA, MQANDULI, ELLIOTDALE AND RETURN ALONG THE SAME ROUTE. V43 VILLIERSDORP - MATATIELE

FROM TAXI RANK IN VILLIERSDORP ONTO R43 TO N1, R61, LAINGSBURG, BEAUFORT WEST, GRAAFF-REINET ALONG THE N9 TO MIDDELBURG, ALONG R56 THROUGH STEYNSBURG, MOLTENO, DORDRECHT, INDWE, ELLIOT, UGIE, MACLEAR, MOUNT FLETCHER TO MATATIELE AND RETURN ALONG THE SAME ROUTE. Y34 VILLIERSDORP - STERKSPRUIT

FROM TAXI RANK IN VILLIERSDORP TO WORCESTER, ALONG THE R43, RIGHT ONTO THE N1, R61 LAINSBURG, BEAUFORT WEST, THROUGH TO THE N1 TO THREE SISTERS. ALONG TO RICHMOND THROUGH HANOVER, ALONG COLESBURG AND TURN RIGHT TO JOIN THE R58, ALONG VENTERSTAAL TO BLUEGUMS TO STRERKSPRUIT AND RETURN ALONG THE SAME ROUTE.

Y35 VILLIERSDORP - WILLOWVALE

FROM TAXI RANK IN VILLIERSDORP, THROUGH R43 TO OVER HEX, TURN RIGHT TO ROBERTSON R60 TO ASHTON, TURN LEFT TO MONTAGU ALONG THE R62 TO BERRYDALE, TO LADYSMITH, TO OUDTSHOORN, THROUGH WILLOWMORE, ALONG THE N9 TO ABERDEEN, THROUGH GRAAF REINET, ALONG THE N9, TURN RIGHT TO CRADOCK, QUEENSTOWN, COFIMVABA, TO THE R409, TO TSOMO, THROUGH NGQAMAKHWE, TURN LEFT TO THE N2, TO BUTTERWORTH, ALONG TO IDUTYWA, TURN RIGHT TO WILLOWVALE AND RETURN ALONG THE SAME ROUTE. \*DROP OFF ONLY\*

OP.8411410. (2) JAARSEN FRIKKIE F ID NO 7308105953087. (3) DISTRICT: CALEDON. POSTAL ADDRESS: 96 CAPE ROBIN STREET, VILLIERSDORP, 6848. (4) NEW APPLICATION. (5) 1 X 16 PASSENGERS. (6) THE CONVEYANCE OF OTHER. (7) AUTHORITY: 965 VILLIERSDORP - GRABOUW VIA VYEBOOM

FROM TAXI RANK IN VILLIERSDORP ALONG THE VYEBOOM ROAD TO VYEBOOM BACK ALONG THE VYEBOOM ROAD TO GRABOUW AND RETURN ALONG THE SAME ROUTE. K94 GONIWE PARK VILLIERSDORP - GRABOUW

FROM TAXI RANK IN BEGONIA STREET, GONIWE PARK, VILLIERSDORP ALONG BUITEKANT STREET, RIGHT ONTO R321ALONG R321 TO GRABOUW IN TAXI RANK DROP OFF AND RETURN ALONG THE SAME ROUTE TO VILLIERSDORP TAXI RANK. **K95 GONIWE PARK VILLIERSDORP - CALEDON** 

FROM TAXI RANK VILLIERSDORP ALONG RIGHT SIDE R43. LEFT THEEWATERSKLOOFDAM TO N2 ALONG N2 LEFT SIDE TO CALEDON TAXI RANK DROP OFF AND RETURN ALONG THE SAME ROUTE TO VILLIERSDORP. E18 GONIWE PARK VILLIERSDORP - SOMERSET WEST

FROM TAXI RANK IN BEGONIA STREET GONIWE PARK VILLIERSDORP, ALONG BUITEKANT STREET, RIGHT INTO R321, ALONG R321 TO GRABOUW, RIGHT INTO MAIN ROAD GRABOUW, ALONG MAIN ROAD WHICH BECOMES OU KAAPSE ROAD, RIGHT INTO N2, ALONG N2, RIGHT INTO VICTORIA ROAD SOMERSET WEST, INTO ANDRIES PRETORIUS STREET, INTO CHURCH STREET TO TAXI RANK AT O K BAZAARS SOMERSET WEST AND RETURN ALONG THE SAME ROUTE. E7 GONIWE PARK VILLIERSDORP - BELLVILLE

FROM TAXI RANK IN BEGONIA STREET GONIWE PARK VILLIERSDORP, ALONG BUITEKANT STREET, RIGHT INTO R321, ALONG R321 TO GRABOUW, RIGHT INTO MAIN ROAD GRABOUW, ALONG MAIN ROAD WHICH BECOMES OU KAAPSE ROAD, RIGHT INTO N2, ALONG N2, RIGHT INTO VICTORIA ROAD SOMERSET WEST, INTO ANDRIES PRETORIUS STREET, INTO CHURCH STREET TO TAXI RANK AT O K BAZAARS SOMERSET WEST, INTO ANDRIES PRETORIUS STREET, INTO VICTORIA STREET, RIGHT INTO N2, ALOONG N2, RIGHT INTO R102, ALONG R102 WHICH BECOMES STRAND ROAD, WHICH BECOMES RIEBEECK ROAD KUILSRIVER, WHICH BECOMES STRAND ROAD BELLVILLE, INTO INTO VOORTREKKER ROAD, LEFT INTO BELLRAIL ROAD TO TAXI RANK IN BELLVILLE AND RETURN ALONG THE SAME ROUTE.

E38 VILLIERSDORP - HIGH NOON

FROM TAXI RANK IN MAIN ROAD VILLIERSDORP, ONTO R43, ALONG R43 TO TURN-OFF TO HIGH NOON, LEFT AT TURN-OFF TO FARM HIGH NOON AND RETURN ALONG THE SAME ROUTE

G29 GONIWE PARK VILLIERSDORP - WORCESTER

VANAF TAXI STAANPLEK TE TELEFOONHOKKIES TE GONIWE PARK VILLIERSDORP, REGS IN MAMESILLASTRAAT, LINKS IN BUITEKANTSTRAAT, LANGS VILLIERSDORP PAD (R43), LANGS HOOF PAD 298 (OU RAWSONVILLE PAD), LANGS DURBANSTRAAT, REGS IN LESUEURSTRAAT TOT BY TAXI STAANPLEK TE LESUEURSTRAAT WORCESTER EN TERUG OOR OOR DIESELFDE ROETE. J47 VILLIERSDORP - GRABOUW

VANAF TAXI STAANPLEK IN HOOFSTRAAT, VILLIERSDORP OP R43 NA TAXI STAANPLEK IN GRABOUW EN LEEG TERUG. N59 VILLIERSDORP - HERMANUS AND KLEINMOND

FROM TAXI RANK RIGHT SIDE INTO R43, TURN LEFT SIDE TO CALEDON ROAD RIGHT TO HERMANUS IN ZWELITSHA DROP OFF. N60 VILLIERSDORP - FRANSCHHOEK

FROM TAXI RANK RIGHT R43 TURN RIGHT TO FRANSCHHOEK DROP OFF AND RETURN TO SAME ROAD VILLIERSDORP. Y32 VILLIERSDORP - CLANWILLIAM

FROM TAXI RANK IN VILLIERSDORP TO GRABOUW STREET, INTO MAIN ROAD, ONTO THE N2, PROCEED TO SOMERSET WEST, LEFT ONTO THE R44 TO STELLENBOSCH, ALONG THE R44 TO WELLINGTON, MALAN STOENDAL, HERMON, HALE, MANSHOF AND RETURN ALONG THE R44 TO THE N7 TO CITRUSDAL, TO CLANWILLIAM. 627 GRABOUW - MOUNT FLETCHER

FROM TAXI RANK IN GRABOUW, INTO MAIN ROAD, LEFT INTO R321, ALONG R321 THROUGH VILLIERSDORP, ALONG R43, RIGHT INTO N1, ALONG N1 TO BEAUFORT WEST, RIGHT INTO R61 THROUGH GRAAFF REINETTE, ALONG N9 TO MIDDLEBURG, ALONG R56 THROUGH STEYNSBURG, MOLTENO, DORDRECHT, INDWE, ELLIOT, UGIE, MACLEAR TO MOUNT FLETCHER AND RETURN ALONG THE SAME ROUTE. D74 GONIWE PARK VILLIERSDORP - MATATIELE

FROM TAXI RANK IN GONIWE PARK VILLIERSDORP, INTO TAXI RANK AT VILLIERSDORP, LEFT ONTO R43, ALONG R43 INTO DURBAN STREET WORCESTER, ONTO N1, ALONG N1 TO BEAUFORT WEST, RIGHT ONTO R61, ALONG R61 TO QUEENSTOWN, LEFT ONTO R396 TO INDWE, RIGHT ONTO R56 TO MACLEAR, RIGHT ONTO R396 TO TSOLO, ONTO N2, ALONG N2 TO KOKSTAD, LEFT ONTO R56 TO TAXI RANK AT MATATIELE AND RETURN ALONG THE SAME ROUTE.

H71 GRABOUW - MQANDULI

FROM GRABOUW TAXI RANK, TURN LEFT TO MAIN ROAD AND THEN TURN LEFT TO N2 TO CALEDON, SWELLENDAM, RIVERSDAL, MOSSEL BAY, GEORGE, KNYSNA, PORT ELIZABETH, GRAHAMSTOWN, KING WILLIAMSTOWN TO R63 KOMGA, TURN LEFT TO N2 TO BUTTERWORTH, INDUTYWA THEN TURN RIGHT VIEDGESVILLE, ALONG UNKNOWN ROAD TO MQANDULI AT TAXI RANK AND RETURN. N57 GRABOUW - UMTATA

FROM GRABOUW TAXI RANK TO WORCESTER STREET, LEFT TO MAIN ROAD, LEFT ONTO R321 TO VILLIERSDORP TO WORCESTER AND RIGHT ONTO N1 TO BEAUFORT WEST TURN RIGHT ONTO R61 TO ABERDEEN LEFT ONTO N10 TO GRAAFF-REINET. THROUGH TO

CRADOCK TO TARKASTAD TO QUEENSTOWN TO COFIMVABA TO NGCOBO TO UMTATA AND RETURN ON THE SAME ROUTE. T52 GRABOUW - ELLIOTDALE

FROM GRABOUW PROCEED TO VILLIERSDORP LEFT ONTO R321 ALONG R321 THROUGH VILLIERSDORP ALONG R43 RIGHT ONTO N1, R61, LAINGSBURG, BEAUFORT WEST, GRAAF REINET, PEARSTON, SOMERSET EAST, BEDFORT, ADELAIDE, FORT BEAUFORT, ALICE, QONCE, QUMRHA, BUTTERWORTH, IDUTYWA, UMTATA, MQAUNDULI, ELLIOTDALE AND RETURN VIA THE SAME ROUTE. V39 VILLIERSDORP - MQANDULI

FROM TAXI RANK IN VILLIERSDORP LEFT ONTO R321 TO N2 TO CALEDON, SWELLENDAM, GEORGE, KNYSNA, PORT ELIZABETH, GRAHAMSTOWN, KING WILLIAMSTOWN TO R63, KOMGA, TURN LEFT TO N2 TO BUTTERWORTH, INDUTWA TURN RIGHT TO VIEDGESVILLE ONTO UNKNOWN ROAD TO MQANDULI TAXI RANK AND RETURN ALONG SAME ROUTE. V40 VILLIERSDORP - UMTATA

FROM TAXI RANK IN VILLIERSDORP ALONG THE R321 TO WORCESTER AND RIGHT ONTO THE N1 TO BEAUFORT WEST, RIGHT ONTO R61 TO ABERDEEN, LEFT ONTO N10 TO GRAAFF-REINET PROCEED TO CRADOCK, COFIMVABA, NGCOBO, UMTATA AND RETURN ALONG THE SAME ROUTE.

V41 VILLIERSDORP - MOUNT FLETCHER

FROM TAXI RANK IN VILLIERSDORP ALONG THE R43 ONTO THE N1ALONG THE N1 TO BEAUFORT WEST RIGHT ONTO R61 THROUGH GRAAFF REINET ALONG THE N9 TO MIDDELBURG TO R56 THROUGH STEYNSBURG, MOLTENO, DORDRECHT, INDWE, ELLIOT, UGIE, MACLEAR TO MOUNT FLETCHER AND RETURN ALONG THE SAME ROUTE. V42 VILLIERSDORP - ELLIOTSDALE

FROM TAXI RANK IN VILLIERSDORP RIGHT ONTO R43 TO N1, R61, LAINGSBURG, BEAUFORT WEST, GRAAFF REINET, PEARSON, SOMERSET EAST, ADELAINE, FORT BEAUFORT, ALICE, QONCE, QUMRHA, BUTTERWORTH, IDUTYWA, UMTATA, MQANDULI, ELLIOTDALE AND RETURN ALONG THE SAME ROUTE. V43 VILLIERSDORP - MATATIELE

FROM TAXI RANK IN VILLIERSDORP ONTO R43 TO N1, R61, LAINGSBURG, BEAUFORT WEST, GRAAFF-REINET ALONG THE N9 TO MIDDELBURG, ALONG R56 THROUGH STEYNSBURG, MOLTENO, DORDRECHT, INDWE, ELLIOT, UGIE, MACLEAR, MOUNT FLETCHER TO MATATIELE AND RETURN ALONG THE SAME ROUTE. Y34 VILLIERSDORP - STERKSPRUIT

FROM TAXI RANK IN VILLIERSDORP TO WORCESTER, ALONG THE R43, RIGHT ONTO THE N1, R61 LAINSBURG, BEAUFORT WEST, THROUGH TO THE N1 TO THREE SISTERS, ALONG TO RICHMOND THROUGH HANOVER, ALONG COLESBURG AND TURN RIGHT TO JOIN THE R58, ALONG VENTERSTAAL TO BLUEGUMS TO STRERKSPRUIT AND RETURN ALONG THE SAME ROUTE.

Y35 VILLIERSDORP - WILLOWVALE

FROM TAXI RANK IN VILLIERSDORP, THROUGH R43 TO OVER HEX, TURN RIGHT TO ROBERTSON R60 TO ASHTON, TURN LEFT TO MONTAGU ALONG THE R62 TO BERRYDALE, TO LADYSMITH, TO OUDTSHOORN, THROUGH WILLOWMORE, ALONG THE N9 TO ABERDEEN, THROUGH GRAAF REINET, ALONG THE N9, TURN RIGHT TO CRADOCK, QUEENSTOWN, COFIMVABA, TO THE R409, TO TSOMO, THROUGH NGQAMAKHWE, TURN LEFT TO THE N2, TO BUTTERWORTH, ALONG TO IDUTYWA, TURN RIGHT TO WILLOWVALE AND RETURN ALONG THE SAME ROUTE. \*DROP OFF ONLY\*

OP.8411412. (2) ADEDOYIN ADEWALE FELIX AF ID NO A05482607. (3) DISTRICT: CAPE TOWN. POSTAL ADDRESS: 22 EARLSWOOD ROAD, PARKLANDS, TABLEVIEW, 8001. (4) NEW APPLICATION. (5) 1 X 5 PASSENGERS. (6) THE CONVEYANCE OF OTHER. (7) AUTHORITY: METERED TAXI SERVICE

FROM HOLDERS PLACE OF BUSINESS SITUATED AT 22 EARLSWOOD ROAD, PARKLANDS TO PLACES WITHIN A RADIUS OF 35 KILOMETRES AND RETURN.

OP.8411415. (2) JWAYI ZILUMKELE Z ID NO 6206205827089. (3) DISTRICT: WYNBERG. POSTAL ADDRESS: 15611 MABELENI CLOSE, BROWN FARM, 7750. (4) NEW APPLICATION. (5) 1 X 16 PASSENGERS. (6) THE CONVEYANCE OF OTHER. (7) AUTHORITY:

CHARTER SERVICE

AND GUGULETHU TO THEIR PLACE OF EMPLOYMENT CORRECTIONAL SERVICES IN TOKAI AND RETURN. TIMETABLE

MORNINGS: 05H00 - 07H00 AFTERNOONS: 16H00 - 18H00

OP.8411432. (2) LABANA-JONASE TELANG JOYCE TJ ID NO 8008250471088. (3) DISTRICT: WYNBERG. POSTAL ADDRESS: 42-134 PHAKAMISA CRESCENT, MAKAZA, KHAYELITSHA, 7784. (4) NEW APPLICATION. (5) 1 X 16 PASSENGERS. (6) THE CONVEYANCE OF OTHER. (7) AUTHORITY: CHARTER SERVICE

FROM HOLDER'S PLACE OF BUSINESS SITUATED AT 42-134 PHAKEMISA CRESENT KHAYELITSHA TO POINTS WITHIN THE REPUBLIC OF SOUTH AFRICA AND RETURN ALONG THE SAME ROUTE.

OP.8411437. (2) ABELSES TRANSPORT SERVICES ID NO 201837589807. (3) DISTRICT: WYNBERG. POSTAL ADDRESS: 19 LELIEBLOEM CRESCENT, SILVERTOWN, ATHLONE, 7764. (4) NEW APPLICATION. (5) 1 X 10 PASSENGERS. (6) THE CONVEYANCE OF OTHER. (7) AUTHORITY: SCHOLAR SERVICE

THE CONVEYANCE OF LEARNERS FROM THEIR PLACE OF RESIDENCES SITUATED IN SILVERTOWN, BRIDGETOWN, BELGRAVIA, KEWTOWN, HEIDEVELD, VANGUARD ESTATE, GATESVILLE, ALICEDALE, ATHLONE, CRAWFORD, BOKMAKKIERRIE AND RYLANDS TO THEIR RESPECTIVE SCHOOLS NAMELY GROENVLEI HIGH SCHOOL AND RETURN ALONG THE SAME ROUTE. TIME TABLE

MORNINGS: 06H00-08H00 AFTERNOONS: 12H00-16H00 CHARTER SERVICE

FROM HOLDER'S PLACE OF BUSINESS SITUATED AT 19 LELIEBLOEM CRESENT SILVERTOWN, ATHLONE TO POINTS WITHIN THE REPUBLIC OF SOUTH AFRICA AND RETURN ALONG THE SAME ROUTE.

OP.8411449. (2) SOKA SAKUMZI S ID NO 7306165636089. (3) DISTRICT: WYNBERG. POSTAL ADDRESS: 2756 11 NDIMA STREET, OLD CROSS ROADS, NYANGA, 7750. (4) NEW APPLICATION. (5) 1 X 23 PASSENGERS. (6) THE CONVEYANCE OF OTHER. (7) AUTHORITY: CHARTER SERVICE

FROM THE HOLDER'S PLACE OF BUSINESS SITUATED AT NO. 19 SUNBIRD STREET, SUNBIRD PARK, WELTEVREDEN VALLEY TO POINTS WITHIN THE REPUBLIC OF SOUTH AFRICA AND RETURN.

OP.8411450. (2) GAMAIELDIEN ASHIA A ID NO 9705101101082. (3) DISTRICT: WYNBERG. POSTAL ADDRESS: 20 SHAW CRESCENT, MITCELLS PLAIN, TAFELSIG, 7785. (4) NEW APPLICATION. (5) 1 X 5 PASSENGERS. (6) THE CONVEYANCE OF OTHER. (7) AUTHORITY: CHARTER SERVICE

FROM HOLDER'S PLACE OF BUSINESS SITUATED AT 20 SHAW CT TAFELSIG, MITCHELLS PLAIN TO POINTS WITHIN THE REPUBLIC OF SOUTH AFRICA AND RETURN ALONG THE SAME ROUTE.

OP.8411451. (2) SINAKU LUNGA L ID NO 8004175611080. (3) DISTRICT: KUILSRIVIER. POSTAL ADDRESS: 35 LUNDI STREET, EXT 4, MFULENI, 7100. (4) NEW APP (LATE RENEWAL). (5) 1 X 16 PASSENGERS. (6) THE CONVEYANCE OF OTHER. (7) AUTHORITY: CHARTER SERVICE

-----

FROM PICK UP POINT WITHIN A RADIUS OF 30 KILOMETERS FROM PLACE OF BUSINESS

WHICH IS SITUATED AT 35 LINDI STREET, MFULENI TO PLACES WITHIN THE REPUBLIC OF SOUTH AFRICA AND RETURN .

OP.8411454. (2) MBINDA THOZILE T ID NO 7606155922088. (3) DISTRICT: ROBERTSON. POSTAL ADDRESS: B 307 B MBATHANE STREET, SITE C, KHAYELITSHA, 7784. (4) NEW APPLICATION. (5) 1 X 23 PASSENGERS. (6) THE CONVEYANCE OF OTHER. (7) AUTHORITY: SCHOLAR SERVICE

THE CONVEYANCE OF LEARNERS FROM THEIR PLACE OF RESIDENCES SITUATED IN NKQUBELA IN ROBERTSON TO THEIR RESPECTIVE SCHOOLS NAMELY KQUBELA PRIMARY AND ROBERTSON PREPARATORY SCHOOLS AND RETURN ALONG THE SAME ROUTE. TIME TABLE

MORNINGS: 06H00-08H00 AFTERNOONS: 12H00-16H00 CHARTER SERVICE

FROM HOLDER'S PLACE OF BUSINESS SITUATED AT 25 NGONYAMA STREET NKQUBELA, ROBERTSON TO POINTS WITHIN THE REPUBLIC OF SOUTH AFRICA AND RETURN ALONG THE SAME ROUTE.

OP.8411460. (2) HAMEEDULLA MOHAMED AZIEM MA ID NO 7408195177082. (3) DISTRICT: WYNBERG. POSTAL ADDRESS: 14 NEWMANS AVENUE, BELTHORNE ESTATE, LANSDOWNE, 7780. (4) NEW APPLICATION. (5) 1 X 14 PASSENGERS. (6) THE CONVEYANCE OF OTHER. (7) AUTHORITY: STAFF SERVICE

THE CONVEYANCE OF EMPLOYEES/STAFF FROM THEIR PLACES OF RESIDENCE SITUATED IN PAROW, ELSIE RIVER, DELFT, BELLVILLE, LANSDOWNE, MANENBERG, RETREAT, HEIDEVELD, BONTEHEUWEL, GUGULETHU, KHAYELITSHA, MITCHELLS PLAIN, KUILSRIVIER, MFULENI, LOTUS RIVER, EERSTE RIVER, MILNERTON, BELHAR, STEENBERG, ATHLONE, WYNBERG, CAPE TOWN, GRASSY PARK, WESBANK, WOODSTOCK, LANGA AND STRAND TO THEIR PLACES OF EMPLOYMENT AT COUNTRY ROAD GROUP (WATERFRONT), NETCARE (FORESHORE), STANDARD PROFIL (PAROE INDUSTRIAL) AND BUILDERS (TABLEVIEW) AND RETURN ALONG THE SAME ROUTE. TIMETABLE MORNING: 08H00-11H00 AFTERNOON: 16H00-19H00 CHARTER SERVICE

FROM HOLDER'S PLACE OF BUSINESS SITUATED AT 14 NEWMANS AVENUE LANSDOWNE TO POINTS WITHIN THE REPUBLIC OF SOUTH AFRICA AND RETURN ALONG THE SAME ROUTE.

OP.8411461. (2) OCTOBER CLIVEDO GHURCJEN CG ID NO 8809105116087. (3) DISTRICT: BELLVILLE. POSTAL ADDRESS: 96 SHACKELTON, EAST-RURAL, KRAAIFONTEIN, 7570. (4) NEW APPLICATION. (5) 1 X 16 PASSENGERS. (6) THE CONVEYANCE OF OTHER. (7) AUTHORITY: SCHOLAR SERVICE

THE CONVEYANCE OF LEARNERS FROM THEIR PLACE OF RESIDENCES IN KRAAIFONTEIN TO THEIR RESPECTIVE SCHOOL NAMELY BERNADINO HEIGHTS HIGH SCHOOL AND RETURN. TIME TABLE

MORNINGS - 07H00-08H30 AFTERNOONS - 14H30-16H00

OP.8411468. (2) MAFUMANA SHEPHERD S ID NO 7812165320087. (3) DISTRICT: WYNBERG. POSTAL ADDRESS: 61111 LEMBETHE ANTHONY STREET, KUYASA, KHAYELITSHA, 7784. (4) NEW APPLICATION. (5) 1 X 15 PASSENGERS. (6) THE CONVEYANCE OF OTHER. (7) AUTHORITY: CHARTER SERVICE

FROM HOLDER'S PLACE OF BUSINESS SITUATED AT 61111 LEMBETHE STREET, KHAYELITSHA TO POINTS WITHIN THE REPUBLIC OF SOUTH AFRICA AND RETURN ALONG THE SAME ROUTE. OP.8411474. (2) CLOETE JOHN BERNARD JB ID NO 6302075165088. (3) DISTRICT: PAARL. POSTAL ADDRESS: 47 MAGNOLIA STREET, KLEIN NEDERBURG, PAARL, 7646. (4) NEW APPLICATION. (5) 1 X 14 PASSENGERS. (6) THE CONVEYANCE OF OTHER. (7) AUTHORITY: CHARTER SERVICE FROM A PLACE OF BUSINESS SITUATED AT 47 MAGNOLIA STREET, NEDERBURG PAARL EAST TO POINTS WITHIN THE REPUBLIC OF SOUTH AFRICA AND RETURN. OP.8411475. (2) CLOETE JOHN BERNARD JB ID NO 6302075165088. (3) DISTRICT: PAARL. POSTAL ADDRESS: 47 MAGNOLIA STREET, KLEIN NEDERBURG, PAARL, 7646. (4) NEW APPLICATION. (5) 1 X 14 PASSENGERS. (6) THE CONVEYANCE OF OTHER. (7) AUTHORITY: CHARTER SERVICE FROM A PLACE OF BUSINESS SITUATED AT 47 MAGNOLIA STREET, NEDERBURG PAARL EAST TO POINTS WITHIN THE REPUBLIC OF SOUTH AFRICA AND RETURN. OP.8411476. (2) KHAN FIROS F ID NO 7110265190082. (3) DISTRICT: CAPE TOWN. POSTAL ADDRESS: 72 ESSEX STREET, SALT RIVER, WOODSTOCK, 7925. (4) NEW APPLICATION. (5) 1 X 15 PASSENGERS. (6) THE CONVEYANCE OF OTHER. (7) AUTHORITY: CHARTER SERVICE FROM A PLACE OF BUSINESS SITUATED AT 72 ESSEX STREET, SALT RIVER, WOODSTOCK TO POINTS WITHIN THE REPUBLIC OF SOUTH AFRICA AND RETURN. SCHOLAR SERVICE THE CONVEYANCE OF LEARNERS FROM THEIR PLACE OF RESIDENCES IN MONTE VISTA, GOODWOOD, WELGEMOED, PLATTEKLOOF, WELGELEGEN, PAROW NORTH, PAROW, PARKLANDS, PANORAMA, OORSTESEE TO THEIR RESPECTIVE SCHOOL NAMELY PANORAMA PRIMARY SCHOOL AND RETURN. TIME TABLE 06H00 - 07H45 12H15 - 13H30 14H15 - 16H30 OP.8411477. (2) MGUDZI MKHUSELI M ID NO 9210235498082. (3) DISTRICT: WYNBERG. POSTAL ADDRESS: 6396 MICHAEL MGULWANA STREET, SAMORA MACHEL, SAMORA MACHEL, 7785. (4) NEW APPLICATION. (5) 1 X 15 PASSENGERS. (6) THE CONVEYANCE OF OTHER. (7) AUTHORITY: CHARTER SERVICE FROM A PLACE OF BUSINESS SITUATED AT 6396 MICHAEL MGULWANA, SAMORA MACHEL, PHILLIPI TO POINTS WITHIN THE REPUBLIC OF SOUTH AFRICA AND RETURN. SCHOLAR SERVICE THE CONVEYANCE OF LEARNERS FROM THEIR PLACE OF RESIDENCES IN SAMORA MACHEL. PHILLIPI, NYANGA, GUGULETHU, KHAYELITSHA, MITCHELL'S PLAIN, RYLANDS TO THEIR RESPECTIVE SCHOOL NAMELY MITCHELL'S PLAIN PRIMARY SCHOOL AND RETURN. TIME TABLE MORNINGS - 06H00-08H00 AFTERNOONS - 12H00-16H00 OP.8411478. (2) DALASILE KHONZEKA PRISCILLA KP ID NO 7506161007082. (3) DISTRICT: WYNBERG. POSTAL ADDRESS: OLD FLATS BLOCK D ROOM 15, WASHINGTON STREET, LANGA, 7455. (4) NEW APPLICATION. (5) 1 X 15 PASSENGERS. (6) THE CONVEYANCE OF OTHER. (7) AUTHORITY: CHARTER SERVICE FROM A PLACE OF BUSINESS SITUATED AT BLOCK D ROOM 15 OLD FLATS, WASHINGTON STREET, LANGA, CAPE TOWN TO POINTS WITHIN THE REPUBLIC OF SOUTH AFRICA AND RETURN. OP.8411482. (2) ELJOSA TRAVEL & TOURS(PTY)LTD ID NO 201639219207. (3) DISTRICT: BELLVILLE. POSTAL ADDRESS: 9 KIAAT ROAD, KRAAIFONTEIN INDUSTRIA, CAPE TOWN, 7560. (4) NEW APPLICATION. (5) 1 X 60 PASSENGERS. (6) THE CONVEYANCE OF OTHER. (7) AUTHORITY:

CHARTER SERVICE

FROM A PLACE OF BUSINESS SITUATED AT 9 KIAAT ROAD, KRAAIFONTEIN INDUSTRIA,

CAPE TOWN TO POINTS WITHIN THE REPUBLIC OF SOUTH AFRICA AND RETURN. SCHOLAR SERVICE

THE CONVEYANCE OF LEARNERS FROM THEIR PLACE OF RESIDENCES IN WELGEMOED, OUDE WESTHOF, WELEGEDACHT, PANORAMA, DURBANVILLE, BRACKENFELL, PROTEA HEIGHTS AND HEIDEKOPPIE TO THEIR RESPECTIVE SCHOOL NAMELY PAUL ROOS GYMNASIUM, RHENISH GIRLS HIGH SCHOOL, BLOEMHOF GIRLS HIGH SCHOOL, LA ROCHELLE GIRLS HIGH SCHOOL, PAARL GIRLS HIGH SCHOOL, LABORIE, PAARL GYMNASIUM HIGH SCHOOL SCHOOL AND RETURN. TIME TABLE

MORNINGS - 06H00-08H00 AFTERNOONS - 12H00-19H00

OP.8411494. (2) NTSABO SIYABONGA S ID NO 8201245496084. (3) DISTRICT: KUILSRIVIER. POSTAL ADDRESS: 63 SIKELELA STREET, KALKFONTEIN, KUILSRIVER, 7580. (4) NEW APPLICATION. (5) 1 X 16 PASSENGERS. (6) THE CONVEYANCE OF OTHER. (7) AUTHORITY: CHARTER SERVICE

FROM A PLACE OF BUSINESS SITUATED AT 63 SIKELELA STREET, KALKFONTEIN, KUILSRIVER TO POINTS WITHIN THE REPUBLIC OF SOUTH AFRICA AND RETURN.

OP.8411503. (2) MEMANE MICHAEL RANTIE MR ID NO 6705065878082. (3) DISTRICT: BELLVILLE. POSTAL ADDRESS: 20718 BLEKIE STREET, BLOEKOMBOS, KRAAIFONTEIN, 7570. (4) NEW APPLICATION. (5) 1 X 16 PASSENGERS. (6) THE CONVEYANCE OF OTHER. (7) AUTHORITY: CHARTER SERVICE

FROM A PLACE OF BUSINESS SITUATED AT 20718 BLEKI STREET, BLOEKOM BOS, KRAAIFONTEIN TO POINTS WITHIN THE REPUBLIC OF SOUTH AFRICA AND RETURN.

OP.8411522. (2) MOGAMAT NADEEM NIEKERK MN ID NO 5909195054082. (3) DISTRICT: WYNBERG. POSTAL ADDRESS: 73 LAINSBURG ROAD, HEIDEVELD, HEIDEVELD, 7600 C/O J J D TAXI ASSOCIATION 3A WALTON ROAD, RETREAT, 7945. (4) NEW APPLICATION. (5) 1 X 15 PASSENGERS. (6) THE CONVEYANCE OF OTHER. (7) AUTHORITY: CHARTER SERVICE

CHARTER SERVICE

FROM PLACE OF BUSINESS SITUATED AT 73 LAINSBURG ROAD, HEIDEVELD TO POINTS WITHIN THE REPUBLIC OF SOUTH AFRICA AND RETURN.

OP.8411560. (2) CHILA AKHONA PHILMON AP ID NO 8609275992089. (3) DISTRICT: WYNBERG. POSTAL ADDRESS: 8426 MACARSGAVEY ROAD, PHILIPPI EAST, 7750. (4) NEW APPLICATION. (5) 1 X 8 PASSENGERS. (6) THE CONVEYANCE OF OTHER. (7) AUTHORITY: CHARTER SERVICE

FROM THE HOLDER'S PLACE OF BUSINESS SITUATED AT NO. 8426 MACARSGAVEY ROAD, PHILLIPPI EAST, PHILLIPPI TO POINTS WITHIN THE REPUBLIC OF SOUTH AFRICA AND RETURN. SCHOLAR SERVICE

THE CONVEYANCE OF LEARNERS FROM RESIDENCES IN PHILLIPPI TO STRATFORD PRIMARY SCHOOL AND RETURN AS PER TIMETABLE. TIMETABLE:

MORNINGS: 06H00 TO 08H00 AFTERNOONS: 12H00 TO 16H00

OP.8411570. (2) DUNGA SIPHOSETHU KEITH SK ID NO 8808085279089. (3) DISTRICT: WYNBERG. POSTAL ADDRESS: BLOCK L32 - ROOM 11, MENDI AVENUE, LANGA, 7456. (4) NEW APPLICATION. (5) 1 X 15 PASSENGERS. (6) THE CONVEYANCE OF OTHER. (7) AUTHORITY: O54 LANGA - CENTURY CITY

FROM LANGA OPPOSITE MUNICIPAL OFFICES, LEFT INTO WASHINGTON STREET, LEFT INTO VANGUARD DRIVE GOODWOOD, N7 LEFT INTO BOSMAN'S DAN ROAD, LEFT INTO CENTURY CITY AND RETURN ALONG THE SAME ROUTE INTO LANGA TAXI TERMINUS.

OP.8411611. (2) TSHISA ZUKISA Z ID NO 8307276457083. (3) DISTRICT: KUILSRIVIER. POSTAL ADDRESS: 77 BABA STREET, EXT 4, MFULENI, 7100. (4) AMENDMENT OF ROUTE, PERMIT NO. 1532803/9 FROM

TSHISA ZUKISA Z (15 X PASSENGERS, DISTRICT: KUILSRIVIER). (5) 1 X 15 PASSENGERS. (6) THE CONVEYANCE OF TAXI PASSENGERS. (7) AUTHORITY: Permit No. 1532803/9 AMENDMENT OF ROUTE REMOVAL OF ROUTE 407 MFULENI - KHAYELITSHA FROM TAXI RANK AT MAIN ROAD MFULENI, RIGHT INTO EERSTE RIVER WAY, RIGHT INTO SPINE ROAD, RIGHT INTO LANSDOWNE ROAD, INTO TAXI RANK AT SITE C KHAYELITSHA AND RETURN ALONG THE SAME ROUTE. OP.8411617. (2) WILLEMSE JOHN BRONN JB ID NO 7101185113080. (3) DISTRICT: STRAND. POSTAL ADDRESS: 54A OOSTERLIG STRAAT, STRAND, 7140 C/O DENVER/LUCY APOLLIS BLUEGUM STREET 10, KUILSRIVIER, 7580. (4) NEW APPLICATION. (5) 1 X 14 PASSENGERS. (6) THE CONVEYANCE OF OTHER. (7) AUTHORITY: SCHOLAR SERVICE THE CONVEYANCE OF LEARNERS FROM RESIDENCES IN STRAND AND GORDON'S BAY TO HENDRIK LOUW PRIMARY SCHOOL AND DR. G.J. JOUBERT PRIMARY SCHOOL AND RETURN AS PER TIMETABLE. TIMETABLE: MORNINGS: 06H00 TO 08H30 AFTERNOONS: 12H00 TO 16H30 OP.8411632. (2) DEKA INVESTMENT (PTY) LTD ID NO 201618169307. (3) DISTRICT: KUILSRIVIER. POSTAL ADDRESS: 90 SANDLE WOOD DRIVE, ROUXVILLE, KUILSRIVER, 7500. (4) NEW APPLICATION. (5) 1 X 8 PASSENGERS. (6) THE CONVEYANCE OF OTHER. (7) AUTHORITY: CHARTER SERVICE FROM PLACE OF BUSINESS SITUATED AT 90 SANDLEWOOD DRIVE, ROUXVILLE, KUILSRIVER TO POINTS WITHIN THE REPUBLIC OF SOUTH AFRICA AND RETURN. OP.8411641. (2) MEYI LUYANDA L ID NO 8501315625086. (3) DISTRICT: KUILSRIVIER. POSTAL ADDRESS: X116 XHASO CRESCENT, SITE B, KHAYELITSHA, 7784. (4) ADDITIONAL AUTHORITY, PERMIT NO. 1859101/2 FROM MEYI LUYANDA L (15 X PASSENGERS, DISTRICT: KUILSRIVIER). (5) 1 X 15 PASSENGERS. (6) THE CONVEYANCE OF TAXI PASSENGERS. (7) AUTHORITY: Permit No. 1859101/2 ADDITIONAL AUTHORITY LONG DISTANCE SERVICE Q78 MFULENI - IDUTYWA FROM MFULENI TAXI RANK IN MAIN ROAD LEFT INTO EERSTERIVER WAY LEFT INTO ROTTERDAM ROAD LEFT INTO MIDDLE ROAD RIGHT ONTO R300 ONTO N1 ALONG INTO BEAUFORT WEST RIGHT ONTO R61, COFIMVABA TURN RIGHT TO TSOMO, MGQAMAKWE, BUTTERWORTH, IDUTYWA AND RETURN ALONG THE SAME ROUTE. **P95 MFULENI - GATYANA** FROM MFULENI TAXI RANK IN EERSTE RIVER THEN LEFT INTO HINDLE ROAD RIGHT ONTO R300 ONTO N1 ALONG GRAAFF REINET, CRADOCK, TARKASTAD, QUEENSTOWN PASS THROUGH TURN LEFT OVER THE BRIDGE INTO COFIMVABA RIGHT INTO TSOMO ALONG NGQAMAKHWE, NDABKAZI, GCUMA, IDUTYWA UNTIL GATYANA AND RETURN TO THE SAME PLACE. **D89 MFULENI - EAST LONDON** FROM TAXI RANK IN MAIN ROAD MFULENI, INTO MAIN ROAD, LEFT INTO EERSTE RIVER WAY, LEFT INTO ROTTERDAM ROAD, LEFT INTO HINDLE ROAD, RIGHT ONTO R300, ONTO N1, ALONG N1 TO BEAUFORT WEST, RIGHT INTO R61, ALONG R61 TO EAST LONDON AND RETURN ALONG THE SAME ROUTE. E57 MFULENI - PORT ELIZABETH FROM TAXI RANK IN MFULENI, INTO MAIN ROAD, RIGHT INTO EERSTE RIVER WAY, LEFT ONTO N2. ALONG N2 TO PORT ELIZABETH, LEFT INTO IBHAYI, OVER UITENHAGE

# **CONTINUES ON PAGE 130 - PART 2**

This gazette is also available free online at www.gpwonline.co.za





ROAD, INTO NTSHEKISA ROAD, LEFT INTO NORBONGO ROAD TO TAXI RANK AT NJOLI SQUARE PORT ELIZABETH AND RETURN ALONG THE SAME ROUTE. E56 MFULENI - MACLEAR

FROM TAXI RANK IN MFULENI, INTO MAIN ROAD, LEFT INTO EERSTE RIVER WAY, LEFT INTO ROTTERDAM ROAD, LEFT INTO HINDLE ROAD, RIGHT ONTO R300, ONTO N1, ALONG N1 TO HANOVER, RIGHT INTO R56, ALONG R56 TO TAXI RANK IN MACLEAR AND RETURN ALONG THE SAME ROUTE. E55 MFULENI - UMTATA

\_\_\_\_\_

FROM TAXI RANK IN MFULENI, INTO MAIN ROAD, LEFT INTO EERSTE RIVER WAY, LEFT INTO ROTTERDAM ROAD, LEFT INTO HINDLE ROAD, RIGHT ONTO R300, ONTO N1, ALONG N1 TO BEAUFORT WEST, RIGHT INTO R61, ALONG R61 TO UMTATA WHICH BECOMES MAIN ROAD UMTATA, TO TAXI RANK IN MAIN ROAD UMTATA AND RETURN ALONG THE SAME ROUTE.

T83 MFULENI - EAST LONDON

FROM MFULENI PUBLIC TRANSPORT INTERCHANGE, SITUATED C/O MFULENI MAIN ROAD AND NQUBELANI ROAD, RIGHT INTO MFULENI MAIN ROAD, LEFT INTO EERSTE RIVER WAY, LEFT INTO FAURE - KLIPFONTEIN ROAD, LEFT INTO HINDLE ROAD, RIGHT ONTO THE R300, ONTO THE N1 PROCEED ALONG THE N1 TO BEAUFORT WEST, RIGHT INTO R61 TOWARDS GRAAFF - REINET, TURN RIGHT INTO PORT ELIZABETH, THROUGH JANSENVILLE, SOMERSET EAST, ADELAIDE, ALICE, FORT BEAUFORT, MADALA, KING WILLIAMS TOWN, BISHO, MDANTSHANE, EAST LONDON AND RETURN ALONG THE SAME ROUTE.

**T84 MFULENI - WILLOWVALE** 

FROM MFULENI PUBLIC TRANSPORT INTERCHANGE, SITUATED C/O MFULENI MAIN ROAD AND NQUBELANI ROAD, RIGHT INTO MFULENI MAIN ROAD, LEFT INTO EERSTE RIVER WAY, LEFT INTO FAURE - KLIPFONTEIN ROAD,LEFT INTO HINDLE ROAD, RIGHT ONTO THE R300, ONTO THE N1 PROCEED ALONG THE N1 TO BEAUFORT WEST, RIGHT INTO R61 COFIMVABA, TURN RIGHT INTO TSOMO, NGQAMAKWE, BUTTERWORTH, IDUTYWA, TURN RIGHT R410 GATYANE, SHUNSHINE RAND WILLOWVALE AND RETURN. M54 MFULENI - EAST LONDON VIA KING WILLIAM'S TOWN

FROM MFULENI VIA SOMERSET WEST, SWELLENDAM, RIVERSDALE, GEORGE, KNYSNA, HUMANSDORP, PORT ELIZABETH, GRAHAMSTOWN TO RSA/CISKEI BORDER AT FISH RIVER NEAR PEDDIE AND FROM RSA/CISKEI BORDER AT RAYI TO EAST LONDON VIA KING WILLIAM'S TOWN AND RETURN SUBJECT TO THE CONDITION THAT NO PERSONS MAY BE PICKED UP ON THE FORWARD JOURNEY AFTER LEAVING MFULENI AND ON THE RETURN JOURNEY NO PERSONS MAY BE SET DOWN BEFORE REACHING MFULENI. M56 MFULENI - TSOLO

FROM MFULENI VIA PAARL, WORCESTER, TOUWSRIVER, LAINGSBURG, LEEU-GAMKA, BEAUFORT-WEST, THREE SISTERS, RICHMOND, MIDDLEBURG, STEYNSBURG, MOLTENO, DORDRECHT, INDWE, ELLIOT, MACLEAR TO REPUBLIC OF SOUTH AFRICAS/TRANSKEI BORDER AT TSOLO AND RETURN: SUBJECT TO THE CONDITION THAT NO PERSONS MAY BE PICKED UP ON THE FORWARD JOURNEY AFTER LEAVING MFULENI AND ON THE RETURN JOURNEY NO PERSONS MAY BE SET DOWN BEFORE REACHING MFULENI. CHARTER SERVICE

FROM THE HOLDER'S PLACE OF BUSINESS SITUATED AT NO. X116 XHASO CRESCENT, SITE B, KHAYELITSHA TO POINTS WITHIN THE REPUBLIC OF SOUTH AFRICA AND RETURN.

# **JOHANNESBURG**

Address to which representations must be submitted: The Secretary, Local Road Transportation Board, Private Bag X12, Johannesburg, 2000, and the respective applicant.

Adres waarheen vertoë gerig moet word: Die Sekretaris, Plaaslike Padvervoerraad, Privaat Sak X12, Johannesburg, 2000, en die betrokke applikant.

Full particulars in respect of each application are open to inspection at the Local Road Transportation Board's office.

Volle besonderhede ten opsigte van elke aansoek lê ter insae by die Plaaslike Padvervoerraad se kantoor.

# EKU - AMEND 24

- 1) AOGPGP0124341 2) TS NONYANE 6306145778085
- 3) 479 PHADIMA SECTION, KALTEHONG, GERMISTON, 1431 Bushbuck Transport Service
  5) 1 x 13 (Seating)

Gazette Number: EKU-AMEND24 (04 Sep 2018)

- 4) LGPGP0115989 Amendment of Route
- 6)
- 7.1.) Proposed List of Routes
- 7.1.1.) Minibus taxi-type service
- 7.1.1.1. GERMISTON MAIN TAXI RANK (Origin), BUSHBUCK RIDGE TELKOM TAXI RANK\* (Destination) -GPEMM(BTS)0201(1001MM1001WY10056298)FROM GERMISTON TAXI RANK LOAD PROCEED STRAIGHT AND TURN LEFT INTO RAILWAY STREET, TURN LEFT INTO LINTON JONES STREET PROCEED STRAIGHT AND TURN LEFT INTO WITDEEP STREET, PROCEED STRAIGHT TURN LEFT INTO MAIN REEF ROAD, TURN LEFT INTO MAIN ROAD TURN RIGHT INTO JET PARK STREET OFF RAMP LEFT ONTO N12 MOTOR HIGHWAY PROCEED AND JOIN N4, OFF RAMP INTO BLACKHILL ROAD TURN RIGHT INTO BLACKHILL STREET PROCEED STRAIGHT AND DROP OFF AT WITBANK TAXI RANK BACK ON THE SAME ROUTE TO N4 PROCEED STRAIGHT TURN RIGHT INTO OLD WITBANK ROAD (R544)AT THE FOURWAYS STOP TURN RIGHT INTO VOORTREKKER STREET PROCEED STRAIGHT AND DROP OFF IN MIDDLEBURG TAXI RANK. PROCEED STRAIGHT ON VOORTREKKER STREET AND JOIN N4, PASS WONDERFONTEIN, OFF RAMP LEFT INTO R33 INTO BELFAST TAXI RANK DROP OFF, RETURN THE SAME ROUTE TO N4 PASS MACHODODORP, PASS WATERBOVEN, PASS NGODWANA, PROCEED STRAIGHT AND TURN LEFT INTO OLD PRETORIA ROAD PROCEED STRAIGHT INTO ANDREW ROAD DROP OFF AND LOAD AT NELSPRUIT TAXI RANK BACK TO R40 AND TURN RIGHT AND JOIN R40 TO WHITE RIVER TAXI RANK DRO OFF JOIN R40 OR R538 DROP OFF AT HAZYVIEW TAXI RANK TURN RIGHT INTO SKUKUZA TAXI RANK DROP OFF AT MKUHLU TAXI RANK RETURN BACK TO R40 PROCEED STRAIGHT TO BUSHBUCK RIDGE TELKOM TAXI RANK PROCEED STRAIGHT ON R40 TO ACKONHOEK RAILWAY STATION DROP OFF AND RETURN TO BUSHBUCKRIDGE TAXI RANK AND RETRN BACK SAME ROUTE DROP OFF AT THE FOLLOWING PLACES, OFF RAMP AT R42 TO DELMAS TAXI RANK BACK SAME ROUTE TO N12 OFF RAMP ON LEFT AT R555 PROCEED STRAIGHT TO WELGEDACHT ROAD PROCEED AND TURN LEFT INTO 1ST AVENUE TURN RIGHT INTO 1ST AVENJE DROP OFF AT SPRINGS TAXI RANK PROCEED WITH 1ST AVENUE TURN LEFT INTO 4TH AVENUE TURN RIGHT INTO PAUL KRUGER ROAD (R51) PROCEED STRAIGHT AND TURN RIGHT INTO KINGSWAY STREET TURN LEFT INTO HEALD STREET TO ISLAND STREET DROP OFF AT DAVEYTON TAXI RANK RETURN BACK SAME TO JOIN R12 OFF RAMP AT SNAKE ROAD TURN LEFT AT SNAKE ROAD TURN RIGHT INTO NEW MODDER ROAD TURN RIGHT INTO MAIN REEF ROAD PROCEED STRAIGHT INTO AMPTHILL ROAD TURN LEFT INTO VOORTREKKER STREET TURN RIGHT TO HARPER ROAD DROP OFF AT BENONI TAXI RANK PROCEED AT HARPER ROAD TURN RIGHT INTO HARRISON ROAD TURN LEFT INTO AMPTHILL ROAD PROCEED STRAIGHT INTO MAIN REEF ROAD TURN LEFT INTO COMMISIONER STREET PROCEED STREET INTO LEEUWPOORT ROAD DROP OFF AT BOKSBURG TAXI RANK NEXT TO THE POST OFFICE , RETURN ROUTE FROM BOKSBURG TURN RIGHT INTO RONDEBULT ROAD PROCEED STRAIGHT INTO (M46) AND JOIN COMMISSIONER STREET PROCEED STRAIGHT INTO LOWER BOKSBURG ROAD INTO LINTON JONES ROAD TURN RIGHT INTO RAILWAY STREET INTO GERMISTON TAXI RANK.
- 7.1.1.2. GERMISTON MAIN TAXI RANK (Origin), NAAS(KOMATIPOORT) TAXI RANK\* (Destination) -GPEMM(BTS)0202(1001MM1001WZ10056299) FROM GERMISTON TAXI RANK LOAD PROCEED STRAIGHT AND TURN LEFT INTO RAILWAY STREET, TURN LEFT INTO LINTON JONES STREET PROCEED STRAIGHT AND TURN LEFT INTO WITDEEP STREET, PROCEED STRAIGHT TURN LEFT INTO MAIN REEF ROAD, TURN RIGHT INTO MAIN ROAD TURN RIGHT INTO JET PARK STREET OFF RAMP LEFT ONTO N12 MOTOR HIGHWAY PROCEED AND JOIN N4, OFF RAMP INTO BLACKHILL ROAD TURN RIGHT INTO BLACKHILL STREET PROCEED STRAIGHT AND DROP OFF AT WITBANK TAXI RANK BACK ON THE SAME ROUTE TO N4 PROCEED STRAIGHT AND TURN RIGHT INTO OLD WITBANK ROAD (R544)THE FOURWAYS STOP TURN RIGHT INTO VOORTREKKER STREET PROCEED STRAIGHT AND DROP OFF IN MIDDLEBURG TAXI RANK. PROCEED STRAIGHT ON VOORTREKKER STREET AND JOIN N4, PASS WONDERFONTEIN, OFF RAMP LEFT INTO BELFAST TAXI RANK DROP OFF, RETURN THE SAME ROUTE TO N4 PASS MACHODODORP, WATERBOVEN , PASS NGODWANA PROCEED STRAIGHT AND TURN LEFT INTO OLD PRETORIA ROAD PROCEED STRAIGHT INTO ANDREW ROAD PROCEED STRAIGHT INTO NELSPRUIT TAXI RANK DROP OFF AND RETURN BACK TO N4 PROCEED STRAIGHT ON N4 DROP OFF AT KAPMADEN RAXI RANK BACK TO N4 PROCEED STRAIGHT TO MALELANE TAXI RANK DROP OFFT PROCEED STRAIGHT ON N4 TURN RIGHT INTO CHAPPIES RIVER ROAD TURN LEFT INTO TONGA(RESIDENTIAL AREA) PROCEED TO NAAS IN KOMATIPOORT TAXI RANK DROP OFF AND LOAD RETURN BACK SAME ROUTE TO GERMISTON TAXI RANK.

7.1.1.3. GERMISTON MAIN TAXI RANK (Origin), Thulamahashe (Bushbuckridge Rural) (Destination) -GPEMM(BTS)0205(1001MM1209BH10258496)FROM GERMISTON TAXI RANK LOAD PROCEED STRAIGHT AND TURN LEFT INTO RAILWAY STREEET, TURN LEFT INTO LINTON JONES STREET PROCEED STRAIGHT TURN LEFT INTO MAIN REEF ROAD, TURN LEFT INTO MAIN ROAD TURN RIGHT INTO JET PARK STREET OFF RAMP LEFT TO JOIN N12 EAST MOTOR HIGHWAY PROCEED AND JOIN N4, PROCEED AND JOIN R40, PASS WHITE RIVER, PASS HAZYVIEW, PASS MKHUHLU, PROCEED AND PASS OAKLEY, CUNNINGMORE "A", CUNNINGMORE "B", XIMHUNGWE POST OFFICE PROCEED TO CROGUETLAWN LOCATION PROCEED ANGINCOURT, MP STREAM, QHITHANI, PROCEED TO WISANI SCHOOL, PROCEED TO TWALA CROSSING PROCEED/PASS MAPHATI AND ERIC TURN LEFT INTO ROLLE ROAD PASS ERIC PROCEED STRAIGHT TO THULAMAHASHE TAXI RANK, DROP OFF AND LOAD AND RETURN SAME ROUTE TO GERMISTON TAXI RANK.

## 7.1.1.4. GERMISTON MAIN TAXI RANK (Origin), Malelane (Malelane) (Destination) -

GPEMM(BTS)0206(1001MM1207B110270039)FROM GERMISTON TAXI RANK LOAD PROCEED STRAIGHT AND TURN LEFT INTO RAILWAY STREEET, TURN LEFT INTO LINTON JONES STREET, PROCEED STRAIGHT TURN LEFT INTO MAIN REEF ROAD, TURN LEFT INTO MAIN ROAD TURN RIGHT INTO JET PARK STRRET OFF RAMP LEFT ONTO N12 MOTOR HIGHWAY PROCEED AND JOIN N4, OFF RAMP INTO BLACKHILL ROAD TURN RIGHT INTO BLACKHILL STREET PROCEED STRAIGHT AND DROP OFF AT WITBANK TAXI RANK BACK ON THE SAME ROUTE TO N4 PROCEED STRAIGHT TURN RIGHT INTO OLD WITBANK ROAD (544) AT THE FOURWAYS STOP TURN RIGHTT INTO VORTREKKER STREET PROCEED STRAIGHT AND DROP OFF IN MIDDLEBURG TAXI RANK. PROCEED STRAIGHT ON VOORTREKKER STREET AND JOIN N4, PASS WONDERFONTEIN, OFF RAMP LEFT INTO R33 INTO BELFAST TAXI RNK DROP OFF, RETURN THE SAME ROUTE TO N4 PASS MACHODODORP, PASS WATERBOVEN, PASS NGODWANA, PROCEED STRAIGHT AND TURN LEFT INTO OLD PRETORIA ROAD PROCEED STRAIGHT INTO ANDREW ROAD DROP OFF AT NELSPRUIT TAXI RANK PROCEED TO MALELANE TAXI RANK DROP OFF AND LOAD AND RETURN BACK SAME ROUTE TO GERMISTON TAXI RANK.

7.2.) Current List of Routes

#### 7.2.1.) Long distance service

- 7.2.1.1. GERMISTON MAIN TAXI RANK (Origin), BUSHBUCK RIDGE TELKOM TAXI RANK\* (Destination) -GPEMM(BTS)0201(1001MM1001WY10056298)FROM GERMISTON TAXI RANK LOAD PROCEED STRAIGHT AND TURN LEFT INTO RAILWAY STREET, TURN LEFT INTO LINTON JONES STREET PROCEED STRAIGHT AND TURN LEFT INTO WITDEEP STREET, PROCEED STRAIGHT TURN LEFT INTO MAIN REEF ROAD, TURN LEFT INTO MAIN ROAD TURN RIGHT INTO JET PARK STREET OFF RAMP LEFT ONTO N12 MOTOR HIGHWAY PROCEED AND JOIN N4, OFF RAMP INTO BLACKHILL ROAD TURN RIGHT INTO BLACKHILL STREET PROCEED STRAIGHT AND DROP OFF AT WITBANK TAXI RANK BACK ON THE SAME ROUTE TO N4 PROCEED STRAIGHT TURN RIGHT INTO OLD WITBANK ROAD (R544)AT THE FOURWAYS STOP TURN RIGHT INTO VOORTREKKER STREET PROCEED STRAIGHT AND DROP OFF IN MIDDLEBURG TAXI RANK. PROCEED STRAIGHT ON VOORTREKKER STREET AND JOIN N4, PASS WONDERFONTEIN, OFF RAMP LEFT INTO R33 INTO BELFAST TAXI RANK DROP OFF, RETURN THE SAME ROUTE TO N4 PASS MACHODODORP, PASS WATERBOVEN, PASS NGODWANA, PROCEED STRAIGHT AND TURN LEFT INTO OLD PRETORIA ROAD PROCEED STRAIGHT INTO ANDREW ROAD DROP OFF AND LOAD AT NELSPRUIT TAXI RANK BACK TO R40 AND TURN RIGHT AND JOIN R40 TO WHITE RIVER TAXI RANK DRO OFF JOIN R40 OR R538 DROP OFF AT HAZYVIEW TAXI RANK TURN RIGHT INTO SKUKUZA TAXI RANK DROP OFF AT MKUHLU TAXI RANK RETURN BACK TO R40 PROCEED STRAIGHT TO BUSHBUCK RIDGE TELKOM TAXI RANK PROCEED STRAIGHT ON R40 TO ACKONHOEK RAILWAY STATION DROP OFF AND RETURN TO BUSHBUCKRIDGE TAXI RANK AND RETRN BACK SAME ROUTE DROP OFF AT THE FOLLOWING PLACES, OFF RAMP AT R42 TO DELMAS TAXI RANK BACK SAME ROUTE. TO N12 OFF RAMP ON LEFT AT R555 PROCEED STRAIGHT TO WELGEDACHT ROAD PROCEED AND TURN LEFT INTO 1ST AVENUE TURN RIGHT INTO 1ST AVENJE DROP OFF AT SPRINGS TAXI RANK PROCEED WITH 1ST AVENUE TURN LEFT INTO 4TH AVENUE TURN RIGHT INTO PAUL KRUGER ROAD (R51) PROCEED STRAIGHT AND TURN RIGHT INTO KINGSWAY STREET TURN LEFT INTO HEALD STREET TO ISLAND STREET DROP OFF AT DAVEYTON TAXI RANK RETURN BACK SAME TO JOIN R12 OFF RAMP AT SNAKE ROAD TURN LEFT AT SNAKE ROAD TURN RIGHT INTO NEW MODDER ROAD TURN RIGHT INTO MAIN REEF ROAD PROCEED STRAIGHT INTO AMPTHILL ROAD TURN LEFT INTO VOORTREKKER STREET TURN RIGHT TO HARPER ROAD DROP OFF AT BENONI TAXI RANK PROCEED AT HARPER ROAD TURN RIGHT INTO HARRISON ROAD TURN LEFT INTO AMPTHILL ROAD PROCEED STRAIGHT INTO MAIN REEF ROAD TURN LEFT INTO COMMISIONER STREET PROCEED STREET INTO LEEUWPOORT ROAD DROP OFF AT BOKSBURG TAXI RANK NEXT TO THE POST OFFICE, RETURN ROUTE FROM BOKSBURG TURN RIGHT INTO RONDEBULT ROAD PROCEED STRAIGHT INTO (M46) AND JOIN COMMISSIONER STREET PROCEED STRAIGHT INTO LOWER BOKSBURG ROAD INTO LINTON JONES ROAD TURN RIGHT INTO RAILWAY STREET INTO GERMISTON TAXI RANK.
- 7.2.1.2. GERMISTON MAIN TAXI RANK (Origin), NAAS(KOMATIPOORT) TAXI RANK\* (Destination) -

GPEMM(BTS)0202(1001MM1001WZ10056299)FROM GERMISTON TAXI RANK LOAD PROCEED STRAIGHT AND TURN LEFT INTO RAILWAY STREET, TURN LEFT INTO LINTON JONES STREET PROCEED STRAIGHT AND TURN LEFT INTO WITDEEP STREET, PROCEED STRAIGHT TURN LEFT INTO MAIN REEF ROAD, TURN RIGHT INTO MAIN ROAD TURN RIGHT INTO JET PARK STREET OFF RAMP LEFT ONTO N12 MOTOR HIGHWAY PROCEED AND JOIN N4, OFF RAMP INTO BLACKHILL ROAD TURN RIGHT INTO BLACKHILL STREET PROCEED STRAIGHT AND DROP OFF AT WITBANK TAXI RANK BACK ON THE SAME ROUTE TO N4 PROCEED STRAIGHT AND TURN RIGHT INTO OLD WITBANK ROAD (R544)THE FOURWAYS STOP TURN RIGHT INTO VOORTREKKER STREET PROCEED STRAIGHT AND DROP OFF IN MIDDLEBURG TAXI RANK. PROCEED STRAIGHT ON VOORTREKKER STREET AND JOIN N4, PASS WONDERFONTEIN, OFF RAMP LEFT INTO BELFAST TAXI RANK DROP OFF, RETURN THE SAME ROUTE TO N4 PASS MACHODODORP, WATERBOVEN , PASS NGODWANA PROCEED STRAIGHT AND TURN LEFT INTO OLD PRETORIA ROAD PROCEED STRAIGHT INTO ANDREW ROAD PROCEED STRAIGHT INTO NELSPRUIT TAXI RANK DROP OFF AND RETURN BACK TO N4 PROCEED STRAIGHT ON N4 DROP OFF AT KAPMADEN RAXI RANK BACK TO N4 PROCEED STRAIGHT TO MALELANE TAXI RANK DROP OFFT PROCEED STRAIGHT ON N4 TURN RIGHT INTO CHAPPIES RIVER ROAD TURN LEFT INTO TONGA(RESIDENTIAL AREA) PROCEED TO NAAS IN KOMATIPOORT TAXI RANK DROP OFF AND LOAD RETURN BACK SAME ROUTE TO GERMISTON TAXI RANK.

5) 1 x 14 (Seating)

3) 479 PHADIMA SECTION, KALTEHONG, GERMISTON,

Gazette Number: EKU-AMEND24 (04 Sep 2018)

1431 Bushbuck Transport Service

1) AOGPGP0124342 2) TS NONYANE 6306145778085

1

- 4) LGPGP0115990 Amendment of Route
- 6)
- 7.1.) Proposed List of Routes
- 7.1.1.) Minibus taxi-type service
- 7.1.1.1. GERMISTON MAIN TAXI RANK (Origin), BUSHBUCK RIDGE TELKOM TAXI RANK\* (Destination) -GPEMM(BTS)0201(1001MM1001WY10056298)FROM GERMISTON TAXI RANK LOAD PROCEED STRAIGHT AND TURN LEFT INTO RAILWAY STREET, TURN LEFT INTO LINTON JONES STREET PROCEED STRAIGHT AND TURN LEFT INTO WITDEEP STREET, PROCEED STRAIGHT TURN LEFT INTO MAIN REEF ROAD, TURN LEFT INTO MAIN ROAD TURN RIGHT INTO JET PARK STREET OFF RAMP LEFT ONTO N12 MOTOR HIGHWAY PROCEED AND JOIN N4, OFF RAMP INTO BLACKHILL ROAD TURN RIGHT INTO BLACKHILL STREET PROCEED STRAIGHT AND DROP OFF AT WITBANK TAXI RANK BACK ON THE SAME ROUTE TO N4 PROCEED STRAIGHT TURN RIGHT INTO OLD WITBANK ROAD (R544)AT THE FOURWAYS STOP TURN RIGHT INTO VOORTREKKER STREET PROCEED STRAIGHT AND DROP OFF IN MIDDLEBURG TAXI RANK. PROCEED STRAIGHT ON VOORTREKKER STREET AND JOIN N4, PASS WONDERFONTEIN, OFF RAMP LEFT INTO R33 INTO BELFAST TAXI RANK DROP OFF, RETURN THE SAME ROUTE TO N4 PASS MACHODODORP, PASS WATERBOVEN, PASS NGODWANA, PROCEED STRAIGHT AND TURN LEFT INTO OLD PRETORIA ROAD PROCEED STRAIGHT INTO ANDREW ROAD DROP OFF AND LOAD AT NELSPRUIT TAXI RANK BACK TO R40 AND TURN RIGHT AND JOIN R40 TO WHITE RIVER TAXI RANK DRO OFF JOIN R40 OR R538 DROP OFF AT HAZYVIEW TAXI RANK TURN RIGHT INTO SKUKUZA TAXI RANK DROP OFF AT MKUHLU TAXI RANK RETURN BACK TO R40 PROCEED STRAIGHT TO BUSHBUCK RIDGE TELKOM TAXI RANK PROCEED STRAIGHT ON R40 TO ACKONHOEK RAILWAY STATION DROP OFF AND RETURN TO BUSHBUCKRIDGE TAXI RANK AND RETRN BACK SAME ROUTE DROP OFF AT THE FOLLOWING PLACES, OFF RAMP AT R42 TO DELMAS TAXI RANK BACK SAME ROUTE TO N12 OFF RAMP ON LEFT AT R555 PROCEED STRAIGHT TO WELGEDACHT ROAD PROCEED AND TURN LEFT INTO 1ST AVENUE TURN RIGHT INTO 1ST AVENJE DROP OFF AT SPRINGS TAXI RANK PROCEED WITH 1ST AVENUE TURN LEFT INTO 4TH AVENUE TURN RIGHT INTO PAUL KRUGER ROAD (R51) PROCEED STRAIGHT AND TURN RIGHT INTO KINGSWAY STREET TURN LEFT INTO HEALD STREET TO ISLAND STREET DROP OFF AT DAVEYTON TAXI RANK RETURN BACK SAME TO JOIN R12 OFF RAMP AT SNAKE ROAD TURN LEFT AT SNAKE ROAD TURN RIGHT INTO NEW MODDER ROAD TURN RIGHT INTO MAIN REEF ROAD PROCEED STRAIGHT INTO AMPTHILL ROAD TURN LEFT INTO VOORTREKKER STREET TURN RIGHT TO HARPER ROAD DROP OFF AT BENONI TAXI RANK PROCEED AT HARPER ROAD TURN RIGHT INTO HARRISON ROAD TURN LEFT INTO AMPTHILL ROAD PROCEED STRAIGHT INTO MAIN REEF ROAD TURN LEFT INTO COMMISIONER STREET PROCEED STREET INTO LEEUWPOORT ROAD DROP OFF AT BOKSBURG TAXI RANK NEXT TO THE POST OFFICE ,RETURN ROUTE FROM BOKSBURG TURN RIGHT INTO RONDEBULT ROAD PROCEED STRAIGHT INTO (M46) AND JOIN COMMISSIONER STREET PROCEED STRAIGHT INTO LOWER BOKSBURG ROAD INTO LINTON JONES ROAD TURN RIGHT INTO RAILWAY STREET INTO GERMISTON TAXI RANK.
- 7.1.1.2. GERMISTON MAIN TAXI RANK (Origin), NAAS(KOMATIPOORT) TAXI RANK\* (Destination) -GPEMM(BTS)0202(1001MM1001WZ10056299)FROM GERMISTON TAXI RANK LOAD PROCEED STRAIGHT AND TURN LEFT INTO RAILWAY STREET, TURN LEFT INTO LINTON JONES STREET PROCEED STRAIGHT AND TURN LEFT INTO WITDEEP STREET, PROCEED STRAIGHT TURN LEFT INTO MAIN REEF ROAD, TURN RIGHT INTO MAIN ROAD TURN RIGHT INTO JET PARK STREET OFF RAMP LEFT ONTO N12 MOTOR HIGHWAY PROCEED AND JOIN N4, OFF RAMP INTO BLACKHILL ROAD TURN RIGHT INTO BLACKHILL STREET PROCEED STRAIGHT AND DROP OFF AT WITBANK TAXI RANK BACK ON THE SAME ROUTE TO N4 PROCEED STRAIGHT AND TURN RIGHT INTO OLD WITBANK ROAD (R544)THE FOURWAYS STOP TURN RIGHT INTO VOORTREKKER STREET PROCEED STRAIGHT AND DROP OFF IN MIDDLEBURG TAXI RANK. PROCEED STRAIGHT ON VOORTREKKER STREET AND JOIN N4, PASS WONDERFONTEIN, OFF RAMP LEFT INTO BELFAST TAXI RANK DROP OFF. RETURN THE SAME ROUTE TO N4 PASS MACHODODORP, WATERBOVEN , PASS NGODWANA PROCEED STRAIGHT AND TURN LEFT INTO OLD PRETORIA ROAD PROCEED STRAIGHT INTO ANDREW ROAD PROCEED STRAIGHT INTO NELSPRUIT TAXI RANK DROP OFF AND RETURN BACK TO N4 PROCEED STRAIGHT ON N4 DROP OFF AT KAPMADEN RAXI RANK BACK TO N4 PROCEED STRAIGHT TO MALELANE TAXI RANK DROP OFFT PROCEED STRAIGHT ON N4 TURN RIGHT INTO CHAPPIES RIVER ROAD TURN LEFT INTO TONGA(RESIDENTIAL AREA) PROCEED TO NAAS IN KOMATIPOORT TAXI RANK DROP OFF AND LOAD RETURN BACK SAME ROUTE TO GERMISTON TAXI RANK.
- 7.1.1.3. GERMISTON MAIN TAXI RANK (Origin), Thulamahashe (Bushbuckridge Rural) (Destination) -GPEMM(BTS)0205(1001MM1209BH10258496)FROM GERMISTON TAXI RANK LOAD PROCEED STRAIGHT AND TURN LEFT INTO RAILWAY STREEET, TURN LEFT INTO LINTON JONES STREET PROCEED STRAIGHT TURN LEFT INTO MAIN REEF ROAD, TURN LEFT INTO MAIN ROAD TURN RIGHT INTO JET PARK STREET OFF RAMP LEFT TO JOIN N12 EAST MOTOR HIGHWAY PROCEED AND JOIN N4, PROCEED AND JOIN R40, PASS WHITE RIVER, PASS HAZYVIEW, PASS MKHUHLU, PROCEED AND PASS OAKLEY, CUNNINGMORE "A", CUNNINGMORE "B", XIMHUNGWE POST OFFICE PROCEED TO CROGUETLAWN LOCATION PROCEED ANGINCOURT, MP STREAM, QHITHANI, PROCEED TO WISANI SCHOOL, PROCEED TO TWALA CROSSING PROCEED/PASS MAPHATI AND ERIC TURN LEFT INTO ROLLE ROAD PASS ERIC PROCEED STRAIGHT TO THULAMAHASHE TAXI RANK, DROP OFF AND LOAD AND RETURN SAME ROUTE TO GERMISTON TAXI RANK.

# 7.1.1.4. GERMISTON MAIN TAXI RANK (Origin), Malelane (Malelane) (Destination) -

GPEMM(BTS)0206(1001MM1207B110270039)FROM GERMISTON TAXI RANK LOAD PROCEED STRAIGHT AND TURN LEFT INTO RAILWAY STREEET, TURN LEFT INTO LINTON JONES STREET, PROCEED STRAIGHT TURN LEFT INTO MAIN REEF ROAD, TURN LEFT INTO MAIN ROAD TURN RIGHT INTO JET PARK STRRET OFF RAMP LEFT ONTO N12 MOTOR HIGHWAY PROCEED AND JOIN N4, OFF RAMP INTO BLACKHILL ROAD TURN RIGHT INTO BLACKHILL STREET PROCEED STRAIGHT AND DROP OFF AT WITBANK TAXI RANK BACK ON THE SAME ROUTE TO N4 PROCEED STRAIGHT TURN RIGHT INTO OLD WITBANK ROAD (544) AT THE FOURWAYS STOP TURN RIGHTT INTO VORTREKKER STREET PROCEED STRAIGHT AND DROP OFF IN MIDDLEBURG TAXI RANK. PROCEED STRAIGHT ON VOORTREKKER STREET AND JOIN N4, PASS WONDERFONTEIN, OFF RAMP LEFT INTO R33 INTO BELFAST TAXI RNK DROP OFF, RETURN THE SAME ROUTE TO N4 PASS MACHODODORP, PASS WATERBOVEN, PASS NGODWANA, PROCEED STRAIGHT AND TURN LEFT INTO OLD PRETORIA ROAD PROCEED STRAIGHT INTO ANDREW ROAD DROP OFF AT NELSPRUIT TAXI RANK PROCEED TO MALELANE TAXI RANK DROP OFF AND LOAD AND RETURN BACK SAME ROUTE TO GERMISTON TAXI RANK.

7.2.) Current List of Routes

#### 7.2.1.) Long distance service

- 7.2.1.1. GERMISTON MAIN TAXI RANK (Origin), BUSHBUCK RIDGE TELKOM TAXI RANK\* (Destination) -GPEMM(BTS)0201(1001MM1001WY10056298)FROM GERMISTON TAXI RANK LOAD PROCEED STRAIGHT AND TURN LEFT INTO RAILWAY STREET, TURN LEFT INTO LINTON JONES STREET PROCEED STRAIGHT AND TURN LEFT INTO WITDEEP STREET, PROCEED STRAIGHT TURN LEFT INTO MAIN REEF ROAD, TURN LEFT INTO MAIN ROAD TURN RIGHT INTO JET PARK STREET OFF RAMP LEFT ONTO N12 MOTOR HIGHWAY PROCEED AND JOIN N4, OFF RAMP INTO BLACKHILL ROAD TURN RIGHT INTO BLACKHILL STREET PROCEED STRAIGHT AND DROP OFF AT WITBANK TAXI RANK BACK ON THE SAME ROUTE TO N4 PROCEED STRAIGHT TURN RIGHT INTO OLD WITBANK ROAD (R544)AT THE FOURWAYS STOP TURN RIGHT INTO VOORTREKKER STREET PROCEED STRAIGHT AND DROP OFF IN MIDDLEBURG TAXI RANK. PROCEED STRAIGHT ON VOORTREKKER STREET AND JOIN N4, PASS WONDERFONTEIN, OFF RAMP LEFT INTO R33 INTO BELFAST TAXI RANK DROP OFF, RETURN THE SAME ROUTE TO N4 PASS MACHODODORP, PASS WATERBOVEN, PASS NGODWANA, PROCEED STRAIGHT AND TURN LEFT INTO OLD PRETORIA ROAD PROCEED STRAIGHT INTO ANDREW ROAD DROP OFF AND LOAD AT NELSPRUIT TAXI RANK BACK TO R40 AND TURN RIGHT AND JOIN R40 TO WHITE RIVER TAXI RANK DRO OFF JOIN R40 OR R538 DROP OFF AT HAZYVIEW TAXI RANK TURN RIGHT INTO SKUKUZA TAXI RANK DROP OFF AT MKUHLU TAXI RANK RETURN BACK TO R40 PROCEED STRAIGHT TO BUSHBUCK RIDGE TELKOM TAXI RANK PROCEED STRAIGHT ON R40 TO ACKONHOEK RAILWAY STATION DROP OFF AND RETURN TO BUSHBUCKRIDGE TAXI RANK AND RETRN BACK SAME ROUTE DROP OFF AT THE FOLLOWING PLACES, OFF RAMP AT R42 TO DELMAS TAXI RANK BACK SAME ROUTE. TO N12 OFF RAMP ON LEFT AT R555 PROCEED STRAIGHT TO WELGEDACHT ROAD PROCEED AND TURN LEFT INTO 1ST AVENUE TURN RIGHT INTO 1ST AVENJE DROP OFF AT SPRINGS TAXI RANK PROCEED WITH 1ST AVENUE TURN LEFT INTO 4TH AVENUE TURN RIGHT INTO PAUL KRUGER ROAD (R51) PROCEED STRAIGHT AND TURN RIGHT INTO KINGSWAY STREET TURN LEFT INTO HEALD STREET TO ISLAND STREET DROP OFF AT DAVEYTON TAXI RANK RETURN BACK SAME TO JOIN R12 OFF RAMP AT SNAKE ROAD TURN LEFT AT SNAKE ROAD TURN RIGHT INTO NEW MODDER ROAD TURN RIGHT INTO MAIN REEF ROAD PROCEED STRAIGHT INTO AMPTHILL ROAD TURN LEFT INTO VOORTREKKER STREET TURN RIGHT TO HARPER ROAD DROP OFF AT BENONI TAXI RANK PROCEED AT HARPER ROAD TURN RIGHT INTO HARRISON ROAD TURN LEFT INTO AMPTHILL ROAD PROCEED STRAIGHT INTO MAIN REEF ROAD TURN LEFT INTO COMMISIONER STREET PROCEED STREET INTO LEEUWPOORT ROAD DROP OFF AT BOKSBURG TAXI RANK NEXT TO THE POST OFFICE, RETURN ROUTE FROM BOKSBURG TURN RIGHT INTO RONDEBULT ROAD PROCEED STRAIGHT INTO (M46) AND JOIN COMMISSIONER STREET PROCEED STRAIGHT INTO LOWER BOKSBURG ROAD INTO LINTON JONES ROAD TURN RIGHT INTO RAILWAY STREET INTO GERMISTON TAXI RANK.
- 7.2.1.2. GERMISTON MAIN TAXI RANK (Origin), NAAS(KOMATIPOORT) TAXI RANK\* (Destination) -

GPEMM(BTS)0202(1001MM1001WZ10056299)FROM GERMISTON TAXI RANK LOAD PROCEED STRAIGHT AND TURN LEFT INTO RAILWAY STREET, TURN LEFT INTO LINTON JONES STREET PROCEED STRAIGHT AND TURN LEFT INTO WITDEEP STREET, PROCEED STRAIGHT TURN LEFT INTO MAIN REEF ROAD, TURN RIGHT INTO MAIN ROAD TURN RIGHT INTO JET PARK STREET OFF RAMP LEFT ONTO N12 MOTOR HIGHWAY PROCEED AND JOIN N4, OFF RAMP INTO BLACKHILL ROAD TURN RIGHT INTO BLACKHILL STREET PROCEED STRAIGHT AND DROP OFF AT WITBANK TAXI RANK BACK ON THE SAME ROUTE TO N4 PROCEED STRAIGHT AND TURN RIGHT INTO OLD WITBANK ROAD (R544)THE FOURWAYS STOP TURN RIGHT INTO VOORTREKKER STREET PROCEED STRAIGHT AND DROP OFF IN MIDDLEBURG TAXI RANK. PROCEED STRAIGHT ON VOORTREKKER STREET AND JOIN N4, PASS WONDERFONTEIN, OFF RAMP LEFT INTO BELFAST TAXI RANK DROP OFF, RETURN THE SAME ROUTE TO N4 PASS MACHODODORP, WATERBOVEN , PASS NGODWANA PROCEED STRAIGHT AND TURN LEFT INTO OLD PRETORIA ROAD PROCEED STRAIGHT INTO ANDREW ROAD PROCEED STRAIGHT INTO NELSPRUIT TAXI RANK DROP OFF AND RETURN BACK TO N4 PROCEED STRAIGHT ON N4 DROP OFF AT KAPMADEN RAXI RANK BACK TO N4 PROCEED STRAIGHT TO MALELANE TAXI RANK DROP OFFT PROCEED STRAIGHT ON N4 TURN RIGHT INTO CHAPPIES RIVER ROAD TURN LEFT INTO TONGA(RESIDENTIAL AREA) PROCEED TO NAAS IN KOMATIPOORT TAXI RANK DROP OFF AND LOAD RETURN BACK SAME ROUTE TO GERMISTON TAXI RANK.

5) 1 x 15 (Seating)

3) 114 BUHLE PARK, KLIPPOORTJIE, GERMISTON,

Gazette Number: EKU-AMEND24 (04 Sep 2018)

1401 Bushbuck Transport Service

1) AOGPGP0124416 2) MP MALOPE 5903155391089

6

- 4) LGPGP0122470 Amendment of Route
- 6)
- 7.1.) Proposed List of Routes
- 7.1.1.) Minibus taxi-type service
- 7.1.1.1. GERMISTON MAIN TAXI RANK (Origin), BUSHBUCK RIDGE TELKOM TAXI RANK\* (Destination) -GPEMM(BTS)0201(1001MM1001WY10056298)FROM GERMISTON TAXI RANK LOAD PROCEED STRAIGHT AND TURN LEFT INTO RAILWAY STREET, TURN LEFT INTO LINTON JONES STREET PROCEED STRAIGHT AND TURN LEFT INTO WITDEEP STREET, PROCEED STRAIGHT TURN LEFT INTO MAIN REEF ROAD, TURN LEFT INTO MAIN ROAD TURN RIGHT INTO JET PARK STREET OFF RAMP LEFT ONTO N12 MOTOR HIGHWAY PROCEED AND JOIN N4, OFF RAMP INTO BLACKHILL ROAD TURN RIGHT INTO BLACKHILL STREET PROCEED STRAIGHT AND DROP OFF AT WITBANK TAXI RANK BACK ON THE SAME ROUTE TO N4 PROCEED STRAIGHT TURN RIGHT INTO OLD WITBANK ROAD (R544)AT THE FOURWAYS STOP TURN RIGHT INTO VOORTREKKER STREET PROCEED STRAIGHT AND DROP OFF IN MIDDLEBURG TAXI RANK. PROCEED STRAIGHT ON VOORTREKKER STREET AND JOIN N4, PASS WONDERFONTEIN, OFF RAMP LEFT INTO R33 INTO BELFAST TAXI RANK DROP OFF, RETURN THE SAME ROUTE TO N4 PASS MACHODODORP, PASS WATERBOVEN, PASS NGODWANA, PROCEED STRAIGHT AND TURN LEFT INTO OLD PRETORIA ROAD PROCEED STRAIGHT INTO ANDREW ROAD DROP OFF AND LOAD AT NELSPRUIT TAXI RANK BACK TO R40 AND TURN RIGHT AND JOIN R40 TO WHITE RIVER TAXI RANK DRO OFF JOIN R40 OR R538 DROP OFF AT HAZYVIEW TAXI RANK TURN RIGHT INTO SKUKUZA TAXI RANK DROP OFF AT MKUHLU TAXI RANK RETURN BACK TO R40 PROCEED STRAIGHT TO BUSHBUCK RIDGE TELKOM TAXI RANK PROCEED STRAIGHT ON R40 TO ACKONHOEK RAILWAY STATION DROP OFF AND RETURN TO BUSHBUCKRIDGE TAXI RANK AND RETRN BACK SAME ROUTE DROP OFF AT THE FOLLOWING PLACES, OFF RAMP AT R42 TO DELMAS TAXI RANK BACK SAME ROUTE TO N12 OFF RAMP ON LEFT AT R555 PROCEED STRAIGHT TO WELGEDACHT ROAD PROCEED AND TURN LEFT INTO 1ST AVENUE TURN RIGHT INTO 1ST AVENJE DROP OFF AT SPRINGS TAXI RANK PROCEED WITH 1ST AVENUE TURN LEFT INTO 4TH AVENUE TURN RIGHT INTO PAUL KRUGER ROAD (R51) PROCEED STRAIGHT AND TURN RIGHT INTO KINGSWAY STREET TURN LEFT INTO HEALD STREET TO ISLAND STREET DROP OFF AT DAVEYTON TAXI RANK RETURN BACK SAME TO JOIN R12 OFF RAMP AT SNAKE ROAD TURN LEFT AT SNAKE ROAD TURN RIGHT INTO NEW MODDER ROAD TURN RIGHT INTO MAIN REEF ROAD PROCEED STRAIGHT INTO AMPTHILL ROAD TURN LEFT INTO VOORTREKKER STREET TURN RIGHT TO HARPER ROAD DROP OFF AT BENONI TAXI RANK PROCEED AT HARPER ROAD TURN RIGHT INTO HARRISON ROAD TURN LEFT INTO AMPTHILL ROAD PROCEED STRAIGHT INTO MAIN REEF ROAD TURN LEFT INTO COMMISIONER STREET PROCEED STREET INTO LEEUWPOORT ROAD DROP OFF AT BOKSBURG TAXI RANK NEXT TO THE POST OFFICE ,RETURN ROUTE FROM BOKSBURG TURN RIGHT INTO RONDEBULT ROAD PROCEED STRAIGHT INTO (M46) AND JOIN COMMISSIONER STREET PROCEED STRAIGHT INTO LOWER BOKSBURG ROAD INTO LINTON JONES ROAD TURN RIGHT INTO RAILWAY STREET INTO GERMISTON TAXI RANK.
- 7.1.1.2. GERMISTON MAIN TAXI RANK (Origin), NAAS(KOMATIPOORT) TAXI RANK\* (Destination) -GPEMM(BTS)0202(1001MM1001WZ10056299)FROM GERMISTON TAXI RANK LOAD PROCEED STRAIGHT AND TURN LEFT INTO RAILWAY STREET, TURN LEFT INTO LINTON JONES STREET PROCEED STRAIGHT AND TURN LEFT INTO WITDEEP STREET, PROCEED STRAIGHT TURN LEFT INTO MAIN REEF ROAD, TURN RIGHT INTO MAIN ROAD TURN RIGHT INTO JET PARK STREET OFF RAMP LEFT ONTO N12 MOTOR HIGHWAY PROCEED AND JOIN N4, OFF RAMP INTO BLACKHILL ROAD TURN RIGHT INTO BLACKHILL STREET PROCEED STRAIGHT AND DROP OFF AT WITBANK TAXI RANK BACK ON THE SAME ROUTE TO N4 PROCEED STRAIGHT AND TURN RIGHT INTO OLD WITBANK ROAD (R544)THE FOURWAYS STOP TURN RIGHT INTO VOORTREKKER STREET PROCEED STRAIGHT AND DROP OFF IN MIDDLEBURG TAXI RANK. PROCEED STRAIGHT ON VOORTREKKER STREET AND JOIN N4, PASS WONDERFONTEIN, OFF RAMP LEFT INTO BELFAST TAXI RANK DROP OFF. RETURN THE SAME ROUTE TO N4 PASS MACHODODORP, WATERBOVEN , PASS NGODWANA PROCEED STRAIGHT AND TURN LEFT INTO OLD PRETORIA ROAD PROCEED STRAIGHT INTO ANDREW ROAD PROCEED STRAIGHT INTO NELSPRUIT TAXI RANK DROP OFF AND RETURN BACK TO N4 PROCEED STRAIGHT ON N4 DROP OFF AT KAPMADEN RAXI RANK BACK TO N4 PROCEED STRAIGHT TO MALELANE TAXI RANK DROP OFFT PROCEED STRAIGHT ON N4 TURN RIGHT INTO CHAPPIES RIVER ROAD TURN LEFT INTO TONGA(RESIDENTIAL AREA) PROCEED TO NAAS IN KOMATIPOORT TAXI RANK DROP OFF AND LOAD RETURN BACK SAME ROUTE TO GERMISTON TAXI RANK.
- 7.1.1.3. GERMISTON MAIN TAXI RANK (Origin), Malelane (Malelane) (Destination) -GPEMM(BTS)0206(1001MM1207B110270039)FROM GERMISTON TAXI RANK LOAD PROCEED STRAIGHT AND TURN LEFT INTO RAILWAY STREEET, TURN LEFT INTO LINTON JONES STREET, PROCEED STRAIGHT TURN LEFT INTO MAIN REEF ROAD, TURN LEFT INTO MAIN ROAD TURN RIGHT INTO JET PARK STRRET OFF RAMP LEFT ONTO N12 MOTOR HIGHWAY PROCEED AND JOIN N4, OFF RAMP INTO BLACKHILL ROAD TURN RIGHT INTO BLACKHILL STREET PROCEED STRAIGHT AND DROP OFF AT WITBANK TAXI RANK BACK ON THE SAME ROUTE TO N4 PROCEED STRAIGHT TURN RIGHT INTO OLD WITBANK ROAD (544) AT THE FOURWAYS STOP TURN RIGHTT INTO VORTREKKER STREET PROCEED STRAIGHT AND DROP OFF IN MIDDLEBURG TAXI RANK. PROCEED STRAIGHT ON VOORTREKKER STREET AND JOIN N4, PASS WONDERFONTEIN, OFF RAMP LEFT INTO R33 INTO BELFAST TAXI RNK DROP OFF, RETURN THE SAME ROUTE TO N4 PASS MACHODODORP, PASS WATERBOVEN, PASS NGODWANA, PROCEED STRAIGHT AND TURN LEFT INTO OLD PRETORIA ROAD PROCEED STRAIGHT INTO ANDREW ROAD DROP OFF AT NELSPRUIT TAXI RANK PROCEED TO MALELANE

5

TAXI RANK DROP OFF AND LOAD AND RETURN BACK SAME ROUTE TO GERMISTON TAXI RANK.

7.1.1.4. GERMISTON MAIN TAXI RANK (Origin), Thulamahashe (Bushbuckridge Rural) (Destination) -

GPEMM(BTS)0205(1001MM1209BH10258496)FROM GERMISTON TAXI RANK LOAD PROCEED STRAIGHT AND TURN LEFT INTO RAILWAY STREET,

TURN LEFT INTO LINTON JONES STREET PROCEED STRAIGHT TURN LEFT INTO MAIN REEF ROAD, TURN LEFT INTO MAIN ROAD TURN RIGHT INTO JET PARK STREET OFF RAMP LEFT TO JOIN N12 EAST MOTOR HIGHWAY PROCEED AND JOIN N4, PROCEED AND JOIN R40, PASS WHITE RIVER, PASS HAZYVIEW, PASS MKHUHLU, PROCEED AND PASS OAKLEY, CUNNINGMORE "A", CUNNINGMORE "B", XIMHUNGWE POST OFFICE PROCEED TO CROGUETLAWN LOCATION PROCEED ANGINCOURT, MP STREAM, QHITHANI, PROCEED TO WISANI SCHOOL, PROCEED TO TWALA CROSSING PROCEED/PASS MAPHATI AND ERIC TURN LEFT INTO ROLLE ROAD PASS ERIC PROCEED STRAIGHT TO THULAMAHASHE TAXI RANK, DROP OFF AND LOAD AND RETURN SAME ROUTE TO GERMISTON TAXI RANK.

- 7.2.) Current List of Routes
- 7.2.1.) Long distance service
- 7.2.1.1. GERMISTON MAIN TAXI RANK (Origin), BUSHBUCK RIDGE TELKOM TAXI RANK\* (Destination) -GPEMM(BTS)0201(1001MM1001WY10056298)FROM GERMISTON TAXI RANK LOAD PROCEED STRAIGHT AND TURN LEFT INTO RAILWAY STREET, TURN LEFT INTO LINTON JONES STREET PROCEED STRAIGHT AND TURN LEFT INTO WITDEEP STREET, PROCEED STRAIGHT TURN LEFT INTO MAIN REEF ROAD, TURN LEFT INTO MAIN ROAD TURN RIGHT INTO JET PARK STREET OFF RAMP LEFT ONTO N12 MOTOR HIGHWAY PROCEED AND JOIN N4, OFF RAMP INTO BLACKHILL ROAD TURN RIGHT INTO BLACKHILL STREET PROCEED STRAIGHT AND DROP OFF AT WITBANK TAXI RANK BACK ON THE SAME ROUTE TO N4 PROCEED STRAIGHT TURN RIGHT INTO OLD WITBANK ROAD (R544)AT THE FOURWAYS STOP TURN RIGHT INTO VOORTREKKER STREET PROCEED STRAIGHT AND DROP OFF IN MIDDLEBURG TAXI RANK. PROCEED STRAIGHT ON VOORTREKKER STREET AND JOIN N4, PASS WONDERFONTEIN, OFF RAMP LEFT INTO R33 INTO BELFAST TAXI RANK DROP OFF. RETURN THE SAME ROUTE TO N4 PASS MACHODODORP, PASS WATERBOVEN, PASS NGODWANA, PROCEED STRAIGHT AND TURN LEFT INTO OLD PRETORIA ROAD PROCEED STRAIGHT INTO ANDREW ROAD DROP OFF AND LOAD AT NELSPRUIT TAXI RANK BACK TO R40 AND TURN RIGHT AND JOIN R40 TO WHITE RIVER TAXI RANK DRO OFF JOIN R40 OR R538 DROP OFF AT HAZYVIEW TAXI RANK TURN RIGHT INTO SKUKUZA TAXI RANK DROP OFF AT MKUHLU TAXI RANK RETURN BACK TO R40 PROCEED STRAIGHT TO BUSHBUCK RIDGE TELKOM TAXI RANK PROCEED STRAIGHT ON R40 TO ACKONHOEK RAILWAY STATION DROP OFF AND RETURN TO BUSHBUCKRIDGE TAXI RANK AND RETRN BACK SAME ROUTE DROP OFF AT THE FOLLOWING PLACES, OFF RAMP AT R42 TO DELMAS TAXI RANK BACK SAME ROUTE TO N12 OFF RAMP ON LEFT AT R555 PROCEED STRAIGHT TO WELGEDACHT ROAD PROCEED AND TURN LEFT INTO 1ST AVENUE TURN RIGHT INTO 1ST AVENJE DROP OFF AT SPRINGS TAXI RANK PROCEED WITH 1ST AVENUE TURN LEFT INTO 4TH AVENUE TURN RIGHT INTO PAUL KRUGER ROAD (R51) PROCEED STRAIGHT AND TURN RIGHT INTO KINGSWAY STREET TURN LEFT INTO HEALD STREET TO ISLAND STREET DROP OFF AT DAVEYTON TAXI RANK RETURN BACK SAME TO JOIN R12 OFF RAMP AT SNAKE ROAD TURN LEFT AT SNAKE ROAD TURN RIGHT INTO NEW MODDER ROAD TURN RIGHT INTO MAIN REEF ROAD PROCEED STRAIGHT INTO AMPTHILL ROAD TURN LEFT INTO VOORTREKKER STREET TURN RIGHT TO HARPER ROAD DROP OFF AT BENONI TAXI RANK PROCEED AT HARPER ROAD TURN RIGHT INTO HARRISON ROAD TURN LEFT INTO AMPTHILL ROAD PROCEED STRAIGHT INTO MAIN REEF ROAD TURN LEFT INTO COMMISIONER STREET PROCEED STREET INTO LEEUWPOORT ROAD DROP OFF AT BOKSBURG TAXI RANK NEXT TO THE POST OFFICE ,RETURN ROUTE FROM BOKSBURG TURN RIGHT INTO RONDEBULT ROAD PROCEED STRAIGHT INTO (M46) AND JOIN COMMISSIONER STREET PROCEED STRAIGHT INTO LOWER BOKSBURG ROAD INTO LINTON JONES ROAD TURN RIGHT INTO RAILWAY STREET INTO GERMISTON TAXI RANK.
- 7.2.1.2. GERMISTON MAIN TAXI RANK (Origin), NAAS(KOMATIPOORT) TAXI RANK\* (Destination) -

GPEMM(BTS)0202(1001MM1001WZ10056299)FROM GERMISTON TAXI RANK LOAD PROCEED STRAIGHT AND TURN LEFT INTO RAILWAY STREET, TURN LEFT INTO LINTON JONES STREET PROCEED STRAIGHT AND TURN LEFT INTO WITDEEP STREET, PROCEED STRAIGHT TURN LEFT INTO MAIN REEF ROAD, TURN RIGHT INTO MAIN ROAD TURN RIGHT INTO JET PARK STREET OFF RAMP LEFT ONTO N12 MOTOR HIGHWAY PROCEED AND JOIN N4, OFF RAMP INTO BLACKHILL ROAD TURN RIGHT INTO BLACKHILL STREET PROCEED STRAIGHT AND DROP OFF AT WITBANK TAXI RANK BACK ON THE SAME ROUTE TO N4 PROCEED STRAIGHT AND TURN RIGHT INTO OLD WITBANK ROAD (R544)THE FOURWAYS STOP TURN RIGHT INTO VOORTREKKER STREET PROCEED STRAIGHT AND DROP OFF IN MIDDLEBURG TAXI RANK. PROCEED STRAIGHT ON VOORTREKKER STREET AND JOIN N4, PASS WONDERFONTEIN, OFF RAMP LEFT INTO BELFAST TAXI RANK DROP OFF. RETURN THE SAME ROUTE TO N4 PASS MACHODODORP, WATERBOVEN , PASS NGODWANA PROCEED STRAIGHT AND TURN LEFT INTO OLD PRETORIA ROAD PROCEED STRAIGHT INTO ANDREW ROAD PROCEED STRAIGHT INTO NELSPRUIT TAXI RANK DROP OFF AND RETURN BACK TO N4 PROCEED STRAIGHT ON N4 DROP OFF AT KAPMADEN RAXI RANK BACK TO N4 PROCEED STRAIGHT TO MALELANE TAXI RANK DROP OFFT PROCEED STRAIGHT ON N4 TURN RIGHT INTO CHAPPIES RIVER ROAD TURN LEFT INTO TONGA(RESIDENTIAL AREA) PROCEED TO NAAS IN KOMATIPOORT TAXI RANK DROP OFF AND LOAD RETURN BACK SAME ROUTE TO GERMISTON TAXI RANK.

5) 1 x 13 (Seating)

3) 2749 MOKHELE STREET, VOSLOORAS.

BOKSBURG, 1459 Bushbuck Transport Service

Gazette Number: EKU-AMEND24 (04 Sep 2018)

1) AOGPGP0124458 2) N L MASHEGO 5608125396080

- 4) LGPGP0115985 Amendment of Route
- 6)
- 7.1.) Proposed List of Routes
- 7.1.1.) Minibus taxi-type service
- 7.1.1.1. GERMISTON MAIN TAXI RANK (Origin), BUSHBUCK RIDGE TELKOM TAXI RANK\* (Destination) -GPEMM(BTS)0201(1001MM1001WY10056298)FROM GERMISTON TAXI RANK LOAD PROCEED STRAIGHT AND TURN LEFT INTO RAILWAY STREET, TURN LEFT INTO LINTON JONES STREET PROCEED STRAIGHT AND TURN LEFT INTO WITDEEP STREET, PROCEED STRAIGHT TURN LEFT INTO MAIN REEF ROAD, TURN LEFT INTO MAIN ROAD TURN RIGHT INTO JET PARK STREET OFF RAMP LEFT ONTO N12 MOTOR HIGHWAY PROCEED AND JOIN N4, OFF RAMP INTO BLACKHILL ROAD TURN RIGHT INTO BLACKHILL STREET PROCEED STRAIGHT AND DROP OFF AT WITBANK TAXI RANK BACK ON THE SAME ROUTE TO N4 PROCEED STRAIGHT TURN RIGHT INTO OLD WITBANK ROAD (R544)AT THE FOURWAYS STOP TURN RIGHT INTO VOORTREKKER STREET PROCEED STRAIGHT AND DROP OFF IN MIDDLEBURG TAXI RANK. PROCEED STRAIGHT ON VOORTREKKER STREET AND JOIN N4, PASS WONDERFONTEIN, OFF RAMP LEFT INTO R33 INTO BELFAST TAXI RANK DROP OFF, RETURN THE SAME ROUTE TO N4 PASS MACHODODORP, PASS WATERBOVEN, PASS NGODWANA, PROCEED STRAIGHT AND TURN LEFT INTO OLD PRETORIA ROAD PROCEED STRAIGHT INTO ANDREW ROAD DROP OFF AND LOAD AT NELSPRUIT TAXI RANK BACK TO R40 AND TURN RIGHT AND JOIN R40 TO WHITE RIVER TAXI RANK DRO OFF JOIN R40 OR R538 DROP OFF AT HAZYVIEW TAXI RANK TURN RIGHT INTO SKUKUZA TAXI RANK DROP OFF AT MKUHLU TAXI RANK RETURN BACK TO R40 PROCEED STRAIGHT TO BUSHBUCK RIDGE TELKOM TAXI RANK PROCEED STRAIGHT ON R40 TO ACKONHOEK RAILWAY STATION DROP OFF AND RETURN TO BUSHBUCKRIDGE TAXI RANK AND RETRN BACK SAME ROUTE DROP OFF AT THE FOLLOWING PLACES, OFF RAMP AT R42 TO DELMAS TAXI RANK BACK SAME ROUTE TO N12 OFF RAMP ON LEFT AT R555 PROCEED STRAIGHT TO WELGEDACHT ROAD PROCEED AND TURN LEFT INTO 1ST AVENUE TURN RIGHT INTO 1ST AVENJE DROP OFF AT SPRINGS TAXI RANK PROCEED WITH 1ST AVENUE TURN LEFT INTO 4TH AVENUE TURN RIGHT INTO PAUL KRUGER ROAD (R51) PROCEED STRAIGHT AND TURN RIGHT INTO KINGSWAY STREET TURN LEFT INTO HEALD STREET TO ISLAND STREET DROP OFF AT DAVEYTON TAXI RANK RETURN BACK SAME TO JOIN R12 OFF RAMP AT SNAKE ROAD TURN LEFT AT SNAKE ROAD TURN RIGHT INTO NEW MODDER ROAD TURN RIGHT INTO MAIN REEF ROAD PROCEED STRAIGHT INTO AMPTHILL ROAD TURN LEFT INTO VOORTREKKER STREET TURN RIGHT TO HARPER ROAD DROP OFF AT BENONI TAXI RANK PROCEED AT HARPER ROAD TURN RIGHT INTO HARRISON ROAD TURN LEFT INTO AMPTHILL ROAD PROCEED STRAIGHT INTO MAIN REEF ROAD TURN LEFT INTO COMMISIONER STREET PROCEED STREET INTO LEEUWPOORT ROAD DROP OFF AT BOKSBURG TAXI RANK NEXT TO THE POST OFFICE ,RETURN ROUTE FROM BOKSBURG TURN RIGHT INTO RONDEBULT ROAD PROCEED STRAIGHT INTO (M46) AND JOIN COMMISSIONER STREET PROCEED STRAIGHT INTO LOWER BOKSBURG ROAD INTO LINTON JONES ROAD TURN RIGHT INTO RAILWAY STREET INTO GERMISTON TAXI RANK.
- 7.1.1.2. GERMISTON MAIN TAXI RANK (Origin), NAAS(KOMATIPOORT) TAXI RANK\* (Destination) -GPEMM(BTS)0202(1001MM1001WZ10056299)FROM GERMISTON TAXI RANK LOAD PROCEED STRAIGHT AND TURN LEFT INTO RAILWAY STREET, TURN LEFT INTO LINTON JONES STREET PROCEED STRAIGHT AND TURN LEFT INTO WITDEEP STREET, PROCEED STRAIGHT TURN LEFT INTO MAIN REEF ROAD, TURN RIGHT INTO MAIN ROAD TURN RIGHT INTO JET PARK STREET OFF RAMP LEFT ONTO N12 MOTOR HIGHWAY PROCEED AND JOIN N4, OFF RAMP INTO BLACKHILL ROAD TURN RIGHT INTO BLACKHILL STREET PROCEED STRAIGHT AND DROP OFF AT WITBANK TAXI RANK BACK ON THE SAME ROUTE TO N4 PROCEED STRAIGHT AND TURN RIGHT INTO OLD WITBANK ROAD (R544)THE FOURWAYS STOP TURN RIGHT INTO VOORTREKKER STREET PROCEED STRAIGHT AND DROP OFF IN MIDDLEBURG TAXI RANK. PROCEED STRAIGHT ON VOORTREKKER STREET AND JOIN N4, PASS WONDERFONTEIN, OFF RAMP LEFT INTO BELFAST TAXI RANK DROP OFF. RETURN THE SAME ROUTE TO N4 PASS MACHODODORP, WATERBOVEN , PASS NGODWANA PROCEED STRAIGHT AND TURN LEFT INTO OLD PRETORIA ROAD PROCEED STRAIGHT INTO ANDREW ROAD PROCEED STRAIGHT INTO NELSPRUIT TAXI RANK DROP OFF AND RETURN BACK TO N4 PROCEED STRAIGHT ON N4 DROP OFF AT KAPMADEN RAXI RANK BACK TO N4 PROCEED STRAIGHT TO MALELANE TAXI RANK DROP OFFT PROCEED STRAIGHT ON N4 TURN RIGHT INTO CHAPPIES RIVER ROAD TURN LEFT INTO TONGA(RESIDENTIAL AREA) PROCEED TO NAAS IN KOMATIPOORT TAXI RANK DROP OFF AND LOAD RETURN BACK SAME ROUTE TO GERMISTON TAXI RANK.
- 7.1.1.3. GERMISTON MAIN TAXI RANK (Origin), Thulamahashe (Bushbuckridge Rural) (Destination) -GPEMM(BTS)0205(1001MM1209BH10258496)FROM GERMISTON TAXI RANK LOAD PROCEED STRAIGHT AND TURN LEFT INTO RAILWAY STREEET, TURN LEFT INTO LINTON JONES STREET PROCEED STRAIGHT TURN LEFT INTO MAIN REEF ROAD, TURN LEFT INTO MAIN ROAD TURN RIGHT INTO JET PARK STREET OFF RAMP LEFT TO JOIN N12 EAST MOTOR HIGHWAY PROCEED AND JOIN N4, PROCEED AND JOIN R40, PASS WHITE RIVER, PASS HAZYVIEW, PASS MKHUHLU, PROCEED AND PASS OAKLEY, CUNNINGMORE "A", CUNNINGMORE "B", XIMHUNGWE POST OFFICE PROCEED TO CROGUETLAWN LOCATION PROCEED ANGINCOURT, MP STREAM, QHITHANI, PROCEED TO WISANI SCHOOL, PROCEED TO TWALA CROSSING PROCEED/PASS MAPHATI AND ERIC TURN LEFT INTO ROLLE ROAD PASS ERIC PROCEED STRAIGHT TO THULAMAHASHE TAXI RANK, DROP OFF AND LOAD AND RETURN SAME ROUTE TO GERMISTON TAXI RANK.

# 7.1.1.4. GERMISTON MAIN TAXI RANK (Origin), Malelane (Malelane) (Destination) -

GPEMM(BTS)0206(1001MM1207B110270039)FROM GERMISTON TAXI RANK LOAD PROCEED STRAIGHT AND TURN LEFT INTO RAILWAY STREEET, TURN LEFT INTO LINTON JONES STREET, PROCEED STRAIGHT TURN LEFT INTO MAIN REEF ROAD, TURN LEFT INTO MAIN ROAD TURN RIGHT INTO JET PARK STRRET OFF RAMP LEFT ONTO N12 MOTOR HIGHWAY PROCEED AND JOIN N4, OFF RAMP INTO BLACKHILL ROAD TURN RIGHT INTO BLACKHILL STREET PROCEED STRAIGHT AND DROP OFF AT WITBANK TAXI RANK BACK ON THE SAME ROUTE TO N4 PROCEED STRAIGHT TURN RIGHT INTO OLD WITBANK ROAD (544) AT THE FOURWAYS STOP TURN RIGHTT INTO VORTREKKER STREET PROCEED STRAIGHT AND DROP OFF IN MIDDLEBURG TAXI RANK. PROCEED STRAIGHT ON VOORTREKKER STREET AND JOIN N4, PASS WONDERFONTEIN, OFF RAMP LEFT INTO R33 INTO BELFAST TAXI RNK DROP OFF, RETURN THE SAME ROUTE TO N4 PASS MACHODODORP, PASS WATERBOVEN, PASS NGODWANA, PROCEED STRAIGHT AND TURN LEFT INTO OLD PRETORIA ROAD PROCEED STRAIGHT INTO ANDREW ROAD DROP OFF AT NELSPRUIT TAXI RANK PROCEED TO MALELANE TAXI RANK DROP OFF AND LOAD AND RETURN BACK SAME ROUTE TO GERMISTON TAXI RANK.

7.2.) Current List of Routes

#### 7.2.1.) Long distance service

- 7.2.1.1. GERMISTON MAIN TAXI RANK (Origin), BUSHBUCK RIDGE TELKOM TAXI RANK\* (Destination) -GPEMM(BTS)0201(1001MM1001WY10056298)FROM GERMISTON TAXI RANK LOAD PROCEED STRAIGHT AND TURN LEFT INTO RAILWAY STREET, TURN LEFT INTO LINTON JONES STREET PROCEED STRAIGHT AND TURN LEFT INTO WITDEEP STREET, PROCEED STRAIGHT TURN LEFT INTO MAIN REEF ROAD, TURN LEFT INTO MAIN ROAD TURN RIGHT INTO JET PARK STREET OFF RAMP LEFT ONTO N12 MOTOR HIGHWAY PROCEED AND JOIN N4, OFF RAMP INTO BLACKHILL ROAD TURN RIGHT INTO BLACKHILL STREET PROCEED STRAIGHT AND DROP OFF AT WITBANK TAXI RANK BACK ON THE SAME ROUTE TO N4 PROCEED STRAIGHT TURN RIGHT INTO OLD WITBANK ROAD (R544)AT THE FOURWAYS STOP TURN RIGHT INTO VOORTREKKER STREET PROCEED STRAIGHT AND DROP OFF IN MIDDLEBURG TAXI RANK. PROCEED STRAIGHT ON VOORTREKKER STREET AND JOIN N4, PASS WONDERFONTEIN, OFF RAMP LEFT INTO R33 INTO BELFAST TAXI RANK DROP OFF, RETURN THE SAME ROUTE TO N4 PASS MACHODODORP, PASS WATERBOVEN, PASS NGODWANA, PROCEED STRAIGHT AND TURN LEFT INTO OLD PRETORIA ROAD PROCEED STRAIGHT INTO ANDREW ROAD DROP OFF AND LOAD AT NELSPRUIT TAXI RANK BACK TO R40 AND TURN RIGHT AND JOIN R40 TO WHITE RIVER TAXI RANK DRO OFF JOIN R40 OR R538 DROP OFF AT HAZYVIEW TAXI RANK TURN RIGHT INTO SKUKUZA TAXI RANK DROP OFF AT MKUHLU TAXI RANK RETURN BACK TO R40 PROCEED STRAIGHT TO BUSHBUCK RIDGE TELKOM TAXI RANK PROCEED STRAIGHT ON R40 TO ACKONHOEK RAILWAY STATION DROP OFF AND RETURN TO BUSHBUCKRIDGE TAXI RANK AND RETRN BACK SAME ROUTE DROP OFF AT THE FOLLOWING PLACES, OFF RAMP AT R42 TO DELMAS TAXI RANK BACK SAME ROUTE. TO N12 OFF RAMP ON LEFT AT R555 PROCEED STRAIGHT TO WELGEDACHT ROAD PROCEED AND TURN LEFT INTO 1ST AVENUE TURN RIGHT INTO 1ST AVENJE DROP OFF AT SPRINGS TAXI RANK PROCEED WITH 1ST AVENUE TURN LEFT INTO 4TH AVENUE TURN RIGHT INTO PAUL KRUGER ROAD (R51) PROCEED STRAIGHT AND TURN RIGHT INTO KINGSWAY STREET TURN LEFT INTO HEALD STREET TO ISLAND STREET DROP OFF AT DAVEYTON TAXI RANK RETURN BACK SAME TO JOIN R12 OFF RAMP AT SNAKE ROAD TURN LEFT AT SNAKE ROAD TURN RIGHT INTO NEW MODDER ROAD TURN RIGHT INTO MAIN REEF ROAD PROCEED STRAIGHT INTO AMPTHILL ROAD TURN LEFT INTO VOORTREKKER STREET TURN RIGHT TO HARPER ROAD DROP OFF AT BENONI TAXI RANK PROCEED AT HARPER ROAD TURN RIGHT INTO HARRISON ROAD TURN LEFT INTO AMPTHILL ROAD PROCEED STRAIGHT INTO MAIN REEF ROAD TURN LEFT INTO COMMISIONER STREET PROCEED STREET INTO LEEUWPOORT ROAD DROP OFF AT BOKSBURG TAXI RANK NEXT TO THE POST OFFICE, RETURN ROUTE FROM BOKSBURG TURN RIGHT INTO RONDEBULT ROAD PROCEED STRAIGHT INTO (M46) AND JOIN COMMISSIONER STREET PROCEED STRAIGHT INTO LOWER BOKSBURG ROAD INTO LINTON JONES ROAD TURN RIGHT INTO RAILWAY STREET INTO GERMISTON TAXI RANK.
- 7.2.1.2. GERMISTON MAIN TAXI RANK (Origin), NAAS(KOMATIPOORT) TAXI RANK\* (Destination) -

GPEMM(BTS)0202(1001MM1001WZ10056299)FROM GERMISTON TAXI RANK LOAD PROCEED STRAIGHT AND TURN LEFT INTO RAILWAY STREET, TURN LEFT INTO LINTON JONES STREET PROCEED STRAIGHT AND TURN LEFT INTO WITDEEP STREET, PROCEED STRAIGHT TURN LEFT INTO MAIN REEF ROAD, TURN RIGHT INTO MAIN ROAD TURN RIGHT INTO JET PARK STREET OFF RAMP LEFT ONTO N12 MOTOR HIGHWAY PROCEED AND JOIN N4, OFF RAMP INTO BLACKHILL ROAD TURN RIGHT INTO BLACKHILL STREET PROCEED STRAIGHT AND DROP OFF AT WITBANK TAXI RANK BACK ON THE SAME ROUTE TO N4 PROCEED STRAIGHT AND TURN RIGHT INTO OLD WITBANK ROAD (R544)THE FOURWAYS STOP TURN RIGHT INTO VOORTREKKER STREET PROCEED STRAIGHT AND DROP OFF IN MIDDLEBURG TAXI RANK. PROCEED STRAIGHT ON VOORTREKKER STREET AND JOIN N4, PASS WONDERFONTEIN, OFF RAMP LEFT INTO BELFAST TAXI RANK DROP OFF, RETURN THE SAME ROUTE TO N4 PASS MACHODODORP, WATERBOVEN , PASS NGODWANA PROCEED STRAIGHT AND TURN LEFT INTO OLD PRETORIA ROAD PROCEED STRAIGHT INTO ANDREW ROAD PROCEED STRAIGHT INTO NELSPRUIT TAXI RANK DROP OFF AND RETURN BACK TO N4 PROCEED STRAIGHT ON N4 DROP OFF AT KAPMADEN RAXI RANK BACK TO N4 PROCEED STRAIGHT TO MALELANE TAXI RANK DROP OFFT PROCEED STRAIGHT ON N4 TURN RIGHT INTO CHAPPIES RIVER ROAD TURN LEFT INTO TONGA(RESIDENTIAL AREA) PROCEED TO NAAS IN KOMATIPOORT TAXI RANK DROP OFF AND LOAD RETURN BACK SAME ROUTE TO GERMISTON TAXI RANK.

5) 1 x 14 (Seating)

3) 2749 MOKHELE STREET, VOSLOORAS.

BOKSBURG, 1459 Bushbuck Transport Service

Gazette Number: EKU-AMEND24 (04 Sep 2018)

- 1) AOGPGP0124458 2) N L MASHEGO 5608125396080 9
- 4) LGPGP0115986 Amendment of Route
- 6)
- 7.1.) Proposed List of Routes
- 7.1.1.) Minibus taxi-type service
- 7.1.1.1. GERMISTON MAIN TAXI RANK (Origin), BUSHBUCK RIDGE TELKOM TAXI RANK\* (Destination) -GPEMM(BTS)0201(1001MM1001WY10056298)FROM GERMISTON TAXI RANK LOAD PROCEED STRAIGHT AND TURN LEFT INTO RAILWAY STREET, TURN LEFT INTO LINTON JONES STREET PROCEED STRAIGHT AND TURN LEFT INTO WITDEEP STREET, PROCEED STRAIGHT TURN LEFT INTO MAIN REEF ROAD, TURN LEFT INTO MAIN ROAD TURN RIGHT INTO JET PARK STREET OFF RAMP LEFT ONTO N12 MOTOR HIGHWAY PROCEED AND JOIN N4, OFF RAMP INTO BLACKHILL ROAD TURN RIGHT INTO BLACKHILL STREET PROCEED STRAIGHT AND DROP OFF AT WITBANK TAXI RANK BACK ON THE SAME ROUTE TO N4 PROCEED STRAIGHT TURN RIGHT INTO OLD WITBANK ROAD (R544)AT THE FOURWAYS STOP TURN RIGHT INTO VOORTREKKER STREET PROCEED STRAIGHT AND DROP OFF IN MIDDLEBURG TAXI RANK. PROCEED STRAIGHT ON VOORTREKKER STREET AND JOIN N4, PASS WONDERFONTEIN, OFF RAMP LEFT INTO R33 INTO BELFAST TAXI RANK DROP OFF, RETURN THE SAME ROUTE TO N4 PASS MACHODODORP, PASS WATERBOVEN, PASS NGODWANA, PROCEED STRAIGHT AND TURN LEFT INTO OLD PRETORIA ROAD PROCEED STRAIGHT INTO ANDREW ROAD DROP OFF AND LOAD AT NELSPRUIT TAXI RANK BACK TO R40 AND TURN RIGHT AND JOIN R40 TO WHITE RIVER TAXI RANK DRO OFF JOIN R40 OR R538 DROP OFF AT HAZYVIEW TAXI RANK TURN RIGHT INTO SKUKUZA TAXI RANK DROP OFF AT MKUHLU TAXI RANK RETURN BACK TO R40 PROCEED STRAIGHT TO BUSHBUCK RIDGE TELKOM TAXI RANK PROCEED STRAIGHT ON R40 TO ACKONHOEK RAILWAY STATION DROP OFF AND RETURN TO BUSHBUCKRIDGE TAXI RANK AND RETRN BACK SAME ROUTE DROP OFF AT THE FOLLOWING PLACES, OFF RAMP AT R42 TO DELMAS TAXI RANK BACK SAME ROUTE TO N12 OFF RAMP ON LEFT AT R555 PROCEED STRAIGHT TO WELGEDACHT ROAD PROCEED AND TURN LEFT INTO 1ST AVENUE TURN RIGHT INTO 1ST AVENJE DROP OFF AT SPRINGS TAXI RANK PROCEED WITH 1ST AVENUE TURN LEFT INTO 4TH AVENUE TURN RIGHT INTO PAUL KRUGER ROAD (R51) PROCEED STRAIGHT AND TURN RIGHT INTO KINGSWAY STREET TURN LEFT INTO HEALD STREET TO ISLAND STREET DROP OFF AT DAVEYTON TAXI RANK RETURN BACK SAME TO JOIN R12 OFF RAMP AT SNAKE ROAD TURN LEFT AT SNAKE ROAD TURN RIGHT INTO NEW MODDER ROAD TURN RIGHT INTO MAIN REEF ROAD PROCEED STRAIGHT INTO AMPTHILL ROAD TURN LEFT INTO VOORTREKKER STREET TURN RIGHT TO HARPER ROAD DROP OFF AT BENONI TAXI RANK PROCEED AT HARPER ROAD TURN RIGHT INTO HARRISON ROAD TURN LEFT INTO AMPTHILL ROAD PROCEED STRAIGHT INTO MAIN REEF ROAD TURN LEFT INTO COMMISIONER STREET PROCEED STREET INTO LEEUWPOORT ROAD DROP OFF AT BOKSBURG TAXI RANK NEXT TO THE POST OFFICE ,RETURN ROUTE FROM BOKSBURG TURN RIGHT INTO RONDEBULT ROAD PROCEED STRAIGHT INTO (M46) AND JOIN COMMISSIONER STREET PROCEED STRAIGHT INTO LOWER BOKSBURG ROAD INTO LINTON JONES ROAD TURN RIGHT INTO RAILWAY STREET INTO GERMISTON TAXI RANK.
- 7.1.1.2. GERMISTON MAIN TAXI RANK (Origin), NAAS(KOMATIPOORT) TAXI RANK\* (Destination) -GPEMM(BTS)0202(1001MM1001WZ10056299)FROM GERMISTON TAXI RANK LOAD PROCEED STRAIGHT AND TURN LEFT INTO RAILWAY STREET, TURN LEFT INTO LINTON JONES STREET PROCEED STRAIGHT AND TURN LEFT INTO WITDEEP STREET, PROCEED STRAIGHT TURN LEFT INTO MAIN REEF ROAD, TURN RIGHT INTO MAIN ROAD TURN RIGHT INTO JET PARK STREET OFF RAMP LEFT ONTO N12 MOTOR HIGHWAY PROCEED AND JOIN N4, OFF RAMP INTO BLACKHILL ROAD TURN RIGHT INTO BLACKHILL STREET PROCEED STRAIGHT AND DROP OFF AT WITBANK TAXI RANK BACK ON THE SAME ROUTE TO N4 PROCEED STRAIGHT AND TURN RIGHT INTO OLD WITBANK ROAD (R544)THE FOURWAYS STOP TURN RIGHT INTO VOORTREKKER STREET PROCEED STRAIGHT AND DROP OFF IN MIDDLEBURG TAXI RANK. PROCEED STRAIGHT ON VOORTREKKER STREET AND JOIN N4, PASS WONDERFONTEIN, OFF RAMP LEFT INTO BELFAST TAXI RANK DROP OFF. RETURN THE SAME ROUTE TO N4 PASS MACHODODORP, WATERBOVEN , PASS NGODWANA PROCEED STRAIGHT AND TURN LEFT INTO OLD PRETORIA ROAD PROCEED STRAIGHT INTO ANDREW ROAD PROCEED STRAIGHT INTO NELSPRUIT TAXI RANK DROP OFF AND RETURN BACK TO N4 PROCEED STRAIGHT ON N4 DROP OFF AT KAPMADEN RAXI RANK BACK TO N4 PROCEED STRAIGHT TO MALELANE TAXI RANK DROP OFFT PROCEED STRAIGHT ON N4 TURN RIGHT INTO CHAPPIES RIVER ROAD TURN LEFT INTO TONGA(RESIDENTIAL AREA) PROCEED TO NAAS IN KOMATIPOORT TAXI RANK DROP OFF AND LOAD RETURN BACK SAME ROUTE TO GERMISTON TAXI RANK.
- 7.1.1.3. GERMISTON MAIN TAXI RANK (Origin), Thulamahashe (Bushbuckridge Rural) (Destination) -GPEMM(BTS)0205(1001MM1209BH10258496)FROM GERMISTON TAXI RANK LOAD PROCEED STRAIGHT AND TURN LEFT INTO RAILWAY STREEET, TURN LEFT INTO LINTON JONES STREET PROCEED STRAIGHT TURN LEFT INTO MAIN REEF ROAD, TURN LEFT INTO MAIN ROAD TURN RIGHT INTO JET PARK STREET OFF RAMP LEFT TO JOIN N12 EAST MOTOR HIGHWAY PROCEED AND JOIN N4, PROCEED AND JOIN R40, PASS WHITE RIVER, PASS HAZYVIEW, PASS MKHUHLU, PROCEED AND PASS OAKLEY, CUNNINGMORE "A", CUNNINGMORE "B", XIMHUNGWE POST OFFICE PROCEED TO CROGUETLAWN LOCATION PROCEED ANGINCOURT, MP STREAM, QHITHANI, PROCEED TO WISANI SCHOOL, PROCEED TO TWALA CROSSING PROCEED/PASS MAPHATI AND ERIC TURN LEFT INTO ROLLE ROAD PASS ERIC PROCEED STRAIGHT TO THULAMAHASHE TAXI RANK, DROP OFF AND LOAD AND RETURN SAME ROUTE TO GERMISTON TAXI RANK.

# 7.1.1.4. GERMISTON MAIN TAXI RANK (Origin), Malelane (Malelane) (Destination) -

GPEMM(BTS)0206(1001MM1207B110270039)FROM GERMISTON TAXI RANK LOAD PROCEED STRAIGHT AND TURN LEFT INTO RAILWAY STREEET, TURN LEFT INTO LINTON JONES STREET, PROCEED STRAIGHT TURN LEFT INTO MAIN REEF ROAD, TURN LEFT INTO MAIN ROAD TURN RIGHT INTO JET PARK STRRET OFF RAMP LEFT ONTO N12 MOTOR HIGHWAY PROCEED AND JOIN N4, OFF RAMP INTO BLACKHILL ROAD TURN RIGHT INTO BLACKHILL STREET PROCEED STRAIGHT AND DROP OFF AT WITBANK TAXI RANK BACK ON THE SAME ROUTE TO N4 PROCEED STRAIGHT TURN RIGHT INTO OLD WITBANK ROAD (544) AT THE FOURWAYS STOP TURN RIGHTT INTO VORTREKKER STREET PROCEED STRAIGHT AND DROP OFF IN MIDDLEBURG TAXI RANK. PROCEED STRAIGHT ON VOORTREKKER STREET AND JOIN N4, PASS WONDERFONTEIN, OFF RAMP LEFT INTO R33 INTO BELFAST TAXI RNK DROP OFF, RETURN THE SAME ROUTE TO N4 PASS MACHODODORP, PASS WATERBOVEN, PASS NGODWANA, PROCEED STRAIGHT AND TURN LEFT INTO OLD PRETORIA ROAD PROCEED STRAIGHT INTO ANDREW ROAD DROP OFF AT NELSPRUIT TAXI RANK PROCEED TO MALELANE TAXI RANK DROP OFF AND LOAD AND RETURN BACK SAME ROUTE TO GERMISTON TAXI RANK.

7.2.) Current List of Routes

#### 7.2.1.) Long distance service

- 7.2.1.1. GERMISTON MAIN TAXI RANK (Origin), BUSHBUCK RIDGE TELKOM TAXI RANK\* (Destination) -GPEMM(BTS)0201(1001MM1001WY10056298)FROM GERMISTON TAXI RANK LOAD PROCEED STRAIGHT AND TURN LEFT INTO RAILWAY STREET, TURN LEFT INTO LINTON JONES STREET PROCEED STRAIGHT AND TURN LEFT INTO WITDEEP STREET, PROCEED STRAIGHT TURN LEFT INTO MAIN REEF ROAD, TURN LEFT INTO MAIN ROAD TURN RIGHT INTO JET PARK STREET OFF RAMP LEFT ONTO N12 MOTOR HIGHWAY PROCEED AND JOIN N4, OFF RAMP INTO BLACKHILL ROAD TURN RIGHT INTO BLACKHILL STREET PROCEED STRAIGHT AND DROP OFF AT WITBANK TAXI RANK BACK ON THE SAME ROUTE TO N4 PROCEED STRAIGHT TURN RIGHT INTO OLD WITBANK ROAD (R544)AT THE FOURWAYS STOP TURN RIGHT INTO VOORTREKKER STREET PROCEED STRAIGHT AND DROP OFF IN MIDDLEBURG TAXI RANK. PROCEED STRAIGHT ON VOORTREKKER STREET AND JOIN N4, PASS WONDERFONTEIN, OFF RAMP LEFT INTO R33 INTO BELFAST TAXI RANK DROP OFF, RETURN THE SAME ROUTE TO N4 PASS MACHODODORP, PASS WATERBOVEN, PASS NGODWANA, PROCEED STRAIGHT AND TURN LEFT INTO OLD PRETORIA ROAD PROCEED STRAIGHT INTO ANDREW ROAD DROP OFF AND LOAD AT NELSPRUIT TAXI RANK BACK TO R40 AND TURN RIGHT AND JOIN R40 TO WHITE RIVER TAXI RANK DRO OFF JOIN R40 OR R538 DROP OFF AT HAZYVIEW TAXI RANK TURN RIGHT INTO SKUKUZA TAXI RANK DROP OFF AT MKUHLU TAXI RANK RETURN BACK TO R40 PROCEED STRAIGHT TO BUSHBUCK RIDGE TELKOM TAXI RANK PROCEED STRAIGHT ON R40 TO ACKONHOEK RAILWAY STATION DROP OFF AND RETURN TO BUSHBUCKRIDGE TAXI RANK AND RETRN BACK SAME ROUTE DROP OFF AT THE FOLLOWING PLACES, OFF RAMP AT R42 TO DELMAS TAXI RANK BACK SAME ROUTE. TO N12 OFF RAMP ON LEFT AT R555 PROCEED STRAIGHT TO WELGEDACHT ROAD PROCEED AND TURN LEFT INTO 1ST AVENUE TURN RIGHT INTO 1ST AVENJE DROP OFF AT SPRINGS TAXI RANK PROCEED WITH 1ST AVENUE TURN LEFT INTO 4TH AVENUE TURN RIGHT INTO PAUL KRUGER ROAD (R51) PROCEED STRAIGHT AND TURN RIGHT INTO KINGSWAY STREET TURN LEFT INTO HEALD STREET TO ISLAND STREET DROP OFF AT DAVEYTON TAXI RANK RETURN BACK SAME TO JOIN R12 OFF RAMP AT SNAKE ROAD TURN LEFT AT SNAKE ROAD TURN RIGHT INTO NEW MODDER ROAD TURN RIGHT INTO MAIN REEF ROAD PROCEED STRAIGHT INTO AMPTHILL ROAD TURN LEFT INTO VOORTREKKER STREET TURN RIGHT TO HARPER ROAD DROP OFF AT BENONI TAXI RANK PROCEED AT HARPER ROAD TURN RIGHT INTO HARRISON ROAD TURN LEFT INTO AMPTHILL ROAD PROCEED STRAIGHT INTO MAIN REEF ROAD TURN LEFT INTO COMMISIONER STREET PROCEED STREET INTO LEEUWPOORT ROAD DROP OFF AT BOKSBURG TAXI RANK NEXT TO THE POST OFFICE, RETURN ROUTE FROM BOKSBURG TURN RIGHT INTO RONDEBULT ROAD PROCEED STRAIGHT INTO (M46) AND JOIN COMMISSIONER STREET PROCEED STRAIGHT INTO LOWER BOKSBURG ROAD INTO LINTON JONES ROAD TURN RIGHT INTO RAILWAY STREET INTO GERMISTON TAXI RANK.
- 7.2.1.2. GERMISTON MAIN TAXI RANK (Origin), NAAS(KOMATIPOORT) TAXI RANK\* (Destination) -

GPEMM(BTS)0202(1001MM1001WZ10056299)FROM GERMISTON TAXI RANK LOAD PROCEED STRAIGHT AND TURN LEFT INTO RAILWAY STREET, TURN LEFT INTO LINTON JONES STREET PROCEED STRAIGHT AND TURN LEFT INTO WITDEEP STREET, PROCEED STRAIGHT TURN LEFT INTO MAIN REEF ROAD, TURN RIGHT INTO MAIN ROAD TURN RIGHT INTO JET PARK STREET OFF RAMP LEFT ONTO N12 MOTOR HIGHWAY PROCEED AND JOIN N4, OFF RAMP INTO BLACKHILL ROAD TURN RIGHT INTO BLACKHILL STREET PROCEED STRAIGHT AND DROP OFF AT WITBANK TAXI RANK BACK ON THE SAME ROUTE TO N4 PROCEED STRAIGHT AND TURN RIGHT INTO OLD WITBANK ROAD (R544)THE FOURWAYS STOP TURN RIGHT INTO VOORTREKKER STREET PROCEED STRAIGHT AND DROP OFF IN MIDDLEBURG TAXI RANK. PROCEED STRAIGHT ON VOORTREKKER STREET AND JOIN N4, PASS WONDERFONTEIN, OFF RAMP LEFT INTO BELFAST TAXI RANK DROP OFF, RETURN THE SAME ROUTE TO N4 PASS MACHODODORP, WATERBOVEN , PASS NGODWANA PROCEED STRAIGHT AND TURN LEFT INTO OLD PRETORIA ROAD PROCEED STRAIGHT INTO ANDREW ROAD PROCEED STRAIGHT INTO NELSPRUIT TAXI RANK DROP OFF AND RETURN BACK TO N4 PROCEED STRAIGHT ON N4 DROP OFF AT KAPMADEN RAXI RANK BACK TO N4 PROCEED STRAIGHT TO MALELANE TAXI RANK DROP OFFT PROCEED STRAIGHT ON N4 TURN RIGHT INTO CHAPPIES RIVER ROAD TURN LEFT INTO TONGA(RESIDENTIAL AREA) PROCEED TO NAAS IN KOMATIPOORT TAXI RANK DROP OFF AND LOAD RETURN BACK SAME ROUTE TO GERMISTON TAXI RANK.

5) 1 x 13 (Seating)

3) 2258 YEPHEKA STREET, FACE 2, VOSLOORUS,

Gazette Number: EKU-AMEND24 (04 Sep 2018)

1468 Bushbuck Transport Service

1) AOGPGP0124459 2) SL MPANDE 6004295384081 5

5

- 4) LGPGP0115993 Amendment of Route
- 6)
- 7.1.) Proposed List of Routes
- 7.1.1.) Minibus taxi-type service
- 7.1.1.1. GERMISTON MAIN TAXI RANK (Origin), BUSHBUCK RIDGE TELKOM TAXI RANK\* (Destination) -GPEMM(BTS)0201(1001MM1001WY10056298)FROM GERMISTON TAXI RANK LOAD PROCEED STRAIGHT AND TURN LEFT INTO RAILWAY STREET, TURN LEFT INTO LINTON JONES STREET PROCEED STRAIGHT AND TURN LEFT INTO WITDEEP STREET, PROCEED STRAIGHT TURN LEFT INTO MAIN REEF ROAD, TURN LEFT INTO MAIN ROAD TURN RIGHT INTO JET PARK STREET OFF RAMP LEFT ONTO N12 MOTOR HIGHWAY PROCEED AND JOIN N4, OFF RAMP INTO BLACKHILL ROAD TURN RIGHT INTO BLACKHILL STREET PROCEED STRAIGHT AND DROP OFF AT WITBANK TAXI RANK BACK ON THE SAME ROUTE TO N4 PROCEED STRAIGHT TURN RIGHT INTO OLD WITBANK ROAD (R544)AT THE FOURWAYS STOP TURN RIGHT INTO VOORTREKKER STREET PROCEED STRAIGHT AND DROP OFF IN MIDDLEBURG TAXI RANK. PROCEED STRAIGHT ON VOORTREKKER STREET AND JOIN N4, PASS WONDERFONTEIN, OFF RAMP LEFT INTO R33 INTO BELFAST TAXI RANK DROP OFF, RETURN THE SAME ROUTE TO N4 PASS MACHODODORP, PASS WATERBOVEN, PASS NGODWANA, PROCEED STRAIGHT AND TURN LEFT INTO OLD PRETORIA ROAD PROCEED STRAIGHT INTO ANDREW ROAD DROP OFF AND LOAD AT NELSPRUIT TAXI RANK BACK TO R40 AND TURN RIGHT AND JOIN R40 TO WHITE RIVER TAXI RANK DRO OFF JOIN R40 OR R538 DROP OFF AT HAZYVIEW TAXI RANK TURN RIGHT INTO SKUKUZA TAXI RANK DROP OFF AT MKUHLU TAXI RANK RETURN BACK TO R40 PROCEED STRAIGHT TO BUSHBUCK RIDGE TELKOM TAXI RANK PROCEED STRAIGHT ON R40 TO ACKONHOEK RAILWAY STATION DROP OFF AND RETURN TO BUSHBUCKRIDGE TAXI RANK AND RETRN BACK SAME ROUTE DROP OFF AT THE FOLLOWING PLACES, OFF RAMP AT R42 TO DELMAS TAXI RANK BACK SAME ROUTE TO N12 OFF RAMP ON LEFT AT R555 PROCEED STRAIGHT TO WELGEDACHT ROAD PROCEED AND TURN LEFT INTO 1ST AVENUE TURN RIGHT INTO 1ST AVENJE DROP OFF AT SPRINGS TAXI RANK PROCEED WITH 1ST AVENUE TURN LEFT INTO 4TH AVENUE TURN RIGHT INTO PAUL KRUGER ROAD (R51) PROCEED STRAIGHT AND TURN RIGHT INTO KINGSWAY STREET TURN LEFT INTO HEALD STREET TO ISLAND STREET DROP OFF AT DAVEYTON TAXI RANK RETURN BACK SAME TO JOIN R12 OFF RAMP AT SNAKE ROAD TURN LEFT AT SNAKE ROAD TURN RIGHT INTO NEW MODDER ROAD TURN RIGHT INTO MAIN REEF ROAD PROCEED STRAIGHT INTO AMPTHILL ROAD TURN LEFT INTO VOORTREKKER STREET TURN RIGHT TO HARPER ROAD DROP OFF AT BENONI TAXI RANK PROCEED AT HARPER ROAD TURN RIGHT INTO HARRISON ROAD TURN LEFT INTO AMPTHILL ROAD PROCEED STRAIGHT INTO MAIN REEF ROAD TURN LEFT INTO COMMISIONER STREET PROCEED STREET INTO LEEUWPOORT ROAD DROP OFF AT BOKSBURG TAXI RANK NEXT TO THE POST OFFICE ,RETURN ROUTE FROM BOKSBURG TURN RIGHT INTO RONDEBULT ROAD PROCEED STRAIGHT INTO (M46) AND JOIN COMMISSIONER STREET PROCEED STRAIGHT INTO LOWER BOKSBURG ROAD INTO LINTON JONES ROAD TURN RIGHT INTO RAILWAY STREET INTO GERMISTON TAXI RANK.
- 7.1.1.2. GERMISTON MAIN TAXI RANK (Origin), NAAS(KOMATIPOORT) TAXI RANK\* (Destination) -GPEMM(BTS)0202(1001MM1001WZ10056299)FROM GERMISTON TAXI RANK LOAD PROCEED STRAIGHT AND TURN LEFT INTO RAILWAY STREET, TURN LEFT INTO LINTON JONES STREET PROCEED STRAIGHT AND TURN LEFT INTO WITDEEP STREET, PROCEED STRAIGHT TURN LEFT INTO MAIN REEF ROAD, TURN RIGHT INTO MAIN ROAD TURN RIGHT INTO JET PARK STREET OFF RAMP LEFT ONTO N12 MOTOR HIGHWAY PROCEED AND JOIN N4, OFF RAMP INTO BLACKHILL ROAD TURN RIGHT INTO BLACKHILL STREET PROCEED STRAIGHT AND DROP OFF AT WITBANK TAXI RANK BACK ON THE SAME ROUTE TO N4 PROCEED STRAIGHT AND TURN RIGHT INTO OLD WITBANK ROAD (R544)THE FOURWAYS STOP TURN RIGHT INTO VOORTREKKER STREET PROCEED STRAIGHT AND DROP OFF IN MIDDLEBURG TAXI RANK. PROCEED STRAIGHT ON VOORTREKKER STREET AND JOIN N4, PASS WONDERFONTEIN, OFF RAMP LEFT INTO BELFAST TAXI RANK DROP OFF. RETURN THE SAME ROUTE TO N4 PASS MACHODODORP, WATERBOVEN , PASS NGODWANA PROCEED STRAIGHT AND TURN LEFT INTO OLD PRETORIA ROAD PROCEED STRAIGHT INTO ANDREW ROAD PROCEED STRAIGHT INTO NELSPRUIT TAXI RANK DROP OFF AND RETURN BACK TO N4 PROCEED STRAIGHT ON N4 DROP OFF AT KAPMADEN RAXI RANK BACK TO N4 PROCEED STRAIGHT TO MALELANE TAXI RANK DROP OFFT PROCEED STRAIGHT ON N4 TURN RIGHT INTO CHAPPIES RIVER ROAD TURN LEFT INTO TONGA(RESIDENTIAL AREA) PROCEED TO NAAS IN KOMATIPOORT TAXI RANK DROP OFF AND LOAD RETURN BACK SAME ROUTE TO GERMISTON TAXI RANK.
- 7.1.1.3. GERMISTON MAIN TAXI RANK (Origin), Thulamahashe (Bushbuckridge Rural) (Destination) -GPEMM(BTS)0205(1001MM1209BH10258496)FROM GERMISTON TAXI RANK LOAD PROCEED STRAIGHT AND TURN LEFT INTO RAILWAY STREEET, TURN LEFT INTO LINTON JONES STREET PROCEED STRAIGHT TURN LEFT INTO MAIN REEF ROAD, TURN LEFT INTO MAIN ROAD TURN RIGHT INTO JET PARK STREET OFF RAMP LEFT TO JOIN N12 EAST MOTOR HIGHWAY PROCEED AND JOIN N4, PROCEED AND JOIN R40, PASS WHITE RIVER, PASS HAZYVIEW, PASS MKHUHLU, PROCEED AND PASS OAKLEY, CUNNINGMORE "A", CUNNINGMORE "B", XIMHUNGWE POST OFFICE PROCEED TO CROGUETLAWN LOCATION PROCEED ANGINCOURT, MP STREAM, QHITHANI, PROCEED TO WISANI SCHOOL, PROCEED TO TWALA CROSSING PROCEED/PASS MAPHATI AND ERIC TURN LEFT INTO ROLLE ROAD PASS ERIC PROCEED STRAIGHT TO THULAMAHASHE TAXI RANK, DROP OFF AND LOAD AND RETURN SAME ROUTE TO GERMISTON TAXI RANK.

# 7.1.1.4. GERMISTON MAIN TAXI RANK (Origin), Malelane (Malelane) (Destination) -

GPEMM(BTS)0206(1001MM1207B110270039)FROM GERMISTON TAXI RANK LOAD PROCEED STRAIGHT AND TURN LEFT INTO RAILWAY STREEET, TURN LEFT INTO LINTON JONES STREET, PROCEED STRAIGHT TURN LEFT INTO MAIN REEF ROAD, TURN LEFT INTO MAIN ROAD TURN RIGHT INTO JET PARK STRRET OFF RAMP LEFT ONTO N12 MOTOR HIGHWAY PROCEED AND JOIN N4, OFF RAMP INTO BLACKHILL ROAD TURN RIGHT INTO BLACKHILL STREET PROCEED STRAIGHT AND DROP OFF AT WITBANK TAXI RANK BACK ON THE SAME ROUTE TO N4 PROCEED STRAIGHT TURN RIGHT INTO OLD WITBANK ROAD (544) AT THE FOURWAYS STOP TURN RIGHTT INTO VORTREKKER STREET PROCEED STRAIGHT AND DROP OFF IN MIDDLEBURG TAXI RANK. PROCEED STRAIGHT ON VOORTREKKER STREET AND JOIN N4, PASS WONDERFONTEIN, OFF RAMP LEFT INTO R33 INTO BELFAST TAXI RNK DROP OFF, RETURN THE SAME ROUTE TO N4 PASS MACHODODORP, PASS WATERBOVEN, PASS NGODWANA, PROCEED STRAIGHT AND TURN LEFT INTO OLD PRETORIA ROAD PROCEED STRAIGHT INTO ANDREW ROAD DROP OFF AT NELSPRUIT TAXI RANK PROCEED TO MALELANE TAXI RANK DROP OFF AND LOAD AND RETURN BACK SAME ROUTE TO GERMISTON TAXI RANK.

7.2.) Current List of Routes

#### 7.2.1.) Long distance service

- 7.2.1.1. GERMISTON MAIN TAXI RANK (Origin), BUSHBUCK RIDGE TELKOM TAXI RANK\* (Destination) -GPEMM(BTS)0201(1001MM1001WY10056298)FROM GERMISTON TAXI RANK LOAD PROCEED STRAIGHT AND TURN LEFT INTO RAILWAY STREET, TURN LEFT INTO LINTON JONES STREET PROCEED STRAIGHT AND TURN LEFT INTO WITDEEP STREET, PROCEED STRAIGHT TURN LEFT INTO MAIN REEF ROAD, TURN LEFT INTO MAIN ROAD TURN RIGHT INTO JET PARK STREET OFF RAMP LEFT ONTO N12 MOTOR HIGHWAY PROCEED AND JOIN N4, OFF RAMP INTO BLACKHILL ROAD TURN RIGHT INTO BLACKHILL STREET PROCEED STRAIGHT AND DROP OFF AT WITBANK TAXI RANK BACK ON THE SAME ROUTE TO N4 PROCEED STRAIGHT TURN RIGHT INTO OLD WITBANK ROAD (R544)AT THE FOURWAYS STOP TURN RIGHT INTO VOORTREKKER STREET PROCEED STRAIGHT AND DROP OFF IN MIDDLEBURG TAXI RANK. PROCEED STRAIGHT ON VOORTREKKER STREET AND JOIN N4, PASS WONDERFONTEIN, OFF RAMP LEFT INTO R33 INTO BELFAST TAXI RANK DROP OFF, RETURN THE SAME ROUTE TO N4 PASS MACHODODORP, PASS WATERBOVEN, PASS NGODWANA, PROCEED STRAIGHT AND TURN LEFT INTO OLD PRETORIA ROAD PROCEED STRAIGHT INTO ANDREW ROAD DROP OFF AND LOAD AT NELSPRUIT TAXI RANK BACK TO R40 AND TURN RIGHT AND JOIN R40 TO WHITE RIVER TAXI RANK DRO OFF JOIN R40 OR R538 DROP OFF AT HAZYVIEW TAXI RANK TURN RIGHT INTO SKUKUZA TAXI RANK DROP OFF AT MKUHLU TAXI RANK RETURN BACK TO R40 PROCEED STRAIGHT TO BUSHBUCK RIDGE TELKOM TAXI RANK PROCEED STRAIGHT ON R40 TO ACKONHOEK RAILWAY STATION DROP OFF AND RETURN TO BUSHBUCKRIDGE TAXI RANK AND RETRN BACK SAME ROUTE DROP OFF AT THE FOLLOWING PLACES, OFF RAMP AT R42 TO DELMAS TAXI RANK BACK SAME ROUTE. TO N12 OFF RAMP ON LEFT AT R555 PROCEED STRAIGHT TO WELGEDACHT ROAD PROCEED AND TURN LEFT INTO 1ST AVENUE TURN RIGHT INTO 1ST AVENJE DROP OFF AT SPRINGS TAXI RANK PROCEED WITH 1ST AVENUE TURN LEFT INTO 4TH AVENUE TURN RIGHT INTO PAUL KRUGER ROAD (R51) PROCEED STRAIGHT AND TURN RIGHT INTO KINGSWAY STREET TURN LEFT INTO HEALD STREET TO ISLAND STREET DROP OFF AT DAVEYTON TAXI RANK RETURN BACK SAME TO JOIN R12 OFF RAMP AT SNAKE ROAD TURN LEFT AT SNAKE ROAD TURN RIGHT INTO NEW MODDER ROAD TURN RIGHT INTO MAIN REEF ROAD PROCEED STRAIGHT INTO AMPTHILL ROAD TURN LEFT INTO VOORTREKKER STREET TURN RIGHT TO HARPER ROAD DROP OFF AT BENONI TAXI RANK PROCEED AT HARPER ROAD TURN RIGHT INTO HARRISON ROAD TURN LEFT INTO AMPTHILL ROAD PROCEED STRAIGHT INTO MAIN REEF ROAD TURN LEFT INTO COMMISIONER STREET PROCEED STREET INTO LEEUWPOORT ROAD DROP OFF AT BOKSBURG TAXI RANK NEXT TO THE POST OFFICE, RETURN ROUTE FROM BOKSBURG TURN RIGHT INTO RONDEBULT ROAD PROCEED STRAIGHT INTO (M46) AND JOIN COMMISSIONER STREET PROCEED STRAIGHT INTO LOWER BOKSBURG ROAD INTO LINTON JONES ROAD TURN RIGHT INTO RAILWAY STREET INTO GERMISTON TAXI RANK.
- 7.2.1.2. GERMISTON MAIN TAXI RANK (Origin), NAAS(KOMATIPOORT) TAXI RANK\* (Destination) -

GPEMM(BTS)0202(1001MM1001WZ10056299)FROM GERMISTON TAXI RANK LOAD PROCEED STRAIGHT AND TURN LEFT INTO RAILWAY STREET, TURN LEFT INTO LINTON JONES STREET PROCEED STRAIGHT AND TURN LEFT INTO WITDEEP STREET, PROCEED STRAIGHT TURN LEFT INTO MAIN REEF ROAD, TURN RIGHT INTO MAIN ROAD TURN RIGHT INTO JET PARK STREET OFF RAMP LEFT ONTO N12 MOTOR HIGHWAY PROCEED AND JOIN N4, OFF RAMP INTO BLACKHILL ROAD TURN RIGHT INTO BLACKHILL STREET PROCEED STRAIGHT AND DROP OFF AT WITBANK TAXI RANK BACK ON THE SAME ROUTE TO N4 PROCEED STRAIGHT AND TURN RIGHT INTO OLD WITBANK ROAD (R544)THE FOURWAYS STOP TURN RIGHT INTO VOORTREKKER STREET PROCEED STRAIGHT AND DROP OFF IN MIDDLEBURG TAXI RANK. PROCEED STRAIGHT ON VOORTREKKER STREET AND JOIN N4, PASS WONDERFONTEIN, OFF RAMP LEFT INTO BELFAST TAXI RANK DROP OFF, RETURN THE SAME ROUTE TO N4 PASS MACHODODORP, WATERBOVEN , PASS NGODWANA PROCEED STRAIGHT AND TURN LEFT INTO OLD PRETORIA ROAD PROCEED STRAIGHT INTO ANDREW ROAD PROCEED STRAIGHT INTO NELSPRUIT TAXI RANK DROP OFF AND RETURN BACK TO N4 PROCEED STRAIGHT ON N4 DROP OFF AT KAPMADEN RAXI RANK BACK TO N4 PROCEED STRAIGHT TO MALELANE TAXI RANK DROP OFFT PROCEED STRAIGHT ON N4 TURN RIGHT INTO CHAPPIES RIVER ROAD TURN LEFT INTO TONGA(RESIDENTIAL AREA) PROCEED TO NAAS IN KOMATIPOORT TAXI RANK DROP OFF AND LOAD RETURN BACK SAME ROUTE TO GERMISTON TAXI RANK.

5) 1 x 15 (Seating)

3) 33 JAMES STREET, WELGEDACHT, SPRINGS, 1559

Springs Long Distance Taxi Association

Gazette Number: EKU-AMEND24 (04 Sep 2018)

1) AOGPGP0125117 2) IA SAMBO 6706045551088

0

- 4) LGPGP0136574 Amendment of Route
- 6)
- 7.1.) Proposed List of Routes
- 7.1.1.) Minibus taxi-type service
- 7.1.1.1. SPRINGS MAIN TAXI RANK (Origin), Witbank (Witbank) (Destination) -GPEMM(SLDTA)2108(1001OG8203FF10124035)FROM SPRINGS MAIN TAXI RANK LOAD, TURN LEFT INTO FIRST STREET, TURN RIGHT TO FIRST AVENUE, TURN LEFT INTO BOKSBURG ROAD, TURN RIGHT INTO WELGEDAGT ROAD (R555,)TURN RIGHT INTO STOFBERG ROAD, PROCEED STRAIGHT AND PASS THE FOLLOWING TOWNS : PERSIDA, ELOFF, DELMAS, OGIES DROP OFF, BLACKHILL DROP OFF, PROCEED STRAIGHT AND JOIN EADIE STREET, TURN LEFT INTO BURGER STREET, TURN RIGHT INTO ROGER STREET, TURN RIGHT INTO WITBANK TAXI RANK AND RETURN BACK SAME ROUTE TO SPRINGS MAIN TAXI RANK .
- 7.1.1.2. SPRINGS MAIN TAXI RANK (Origin), Witbank (Witbank) (Destination) -GPEMM(SLDTA)2108A1(1001OG8203FF10124036)FROM SPRINGS MAIN TAXI RANK LOAD, TURN LEFT INTO FIRST STREET, TURN RIGHT TO FIRST AVENUE, TURN RIGHT INTO 3RD AVENUE, PROCEED STRAIGHT INTO WELGEDACHT ROAD R555, TURN RIGHT INTO WITBANK ROAD N12, TURN LEFT INTO OGIES/BALMORAL OFF RAMP R545 DROP OFF, TURN RIGHT INTO VULINDLELA TAXI RANK AT PHOLA DROP OFF, RETURN BACK TO WITBANK N12, PROCEED STRAIGHT INTO BLACKHILL ROAD, TURN RIGHT INTO BLACKHILL R555, TURN RIGHT INTO STOFBERG ROAD, PROCEED STRAIGHT AND PASS THE FOLLOWING TOWNS :PERSIDA, ELOFF, DELMAS, OGIES DROP OFF, BLACKHILL DROP OFF, PROCEED STRAIGHT AND JOIN EADIE STREET, TURN LEFT INTO BURGER STREET, TURN RIGHT INTO ROGER STREET, TURN RIGHT INTO WITBANK TAXI RANK AND RETURN BACK SAME ROUTE TO SPRINGS MAIN TAXI RANK .
- 7.1.1.3. SPRINGS MAIN TAXI RANK (Origin), Bushbuckridge (Bushbuckridge Rural) (Destination) -GPEMM(SLDTA)2109(1001OG820AMP10124037)FROM SPRINGS MAIN TAXI RANK LOAD,TURN LEFT INTO FIRST STREET,TURN RIGHT TO FIRST AVENUE,TURN LEFT INTO BOKSBURG ROAD,TURN RIGHT INTO WELGEDAGT ROAD (R555,)TURN RIGHT INTO WITBANK N12,PROCEED AND PASS MIDDELBURG TOLL PLAZA,PROCEED STRAIGHT INTO BELFAST,MACHADODORP PLAZA N4,TURN LEFT INTO HARDEKOOL STREET,PROCEED STRAIGHT AND JOIN OLD PRETRORIA ROAD,TURN LEFT INTO DAN PIENAAR ROAD R40,PROCEED STRAIGHT TO WHITE RIVER ROAD,PROCEED STRAIGHT AND JOIN KRUGER PARK ROAD,TURN LEFT INTO KLEINHANS STREET,TURN RIGHT INTO HAZYVIEW ROAD R538,PROCEED STRAIGHT INTO WHITE RIVER ENT. MAIN ROAD,PROCEED STRAIGHT INTO BOKSBOKRAND R40,TURN LEFT INTO BUSHBUCKRIDGE TAXI RANK DROP OFF AND LOAD AND RETURN BACK SAME TO SPRINGS MAIN TAXI RANK.
- 7.1.1.4. SPRINGS MAIN TAXI RANK (Origin), Delmas (Delmas) (Destination) -GPEMM(SLDTA)2111(1001OG8205RT10124040)FROM SPRINGS TAXI RANK LOAD, TURN LEFT INTO FIRST STREET, TURN RIGHT INTO FIRST AVENUE, TURN LEFT INTO BOKSBURG ROAD, AND TURN RIGHT INTO WELGEDACHT R555, TURN RIGHT INTO STOFBERG ROAD, PROCEED STRAIGHT AND JOIN WITBANK ROAD, PROCEED STRAIGHT INTO PERSIDA DROP OFF AND LOAD, PROCEED STRAIGHT INTO SANDRA DROP OFF AND LOAD, PROCED STRAIGHT INTO ELOFF DROP OFF AND LOAD, PROCEED STRAIGHT INTO DELMAS, PROCEED STRAIGHT INTO SAREL CILLIERS STREET DROP OFF AND LOAD ALONG THE ROUTE, INTO DELMAS TAXI RANK DROP OFF AND LOAD AND RETURN BACK SAME ROUTE TO SPRINGS MAIN TAXI RANK.
- 7.1.1.5. SPRINGS MAIN TAXI RANK (Origin), Pongola Taxi Rank (Destination) -GPEMM(SLDTA)2112(1001OG20019F10124042)FROM SPRINGS MAIN TAXI RANK LOAD, TURN LEFT INTO FIRST STREET, TURN RIGHT INTO FIRST AVENUE, PROCEED STRAIGHT INTO ERMELO ROAD R29, PROCEED STRAIGHT AND PASS THE FOLLOWING TOWNS: DEVON, LEANDRA, PROCEED STRAIGHT INTO NODA STREET, PROCEED STRAIGHT AND JOIN N17, PROCEED STRAIGHT AND PASS KINROSS, PROCEED STRAIGHT INTO VOORTREKKER STREET, PROCEED STRAIGHT INTO MAIN ROAD, PROCEED STRAIGHT AND JOIN RASOL MALEK, PROCEED STRAIGHT AND PASS TRICHARD WITH VOORTREKKER, PROCEED STRAIGHT INTO VISSER STREET, PROCEED STRAIGHT BACK TO N17, TURN RIGHT INTO EEUFEES STREET IN BETHAL, TURN LEFT INTO CLECO STREET, TURN RIGHT INTO CLECO STREET, TURN RIGHT INTO SCHEEPERS STREET, PROCEED STRAIGHT WITH N17 ERMELO, PROCEED STRAIGHT INTO N2, TURN RIGHT INTO INDUSTRIA ROAD, TURN LEFT INTO BORDER STREET, TURN LEFT INTO VOORTREKKER ROAD, PROCEED STRAIGHT AND JOIN N2 PONGOLA ROAD, TURN LEFT INTO NAUDE STREET, TURN LEFT INTO PONGOLA TAXI RANK DROP OFF AND LOAD AND RETURN SAME ROUTE TO SPRINGS MAIN TAXI RANK.
- 7.1.1.6. SPRINGS MAIN TAXI RANK (Origin), Burgersfort Taxi Rank (Destination) -GPEMM(SLDTA)2113(1001OG5000ZA10124043)FROM SPRINGS TAXI RANK LOAD, TURN LEFT INTO FIRST STREET, TURN RIGHT INTO FIRST AVENUE, TURN LEFT INTO BOKSBURG ROAD, AND TURN RIGHT INTO WELGEDACHT R555, TURN RIGHT INTO STOFBERG ROAD, PROCEED STRAIGHT AND JOIN WITBANK

13

ROAD, PROCEED STRAIGHT INTO PERSIDA DROP OFF AND LOAD, PROCEED STRAIGHT INTO SANDRA, PROCEED STRAIGHT INTO GELUK ROAD, PROCEED STRAIGHT INTO BAPSFONTEIN ROAD/PRETORIA ROAD R50, TURN RIGHT INTO WITBANK N12, PROCEED STRAIGHT AND TURN LEFT INTO VAN DYKSDRIFT/ MIDDELBERG R575, TURN RIGHT INTO CHURCH STREET N11, PROCEED STRAIGHT AND TURN RIGHT INTO VAN RIEBEECK STREET, TURN LEFT INTO MEYER STREET, PROCEED STRAIGHT AND JOIN STOFBERG R555, PROCEED STRAIGHT AND PASS BLINK WATER, TURN RIGHT INTO ROSENEKAL DROP OFF, PROCEED STRAIGHT INTO STEEL POORT DROP OFF, TURN RIGHT INTO DIRKWINTERBATCH ROAD R555/37, TURN LEFT NTO LIONVILLE ROAD, TURN RIGHT INTO BURGERSFORTH TAXI RANK DROP OFF AND LOAD AND RETURN BACK SAME ROUTE TO SPRINGS TAXI RANK.

- 7.1.1.7. SPRINGS MAIN TAXI RANK (Origin), Jane Furse Taxi rank(Ngwaritsi) (Destination) -GPEMM(SLDTA)2114(1001OG5000ZM10124044)FROM SPRINGS TAXI RANK LOAD,TURN LEFT INTO FIRST STREET,TURN RIGHT INTO FIRST AVENUE,TURN LEFT INTO BOKSBURG ROAD, AND TURN RIGHT INTO WELGEDACHT R555,TURN RIGHT INTO STOFBERG ROAD,PROCEED STRAIGHT AND JOIN WITBANK ROAD N12,OFF RAMP,AND TURN LEFT INTO BRONKHORSTPRUIT ROAD R42,TURN RIGHT INTO GROBLERSDAL ROAD R25,PROCEED STRAIGHT INTO THE FOLLOWING TOWNS: VERINA DROP OFF,PROCEED STRAIGHT INTO DENNILTON DROP OFF,TURN RIGHT INTO GLOBLERSDAL ROAD R33,PROCEED STRAIGHT INTO GLOBLERSDAL TAXI RANK DROP OFF AND LOAD,PROCEED STRAIGHT INTO MOTETEMA ROAD D1547,PROCEED STRAIGHT INTO TAFELKOP DROP OFF,ELUCAU DROP OFF AND LOAD,SEPHAKU MONSTERLOOS DROP OFF AND LOAD,VLEISCHBOOM DROP OFF AND LOAD,NEBO DROP OFF AND LOAD ,POKWANE DROP OFF ANDLOAD,GLENCOWIE,PROCEED STRAIGHT AND TURN RIGHT INTO LEBOWAKGOMO ROAD, INTO JANE FURSE TAXI RANK DROP OFF AND LOAD AND RETURN BACK SAME ROUTE TO SPRINGS TAXI RANK.
- 7.1.1.8. SPRINGS MAIN TAXI RANK (Origin), Pietersburg Central (Pietersburg) (Destination) -GPEMM(SLDTA)2115(10010G52090G10124045)FROM SPRINGS TAXI RANK LOAD,TURN LEFT INTO FIRST STREET,TURN RIGHT INTO FIRST AVENUE,TURN LEFT INTO BOKSBURG ROAD,PROCEED STRAIGHT INTO FOURTH AVENUE,TURN RIGHT INTO PAUL KRUGER ROA,PROCEED STRAIGHT INTO PETIT R51 BAPSFONTEIN ROAD R25,PROCEED STRAIGHT INTO BRONKHORSTPRUIT,TURN LEFT INTO IKANDUSTRIA /CULLINAN ROAD R513/R568,PROCEED STRAIGHT AND JOIN LIBANGENI ROAD,TURN RIGHT INTO SIYABUSWA/MARBLEHALL R573,TURN LEFT INTO ROADTAN ROAD N11,TURN RIGHT INTO IMMERPAN ZEBEDIELA ROAD DROP OFF ALONG THE ROUTE,PROCEED STRAIGHT INTO LEBOWAKGOMO ROAD DROP OFF ALONG THE ROUTE,TURN RIGHT INTO POLOKWANE ROAD R101,PROCEED STRAIGHT AND JOIN N1,PROCEED STRAIGHT INTO SMUTS STREET,PROCEED STRAIGHT INTO GROBLER STREET,TURN LEFT INTO DAHL STREET,TURN RIGHT INTO PRIME SUPERMARKET TAXI RANK DROP OFF AND LOAD AND RETURN BACK SAME ROUTE TO SPRINGS MAIN TAXI RANK.
- 7.1.1.9. SPRINGS MAIN TAXI RANK (Origin), Pietersburg Central (Pietersburg) (Destination) -GPEMM(SLDTA)2115A1(1001OG52090G10124047)FROM SPRINGS TAXI RANK LOAD, TURN LEFT INTO FIRST STREET, TURN RIGHT INTO FIRST AVENUE, TURN LEFT INTO BOKSBURG ROAD, PROCEED STRAIGHT INTO FOURTH AVENUE, TURN RIGHT INTO PAUL KRUGER ROA, PROCEED STRAIGHT INTO PETIT R51, TURN LEFT INTO SPRINGS ROAD, TURN RIGHT INTO PRETORIA ROAD M44, TURN LEFT INTO BIRCH STREET M32, PROCEED STRAIGHT AND JOIN ELM ROAD, PROCEED AND JOIN THIRD AVENUE BRADEL, TURN RIGHT INTO HIGHT ROAD, M57/23, TURN RIGHT INTO PRETORIA ROAD R21, PROCEED STRAIGHT AND JOIN DANI JOUBERT N1, PROCEED INTO PHUMLANI PLAZA, PROCEED STRAIGHT INTO CAROUSEL PLAZA, PROPCEED STRAIGHT INTO KRANSKOP NYL PLAZA, PROCEED STRAIGHT INTO SMUTS STREET, PROCEED STRAIGHT INTO GROBLER STREET, TURN LEFT INTO DAHL STREET, TURN RIGHT INTO PRIME SUPERMARKET TAXI RANK DROP OFF AND LOAD AND RETURN BACK SAME ROUTE TO SPRINGS MAIN TAXI RANK.
- 7.1.1.1 SPRINGS MAIN TAXI RANK (Origin), Kwamhlanga (Kwamahlanga) (Destination) -GPEMM(SLDTA)2117(1001OG8201D610124180)FROM SPRINGS TAXI RANK LOAD,TURN LEFT INTO FIRST STREET,TURN RIGHT INTO FIRST AVENUE,TURN LEFT INTO BOKSBURG ROAD, AND TURN RIGHT INTO WELGEDACHT R555 ,TURN RIGHT INTO STOFBERG ROAD,PROCEED STRAIGHT AND JOIN WITBANK ROAD,PROCEED STRAIGHT INTO PERSIDA DROP OFF AND LOAD,PROCEED STRAIGHT INTO SANDRA DROP OFF AND LOAD,PROCED STRAIGHT INTO ELOFF DROP OFF AND LOAD,PROCEED STRAIGHT INTO DELMAS, PROCEED STRAIGHT INTO SAREL CILLIERS STREET,TURN LEFT INTO VAN DER WALT STREET,PROPCEED STRAIGHT AND JOIN BRONKHORSTPRUIT ROAD R42,TURN RIGHT INTO BRONKHORSTPRUIT ROAD R25,TURN LEFT NTO DE LAEY STREET,TURN RIGHT INTO LANHAM STREET,TURN RIGHT INTO BRONKHORSTPRUIT TAXI RANK DROP OFF,PROCEED STRAIGHT INTO EKNGAL DROP OFF,PROCEED STRAIGHT INTO KWA MHLANGA TAXI RANK DROP OFF AND LOAD AND RETURN BACK SAME ROUTE TO SPRINGS TAXI RANK.
- 7.1.1.1 SPRINGS MAIN TAXI RANK (Origin), Marble Hall (Marblehall) (Destination) -GPEMM(SLDTA)2121(1001OG5201N610124275)FROM SPRINGS TAXI RANK LOAD, TURN LEFT INTO FIRST

STREET, TURN RIGHT INTO FIRST AVENUE, TURN LEFT INTO BOKSBURG ROAD, AND TURN RIGHT INTO WELGEDACHT R555, TURN RIGHT INTO STOFBERG ROAD, PROCEED STRAIGHT AND JOIN WITBANK ROAD N12, OFF RAMP, AND TURN LEFT INTO BRONKHORSTPRUIT ROAD R42, TURN RIGHT INTO GROBLERSDAL ROAD R25, PROCEED STRAIGHT INTO THE FOLLOWING TOWNS: VERINA DROP OFF, PROCEED STRAIGHT INTO DENNILTON DROP OFF, TURN LEFT INTO MARBLE HALL R33, AT T-JUNCTION PROCEED STRAIGHT AND TURN RIGHT INTO MARBLE HALL TAXI RANK DROP OFF AND LOAD AND RETURNBACK SAME ROUTE TO SPRINGS MAIN TAXI RANK.

- 7.1.1.1 SPRINGS MAIN TAXI RANK (Origin), Nelspruit (Nelspruit) (Destination) -GPEMM(SLDTA)2124(1001OG8207RO10124575)FROM SPRINGS MAIN TAXI RANK LOAD, TURN LEFT INTO FIRST STREET, TURN RIGHT TO FIRST AVENUE, TURN LEFT INTO BOKSBURG ROAD, TURN RIGHT INTO WELGEDAGT ROAD (R555,)TURN RIGHT INTO WITBANK N12,PROCEED AND PASS MIDDELBURG TOLL PLAZA,PROCEED STRAIGHT INTO BELFAST,MACHADODORP PLAZA N4,TURN LEFT INTO HARDEKOOL STREET,PROCEED STRAIGHT AND JOIN OLD PRETORIA ROAD,PROCEED STRAIGHT AND JOIN ANDREW STREET INTO NELSPRUIT TAXI RANK DROP OFF AND LOAD AND RETURN BACK SAME ROUTE TO SPRINGS MAIN TAXI RANK.
- 7.1.1.1 SPRINGS MAIN TAXI RANK (Origin), Ermelo (Ermelo) (Destination) -GPEMM(SLDTA)2125(10010G82026010124576)FROM SPRINGS MAIN TAXI RANK LOAD, TURN LEFT INTO FIRST STREET, TURN RIGHT INTO FIRST AVENUE, PROCEED STRAIGHT INTO ERMELO ROAD R29, PROCEED STRAIGHT AND PASS THE FOLLOWING TOWNS: DEVON, LEANDRA, PROCEED STRAIGHT INTO NODA STREET, PROCEED STRAIGHT AND JOIN N17, PROCEED STRAIGHT AND PASS KINROSS, PROCEED STRAIGHT INTO VOORTREKKER STREET, PROCEED STRAIGHT INTO MAIN ROAD, PROCEED STRAIGHT AND JOIN RASOL MALEK, PROCEED STRAIGHT AND PASS TRICHARD WITH VOORTREKKER, PROCEED STRAIGHT INTO VISSER STREET, PROCEED STRAIGHT BACK TO N17, TURN RIGHT INTO EEUFEES STREET IN BETHAL, TURN LEFT INTO CLECO STREET, TURN RIGHT INTO CLECO STREET, TURN RIGHT INTO SCHEEPERS STREET, PROCEED STRAIGHT WITH N17 ERMELO, TURN LEFT INTO OOSTHUIZEN STREET, TURN RIGHT INTO ENNIS STREET INTO ERMELO TAXI RANK DROP OFF AND LOAD AND RETURN BACK SAME ROUTE TO SPRINGS MAIN TAXI RANK.
- 7.1.1.1 SPRINGS MAIN TAXI RANK (Origin), Piet Retief (Piet Retief) (Destination) -GPEMM(SLDTA)2126(1001OG8201I410124577)FROM SPRINGS MAIN TAXI RANK LOAD, TURN LEFT INTO FIRST STREET, TURN RIGHT INTO FIRST AVENUE, PROCEED STRAIGHT INTO ERMELO ROAD R29, PROCEED STRAIGHT AND PASS THE FOLLOWING TOWNS: DEVON, LEANDRA, PROCEED STRAIGHT INTO NODA STREET, PROCEED STRAIGHT AND JOIN N17, PROCEED STRAIGHT AND PASS KINROSS, PROCEED STRAIGHT INTO VOORTREKKER STREET, PROCEED STRAIGHT INTO MAIN ROAD, PROCEED STRAIGHT AND JOIN RASOL MALEK, PROCEED STRAIGHT AND PASS TRICHARD WITH VOORTREKKER, PROCEED STRAIGHT INTO VISSER STREET, PROCEED STRAIGHT BACK TO N17, TURN RIGHT INTO EEUFEES STREET IN BETHAL, TURN LEFT INTO CLECO STREET, TURN RIGHT INTO CLECO STREET, TURN RIGHT INTO SCHEEPERS STREET, PROCEED STRAIGHT WITH N17 ERMELO, PROCEED STRAIGHT INTO JOUBERT STREET, TURN RIGHT INTO MURRAY STREET, TURN LEFT INTO TAUTE STREET, TURN RIGHT INTO KERK STREET, TURN LEFT INTO MURRAY STREET, PROCEED STRAIGHT INTO N2, PROCEED STRAIGHT INTO KERK STREET IN PIET RETIEF, TURN RIGHT INTO BRAND STREET TURN RIGHT INTO MARK STREET TURN RIGHT INTO PIET RETIEF TAXI RANK DROP OFF AND LOAD AND RETURN BACK SAME ROUTE TO SPRINGS MAIN TAXI RANK.
- 7.1.1.1 SPRINGS MAIN TAXI RANK (Origin), Piet Retief (Piet Retief) (Destination) -GPEMM(SLDTA)2126A1(1001OG8201I410124579)FROM SPRINGS MAIN TAXI RANK LOAD, TURN LEFT INTO FIRST STREET, TURN RIGHT INTO FIRST AVENUE, PROCEED STRAIGHT INTO ERMELO ROAD R29, PROCEED STRAIGHT AND PASS THE FOLLOWING TOWNS: DEVON, LEANDRA, PROCEED STRAIGHT INTO NODA STREET, PROCEED STRAIGHT AND JOIN N17, PROCEED STRAIGHT AND PASS KINROSS, PROCEED STRAIGHT INTO VOORTREKKER STREET, PROCEED STRAIGHT INTO MAIN ROAD, PROCEED STRAIGHT AND JOIN RASOL MALEK, PROCEED STRAIGHT AND PASS TRICHARD WITH VOORTREKKER, PROCEED STRAIGHT INTO VISSER STREET, PROCEED STRAIGHT BACK TO N17, TURN RIGHT INTO EEUFEES STREET IN BETHAL, TURN LEFT INTO CLECO STREET, TURN RIGHT INTO CLECO STREET, TURN RIGHT INTO SCHEEPERS STREET, PROCEED STRAIGHT WITH N17 ERMELO, PROCEED STRAIGHT INTO JOUBERT N STREET, TURN RIGHT INTO SLUITER STREET, TURN LEFT INTO WEGDEWOOD STREET, TU PROCEED STRAIGHT INTO KERK STREET IN PIET RETIEF, TURN RIGHT INTO BRAND STREET TURN RIGHT INTO MARK STREET TURN RIGHT INTO PIET RETIEF TAXI RANK DROP OFF AND LOAD AND RETURN BACK SAME ROUTE TO SPRINGS MAIN TAXI RANK.
- 7.1.1.1 SPRINGS MAIN TAXI RANK (Origin), Secunda Taxi Rank(Secunda) (Destination) -GPCOJ(SLDTA)2103(1001OG8000RL10124939)FROM SPRINGS MAIN TAXI RANK LOAD, TURN LEFT INTO FIRST STREET, TURN RIGHT INTO FIRST AVENUE, PROCEED AND JOIN 3RD STREET, TURN LEFT INTO ERMELO ROAD R29, PROCEED STRAIGHT AND TURN RIGHT INTO ANCHOR ROAD, TURN LEFT INTO N17, PROCEED STRAIGHT AND TURN RIGHT INTO STANDERTON ROAD R50, PROCEED STRAIGHT AND TURN LEFT INTO KINROSS MINE ROAD, TURN RIGHT INTO STANDERTON ROAD R546, PROCEED STRAIGHT AND RIGHT INTO EMBHALENHLE TAXI RANK DROP OFF AND LOAD AND RETURN BACK SAME ROUTE TO SPRINGS MAIN TAXI RANK.
- 7.1.1.1 SPRINGS MAIN TAXI RANK (Origin), Secunda Taxi Rank(Secunda) (Destination) -GPCJ(SLDTA)2103.A1(1001OG8000RL10124941)FROM SPRINGS MAIN TAXI RANK LOAD,TURN LEFT INTO FIRST

STREET, TURN RIGHT INTO FIRST AVENUE, PROCEED AND JOIN 3RD STREET, TURN L EFT INTO ERMELO ROAD R29, PROCEED STRAIGHT AND PASS DEVON, LESLEY, TURN RIGHT INTO R547 OLD STANDERTON ROAD, TURN LEFT INTO EVANDER R580, TURNLEFT INTO SECUNDA ROAD, TURN RIGHT INTO PAUL KRUGER ROAD, TURN LEFT INTO SECUNDA TAXI RANK DROP OFF AND LOAD AND RETURN BACK SAME ROUTE TO SPRINGS MAIN TAXI RANK.

7.1.1.1 SPRINGS MAIN TAXI RANK (Origin), Ladysmith (Ladysmith/Emnambithi) (Destination) -GPEMM(SLDTA)2118(10010G2202DH10124949)FROM SPRINGS TAXI RANK LOAD, TURN LEFT INTO FIRST STREET, TURN RIGHT INTO FIRST AVENUE, TURN RIGHT INTO ERMELO ROAD R29, TURN RIGHT INTO WIT ROAD M63, PROCEED STRAIGHT INTO NIGEL R51, PROCEED STRAIGHT AND JOIN HEIDELBURG ROAD R42, TURN LEFT INTO N3, OFF RAMP INTO BALFOUR R23, PASS GRYLINGSTAD, TURN LEFT INTO NELSON MANDELA DRIVE, PROCEED STRAIGHT AND JOIN VOLKRAST R23, PROCEED STRAIGHT INTO DAN PIENAAR, TURN LEFT INTO JOUBERT STREET, TURN RIGHT INTO LANGSNEK STREET, TURN LEFT INTO VOLKRAST TAXI RANK DROP OFF, TURN LEFT INTO ALLEN STREET, TURN RIGHT INTO KERKLAND STREET, TURN RIGHT INTO VOORTREKKER STREET, PROCEED STRAIGHT INTO NEW CASTLE ROAD N11./ R34, PROCEED STRAIGHT WITH VOORTREKKER STREET INTO NEW CASTLE TAXI RANK DROP OFF, PROCEED STRAIGHT WITH VOORTREKKER STREET, INTO KERKLAND STREET, TURN RIGHT INTO ALLEN STREET, PROCEED STRAIGHT INTO LADYSMITH ROAD N11, TURN LEFT INTO R68 DUNDEE ROAD, PROCEED STRAIGHT INTO KARREL LANDMAN OF DEFED STRAIGHT INTO R68 DUNDEE ROAD, PROCEED STRAIGHT INTO KARREL LANDMAN

STREET, PROCEED STRAIGHT INTO VICTORIA STREET, PROCEED STRAIGHT INTO DUNDEE MAIN TAXI RANK DROP OFF, TURN RIGHT INTO WILSON STREET, PROCEED STRAIGHT INTO GREYTOWN ROAD R33, PROCEED STRAIGHT INTO POMEROY STREET, TURN LEFT INTO POMEROY TAXI RANK DROP OFF, RETURN BACK TO POMEROY ROAD R33, PROCEED STRAIGHT INTO CHIEFS SKRAAL DROP OFF ALONG THE ROUTE, PROCEED STRAIGHT INTO NGIDI STORE DROP OFF, PROCEED STRAIGHT INTO TUGELA FERRY MAIN STREET, TURN LEFT INTO INKANYEZI CASH & CARRY COMPLEX, INTO TUGELA FERRY TAXI RANK DROP OFF AND LOAD AND RETURN BACK SAME ROUTE TO SPRINGS TAXI RANK.

- 7.1.1.1 SPRINGS MAIN TAXI RANK (Origin), Leandra/Leslie (Highveld East Rural) (Destination) -GPEMM(SLDTA)2119(1001OG8203DS10124951)FROM SPRINGS TAXI RANK LOAD,TURN LEFT INTO FIRST STREET,TURN RIGHT INTO FIRST AVENUE,TURN RIGHT INTO ERMELO ROAD R29,PROCEDD STRAIGHT INTO DEVON DROP OFF AND LOAD, TURN RIGHT INTO STANDERTON ROAD,R50,PROCEED STRAIGHT INTO LESLEY ,PROCEED STRAIGHT INTO LEBOHANG TAXI RANK DROP OFF AND LOAD AND RETURN BACK SAME ROUTE TO SPRINGS MAIN TAXI RANK.
- 7.1.1.2 SPRINGS MAIN TAXI RANK (Origin), Umtata Main Rank (Destination) -GPEMM(SLDTA)2203A2(1001OG30014B10170454)FROM SPRINGS MAIN TAXI RANK LOAD, TURN RIGHT INTO FIRST STREET, TURN RIGHT INTO MAIN REEF ROAD, TURN LEFT INTO PLANTATION ROAD, TURN RIGHT INTO WEST ROAD, TURN LEFT INTO THEMA ROAD, TURN RIGHT INTO JOB MASEKO ROAD, TURN LEF INTO 12TH ROAD, PROCEED STRAIGHT AND TURN RIGHT INTO GELUKSDAL ROAD, TURN LEFT INTO HEIDELBURG ROAD PROCEED STRAIGHT WITH N1, PASS KROONSTAD, VENTERSBURG, PARYS, PROCEED STRAIGHT INTO WYNBURG, PROCEED STRAIGHT INTO BLOEMFONTEIN TURN LEFT INTO N6, PROCEED STRAIGHT INTO RIEDERSBURG .PASS SMITHFIELD DROP OFF.ROUXVILLE DROP OFF.PROCEED STRAIGHT INTO ALIWAL NORTH DROP OFF, PROCEED STRAIGHT INTO JAMES TOWN DROP OFF, PROCEED STRAIGHT INTO QUEENSTOWN DROP OFF, PROCEED STRAIGHT AND TURN RIGHT INTO R61 COFIMVABA DROP OFF PROCEED STRAIGHT AND TURN RIGHT INTO TSOMO, PROCEED STRAIGHT INTO NQAMAKHWE DROP OFF .PROCEED STRAIGHT INTO BUTTERWORTH.PROCEED STRAIGHT AND TURN LEFT INTO IDUTYWA. PROCEED STRAIGHT AND JOIN NELSON MANDELA DRIVE, LEFT INTO YORK ROAD, INTO UMTATA EAGLES STREET TEMPORARY ALLOCATED TAXI RANK DROP OFF AND LOAD RETURN ROUTE: LOAD AT IDUTYWA, BUTTERWORTH, COFIMVABA AND RETURN BACK SAME ROUTE TO SPRINGS MAIN TAXI RANK.
- 7.1.1.2 SPRINGS MAIN TAXI RANK (Origin), Kwaggafontein (Thembisile Rural) (Destination) -GPEMM(STA)(SLDTA)2201(1001OG8200UG10170458)FROM SPRINGS MAIN TAXI RANK LOAD, TURN LEFT INTO FIRST STREET, TURN RIGHT TO FIRST AVENUE, TURN LEFT INTO SECOND STREET, TURN RIGHT WELGEDAGT ROAD (R555,)TURN RIGHT INTO N12 WITBANK, PROCEED STRAIGHT AND OFFRAMP INTO R25,BRONKHORSTPRUIT ROAD, DROP OFF ALONG THE ROUTE, PROCEED STRAIGHT AND TURN RIGHT INTO BAPSFONTEIN ROAD R25,PROCEED STRAIGHT AND TURN LEFT INTO CULLINAN ROAD, TURN RIGHT INTO ENKANDASTRIA ROAD R513,DROP OFF AT FOURWAY STOP AND ALONG THE ROUTE,PROCEED STRAIGHT INTO FOURWAY STOP DROP OFF, TURN RIGHT INTO MOLOTO ROAD DROP OFF, PROCEED STRAIGHT INTO KWAGAFONTEIN,TURN RIGHT INTO KWAGGA C, INTO KWAGAFONTEIN PLAZA TAXI RANK DROP OFF AND LOAD.

RETURN ROUTE: FROM RETURN BACK SAME ROUTE UNTIL WELGEDACHT ROAD, TURN LEFT INTO 3RD STREET, TURN RIGHT INTO FIRST AVENUE, TURN LEFT INTO FIRST STREET, INTO SPRINGS MAIN TAXI RANK.

7.1.1.2 SPRINGS MAIN TAXI RANK (Origin), Kwaggafontein (Thembisile Rural) (Destination) - GPEMM(STA) (SLDTA) 2201A1(1001OG8200UG10170460)FROM SPRINGS MAIN TAXI RANK LOAD,TURN LEFT INTO FIRST STREET,TURN RIGHT TO FIRST AVENUE,TURN LEFT INTO FOURTH AVENUE,TURN RIGHT INTO PAUL KRUGER

ROAD, PROCEED STRAIGHT AND JOIN PETITE ROAD R51,PROCEED STRAIGHT INTO BAPSFONTEIN R25,PROCEED STRAIGHT INTO BRONKHORSTSPRUIT,TURN LEFT INTO ENKANDASTRIA CULLINAN,PROCEED STRAIGHT INTO LIBA NGENI ROAD, TURN RIGHT INTO MOLOTO ROAD DROP OFF, PROCEED STRAIGHT INTO KWAGAFONTEIN,TURN RIGHT INTO KWAGGA C, INTO KWAGAFONTEIN PLAZA TAXI RANK DROP OFF AND LOAD.

RETURN ROUTE: FROM RETURN BACK SAME ROUTE UNTIL FOURTH AVENUE, PROCEED STRAIGHT AND JOIN BOKSBURG STREET, TURN RIGHT INTO 3RD STREET, TURN RIGHT INTO SECOND STREET, TURN RIGHT INTO FIRST STREET INTO SPRINGS MAIN TAXI RANK.

7.1.1.2 SPRINGS MAIN TAXI RANK (Origin), Umtata Main Rank (Destination) - GPEMM(STA) (SLDTA) 2203(1001OG30014B10170461)FROM SPRINGS MAIN TAXI RANK LOAD, TURN RIGHT INTO FIRST STREET, TURN RIGHT INTO MAIN REEF ROAD, TURN LEFT INTO PLANTATION ROAD, TURN RIGHT INTO WEST ROAD, TURN LEFT INTO THEMA ROAD, TURN RIGHT INTO JOB MASEKO ROAD, TURN LEF INTO 12TH ROAD, PROCEED STRAIGHT AND TURN RIGHT INTO GELUKSDAL ROAD, TURN LEFT INTO HEIDELBURG ROAD, TURN LEFT INTO N3, PROCEED STRAIGHT AND OFF RAMP INTO PIETERMARITZBURG, TURN RIGHT INTO ALBERT LUTHULI STREET, PROCEED STRAIGHT AND TURN LEFT INTO CHURCH STREET, PROCEED STRAIGHT AND TURN RIGHT INTO R56, PROCEED STRAIGHT INTO RICHMOND, PROCEED STRAIGHT AND PASS IXOPO, UMZIMKHULU DROP OFF, KOKSTAD DROP OFF, PROCEED STRAIGHT INTO N2, PROCEED STRAIGHT INTO PHAKADE DROP OFF, PROCEED STRAIGHT INTO BIZANA DROP OFF, PROCEED STRAIGHT INTO FLAGSTAFF DROP OFF ALONG THE ROUTE, PROCEED STRAIGHT INTO LUSIKISIKI DROP OFF, PROCEED STRAIGHT INTO MOUNT AYLIFF DROP OFF, PROCEED STRAIGHT AND JOIN N2, PROCEED STRAIGHT INTO MOUNT FRERE DROP OFF.PROCEED STRAIGHT INTO QUMBU DROP OFF ALONG THE ROUTE.PROCEED STRAIGHT AND TURN RIGHT INTO T21, INTO TSOLO TAXI RANK DROP OFF, TURN RIGHT INTO N2, PROCEED STRAIGHT INTO UMTATA, TURN RIGHT INTO MADEIRA STREET, TURN RIGHT INTO ELLIOT STREET, INTO UMTATA EAGLES STREET TEMPORARY ALLOCATED TAXI RANK(UMTATA) DROP OFF AND LOAD.

RETURN ROUTE: LOAD AT BIZANA, FLAGSTAFF, MATATIELE AND RETURN BACK SAME ROUTE TO SPRINGS MAIN TAXI RANK.

- 7.1.1.2 SPRINGS MAIN TAXI RANK (Origin), Umtata NU (King Sabata Dalindyebo Rural) (Destination) GPEMM(STA) (SLDTA) 2203A2(1001OG3202US10170464)FROM SPRINGS MAIN TAXI RANK LOAD, TURN RIGHT INTO FIRST STREET, TURN RIGHT INTO MAIN REEF ROAD, TURN LEFT INTO PLANTATION ROAD, TURN RIGHT INTO WEST ROAD, TURN LEFT INTO THEMA ROAD, TURN RIGHT INTO JOB MASEKO ROAD, TURN LEF INTO 12TH ROAD PROCEED STRAIGHT AND TURN RIGHT INTO GELUKSDAL ROAD TURN LEFT INTO HEIDELBURG ROAD PROCEED STRAIGHT WITH N1, PASS KROONSTAD, VENTERSBURG, PARYS, PROCEED STRAIGHT INTO WYNBURG, PROCEED STRAIGHT INTO BLOEMFONTEIN TURN LEFT INTO N6, PROCEED STRAIGHT INTO RIEDERSBURG , PASS SMITHFIELD DROP OFF, ROUXVILLE DROP OFF, PROCEED STRAIGHT INTO ALIWAL NORTH DROP OFF, PROCEED STRAIGHT INTO JAMES TOWN DROP OFF, PROCEED STRAIGHT INTO QUEENSTOWN DROP OFF, PROCEED STRAIGHT AND TURN RIGHT INTO R61 COFIMVABA DROP OFF PROCEED STRAIGHT AND TURN RIGHT INTO TSOMO. PROCEED STRAIGHT INTO NOAMAKHWE DROP OFF ,PROCEED STRAIGHT INTO BUTTERWORTH,PROCEED STRAIGHT AND TURN LEFT INTO IDUTYWA, PROCEED STRAIGHT AND JOIN NELSON MANDELA DRIVE, LEFT INTO YORK ROAD, INTO UMTATA EAGLES STREET TEMPORARY ALLOCATED TAXI RANK DROP OFF AND LOAD RETURN ROUTE: LOAD AT IDUTYWA, BUTTERWORTH, COFIMVABA AND RETURN BACK SAME ROUTE TO SPRINGS MAIN TAXI RANK.
- 7.1.1.2 SPRINGS MAIN TAXI RANK (Origin), Piet Retief (Piet Retief) (Destination) GPEMM(STA) (SLDTA) 2208(1001OG8201I410170465)FROM SPRINGS MAIN TAXI RANK LOAD, TURN LEFT INTO FIRST STREET, TURN RIGHT INTO FIRST AVENUE, PROCEED STRAIGHT INTO ERMELO ROAD R29, PROCEED STRAIGHT AND PASS THE FOLLOWING TOWNS: DEVON, PROCEED STRAIGHT INTO LEANDRA, PROCEED STRAIGHT INTO NAUDE STREET, PROCEED STRAIGHT AND JOIN N17, PROCEED STRAIGHT AND PASS KINROSS, PROCEED STRAIGHT INTO VOORTREKKER STREET, PROCEED STRAIGHT INTO MAIN ROAD, PROCEED STRAIGHT AND JOIN RASOL MALEK, PROCEED STRAIGHT AND PASS TRICHARD WITH VOORTREKKER, PROCEED STRAIGHT INTO VISSER STREET, PROCEED STRAIGHT BACK TO N17, TURN RIGHT INTO EEUFEES STREET IN BETHAL, TURN LEFT INTO CLECO STREET, TURN LEFT INTO SCHEEPERS STREET, PROCEED STRAIGHT WITH N17 ERMELO, PROCEED AND JOIN LOTHAIR ROAD R33 OFFLOAD, PROCEED TO FERNIE TAXI RANK OFFLOAD, PROCEED TO MAYFLOWER OFFLOAD, PROCEED TO DUNDONALD TAXI RANK OFFLOAD, PROCEED TO EXAMPLE TO SCHEED STANE ROUTE TO SPRINGS MAIN TAXI RANK.
- 7.1.1.2 SPRINGS MAIN TAXI RANK (Origin), Umtata NU (King Sabata Dalindyebo Rural) (Destination) -GPEMM(STA)2203A1(1001OG3202US10170468)FROM SPRINGS MAIN TAXI RANK LOAD,TURN RIGHT INTO FIRST STREET,TURN RIGHT INTO MAIN REEF ROAD, TURN LEFT INTO PLANTATION ROAD,TURN RIGHT INTO WEST ROAD,TURN LEFT INTO THEMA ROAD,TURN RIGHT INTO JOB MASEKO ROAD,TURN LEF INTO 12TH ROAD,PROCEED STRAIGHT AND TURN RIGHT INTO GELUKSDAL ROAD,TURN LEFT INTO HEIDELBURG ROAD,TURN LEFT INTO N3, PROCEED STRAIGHT AND PASS HEIDELBURG,VILLIERS,WARDEN ,HARRY SMITH,ESCOURT,MOOI RIVER ,HOWICK,OFF RAMP INTO R99, TURN RIGHT INTO BULWER R617 ,DROP OFF ,PROCEED STRAIGHT AND JOIN R617, PROCEED STRAIGHT INTO UNDERBERG,DROP OFF,PROCEED STRAIGHT INTO SWARTBERG DROP,PROCEED STRAIGHT INTO CEDARVILLE DROP OFF,PROCEED STRAIGHT

INTO MATATIELE DROP OFF, PROCEED STRAIGHT INTO N2, KOKSTAD DROP OFF, PROCEED STRAIGHT INTO N2, PROCEED STRAIGHT INTO PHAKADE R61, DROP OFF, PROCEED STRAIGHT INTO BIZANA DROP OFF, PROCEED STRAIGHT INTO FLAGSTAFF DROP OFF ALONG THE ROUTE, PROCEED STRAIGHT INTO LUSIKISIKI DROP OFF, PROCEED STRAIGHT INTO MOUNT AYLIFF DROP OFF, PROCEED STRAIGHT AND JOIN N2, PROCEED STRAIGHT INTO MOUNT FRERE DROP OFF, PROCEED STRAIGHT INTO QUMBU DROP OFF ALONG THE ROUTE, PROCEED STRAIGHT AND JOIN N2, PROCEED STRAIGHT AND TURN RIGHT INTO T21, INTO TSOLO TAXI RANK DROP OFF, TURN RIGHT INTO N2, PROCEED STRAIGHT INTO UMTATA, TURN RIGHT INTO MADEIRA STREET, TURN RIGHT INTO ELLIOT STREET, INTO EAGLES STREET TEMPORARY ALLOCATED TAXI RANK (UMTATA) DROP OFF AND LOAD.

RETURN ROUTE: LOAD AT MATATIELE AND RETURN BACK SAME ROUTE TO SPRINGS MAIN TAXI RANK.

7.1.1.2 SPRINGS MAIN TAXI RANK (Origin), Piet Retief (Piet Retief) (Destination) -

GPEMM(SLDTA)2126A2(1001OG8201I410172890)FROM SPRINGS MAIN TAXI RANK LOAD, TURN LEFT INTO FIRST STREET, TURN RIGHT INTO FIRST AVENUE, PROCEED STRAIGHT INTO ERMELO ROAD R29, PROCEED STRAIGHT AND PASS THE FOLLOWING TOWNS: DEVON, LEANDRA, PROCEED STRAIGHT INTO NODA STREET, PROCEED STRAIGHT AND JOIN N17, PROCEED STRAIGHT AND PASS KINROSS, PROCEED STRAIGHT INTO VOORTREKKER STREET PROCEED STRAIGHT INTO MAIN ROAD, PROCEED STRAIGHT AND JOIN RASOL MALEK, PROCEED STRAIGHT AND PASS TRICHARD WITH VOORTREKKER, PROCEED STRAIGHT INTO VISSER STREET, PROCEED STRAIGHT BACK TO N17, TURN RIGHT INTO EEUFEES STREET IN BETHAL, TURN LEFT INTO CLECO STREET, TURN RIGHT INTO CLECO STREET, TURN RIGHT INTO SCHEEPERS STREET, PROCEED STRAIGHT WITH N17 ERMELO, TURN LEFT INTO OOSTHUIZEN STREET, TURN RIGHT INTO ENNIS STREET, TURN LEFT INTO NAUDE, TURN LEFT INTO NAUDE STREET, TURN RIGHT INTO JOUBERT STREET, TURN LEFT INTO PIET RETIEF ROAD N12, TURN RIGHT INTO INDUSTRIA ROAD, TURN LEFT INTO BORDER STREET, TURN LEFT INTO VOORTREKKER ROAD, PROCEED STRAIGHT INTO PIET RETIEF ROAD N12, PROCEED STRAIGHT INTO KERK STREET, TURN LEFT INTO BRAND STREET, PROCEED STRAIGHT INTO MAHAMBA BORDER POST, PROCEED STRAIGHT AND JOIN MR 9, PROCEED STRAIGHT INTOI NHLANGANO HLATHIKHULU ROAD.TURN RIGHT INTO NHLANGANO ROAD MR11.TURN RIGHT INTO NHLANGANO TAXI RANK DROP OFF AND LOAD

RETURN ROUTE: A1 FROM N17 TURN WITS RIFLE DRIVE, TURN RIGHT INTO RUSSEL ROAD, PROCEED AND JOIN LAKE ROAD, PROCEED AND JOIN JOUBERT STREET, PROCEED AND JOIN PRESIDENT STREET, TURN RIGHT INTO GEORGE STREET, LEFT INTO VICTORIA ROAD, TURN RIGHT INTO OOSTHUIZEN ROAD, TURN LEFT INTO RAILWAY STREET, TURN RIGHT INTO GERMISTON TAXI RANK, OFFLOAD ONLY AND RETURN BACK TO SPRINGS TAXI RANK EMPTY. A2 FROM N17 OFFRAMP INTO WEMMER PAN ROAD, TURN LEFT INTO FENNEL ROAD, TURN RIGHT INTO ROSSETENVILLE ROAD, PROCEED AND JOIN VON WILLIGH STREET, TURN LEFT INTO PLAIN AND OFFLOAD AT CORNER PLAIN AND WANDERERS STREET AND RETURN BACK TO SPRINGS EMPTY.

- 7.2.) Current List of Routes
- 7.2.1.) Long distance service
- 7.2.1.1. SPRINGS MAIN TAXI RANK (Origin), HEIDELBERG MAIN TAXI RANK (Destination) -GPEMM(SLDTA)2101(1001OG1001OI10124022)FROM SPRINGS TAXI RANK LOAD, TURN RIGHT INTO FIRST STREET, TURN LEFT INTO FIFTH STREET, TURN RIGHT INTO THIRD STREET, PROCEED STRAIGHT AND JOIN NIGEL ROAD PROCEED STRAIGHT ANDJOIN NORTH STREET, PROCEED STRAIGHT AND JOIN SOUTH STREET DUNNOTAR M63 DROP OFF, PROCEED STRAIGHT INTO SPRINGS ROAD, PROCEED STRAIGHT AND JOIN HEIDELBERG ROAD R42, PROCEED STRAIGHT INTO JACOB STREET, TURN LEFT INTO VOORTREKKER STREET, TURN RIGHT INTO HEIDELBERG TAXI RANK DROP OFF AND LOAD.

RETURN ROUTE: RETURN BACK SAME ROUTE UNTIL SECOND STREET, TURN LEFT INTO SECOND AVENUE, TURN RIGHT INTO FIRST STREET, AND TURN LEFT INTO SPRINGS MAIN TAXI RANK.

- 7.2.1.2. SPRINGS MAIN TAXI RANK (Origin), JOHANNESBURG PARK CITY MAIN TAXI RANK (Destination) -GPEMM(SLDTA)2102(1001OG1001S010124023)FROM SPRINGS MAIN TAXI RANK LOAD, TURN RIGHT INTO FIRST STREET, TURN RIGHT INTO MAIN REEF ROAD, TURN LEFT INTO PLANTATION ROAD, TURN RIGHT INTO WEST ROAD R554, TURN LEFT INTO TONK METER ROAD, TURN RIGHT INTO N17, PROCEED STRAIGHT AND OFF RAMP INTO WEMMER PAN ROAD, TURN LEFT INTO FINNEL ROAD, TURN RIGHT INTO ROSSETTENVILLE ROAD, PROCEED STRAIGHT AND JOIN VON WILLIEGH, TURN RIGHT INTO KLEIN STREET, TURN LEFT INTO PLEIN STREET, TURN LEFT INTO PLEIN STREET, TURN RIGHT INTO RISSIK STREET, TURN RIGHT INTO DE VILLERS STREET, TURN LEFT INTO WANDERERS STREET, TURN LEFT INTO JOHANNESBURG PARK CITY TAXI RANK DROP OFF AND LOAD AND RETURN BACK SAME ROUTE TO SPRINGS.
- 7.2.1.3. SPRINGS MAIN TAXI RANK (Origin), JOHANNESBURG PARK CITY MAIN TAXI RANK (Destination) -GPEMM(SLDTA)2102A1(1001OG1001S010124024)FROM SPRINGS MAIN TAXI RANK LOAD,TURN RIGHT INTO FIRST STREET ,TURN RIGHT INTO MAIN REEF ROAD,TURN LEFT INTO PLANTATION ROAD,TURN RIGHT INTO

WEST ROAD R554,TURN LEFT INTO TONK METER ROAD,TURN RIGHT INTO N17,PROCEED STRAIGHT AND OFF RAMP INTO WEMMER PAN ROAD,TURN LEFT INTO FRINNEL ROAD,TURN RIGHT INTO ROSSETTENVILLE ROAD, PROCEED STRAIGHT AND JOIN VON WILLIEGH,TURN RIGHT INTO KLEIN STREET,TURN LEFT INTO PLEIN STREET,TURN LEFT INTO PLEIN STREET,TURN RIGHT INTO RISSIK STREET,TURN RIGHT INTO DE VILLERS STREET,TURN LEFT INTO WANDERERS STREET,TURN LEFT INTO JOHANNESBURG PARK CITY TAXI RANK DROP OFF AND LOAD AND RETURN BACK SAME ROUTE TO SPRINGS.

- 7.2.1.4. SPRINGS MAIN TAXI RANK (Origin), DAVEYTON MAIN TAXI RANK (Destination) -GPEMM(SLDTA)2104(1001OG1001K000124027)04 FROM SPRINGS MAIN TAXI RANK LOAD, TURN LEFT INTO FIRST STREET, TURN RIGHT TO FIRST AVENUE, TURN LEFT INTO FOURTH AVENUE, TURN RIGHT INTO PAUL KRUGER ROAD DROP OFF AND LOAD, PROCEED STRAIGHT INTO KINGSWAY AVENUE, TURN RIGHT INTO D.M. MTHIMUNYE STREET DROP OFF AND LOAD, TURN LEFT INTO HEALD STREET ,DROP OFF AND LOAD, TURN LEFT TO EISELEN STREET DROP OFF AND LOAD TURN LEFT INTO DAVEYTON TAXI RANK DROP OFF AND LOAD AND RETURN BACK SAME ROUTE TO SPRINGS MAIN TAXI RANK.
- 7.2.1.5. SPRINGS MAIN TAXI RANK (Origin), DAVEYTON MAIN TAXI RANK (Destination) -GPEMM(SLDTA)2104A1(1001OG1001K000124028)FROM SPRINGS MAIN TAXI RANK LOAD, TURN LEFT INTO FIRST STREET, TURN RIGHT TO FIRST AVENUE, TURN LEFT INTO FOURTH AVENUE, TURN RIGHT INTO PAUL KRUGER ROAD DROP OFF AND LOAD, PROCEED STRAIGHT INTO KINGSWAY AVENUE, TURN RIGHT INTO ORPIMENT AVENUE DROP OFF AND LOAD, PROCEED STRAIGHT JOIN CLOVERFIELD ROAD DROP OFF AND LOAD, PROCEED STRAIGHT INTO OUTENIQUA ROAD DROP OFF AND LOAD, PROCEED STRAIGHT INTO MODDER B ROAD DROP OFF AND LOAD, TURN RIGHT INTO KINGSWAY ROAD, TURN RIGHT INTO D.M. MTHIMUNYE STREET DROP OFF AND LOAD, TURN LEFT INTO HEALD STREET, DROP OFF AND LOAD, TURN LEFT TO EISELEN STREET DROP OFF AND LOAD TURN LEFT INTO DAVEYTON TAXI RANK DROP OFF AND LOAD AND RETURN BACK SAME ROUTE TO SPRINGS MAIN TAXI RANK.
- 7.2.1.6. SPRINGS MAIN TAXI RANK (Origin), BENONI STATION TAXI RANK (Destination) -GPEMM(SLDTA)2105(1001OG1000P100124029)FROM SPRINGS MAIN TAXI RANK LOAD, TURN LEFT INTO FIRST STREET, TURN RIGHT INTO FIRST AVENUE, TURN LEFT INTO FOURTH AVENUE, TURN RIGHT INTO PAUL KRUGER ROAD R29, TURN LEFT INTO MAIN REEF ROAD TURN LEFT INTO RANGE VIEW ROAD, TURN LEFT INTO HARPUR STREET, TURN LEFT INTO LIVERPOOL STREET, TURN RIGHT INTO LUTON STREET, INTO BENONI STATION TAXI RANK DROP OFF AND LOAD AND RETURN BACK SAME ROUTE TO SPRINGS MAIN TAXI RANK.
- 7.2.1.7. SPRINGS MAIN TAXI RANK (Origin), BRAKPAN STATION TAXI RANK (Destination) -GPEMM(SLDTA)2106(1001OG1001ZV00124030)FROM SPRINGS MAIN TAXI RANK LOAD, TURN RIGHT AT FIRST STREET, TURN RIGHT 5TH AVENUE,PROCEED STRAIGHT AND JOIN SOUTH MAIN REEF ROAD M46 DROP OFF AND LOAD,PROPCEED STRAIGHT AND JOIN OLYMPIA, TURN RIGHT INTO PRICE GEORGE STREET M45, TURN LEFT INTO THOMAS STREET, TURN RIGHT INTO TWEEDY STREET, PROCEED STRAIGHT AND JOIN STATION ROAD INTO BRAKPAN STATION TAXI RANK DROP OFF AND LOAD AND RETURN BACK SAME ROUTE TO SPRINGS MAIN TAXI RANK.
- 7.2.1.8. SPRINGS MAIN TAXI RANK (Origin), BRAKPAN STATION TAXI RANK (Destination) -GPEMM(SLDTA)2106A1(1001OG1001ZV00124031)FROM SPRINGS MAIN TAXI RANK LOAD, TURN RIGHT AT FIRST STREET, TURN RIGHT 5TH AVENUE, PROCEED STRAIGHT AND JOIN SOUTH MAIN REEF ROAD M46 DROP OFF AND LOAD,PROCEED STRAIGHT AND JOIN OLYMPIA, TURN RIGHT INTO PRICE GEORGE STREET M45,TURN LEFT INTO STOFBERG AVENUE,TURN RIG HT INTO STATION STREET,TURN LEFT INTO BRAKPAN STATION TAXI RANK DROP OFF AND LOAD AND RETURN BACK SAME ROUTE TO SPRINGS MAIN TAXI RANK.
- 7.2.1.9. SPRINGS MAIN TAXI RANK (Origin), GERMISTON STATION MAIN TAXI RANK (Destination) -GPEMM(SLDTA)2107(1001OG1001N300124032)FROM SPRINGS MAIN TAXI RANK LOAD,TURN RIGHT INTO FIRST STREET,TURN RIGHT INTO FIFTH ABENUE,PROCEED STRAIGHT AND JOIN SOUTH MAIN REEF ROAD M46,PROCEED STRAIGHT AND JOIN OLYMPIA ROAD,TURN RIGHT INTO PRINCE GEORGE AVENUE M45,TURN LEFT INTO BOYD STREET,TURN LEFT INTO DENNE ROAD,PROCEED STRAIGHT AND JOIN NOEL COULD AVENUE,TURN RIGHT INTO LEMMER ROAD,TURN LEFT INTO FARQUSON ROAD,TURN RIGHT INTO GLAMORGAN ROAD,TURN LEFT INTO ATHLONE AVENUE,PROCEED STRAIGHT AND JOIN AIRPORT ROAD,PROCEED STRAIGHT INTO JUBILLE ROAD M43,TURN LEFT INTO COMMISSIONER STREET M46,PRO CEED S TRAIGHT INTO LEEUWPOORT STREET,DROP OFF ALONG THE ROUTE,TURN RIGHT INTO RONDEBULT ROAD,PROCEED STRAIGHT AND JOIN COMMISSIONER STREET,PRPOCEED STRAIGHT AND JOIN LOWER BOKSBURG ROAD,PROCEED AND JOIN TIDE STREET,PROCEED ANS JOIN LINTON JONES STREET,TURN RIGHT INTO RAILWAY STREET,TURN RIGHT INTO GERMISTON STATION TAXI RANK DROP OFF AND LOAD AND RETURN BACK SAME ROUTE TO SPRINGS MAIN TAXI RANK .
- 7.2.1.1 SPRINGS MAIN TAXI RANK (Origin), GERMISTON STATION MAIN TAXI RANK (Destination) -GPEMM(SLDTA)2107A1(1001OG1001N300124033)FROM SPRINGS MAIN TAXI RANK LOAD,TURN RIGHT INTO FIRST STREET ,TURN RIGHT INTO MAIN REEF ROAD,TURN LEFT INTO PLANTATION ROAD,TURN RIGHT INTO WEST ROAD R554,TURN LEFT INTO TONK METER ROAD,TURN RIGHT INTO N17,OFF RAMP INTO WITS RIFLE

M37, TURN RIGHT INTO RUSSEL ROAD, PROCEED STRAIGHT AND JOIN LAKE ROAD, PROCEED STRAIGHT AND JOIN JOUBERT STREET, PROCEED AND JOIN PRESIDENT STREET, TURN RIGHT INTO GEORGE STREET, TURN LEFT INTO VICTORIA ROAD, TURN RIGHT INTO OOSTHUIZEN ROAD, TURN LEFT INTO RAILWAY STREET, TURN RIGHT INTO GERMISTON STATION TAXOI RANK DROP OFF AND LOAD AND RETURN BACK SAME ROUTE TO SPRINGS MAIN TAXI RANK.

- 7.2.1.1 SPRINGS MAIN TAXI RANK (Origin), GERMISTON STATION MAIN TAXI RANK (Destination) -GPEMM(SLDTA)2107A2(1001OG1001N300124034)FROM SPRINGS MAIN TAXI RANK LOAD, TURN RIGHT INTO FIRST STREET , TURN LEFT INTO BOSBURG ROAD, PROCEED STRAIGHT AND JOIN 4TH AVENUE, TURN RIGHT INTO T-JUNCTION INTO PAUL KRUGER R29, PROCEED STRAIGHT AND JOIN KINGSWAY AVENUE, TURN LEFT INTO N12, TURN LEFT INTO KRAFT ROAD M57, PROCEED STRAIGHT AND JOIN PRETORIA ROAD, TURN LEFT INTO SHAMROCK STREET, TURN RIGHT INTO MAIN REEF/JOHAN RISSIK ROAD, TURN LEFT INTO VICTORIA ROAD, TURN LEFT INTO GERMISTON STATION TAXI RANK DROP OFF AND LOAD AND RETURN BACK SAME ROUTE TO SPRINGS MAIN TAXI RANK.
- 7.2.1.1 SPRINGS MAIN TAXI RANK (Origin), Witbank (Witbank) (Destination) -GPEMM(SLDTA)2108(1001OG8203FF10124035)FROM SPRINGS MAIN TAXI RANK LOAD, TURN LEFT INTO FIRST STREET, TURN RIGHT TO FIRST AVENUE, TURN LEFT INTO BOKSBURG ROAD, TURN RIGHT INTO WELGEDAGT ROAD (R555,)TURN RIGHT INTO STOFBERG ROAD, PROCEED STRAIGHT AND PASS THE FOLLOWING TOWNS : PERSIDA, ELOFF, DELMAS, OGIES DROP OFF, BLACKHILL DROP OFF, PROCEED STRAIGHT AND JOIN EADIE STREET, TURN LEFT INTO BURGER STREET, TURN RIGHT INTO ROGER STREET, TURN RIGHT INTO WITBANK TAXI RANK AND RETURN BACK SAME ROUTE TO SPRINGS MAIN TAXI RANK .
- 7.2.1.1 SPRINGS MAIN TAXI RANK (Origin), Witbank (Witbank) (Destination) -GPEMM(SLDTA)2108A1(1001OG8203FF10124036)FROM SPRINGS MAIN TAXI RANK LOAD, TURN LEFT INTO FIRST STREET, TURN RIGHT TO FIRST AVENUE, TURN RIGHT INTO 3RD AVENUE, PROCEED STRAIGHT INTO WELGEDACHT ROAD R555, TURN RIGHT INTO WITBANK ROAD N12, TURN LEFT INTO OGIES/BALMORAL OFF RAMP R545 DROP OFF, TURN RIGHT INTO VULINDLELA TAXI RANK AT PHOLA DROP OFF, RETURN BACK TO WITBANK N12, PROCEED STRAIGHT INTO BLACKHILL ROAD, TURN RIGHT INTO BLACKHILL R555, TURN RIGHT INTO STOFBERG ROAD, PROCEED STRAIGHT AND PASS THE FOLLOWING TOWNS :PERSIDA, ELOFF, DELMAS, OGIES DROP OFF, BLACKHILL DROP OFF, PROCEED STRAIGHT AND JOIN EADIE STREET, TURN LEFT INTO BURGER STREET, TURN RIGHT INTO ROGER STREET, TURN RIGHT INTO WITBANK TAXI RANK AND RETURN BACK SAME ROUTE TO SPRINGS MAIN TAXI RANK .
- 7.2.1.1 SPRINGS MAIN TAXI RANK (Origin), Bushbuckridge (Bushbuckridge Rural) (Destination) -GPEMM(SLDTA)2109(1001OG820AMP10124037)FROM SPRINGS MAIN TAXI RANK LOAD,TURN LEFT INTO FIRST STREET,TURN RIGHT TO FIRST AVENUE,TURN LEFT INTO BOKSBURG ROAD,TURN RIGHT INTO WELGEDAGT ROAD (R555,)TURN RIGHT INTO WITBANK N12,PROCEED AND PASS MIDDELBURG TOLL PLAZA,PROCEED STRAIGHT INTO BELFAST,MACHADODORP PLAZA N4,TURN LEFT INTO HARDEKOOL STREET,PROCEED STRAIGHT AND JOIN OLD PRETRORIA ROAD,TURN LEFT INTO DAN PIENAAR ROAD R40,PROCEED STRAIGHT TO WHITE RIVER ROAD,PROCEED STRAIGHT AND JOIN KRUGER PARK ROAD,TURN LEFT INTO KLEINHANS STREET,TURN RIGHT INTO HAZYVIEW ROAD R538,PROCEED STRAIGHT INTO WHITE RIVER ENT. MAIN ROAD,PROCEED STRAIGHT INTO BOKSBOKRAND R40,TURN LEFT INTO BUSHBUCKRIDGE TAXI RANK DROP OFF AND LOAD AND RETURN BACK SAME TO SPRINGS MAIN TAXI RANK.
- 7.2.1.1 SPRINGS MAIN TAXI RANK (Origin), ETWATWA EAST LASVEGAS TAXI RANK (Destination) -GPEMM(SLDTA)2110(1001OG1001JI00124038)FROM SPRINGS MAIN TAXI RANK LOAD, TURN LEFT INTO FIRST STREET,TURN RIGHT TO FIRST AVENUE,TURN LEFT INTO BOKSBURG ROAD DROP OFF AND LOAD,TURN RIGHT WELGEDAGHT ROAD (R555,) PROCEED STRAIGHT AND JOIN MODDER ROAD,TURN RIGHT INTO N12 WITBANK ROAD,PROCEED STRAIGHT AND JOIN HOLLFONTEIN ROAD,TURN LEFT INTO EISELEN STREET DROP OFF AND LOAD,PROCEED STRAIGHT UNTIL LASVEGAS TEMPORARY ALLOCATED TAXI RANK DROP OFF AND LOAD AND RETURN BACK SAME ROUTE TO SPRINGS MAIN TAXI RANK.
- 7.2.1.1 SPRINGS MAIN TAXI RANK (Origin), ETWATWA EAST LASVEGAS TAXI RANK (Destination) -GPEMM(SLDTA)2110A1(1001OG1001JI00124039)FROM SPRINGS MAIN TAXI RANK LOAD,TURN LEFT INTO FIRST STREET,TURN RIGHT TO FIRST AVENUE,TURN LEFT INTO BOKSBURG ROAD DROP OFF AND LOAD,TURN RIGHT WELGEDAGHT ROAD (R555,) PROCEED STRAIGHT AND JOIN MODDER ROAD,TURN LEFT INTO STOK & STOCKS INTO PHUMLANI ROAD DROP OFF AND LOAD,TURN RIGHT INTO KOPIEMOTEBANG AVENUE SOUTH ,TURN RIGHT INTO EISELEN STREET,DROP OFF AND LOAD,PROCEED STRAIGHT UNTIL LASVEGAS TEMPORARY ALLOCATED TAXI RANK DROP OFF AND LOAD AND RETURN BACK SAME ROUTE TO SPRINGS MAIN TAXI RANK.
- 7.2.1.1 SPRINGS MAIN TAXI RANK (Origin), Delmas (Delmas) (Destination) -

GPEMM(SLDTA)2111(1001OG8205RT10124040)FROM SPRINGS TAXI RANK LOAD, TURN LEFT INTO FIRST STREET, TURN RIGHT INTO FIRST AVENUE, TURN LEFT INTO BOKSBURG ROAD, AND TURN RIGHT INTO WELGEDACHT R555, TURN RIGHT INTO STOFBERG ROAD, PROCEED STRAIGHT AND JOIN WITBANK ROAD, PROCEED STRAIGHT INTO PERSIDA DROP OFF AND LOAD, PROCEED STRAIGHT INTO SANDRA DROP OFF AND LOAD, PROCED STRAIGHT INTO ELOFF DROP OFF AND LOAD, PROCEED STRAIGHT INTO DELMAS, PROCEED STRAIGHT INTO SAREL CILLIERS STREET DROP OFF AND LOAD ALONG THE ROUTE, INTO DELMAS TAXI RANK DROP OFF AND LOAD AND RETURN BACK SAME ROUTE TO SPRINGS MAIN TAXI RANK.

- 7.2.1.1 SPRINGS MAIN TAXI RANK (Origin), Pongola Taxi Rank (Destination) -GPEMM(SLDTA)2112(1001OG20019F10124042)FROM SPRINGS MAIN TAXI RANK LOAD, TURN LEFT INTO FIRST STREET, TURN RIGHT INTO FIRST AVENUE, PROCEED STRAIGHT INTO ERMELO ROAD R29, PROCEED STRAIGHT AND PASS THE FOLLOWING TOWNS: DEVON, LEANDRA, PROCEED STRAIGHT INTO NODA STREET, PROCEED STRAIGHT AND JOIN N17, PROCEED STRAIGHT AND PASS KINROSS, PROCEED STRAIGHT INTO VOORTREKKER STREET, PROCEED STRAIGHT INTO MAIN ROAD, PROCEED STRAIGHT AND JOIN RASOL MALEK, PROCEED STRAIGHT AND PASS TRICHARD WITH VOORTREKKER, PROCEED STRAIGHT INTO VISSER STREET, PROCEED STRAIGHT BACK TO N17, TURN RIGHT INTO EEUFEES STREET IN BETHAL, TURN LEFT INTO CLECO STREET, TURN RIGHT INTO CLECO STREET, TURN RIGHT INTO SCHEEPERS STREET, PROCEED STRAIGHT WITH N17 ERMELO, PROCEED STRAIGHT INTO N2, TURN RIGHT INTO INDUSTRIA ROAD, TURN LEFT INTO BORDER STREET, TURN LEFT INTO VOORTREKKER ROAD, PROCEED STRAIGHT AND JOIN N2 PONGOLA ROAD, TURN LEFT INTO NAUDE STREET, TURN LEFT INTO PONGOLA TAXI RANK DROP OFF AND LOAD AND RETURN SAME ROUTE TO SPRINGS MAIN TAXI RANK.
- 7.2.1.1 SPRINGS MAIN TAXI RANK (Origin), Burgersfort Taxi Rank (Destination) -GPEMM(SLDTA)2113(1001OG5000ZA10124043)FROM SPRINGS TAXI RANK LOAD,TURN LEFT INTO FIRST STREET,TURN RIGHT INTO FIRST AVENUE,TURN LEFT INTO BOKSBURG ROAD, AND TURN RIGHT INTO WELGEDACHT R555, TURN RIGHT INTO STOFBERG ROAD,PROCEED STRAIGHT AND JOIN WITBANK ROAD,PROCEED STRAIGHT INTO PERSIDA DROP OFF AND LOAD,PROCEED STRAIGHT INTO SANDRA,PROCEED STRAIGHT INTO GELUK ROAD,PROCEED STRAIGHT INTO BAPSFONTEIN ROAD/PRETORIA ROAD R50,TURN RIGHT INTO GELUK ROAD,PROCEED STRAIGHT INTO BAPSFONTEIN ROAD/PRETORIA ROAD R50,TURN RIGHT INTO WITBANK N12,PROCEED STRAIGHT AND TURN LEFT INTO VAN DYKSDRIFT/ MIDDELBERG R575,TURN RIGHT INTO CHURCH STREET N11,PROCEED STRAIGHT AND TURN RIGHT INTO VAN RIEBEECK STREET, TURN LEFT INTO MEYER STREET,PROCEED STRAIGHT AND JOIN STOFBERG R555,PROCEED STRAIGHT AND PASS BLINK WATER,TURN RIGHT INTO ROSENEKAL DROP OFF,PROCEED STRAIGHT INTO STEEL POORT DROP OFF,TURN RIGHT INTO DIRKWINTERBATCH ROAD R555/37,TURN LEFT NTO LIONVILLE ROAD,TURN RIGHT INTO BURGERSFORTH TAXI RANK DROP OFF AND LOAD AND RETURN BACK SAME ROUTE TO SPRINGS TAXI RANK.
- 7.2.1.2 SPRINGS MAIN TAXI RANK (Origin), Jane Furse Taxi rank(Ngwaritsi) (Destination) -GPEMM(SLDTA)2114(1001OG5000ZM10124044)FROM SPRINGS TAXI RANK LOAD, TURN LEFT INTO FIRST STREET, TURN RIGHT INTO FIRST AVENUE, TURN LEFT INTO BOKSBURG ROAD, AND TURN RIGHT INTO WELGEDACHT R555, TURN RIGHT INTO STOFBERG ROAD, PROCEED STRAIGHT AND JOIN WITBANK ROAD N12,OFF RAMP, AND TURN LEFT INTO BRONKHORSTPRUIT ROAD R42, TURN RIGHT INTO GROBLERSDAL ROAD R25, PROCEED STRAIGHT INTO THE FOLLOWING TOWNS: VERINA DROP OFF, PROCEED STRAIGHT INTO DENNILTON DROP OFF, TURN RIGHT INTO GLOBLERSDAL ROAD R33, PROCEED STRAIGHT INTO GLOBLERSDAL TAXI RANK DROP OFF AND LOAD, PROCEED STRAIGHT INTO MOTETEMA ROAD D1547, PROCEED STRAIGHT INTO TAFELKOP DROP OFF, ELUCAU DROP OFF AND LOAD, SEPHAKU MONSTERLOOS DROP OFF AND LOAD, VLEISCHBOOM DROP OFF AND LOAD, NEBO DROP OFF AND LOAD , POKWANE DROP OFF ANDLOAD, GLENCOWIE, PROCEED STRAIGHT AND TURN RIGHT INTO LEBOWAKGOMO ROAD, INTO JANE FURSE TAXI RANK DROP OFF AND LOAD AND RETURN BACK SAME ROUTE TO SPRINGS TAXI RANK.
- 7.2.1.2 SPRINGS MAIN TAXI RANK (Origin), Pietersburg Central (Pietersburg) (Destination) -GPEMM(SLDTA)2115(10010G52090G10124045)FROM SPRINGS TAXI RANK LOAD,TURN LEFT INTO FIRST STREET,TURN RIGHT INTO FIRST AVENUE,TURN LEFT INTO BOKSBURG ROAD,PROCEED STRAIGHT INTO FOURTH AVENUE,TURN RIGHT INTO PAUL KRUGER ROA,PROCEED STRAIGHT INTO PETIT R51 BAPSFONTEIN ROAD R25,PROCEED STRAIGHT INTO BRONKHORSTPRUIT,TURN LEFT INTO IKANDUSTRIA /CULLINAN ROAD R513/R568,PROCEED STRAIGHT AND JOIN LIBANGENI ROAD,TURN RIGHT INTO SIYABUSWA/MARBLEHALL R573,TURN LEFT INTO ROADTAN ROAD N11,TURN RIGHT INTO IMMERPAN ZEBEDIELA ROAD DROP OFF ALONG THE ROUTE,PROCEED STRAIGHT INTO LEBOWAKGOMO ROAD DROP OFF ALONG THE ROUTE,TURN RIGHT INTO POLOKWANE ROAD R101,PROCEED STRAIGHT AND JOIN N1,PROCEED STRAIGHT INTO SMUTS STREET,PROCEED STRAIGHT INTO GROBLER STREET,TURN LEFT INTO DAHL STREET,TURN RIGHT INTO PRIME SUPERMARKET TAXI RANK DROP OFF AND LOAD AND RETURN BACK SAME ROUTE TO SPRINGS MAIN TAXI RANK.
- 7.2.1.2 SPRINGS MAIN TAXI RANK (Origin), Pietersburg Central (Pietersburg) (Destination) -GPEMM(SLDTA)2115A1(1001OG52090G10124047)FROM SPRINGS TAXI RANK LOAD,TURN LEFT INTO FIRST

STREET, TURN RIGHT INTO FIRST AVENUE, TURN LEFT INTO BOKSBURG ROAD, PROCEED STRAIGHT INTO FOURTH AVENUE, TURN RIGHT INTO PAUL KRUGER ROA, PROCEED STRAIGHT INTO PETIT R51, TURN LEFT INTO SPRINGS ROAD, TURN RIGHT INTO PRETORIA ROAD M44, TURN LEFT INTO BIRCH STREEET M32, PROCEED STRAIGHT AND JOIN ELM ROAD, PROCEED AND JOIN THIRD AVENUE BRADEL, TURN RIGHT INTO HIGHT ROAD, M57/23, TURN RIGHT INTO PRETORIA ROAD R21, PROCEED STRAIGHT AND JOIN DANI JOUBERT N1, PROCEED INTO PHUMLANI PLAZA, PROCEED STRAIGHT INTO CAROUSEL PLAZA, PROPCEED STRAIGHT INTO KRANSKOP NYL PLAZA, PROCEED STRAIGHT INTO SMUTS STREET, PROCEED STRAIGHT INTO GROBLER STREET, TURN LEFT INTO DAHL STREET, TURN RIGHT INTO PRIME SUPERMARKET TAXI RANK DROP OFF AND LOAD AND RETURN BACK SAME ROUTE TO SPRINGS MAIN TAXI RANK.

- 7.2.1.2 SPRINGS MAIN TAXI RANK (Origin), Kwamhlanga (Kwamahlanga) (Destination) -GPEMM(SLDTA)2117(1001OG8201D610124180)FROM SPRINGS TAXI RANK LOAD, TURN LEFT INTO FIRST STREET, TURN RIGHT INTO FIRST AVENUE, TURN LEFT INTO BOKSBURG ROAD, AND TURN RIGHT INTO WELGEDACHT R555, TURN RIGHT INTO STOFBERG ROAD, PROCEED STRAIGHT AND JOIN WITBANK ROAD, PROCEED STRAIGHT INTO PERSIDA DROP OFF AND LOAD, PROCEED STRAIGHT INTO SANDRA DROP OFF AND LOAD, PROCED STRAIGHT INTO ELOFF DROP OFF AND LOAD, PROCEED STRAIGHT INTO DELMAS, PROCEED STRAIGHT INTO SAREL CILLIERS STREET, TURN LEFT INTO VAN DER WALT STREET, PROPCEED STRAIGHT AND JOIN BRONKHORSTPRUIT ROAD R42, TURN RIGHT INTO BRONKHORSTPRUIT ROAD R25, TURN LEFT NTO DE LAEY STREET, TURN RIGHT INTO LANHAM STREET, TURN RIGHT INTO BRONKHORSTPRUIT TAXI RANK DROP OFF, PROCEED STRAIGHT INTO EKANDUSTRIA /CULLINAN ROAD R568/R513, TURN RIGHT INTO LIBANGENI R568, PROCEED INTO EKNGAL DROP OFF, PROCEED STRAIGHT INTO KWA MHLANGA TAXI RANK DROP OFF AND LOAD AND RETURN BACK SAME ROUTE TO SPRINGS TAXI RANK.
- 7.2.1.2 SPRINGS MAIN TAXI RANK (Origin), Marble Hall (Marblehall) (Destination) -GPEMM(SLDTA)2121(1001OG5201N610124275)FROM SPRINGS TAXI RANK LOAD, TURN LEFT INTO FIRST STREET, TURN RIGHT INTO FIRST AVENUE, TURN LEFT INTO BOKSBURG ROAD, AND TURN RIGHT INTO WELGEDACHT R555, TURN RIGHT INTO STOFBERG ROAD, PROCEED STRAIGHT AND JOIN WITBANK ROAD N12,OFF RAMP, AND TURN LEFT INTO BRONKHORSTPRUIT ROAD R42, TURN RIGHT INTO GROBLERSDAL ROAD R25, PROCEED STRAIGHT INTO THE FOLLOWING TOWNS: VERINA DROP OFF, PROCEED STRAIGHT INTO DENNILTON DROP OFF, TURN LEFT INTO MARBLE HALL R33, AT T-JUNCTION PROCEED STRAIGHT AND TURN RIGHT INTO MARBLE HALL TAXI RANK DROP OFF AND LOAD AND RETURNBACK SAME ROUTE TO SPRINGS MAIN TAXI RANK.
- 7.2.1.2 SPRINGS MAIN TAXI RANK (Origin), BOSMAN STATION TAXI RANK (Destination) -GPEMM(SLDTA)2122(1001OG1001PF10124276)FROM SPRINGS TAXI RANK LOAD,TURN LEFT INTO FIRST STREET,TURN RIGHT INTO FIRST AVENUE,TURN LEFT INTO BOKSBURG ROAD,PROCEED STRAIGHT INTO FOURTH AVENUE,TURN RIGHT INTO PAUL KRUGER ROAD,PROCEED STRAIGHT INTO PETIT R51,TURN LEFT INTO SPRINGS ROAD,TURN RIGHT INTO PRETORIA ROAD M44,TURN LEFT INTO BIRCH STREET M32,PROCEED STRAIGHT AND JOIN ELM ROAD,PROCEED AND JOIN THIRD AVEUE BRADEL,TURN RIGHT INTO HIGHT ROAD,M57/23,PROCEED STRAIGHT AND TURN RIGHT INTO PRETORIA ROAD R25,TURN LEFT INTO OAKMOOR TAXI RANK DROP OFF,TURN LEFT INTO OLIFANTSFONTEIN ROAD/OLD PRETORIA ROAD,PROCEED STRAIGHT INTO GLEN AVENUE M18,PRPOCEED STRAIGHT INTO MAIN ROAD,PROCEED STRAIGHT AND JOIN BOTHA AVRNUE,PROCEED STRAIGHT AND JOIN GOEDEHOOP AVENUE,PROCEED STRAIGHT INTO BOEING ROAD/ERLADUS PARK,TURN LEFT INTO HANS STRYDOM DRIVEM 10,TURN RIGHT INTO PRETORIA ROAD R21,PROCEED STRAIGHT INTO NELSON MANDELA DRIVE, TURN LEFT INTO RAILWAY STREET,TURN LEFT INTO SCHEIDING STREET,INTO BOSMAN STATION TAXI RANK DROP OFF AND LOAD AND RETURN BACK SAME ROUTE TO SPRINGS TAXI RANK.
- 7.2.1.2 SPRINGS MAIN TAXI RANK (Origin), BOSMAN STATION TAXI RANK (Destination) -GPEMM(SLDTA)2122A1(1001OG1001PF10124571)FROM SPRINGS TAXI RANK LOAD,TURN LEFT INTO FIRST STREET,TURN RIGHT INTO FIRST AVENUE,TURN LEFT INTO BOKSBURG ROAD,PROCEED STRAIGHT INTO FOURTH AVENUE,TURN RIGHT INTO PAUL KRUGER ROA,PROCEED STRAIGHT INTO PETIT R51,TURN LEFT INTO SPRINGS ROAD,TURN RIGHT INTO PROETORIA ROAD M44,TURN LEFT INTO BIRCH STREET M32,PROCEED STRAIGHT AND JOIN ELM ROAD,PROCEED AND JOIN THIRD AVENUE BRADEL,TURN RIGHT INTO OLIFANTSFONTEIN ROAD(M57/23),TURN RIGHT INTO PRETORIA ROAD R21,PROCEED STRAIGHT INTO NELSON MANDELA DRIVE, TURN LEFT INTO RAILWAY STREET,TURN LEFT INTO SCHEIDING STREET,INTO BOSMAN STATION TAXI RANK DROP OFF AND LOAD AND RETURN BACK SAME ROUTE TO SPRINGS TAXI RANK.
- 7.2.1.2 SPRINGS MAIN TAXI RANK (Origin), NIGEL MAIN TAXI RANK (Destination) -GPEMM(SLDTA)2123(1001OG10010900124574)FROM SPRINGS TAXI RANK LOAD,TURN LEFT INTO FIRST STREET,TURN RIGHT INTO FIRST AVENUE,TURN LEFT INTO ERMELO ROAD R29,TURN RIGHT INTO WIT ROAD M63/R51,PROCEED STRAIGHT AND PASS SELCOURT,TURN LEFT INTO SPRINGS ROAD,PROCEED STRAIGHT INTO MAIN ROAD,TURN RIGHT INTO NORTHERN ROAD,TURN LEFT INTO NIGEL TAXI RANK DROP OFF AND

LOAD AND RETURN BACK SAME ROUTE TO SPRINGS MAIN TAXI RANK.

- 7.2.1.2 SPRINGS MAIN TAXI RANK (Origin), Nelspruit (Nelspruit) (Destination) -GPEMM(SLDTA)2124(1001OG8207RO10124575)FROM SPRINGS MAIN TAXI RANK LOAD, TURN LEFT INTO FIRST STREET, TURN RIGHT TO FIRST AVENUE, TURN LEFT INTO BOKSBURG ROAD, TURN RIGHT INTO WELGEDAGT ROAD (R555,)TURN RIGHT INTO WITBANK N12,PROCEED AND PASS MIDDELBURG TOLL PLAZA,PROCEED STRAIGHT INTO BELFAST,MACHADODORP PLAZA N4,TURN LEFT INTO HARDEKOOL STREET,PROCEED STRAIGHT AND JOIN OLD PRETORIA ROAD,PROCEED STRAIGHT AND JOIN ANDREW STREET INTO NELSPRUIT TAXI RANK DROP OFF AND LOAD AND RETURN BACK SAME ROUTE TO SPRINGS MAIN TAXI RANK.
- 7.2.1.2 SPRINGS MAIN TAXI RANK (Origin), Ermelo (Ermelo) (Destination) -GPEMM(SLDTA)2125(10010G82026010124576)FROM SPRINGS MAIN TAXI RANK LOAD, TURN LEFT INTO FIRST STREET, TURN RIGHT INTO FIRST AVENUE, PROCEED STRAIGHT INTO ERMELO ROAD R29, PROCEED STRAIGHT AND PASS THE FOLLOWING TOWNS: DEVON, LEANDRA, PROCEED STRAIGHT INTO NODA STREET, PROCEED STRAIGHT AND JOIN N17, PROCEED STRAIGHT AND PASS KINROSS, PROCEED STRAIGHT INTO VOORTREKKER STREET, PROCEED STRAIGHT INTO MAIN ROAD, PROCEED STRAIGHT AND JOIN RASOL MALEK, PROCEED STRAIGHT AND PASS TRICHARD WITH VOORTREKKER, PROCEED STRAIGHT INTO VISSER STREET, PROCEED STRAIGHT BACK TO N17, TURN RIGHT INTO EEUFEES STREET IN BETHAL, TURN LEFT INTO CLECO STREET, TURN RIGHT INTO CLECO STREET, TURN RIGHT INTO SCHEEPERS STREET, PROCEED STRAIGHT WITH N17 ERMELO, TURN LEFT INTO OOSTHUIZEN STREET, TURN RIGHT INTO ENNIS STREET INTO ERMELO TAXI RANK DROP OFF AND LOAD AND RETURN BACK SAME ROUTE TO SPRINGS MAIN TAXI RANK.
- 7.2.1.3 SPRINGS MAIN TAXI RANK (Origin), Piet Retief (Piet Retief) (Destination) -GPEMM(SLDTA)2126(10010G8201I410124577)FROM SPRINGS MAIN TAXI RANK LOAD, TURN LEFT INTO FIRST STREET, TURN RIGHT INTO FIRST AVENUE, PROCEED STRAIGHT INTO ERMELO ROAD R29, PROCEED STRAIGHT AND PASS THE FOLLOWING TOWNS: DEVON, LEANDRA, PROCEED STRAIGHT INTO NODA STREET, PROCEED STRAIGHT AND JOIN N17, PROCEED STRAIGHT AND PASS KINROSS, PROCEED STRAIGHT INTO VOORTREKKER STREET, PROCEED STRAIGHT INTO MAIN ROAD, PROCEED STRAIGHT AND JOIN RASOL MALEK, PROCEED STRAIGHT AND PASS TRICHARD WITH VOORTREKKER, PROCEED STRAIGHT INTO VISSER STREET, PROCEED STRAIGHT BACK TO N17, TURN RIGHT INTO EEUFEES STREET IN BETHAL, TURN LEFT INTO CLECO STREET, TURN RIGHT INTO CLECO STREET, TURN RIGHT INTO SCHEEPERS STREET, PROCEED STRAIGHT WITH N17 ERMELO, PROCEED STRAIGHT INTO JOUBERT STREET, TURN RIGHT INTO MURRAY STREET, TURN LEFT INTO TAUTE STREET, TURN RIGHT INTO KERK STREET, TURN LEFT INTO VOORTREKKER STREET, PROCEED STRAIGHT INTO N2, PROCEED STRAIGHT INTO KERK STREET IN PIET RETIEF, TURN RIGHT INTO BRAND STREET TURN RIGHT INTO MARK STREET TURN RIGHT INTO PIET RETIEF TAXI RANK DROP OFF AND LOAD AND RETURN BACK SAME ROUTE TO SPRINGS MAIN TAXI RANK.
- 7.2.1.3 SPRINGS MAIN TAXI RANK (Origin), Piet Retief (Piet Retief) (Destination) -GPEMM(SLDTA)2126A1(1001OG8201I410124579)FROM SPRINGS MAIN TAXI RANK LOAD,TURN LEFT INTO FIRST STREET,TURN RIGHT INTO FIRST AVENUE,PROCEED STRAIGHT INTO ERMELO ROAD R29,PROCEED STRAIGHT AND PASS THE FOLLOWING TOWNS: DEVON,LEANDRA,PROCEED STRAIGHT INTO NODA STREET,PROCEED STRAIGHT AND JOIN N17,PROCEED STRAIGHT AND PASS KINROSS,PROCEED STRAIGHT INTO VOORTREKKER STREET,PROCEED STRAIGHT INTO MAIN ROAD,PROCEED STRAIGHT AND JOIN RASOL MALEK,PROCEED STRAIGHT AND PASS TRICHARD WITH VOORTREKKER,PROCEED STRAIGHT INTO VISSER STREET,PROCEED STRAIGHT BACK TO N17,TURN RIGHT INTO EEUFEES STREET IN BETHAL,TURN LEFT INTO CLECO STREET,TURN RIGHT INTO CLECO STREET,TURN RIGHT INTO SCHEEPERS STREET,PROCEED STRAIGHT WITH N17 ERMELO,PROCEED STRAIGHT INTO JOUBERT N STREET,TURN RIGHT INTO SLUITER STREET,TURN LEFT INTO WEGDEWOOD STREET,TU PROCEED STRAIGHT INTO KERK STREET IN PIET RETIEF,TURN RIGHT INTO BRAND STREET TURN RIGHT INTO MARK STREET TURN RIGHT INTO PIET RETIEF TAXI RANK DROP OFF AND LOAD AND RETURN BACK SAME ROUTE TO SPRINGS MAIN TAXI RANK.
- 7.2.1.3 SPRINGS MAIN TAXI RANK (Origin), Secunda Taxi Rank(Secunda) (Destination) -GPCOJ(SLDTA)2103(1001OG8000RL10124939)FROM SPRINGS MAIN TAXI RANK LOAD, TURN LEFT INTO FIRST STREET, TURN RIGHT INTO FIRST AVENUE, PROCEED AND JOIN 3RD STREET, TURN LEFT INTO ERMELO ROAD R29,PROCEED STRAIGHT AND TURN RIGHT INTO ANCHOR ROAD, TURN LEFT INTO N17,PROCEED STRAIGHT AND TURN RIGHT INTO STANDERTON ROAD R50,PROCEED STRAIGHT AND TURN LEFT INTO KINROSS MINE ROAD, TURN RIGHT INTO STANDERTON ROAD R546,PROCEED STRAIGHT AND RIGHT INTO EMBHALENHLE TAXI RANK DROP OFF AND LOAD AND RETURN BACK SAME ROUTE TO SPRINGS MAIN TAXI RANK.
- 7.2.1.3 SPRINGS MAIN TAXI RANK (Origin), Secunda Taxi Rank(Secunda) (Destination) -GPCJ(SLDTA)2103.A1(1001OG8000RL10124941)FROM SPRINGS MAIN TAXI RANK LOAD,TURN LEFT INTO FIRST STREET,TURN RIGHT INTO FIRST AVENUE, PROCEED AND JOIN 3RD STREET,TURN L EFT INTO ERMELO ROAD R29,PROCEED STRAIGHT AND PASS DEVON,LESLEY,TURN RIGHT INTO R547 OLD STANDERTON ROAD,TURN LEFT INTO EVANDER R580,TURNLEFT INTO SECUNDA ROAD,TURN RIGHT INTO PAUL KRUGER ROAD,TURN LEFT INTO SECUNDA TAXI RANK DROP OFF AND LOAD AND RETURN BACK SAME ROUTE TO SPRINGS MAIN TAXI RANK.

7.2.1.3 SPRINGS MAIN TAXI RANK (Origin), Ladysmith (Ladysmith/Emnambithi) (Destination) -GPEMM(SLDTA)2118(1001OG2202DH10124949)FROM SPRINGS TAXI RANK LOAD, TURN LEFT INTO FIRST STREET, TURN RIGHT INTO FIRST AVENUE, TURN RIGHT INTO ERMELO ROAD R29, TURN RIGHT INTO WIT ROAD M63, PROCEED STRAIGHT INTO NIGEL R51, PROCEED STRAIGHT AND JOIN HEIDELBURG ROAD R42, TURN LEFT INTO N3 , OFF RAMP INTO BALFOUR R23, PASS GRYLINGSTAD, TURN LEFT INTO NELSON MANDELA DRIVE, PROCEED STRAIGHT AND JOIN VOLKRAST R23, PROCEED STRAIGHT INTO DAN PIENAAR, TURN LEFT INTO JOUBERT STREET, TURN RIGHT INTO LANGSNEK STREET, TURN LEFT INTO VOLKRAST TAXI RANK DROP OFF, TURN LEFT INTO ALLEN STREET, TURN RIGHT INTO KERKLAND STREET, TURN RIGHT INTO VOORTREKKER STREET, PROCEED STRAIGHT INTO NEW CASTLE ROAD N11./ R34, PROCEED STRAIGHT WITH VOORTREKKER STREET INTO NEW CASTLE TAXI RANK DROP OFF, PROCEED STRAIGHT WITH VOORTREKKER STREET, INTO KERKLAND STREET, TURN RIGHT INTO ALLEN STREET, PROCEED STRAIGHT INTO LADYSMITH ROAD N11.TURN LEFT INTO R68 DUNDEE ROAD.PROCEED STRAIGHT INTO KARREL LANDMAN STREET, PROCEED STRAIGHT INTO VICTORIA STREET, PROCEED STRAIGHT INTO DUNDEE MAIN TAXI RANK DROP OFF, TURN RIGHT INTO WILSON STREET, PROCEED STRAIGHT INTO GREYTOWN ROAD R33, PROCEED STRAIGHT INTO POMEROY STREET, TURN LEFT INTO POMEROY TAXI RANK DROP OFF, RETURN BACK TO POMEROY ROAD R33, PROCEED STRAIGHT INTO CHIEFS SKRAAL DROP OFF ALONG THE ROUTE, PROCEED STRAIGHT INTO NGIDI STORE DROP OFF, PROCEED STRAIGHT INTO TUGELA FERRY MAIN STREET, TURN LEFT INTO INKANYEZI CASH & CARRY COMPLEX, INTO TUGELA FERRY TAXI RANK DROP OFF AND LOAD AND RETURN BACK SAME ROUTE TO SPRINGS TAXI RANK.

- 7.2.1.3 SPRINGS MAIN TAXI RANK (Origin), Leandra/Leslie (Highveld East Rural) (Destination) -GPEMM(SLDTA)2119(10010G8203DS10124951)FROM SPRINGS TAXI RANK LOAD,TURN LEFT INTO FIRST STREET,TURN RIGHT INTO FIRST AVENUE,TURN RIGHT INTO ERMELO ROAD R29,PROCEDD STRAIGHT INTO DEVON DROP OFF AND LOAD ,TURN RIGHT INTO STANDERTON ROAD,R50,PROCEED STRAIGHT INTO LESLEY ,PROCEED STRAIGHT INTO LEBOHANG TAXI RANK DROP OFF AND LOAD AND RETURN BACK SAME ROUTE TO SPRINGS MAIN TAXI RANK.
- 7.2.1.3 SPRINGS MAIN TAXI RANK (Origin) GPEMM(SLDTA)2120(1001OG1203DF10124959)FROM SPRINGS TAXI RANK LOAD, TURN LEFT INTO FIRST STREET, TURN RIGHT INTO FIRST AVENUE, TURN RIGHT INTO ERMELO ROAD R29, PROCEED STRAIGHT INTO DEVON TEMPORARY ALLOCATED TAXI RANK DROP OFF AND LOAD AND RETURN TO R29, PROCEED STRAIGHT INTO DEVON PRISON AND RETURN BACK SAME ROUTE TO SPRINGS TAXI RANK.

1) AOGPGP0125117 2) BE SIBIYA 6711165439080	<ol> <li>19234 NTOZANE STREET, ETWATWA, DAVEYTON,</li></ol>
3	1520 Springs Long Distance Taxi Association
<ul><li>4) LGPGP0125959 Amendment of Route</li><li>6)</li></ul>	5) 1 x 14 (Seating) Gazette Number: EKU-AMEND24 (04 Sep 2018)

7.1.) Proposed List of Routes

7.1.1.) Minibus taxi-type service

- 7.1.1.1. SPRINGS MAIN TAXI RANK (Origin), Witbank (Witbank) (Destination) -GPEMM(SLDTA)2108(1001OG8203FF10124035)FROM SPRINGS MAIN TAXI RANK LOAD, TURN LEFT INTO FIRST STREET, TURN RIGHT TO FIRST AVENUE, TURN LEFT INTO BOKSBURG ROAD, TURN RIGHT INTO WELGEDAGT ROAD (R555,)TURN RIGHT INTO STOFBERG ROAD, PROCEED STRAIGHT AND PASS THE FOLLOWING TOWNS : PERSIDA, ELOFF, DELMAS, OGIES DROP OFF, BLACKHILL DROP OFF, PROCEED STRAIGHT AND JOIN EADIE STREET, TURN LEFT INTO BURGER STREET, TURN RIGHT INTO ROGER STREET, TURN RIGHT INTO WITBANK TAXI RANK AND RETURN BACK SAME ROUTE TO SPRINGS MAIN TAXI RANK .
- 7.1.1.2. SPRINGS MAIN TAXI RANK (Origin), Witbank (Witbank) (Destination) -GPEMM(SLDTA)2108A1(1001OG8203FF10124036)FROM SPRINGS MAIN TAXI RANK LOAD,TURN LEFT INTO FIRST STREET,TURN RIGHT TO FIRST AVENUE,TURN RIGHT INTO 3RD AVENUE,PROCEED STRAIGHT INTO WELGEDACHT ROAD R555,TURN RIGHT INTO WITBANK ROAD N12,TURN LEFT INTO OGIES/BALMORAL OFF RAMP R545 DROP OFF,TURN RIGHT INTO VULINDLELA TAXI RANK AT PHOLA DROP OFF,RETURN BACK TO WITBANK N12,PROCEED STRAIGHT INTO BLACKHILL ROAD,TURN RIGHT INTO BLACKHILL R555, TURN RIGHT INTO STOFBERG ROAD,PROCEED STRAIGHT AND PASS THE FOLLOWING TOWNS :PERSIDA,ELOFF,DELMAS,OGIES DROP OFF, BLACKHILL DROP OFF ,PROCEED STRAIGHT AND JOIN EADIE STREET,TURN LEFT INTO BURGER STREET,TURN RIGHT INTO ROGER STREET,TURN RIGHT INTO WITBANK TAXI RANK AND RETURN BACK SAME ROUTE TO SPRINGS MAIN TAXI RANK .
- 7.1.1.3. SPRINGS MAIN TAXI RANK (Origin), Bushbuckridge (Bushbuckridge Rural) (Destination) -GPEMM(SLDTA)2109(1001OG820AMP10124037)FROM SPRINGS MAIN TAXI RANK LOAD,TURN LEFT INTO FIRST STREET,TURN RIGHT TO FIRST AVENUE,TURN LEFT INTO BOKSBURG ROAD,TURN RIGHT INTO WELGEDAGT

ROAD (R555,)TURN RIGHT INTO WITBANK N12,PROCEED AND PASS MIDDELBURG TOLL PLAZA,PROCEED STRAIGHT INTO BELFAST,MACHADODORP PLAZA N4,TURN LEFT INTO HARDEKOOL STREET,PROCEED STRAIGHT AND JOIN OLD PRETRORIA ROAD,TURN LEFT INTO DAN PIENAAR ROAD R40,PROCEED STRAIGHT TO WHITE RIVER ROAD,PROCEED STRAIGHT AND JOIN KRUGER PARK ROAD,TURN LEFT INTO KLEINHANS STREET,TURN RIGHT INTO HAZYVIEW ROAD R538,PROCEED STRAIGHT INTO WHITE RIVER ENT. MAIN ROAD,PROCEED STRAIGHT INTO BOKSBOKRAND R40,TURN LEFT INTO BUSHBUCKRIDGE TAXI RANK DROP OFF AND LOAD AND RETURN BACK SAME TO SPRINGS MAIN TAXI RANK.

- 7.1.1.4. SPRINGS MAIN TAXI RANK (Origin), Delmas (Delmas) (Destination) -GPEMM(SLDTA)2111(1001OG8205RT10124040)FROM SPRINGS TAXI RANK LOAD, TURN LEFT INTO FIRST STREET, TURN RIGHT INTO FIRST AVENUE, TURN LEFT INTO BOKSBURG ROAD, AND TURN RIGHT INTO WELGEDACHT R555, TURN RIGHT INTO STOFBERG ROAD, PROCEED STRAIGHT AND JOIN WITBANK ROAD, PROCEED STRAIGHT INTO PERSIDA DROP OFF AND LOAD, PROCEED STRAIGHT INTO SANDRA DROP OFF AND LOAD, PROCED STRAIGHT INTO ELOFF DROP OFF AND LOAD, PROCEED STRAIGHT INTO DELMAS, PROCEED STRAIGHT INTO SAREL CILLIERS STREET DROP OFF AND LOAD ALONG THE ROUTE, INTO DELMAS TAXI RANK DROP OFF AND LOAD AND RETURN BACK SAME ROUTE TO SPRINGS MAIN TAXI RANK.
- 7.1.1.5. SPRINGS MAIN TAXI RANK (Origin), Pongola Taxi Rank (Destination) -GPEMM(SLDTA)2112(1001OG20019F10124042)FROM SPRINGS MAIN TAXI RANK LOAD, TURN LEFT INTO FIRST STREET, TURN RIGHT INTO FIRST AVENUE, PROCEED STRAIGHT INTO ERMELO ROAD R29, PROCEED STRAIGHT AND PASS THE FOLLOWING TOWNS: DEVON, LEANDRA, PROCEED STRAIGHT INTO NODA STREET, PROCEED STRAIGHT AND JOIN N17, PROCEED STRAIGHT AND PASS KINROSS, PROCEED STRAIGHT INTO VOORTREKKER STREET, PROCEED STRAIGHT INTO MAIN ROAD, PROCEED STRAIGHT AND JOIN RASOL MALEK, PROCEED STRAIGHT AND PASS TRICHARD WITH VOORTREKKER, PROCEED STRAIGHT INTO VISSER STREET, PROCEED STRAIGHT BACK TO N17, TURN RIGHT INTO EEUFEES STREET IN BETHAL, TURN LEFT INTO CLECO STREET, TURN RIGHT INTO CLECO STREET, TURN RIGHT INTO SCHEEPERS STREET, PROCEED STRAIGHT WITH N17 ERMELO, PROCEED STRAIGHT INTO N2, TURN RIGHT INTO INDUSTRIA ROAD, TURN LEFT INTO BORDER STREET, TURN LEFT INTO VOORTREKKER ROAD, PROCEED STRAIGHT AND JOIN N2 PONGOLA ROAD, TURN LEFT INTO NAUDE STREET, TURN LEFT INTO PONGOLA TAXI RANK DROP OFF AND LOAD AND RETURN SAME ROUTE TO SPRINGS MAIN TAXI RANK.
- 7.1.1.6. SPRINGS MAIN TAXI RANK (Origin), Burgersfort Taxi Rank (Destination) -GPEMM(SLDTA)2113(1001OG5000ZA10124043)FROM SPRINGS TAXI RANK LOAD, TURN LEFT INTO FIRST STREET, TURN RIGHT INTO FIRST AVENUE, TURN LEFT INTO BOKSBURG ROAD, AND TURN RIGHT INTO WELGEDACHT R555, TURN RIGHT INTO STOFBERG ROAD,PROCEED STRAIGHT AND JOIN WITBANK ROAD,PROCEED STRAIGHT INTO PERSIDA DROP OFF AND LOAD,PROCEED STRAIGHT INTO SANDRA,PROCEED STRAIGHT INTO GELUK ROAD,PROCEED STRAIGHT INTO BAPSFONTEIN ROAD/PRETORIA ROAD R50, TURN RIGHT INTO WITBANK N12,PROCEED STRAIGHT AND TURN LEFT INTO VAN DYKSDRIFT/ MIDDELBERG R575,TURN RIGHT INTO CHURCH STREET N11,PROCEED STRAIGHT AND TURN RIGHT INTO VAN RIEBEECK STREET, TURN LEFT INTO MEYER STREET,PROCEED STRAIGHT AND JOIN STOFBERG R555,PROCEED STRAIGHT AND PASS BLINK WATER,TURN RIGHT INTO ROSENEKAL DROP OFF,PROCEED STRAIGHT INTO STEEL POORT DROP OFF,TURN RIGHT INTO DIRKWINTERBATCH ROAD R555/37,TURN LEFT NTO LIONVILLE ROAD,TURN RIGHT INTO BURGERSFORTH TAXI RANK DROP OFF AND LOAD AND RETURN BACK SAME ROUTE TO SPRINGS TAXI RANK.
- 7.1.1.7. SPRINGS MAIN TAXI RANK (Origin), Jane Furse Taxi rank(Ngwaritsi) (Destination) -GPEMM(SLDTA)2114(1001OG5000ZM10124044)FROM SPRINGS TAXI RANK LOAD, TURN LEFT INTO FIRST STREET, TURN RIGHT INTO FIRST AVENUE, TURN LEFT INTO BOKSBURG ROAD, AND TURN RIGHT INTO WELGEDACHT R555, TURN RIGHT INTO STOFBERG ROAD,PROCEED STRAIGHT AND JOIN WITBANK ROAD N12,OFF RAMP,AND TURN LEFT INTO BRONKHORSTPRUIT ROAD R42,TURN RIGHT INTO GROBLERSDAL ROAD R25,PROCEED STRAIGHT INTO THE FOLLOWING TOWNS: VERINA DROP OFF,PROCEED STRAIGHT INTO DENNILTON DROP OFF,TURN RIGHT INTO GLOBLERSDAL ROAD R33,PROCEED STRAIGHT INTO GLOBLERSDAL TAXI RANK DROP OFF AND LOAD,PROCEED STRAIGHT INTO MOTETEMA ROAD D1547,PROCEED STRAIGHT INTO TAFELKOP DROP OFF,ELUCAU DROP OFF AND LOAD,SEPHAKU MONSTERLOOS DROP OFF AND LOAD,VLEISCHBOOM DROP OFF AND LOAD,NEBO DROP OFF AND LOAD ,POKWANE DROP OFF ANDLOAD,GLENCOWIE,PROCEED STRAIGHT AND TURN RIGHT INTO LEBOWAKGOMO ROAD, INTO JANE FURSE TAXI RANK DROP OFF AND LOAD AND RETURN BACK SAME ROUTE TO SPRINGS TAXI RANK.
- 7.1.1.8. SPRINGS MAIN TAXI RANK (Origin), Pietersburg Central (Pietersburg) (Destination) -GPEMM(SLDTA)2115(1001OG52090G10124045)FROM SPRINGS TAXI RANK LOAD,TURN LEFT INTO FIRST STREET,TURN RIGHT INTO FIRST AVENUE,TURN LEFT INTO BOKSBURG ROAD,PROCEED STRAIGHT INTO FOURTH AVENUE,TURN RIGHT INTO PAUL KRUGER ROA,PROCEED STRAIGHT INTO PETIT R51 BAPSFONTEIN ROAD R25,PROCEED STRAIGHT INTO BRONKHORSTPRUIT,TURN LEFT INTO IKANDUSTRIA /CULLINAN ROAD R513/R568,PROCEED STRAIGHT AND JOIN LIBANGENI ROAD,TURN RIGHT INTO SIYABUSWA/MARBLEHALL

R573,TURN LEFT INTO ROADTAN ROAD N11,TURN RIGHT INTO IMMERPAN ZEBEDIELA ROAD DROP OFF ALONG THE ROUTE,PROCEED STRAIGHT INTO LEBOWAKGOMO ROAD DROP OFF ALONG THE ROUTE,TURN RIGHT INTO POLOKWANE ROAD R101,PROCEED STRAIGHT AND JOIN N1,PROCEED STRAIGHT INTO SMUTS STREET,PROCEED STRAIGHT INTO GROBLER STREET,TURN LEFT INTO DAHL STREET,TURN RIGHT INTO PRIME SUPERMARKET TAXI RANK DROP OFF AND LOAD AND RETURN BACK SAME ROUTE TO SPRINGS MAIN TAXI RANK.

- 7.1.1.9. SPRINGS MAIN TAXI RANK (Origin), Pietersburg Central (Pietersburg) (Destination) -GPEMM(SLDTA)2115A1(1001OG52090G10124047)FROM SPRINGS TAXI RANK LOAD,TURN LEFT INTO FIRST STREET,TURN RIGHT INTO FIRST AVENUE,TURN LEFT INTO BOKSBURG ROAD,PROCEED STRAIGHT INTO FOURTH AVENUE,TURN RIGHT INTO PAUL KRUGER ROA,PROCEED STRAIGHT INTO PETIT R51,TURN LEFT INTO SPRINGS ROAD,TURN RIGHT INTO PRETORIA ROAD M44,TURN LEFT INTO BIRCH STREET M32,PROCEED STRAIGHT AND JOIN ELM ROAD,PROCEED AND JOIN THIRD AVENUE BRADEL,TURN RIGHT INTO HIGHT ROAD,M57/23,TURN RIGHT INTO PRETORIA ROAD R21,PROCEED STRAIGHT AND JOIN DANI JOUBERT N1,PROCEED INTO PHUMLANI PLAZA,PROCEED STRAIGHT INTO CAROUSEL PLAZA,PROPCEED STRAIGHT INTO KRANSKOP NYL PLAZA,PROCEED STRAIGHT INTO STREET,PROCEED STRAIGHT INTO GROBLER STREET,TURN LEFT INTO DAHL STREET,TURN RIGHT INTO PRIME SUPERMARKET TAXI RANK DROP OFF AND LOAD AND RETURN BACK SAME ROUTE TO SPRINGS MAIN TAXI RANK.
- 7.1.1.1 SPRINGS MAIN TAXI RANK (Origin), Kwamhlanga (Kwamahlanga) (Destination) -GPEMM(SLDTA)2117(10010G8201D610124180)FROM SPRINGS TAXI RANK LOAD,TURN LEFT INTO FIRST STREET,TURN RIGHT INTO FIRST AVENUE,TURN LEFT INTO BOKSBURG ROAD, AND TURN RIGHT INTO WELGEDACHT R555 ,TURN RIGHT INTO STOFBERG ROAD,PROCEED STRAIGHT AND JOIN WITBANK ROAD,PROCEED STRAIGHT INTO PERSIDA DROP OFF AND LOAD,PROCEED STRAIGHT INTO SANDRA DROP OFF AND LOAD,PROCED STRAIGHT INTO ELOFF DROP OFF AND LOAD,PROCEED STRAIGHT INTO DELMAS, PROCEED STRAIGHT INTO SAREL CILLIERS STREET,TURN LEFT INTO VAN DER WALT STREET,PROPCEED STRAIGHT AND JOIN BRONKHORSTPRUIT ROAD R42,TURN RIGHT INTO BRONKHORSTPRUIT ROAD R25,TURN LEFT NTO DE LAEY STREET,TURN RIGHT INTO EKANDUSTRIA /CULLINAN ROAD R568/R513,TURN RIGHT INTO LIBANGENI R568,PROCEED INTO EKNGAL DROP OFF,PROCEED STRAIGHT INTO KWA MHLANGA TAXI RANK DROP OFF AND LOAD AND RETURN BACK SAME ROUTE TO SPRINGS TAXI RANK.

7.1.1.1 SPRINGS MAIN TAXI RANK (Origin), Marble Hall (Marblehall) (Destination) -GPEMM(SLDTA)2121(10010G5201N610124275)FROM SPRINGS TAXI RANK LOAD, TURN LEFT INTO FIRST STREET, TURN RIGHT INTO FIRST AVENUE, TURN LEFT INTO BOKSBURG ROAD, AND TURN RIGHT INTO WELGEDACHT R555, TURN RIGHT INTO STOFBERG ROAD, PROCEED STRAIGHT AND JOIN WITBANK ROAD N12,OFF RAMP, AND TURN LEFT INTO BRONKHORSTPRUIT ROAD R42, TURN RIGHT INTO GROBLERSDAL ROAD R25, PROCEED STRAIGHT INTO THE FOLLOWING TOWNS: VERINA DROP OFF, PROCEED STRAIGHT INTO DENNILTON DROP OFF, TURN LEFT INTO MARBLE HALL R33, AT T-JUNCTION PROCEED STRAIGHT AND TURN RIGHT INTO MARBLE HALL TAXI RANK DROP OFF AND LOAD AND RETURNBACK SAME ROUTE TO SPRINGS MAIN TAXI RANK.

- 7.1.1.1 SPRINGS MAIN TAXI RANK (Origin), Nelspruit (Nelspruit) (Destination) -GPEMM(SLDTA)2124(1001OG8207RO10124575)FROM SPRINGS MAIN TAXI RANK LOAD, TURN LEFT INTO FIRST STREET, TURN RIGHT TO FIRST AVENUE, TURN LEFT INTO BOKSBURG ROAD, TURN RIGHT INTO WELGEDAGT ROAD (R555,)TURN RIGHT INTO WITBANK N12, PROCEED AND PASS MIDDELBURG TOLL PLAZA, PROCEED STRAIGHT INTO BELFAST, MACHADODORP PLAZA N4, TURN LEFT INTO HARDEKOOL STREET, PROCEED STRAIGHT AND JOIN OLD PRETORIA ROAD, PROCEED STRAIGHT AND JOIN ANDREW STREET INTO NELSPRUIT TAXI RANK DROP OFF AND LOAD AND RETURN BACK SAME ROUTE TO SPRINGS MAIN TAXI RANK.
- 7.1.1.1 SPRINGS MAIN TAXI RANK (Origin), Ermelo (Ermelo) (Destination) -GPEMM(SLDTA)2125(10010G82026010124576)FROM SPRINGS MAIN TAXI RANK LOAD, TURN LEFT INTO FIRST STREET, TURN RIGHT INTO FIRST AVENUE, PROCEED STRAIGHT INTO ERMELO ROAD R29, PROCEED STRAIGHT AND PASS THE FOLLOWING TOWNS: DEVON, LEANDRA, PROCEED STRAIGHT INTO NODA STREET, PROCEED STRAIGHT AND JOIN N17, PROCEED STRAIGHT AND PASS KINROSS, PROCEED STRAIGHT INTO VOORTREKKER STREET, PROCEED STRAIGHT INTO MAIN ROAD, PROCEED STRAIGHT AND JOIN RASOL MALEK, PROCEED STRAIGHT AND PASS TRICHARD WITH VOORTREKKER, PROCEED STRAIGHT INTO VISSER STREET, PROCEED STRAIGHT BACK TO N17, TURN RIGHT INTO EEUFEES STREET IN BETHAL, TURN LEFT INTO CLECO STREET, TURN RIGHT INTO CLECO STREET, TURN RIGHT INTO SCHEEPERS STREET, PROCEED STRAIGHT WITH N17 ERMELO, TURN LEFT INTO OOSTHUIZEN STREET, TURN RIGHT INTO ENNIS STREET INTO ERMELO TAXI RANK DROP OFF AND LOAD AND RETURN BACK SAME ROUTE TO SPRINGS MAIN TAXI RANK.
- 7.1.1.1 SPRINGS MAIN TAXI RANK (Origin), Piet Retief (Piet Retief) (Destination) -

GPEMM(SLDTA)2126(10010G8201I410124577)FROM SPRINGS MAIN TAXI RANK LOAD, TURN LEFT INTO FIRST STREET, TURN RIGHT INTO FIRST AVENUE, PROCEED STRAIGHT INTO ERMELO ROAD R29, PROCEED STRAIGHT AND PASS THE FOLLOWING TOWNS: DEVON, LEANDRA, PROCEED STRAIGHT INTO NODA STREET, PROCEED STRAIGHT AND JOIN N17, PROCEED STRAIGHT AND PASS KINROSS, PROCEED STRAIGHT INTO VOORTREKKER STREET, PROCEED STRAIGHT INTO MAIN ROAD, PROCEED STRAIGHT AND JOIN RASOL MALEK, PROCEED STRAIGHT AND PASS TRICHARD WITH VOORTREKKER, PROCEED STRAIGHT INTO VISSER STREET, PROCEED STRAIGHT BACK TO N17, TURN RIGHT INTO EEUFEES STREET IN BETHAL, TURN LEFT INTO CLECO STREET, TURN RIGHT INTO CLECO STREET, TURN RIGHT INTO SCHEEPERS STREET, PROCEED STRAIGHT WITH N17 ERMELO, PROCEED STRAIGHT INTO JOUBERT STREET, TURN RIGHT INTO MURRAY STREET, TURN LEFT INTO TAUTE STREET, TURN RIGHT INTO KERK STREET, TURN LEFT INTO VOORTREKKER STREET, PROCEED STRAIGHT INTO N2, PROCEED STRAIGHT INTO KERK STREET IN PIET RETIEF, TURN RIGHT INTO BRAND STREET TURN RIGHT INTO MARK STREET TURN RIGHT INTO PIET RETIEF TAXI RANK DROP OFF AND LOAD AND RETURN BACK SAME ROUTE TO SPRINGS MAIN TAXI RANK.

7.1.1.1 SPRINGS MAIN TAXI RANK (Origin), Piet Retief (Piet Retief) (Destination) -

GPEMM(SLDTA)2126A1(1001OG8201I410124579)FROM SPRINGS MAIN TAXI RANK LOAD, TURN LEFT INTO FIRST STREET, TURN RIGHT INTO FIRST AVENUE, PROCEED STRAIGHT INTO ERMELO ROAD R29, PROCEED STRAIGHT AND PASS THE FOLLOWING TOWNS: DEVON, LEANDRA, PROCEED STRAIGHT INTO NODA STREET, PROCEED STRAIGHT AND JOIN N17, PROCEED STRAIGHT AND PASS KINROSS, PROCEED STRAIGHT INTO VOORTREKKER STREET, PROCEED STRAIGHT INTO MAIN ROAD, PROCEED STRAIGHT AND JOIN RASOL MALEK, PROCEED STRAIGHT AND PASS TRICHARD WITH VOORTREKKER, PROCEED STRAIGHT INTO VISSER STREET, PROCEED STRAIGHT BACK TO N17, TURN RIGHT INTO EEUFEES STREET IN BETHAL, TURN LEFT INTO CLECO STREET, TURN RIGHT INTO CLECO STREET, TURN RIGHT INTO SCHEEPERS STREET, PROCEED STRAIGHT WITH N17 ERMELO, PROCEED STRAIGHT INTO JOUBERT N STREET, TURN RIGHT INTO SLUITER STREET, TURN LEFT INTO WEGDEWOOD STREET, TU PROCEED STRAIGHT INTO KERK STREET IN PIET RETIEF, TURN RIGHT INTO BRAND STREET TURN RIGHT INTO MARK STREET TURN RIGHT INTO PIET RETIEF TAXI RANK DROP OFF AND LOAD AND RETURN BACK SAME ROUTE TO SPRINGS MAIN TAXI RANK.

- 7.1.1.1 SPRINGS MAIN TAXI RANK (Origin), Secunda Taxi Rank(Secunda) (Destination) -GPCOJ(SLDTA)2103(1001OG8000RL10124939)FROM SPRINGS MAIN TAXI RANK LOAD, TURN LEFT INTO FIRST STREET, TURN RIGHT INTO FIRST AVENUE, PROCEED AND JOIN 3RD STREET, TURN LEFT INTO ERMELO ROAD R29,PROCEED STRAIGHT AND TURN RIGHT INTO ANCHOR ROAD, TURN LEFT INTO N17,PROCEED STRAIGHT AND TURN RIGHT INTO STANDERTON ROAD R50,PROCEED STRAIGHT AND TURN LEFT INTO KINROSS MINE ROAD, TURN RIGHT INTO STANDERTON ROAD R546,PROCEED STRAIGHT AND RIGHT INTO EMBHALENHLE TAXI RANK DROP OFF AND LOAD AND RETURN BACK SAME ROUTE TO SPRINGS MAIN TAXI RANK.
- 7.1.1.1 SPRINGS MAIN TAXI RANK (Origin), Secunda Taxi Rank(Secunda) (Destination) -GPCJ(SLDTA)2103.A1(1001OG8000RL10124941)FROM SPRINGS MAIN TAXI RANK LOAD,TURN LEFT INTO FIRST STREET,TURN RIGHT INTO FIRST AVENUE, PROCEED AND JOIN 3RD STREET,TURN L EFT INTO ERMELO ROAD R29,PROCEED STRAIGHT AND PASS DEVON,LESLEY,TURN RIGHT INTO R547 OLD STANDERTON ROAD,TURN LEFT INTO EVANDER R580,TURNLEFT INTO SECUNDA ROAD,TURN RIGHT INTO PAUL KRUGER ROAD,TURN LEFT INTO SECUNDA TAXI RANK DROP OFF AND LOAD AND RETURN BACK SAME ROUTE TO SPRINGS MAIN TAXI RANK.

7.1.1.1 SPRINGS MAIN TAXI RANK (Origin), Ladysmith (Ladysmith/Emnambithi) (Destination) -GPEMM(SLDTA)2118(10010G2202DH10124949)FROM SPRINGS TAXI RANK LOAD, TURN LEFT INTO FIRST STREET, TURN RIGHT INTO FIRST AVENUE, TURN RIGHT INTO ERMELO ROAD R29, TURN RIGHT INTO WIT ROAD M63, PROCEED STRAIGHT INTO NIGEL R51, PROCEED STRAIGHT AND JOIN HEIDELBURG ROAD R42, TURN LEFT INTO N3 ,OFF RAMP INTO BALFOUR R23, PASS GRYLINGSTAD, TURN LEFT INTO NELSON MANDELA DRIVE, PROCEED STRAIGHT AND JOIN VOLKRAST R23, PROCEED STRAIGHT INTO DAN PIENAAR, TURN LEFT INTO JOUBERT STREET, TURN RIGHT INTO LANGSNEK STREET, TURN LEFT INTO VOLKRAST TAXI RANK DROP OFF, TURN LEFT INTO ALLEN STREET, TURN RIGHT INTO KERKLAND STREET, TURN RIGHT INTO VOORTREKKER STREET, PROCEED STRAIGHT INTO NEW CASTLE ROAD N11./ R34, PROCEED STRAIGHT WITH VOORTREKKER STREET INTO NEW CASTLE TAXI RANK DROP OFF, PROCEED STRAIGHT WITH VOORTREKKER STREET, INTO NEW CASTLE TAXI RANK DROP OFF, PROCEED STRAIGHT WITH VOORTREKKER STREET, INTO KERKLAND STREET, TURN RIGHT INTO ALLEN STREET, PROCEED STRAIGHT INTO LADYSMITH ROAD N11, TURN LEFT INTO R68 DUNDEE ROAD, PROCEED STRAIGHT INTO KARREL LANDMAN STREET PROCEED STRAIGHT INTO MITO VICTORIA STREET. PROCEED STRAIGHT INTO DINDEE MAIN TAXI RANK

STREET, PROCEED STRAIGHT INTO VICTORIA STREET, PROCEED STRAIGHT INTO DUNDEE MAIN TAXI RANK DROP OFF, TURN RIGHT INTO WILSON STREET, PROCEED STRAIGHT INTO GREYTOWN ROAD R33, PROCEED STRAIGHT INTO POMEROY STREET, TURN LEFT INTO POMEROY TAXI RANK DROP OFF, RETURN BACK TO POMEROY ROAD R33, PROCEED STRAIGHT INTO CHIEFS SKRAAL DROP OFF ALONG THE ROUTE, PROCEED STRAIGHT INTO NGIDI STORE DROP OFF, PROCEED STRAIGHT INTO TUGELA FERRY MAIN STREET, TURN LEFT INTO INKANYEZI CASH & CARRY COMPLEX, INTO TUGELA FERRY TAXI RANK DROP OFF AND LOAD AND RETURN BACK SAME ROUTE TO SPRINGS TAXI RANK.

7.1.1.1 SPRINGS MAIN TAXI RANK (Origin), Leandra/Leslie (Highveld East Rural) (Destination) -GPEMM(SLDTA)2119(10010G8203DS10124951)FROM SPRINGS TAXI RANK LOAD,TURN LEFT INTO FIRST STREET,TURN RIGHT INTO FIRST AVENUE,TURN RIGHT INTO ERMELO ROAD R29,PROCEDD STRAIGHT INTO DEVON DROP OFF AND LOAD ,TURN RIGHT INTO STANDERTON ROAD,R50,PROCEED STRAIGHT INTO LESLEY ,PROCEED STRAIGHT INTO LEBOHANG TAXI RANK DROP OFF AND LOAD AND RETURN BACK SAME ROUTE TO SPRINGS MAIN TAXI RANK.

7.1.1.2 SPRINGS MAIN TAXI RANK (Origin), Umtata Main Rank (Destination) -GPEMM(SLDTA)2203A2(1001OG30014B10170454)FROM SPRINGS MAIN TAXI RANK LOAD, TURN RIGHT INTO FIRST STREET, TURN RIGHT INTO MAIN REEF ROAD, TURN LEFT INTO PLANTATION ROAD, TURN RIGHT INTO

WEST ROAD, TURN LEFT INTO THEMA ROAD, TURN RIGHT INTO JOB MASEKO ROAD, TURN LEF INTO 12TH ROAD, PROCEED STRAIGHT AND TURN RIGHT INTO GELUKSDAL ROAD, TURN LEFT INTO HEIDELBURG ROAD PROCEED STRAIGHT WITH N1, PASS KROONSTAD, VENTERSBURG, PARYS, PROCEED STRAIGHT INTO WYNBURG, PROCEED STRAIGHT INTO BLOEMFONTEIN TURN LEFT INTO N6, PROCEED STRAIGHT INTO RIEDERSBURG, PASS SMITHFIELD DROP OFF, ROUXVILLE DROP OFF, PROCEED STRAIGHT INTO ALIWAL NORTH DROP OFF, PROCEED STRAIGHT INTO JAMES TOWN DROP OFF, PROCEED STRAIGHT INTO QUEENSTOWN DROP OFF, PROCEED STRAIGHT AND TURN RIGHT INTO ROP OFF, PROCEED STRAIGHT INTO STRAIGHT AND TURN RIGHT INTO TSOMO, PROCEED STRAIGHT INTO NQAMAKHWE DROP OFF, PROCEED STRAIGHT INTO BUTTERWORTH, PROCEED STRAIGHT AND TURN LEFT INTO IDUTYWA, PROCEED STRAIGHT AND JOIN NELSON MANDELA DRIVE, LEFT INTO YORK ROAD, INTO UMTATA EAGLES STREET TEMPORARY ALLOCATED TAXI RANK DROP OFF AND LOAD. RETURN ROUTE: LOAD AT IDUTYWA, BUTTERWORTH, COFIMVABA AND RETURN BACK SAME ROUTE TO

RETURN ROUTE: LOAD AT IDUTYWA, BUTTERWORTH, COFIMVABA AND RETURN BACK SAME ROUTE TO SPRINGS MAIN TAXI RANK.

7.1.1.2 SPRINGS MAIN TAXI RANK (Origin), Kwaggafontein (Thembisile Rural) (Destination) -GPEMM(STA)(SLDTA)2201(1001OG8200UG10170458)FROM SPRINGS MAIN TAXI RANK LOAD, TURN LEFT INTO FIRST STREET, TURN RIGHT TO FIRST AVENUE, TURN LEFT INTO SECOND STREET, TURN RIGHT WELGEDAGT ROAD (R555,)TURN RIGHT INTO N12 WITBANK, PROCEED STRAIGHT AND OFFRAMP INTO R25,BRONKHORSTPRUIT ROAD, DROP OFF ALONG THE ROUTE, PROCEED STRAIGHT AND TURN RIGHT INTO BAPSFONTEIN ROAD R25,PROCEED STRAIGHT AND TURN LEFT INTO CULLINAN ROAD, TURN RIGHT INTO ENKANDASTRIA ROAD R513,DROP OFF AT FOURWAY STOP AND ALONG THE ROUTE,PROCEED STRAIGHT INTO FOURWAY STOP DROP OFF, TURN RIGHT INTO MOLOTO ROAD DROP OFF, PROCEED STRAIGHT INTO KWAGAFONTEIN,TURN RIGHT INTO KWAGGA C, INTO KWAGAFONTEIN PLAZA TAXI RANK DROP OFF AND LOAD.

RETURN ROUTE: FROM RETURN BACK SAME ROUTE UNTIL WELGEDACHT ROAD, TURN LEFT INTO 3RD STREET, TURN RIGHT INTO FIRST AVENUE, TURN LEFT INTO FIRST STREET, INTO SPRINGS MAIN TAXI RANK.

7.1.1.2 SPRINGS MAIN TAXI RANK (Origin), Kwaggafontein (Thembisile Rural) (Destination) - GPEMM(STA) (SLDTA) 2201A1(1001OG8200UG10170460)FROM SPRINGS MAIN TAXI RANK LOAD, TURN LEFT INTO FIRST STREET, TURN RIGHT TO FIRST AVENUE, TURN LEFT INTO FOURTH AVENUE, TURN RIGHT INTO PAUL KRUGER ROAD, PROCEED STRAIGHT AND JOIN PETITE ROAD R51, PROCEED STRAIGHT INTO BAPSFONTEIN R25, PROCEED STRAIGHT INTO BRONKHORSTSPRUIT, TURN LEFT INTO ENKANDASTRIA CULLINAN, PROCEED STRAIGHT INTO LIBA NGENI ROAD, TURN RIGHT INTO MOLOTO ROAD DROP OFF, PROCEED STRAIGHT INTO KWAGAFONTEIN, TURN RIGHT INTO KWAGGA C, INTO KWAGAFONTEIN PLAZA TAXI RANK DROP OFF AND LOAD.

RETURN ROUTE: FROM RETURN BACK SAME ROUTE UNTIL FOURTH AVENUE, PROCEED STRAIGHT AND JOIN BOKSBURG STREET, TURN RIGHT INTO 3RD STREET, TURN RIGHT INTO SECOND STREET, TURN RIGHT INTO FIRST STREET INTO SPRINGS MAIN TAXI RANK.

7.1.1.2 SPRINGS MAIN TAXI RANK (Origin), Umtata Main Rank (Destination) - GPEMM(STA) (SLDTA) 2203(1001OG30014B10170461)FRÓM SPRINGS MAIN TAXI RANK LOAD TURN RIGHT INTÓ FIRST STREET TURN RIGHT INTO MAIN REEF ROAD, TURN LEFT INTO PLANTATION ROAD, TURN RIGHT INTO WEST ROAD, TURN LEFT INTO THEMA ROAD, TURN RIGHT INTO JOB MASEKO ROAD, TURN LEF INTO 12TH ROAD, PROCEED STRAIGHT AND TURN RIGHT INTO GELUKSDAL ROAD, TURN LEFT INTO HEIDELBURG ROAD, TURN LEFT INTO N3, PROCEED STRAIGHT AND OFF RAMP INTO PIETERMARITZBURG, TURN RIGHT INTO ALBERT LUTHULI STREET, PROCEED STRAIGHT AND TURN LEFT INTO CHURCH STREET, PROCEED STRAIGHT AND TURN RIGHT INTO R56, PROCEED STRAIGHT INTO RICHMOND, PROCEED STRAIGHT AND PASS IXOPO, UMZIMKHULU DROP OFF, KOKSTAD DROP OFF, PROCEED STRAIGHT INTO N2, PROCEED STRAIGHT INTO PHAKADE DROP OFF, PROCEED STRAIGHT INTO BIZANA DROP OFF, PROCEED STRAIGHT INTO FLAGSTAFF DROP OFF ALONG THE ROUTE, PROCEED STRAIGHT INTO LUSIKISIKI DROP OFF, PROCEED STRAIGHT INTO MOUNT AYLIFF DROP OFF, PROCEED STRAIGHT AND JOIN N2, PROCEED STRAIGHT INTO MOUNT FRERE DROP OFF, PROCEED STRAIGHT INTO QUMBU DROP OFF ALONG THE ROUTE, PROCEED STRAIGHT AND TURN RIGHT INTO T21, INTO TSOLO TAXI RANK DROP OFF, TURN RIGHT INTO N2, PROCEED STRAIGHT INTO UMTATA.TURN RIGHT INTO MADEIRA STREET.TURN RIGHT INTO ELLIOT STREET.INTO UMTATA EAGLES STREET TEMPORARY ALLOCATED TAXI RANK(UMTATA) DROP OFF AND LOAD.

RETURN ROUTE: LOAD AT BIZANA, FLAGSTAFF, MATATIELE AND RETURN BACK SAME ROUTE TO SPRINGS MAIN TAXI RANK.

7.1.1.2 SPRINGS MAIN TAXI RANK (Origin), Umtata NU (King Sabata Dalindyebo Rural) (Destination) - GPEMM(STA) (SLDTA) 2203A2(1001OG3202US10170464)FROM SPRINGS MAIN TAXI RANK LOAD,TURN RIGHT INTO FIRST

STREET, TURN RIGHT INTO MAIN REEF ROAD, TURN LEFT INTO PLANTATION ROAD, TURN RIGHT INTO WEST ROAD, TURN LEFT INTO THEMA ROAD, TURN RIGHT INTO JOB MASEKO ROAD, TURN LEF INTO 12TH ROAD, PROCEED STRAIGHT AND TURN RIGHT INTO GELUKSDAL ROAD, TURN LEFT INTO HEIDELBURG ROAD PROCEED STRAIGHT WITH N1, PASS KROONSTAD, VENTERSBURG, PARYS, PROCEED STRAIGHT INTO WYNBURG, PROCEED STRAIGHT INTO BLOEMFONTEIN TURN LEFT INTO N6, PROCEED STRAIGHT INTO RIEDERSBURG, PASS SMITHFIELD DROP OFF, ROUXVILLE DROP OFF, PROCEED STRAIGHT INTO ALIWAL NORTH DROP OFF, PROCEED STRAIGHT INTO JAMES TOWN DROP OFF, PROCEED STRAIGHT INTO QUEENSTOWN DROP OFF, PROCEED STRAIGHT INTO TSOMO, PROCEED STRAIGHT INTO RIGHT INTO NQAMAKHWE DROP OFF , PROCEED STRAIGHT AND TURN RIGHT INTO TSOMO, PROCEED STRAIGHT INTO NQAMAKHWE DROP OFF , PROCEED STRAIGHT INTO BUTTERWORTH, PROCEED STRAIGHT AND TURN LEFT INTO IDUTYWA, PROCEED STRAIGHT AND JOIN NELSON MANDELA DRIVE, LEFT INTO YORK ROAD, INTO UMTATA EAGLES STREET TEMPORARY ALLOCATED TAXI RANK DROP OFF AND LOAD . RETURN ROUTE: LOAD AT IDUTYWA, BUTTERWORTH, COFIMVABA AND RETURN BACK SAME ROUTE TO SPRINGS MAIN TAXI RANK.

- 7.1.1.2 SPRINGS MAIN TAXI RANK (Origin), Piet Retief (Piet Retief) (Destination) GPEMM(STA) (SLDTA) 2208(1001OG82011410170465)FROM SPRINGS MAIN TAXI RANK LOAD, TURN LEFT INTO FIRST STREET, TURN RIGHT INTO FIRST AVENUE, PROCEED STRAIGHT INTO ERMELO ROAD R29, PROCEED STRAIGHT AND PASS THE FOLLOWING TOWNS: DEVON, PROCEED STRAIGHT INTO LEANDRA, PROCEED STRAIGHT INTO NAUDE STREET, PROCEED STRAIGHT AND JOIN N17, PROCEED STRAIGHT AND PASS KINROSS, PROCEED STRAIGHT INTO VOORTREKKER STREET, PROCEED STRAIGHT INTO MAIN ROAD, PROCEED STRAIGHT AND JOIN RASOL MALEK, PROCEED STRAIGHT AND PASS TRICHARD WITH VOORTREKKER, PROCEED STRAIGHT INTO VISSER STREET, PROCEED STRAIGHT BACK TO N17, TURN RIGHT INTO EEUFEES STREET IN BETHAL, TURN LEFT INTO CLECO STREET, TURN LEFT INTO SCHEEPERS STREET, PROCEED STRAIGHT WITH N17 ERMELO, PROCEED AND JOIN LOTHAIR ROAD R33 OFFLOAD, PROCEED TO FERNIE TAXI RANK OFFLOAD, PROCEED TO MAYFLOWER OFFLOAD, PROCEED TO DUNDONALD TAXI RANK OFFLOAD, PROCEED TO EXAMPLE TO DUNDONALD TAXI RANK OFFLOAD, PROCEED TO EXAMPLE TO SCHEEPERS SAME ROUTE TO SPRINGS MAIN TAXI RANK.
- 7.1.1.2 SPRINGS MAIN TAXI RANK (Origin), Umtata NU (King Sabata Dalindyebo Rural) (Destination) -GPEMM(STA)2203A1(1001OG3202US10170468)FROM SPRINGS MAIN TAXI RANK LOAD, TURN RIGHT INTO FIRST STREET, TURN RIGHT INTO MAIN REEF ROAD, TURN LEFT INTO PLANTATION ROAD, TURN RIGHT INTO WEST ROAD, TURN LEFT INTO THEMA ROAD, TURN RIGHT INTO JOB MASEKO ROAD, TURN LEF INTO 12TH ROAD, PROCEED STRAIGHT AND TURN RIGHT INTO GELUKSDAL ROAD, TURN LEFT INTO HEIDELBURG ROAD, TURN LEFT INTO N3, PROCEED STRAIGHT AND PASS HEIDELBURG, VILLIERS, WARDEN, HARRY SMITH, ESCOURT, MOOI RIVER, HOWICK, OFF RAMP INTO R99, TURN RIGHT INTO BULWER R617, DROP OFF PROCEED STRAIGHT AND JOIN R617, PROCEED STRAIGHT INTO UNDERBERG, DROP OFF, PROCEED STRAIGHT INTO SWARTBERG DROP, PROCEED STRAIGHT INTO CEDARVILLE DROP OFF, PROCEED STRAIGHT INTO MATATIELE DROP OFF, PROCEED STRAIGHT INTO N2, KOKSTAD DROP OFF, PROCEED STRAIGHT INTO N2, PROCEED STRAIGHT INTO PHAKADE R61, DROP OFF, PROCEED STRAIGHT INTO BIZANA DROP OFF.PROCEED STRAIGHT INTO FLAGSTAFF DROP OFF ALONG THE ROUTE.PROCEED STRAIGHT INTO LUSIKISIKI DROP OFF, PROCEED STRAIGHT INTO MOUNT AYLIFF DROP OFF, PROCEED STRAIGHT AND JOIN N2, PROCEED STRAIGHT INTO MOUNT FRERE DROP OFF, PROCEED STRAIGHT INTO QUMBU DROP OFF ALONG THE ROUTE, PROCEED STRAIGHT AND TURN RIGHT INTO T21, INTO TSOLO TAXI RANK DROP OFF, TURN RIGHT INTO N2, PROCEED STRAIGHT INTO UMTATA, TURN RIGHT INTO MADEIRA STREET, TURN RIGHT INTO ELLIOT STREET, INTO EAGLES STREET TEMPORARY ALLOCATED TAXI RANK (UMTATA) DROP OFF AND LOAD.

RETURN ROUTE: LOAD AT MATATIELE AND RETURN BACK SAME ROUTE TO SPRINGS MAIN TAXI RANK.

7.1.1.2 SPRINGS MAIN TAXI RANK (Origin), Piet Retief (Piet Retief) (Destination) -

GPEMM(SLDTA)2126A2(1001OG8201I410172890)FROM SPRINGS MAIN TAXI RANK LOAD.TURN LEFT INTO FIRST STREET, TURN RIGHT INTO FIRST AVENUE, PROCEED STRAIGHT INTO ERMELO ROAD R29, PROCEED STRAIGHT AND PASS THE FOLLOWING TOWNS: DEVON, LEANDRA, PROCEED STRAIGHT INTO NODA STREET.PROCEED STRAIGHT AND JOIN N17.PROCEED STRAIGHT AND PASS KINROSS.PROCEED STRAIGHT INTO VOORTREKKER STREET, PROCEED STRAIGHT INTO MAIN ROAD, PROCEED STRAIGHT AND JOIN RASOL MALEK, PROCEED STRAIGHT AND PASS TRICHARD WITH VOORTREKKER, PROCEED STRAIGHT INTO VISSER STREET, PROCEED STRAIGHT BACK TO N17, TURN RIGHT INTO EEUFEES STREET IN BETHAL, TURN LEFT INTO CLECO STREET, TURN RIGHT INTO CLECO STREET, TURN RIGHT INTO SCHEEPERS STREET, PROCEED STRAIGHT WITH N17 ERMELO, TURN LEFT INTO OOSTHUIZEN STREET, TURN RIGHT INTO ENNIS STREET TURN LEFT INTO NAUDE TURN LEFT INTO NAUDE STREET TURN RIGHT INTO JOUBERT STREET, TURN LEFT INTO PIET RETIEF ROAD N12, TURN RIGHT INTO INDUSTRIA ROAD, TURN LEFT INTO BORDER STREET, TURN LEFT INTO VOORTREKKER ROAD, PROCEED STRAIGHT INTO PIET RETIEF ROAD N12, PROCEED STRAIGHT INTO KERK STREET, TURN LEFT INTO BRAND STREET, PROCEED STRAIGHT INTO MAHAMBA BORDER POST.PROCEED STRAIGHT AND JOIN MR 9.PROCEED STRAIGHT INTOI NHLANGANO HLATHIKHULU ROAD, TURN RIGHT INTO NHLANGANO ROAD MR11, TURN RIGHT INTO NHLANGANO TAXI RANK DROP OFF AND LOAD

RETURN ROUTE: A1 FROM N17 TURN WITS RIFLE DRIVE, TURN RIGHT INTO RUSSEL ROAD, PROCEED AND

JOIN LAKE ROAD, PROCEED AND JOIN JOUBERT STREET, PROCEED AND JOIN PRESIDENT STREET, TURN RIGHT INTO GEORGE STREET, LEFT INTO VICTORIA ROAD, TURN RIGHT INTO OOSTHUIZEN ROAD, TURN LEFT INTO RAILWAY STREET, TURN RIGHT INTO GERMISTON TAXI RANK, OFFLOAD ONLY AND RETURN BACK TO SPRINGS TAXI RANK EMPTY. A2 FROM N17 OFFRAMP INTO WEMMER PAN ROAD, TURN LEFT INTO FENNEL ROAD, TURN RIGHT INTO ROSSETENVILLE ROAD, PROCEED AND JOIN VON WILLIGH STREET, TURN LEFT INTO PLAIN AND OFFLOAD AT CORNER PLAIN AND WANDERERS STREET AND RETURN BACK TO SPRINGS EMPTY.

- 7.2.) Current List of Routes
- 7.2.1.) Long distance service
- 7.2.1.1. SPRINGS MAIN TAXI RANK (Origin), Witbank (Witbank) (Destination) -GPEMM(SLDTA)2108(1001OG8203FF10124035)FROM SPRINGS MAIN TAXI RANK LOAD, TURN LEFT INTO FIRST STREET, TURN RIGHT TO FIRST AVENUE, TURN LEFT INTO BOKSBURG ROAD, TURN RIGHT INTO WELGEDAGT ROAD (R555,)TURN RIGHT INTO STOFBERG ROAD, PROCEED STRAIGHT AND PASS THE FOLLOWING TOWNS : PERSIDA, ELOFF, DELMAS, OGIES DROP OFF, BLACKHILL DROP OFF, PROCEED STRAIGHT AND JOIN EADIE STREET, TURN LEFT INTO BURGER STREET, TURN RIGHT INTO ROGER STREET, TURN RIGHT INTO WITBANK TAXI RANK AND RETURN BACK SAME ROUTE TO SPRINGS MAIN TAXI RANK .
- 7.2.1.2. SPRINGS MAIN TAXI RANK (Origin), Witbank (Witbank) (Destination) -GPEMM(SLDTA)2108A1(1001OG8203FF10124036)FROM SPRINGS MAIN TAXI RANK LOAD, TURN LEFT INTO FIRST STREET, TURN RIGHT TO FIRST AVENUE, TURN RIGHT INTO 3RD AVENUE, PROCEED STRAIGHT INTO WELGEDACHT ROAD R555, TURN RIGHT INTO WITBANK ROAD N12, TURN LEFT INTO OGIES/BALMORAL OFF RAMP R545 DROP OFF, TURN RIGHT INTO VULINDLELA TAXI RANK AT PHOLA DROP OFF, RETURN BACK TO WITBANK N12, PROCEED STRAIGHT INTO BLACKHILL ROAD, TURN RIGHT INTO BLACKHILL R555, TURN RIGHT INTO STOFBERG ROAD, PROCEED STRAIGHT AND PASS THE FOLLOWING TOWNS :PERSIDA, ELOFF, DELMAS, OGIES DROP OFF, BLACKHILL DROP OFF, PROCEED STRAIGHT AND JOIN EADIE STREET, TURN LEFT INTO BURGER STREET, TURN RIGHT INTO ROGER STREET, TURN RIGHT INTO WITBANK TAXI RANK AND RETURN BACK SAME ROUTE TO SPRINGS MAIN TAXI RANK .
- 7.2.1.3. SPRINGS MAIN TAXI RANK (Origin), Bushbuckridge (Bushbuckridge Rural) (Destination) -GPEMM(SLDTA)2109(1001OG820AMP10124037)FROM SPRINGS MAIN TAXI RANK LOAD,TURN LEFT INTO FIRST STREET,TURN RIGHT TO FIRST AVENUE,TURN LEFT INTO BOKSBURG ROAD,TURN RIGHT INTO WELGEDAGT ROAD (R555,)TURN RIGHT INTO WITBANK N12,PROCEED AND PASS MIDDELBURG TOLL PLAZA,PROCEED STRAIGHT INTO BELFAST,MACHADODORP PLAZA N4,TURN LEFT INTO HARDEKOOL STREET,PROCEED STRAIGHT AND JOIN OLD PRETRORIA ROAD,TURN LEFT INTO DAN PIENAAR ROAD R40,PROCEED STRAIGHT TO WHITE RIVER ROAD,PROCEED STRAIGHT AND JOIN KRUGER PARK ROAD,TURN LEFT INTO KLEINHANS STREET,TURN RIGHT INTO HAZYVIEW ROAD R538,PROCEED STRAIGHT INTO WHITE RIVER ENT. MAIN ROAD,PROCEED STRAIGHT INTO BOKSBOKRAND R40,TURN LEFT INTO BUSHBUCKRIDGE TAXI RANK DROP OFF AND LOAD AND RETURN BACK SAME TO SPRINGS MAIN TAXI RANK.
- 7.2.1.4. SPRINGS MAIN TAXI RANK (Origin), Delmas (Delmas) (Destination) -GPEMM(SLDTA)2111(1001OG8205RT10124040)FROM SPRINGS TAXI RANK LOAD,TURN LEFT INTO FIRST STREET,TURN RIGHT INTO FIRST AVENUE,TURN LEFT INTO BOKSBURG ROAD, AND TURN RIGHT INTO WELGEDACHT R555, TURN RIGHT INTO STOFBERG ROAD,PROCEED STRAIGHT AND JOIN WITBANK ROAD,PROCEED STRAIGHT INTO PERSIDA DROP OFF AND LOAD,PROCEED STRAIGHT INTO SANDRA DROP OFF AND LOAD,PROCED STRAIGHT INTO ELOFF DROP OFF AND LOAD,PROCEED STRAIGHT INTO DELMAS, PROCEED STRAIGHT INTO SAREL CILLIERS STREET DROP OFF AND LOAD ALONG THE ROUTE,INTO DELMAS TAXI RANK DROP OFF AND LOAD AND RETURN BACK SAME ROUTE TO SPRINGS MAIN TAXI RANK.
- 7.2.1.5. SPRINGS MAIN TAXI RANK (Origin), Pongola Taxi Rank (Destination) -GPEMM(SLDTA)2112(1001OG20019F10124042)FROM SPRINGS MAIN TAXI RANK LOAD, TURN LEFT INTO FIRST STREET, TURN RIGHT INTO FIRST AVENUE, PROCEED STRAIGHT INTO ERMELO ROAD R29, PROCEED STRAIGHT AND PASS THE FOLLOWING TOWNS: DEVON, LEANDRA, PROCEED STRAIGHT INTO NODA STREET, PROCEED STRAIGHT AND JOIN N17, PROCEED STRAIGHT AND PASS KINROSS, PROCEED STRAIGHT INTO VOORTREKKER STREET, PROCEED STRAIGHT INTO MAIN ROAD, PROCEED STRAIGHT AND JOIN RASOL MALEK, PROCEED STRAIGHT AND PASS TRICHARD WITH VOORTREKKER, PROCEED STRAIGHT INTO VISSER STREET, PROCEED STRAIGHT BACK TO N17, TURN RIGHT INTO EEUFEES STREET IN BETHAL, TURN LEFT INTO CLECO STREET, TURN RIGHT INTO CLECO STREET, TURN RIGHT INTO SCHEEPERS STREET, PROCEED STRAIGHT WITH N17 ERMELO, PROCEED STRAIGHT INTO N2, TURN RIGHT INTO INDUSTRIA ROAD, TURN LEFT INTO BORDER STREET, TURN LEFT INTO VOORTREKKER ROAD, PROCEED STRAIGHT AND JOIN N2 PONGOLA ROAD, TURN LEFT INTO NAUDE STREET, TURN LEFT INTO PONGOLA TAXI RANK DROP OFF AND LOAD AND RETURN SAME ROUTE TO SPRINGS MAIN TAXI RANK.

## 7.2.1.6. SPRINGS MAIN TAXI RANK (Origin), Burgersfort Taxi Rank (Destination) -

GPEMM(SLDTA)2113(10010G5000ZA10124043)FROM SPRINGS TAXI RANK LOAD, TURN LEFT INTO FIRST STREET, TURN RIGHT INTO FIRST AVENUE, TURN LEFT INTO BOKSBURG ROAD, AND TURN RIGHT INTO WELGEDACHT R555, TURN RIGHT INTO STOFBERG ROAD, PROCEED STRAIGHT AND JOIN WITBANK ROAD, PROCEED STRAIGHT INTO PERSIDA DROP OFF AND LOAD, PROCEED STRAIGHT INTO SANDRA, PROCEED STRAIGHT INTO GELUK ROAD, PROCEED STRAIGHT INTO BAPSFONTEIN ROAD/PRETORIA ROAD R50, TURN RIGHT INTO WITBANK N12, PROCEED STRAIGHT AND TURN LEFT INTO VAN DYKSDRIFT/ MIDDELBERG R575, TURN RIGHT INTO CHURCH STREET N11, PROCEED STRAIGHT AND TURN RIGHT INTO VAN RIEBEECK STREET, TURN LEFT INTO MEYER STREET, PROCEED STRAIGHT AND JOIN STOFBERG R555, PROCEED STRAIGHT AND PASS BLINK WATER, TURN RIGHT INTO ROSENEKAL DROP OFF, PROCEED STRAIGHT INTO STEEL POORT DROP OFF, TURN RIGHT INTO DIRKWINTERBATCH ROAD R555/37, TURN LEFT NTO LIONVILLE ROAD, TURN RIGHT INTO BURGERSFORTH TAXI RANK DROP OFF AND LOAD AND RETURN BACK SAME ROUTE TO SPRINGS TAXI RANK.

## 7.2.1.7. SPRINGS MAIN TAXI RANK (Origin), Jane Furse Taxi rank(Ngwaritsi) (Destination) -

GPEMM(SLDTA)2114(10010G5000ZM10124044)FROM SPRINGS TAXI RANK LOAD, TURN LEFT INTO FIRST STREET, TURN RIGHT INTO FIRST AVENUE, TURN LEFT INTO BOKSBURG ROAD, AND TURN RIGHT INTO WELGEDACHT R555, TURN RIGHT INTO STOFBERG ROAD, PROCEED STRAIGHT AND JOIN WITBANK ROAD N12,OFF RAMP, AND TURN LEFT INTO BRONKHORSTPRUIT ROAD R42, TURN RIGHT INTO GROBLERSDAL ROAD R25, PROCEED STRAIGHT INTO THE FOLLOWING TOWNS: VERINA DROP OFF, PROCEED STRAIGHT INTO DENNILTON DROP OFF, TURN RIGHT INTO GLOBLERSDAL ROAD R33, PROCEED STRAIGHT INTO GLOBLERSDAL TAXI RANK DROP OFF AND LOAD, PROCEED STRAIGHT INTO MOTETEMA ROAD D1547, PROCEED STRAIGHT INTO TAFELKOP DROP OFF, ELUCAU DROP OFF AND LOAD, SEPHAKU MONSTERLOOS DROP OFF AND LOAD, VLEISCHBOOM DROP OFF AND LOAD, NEBO DROP OFF AND LOAD , POKWANE DROP OFF AND LOAD, GLENCOWIE, PROCEED STRAIGHT AND TURN RIGHT INTO LEBOWAKGOMO ROAD, INTO JANE FURSE TAXI RANK DROP OFF AND LOAD AND RETURN BACK SAME ROUTE TO SPRINGS TAXI RANK.

## 7.2.1.8. SPRINGS MAIN TAXI RANK (Origin), Pietersburg Central (Pietersburg) (Destination) -GPEMM(SLDTA)2115(10010G52090G10124045)FROM SPRINGS TAXI RANK LOAD, TURN LEFT INTO FIRST STREET, TURN RIGHT INTO FIRST AVENUE, TURN LEFT INTO BOKSBURG ROAD, PROCEED STRAIGHT INTO FOURTH AVENUE, TURN RIGHT INTO PAUL KRUGER ROA, PROCEED STRAIGHT INTO PETIT R51 BAPSFONTEIN ROAD R25, PROCEED STRAIGHT INTO BRONKHORSTPRUIT, TURN LEFT INTO IKANDUSTRIA /CULLINAN ROAD R513/R568, PROCEED STRAIGHT AND JOIN LIBANGENI ROAD, TURN RIGHT INTO SIYABUSWA/MARBLEHALL R573, TURN LEFT INTO ROADTAN ROAD N11, TURN RIGHT INTO IMMERPAN ZEBEDIELA ROAD DROP OFF ALONG THE ROUTE, PROCEED STRAIGHT INTO LEBOWAKGOMO ROAD DROP OF FALONG THE ROUTE, TURN RIGHT INTO POLOKWANE ROAD R101, PROCEED STRAIGHT AND JOIN N1, PROCEED STRAIGHT INTO SMUTS STREET, PROCEED STRAIGHT INTO GROBLER STREET, TURN LEFT INTO DAHL STREET, TURN RIGHT INTO PRIME SUPERMARKET TAXI RANK DROP OFF AND LOAD AND RETURN BACK SAME ROUTE TO SPRINGS MAIN TAXI RANK.

7.2.1.9. SPRINGS MAIN TAXI RANK (Origin), Pietersburg Central (Pietersburg) (Destination) -GPEMM(SLDTA)2115A1(1001OG52090G10124047)FROM SPRINGS TAXI RANK LOAD,TURN LEFT INTO FIRST STREET,TURN RIGHT INTO FIRST AVENUE,TURN LEFT INTO BOKSBURG ROAD,PROCEED STRAIGHT INTO FOURTH AVENUE,TURN RIGHT INTO PAUL KRUGER ROA,PROCEED STRAIGHT INTO PETIT R51,TURN LEFT INTO SPRINGS ROAD,TURN RIGHT INTO PRETORIA ROAD M44,TURN LEFT INTO BIRCH STREET M32,PROCEED STRAIGHT AND JOIN ELM ROAD,PROCEED AND JOIN THIRD AVENUE BRADEL,TURN RIGHT INTO HIGHT ROAD,M57/23,TURN RIGHT INTO PRETORIA ROAD R21,PROCEED STRAIGHT AND JOIN DANI JOUBERT N1,PROCEED INTO PHUMLANI PLAZA,PROCEED STRAIGHT INTO CAROUSEL PLAZA,PROPCEED STRAIGHT INTO KRANSKOP NYL PLAZA,PROCEED STRAIGHT INTO SMUTS STREET,PROCEED STRAIGHT INTO GROBLER STREET,TURN LEFT INTO DAHL STREET,TURN RIGHT INTO PRIME SUPERMARKET TAXI RANK DROP OFF AND LOAD AND RETURN BACK SAME ROUTE TO SPRINGS MAIN TAXI RANK.

7.2.1.1 SPRINGS MAIN TAXI RANK (Origin), Kwamhlanga (Kwamahlanga) (Destination) -GPEMM(SLDTA)2117(1001OG8201D610124180)FROM SPRINGS TAXI RANK LOAD, TURN LEFT INTO FIRST STREET, TURN RIGHT INTO FIRST AVENUE, TURN LEFT INTO BOKSBURG ROAD, AND TURN RIGHT INTO WELGEDACHT R555, TURN RIGHT INTO STOFBERG ROAD, PROCEED STRAIGHT AND JOIN WITBANK ROAD, PROCEED STRAIGHT INTO PERSIDA DROP OFF AND LOAD, PROCEED STRAIGHT INTO SANDRA DROP OFF AND LOAD, PROCED STRAIGHT INTO ELOFF DROP OFF AND LOAD, PROCEED STRAIGHT INTO DELMAS, PROCEED STRAIGHT INTO SAREL CILLIERS STREET, TURN LEFT INTO VAN DER WALT STREET, PROPCEED STRAIGHT AND JOIN BRONKHORSTPRUIT ROAD R42, TURN RIGHT INTO BRONKHORSTPRUIT ROAD R25, TURN LEFT NTO DE LAEY STREET, TURN RIGHT INTO LANHAM STREET, TURN RIGHT INTO BRONKHORSTPRUIT TAXI RANK DROP OFF, PROCEED STRAIGHT INTO EKANDUSTRIA /CULLINAN ROAD R568/R513, TURN RIGHT INTO

LIBANGENI R568, PROCEED INTO EKNGAL DROP OFF, PROCEED STRAIGHT INTO KWA MHLANGA TAXI RANK DROP OFF AND LOAD AND RETURN BACK SAME ROUTE TO SPRINGS TAXI RANK.

- 7.2.1.1 SPRINGS MAIN TAXI RANK (Origin), Marble Hall (Marblehall) (Destination) -GPEMM(SLDTA)2121(1001OG5201N610124275)FROM SPRINGS TAXI RANK LOAD, TURN LEFT INTO FIRST STREET, TURN RIGHT INTO FIRST AVENUE, TURN LEFT INTO BOKSBURG ROAD, AND TURN RIGHT INTO WELGEDACHT R555, TURN RIGHT INTO STOFBERG ROAD, PROCEED STRAIGHT AND JOIN WITBANK ROAD N12, OFF RAMP, AND TURN LEFT INTO BRONKHORSTPRUIT ROAD R42, TURN RIGHT INTO GROBLERSDAL ROAD R25, PROCEED STRAIGHT INTO THE FOLLOWING TOWNS: VERINA DROP OFF, PROCEED STRAIGHT INTO DENNILTON DROP OFF, TURN LEFT INTO MARBLE HALL R33, AT T-JUNCTION PROCEED STRAIGHT AND TURN RIGHT INTO MARBLE HALL TAXI RANK DROP OFF AND LOAD AND RETURNBACK SAME ROUTE TO SPRINGS MAIN TAXI RANK.
- 7.2.1.1 SPRINGS MAIN TAXI RANK (Origin), Nelspruit (Nelspruit) (Destination) -GPEMM(SLDTA)2124(1001OG8207RO10124575)FROM SPRINGS MAIN TAXI RANK LOAD, TURN LEFT INTO FIRST STREET, TURN RIGHT TO FIRST AVENUE, TURN LEFT INTO BOKSBURG ROAD, TURN RIGHT INTO WELGEDAGT ROAD (R555,)TURN RIGHT INTO WITBANK N12,PROCEED AND PASS MIDDELBURG TOLL PLAZA,PROCEED STRAIGHT INTO BELFAST,MACHADODORP PLAZA N4,TURN LEFT INTO HARDEKOOL STREET,PROCEED STRAIGHT AND JOIN OLD PRETORIA ROAD,PROCEED STRAIGHT AND JOIN ANDREW STREET INTO NELSPRUIT TAXI RANK DROP OFF AND LOAD AND RETURN BACK SAME ROUTE TO SPRINGS MAIN TAXI RANK.
- 7.2.1.1 SPRINGS MAIN TAXI RANK (Origin), Ermelo (Ermelo) (Destination) -GPEMM(SLDTA)2125(10010G82026010124576)FROM SPRINGS MAIN TAXI RANK LOAD, TURN LEFT INTO FIRST STREET, TURN RIGHT INTO FIRST AVENUE, PROCEED STRAIGHT INTO ERMELO ROAD R29, PROCEED STRAIGHT AND PASS THE FOLLOWING TOWNS: DEVON, LEANDRA, PROCEED STRAIGHT INTO NODA STREET, PROCEED STRAIGHT AND JOIN N17, PROCEED STRAIGHT AND PASS KINROSS, PROCEED STRAIGHT INTO VOORTREKKER STREET, PROCEED STRAIGHT INTO MAIN ROAD, PROCEED STRAIGHT AND JOIN RASOL MALEK, PROCEED STRAIGHT AND PASS TRICHARD WITH VOORTREKKER, PROCEED STRAIGHT INTO VISSER STREET, PROCEED STRAIGHT BACK TO N17, TURN RIGHT INTO EEUFEES STREET IN BETHAL, TURN LEFT INTO CLECO STREET, TURN RIGHT INTO CLECO STREET, TURN RIGHT INTO SCHEEPERS STREET, PROCEED STRAIGHT WITH N17 ERMELO, TURN LEFT INTO OOSTHUIZEN STREET, TURN RIGHT INTO ENNIS STREET INTO ERMELO TAXI RANK DROP OFF AND LOAD AND RETURN BACK SAME ROUTE TO SPRINGS MAIN TAXI RANK.
- 7.2.1.1 SPRINGS MAIN TAXI RANK (Origin), Piet Retief (Piet Retief) (Destination) -GPEMM(SLDTA)2126(1001OG8201I410124577)FROM SPRINGS MAIN TAXI RANK LOAD, TURN LEFT INTO FIRST STREET, TURN RIGHT INTO FIRST AVENUE, PROCEED STRAIGHT INTO ERMELO ROAD R29, PROCEED STRAIGHT AND PASS THE FOLLOWING TOWNS: DEVON, LEANDRA, PROCEED STRAIGHT INTO NODA STREET, PROCEED STRAIGHT AND JOIN N17, PROCEED STRAIGHT AND PASS KINROSS, PROCEED STRAIGHT INTO VOORTREKKER STREET, PROCEED STRAIGHT INTO MAIN ROAD, PROCEED STRAIGHT AND JOIN RASOL MALEK, PROCEED STRAIGHT AND PASS TRICHARD WITH VOORTREKKER, PROCEED STRAIGHT INTO VISSER STREET, PROCEED STRAIGHT BACK TO N17, TURN RIGHT INTO EEUFEES STREET IN BETHAL, TURN LEFT INTO CLECO STREET, TURN RIGHT INTO CLECO STREET, TURN RIGHT INTO SCHEEPERS STREET, PROCEED STRAIGHT WITH N17 ERMELO, PROCEED STRAIGHT INTO JOUBERT STREET, TURN RIGHT INTO MURRAY STREET, TURN LEFT INTO TAUTE STREET, TURN RIGHT INTO KERK STREET, TURN LEFT INTO VOORTREKKER STREET, PROCEED STRAIGHT INTO N2, PROCEED STRAIGHT INTO KERK STREET IN PIET RETIEF, TURN RIGHT INTO BRAND STREET TURN RIGHT INTO MARK STREET TURN RIGHT INTO PIET RETIEF TAXI RANK DROP OFF AND LOAD AND RETURN BACK SAME ROUTE TO SPRINGS MAIN TAXI RANK.
- 7.2.1.1 SPRINGS MAIN TAXI RANK (Origin), Piet Retief (Piet Retief) (Destination) -GPEMM(SLDTA)2126A1(1001OG8201I410124579)FROM SPRINGS MAIN TAXI RANK LOAD, TURN LEFT INTO FIRST STREET, TURN RIGHT INTO FIRST AVENUE, PROCEED STRAIGHT INTO ERMELO ROAD R29, PROCEED STRAIGHT AND PASS THE FOLLOWING TOWNS: DEVON, LEANDRA, PROCEED STRAIGHT INTO NODA STREET, PROCEED STRAIGHT AND JOIN N17, PROCEED STRAIGHT AND PASS KINROSS, PROCEED STRAIGHT INTO VOORTREKKER STREET, PROCEED STRAIGHT INTO MAIN ROAD, PROCEED STRAIGHT AND JOIN RASOL MALEK, PROCEED STRAIGHT AND PASS TRICHARD WITH VOORTREKKER, PROCEED STRAIGHT INTO VISSER STREET, PROCEED STRAIGHT BACK TO N17, TURN RIGHT INTO EEUFEES STREET IN BETHAL, TURN LEFT INTO CLECO STREET, TURN RIGHT INTO CLECO STREET, TURN RIGHT INTO SCHEEPERS STREET, PROCEED STRAIGHT WITH N17 ERMELO, PROCEED STRAIGHT INTO JOUBERT N STREET, TURN RIGHT INTO SLUITER STREET, TURN LEFT INTO WEGDEWOOD STREET, TU PROCEED STRAIGHT INTO KERK STREET IN PIET RETIEF, TURN RIGHT INTO BRAND STREET TURN RIGHT INTO MARK STREET TURN RIGHT INTO PIET RETIEF TAXI RANK DROP OFF AND LOAD AND RETURN BACK SAME ROUTE TO SPRINGS MAIN TAXI RANK.
- 7.2.1.1 SPRINGS MAIN TAXI RANK (Origin), Secunda Taxi Rank(Secunda) (Destination) -GPCOJ(SLDTA)2103(1001OG8000RL10124939)FROM SPRINGS MAIN TAXI RANK LOAD,TURN LEFT INTO FIRST STREET,TURN RIGHT INTO FIRST AVENUE, PROCEED AND JOIN 3RD STREET,TURN LEFT INTO ERMELO ROAD R29,PROCEED STRAIGHT AND TURN RIGHT INTO ANCHOR ROAD,TURN LEFT INTO N17,PROCEED STRAIGHT

AND TURN RIGHT INTO STANDERTON ROAD R50, PROCEED STRAIGHT AND TURN LEFT INTO KINROSS MINE ROAD, TURN RIGHT INTO STANDERTON ROAD R546, PROCEED STRAIGHT AND RIGHT INTO EMBHALENHLE TAXI RANK DROP OFF AND LOAD AND RETURN BACK SAME ROUTE TO SPRINGS MAIN TAXI RANK.

7.2.1.1 SPRINGS MAIN TAXI RANK (Origin), Secunda Taxi Rank(Secunda) (Destination) -GPCJ(SLDTA)2103.A1(1001OG8000RL10124941)FROM SPRINGS MAIN TAXI RANK LOAD,TURN LEFT INTO FIRST STREET,TURN RIGHT INTO FIRST AVENUE, PROCEED AND JOIN 3RD STREET,TURN L EFT INTO ERMELO ROAD R29,PROCEED STRAIGHT AND PASS DEVON,LESLEY,TURN RIGHT INTO R547 OLD STANDERTON ROAD,TURN LEFT INTO EVANDER R580,TURNLEFT INTO SECUNDA ROAD,TURN RIGHT INTO PAUL KRUGER ROAD,TURN LEFT INTO SECUNDA TAXI RANK DROP OFF AND LOAD AND RETURN BACK SAME ROUTE TO SPRINGS MAIN TAXI RANK.

7.2.1.1 SPRINGS MAIN TAXI RANK (Origin), Ladysmith (Ladysmith/Emnambithi) (Destination) -GPEMM(SLDTA)2118(10010G2202DH10124949)FROM SPRINGS TAXI RANK LOAD, TURN LEFT INTO FIRST STREET, TURN RIGHT INTO FIRST AVENUE, TURN RIGHT INTO ERMELO ROAD R29, TURN RIGHT INTO WIT ROAD M63, PROCEED STRAIGHT INTO NIGEL R51, PROCEED STRAIGHT AND JOIN HEIDELBURG ROAD R42, TURN LEFT INTO N3, OFF RAMP INTO BALFOUR R23, PASS GRYLINGSTAD, TURN LEFT INTO NELSON MANDELA DRIVE, PROCEED STRAIGHT AND JOIN VOLKRAST R23, PROCEED STRAIGHT INTO DAN PIENAAR, TURN LEFT INTO JOUBERT STREET, TURN RIGHT INTO LANGSNEK STREET, TURN LEFT INTO VOLKRAST TAXI RANK DROP OFF, TURN LEFT INTO ALLEN STREET, TURN RIGHT INTO KERKLAND STREET, TURN RIGHT INTO VOORTREKKER STREET, PROCEED STRAIGHT INTO NEW CASTLE ROAD N11./ R34, PROCEED STRAIGHT WITH VOORTREKKER STREET INTO NEW CASTLE TAXI RANK DROP OFF, PROCEED STRAIGHT WITH VOORTREKKER STREET, INTO KERKLAND STREET, TURN RIGHT INTO ALLEN STREET, PROCEED STRAIGHT INTO LADYSMITH ROAD N11, TURN LEFT INTO R68 DUNDEE ROAD, PROCEED STRAIGHT INTO MARREL LANDMAN STREET, PROCEED STRAIGHT INTO VICTORIA STREET, PROCEED STRAIGHT INTO DUNDEE MAIN TAXI RANK DROP OFF TURN RIGHT INTO VICTORIA STREET, PROCEED STRAIGHT INTO DUNDEE MAIN TAXI RANK DROP OFF TURN RIGHT INTO VICTORIA STREET, PROCEED STRAIGHT INTO DUNDEE MAIN TAXI RANK

STREET, PROCEED STRAIGHT INTO VICTORIA STREET, PROCEED STRAIGHT INTO DUNDEE MAIN TAXI RANK DROP OFF, TURN RIGHT INTO WILSON STREET, PROCEED STRAIGHT INTO GREYTOWN ROAD R33, PROCEED STRAIGHT INTO POMEROY STREET, TURN LEFT INTO POMEROY TAXI RANK DROP OFF, RETURN BACK TO POMEROY ROAD R33, PROCEED STRAIGHT INTO CHIEFS SKRAAL DROP OFF ALONG THE ROUTE, PROCEED STRAIGHT INTO NGIDI STORE DROP OFF, PROCEED STRAIGHT INTO TUGELA FERRY MAIN STREET, TURN LEFT INTO INKANYEZI CASH & CARRY COMPLEX, INTO TUGELA FERRY TAXI RANK DROP OFF AND LOAD AND RETURN BACK SAME ROUTE TO SPRINGS TAXI RANK.

7.2.1.1 SPRINGS MAIN TAXI RANK (Origin), Leandra/Leslie (Highveld East Rural) (Destination) -GPEMM(SLDTA)2119(1001OG8203DS10124951)FROM SPRINGS TAXI RANK LOAD,TURN LEFT INTO FIRST STREET,TURN RIGHT INTO FIRST AVENUE,TURN RIGHT INTO ERMELO ROAD R29,PROCEDD STRAIGHT INTO DEVON DROP OFF AND LOAD ,TURN RIGHT INTO STANDERTON ROAD,R50,PROCEED STRAIGHT INTO LESLEY ,PROCEED STRAIGHT INTO LEBOHANG TAXI RANK DROP OFF AND LOAD AND RETURN BACK SAME ROUTE TO SPRINGS MAIN TAXI RANK.

1) AOGPGP012511	7 2) NELLY MILLICENT DHLADHLA	3) 10782 GUMEDE STREET, KWA THEMA, SPRINGS,
4	7910170727088	1559 Springs Long Distance Taxi Association
4) LGPGP0130981	Amendment of Route	5) 1 x 15 (Seating)
6)		Gazette Number: EKU-AMEND24 (04 Sep 2018)
6)		Gazette Number: EKU-AMEND24 (04 Sep 2018)

7.1.) Proposed List of Routes

7.1.1.) Minibus taxi-type service

- 7.1.1.1. SPRINGS MAIN TAXI RANK (Origin), Secunda Taxi Rank(Secunda) (Destination) -GPCJ(SLDTA)2103.A1(1001OG8000RL10124941)FROM SPRINGS MAIN TAXI RANK LOAD,TURN LEFT INTO FIRST STREET,TURN RIGHT INTO FIRST AVENUE, PROCEED AND JOIN 3RD STREET,TURN L EFT INTO ERMELO ROAD R29,PROCEED STRAIGHT AND PASS DEVON,LESLEY,TURN RIGHT INTO R547 OLD STANDERTON ROAD,TURN LEFT INTO EVANDER R580,TURNLEFT INTO SECUNDA ROAD,TURN RIGHT INTO PAUL KRUGER ROAD,TURN LEFT INTO SECUNDA TAXI RANK DROP OFF AND LOAD AND RETURN BACK SAME ROUTE TO SPRINGS MAIN TAXI RANK.
- 7.1.1.2. SPRINGS MAIN TAXI RANK (Origin), Marble Hall (Marblehall) (Destination) -

GPEMM(SLDTA)2121(10010G5201N610124275) FROM SPRINGS TAXI RANK LOAD, TURN LEFT INTO FIRST STREET, TURN RIGHT INTO FIRST AVENUE, TURN LEFT INTO BOKSBURG ROAD, AND TURN RIGHT INTO WELGEDACHT R555, TURN RIGHT INTO STOFBERG ROAD, PROCEED STRAIGHT AND JOIN WITBANK ROAD N12, OFF RAMP, AND TURN LEFT INTO BRONKHORSTPRUIT ROAD R42, TURN RIGHT INTO GROBLERSDAL ROAD R25, PROCEED STRAIGHT INTO THE FOLLOWING TOWNS: VERINA DROP OFF, PROCEED STRAIGHT INTO DENNILTON DROP OFF, TURN LEFT INTO MARBLE HALL R33, AT T-JUNCTION PROCEED STRAIGHT AND TURN RIGHT INTO MARBLE HALL TAXI RANK DROP OFF AND LOAD AND RETURNBACK SAME ROUTE TO SPRINGS MAIN TAXI RANK.

- 7.1.1.3. SPRINGS MAIN TAXI RANK (Origin), Piet Retief (Piet Retief) (Destination) GPEMM(STA) (SLDTA) 2208(10010G8201I410170465)FROM SPRINGS MAIN TAXI RANK LOAD, TURN LEFT INTO FIRST STREET, TURN RIGHT INTO FIRST AVENUE, PROCEED STRAIGHT INTO ERMELO ROAD R29, PROCEED STRAIGHT AND PASS THE FOLLOWING TOWNS: DEVON, PROCEED STRAIGHT INTO LEANDRA, PROCEED STRAIGHT INTO NAUDE STREET, PROCEED STRAIGHT AND JOIN N17, PROCEED STRAIGHT AND PASS KINROSS, PROCEED STRAIGHT INTO VOORTREKKER STREET, PROCEED STRAIGHT INTO MAIN ROAD, PROCEED STRAIGHT AND JOIN RASOL MALEK, PROCEED STRAIGHT AND PASS TRICHARD WITH VOORTREKKER, PROCEED STRAIGHT INTO VISSER STREET, PROCEED STRAIGHT BACK TO N17, TURN RIGHT INTO EEUFEES STREET IN BETHAL, TURN LEFT INTO CLECO STREET, TURN LEFT INTO SCHEEPERS STREET, PROCEED STRAIGHT WITH N17 ERMELO, PROCEED AND JOIN LOTHAIR ROAD R33 OFFLOAD, PROCEED TO FERNIE TAXI RANK OFFLOAD, PROCEED TO MAYFLOWER OFFLOAD, PROCEED TO DUNDONALD TAXI RANK OFFLOAD, PROCEED TO EXAMPLE TO SCHEEPER SAME ROUTE TO SPRINGS MAIN TAXI RANK.
- 7.1.1.4. SPRINGS MAIN TAXI RANK (Origin), Umtata Main Rank (Destination) GPEMM(STA) (SLDTA) 2203(1001OG30014B10170461)FRÓM SPRINGS MAIN TAXI RANK LOAD, TURN RIGHT INTÓ FIRST STREET, TURN RIGHT INTO MAIN REEF ROAD, TURN LEFT INTO PLANTATION ROAD, TURN RIGHT INTO WEST ROAD, TURN LEFT INTO THEMA ROAD, TURN RIGHT INTO JOB MASEKO ROAD, TURN LEF INTO 12TH ROAD, PROCEED STRAIGHT AND TURN RIGHT INTO GELUKSDAL ROAD, TURN LEFT INTO HEIDELBURG ROAD, TURN LEFT INTO N3, PROCEED STRAIGHT AND OFF RAMP INTO PIETERMARITZBURG, TURN RIGHT INTO ALBERT LUTHULI STREET, PROCEED STRAIGHT AND TURN LEFT INTO CHURCH STREET, PROCEED STRAIGHT AND TURN RIGHT INTO R56, PROCEED STRAIGHT INTO RICHMOND PROCEED STRAIGHT AND PASS IXOPO, UMZIMKHULU DROP OFF, KOKSTAD DROP OFF, PROCEED STRAIGHT INTO N2, PROCEED STRAIGHT INTO PHAKADE DROP OFF, PROCEED STRAIGHT INTO BIZANA DROP OFF, PROCEED STRAIGHT INTO FLAGSTAFF DROP OFF ALONG THE ROUTE, PROCEED STRAIGHT INTO LUSIKISIKI DROP OFF, PROCEED STRAIGHT INTO MOUNT AYLIFF DROP OFF, PROCEED STRAIGHT AND JOIN N2, PROCEED STRAIGHT INTO MOUNT FRERE DROP OFF, PROCEED STRAIGHT INTO QUMBU DROP OFF ALONG THE ROUTE, PROCEED STRAIGHT AND TURN RIGHT INTO T21, INTO TSOLO TAXI RANK DROP OFF, TURN RIGHT INTO N2, PROCEED STRAIGHT INTO UMTATA TURN RIGHT INTO MADEIRA STREET TURN RIGHT INTO ELLIOT STREET INTO UMTATA EAGLES STREET TEMPORARY ALLOCATED TAXI RANK(UMTATA) DROP OFF AND LOAD.

RETURN ROUTE: LOAD AT BIZANA, FLAGSTAFF, MATATIELE AND RETURN BACK SAME ROUTE TO SPRINGS MAIN TAXI RANK.

- 7.1.1.5. SPRINGS MAIN TAXI RANK (Origin), Umtata NU (King Sabata Dalindyebo Rural) (Destination) GPEMM(STA) (SLDTA) 2203A2(1001OG3202US10170464)FROM SPRINGS MAIN TAXI RANK LOAD, TURN RIGHT INTO FIRST STREET, TURN RIGHT INTO MAIN REEF ROAD, TURN LEFT INTO PLANTATION ROAD, TURN RIGHT INTO WEST ROAD, TURN LEFT INTO THEMA ROAD, TURN RIGHT INTO JOB MASEKO ROAD, TURN LEF INTO 12TH ROAD, PROCEED STRAIGHT AND TURN RIGHT INTO GELUKSDAL ROAD, TURN LEFT INTO HEIDELBURG ROAD PROCEED STRAIGHT WITH N1, PASS KROONSTAD, VENTERSBURG, PARYS, PROCEED STRAIGHT INTO WYNBURG, PROCEED STRAIGHT INTO BLOEMFONTEIN TURN LEFT INTO N6, PROCEED STRAIGHT INTO RIEDERSBURG , PASS SMITHFIELD DROP OFF, ROUXVILLE DROP OFF, PROCEED STRAIGHT INTO ALIWAL NORTH DROP OFF, PROCEED STRAIGHT INTO JAMES TOWN DROP OFF, PROCEED STRAIGHT INTO QUEENSTOWN DROP OFF, PROCEED STRAIGHT INTO TSOMO, PROCEED STRAIGHT INTO ROUTE, PROCEED STRAIGHT AND TURN RIGHT AND TURN RIGHT INTO ROUTE INTO NAMAKHWE DROP OFF, PROCEED STRAIGHT AND TURN RIGHT INTO TSOMO, PROCEED STRAIGHT INTO MAMAKHWE DROP OFF, PROCEED STRAIGHT AND TURN RIGHT INTO SOMO, PROCEED STRAIGHT INTO IDUTYWA, PROCEED STRAIGHT AND JOIN NELSON MANDELA DRIVE, LEFT INTO YORK ROAD,INTO UMTATA EAGLES STREET TEMPORARY ALLOCATED TAXI RANK DROP OFF AND LOAD.
- 7.1.1.6. SPRINGS MAIN TAXI RANK (Origin), Piet Retief (Piet Retief) (Destination) -GPEMM(SLDTA)2126A1(1001OG8201I410124579)FROM SPRINGS MAIN TAXI RANK LOAD,TURN LEFT INTO FIRST STREET,TURN RIGHT INTO FIRST AVENUE,PROCEED STRAIGHT INTO ERMELO ROAD R29,PROCEED STRAIGHT AND PASS THE FOLLOWING TOWNS: DEVON,LEANDRA,PROCEED STRAIGHT INTO NODA STREET,PROCEED STRAIGHT AND JOIN N17,PROCEED STRAIGHT AND PASS KINROSS,PROCEED STRAIGHT INTO VOORTREKKER STREET,PROCEED STRAIGHT INTO MAIN ROAD,PROCEED STRAIGHT AND JOIN RASOL MALEK,PROCEED STRAIGHT AND PASS TRICHARD WITH VOORTREKKER,PROCEED STRAIGHT INTO VISSER STREET,PROCEED STRAIGHT BACK TO N17,TURN RIGHT INTO EEUFEES STREET IN BETHAL,TURN LEFT INTO CLECO STREET,TURN RIGHT INTO CLECO STREET,TURN RIGHT INTO SCHEEPERS STREET,PROCEED STRAIGHT WITH N17 ERMELO,PROCEED STRAIGHT INTO JOUBERT N STREET,TURN RIGHT INTO SLUITER STREET,TURN LEFT INTO WEGDEWOOD STREET,TU PROCEED STRAIGHT INTO KERK STREET IN PIET RETIEF,TURN RIGHT INTO BRAND STREET TURN RIGHT INTO MARK STREET TURN RIGHT INTO PIET RETIEF TAXI RANK DROP OFF AND LOAD AND RETURN BACK SAME ROUTE TO SPRINGS MAIN TAXI RANK.

SPRINGS MAIN TAXI RANK.

7.1.1.7. SPRINGS MAIN TAXI RANK (Origin), Umtata NU (King Sabata Dalindyebo Rural) (Destination) -GPEMM(STA)2203A1(1001OG3202US10170468)FROM SPRINGS MAIN TAXI RANK LOAD,TURN RIGHT INTO FIRST STREET,TURN RIGHT INTO MAIN REEF ROAD, TURN LEFT INTO PLANTATION ROAD,TURN RIGHT INTO WEST ROAD,TURN LEFT INTO THEMA ROAD,TURN RIGHT INTO JOB MASEKO ROAD,TURN LEF INTO 12TH ROAD,PROCEED STRAIGHT AND TURN RIGHT INTO GELUKSDAL ROAD,TURN LEFT INTO HEIDELBURG ROAD,TURN LEFT INTO N3, PROCEED STRAIGHT AND PASS HEIDELBURG,VILLIERS,WARDEN ,HARRY SMITH,ESCOURT,MOOI RIVER ,HOWICK,OFF RAMP INTO R99, TURN RIGHT INTO BULWER R617 ,DROP OFF ,PROCEED STRAIGHT AND JOIN R617, PROCEED STRAIGHT INTO UNDERBERG,DROP OFF,PROCEED STRAIGHT INTO SWARTBERG DROP,PROCEED STRAIGHT INTO CEDARVILLE DROP OFF,PROCEED STRAIGHT INTO MATATIELE DROP OFF,PROCEED STRAIGHT INTO N2, KOKSTAD DROP OFF,PROCEED STRAIGHT INTO N2,PROCEED STRAIGHT INTO PHAKADE R61,DROP OFF,PROCEED STRAIGHT INTO BIZANA DROP OFF,PROCEED STRAIGHT INTO FLAGSTAFF DROP OFF ALONG THE ROUTE,PROCEED STRAIGHT AND JOIN N2,PROCEED STRAIGHT INTO FLAGSTAFF DROP OFF,PROCEED STRAIGHT INTO QUMBU DROP OFF ALONG THE ROUTE,PROCEED STRAIGHT INTO MOUNT AYLIFF DROP OFF,PROCEED STRAIGHT AND JOIN N2,PROCEED STRAIGHT INTO MOUNT FRERE DROP OFF,PROCEED STRAIGHT INTO QUMBU DROP OFF ALONG THE ROUTE,PROCEED STRAIGHT AND TURN RIGHT INTO T21, INTO TSOLO TAXI RANK DROP OFF,TURN RIGHT INTO N2,PROCEED STRAIGHT INTO UMTATA,TURN RIGHT INTO MADEIRA STREET,TURN RIGHT INTO ELLIOT STREET,INTO EAGLES STREET TEMPORARY ALLOCATED TAXI RANK(UMTATA) DROP OFF AND LOAD.

RETURN ROUTE: LOAD AT MATATIELE AND RETURN BACK SAME ROUTE TO SPRINGS MAIN TAXI RANK.

- 7.1.1.8. SPRINGS MAIN TAXI RANK (Origin), Witbank (Witbank) (Destination) -GPEMM(SLDTA)2108A1(1001OG8203FF10124036)FROM SPRINGS MAIN TAXI RANK LOAD, TURN LEFT INTO FIRST STREET, TURN RIGHT TO FIRST AVENUE, TURN RIGHT INTO 3RD AVENUE, PROCEED STRAIGHT INTO WELGEDACHT ROAD R555, TURN RIGHT INTO WITBANK ROAD N12, TURN LEFT INTO OGIES/BALMORAL OFF RAMP R545 DROP OFF, TURN RIGHT INTO VULINDLELA TAXI RANK AT PHOLA DROP OFF, RETURN BACK TO WITBANK N12, PROCEED STRAIGHT INTO BLACKHILL ROAD, TURN RIGHT INTO BLACKHILL R555, TURN RIGHT INTO STOFBERG ROAD, PROCEED STRAIGHT AND PASS THE FOLLOWING TOWNS :PERSIDA, ELOFF, DELMAS, OGIES DROP OFF, BLACKHILL DROP OFF, PROCEED STRAIGHT AND JOIN EADIE STREET, TURN LEFT INTO BURGER STREET, TURN RIGHT INTO ROGER STREET, TURN RIGHT INTO WITBANK TAXI RANK AND RETURN BACK SAME ROUTE TO SPRINGS MAIN TAXI RANK .
- 7.1.1.9. SPRINGS MAIN TAXI RANK (Origin), Bushbuckridge (Bushbuckridge Rural) (Destination) -GPEMM(SLDTA)2109(1001OG820AMP10124037)FROM SPRINGS MAIN TAXI RANK LOAD,TURN LEFT INTO FIRST STREET,TURN RIGHT TO FIRST AVENUE,TURN LEFT INTO BOKSBURG ROAD,TURN RIGHT INTO WELGEDAGT ROAD (R555,)TURN RIGHT INTO WITBANK N12,PROCEED AND PASS MIDDELBURG TOLL PLAZA,PROCEED STRAIGHT INTO BELFAST,MACHADODORP PLAZA N4,TURN LEFT INTO HARDEKOOL STREET,PROCEED STRAIGHT AND JOIN OLD PRETRORIA ROAD,TURN LEFT INTO DAN PIENAAR ROAD R40,PROCEED STRAIGHT TO WHITE RIVER ROAD,PROCEED STRAIGHT AND JOIN KRUGER PARK ROAD,TURN LEFT INTO KLEINHANS STREET,TURN RIGHT INTO HAZYVIEW ROAD R538,PROCEED STRAIGHT INTO WHITE RIVER ENT. MAIN ROAD,PROCEED STRAIGHT INTO BOKSBOKRAND R40,TURN LEFT INTO BUSHBUCKRIDGE TAXI RANK DROP OFF AND LOAD AND RETURN BACK SAME TO SPRINGS MAIN TAXI RANK.
- 7.1.1.1 SPRINGS MAIN TAXI RANK (Origin), Delmas (Delmas) (Destination) -GPEMM(SLDTA)2111(1001OG8205RT10124040)FROM SPRINGS TAXI RANK LOAD,TURN LEFT INTO FIRST STREET,TURN RIGHT INTO FIRST AVENUE,TURN LEFT INTO BOKSBURG ROAD, AND TURN RIGHT INTO WELGEDACHT R555, TURN RIGHT INTO STOFBERG ROAD,PROCEED STRAIGHT AND JOIN WITBANK ROAD,PROCEED STRAIGHT INTO PERSIDA DROP OFF AND LOAD,PROCEED STRAIGHT INTO SANDRA DROP OFF AND LOAD,PROCED STRAIGHT INTO ELOFF DROP OFF AND LOAD,PROCEED STRAIGHT INTO DELMAS, PROCEED STRAIGHT INTO SAREL CILLIERS STREET DROP OFF AND LOAD ALONG THE ROUTE ,INTO DELMAS TAXI RANK DROP OFF AND LOAD AND RETURN BACK SAME ROUTE TO SPRINGS MAIN TAXI RANK.
- 7.1.1.1 SPRINGS MAIN TAXI RANK (Origin), Jane Furse Taxi rank(Ngwaritsi) (Destination) -GPEMM(SLDTA)2114(1001OG5000ZM10124044)FROM SPRINGS TAXI RANK LOAD, TURN LEFT INTO FIRST STREET, TURN RIGHT INTO FIRST AVENUE, TURN LEFT INTO BOKSBURG ROAD, AND TURN RIGHT INTO WELGEDACHT R555, TURN RIGHT INTO STOFBERG ROAD, PROCEED STRAIGHT AND JOIN WITBANK ROAD N12,OFF RAMP, AND TURN LEFT INTO BRONKHORSTPRUIT ROAD R42, TURN RIGHT INTO GROBLERSDAL ROAD R25, PROCEED STRAIGHT INTO THE FOLLOWING TOWNS: VERINA DROP OFF, PROCEED STRAIGHT INTO DENNILTON DROP OFF, TURN RIGHT INTO GLOBLERSDAL ROAD R33, PROCEED STRAIGHT INTO GLOBLERSDAL TAXI RANK DROP OFF AND LOAD, PROCEED STRAIGHT INTO MOTETEMA ROAD D1547, PROCEED STRAIGHT INTO TAFELKOP DROP OFF, ELUCAU DROP OFF AND LOAD, SEPHAKU MONSTERLOOS DROP OFF AND LOAD, VLEISCHBOOM DROP OFF AND LOAD, NEBO DROP OFF AND LOAD ,POKWANE DROP OFF ANDNOAD, GLENCOWIE, PROCEED STRAIGHT AND TURN RIGHT INTO LEBOWAKGOMO ROAD, INTO JANE FURSE TAXI RANK DROP OFF AND LOAD AND RETURN BACK SAME ROUTE TO SPRINGS TAXI RANK.
- 7.1.1.1 SPRINGS MAIN TAXI RANK (Origin), Pongola Taxi Rank (Destination) -GPEMM(SLDTA)2112(1001OG20019F10124042)FROM SPRINGS MAIN TAXI RANK LOAD, TURN LEFT INTO FIRST STREET, TURN RIGHT INTO FIRST AVENUE, PROCEED STRAIGHT INTO ERMELO ROAD R29, PROCEED

STRAIGHT AND PASS THE FOLLOWING TOWNS: DEVON, LEANDRA, PROCEED STRAIGHT INTO NODA STREET, PROCEED STRAIGHT AND JOIN N17, PROCEED STRAIGHT AND PASS KINROSS, PROCEED STRAIGHT INTO VOORTREKKER STREET, PROCEED STRAIGHT INTO MAIN ROAD, PROCEED STRAIGHT AND JOIN RASOL MALEK, PROCEED STRAIGHT AND PASS TRICHARD WITH VOORTREKKER, PROCEED STRAIGHT INTO VISSER STREET, PROCEED STRAIGHT BACK TO N17, TURN RIGHT INTO EEUFEES STREET IN BETHAL, TURN LEFT INTO CLECO STREET, TURN RIGHT INTO CLECO STREET, TURN RIGHT INTO SCHEEPERS STREET, PROCEED STRAIGHT WITH N17 ERMELO, PROCEED STRAIGHT INTO N2, TURN RIGHT INTO INDUSTRIA ROAD, TURN LEFT INTO BORDER STREET, TURN LEFT INTO VOORTREKKER ROAD, PROCEED STRAIGHT AND JOIN N2 PONGOLA ROAD, TURN LEFT INTO NAUDE STREET, TURN LEFT INTO PONGOLA TAXI RANK DROP OFF AND LOAD AND RETURN SAME ROUTE TO SPRINGS MAIN TAXI RANK .

- 7.1.1.1 SPRINGS MAIN TAXI RANK (Origin), Burgersfort Taxi Rank (Destination) -GPEMM(SLDTA)2113(1001OG5000ZA10124043)FROM SPRINGS TAXI RANK LOAD, TURN LEFT INTO FIRST STREET, TURN RIGHT INTO FIRST AVENUE, TURN LEFT INTO BOKSBURG ROAD, AND TURN RIGHT INTO WELGEDACHT R555, TURN RIGHT INTO STOFBERG ROAD, PROCEED STRAIGHT AND JOIN WITBANK ROAD, PROCEED STRAIGHT INTO PERSIDA DROP OFF AND LOAD, PROCEED STRAIGHT INTO SANDRA, PROCEED STRAIGHT INTO GELUK ROAD, PROCEED STRAIGHT INTO BAPSFONTEIN ROAD/PRETORIA ROAD R50, TURN RIGHT INTO WITBANK N12, PROCEED STRAIGHT AND TURN LEFT INTO VAN DYKSDRIFT/ MIDDELBERG R575, TURN RIGHT INTO CHURCH STREET, N11, PROCEED STRAIGHT AND TURN RIGHT INTO VAN RIEBEECK STREET, TURN LEFT INTO MEYER STREET, PROCEED STRAIGHT AND JOIN STOFBERG R555, PROCEED STRAIGHT AND PASS BLINK WATER, TURN RIGHT INTO ROSENEKAL DROP OFF, PROCEED STRAIGHT INTO STEEL POORT DROP OFF, TURN RIGHT INTO DIRKWINTERBATCH ROAD R555/37, TURN LEFT NTO LIONVILLE ROAD, TURN RIGHT INTO BURGERSFORTH TAXI RANK DROP OFF AND LOAD AND RETURN BACK SAME ROUTE TO SPRINGS TAXI RANK.
- 7.1.1.1 SPRINGS MAIN TAXI RANK (Origin), Pietersburg Central (Pietersburg) (Destination) -GPEMM(SLDTA)2115(10010G52090G10124045)FROM SPRINGS TAXI RANK LOAD,TURN LEFT INTO FIRST STREET,TURN RIGHT INTO FIRST AVENUE,TURN LEFT INTO BOKSBURG ROAD,PROCEED STRAIGHT INTO FOURTH AVENUE,TURN RIGHT INTO PAUL KRUGER ROA,PROCEED STRAIGHT INTO PETIT R51 BAPSFONTEIN ROAD R25,PROCEED STRAIGHT INTO BRONKHORSTPRUIT,TURN LEFT INTO IKANDUSTRIA /CULLINAN ROAD R513/R568,PROCEED STRAIGHT AND JOIN LIBANGENI ROAD,TURN RIGHT INTO SIYABUSWA/MARBLEHALL R573,TURN LEFT INTO ROADTAN ROAD N11,TURN RIGHT INTO IMMERPAN ZEBEDIELA ROAD DROP OFF ALONG THE ROUTE,PROCEED STRAIGHT INTO LEBOWAKGOMO ROAD DROP OFF ALONG THE ROUTE,TURN RIGHT INTO POLOKWANE ROAD R101,PROCEED STRAIGHT AND JOIN N1,PROCEED STRAIGHT INTO SMUTS STREET,PROCEED STRAIGHT INTO GROBLER STREET,TURN LEFT INTO DAHL STREET,TURN RIGHT INTO PRIME SUPERMARKET TAXI RANK DROP OFF AND LOAD AND RETURN BACK SAME ROUTE TO SPRINGS MAIN TAXI RANK.
- 7.1.1.1 SPRINGS MAIN TAXI RANK (Origin), Leandra/Leslie (Highveld East Rural) (Destination) -GPEMM(SLDTA)2119(1001OG8203DS10124951)FROM SPRINGS TAXI RANK LOAD,TURN LEFT INTO FIRST STREET,TURN RIGHT INTO FIRST AVENUE,TURN RIGHT INTO ERMELO ROAD R29,PROCEDD STRAIGHT INTO DEVON DROP OFF AND LOAD ,TURN RIGHT INTO STANDERTON ROAD,R50,PROCEED STRAIGHT INTO LESLEY ,PROCEED STRAIGHT INTO LEBOHANG TAXI RANK DROP OFF AND LOAD AND RETURN BACK SAME ROUTE TO SPRINGS MAIN TAXI RANK.
- 7.1.1.1 SPRINGS MAIN TAXI RANK (Origin), Witbank (Witbank) (Destination) -GPEMM(SLDTA)2108(1001OG8203FF10124035)FROM SPRINGS MAIN TAXI RANK LOAD, TURN LEFT INTO FIRST STREET, TURN RIGHT TO FIRST AVENUE, TURN LEFT INTO BOKSBURG ROAD, TURN RIGHT INTO WELGEDAGT ROAD (R555,)TURN RIGHT INTO STOFBERG ROAD, PROCEED STRAIGHT AND PASS THE FOLLOWING TOWNS : PERSIDA, ELOFF, DELMAS, OGIES DROP OFF, BLACKHILL DROP OFF, PROCEED STRAIGHT AND JOIN EADIE STREET, TURN LEFT INTO BURGER STREET, TURN RIGHT INTO ROGER STREET, TURN RIGHT INTO WITBANK TAXI RANK AND RETURN BACK SAME ROUTE TO SPRINGS MAIN TAXI RANK .
- 7.1.1.1 SPRINGS MAIN TAXI RANK (Origin), Pietersburg Central (Pietersburg) (Destination) -GPEMM(SLDTA)2115A1(1001OG52090G10124047)FROM SPRINGS TAXI RANK LOAD,TURN LEFT INTO FIRST STREET,TURN RIGHT INTO FIRST AVENUE,TURN LEFT INTO BOKSBURG ROAD,PROCEED STRAIGHT INTO FOURTH AVENUE,TURN RIGHT INTO PAUL KRUGER ROA,PROCEED STRAIGHT INTO PETIT R51,TURN LEFT INTO SPRINGS ROAD,TURN RIGHT INTO PRETORIA ROAD M44,TURN LEFT INTO BIRCH STREET M32,PROCEED STRAIGHT AND JOIN ELM ROAD,PROCEED AND JOIN THIRD AVENUE BRADEL,TURN RIGHT INTO HIGHT ROAD,M57/23,TURN RIGHT INTO PRETORIA ROAD R21,PROCEED STRAIGHT AND JOIN DANI JOUBERT N1,PROCEED INTO PHUMLANI PLAZA,PROCEED STRAIGHT INTO CAROUSEL PLAZA,PROPCEED STRAIGHT INTO KRANSKOP NYL PLAZA,PROCEED STRAIGHT INTO STREET,PROCEED STRAIGHT INTO GROBLER STREET,TURN LEFT INTO DAHL STREET,TURN RIGHT INTO PRIME SUPERMARKET TAXI RANK DROP OFF AND LOAD AND RETURN BACK SAME ROUTE TO SPRINGS MAIN TAXI RANK.

7.1.1.1 SPRINGS MAIN TAXI RANK (Origin), Ermelo (Ermelo) (Destination) -

GPEMM(SLDTA)2125(10010G82026010124576)FROM SPRINGS MAIN TAXI RANK LOAD, TURN LEFT INTO FIRST STREET, TURN RIGHT INTO FIRST AVENUE, PROCEED STRAIGHT INTO ERMELO ROAD R29, PROCEED STRAIGHT AND PASS THE FOLLOWING TOWNS: DEVON, LEANDRA, PROCEED STRAIGHT INTO NODA STREET, PROCEED STRAIGHT AND JOIN N17, PROCEED STRAIGHT AND PASS KINROSS, PROCEED STRAIGHT INTO VOORTREKKER STREET, PROCEED STRAIGHT INTO MAIN ROAD, PROCEED STRAIGHT AND JOIN RASOL MALEK, PROCEED STRAIGHT AND PASS TRICHARD WITH VOORTREKKER, PROCEED STRAIGHT INTO VISSER STREET, PROCEED STRAIGHT BACK TO N17, TURN RIGHT INTO EUFEES STREET IN BETHAL, TURN LEFT INTO CLECO STREET, TURN RIGHT INTO CLECO STREET, TURN RIGHT INTO SCHEEPERS STREET, PROCEED STRAIGHT WITH N17 ERMELO, TURN LEFT INTO OOSTHUIZEN STREET, TURN RIGHT INTO ENNIS STREET INTO ERMELO TAXI RANK DROP OFF AND LOAD AND RETURN BACK SAME ROUTE TO SPRINGS MAIN TAXI RANK.

7.1.1.1 SPRINGS MAIN TAXI RANK (Origin), Piet Retief (Piet Retief) (Destination) -

GPEMM(SLDTA)2126(10010G8201I410124577)FROM SPRINGS MAIN TAXI RANK LOAD, TURN LEFT INTO FIRST STREET, TURN RIGHT INTO FIRST AVENUE, PROCEED STRAIGHT INTO ERMELO ROAD R29, PROCEED STRAIGHT AND PASS THE FOLLOWING TOWNS: DEVON, LEANDRA, PROCEED STRAIGHT INTO NODA STREET, PROCEED STRAIGHT AND JOIN N17, PROCEED STRAIGHT AND PASS KINROSS, PROCEED STRAIGHT INTO VOORTREKKER STREET, PROCEED STRAIGHT INTO MAIN ROAD, PROCEED STRAIGHT AND JOIN RASOL MALEK, PROCEED STRAIGHT AND PASS TRICHARD WITH VOORTREKKER, PROCEED STRAIGHT INTO VISSER STREET, PROCEED STRAIGHT BACK TO N17, TURN RIGHT INTO EUFFES STREET IN BETHAL, TURN LEFT INTO CLECO STREET, TURN RIGHT INTO CLECO STREET, TURN RIGHT INTO SCHEEPERS STREET, PROCEED STRAIGHT WITH N17 ERMELO, PROCEED STRAIGHT INTO JOUBERT STREET, TURN RIGHT INTO MURRAY STREET, TURN LEFT INTO TAUTE STREET, TURN RIGHT INTO KERK STREET, TURN RIGHT INTO MURRAY STREET, PROCEED STRAIGHT INTO N2, PROCEED STRAIGHT INTO KERK STREET, TURN LEFT INTO VOORTREKKER STREET, PROCEED STRAIGHT INTO N2, PROCEED STRAIGHT INTO KERK STREET IN PIET RETIEF, TURN RIGHT INTO BRAND STREET TURN RIGHT INTO MARK STREET TURN RIGHT INTO PIET RETIEF TAXI RANK DROP OFF AND LOAD AND RETURN BACK SAME ROUTE TO SPRINGS MAIN TAXI RANK.

- 7.1.1.2 SPRINGS MAIN TAXI RANK (Origin), Secunda Taxi Rank(Secunda) (Destination) -GPCOJ(SLDTA)2103(1001OG8000RL10124939)FROM SPRINGS MAIN TAXI RANK LOAD, TURN LEFT INTO FIRST STREET, TURN RIGHT INTO FIRST AVENUE, PROCEED AND JOIN 3RD STREET, TURN LEFT INTO ERMELO ROAD R29,PROCEED STRAIGHT AND TURN RIGHT INTO ANCHOR ROAD, TURN LEFT INTO N17,PROCEED STRAIGHT AND TURN RIGHT INTO STANDERTON ROAD R50,PROCEED STRAIGHT AND TURN LEFT INTO KINROSS MINE ROAD, TURN RIGHT INTO STANDERTON ROAD R546,PROCEED STRAIGHT AND RIGHT INTO EMBHALENHLE TAXI RANK DROP OFF AND LOAD AND RETURN BACK SAME ROUTE TO SPRINGS MAIN TAXI RANK.
- 7.1.1.2 SPRINGS MAIN TAXI RANK (Origin), Piet Retief (Piet Retief) (Destination) -GPEMM(SLDTA)2126A2(1001OG8201I410172890)FROM SPRINGS MAIN TAXI RANK LOAD, TURN LEFT INTO FIRST STREET, TURN RIGHT INTO FIRST AVENUE, PROCEED STRAIGHT INTO ERMELO ROAD R29, PROCEED STRAIGHT AND PASS THE FOLLOWING TOWNS: DEVON, LEANDRA, PROCEED STRAIGHT INTO NODA STREET, PROCEED STRAIGHT AND JOIN N17, PROCEED STRAIGHT AND PASS KINROSS, PROCEED STRAIGHT INTO VOORTREKKER STREET, PROCEED STRAIGHT INTO MAIN ROAD, PROCEED STRAIGHT AND JOIN RASOL MALEK, PROCEED STRAIGHT AND PASS TRICHARD WITH VOORTREKKER, PROCEED STRAIGHT INTO VISSER STREET, PROCEED STRAIGHT BACK TO N17, TURN RIGHT INTO EEUFEES STREET IN BETHAL, TURN LEFT INTO CLECO STREET, TURN RIGHT INTO CLECO STREET, TURN RIGHT INTO SCHEEPERS STREET, PROCEED STRAIGHT WITH N17 ERMELO, TURN LEFT INTO OOSTHUIZEN STREET, TURN RIGHT INTO ENNIS STREET, TURN LEFT INTO NAUDE, TURN LEFT INTO NAUDE STREET, TURN RIGHT INTO JOUBERT STREET, TURN LEFT INTO PIET RETIEF ROAD N12, TURN RIGHT INTO INDUSTRIA ROAD, TURN LEFT INTO BORDER STREET, TURN LEFT INTO VOORTREKKER ROAD, PROCEED STRAIGHT INTO PIET RETIEF ROAD N12, PROCEED STRAIGHT INTO KERK STREET, TURN LEFT INTO BRAND STREET, PROCEED STRAIGHT INTO MAHAMBA BORDER POST, PROCEED STRAIGHT AND JOIN MR 9, PROCEED STRAIGHT INTOI NHLANGANO HLATHIKHULU ROAD, TURN RIGHT INTO NHLANGANO ROAD MR11, TURN RIGHT INTO NHLANGANO TAXI RANK DROP OFF AND LOAD

RETURN ROUTE: A1 FROM N17 TURN WITS RIFLE DRIVE, TURN RIGHT INTO RUSSEL ROAD, PROCEED AND JOIN LAKE ROAD, PROCEED AND JOIN JOUBERT STREET, PROCEED AND JOIN PRESIDENT STREET, TURN RIGHT INTO GEORGE STREET, LEFT INTO VICTORIA ROAD, TURN RIGHT INTO OOSTHUIZEN ROAD, TURN LEFT INTO RAILWAY STREET, TURN RIGHT INTO GERMISTON TAXI RANK, OFFLOAD ONLY AND RETURN BACK TO SPRINGS TAXI RANK EMPTY. A2 FROM N17 OFFRAMP INTO WEMMER PAN ROAD, TURN LEFT INTO FENNEL ROAD, TURN RIGHT INTO ROSSETENVILLE ROAD, PROCEED AND JOIN VON WILLIGH STREET, TURN LEFT INTO PLAIN AND OFFLOAD AT CORNER PLAIN AND WANDERERS STREET AND RETURN BACK TO SPRINGS EMPTY.

7.1.1.2 SPRINGS MAIN TAXI RANK (Origin), Umtata Main Rank (Destination) -GPEMM(SLDTA)2203A2(1001OG30014B10170454)FROM SPRINGS MAIN TAXI RANK LOAD, TURN RIGHT INTO FIRST STREET, TURN RIGHT INTO MAIN REEF ROAD, TURN LEFT INTO PLANTATION ROAD, TURN RIGHT INTO WEST ROAD, TURN LEFT INTO THEMA ROAD, TURN RIGHT INTO JOB MASEKO ROAD, TURN LEF INTO 12TH ROAD, PROCEED STRAIGHT AND TURN RIGHT INTO GELUKSDAL ROAD, TURN LEFT INTO HEIDELBURG ROAD

PROCEED STRAIGHT WITH N1, PASS KROONSTAD, VENTERSBURG, PARYS, PROCEED STRAIGHT INTO WYNBURG, PROCEED STRAIGHT INTO BLOEMFONTEIN TURN LEFT INTO N6, PROCEED STRAIGHT INTO RIEDERSBURG, PASS SMITHFIELD DROP OFF, ROUXVILLE DROP OFF, PROCEED STRAIGHT INTO ALIWAL NORTH DROP OFF, PROCEED STRAIGHT INTO JAMES TOWN DROP OFF, PROCEED STRAIGHT INTO QUEENSTOWN DROP OFF, PROCEED STRAIGHT AND TURN RIGHT INTO R61 COFIMVABA DROP OFF, PROCEED STRAIGHT AND TURN RIGHT INTO TSOMO, PROCEED STRAIGHT INTO NQAMAKHWE DROP OFF , PROCEED STRAIGHT INTO BUTTERWORTH, PROCEED STRAIGHT AND TURN LEFT INTO IDUTYWA, PROCEED STRAIGHT AND JOIN NELSON MANDELA DRIVE, LEFT INTO YORK ROAD, INTO UMTATA EAGLES STREET TEMPORARY ALLOCATED TAXI RANK DROP OFF AND LOAD . RETURN ROUTE: LOAD AT IDUTYWA, BUTTERWORTH, COFIMVABA AND RETURN BACK SAME ROUTE TO

 SPRINGS MAIN TAXI RANK.
 7.1.1.2 SPRINGS MAIN TAXI RANK (Origin), Kwaggafontein (Thembisile Rural) (Destination) -GPEMM(STA)(SLDTA)2201(10010G8200UG10170458)FROM SPRINGS MAIN TAXI RANK LOAD, TURN LEFT INTO FIRST STREET, TURN RIGHT TO FIRST AVENUE, TURN LEFT INTO SECOND STREET, TURN RIGHT WELGEDAGT ROAD (R555,)TURN RIGHT INTO N12 WITBANK, PROCEED STRAIGHT AND OFFRAMP INTO R25,BRONKHORSTPRUIT ROAD, DROP OFF ALONG THE ROUTE, PROCEED STRAIGHT AND TURN RIGHT INTO BAPSFONTEIN ROAD R25,PROCEED STRAIGHT AND TURN LEFT INTO CULLINAN ROAD, TURN RIGHT INTO ENKANDASTRIA ROAD R513,DROP OFF AT FOURWAY STOP AND ALONG THE ROUTE, PROCEED STRAIGHT

INTO FOURWAY STOP DROP OFF, TURN RIGHT INTO MOLOTO ROAD DROP OFF, PROCEED STRAIGHT INTO KWAGAFONTEIN,TURN RIGHT INTO KWAGGA C, INTO KWAGAFONTEIN PLAZA TAXI RANK DROP OFF AND LOAD.

RETURN ROUTE: FROM RETURN BACK SAME ROUTE UNTIL WELGEDACHT ROAD, TURN LEFT INTO 3RD STREET, TURN RIGHT INTO FIRST AVENUE, TURN LEFT INTO FIRST STREET, INTO SPRINGS MAIN TAXI RANK.

7.1.1.2 SPRINGS MAIN TAXI RANK (Origin), Kwaggafontein (Thembisile Rural) (Destination) - GPEMM(STA) (SLDTA) 2201A1(1001OG8200UG10170460)FROM SPRINGS MAIN TAXI RANK LOAD, TURN LEFT INTO FIRST STREET, TURN RIGHT TO FIRST AVENUE, TURN LEFT INTO FOURTH AVENUE, TURN RIGHT INTO PAUL KRUGER ROAD, PROCEED STRAIGHT AND JOIN PETITE ROAD R51, PROCEED STRAIGHT INTO BAPSFONTEIN R25, PROCEED STRAIGHT INTO BRONKHORSTSPRUIT, TURN LEFT INTO ENKANDASTRIA CULLINAN, PROCEED STRAIGHT INTO LIBA NGENI ROAD, TURN RIGHT INTO MOLOTO ROAD DROP OFF, PROCEED STRAIGHT INTO KWAGAFONTEIN, TURN RIGHT INTO KWAGGA C, INTO KWAGAFONTEIN PLAZA TAXI RANK DROP OFF AND LOAD.

RETURN ROUTE: FROM RETURN BACK SAME ROUTE UNTIL FOURTH AVENUE, PROCEED STRAIGHT AND JOIN BOKSBURG STREET, TURN RIGHT INTO 3RD STREET, TURN RIGHT INTO SECOND STREET, TURN RIGHT INTO FIRST STREET INTO SPRINGS MAIN TAXI RANK.

- 7.1.1.2 SPRINGS MAIN TAXI RANK (Origin), Kwamhlanga (Kwamahlanga) (Destination) -GPEMM(SLDTA)2117(1001OG8201D610124180)FROM SPRINGS TAXI RANK LOAD,TURN LEFT INTO FIRST STREET,TURN RIGHT INTO FIRST AVENUE,TURN LEFT INTO BOKSBURG ROAD, AND TURN RIGHT INTO WELGEDACHT R555 ,TURN RIGHT INTO STOFBERG ROAD,PROCEED STRAIGHT AND JOIN WITBANK ROAD,PROCEED STRAIGHT INTO PERSIDA DROP OFF AND LOAD,PROCEED STRAIGHT INTO SANDRA DROP OFF AND LOAD,PROCED STRAIGHT INTO ELOFF DROP OFF AND LOAD,PROCEED STRAIGHT INTO DELMAS, PROCEED STRAIGHT INTO SAREL CILLIERS STREET,TURN LEFT INTO VAN DER WALT STREET,PROPCEED STRAIGHT AND JOIN BRONKHORSTPRUIT ROAD R42,TURN RIGHT INTO BRONKHORSTPRUIT ROAD R25,TURN LEFT NTO DE LAEY STREET,TURN RIGHT INTO EKANDUSTRIA /CULLINAN ROAD R568/R513,TURN RIGHT INTO LIBANGENI R568,PROCEED INTO EKNGAL DROP OFF,PROCEED STRAIGHT INTO KWA MHLANGA TAXI RANK DROP OFF AND LOAD AND RETURN BACK SAME ROUTE TO SPRINGS TAXI RANK.
- 7.1.1.2 SPRINGS MAIN TAXI RANK (Origin), Ladysmith (Ladysmith/Emnambithi) (Destination) -GPEMM(SLDTA)2118(10010G2202DH10124949)FROM SPRINGS TAXI RANK LOAD,TURN LEFT INTO FIRST STREET,TURN RIGHT INTO FIRST AVENUE,TURN RIGHT INTO ERMELO ROAD R29,TURN RIGHT INTO WIT ROAD M63,PROCEED STRAIGHT INTO NIGEL R51,PROCEED STRAIGHT AND JOIN HEIDELBURG ROAD R42,TURN LEFT INTO N3 ,OFF RAMP INTO BALFOUR R23,PASS GRYLINGSTAD,TURN LEFT INTO NELSON MANDELA DRIVE,PROCEED STRAIGHT AND JOIN VOLKRAST R23,PROCEED STRAIGHT INTO DAN PIENAAR,TURN LEFT INTO JOUBERT STREET,TURN RIGHT INTO LANGSNEK STREET,TURN LEFT INTO VOLKRAST TAXI RANK DROP OFF, TURN LEFT INTO ALLEN STREET, TURN RIGHT INTO KERKLAND STREET, TURN RIGHT INTO VOORTREKKER STREET, PROCEED STRAIGHT INTO NEW CASTLE ROAD N11./ R34,PROCEED STRAIGHT WITH VOORTREKKER STREET INTO NEW CASTLE TAXI RANK DROP OFF,PROCEED STRAIGHT WITH VOORTREKKER STREET,INTO KERKLAND STREET, TURN RIGHT INTO ALLEN STREET,PROCEED STRAIGHT INTO LADYSMITH

ROAD N11,TURN LEFT INTO R68 DUNDEE ROAD,PROCEED STRAIGHT INTO KARREL LANDMAN STREET,PROCEED STRAIGHT INTO VICTORIA STREET, PROCEED STRAIGHT INTO DUNDEE MAIN TAXI RANK DROP OFF,TURN RIGHT INTO WILSON STREET,PROCEED STRAIGHT INTO GREYTOWN ROAD R33,PROCEED STRAIGHT INTO POMEROY STREET, TURN LEFT INTO POMEROY TAXI RANK DROP OFF,RETURN BACK TO POMEROY ROAD R33,PROCEED STRAIGHT INTO CHIEFS SKRAAL DROP OFF ALONG THE ROUTE,PROCEED

STRAIGHT INTO NGIDI STORE DROP OFF, PROCEED STRAIGHT INTO TUGELA FERRY MAIN STREET, TURN LEFT INTO INKANYEZI CASH & CARRY COMPLEX, INTO TUGELA FERRY TAXI RANK DROP OFF AND LOAD AND RETURN BACK SAME ROUTE TO SPRINGS TAXI RANK.

7.1.1.2 SPRINGS MAIN TAXI RANK (Origin), Nelspruit (Nelspruit) (Destination) -GPEMM(SLDTA)2124(1001OG8207RO10124575)FROM SPRINGS MAIN TAXI RANK LOAD, TURN LEFT INTO FIRST STREET, TURN RIGHT TO FIRST AVENUE, TURN LEFT INTO BOKSBURG ROAD, TURN RIGHT INTO WELGEDAGT ROAD (R555,)TURN RIGHT INTO WITBANK N12,PROCEED AND PASS MIDDELBURG TOLL PLAZA,PROCEED STRAIGHT INTO BELFAST,MACHADODORP PLAZA N4,TURN LEFT INTO HARDEKOOL STREET,PROCEED STRAIGHT AND JOIN OLD PRETORIA ROAD,PROCEED STRAIGHT AND JOIN ANDREW STREET INTO NELSPRUIT TAXI RANK DROP OFF AND LOAD AND RETURN BACK SAME ROUTE TO SPRINGS MAIN TAXI RANK.

- 7.2.) Current List of Routes
- 7.2.1.) Long distance service
- 7.2.1.1. SPRINGS MAIN TAXI RANK (Origin), Witbank (Witbank) (Destination) -GPEMM(SLDTA)2108(1001OG8203FF10124035)FROM SPRINGS MAIN TAXI RANK LOAD, TURN LEFT INTO FIRST STREET, TURN RIGHT TO FIRST AVENUE, TURN LEFT INTO BOKSBURG ROAD, TURN RIGHT INTO WELGEDAGT ROAD (R555,)TURN RIGHT INTO STOFBERG ROAD, PROCEED STRAIGHT AND PASS THE FOLLOWING TOWNS : PERSIDA, ELOFF, DELMAS, OGIES DROP OFF, BLACKHILL DROP OFF, PROCEED STRAIGHT AND JOIN EADIE STREET, TURN LEFT INTO BURGER STREET, TURN RIGHT INTO ROGER STREET, TURN RIGHT INTO WITBANK TAXI RANK AND RETURN BACK SAME ROUTE TO SPRINGS MAIN TAXI RANK .
- 7.2.1.2. SPRINGS MAIN TAXI RANK (Origin), Witbank (Witbank) (Destination) -GPEMM(SLDTA)2108A1(1001OG8203FF10124036)FROM SPRINGS MAIN TAXI RANK LOAD, TURN LEFT INTO FIRST STREET, TURN RIGHT TO FIRST AVENUE, TURN RIGHT INTO 3RD AVENUE, PROCEED STRAIGHT INTO WELGEDACHT ROAD R555, TURN RIGHT INTO WITBANK ROAD N12, TURN LEFT INTO OGIES/BALMORAL OFF RAMP R545 DROP OFF, TURN RIGHT INTO VULINDLELA TAXI RANK AT PHOLA DROP OFF, RETURN BACK TO WITBANK N12, PROCEED STRAIGHT INTO BLACKHILL ROAD, TURN RIGHT INTO BLACKHILL R555, TURN RIGHT INTO STOFBERG ROAD, PROCEED STRAIGHT AND PASS THE FOLLOWING TOWNS :PERSIDA, ELOFF, DELMAS, OGIES DROP OFF, BLACKHILL DROP OFF, PROCEED STRAIGHT AND JOIN EADIE STREET, TURN LEFT INTO BURGER STREET, TURN RIGHT INTO ROGER STREET, TURN RIGHT INTO WITBANK TAXI RANK AND RETURN BACK SAME ROUTE TO SPRINGS MAIN TAXI RANK .
- 7.2.1.3. SPRINGS MAIN TAXI RANK (Origin), Bushbuckridge (Bushbuckridge Rural) (Destination) -GPEMM(SLDTA)2109(1001OG820AMP10124037)FROM SPRINGS MAIN TAXI RANK LOAD,TURN LEFT INTO FIRST STREET,TURN RIGHT TO FIRST AVENUE,TURN LEFT INTO BOKSBURG ROAD,TURN RIGHT INTO WELGEDAGT ROAD (R555,)TURN RIGHT INTO WITBANK N12,PROCEED AND PASS MIDDELBURG TOLL PLAZA,PROCEED STRAIGHT INTO BELFAST,MACHADODORP PLAZA N4,TURN LEFT INTO HARDEKOOL STREET,PROCEED STRAIGHT AND JOIN OLD PRETRORIA ROAD,TURN LEFT INTO DAN PIENAAR ROAD R40,PROCEED STRAIGHT TO WHITE RIVER ROAD,PROCEED STRAIGHT AND JOIN KRUGER PARK ROAD,TURN LEFT INTO KLEINHANS STREET,TURN RIGHT INTO HAZYVIEW ROAD R538,PROCEED STRAIGHT INTO WHITE RIVER ENT. MAIN ROAD,PROCEED STRAIGHT INTO BOKSBOKRAND R40,TURN LEFT INTO BUSHBUCKRIDGE TAXI RANK DROP OFF AND LOAD AND RETURN BACK SAME TO SPRINGS MAIN TAXI RANK.
- 7.2.1.4. SPRINGS MAIN TAXI RANK (Origin), Delmas (Delmas) (Destination) -GPEMM(SLDTA)2111(1001OG8205RT10124040)FROM SPRINGS TAXI RANK LOAD, TURN LEFT INTO FIRST STREET, TURN RIGHT INTO FIRST AVENUE, TURN LEFT INTO BOKSBURG ROAD, AND TURN RIGHT INTO WELGEDACHT R555, TURN RIGHT INTO STOFBERG ROAD, PROCEED STRAIGHT AND JOIN WITBANK ROAD, PROCEED STRAIGHT INTO PERSIDA DROP OFF AND LOAD, PROCEED STRAIGHT INTO SANDRA DROP OFF AND LOAD, PROCED STRAIGHT INTO ELOFF DROP OFF AND LOAD, PROCEED STRAIGHT INTO DELMAS, PROCEED STRAIGHT INTO SAREL CILLIERS STREET DROP OFF AND LOAD ALONG THE ROUTE, INTO DELMAS TAXI RANK DROP OFF AND LOAD AND RETURN BACK SAME ROUTE TO SPRINGS MAIN TAXI RANK.
- 7.2.1.5. SPRINGS MAIN TAXI RANK (Origin), Pongola Taxi Rank (Destination) -GPEMM(SLDTA)2112(1001OG20019F10124042)FROM SPRINGS MAIN TAXI RANK LOAD, TURN LEFT INTO FIRST STREET, TURN RIGHT INTO FIRST AVENUE, PROCEED STRAIGHT INTO ERMELO ROAD R29, PROCEED STRAIGHT AND PASS THE FOLLOWING TOWNS: DEVON, LEANDRA, PROCEED STRAIGHT INTO NODA STREET, PROCEED STRAIGHT AND JOIN N17, PROCEED STRAIGHT AND PASS KINROSS, PROCEED STRAIGHT INTO VOORTREKKER STREET, PROCEED STRAIGHT INTO MAIN ROAD, PROCEED STRAIGHT AND JOIN RASOL MALEK, PROCEED STRAIGHT AND PASS TRICHARD WITH VOORTREKKER, PROCEED STRAIGHT INTO VISSER STREET, PROCEED STRAIGHT BACK TO N17, TURN RIGHT INTO EEUFEES STREET IN BETHAL, TURN LEFT INTO

CLECO STREET, TURN RIGHT INTO CLECO STREET, TURN RIGHT INTO SCHEEPERS STREET, PROCEED STRAIGHT WITH N17 ERMELO, PROCEED STRAIGHT INTO N2, TURN RIGHT INTO INDUSTRIA ROAD, TURN LEFT INTO BORDER STREET, TURN LEFT INTO VOORTREKKER ROAD, PROCEED STRAIGHT AND JOIN N2 PONGOLA ROAD, TURN LEFT INTO NAUDE STREET, TURN LEFT INTO PONGOLA TAXI RANK DROP OFF AND LOAD AND RETURN SAME ROUTE TO SPRINGS MAIN TAXI RANK .

- 7.2.1.6. SPRINGS MAIN TAXI RANK (Origin), Burgersfort Taxi Rank (Destination) -GPEMM(SLDTA)2113(1001OG5000ZA10124043)FROM SPRINGS TAXI RANK LOAD,TURN LEFT INTO FIRST STREET,TURN RIGHT INTO FIRST AVENUE,TURN LEFT INTO BOKSBURG ROAD, AND TURN RIGHT INTO WELGEDACHT R555, TURN RIGHT INTO STOFBERG ROAD,PROCEED STRAIGHT AND JOIN WITBANK ROAD,PROCEED STRAIGHT INTO PERSIDA DROP OFF AND LOAD,PROCEED STRAIGHT INTO SANDRA,PROCEED STRAIGHT INTO GELUK ROAD,PROCEED STRAIGHT INTO BAPSFONTEIN ROAD/PRETORIA ROAD R50,TURN RIGHT INTO WITBANK N12,PROCEED STRAIGHT AND TURN LEFT INTO VAN DYKSDRIFT/ MIDDELBERG R575,TURN RIGHT INTO CHURCH STREET N11,PROCEED STRAIGHT AND TURN RIGHT INTO VAN RIEBEECK STREET, TURN LEFT INTO MEYER STREET,PROCEED STRAIGHT AND JOIN STOFBERG R555,PROCEED STRAIGHT AND PASS BLINK WATER,TURN RIGHT INTO ROSENEKAL DROP OFF,PROCEED STRAIGHT INTO STEEL POORT DROP OFF,TURN RIGHT INTO DIRKWINTERBATCH ROAD R555/37,TURN LEFT NTO LIONVILLE ROAD,TURN RIGHT INTO BURGERSFORTH TAXI RANK DROP OFF AND LOAD AND RETURN BACK SAME ROUTE TO SPRINGS TAXI RANK.
- 7.2.1.7. SPRINGS MAIN TAXI RANK (Origin), Jane Furse Taxi rank(Ngwaritsi) (Destination) -GPEMM(SLDTA)2114(1001OG5000ZM10124044)FROM SPRINGS TAXI RANK LOAD, TURN LEFT INTO FIRST STREET, TURN RIGHT INTO FIRST AVENUE, TURN LEFT INTO BOKSBURG ROAD, AND TURN RIGHT INTO WELGEDACHT R555, TURN RIGHT INTO STOFBERG ROAD,PROCEED STRAIGHT AND JOIN WITBANK ROAD N12,OFF RAMP,AND TURN LEFT INTO BRONKHORSTPRUIT ROAD R42,TURN RIGHT INTO GROBLERSDAL ROAD R25,PROCEED STRAIGHT INTO THE FOLLOWING TOWNS: VERINA DROP OFF,PROCEED STRAIGHT INTO DENNILTON DROP OFF,TURN RIGHT INTO GLOBLERSDAL ROAD R33,PROCEED STRAIGHT INTO GLOBLERSDAL TAXI RANK DROP OFF AND LOAD,PROCEED STRAIGHT INTO MOTETEMA ROAD D1547,PROCEED STRAIGHT INTO TAFELKOP DROP OFF,ELUCAU DROP OFF AND LOAD,SEPHAKU MONSTERLOOS DROP OFF AND LOAD,VLEISCHBOOM DROP OFF AND LOAD,NEBO DROP OFF AND LOAD ,POKWANE DROP OFF ANDLOAD,GLENCOWIE,PROCEED STRAIGHT AND TURN RIGHT INTO LEBOWAKGOMO ROAD, INTO JANE FURSE TAXI RANK DROP OFF AND LOAD AND RETURN BACK SAME ROUTE TO SPRINGS TAXI RANK.
- 7.2.1.8. SPRINGS MAIN TAXI RANK (Origin), Pietersburg Central (Pietersburg) (Destination) -GPEMM(SLDTA)2115(10010G52090G10124045)FROM SPRINGS TAXI RANK LOAD, TURN LEFT INTO FIRST STREET, TURN RIGHT INTO FIRST AVENUE, TURN LEFT INTO BOKSBURG ROAD, PROCEED STRAIGHT INTO FOURTH AVENUE, TURN RIGHT INTO PAUL KRUGER ROA, PROCEED STRAIGHT INTO PETIT R51 BAPSFONTEIN ROAD R25, PROCEED STRAIGHT INTO BRONKHORSTPRUIT, TURN LEFT INTO IKANDUSTRIA /CULLINAN ROAD R513/R568, PROCEED STRAIGHT AND JOIN LIBANGENI ROAD, TURN RIGHT INTO SIYABUSWA/MARBLEHALL R573, TURN LEFT INTO ROADTAN ROAD N11, TURN RIGHT INTO IMMERPAN ZEBEDIELA ROAD DROP OFF ALONG THE ROUTE, PROCEED STRAIGHT INTO LEBOWAKGOMO ROAD DROP OFF ALONG THE ROUTE, TURN RIGHT INTO POLOKWANE ROAD R101, PROCEED STRAIGHT AND JOIN N1, PROCEED STRAIGHT INTO SMUTS STREET, PROCEED STRAIGHT INTO GROBLER STREET, TURN LEFT INTO DAHL STREET, TURN RIGHT INTO PRIME SUPERMARKET TAXI RANK DROP OFF AND LOAD AND RETURN BACK SAME ROUTE TO SPRINGS MAIN TAXI RANK.
- 7.2.1.9. SPRINGS MAIN TAXI RANK (Origin), Pietersburg Central (Pietersburg) (Destination) -GPEMM(SLDTA)2115A1(1001OG52090G10124047)FROM SPRINGS TAXI RANK LOAD,TURN LEFT INTO FIRST STREET,TURN RIGHT INTO FIRST AVENUE,TURN LEFT INTO BOKSBURG ROAD,PROCEED STRAIGHT INTO FOURTH AVENUE,TURN RIGHT INTO PAUL KRUGER ROA,PROCEED STRAIGHT INTO PETIT R51,TURN LEFT INTO SPRINGS ROAD,TURN RIGHT INTO PRETORIA ROAD M44,TURN LEFT INTO BIRCH STREET M32,PROCEED STRAIGHT AND JOIN ELM ROAD,PROCEED AND JOIN THIRD AVENUE BRADEL,TURN RIGHT INTO HIGHT ROAD,M57/23,TURN RIGHT INTO PRETORIA ROAD R21,PROCEED STRAIGHT AND JOIN DANI JOUBERT N1,PROCEED INTO PHUMLANI PLAZA,PROCEED STRAIGHT INTO CAROUSEL PLAZA,PROPCEED STRAIGHT INTO KRANSKOP NYL PLAZA,PROCEED STRAIGHT INTO SMUTS STREET,PROCEED STRAIGHT INTO GROBLER STREET,TURN LEFT INTO DAHL STREET,TURN RIGHT INTO PRIME SUPERMARKET TAXI RANK DROP OFF AND LOAD AND RETURN BACK SAME ROUTE TO SPRINGS MAIN TAXI RANK.
- 7.2.1.1 SPRINGS MAIN TAXI RANK (Origin), Kwamhlanga (Kwamahlanga) (Destination) -GPEMM(SLDTA)2117(1001OG8201D610124180)FROM SPRINGS TAXI RANK LOAD,TURN LEFT INTO FIRST STREET,TURN RIGHT INTO FIRST AVENUE,TURN LEFT INTO BOKSBURG ROAD, AND TURN RIGHT INTO WELGEDACHT R555, TURN RIGHT INTO STOFBERG ROAD,PROCEED STRAIGHT AND JOIN WITBANK ROAD,PROCEED STRAIGHT INTO PERSIDA DROP OFF AND LOAD,PROCEED STRAIGHT INTO SANDRA DROP

OFF AND LOAD, PROCED STRAIGHT INTO ELOFF DROP OFF AND LOAD, PROCEED STRAIGHT INTO DELMAS, PROCEED STRAIGHT INTO SAREL CILLIERS STREET, TURN LEFT INTO VAN DER WALT STREET, PROPCEED STRAIGHT AND JOIN BRONKHORSTPRUIT ROAD R42, TURN RIGHT INTO BRONKHORSTPRUIT ROAD R25, TURN LEFT NTO DE LAEY STREET, TURN RIGHT INTO LANHAM STREET, TURN RIGHT INTO BRONKHORSTPRUIT TAXI RANK DROP OFF, PROCEED STRAIGHT INTO EKANDUSTRIA /CULLINAN ROAD R568/R513, TURN RIGHT INTO LIBANGENI R568, PROCEED INTO EKNGAL DROP OFF, PROCEED STRAIGHT INTO KWA MHLANGA TAXI RANK DROP OFF AND LOAD AND RETURN BACK SAME ROUTE TO SPRINGS TAXI RANK.

7.2.1.1 SPRINGS MAIN TAXI RANK (Origin), Marble Hall (Marblehall) (Destination) -GPEMM(SLDTA)2121(1001OG5201N610124275)FROM SPRINGS TAXI RANK LOAD, TURN LEFT INTO FIRST STREET, TURN RIGHT INTO FIRST AVENUE, TURN LEFT INTO BOKSBURG ROAD, AND TURN RIGHT INTO WELGEDACHT R555, TURN RIGHT INTO STOFBERG ROAD, PROCEED STRAIGHT AND JOIN WITBANK ROAD N12,OFF RAMP, AND TURN LEFT INTO BRONKHORSTPRUIT ROAD R42, TURN RIGHT INTO GROBLERSDAL ROAD R25, PROCEED STRAIGHT INTO THE FOLLOWING TOWNS: VERINA DROP OFF, PROCEED STRAIGHT AND TURN RIGHT INTO DROP OFF, TURN LEFT INTO MARBLE HALL R33, AT T-JUNCTION PROCEED STRAIGHT AND TURN RIGHT INTO MARBLE HALL TAXI RANK DROP OFF AND LOAD AND RETURNBACK SAME ROUTE TO SPRINGS MAIN TAXI RANK.

- 7.2.1.1 SPRINGS MAIN TAXI RANK (Origin), Nelspruit (Nelspruit) (Destination) -GPEMM(SLDTA)2124(1001OG8207RO10124575)FROM SPRINGS MAIN TAXI RANK LOAD, TURN LEFT INTO FIRST STREET, TURN RIGHT TO FIRST AVENUE, TURN LEFT INTO BOKSBURG ROAD, TURN RIGHT INTO WELGEDAGT ROAD (R555,)TURN RIGHT INTO WITBANK N12, PROCEED AND PASS MIDDELBURG TOLL PLAZA, PROCEED STRAIGHT INTO BELFAST, MACHADODORP PLAZA N4, TURN LEFT INTO HARDEKOOL STREET, PROCEED STRAIGHT AND JOIN OLD PRETORIA ROAD, PROCEED STRAIGHT AND JOIN ANDREW STREET INTO NELSPRUIT TAXI RANK DROP OFF AND LOAD AND RETURN BACK SAME ROUTE TO SPRINGS MAIN TAXI RANK.
- 7.2.1.1 SPRINGS MAIN TAXI RANK (Origin), Ermelo (Ermelo) (Destination) -GPEMM(SLDTA)2125(10010G82026010124576)FROM SPRINGS MAIN TAXI RANK LOAD, TURN LEFT INTO FIRST STREET, TURN RIGHT INTO FIRST AVENUE, PROCEED STRAIGHT INTO ERMELO ROAD R29, PROCEED STRAIGHT AND PASS THE FOLLOWING TOWNS: DEVON, LEANDRA, PROCEED STRAIGHT INTO NODA STREET, PROCEED STRAIGHT AND JOIN N17, PROCEED STRAIGHT AND PASS KINROSS, PROCEED STRAIGHT INTO VOORTREKKER STREET, PROCEED STRAIGHT INTO MAIN ROAD, PROCEED STRAIGHT AND JOIN RASOL MALEK, PROCEED STRAIGHT AND PASS TRICHARD WITH VOORTREKKER, PROCEED STRAIGHT INTO VISSER STREET, PROCEED STRAIGHT BACK TO N17, TURN RIGHT INTO EEUFEES STREET IN BETHAL, TURN LEFT INTO CLECO STREET, TURN RIGHT INTO CLECO STREET, TURN RIGHT INTO SCHEEPERS STREET, PROCEED STRAIGHT WITH N17 ERMELO, TURN LEFT INTO OOSTHUIZEN STREET, TURN RIGHT INTO ENNIS STREET INTO ERMELO TAXI RANK DROP OFF AND LOAD AND RETURN BACK SAME ROUTE TO SPRINGS MAIN TAXI RANK.
- 7.2.1.1 SPRINGS MAIN TAXI RANK (Origin), Piet Retief (Piet Retief) (Destination) -GPEMM(SLDTA)2126(10010G8201I410124577)FROM SPRINGS MAIN TAXI RANK LOAD, TURN LEFT INTO FIRST STREET, TURN RIGHT INTO FIRST AVENUE, PROCEED STRAIGHT INTO ERMELO ROAD R29, PROCEED STRAIGHT AND PASS THE FOLLOWING TOWNS: DEVON, LEANDRA, PROCEED STRAIGHT INTO NODA STREET, PROCEED STRAIGHT AND JOIN N17, PROCEED STRAIGHT AND PASS KINROSS, PROCEED STRAIGHT INTO VOORTREKKER STREET, PROCEED STRAIGHT INTO MAIN ROAD, PROCEED STRAIGHT AND JOIN RASOL MALEK, PROCEED STRAIGHT AND PASS TRICHARD WITH VOORTREKKER, PROCEED STRAIGHT INTO VISSER STREET, PROCEED STRAIGHT BACK TO N17, TURN RIGHT INTO EEUFEES STREET IN BETHAL, TURN LEFT INTO CLECO STREET, TURN RIGHT INTO CLECO STREET, TURN RIGHT INTO SCHEEPERS STREET, PROCEED STRAIGHT WITH N17 ERMELO, PROCEED STRAIGHT INTO JOUBERT STREET, TURN RIGHT INTO MURRAY STREET, TURN LEFT INTO TAUTE STREET, TURN RIGHT INTO KERK STREET, TURN RIGHT INTO VOORTREKKER STREET, PROCEED STRAIGHT INTO N2, PROCEED STRAIGHT INTO KERK STREET IN PIET RETIEF, TURN RIGHT INTO BRAND STREET TURN RIGHT INTO MARK STREET TURN RIGHT INTO PIET RETIEF, TURN RIGHT INTO BRAND STREET TURN RIGHT INTO MARK STREET TURN RIGHT INTO PIET RETIEF TAXI RANK DROP OFF AND LOAD AND RETURN BACK SAME ROUTE TO SPRINGS MAIN TAXI RANK.
- 7.2.1.1 SPRINGS MAIN TAXI RANK (Origin), Piet Retief (Piet Retief) (Destination) -GPEMM(SLDTA)2126A1(1001OG8201I410124579)FROM SPRINGS MAIN TAXI RANK LOAD, TURN LEFT INTO FIRST STREET, TURN RIGHT INTO FIRST AVENUE, PROCEED STRAIGHT INTO ERMELO ROAD R29, PROCEED STRAIGHT AND PASS THE FOLLOWING TOWNS: DEVON, LEANDRA, PROCEED STRAIGHT INTO NODA STREET, PROCEED STRAIGHT AND JOIN N17, PROCEED STRAIGHT AND PASS KINROSS, PROCEED STRAIGHT INTO VOORTREKKER STREET, PROCEED STRAIGHT INTO MAIN ROAD, PROCEED STRAIGHT AND JOIN RASOL MALEK, PROCEED STRAIGHT AND PASS TRICHARD WITH VOORTREKKER, PROCEED STRAIGHT INTO VISSER STREET, PROCEED STRAIGHT BACK TO N17, TURN RIGHT INTO EEUFEES STREET IN BETHAL, TURN LEFT INTO CLECO STREET, TURN RIGHT INTO CLECO STREET, TURN RIGHT INTO SCHEEPERS STREET, PROCEED STRAIGHT WITH N17 ERMELO, PROCEED STRAIGHT INTO JOUBERT N STREET, TURN RIGHT INTO SLUITER STREET, TURN LEFT INTO WEGDEWOOD STREET, TU PROCEED STRAIGHT INTO KERK STREET IN PIET RETIEF, TURN RIGHT INTO BRAND STREET TURN RIGHT INTO MARK STREET TURN RIGHT INTO PIET RETIEF TAXI RANK DROP OFF AND LOAD AND RETURN BACK SAME ROUTE TO SPRINGS MAIN TAXI RANK.

- 7.2.1.1 SPRINGS MAIN TAXI RANK (Origin), Secunda Taxi Rank(Secunda) (Destination) -GPCOJ(SLDTA)2103(1001OG8000RL10124939)FROM SPRINGS MAIN TAXI RANK LOAD, TURN LEFT INTO FIRST STREET, TURN RIGHT INTO FIRST AVENUE, PROCEED AND JOIN 3RD STREET, TURN LEFT INTO ERMELO ROAD R29, PROCEED STRAIGHT AND TURN RIGHT INTO ANCHOR ROAD, TURN LEFT INTO N17, PROCEED STRAIGHT AND TURN RIGHT INTO STANDERTON ROAD R50, PROCEED STRAIGHT AND TURN LEFT INTO KINROSS MINE ROAD, TURN RIGHT INTO STANDERTON ROAD R546, PROCEED STRAIGHT AND RIGHT INTO EMBHALENHLE TAXI RANK DROP OFF AND LOAD AND RETURN BACK SAME ROUTE TO SPRINGS MAIN TAXI RANK.
- 7.2.1.1 SPRINGS MAIN TAXI RANK (Origin), Secunda Taxi Rank(Secunda) (Destination) -GPCJ(SLDTA)2103.A1(1001OG8000RL10124941)FROM SPRINGS MAIN TAXI RANK LOAD, TURN LEFT INTO FIRST STREET, TURN RIGHT INTO FIRST AVENUE, PROCEED AND JOIN 3RD STREET, TURN L EFT INTO ERMELO ROAD R29, PROCEED STRAIGHT AND PASS DEVON, LESLEY, TURN RIGHT INTO R547 OLD STANDERTON ROAD, TURN LEFT INTO EVANDER R580, TURNLEFT INTO SECUNDA ROAD, TURN RIGHT INTO PAUL KRUGER ROAD, TURN LEFT INTO SECUNDA TAXI RANK DROP OFF AND LOAD AND RETURN BACK SAME ROUTE TO SPRINGS MAIN TAXI RANK.
- 7.2.1.1 SPRINGS MAIN TAXI RANK (Origin), Ladysmith (Ladysmith/Emnambithi) (Destination) -GPEMM(SLDTA)2118(1001OG2202DH10124949)FROM SPRINGS TAXI RANK LOAD, TURN LEFT INTO FIRST STREET TURN RIGHT INTO FIRST AVENUE TURN RIGHT INTO ERMELO ROAD R29 TURN RIGHT INTO WIT ROAD M63, PROCEED STRAIGHT INTO NIGEL R51, PROCEED STRAIGHT AND JOIN HEIDELBURG ROAD R42, TURN LEFT INTO N3 , OFF RAMP INTO BALFOUR R23, PASS GRYLINGSTAD, TURN LEFT INTO NELSON MANDELA DRIVE, PROCEED STRAIGHT AND JOIN VOLKRAST R23, PROCEED STRAIGHT INTO DAN PIENAAR, TURN LEFT INTO JOUBERT STREET, TURN RIGHT INTO LANGSNEK STREET, TURN LEFT INTO VOLKRAST TAXI RANK DROP OFF, TURN LEFT INTO ALLEN STREET, TURN RIGHT INTO KERKLAND STREET, TURN RIGHT INTO VOORTREKKER STREET, PROCEED STRAIGHT INTO NEW CASTLE ROAD N11./ R34, PROCEED STRAIGHT WITH VOORTREKKER STREET INTO NEW CASTLE TAXI RANK DROP OFF, PROCEED STRAIGHT WITH VOORTREKKER STREET, INTO KERKLAND STREET, TURN RIGHT INTO ALLEN STREET, PROCEED STRAIGHT INTO LADYSMITH ROAD N11,TURN LEFT INTO R68 DUNDEE ROAD, PROCEED STRAIGHT INTO KARREL LANDMAN STREET, PROCEED STRAIGHT INTO VICTORIA STREET, PROCEED STRAIGHT INTO DUNDEE MAIN TAXI RANK DROP OFF, TURN RIGHT INTO WILSON STREET, PROCEED STRAIGHT INTO GREYTOWN ROAD R33, PROCEED STRAIGHT INTO POMEROY STREET, TURN LEFT INTO POMEROY TAXI RANK DROP OFF, RETURN BACK TO POMEROY ROAD R33, PROCEED STRAIGHT INTO CHIEFS SKRAAL DROP OFF ALONG THE ROUTE, PROCEED STRAIGHT INTO NGIDI STORE DROP OFF, PROCEED STRAIGHT INTO TUGELA FERRY MAIN STREET, TURN LEFT INTO INKANYEZI CASH & CARRY COMPLEX, INTO TUGELA FERRY TAXI RANK DROP OFF AND LOAD AND RETURN BACK SAME ROUTE TO SPRINGS TAXI RANK.
- 7.2.1.1 SPRINGS MAIN TAXI RANK (Origin), Leandra/Leslie (Highveld East Rural) (Destination) -GPEMM(SLDTA)2119(10010G8203DS10124951)FROM SPRINGS TAXI RANK LOAD,TURN LEFT INTO FIRST STREET,TURN RIGHT INTO FIRST AVENUE,TURN RIGHT INTO ERMELO ROAD R29,PROCEDD STRAIGHT INTO DEVON DROP OFF AND LOAD ,TURN RIGHT INTO STANDERTON ROAD,R50,PROCEED STRAIGHT INTO LESLEY ,PROCEED STRAIGHT INTO LEBOHANG TAXI RANK DROP OFF AND LOAD AND RETURN BACK SAME ROUTE TO SPRINGS MAIN TAXI RANK.

5) 1 x 15 (Seating)

3) 10782 GUMEDE STREET, KWA-THEMA, SPRINGS, 1575 Springs Long Distance Taxi Association

Gazette Number: EKU-AMEND24 (04 Sep 2018)

- 1) AOGPGP0125133 2) SE NHLAPHO 3306105184087
  - 0
- 4) LGPGP0126956 Amendment of Route
- 6)
- 7.1.) Proposed List of Routes
- 7.1.1.) Minibus taxi-type service
- 7.1.1.1. SPRINGS MAIN TAXI RANK (Origin), Burgersfort Taxi Rank (Destination) -
- GPEMM(SLDTA)2113(10010G5000ZA10124043)FROM SPRINGS TAXI RANK\_LOAD,TURN LEFT INTO FIRST STREET,TURN RIGHT INTO FIRST AVENUE,TURN LEFT INTO BOKSBURG ROAD, AND TURN RIGHT INTO WELGEDACHT R555,TURN RIGHT INTO STOFBERG ROAD,PROCEED STRAIGHT AND JOIN WITBANK ROAD,PROCEED STRAIGHT INTO PERSIDA DROP OFF AND LOAD,PROCEED STRAIGHT INTO SANDRA,PROCEED STRAIGHT INTO GELUK ROAD,PROCEED STRAIGHT INTO BAPSFONTEIN ROAD/PRETORIA ROAD R50,TURN RIGHT INTO WITBANK N12,PROCEED STRAIGHT AND TURN LEFT INTO VAN DYKSDRIFT/ MIDDELBERG R575,TURN RIGHT INTO CHURCH STREET,N11,PROCEED STRAIGHT AND TURN RIGHT INTO VAN RIEBEECK STREET, TURN LEFT INTO MEYER STREET,PROCEED STRAIGHT AND JOIN STOFBERG R555,PROCEED STRAIGHT AND PASS BLINK WATER,TURN RIGHT INTO ROSENEKAL DROP OFF,PROCEED STRAIGHT INTO STEEL POORT DROP OFF,TURN RIGHT INTO DIRKWINTERBATCH ROAD R555/37,TURN LEFT NTO LIONVILLE ROAD,TURN RIGHT INTO BURGERSFORTH TAXI RANK DROP OFF AND LOAD AND RETURN BACK SAME ROUTE TO SPRINGS TAXI RANK.

7.1.1.2. SPRINGS MAIN TAXI RANK (Origin), Jane Furse Taxi rank(Ngwaritsi) (Destination) -

GPEMM(SLDTA)2114(1001OG5000ZM10124044)FROM SPRINGS TAXI RANK LOAD,TURN LEFT INTO FIRST STREET,TURN RIGHT INTO FIRST AVENUE,TURN LEFT INTO BOKSBURG ROAD, AND TURN RIGHT INTO WELGEDACHT R555,TURN RIGHT INTO STOFBERG ROAD,PROCEED STRAIGHT AND JOIN WITBANK ROAD N12,OFF RAMP,AND TURN LEFT INTO BRONKHORSTPRUIT ROAD R42,TURN RIGHT INTO GROBLERSDAL ROAD R25,PROCEED STRAIGHT INTO THE FOLLOWING TOWNS: VERINA DROP OFF,PROCEED STRAIGHT INTO GLOBLERSDAL TAXI RANK DROP OFF AND LOAD,PROCEED STRAIGHT INTO MOTETEMA ROAD D1547,PROCEED STRAIGHT INTO TAFELKOP DROP OFF,ELUCAU DROP OFF AND LOAD,SEPHAKU MONSTERLOOS DROP OFF AND LOAD,VLEISCHBOOM DROP OFF AND LOAD,NEBO DROP OFF AND LOAD ,POKWANE DROP OFF ANDNLOAD,GLENCOWIE,PROCEED STRAIGHT AND TURN RIGHT INTO LEBOWAKGOMO ROAD, INTO JANE FURSE TAXI RANK DROP OFF AND LOAD AND RETURN BACK SAME ROUTE TO SPRINGS TAXI RANK.

7.1.1.3. SPRINGS MAIN TAXI RANK (Origin), Pietersburg Central (Pietersburg) (Destination) -

GPEMM(SLDTA)2115(10010G52090G10124045)FROM SPRINGS TAXI RANK\_LOAD,TURN LEFT INTO FIRST STREET,TURN RIGHT INTO FIRST AVENUE,TURN LEFT INTO BOKSBURG ROAD,PROCEED STRAIGHT INTO FOURTH AVENUE,TURN RIGHT INTO PAUL KRUGER ROA,PROCEED STRAIGHT INTO PETIT R51 BAPSFONTEIN ROAD R25,PROCEED STRAIGHT INTO BRONKHORSTPRUIT,TURN LEFT INTO IKANDUSTRIA /CULLINAN ROAD R513/R568,PROCEED STRAIGHT AND JOIN LIBANGENI ROAD,TURN RIGHT INTO SIYABUSWA/MARBLEHALL R573,TURN LEFT INTO ROADTAN ROAD N11,TURN RIGHT INTO IMMERPAN ZEBEDIELA ROAD DROP OFF ALONG THE ROUTE,PROCEED STRAIGHT INTO LEBOWAKGOMO ROAD DROP OFF ALONG THE ROUTE,TURN RIGHT INTO POLOKWANE ROAD R101,PROCEED STRAIGHT AND JOIN N1,PROCEED STRAIGHT INTO SMUTS STREET,PROCEED STRAIGHT INTO GROBLER STREET,TURN LEFT INTO DAHL STREET,TURN RIGHT INTO PRIME SUPERMARKET TAXI RANK DROP OFF AND LOAD AND RETURN BACK SAME ROUTE TO SPRINGS MAIN TAXI RANK.

- 7.1.1.4. SPRINGS MAIN TAXI RANK (Origin), Pietersburg Central (Pietersburg) (Destination) -GPEMM(SLDTA)2115A1(1001OG52090G10124047)FROM SPRINGS TAXI RANK LOAD,TURN LEFT INTO FIRST STREET,TURN RIGHT INTO FIRST AVENUE,TURN LEFT INTO BOKSBURG ROAD,PROCEED STRAIGHT INTO FOURTH AVENUE,TURN RIGHT INTO PAUL KRUGER ROA,PROCEED STRAIGHT INTO PETIT R51,TURN LEFT INTO SPRINGS ROAD,TURN RIGHT INTO PAUL KRUGER ROAD,PROCEED STRAIGHT INTO BIRCH STREET M32,PROCEED STRAIGHT AND JOIN ELM ROAD,PROCEED AND JOIN THIRD AVENUE BRADEL,TURN RIGHT INTO HIGHT ROAD,M57/23,TURN RIGHT INTO PRETORIA ROAD R21,PROCEED STRAIGHT AND JOIN DANI JOUBERT N1,PROCEED INTO PHUMLANI PLAZA,PROCEED STRAIGHT INTO CAROUSEL PLAZA,PROPCEED STRAIGHT INTO KRANSKOP NYL PLAZA,PROCEED STRAIGHT INTO SMUTS STREET,PROCEED STRAIGHT INTO GROBLER STREET,TURN LEFT INTO DAHL STREET,TURN RIGHT INTO PRIME SUPERMARKET TAXI RANK DROP OFF AND LOAD AND RETURN BACK SAME ROUTE TO SPRINGS MAIN TAXI RANK.
- 7.1.1.5. SPRINGS MAIN TAXI RANK (Origin), Kwamhlanga (Kwamahlanga) (Destination) -GPEMM(SLDTA)2117(1001OG8201D610124180)FROM SPRINGS TAXI RANK LOAD, TURN LEFT INTO FIRST STREET, TURN RIGHT INTO FIRST AVENUE, TURN LEFT INTO BOKSBURG ROAD, AND TURN RIGHT INTO WELGEDACHT R555, TURN RIGHT INTO STOFBERG ROAD, PROCEED STRAIGHT AND JOIN WITBANK ROAD, PROCEED STRAIGHT INTO PERSIDA DROP OFF AND LOAD, PROCEED STRAIGHT INTO SANDRA DROP OFF AND LOAD, PROCED STRAIGHT INTO ELOFF DROP OFF AND LOAD, PROCEED STRAIGHT INTO DELMAS, PROCEED STRAIGHT INTO SAREL CILLIERS STREET, TURN LEFT INTO VAN DER WALT STREET, PROPCEED STRAIGHT AND JOIN BRONKHORSTPRUIT ROAD R42, TURN RIGHT INTO BRONKHORSTPRUIT ROAD R25, TURN LEFT NTO DE LAEY STREET, TURN RIGHT INTO LANHAM STREET, TURN RIGHT INTO BRONKHORSTPRUIT TAXI RANK DROP OFF, PROCEED INTO EKNGAL DROP OFF, PROCEED STRAIGHT INTO BRONKHORSTPRUIT TAXI DROP OFF AND LOAD AND RETURN BACK SAME ROUTE TO SPRINGS TAXI RANK.
- 7.1.1.6. SPRINGS MAIN TAXI RANK (Origin), Marble Hall (Marblehall) (Destination) -GPEMM(SLDTA)2121(10010G5201N610124275)FROM SPRINGS TAXI RANK LOAD,TURN LEFT INTO FIRST STREET,TURN RIGHT INTO FIRST AVENUE,TURN LEFT INTO BOKSBURG ROAD, AND TURN RIGHT INTO WELGEDACHT R555,TURN RIGHT INTO STOFBERG ROAD,PROCEED STRAIGHT AND JOIN WITBANK ROAD N12,OFF RAMP,AND TURN LEFT INTO BRONKHORSTPRUIT ROAD R42,TURN RIGHT INTO GROBLERSDAL ROAD R25,PROCEED STRAIGHT INTO THE FOLLOWING TOWNS: VERINA DROP OFF,PROCEED STRAIGHT INTO DENNILTON DROP OFF,TURN LEFT INTO MARBLE HALL R33,AT T-JUNCTION PROCEED STRAIGHT AND TURN RIGHT INTO MARBLE HALL TAXI RANK DROP OFF AND LOAD AND RETURNBACK SAME ROUTE TO SPRINGS MAIN TAXI RANK.
- 7.1.1.7. SPRINGS MAIN TAXI RANK (Origin), Nelspruit (Nelspruit) (Destination) -

GPEMM(SLDTA)2124(10010G8207RO10124575)FROM SPRINGS MAIN TAXI RANK LOAD, TURN LEFT INTO FIRST STREET, TURN RIGHT TO FIRST AVENUE, TURN LEFT INTO BOKSBURG ROAD, TURN RIGHT INTO WELGEDAGT ROAD (R555,)TURN RIGHT INTO WITBANK N12, PROCEED AND PASS MIDDELBURG TOLL PLAZA, PROCEED STRAIGHT INTO BELFAST, MACHADODORP PLAZA N4, TURN LEFT INTO HARDEKOOL STREET, PROCEED STRAIGHT AND JOIN OLD PRETORIA ROAD, PROCEED STRAIGHT AND JOIN ANDREW STREET INTO NELSPRUIT TAXI RANK DROP OFF AND LOAD AND RETURN BACK SAME ROUTE TO SPRINGS MAIN TAXI RANK.

- 7.1.1.8. SPRINGS MAIN TAXI RANK (Origin), Ermelo (Ermelo) (Destination) -GPEMM(SLDTA)2125(10010G82026010124576)FROM SPRINGS MAIN TAXI RANK LOAD, TURN LEFT INTO FIRST STREET, TURN RIGHT INTO FIRST AVENUE, PROCEED STRAIGHT INTO ERMELO ROAD R29, PROCEED STRAIGHT AND PASS THE FOLLOWING TOWNS: DEVON, LEANDRA, PROCEED STRAIGHT INTO NODA STREET, PROCEED STRAIGHT AND JOIN N17, PROCEED STRAIGHT AND PASS KINROSS, PROCEED STRAIGHT INTO VOORTREKKER STREET, PROCEED STRAIGHT INTO MAIN ROAD, PROCEED STRAIGHT AND JOIN RASOL MALEK, PROCEED STRAIGHT AND PASS TRICHARD WITH VOORTREKKER, PROCEED STRAIGHT INTO VISSER STREET, PROCEED STRAIGHT BACK TO N17, TURN RIGHT INTO EEUFEES STREET IN BETHAL, TURN LEFT INTO CLECO STREET, TURN RIGHT INTO CLECO STREET, TURN RIGHT INTO SCHEEPERS STREET, PROCEED STRAIGHT WITH N17 ERMELO, TURN LEFT INTO OOSTHUIZEN STREET, TURN RIGHT INTO ENNIS STREET INTO ERMELO TAXI RANK DROP OFF AND LOAD AND RETURN BACK SAME ROUTE TO SPRINGS MAIN TAXI RANK.
- 7.1.1.9. SPRINGS MAIN TAXI RANK (Origin), Piet Retief (Piet Retief) (Destination) -GPEMM(SLDTA)2126(1001OG8201I410124577)FROM SPRINGS MAIN TAXI RANK LOAD, TURN LEFT INTO FIRST STREET, TURN RIGHT INTO FIRST AVENUE, PROCEED STRAIGHT INTO ERMELO ROAD R29, PROCEED STRAIGHT AND PASS THE FOLLOWING TOWNS: DEVON, LEANDRA, PROCEED STRAIGHT INTO NODA STREET, PROCEED STRAIGHT AND JOIN N17, PROCEED STRAIGHT AND PASS KINROSS, PROCEED STRAIGHT INTO VOORTREKKER STREET, PROCEED STRAIGHT INTO MAIN ROAD, PROCEED STRAIGHT AND JOIN RASOL MALEK, PROCEED STRAIGHT AND PASS TRICHARD WITH VOORTREKKER, PROCEED STRAIGHT INTO VISSER STREET, PROCEED STRAIGHT BACK TO N17, TURN RIGHT INTO EEUFEES STREET IN BETHAL, TURN LEFT INTO CLECO STREET, TURN RIGHT INTO CLECO STREET, TURN RIGHT INTO SCHEEPERS STREET, PROCEED STRAIGHT WITH N17 ERMELO, PROCEED STRAIGHT INTO JOUBERT STREET, TURN RIGHT INTO MURRAY STREET, TURN LEFT INTO TAUTE STREET, TURN RIGHT INTO KERK STREET, TURN LEFT INTO VOORTREKKER STREET, PROCEED STRAIGHT INTO N2, PROCEED STRAIGHT INTO KERK STREET IN PIET RETIEF, TURN RIGHT INTO BRAND STREET TURN RIGHT INTO MARK STREET TURN RIGHT INTO PIET RETIEF TAXI RANK DROP OFF AND LOAD AND RETURN BACK SAME ROUTE TO SPRINGS MAIN TAXI RANK.
- 7.1.1.1 SPRINGS MAIN TAXI RANK (Origin), Piet Retief (Piet Retief) (Destination) -GPEMM(SLDTA)2126A1(1001OG8201I410124579)FROM SPRINGS MAIN TAXI RANK LOAD,TURN LEFT INTO FIRST STREET,TURN RIGHT INTO FIRST AVENUE,PROCEED STRAIGHT INTO ERMELO ROAD R29,PROCEED STRAIGHT AND PASS THE FOLLOWING TOWNS: DEVON,LEANDRA,PROCEED STRAIGHT INTO NODA STREET,PROCEED STRAIGHT AND JOIN N17,PROCEED STRAIGHT AND PASS KINROSS,PROCEED STRAIGHT INTO VOORTREKKER STREET,PROCEED STRAIGHT INTO MAIN ROAD,PROCEED STRAIGHT AND JOIN RASOL MALEK,PROCEED STRAIGHT AND PASS TRICHARD WITH VOORTREKKER,PROCEED STRAIGHT INTO VISSER STREET,PROCEED STRAIGHT BACK TO N17,TURN RIGHT INTO EEUFEES STREET IN BETHAL,TURN LEFT INTO CLECO STREET,TURN RIGHT INTO CLECO STREET,TURN RIGHT INTO SCHEEPERS STREET,PROCEED STRAIGHT WITH N17 ERMELO,PROCEED STRAIGHT INTO JOUBERT N STREET,TURN RIGHT INTO SLUITER STREET,TURN LEFT INTO WEGDEWOOD STREET,TU PROCEED STRAIGHT INTO KERK STREET IN PIET RETIEF,TURN RIGHT INTO BRAND STREET TURN RIGHT INTO MARK STREET TURN RIGHT INTO PIET RETIEF TAXI RANK DROP OFF AND LOAD AND RETURN BACK SAME ROUTE TO SPRINGS MAIN TAXI RANK.
- 7.1.1.1 SPRINGS MAIN TAXI RANK (Origin), Secunda Taxi Rank(Secunda) (Destination) -GPCOJ(SLDTA)2103(1001OG8000RL10124939)FROM SPRINGS MAIN TAXI RANK LOAD, TURN LEFT INTO FIRST STREET, TURN RIGHT INTO FIRST AVENUE, PROCEED AND JOIN 3RD STREET, TURN LEFT INTO ERMELO ROAD R29, PROCEED STRAIGHT AND TURN RIGHT INTO ANCHOR ROAD, TURN LEFT INTO N17, PROCEED STRAIGHT AND TURN RIGHT INTO STANDERTON ROAD R50, PROCEED STRAIGHT AND TURN LEFT INTO KINROSS MINE ROAD, TURN RIGHT INTO STANDERTON ROAD R546, PROCEED STRAIGHT AND RIGHT INTO EMBHALENHLE TAXI RANK DROP OFF AND LOAD AND RETURN BACK SAME ROUTE TO SPRINGS MAIN TAXI RANK.
- 7.1.1.1 SPRINGS MAIN TAXI RANK (Origin), Secunda Taxi Rank(Secunda) (Destination) -GPCJ(SLDTA)2103.A1(1001OG8000RL10124941)FROM SPRINGS MAIN TAXI RANK LOAD, TURN LEFT INTO FIRST STREET, TURN RIGHT INTO FIRST AVENUE, PROCEED AND JOIN 3RD STREET, TURN L EFT INTO ERMELO ROAD R29, PROCEED STRAIGHT AND PASS DEVON, LESLEY, TURN RIGHT INTO R547 OLD STANDERTON ROAD, TURN LEFT INTO EVANDER R580, TURNLEFT INTO SECUNDA ROAD, TURN RIGHT INTO PAUL KRUGER ROAD, TURN LEFT INTO SECUNDA TAXI RANK DROP OFF AND LOAD AND RETURN BACK SAME ROUTE TO SPRINGS MAIN TAXI RANK.
- 7.1.1.1 SPRINGS MAIN TAXI RANK (Origin), Ladysmith (Ladysmith/Emnambithi) (Destination) -GPEMM(SLDTA)2118(1001OG2202DH10124949)FROM SPRINGS TAXI RANK LOAD,TURN LEFT INTO FIRST STREET,TURN RIGHT INTO FIRST AVENUE,TURN RIGHT INTO ERMELO ROAD R29,TURN RIGHT INTO WIT ROAD M63,PROCEED STRAIGHT INTO NIGEL R51,PROCEED STRAIGHT AND JOIN HEIDELBURG ROAD

R42,TURN LEFT INTO N3 ,OFF RAMP INTO BALFOUR R23,PASS GRYLINGSTAD,TURN LEFT INTO NELSON MANDELA DRIVE,PROCEED STRAIGHT AND JOIN VOLKRAST R23,PROCEED STRAIGHT INTO DAN PIENAAR,TURN LEFT INTO JOUBERT STREET,TURN RIGHT INTO LANGSNEK STREET,TURN LEFT INTO VOLKRAST TAXI RANK DROP OFF, TURN LEFT INTO ALLEN STREET, TURN RIGHT INTO KERKLAND STREET, TURN RIGHT INTO VOORTREKKER STREET, PROCEED STRAIGHT INTO NEW CASTLE ROAD N11./ R34,PROCEED STRAIGHT WITH VOORTREKKER STREET INTO NEW CASTLE TAXI RANK DROP OFF,PROCEED STRAIGHT WITH VOORTREKKER STREET,INTO KERKLAND STREET, TURN RIGHT INTO ALLEN STREET,PROCEED STRAIGHT INTO LADYSMITH

ROAD N11,TURN LEFT INTO R68 DUNDEE ROAD,PROCEED STRAIGHT INTO KARREL LANDMAN STREET,PROCEED STRAIGHT INTO VICTORIA STREET, PROCEED STRAIGHT INTO DUNDEE MAIN TAXI RANK DROP OFF,TURN RIGHT INTO WILSON STREET,PROCEED STRAIGHT INTO GREYTOWN ROAD R33,PROCEED STRAIGHT INTO POMEROY STREET, TURN LEFT INTO POMEROY TAXI RANK DROP OFF,RETURN BACK TO POMEROY ROAD R33,PROCEED STRAIGHT INTO CHIEFS SKRAAL DROP OFF ALONG THE ROUTE,PROCEED STRAIGHT INTO NGIDI STORE DROP OFF, PROCEED STRAIGHT INTO TUGELA FERRY MAIN STREET,TURN LEFT INTO INKANYEZI CASH & CARRY COMPLEX,INTO TUGELA FERRY TAXI RANK DROP OFF AND LOAD AND RETURN BACK SAME ROUTE TO SPRINGS TAXI RANK.

- 7.1.1.1 SPRINGS MAIN TAXI RANK (Origin), Leandra/Leslie (Highveld East Rural) (Destination) -GPEMM(SLDTA)2119(10010G8203DS10124951)FROM SPRINGS TAXI RANK LOAD,TURN LEFT INTO FIRST STREET,TURN RIGHT INTO FIRST AVENUE,TURN RIGHT INTO ERMELO ROAD R29,PROCEDD STRAIGHT INTO DEVON DROP OFF AND LOAD ,TURN RIGHT INTO STANDERTON ROAD,R50,PROCEED STRAIGHT INTO LESLEY ,PROCEED STRAIGHT INTO LEBOHANG TAXI RANK DROP OFF AND LOAD AND RETURN BACK SAME ROUTE TO SPRINGS MAIN TAXI RANK.
- 7.1.1.1 SPRINGS MAIN TAXI RANK (Origin), Umtata Main Rank (Destination) -GPEMM(SLDTA)2203A2(1001OG30014B10170454)FROM SPRINGS MAIN TAXI RANK LOAD, TURN RIGHT INTO FIRST STREET, TURN RIGHT INTO MAIN REEF ROAD, TURN LEFT INTO PLANTATION ROAD, TURN RIGHT INTO WEST ROAD, TURN LEFT INTO THEMA ROAD, TURN RIGHT INTO JOB MASEKO ROAD, TURN LEF INTO 12TH ROAD, PROCEED STRAIGHT AND TURN RIGHT INTO GELUKSDAL ROAD, TURN LEFT INTO HEIDELBURG ROAD PROCEED STRAIGHT WITH N1, PASS KROONSTAD, VENTERSBURG, PARYS, PROCEED STRAIGHT INTO WYNBURG.PROCEED STRAIGHT INTO BLOEMFONTEIN TURN LEFT INTO N6, PROCEED STRAIGHT INTO RIEDERSBURG , PASS SMITHFIELD DROP OFF, ROUXVILLE DROP OFF, PROCEED STRAIGHT INTO ALIWAL NORTH DROP OFF, PROCEED STRAIGHT INTO JAMES TOWN DROP OFF, PROCEED STRAIGHT INTO QUEENSTOWN DROP OFF, PROCEED STRAIGHT AND TURN RIGHT INTO R61 COFIMVABA DROP OFF PROCEED STRAIGHT AND TURN RIGHT INTO TSOMO, PROCEED STRAIGHT INTO NQAMAKHWE DROP OFF ,PROCEED STRAIGHT INTO BUTTERWORTH,PROCEED STRAIGHT AND TURN LEFT INTO IDUTYWA, PROCEED STRAIGHT AND JOIN NELSON MANDELA DRIVE, LEFT INTO YORK ROAD, INTO UMTATA EAGLES STREET TEMPORARY ALLOCATED TAXI RANK DROP OFF AND LOAD . RETURN ROUTE: LOAD AT IDUTYWA, BUTTERWORTH, COFIMVABA AND RETURN BACK SAME ROUTE TO SPRINGS MAIN TAXI RANK.

7.1.1.1 SPRINGS MAIN TAXI RANK (Origin), Kwaggafontein (Thembisile Rural) (Destination) -GPEMM(STA)(SLDTA)2201(1001OG8200UG10170458)FROM SPRINGS MAIN TAXI RANK LOAD, TURN LEFT INTO FIRST STREET, TURN RIGHT TO FIRST AVENUE, TURN LEFT INTO SECOND STREET, TURN RIGHT WELGEDAGT ROAD (R555,)TURN RIGHT INTO N12 WITBANK, PROCEED STRAIGHT AND OFFRAMP INTO R25,BRONKHORSTPRUIT ROAD, DROP OFF ALONG THE ROUTE, PROCEED STRAIGHT AND TURN RIGHT INTO BAPSFONTEIN ROAD R25,PROCEED STRAIGHT AND TURN LEFT INTO CULLINAN ROAD, TURN RIGHT INTO ENKANDASTRIA ROAD R513,DROP OFF AT FOURWAY STOP AND ALONG THE ROUTE, PROCEED STRAIGHT INTO FOURWAY STOP DROP OFF, TURN RIGHT INTO MOLOTO ROAD DROP OFF, PROCEED STRAIGHT INTO KWAGAFONTEIN,TURN RIGHT INTO KWAGGA C, INTO KWAGAFONTEIN PLAZA TAXI RANK DROP OFF AND LOAD.

RETURN ROUTE: FROM RETURN BACK SAME ROUTE UNTIL WELGEDACHT ROAD, TURN LEFT INTO 3RD STREET, TURN RIGHT INTO FIRST AVENUE, TURN LEFT INTO FIRST STREET, INTO SPRINGS MAIN TAXI RANK.

7.1.1.1 SPRINGS MAIN TAXI RANK (Origin), Kwaggafontein (Thembisile Rural) (Destination) - GPEMM(STA) (SLDTA) 2201A1(1001OG8200UG10170460)FROM SPRINGS MAIN TAXI RANK LOAD, TURN LEFT INTO FIRST STREET, TURN RIGHT TO FIRST AVENUE, TURN LEFT INTO FOURTH AVENUE, TURN RIGHT INTO PAUL KRUGER ROAD, PROCEED STRAIGHT AND JOIN PETITE ROAD R51, PROCEED STRAIGHT INTO BAPSFONTEIN R25, PROCEED STRAIGHT INTO BRONKHORSTSPRUIT, TURN LEFT INTO ENKANDASTRIA CULLINAN, PROCEED STRAIGHT INTO LIBA NGENI ROAD, TURN RIGHT INTO MOLOTO ROAD DROP OFF, PROCEED STRAIGHT INTO KWAGAFONTEIN, TURN RIGHT INTO KWAGGA C, INTO KWAGAFONTEIN PLAZA TAXI RANK DROP OFF AND LOAD.

RETURN ROUTE: FROM RETURN BACK SAME ROUTE UNTIL FOURTH AVENUE, PROCEED STRAIGHT AND JOIN BOKSBURG STREET, TURN RIGHT INTO 3RD STREET, TURN RIGHT INTO SECOND STREET, TURN RIGHT INTO FIRST STREET INTO SPRINGS MAIN TAXI RANK.

7.1.1.1 SPRINGS MAIN TAXI RANK (Origin), Umtata Main Rank (Destination) - GPEMM(STA) (SLDTA)

2203(1001OG30014B10170461)FROM SPRINGS MAIN TAXI RANK LOAD, TURN RIGHT INTO FIRST STREET, TURN RIGHT INTO MAIN REEF ROAD, TURN LEFT INTO PLANTATION ROAD, TURN RIGHT INTO WEST ROAD, TURN LEFT INTO THEMA ROAD, TURN RIGHT INTO JOB MASEKO ROAD, TURN LEFT INTO 12TH ROAD, PROCEED STRAIGHT AND TURN RIGHT INTO GELUKSDAL ROAD, TURN LEFT INTO HEIDELBURG ROAD, TURN LEFT INTO N3, PROCEED STRAIGHT AND OFF RAMP INTO PIETERMARITZBURG, TURN RIGHT INTO ALBERT LUTHULI STREET, PROCEED STRAIGHT AND TURN LEFT INTO CHURCH STREET, PROCEED STRAIGHT AND PASS IXOPO, UMZIMKHULU DROP OFF, KOKSTAD DROP OFF, PROCEED STRAIGHT INTO N2, PROCEED STRAIGHT INTO FLAGSTAFF DROP OFF ALONG THE ROUTE, PROCEED STRAIGHT INTO RIZANA DROP OFF, PROCEED STRAIGHT INTO FLAGSTAFF DROP OFF, PROCEED STRAIGHT AND JOIN N2, PROCEED STRAIGHT INTO FLAGSTAFF DROP OFF, PROCEED STRAIGHT AND JOIN N2, PROCEED STRAIGHT INTO MOUNT AYLIFF DROP OFF, PROCEED STRAIGHT AND JOIN N2, PROCEED STRAIGHT INTO MOUNT FRERE DROP OFF, PROCEED STRAIGHT INTO QUMBU DROP OFF, TURN RIGHT INTO N2, PROCEED STRAIGHT INTO MOUNT FRERE DROP OFF, PROCEED STRAIGHT INTO QUMBU DROP OFF, TURN RIGHT INTO N2, PROCEED STRAIGHT INTO MOUNT AYLIFF DROP OFF, NO CEED STRAIGHT AND JOIN N2, PROCEED STRAIGHT INTO MUTATA, TURN RIGHT INTO T30, TAXI RANK (UMTATA) DROP OFF, AND LOAD.

RETURN ROUTE: LOAD AT BIZANA, FLAGSTAFF, MATATIELE AND RETURN BACK SAME ROUTE TO SPRINGS MAIN TAXI RANK.

- 7.1.1.1 SPRINGS MAIN TAXI RANK (Origin), Umtata NU (King Sabata Dalindyebo Rural) (Destination) GPEMM(STA) (SLDTA) 2203A2(1001OG3202US10170464) FROM SPRINGS MAIN TAXI RANK LOAD TURN RIGHT INTO FIRST STREET, TURN RIGHT INTO MAIN REEF ROAD, TURN LEFT INTO PLANTATION ROAD, TURN RIGHT INTO WEST ROAD, TURN LEFT INTO THEMA ROAD, TURN RIGHT INTO JOB MASEKO ROAD, TURN LEF INTO 12TH ROAD, PROCEED STRAIGHT AND TURN RIGHT INTO GELUKSDAL ROAD, TURN LEFT INTO HEIDELBURG ROAD PROCEED STRAIGHT WITH N1, PASS KROONSTAD, VENTERSBURG, PARYS, PROCEED STRAIGHT INTO WYNBURG, PROCEED STRAIGHT INTO BLOEMFONTEIN TURN LEFT INTO N6, PROCEED STRAIGHT INTO RIEDERSBURG , PASS SMITHFIELD DROP OFF, ROUXVILLE DROP OFF, PROCEED STRAIGHT INTO ALIWAL NORTH DROP OFF, PROCEED STRAIGHT INTO JAMES TOWN DROP OFF, PROCEED STRAIGHT INTO QUEENSTOWN DROP OFF, PROCEED STRAIGHT AND TURN RIGHT INTO R61 COFIMVABA DROP OFF PROCEED STRAIGHT AND TURN RIGHT INTO TSOMO, PROCEED STRAIGHT INTO NQAMAKHWE DROP OFF ,PROCEED STRAIGHT INTO BUTTERWORTH,PROCEED STRAIGHT AND TURN LEFT INTO IDUTYWA, PROCEED STRAIGHT AND JOIN NELSON MANDELA DRIVE, LEFT INTO YORK ROAD, INTO UMTATA EAGLES STREET TEMPORARY ALLOCATED TAXI RANK DROP OFF AND LOAD RETURN ROUTE: LOAD AT IDUTYWA, BUTTERWORTH, COFIMVABA AND RETURN BACK SAME ROUTE TO SPRINGS MAIN TAXI RANK.
- 7.1.1.2 SPRINGS MAIN TAXI RANK (Origin), Piet Retief (Piet Retief) (Destination) GPEMM(STA) (SLDTA) 2208(1001OG8201I410170465)FROM SPRINGS MAIN TAXI RANK LOAD, TURN LEFT INTO FIRST STREET, TURN RIGHT INTO FIRST AVENUE, PROCEED STRAIGHT INTO ERMELO ROAD R29, PROCEED STRAIGHT AND PASS THE FOLLOWING TOWNS: DEVON, PROCEED STRAIGHT INTO LEANDRA, PROCEED STRAIGHT INTO NAUDE STREET, PROCEED STRAIGHT AND JOIN N17, PROCEED STRAIGHT AND PASS KINROSS, PROCEED STRAIGHT INTO VOORTREKKER STREET, PROCEED STRAIGHT INTO MAIN ROAD, PROCEED STRAIGHT AND JOIN RASOL MALEK, PROCEED STRAIGHT AND PASS TRICHARD WITH VOORTREKKER, PROCEED STRAIGHT INTO VISSER STREET, PROCEED STRAIGHT BACK TO N17, TURN RIGHT INTO EEUFEES STREET IN BETHAL, TURN LEFT INTO CLECO STREET, TURN LEFT INTO SCHEEPERS STREET, PROCEED STRAIGHT WITH N17 ERMELO, PROCEED AND JOIN LOTHAIR ROAD R33 OFFLOAD, PROCEED TO FERNIE TAXI RANK OFFLOAD, PROCEED TO MAYFLOWER OFFLOAD, PROCEED TO DUNDONALD TAXI RANK OFFLOAD, PROCEED TO MAYFLOWER OFFLOAD, RETURN BACK SAME ROUTE TO SPRINGS MAIN TAXI RANK.
- 7.1.1.2 SPRINGS MAIN TAXI RANK (Origin), Umtata NU (King Sabata Dalindyebo Rural) (Destination) -GPEMM(STA)2203A1(10010G3202US10170468) FROM SPRINGS MAIN TAXI RANK LOAD, TURN RIGHT INTO FIRST STREET, TURN RIGHT INTO MAIN REEF ROAD, TURN LEFT INTO PLANTATION ROAD, TURN RIGHT INTO WEST ROAD, TURN LEFT INTO THEMA ROAD, TURN RIGHT INTO JOB MASEKO ROAD, TURN LEF INTO 12TH ROAD PROCEED STRAIGHT AND TURN RIGHT INTO GELUKSDAL ROAD TURN LEFT INTO HEIDELBURG ROAD, TURN LEFT INTO N3, PROCEED STRAIGHT AND PASS HEIDELBURG, VILLIERS, WARDEN, HARRY SMITH, ESCOURT, MOOI RIVER, HOWICK, OFF RAMP INTO R99, TURN RIGHT INTO BULWER R617, DROP OFF ,PROCEED STRAIGHT AND JOIN R617, PROCEED STRAIGHT INTO UNDERBERG, DROP OFF, PROCEED STRAIGHT INTO SWARTBERG DROP, PROCEED STRAIGHT INTO CEDARVILLE DROP OFF, PROCEED STRAIGHT INTO MATATIELE DROP OFF, PROCEED STRAIGHT INTO N2, KOKSTAD DROP OFF, PROCEED STRAIGHT INTO N2, PROCEED STRAIGHT INTO PHAKADE R61, DROP OFF, PROCEED STRAIGHT INTO BIZANA DROP OFF.PROCEED STRAIGHT INTO FLAGSTAFF DROP OFF ALONG THE ROUTE.PROCEED STRAIGHT INTO LUSIKISIKI DROP OFF, PROCEED STRAIGHT INTO MOUNT AYLIFF DROP OFF, PROCEED STRAIGHT AND JOIN N2, PROCEED STRAIGHT INTO MOUNT FRERE DROP OFF, PROCEED STRAIGHT INTO QUMBU DROP OFF ALONG THE ROUTE, PROCEED STRAIGHT AND TURN RIGHT INTO T21, INTO TSOLO TAXI RANK DROP OFF, TURN RIGHT INTO N2, PROCEED STRAIGHT INTO UMTATA, TURN RIGHT INTO MADEIRA STREET, TURN RIGHT INTO ELLIOT STREET, INTO EAGLES STREET TEMPORARY ALLOCATED TAXI RANK(UMTATA) DROP OFF AND LOAD.

RETURN ROUTE: LOAD AT MATATIELE AND RETURN BACK SAME ROUTE TO SPRINGS MAIN TAXI RANK.

7.1.1.2 SPRINGS MAIN TAXI RANK (Origin), Piet Retief (Piet Retief) (Destination) -

GPEMM(SLDTA)2126A2(1001OG8201I410172890)FROM SPRINGS MAIN TAXI RANK LOAD, TURN LEFT INTO FIRST STREET, TURN RIGHT INTO FIRST AVENUE, PROCEED STRAIGHT INTO ERMELO ROAD R29, PROCEED STRAIGHT AND PASS THE FOLLOWING TOWNS: DEVON LEANDRA. PROCEED STRAIGHT INTO NODA STREET, PROCEED STRAIGHT AND JOIN N17, PROCEED STRAIGHT AND PASS KINROSS, PROCEED STRAIGHT INTO VOORTREKKER STREET, PROCEED STRAIGHT INTO MAIN ROAD, PROCEED STRAIGHT AND JOIN RASOL MALEK, PROCEED STRAIGHT AND PASS TRICHARD WITH VOORTREKKER, PROCEED STRAIGHT INTO VISSER STREET, PROCEED STRAIGHT BACK TO N17, TURN RIGHT INTO EEUFEES STREET IN BETHAL, TURN LEFT INTO CLECO STREET, TURN RIGHT INTO CLECO STREET, TURN RIGHT INTO SCHEEPERS STREET, PROCEED STRAIGHT WITH N17 ERMELO, TURN LEFT INTO OOSTHUIZEN STREET, TURN RIGHT INTO ENNIS STREET, TURN LEFT INTO NAUDE, TURN LEFT INTO NAUDE STREET, TURN RIGHT INTO JOUBERT STREET, TURN LEFT INTO PIET RETIEF ROAD N12, TURN RIGHT INTO INDUSTRIA ROAD, TURN LEFT INTO BORDER STREET, TURN LEFT INTO VOORTREKKER ROAD, PROCEED STRAIGHT INTO PIET RETIEF ROAD N12, PROCEED STRAIGHT INTO KERK STREET, TURN LEFT INTO BRAND STREET, PROCEED STRAIGHT INTO MAHAMBA BORDER POST, PROCEED STRAIGHT AND JOIN MR 9, PROCEED STRAIGHT INTOI NHLANGANO HLATHIKHULU ROAD, TURN RIGHT INTO NHLANGANO ROAD MR11, TURN RIGHT INTO NHLANGANO TAXI RANK DROP OFF AND LOAD

RETURN ROUTE: A1 FROM N17 TURN WITS RIFLE DRIVE, TURN RIGHT INTO RUSSEL ROAD, PROCEED AND JOIN LAKE ROAD, PROCEED AND JOIN JOUBERT STREET, PROCEED AND JOIN PRESIDENT STREET, TURN RIGHT INTO GEORGE STREET, LEFT INTO VICTORIA ROAD, TURN RIGHT INTO OOSTHUIZEN ROAD, TURN LEFT INTO RAILWAY STREET, TURN RIGHT INTO GERMISTON TAXI RANK, OFFLOAD ONLY AND RETURN BACK TO SPRINGS TAXI RANK EMPTY. A2 FROM N17 OFFRAMP INTO WEMMER PAN ROAD, TURN LEFT INTO FENNEL ROAD, TURN RIGHT INTO ROSSETENVILLE ROAD, PROCEED AND JOIN VON WILLIGH STREET, TURN LEFT INTO PLAIN AND OFFLOAD AT CORNER PLAIN AND WANDERERS STREET AND RETURN BACK TO SPRINGS EMPTY.

- 7.1.1.2 SPRINGS MAIN TAXI RANK (Origin), Witbank (Witbank) (Destination) -GPEMM(SLDTA)2108(1001OG8203FF10124035)FROM SPRINGS MAIN TAXI RANK LOAD, TURN LEFT INTO FIRST STREET, TURN RIGHT TO FIRST AVENUE, TURN LEFT INTO BOKSBURG ROAD, TURN RIGHT INTO WELGEDAGT ROAD (R555,)TURN RIGHT INTO STOFBERG ROAD, PROCEED STRAIGHT AND PASS THE FOLLOWING TOWNS : PERSIDA, ELOFF, DELMAS, OGIES DROP OFF, BLACKHILL DROP OFF, PROCEED STRAIGHT AND JOIN EADIE STREET, TURN LEFT INTO BURGER STREET, TURN RIGHT INTO ROGER STREET, TURN RIGHT INTO WITBANK TAXI RANK AND RETURN BACK SAME ROUTE TO SPRINGS MAIN TAXI RANK .
- 7.1.1.2 SPRINGS MAIN TAXI RANK (Origin), Witbank (Witbank) (Destination) -GPEMM(SLDTA)2108A1(1001OG8203FF10124036)FROM SPRINGS MAIN TAXI RANK LOAD,TURN LEFT INTO FIRST STREET,TURN RIGHT TO FIRST AVENUE,TURN RIGHT INTO 3RD AVENUE,PROCEED STRAIGHT INTO WELGEDACHT ROAD R555,TURN RIGHT INTO WITBANK ROAD N12,TURN LEFT INTO OGIES/BALMORAL OFF RAMP R545 DROP OFF,TURN RIGHT INTO VULINDLELA TAXI RANK AT PHOLA DROP OFF,RETURN BACK TO WITBANK N12,PROCEED STRAIGHT INTO BLACKHILL ROAD,TURN RIGHT INTO BLACKHILL R555, TURN RIGHT INTO STOFBERG ROAD,PROCEED STRAIGHT AND PASS THE FOLLOWING TOWNS :PERSIDA,ELOFF,DELMAS,OGIES DROP OFF, BLACKHILL DROP OFF ,PROCEED STRAIGHT AND JOIN EADIE STREET,TURN LEFT INTO BURGER STREET,TURN RIGHT INTO ROGER STREET,TURN RIGHT INTO WITBANK TAXI RANK AND RETURN BACK SAME ROUTE TO SPRINGS MAIN TAXI RANK .
- 7.1.1.2 SPRINGS MAIN TAXI RANK (Origin), Bushbuckridge (Bushbuckridge Rural) (Destination) -GPEMM(SLDTA)2109(1001OG820AMP10124037)FROM SPRINGS MAIN TAXI RANK LOAD,TURN LEFT INTO FIRST STREET,TURN RIGHT TO FIRST AVENUE,TURN LEFT INTO BOKSBURG ROAD,TURN RIGHT INTO WELGEDAGT ROAD (R555,)TURN RIGHT INTO WITBANK N12,PROCEED AND PASS MIDDELBURG TOLL PLAZA,PROCEED STRAIGHT INTO BELFAST,MACHADODORP PLAZA N4,TURN LEFT INTO HARDEKOOL STREET,PROCEED STRAIGHT AND JOIN OLD PRETRORIA ROAD,TURN LEFT INTO DAN PIENAAR ROAD R40,PROCEED STRAIGHT TO WHITE RIVER ROAD,PROCEED STRAIGHT AND JOIN KRUGER PARK ROAD,TURN LEFT INTO KLEINHANS STREET,TURN RIGHT INTO HAZYVIEW ROAD R538,PROCEED STRAIGHT INTO WHITE RIVER ENT. MAIN ROAD,PROCEED STRAIGHT INTO BOKSBOKRAND R40,TURN LEFT INTO BUSHBUCKRIDGE TAXI RANK DROP OFF AND LOAD AND RETURN BACK SAME TO SPRINGS MAIN TAXI RANK.
- 7.1.1.2 SPRINGS MAIN TAXI RANK (Origin), Delmas (Delmas) (Destination) -GPEMM(SLDTA)2111(1001OG8205RT10124040)FROM SPRINGS TAXI RANK LOAD,TURN LEFT INTO FIRST STREET,TURN RIGHT INTO FIRST AVENUE,TURN LEFT INTO BOKSBURG ROAD, AND TURN RIGHT INTO WELGEDACHT R555, TURN RIGHT INTO STOFBERG ROAD,PROCEED STRAIGHT AND JOIN WITBANK ROAD,PROCEED STRAIGHT INTO PERSIDA DROP OFF AND LOAD,PROCEED STRAIGHT INTO SANDRA DROP OFF AND LOAD,PROCED STRAIGHT INTO ELOFF DROP OFF AND LOAD,PROCEED STRAIGHT INTO DELMAS,

PROCEED STRAIGHT INTO SAREL CILLIERS STREET DROP OFF AND LOAD ALONG THE ROUTE ,INTO DELMAS TAXI RANK DROP OFF AND LOAD AND RETURN BACK SAME ROUTE TO SPRINGS MAIN TAXI RANK .

- 7.1.1.2 SPRINGS MAIN TAXI RANK (Origin), Pongola Taxi Rank (Destination) -GPEMM(SLDTA)2112(1001OG20019F10124042)FROM SPRINGS MAIN TAXI RANK LOAD,TURN LEFT INTO FIRST STREET,TURN RIGHT INTO FIRST AVENUE,PROCEED STRAIGHT INTO ERMELO ROAD R29,PROCEED STRAIGHT AND PASS THE FOLLOWING TOWNS: DEVON,LEANDRA,PROCEED STRAIGHT INTO NODA STREET,PROCEED STRAIGHT AND JOIN N17,PROCEED STRAIGHT AND PASS KINROSS,PROCEED STRAIGHT INTO VOORTREKKER STREET,PROCEED STRAIGHT INTO MAIN ROAD,PROCEED STRAIGHT AND JOIN RASOL MALEK,PROCEED STRAIGHT AND PASS TRICHARD WITH VOORTREKKER,PROCEED STRAIGHT INTO VISSER STREET,PROCEED STRAIGHT BACK TO N17,TURN RIGHT INTO EEUFEES STREET IN BETHAL,TURN LEFT INTO CLECO STREET,TURN RIGHT INTO CLECO STREET,TURN RIGHT INTO SCHEEPERS STREET,PROCEED STRAIGHT WITH N17 ERMELO,PROCEED STRAIGHT INTO N2,TURN RIGHT INTO INDUSTRIA ROAD,TURN LEFT INTO BORDER STREET,TURN LEFT INTO VOORTREKKER ROAD,PROCEED STRAIGHT AND JOIN N2 PONGOLA ROAD,TURN LEFT INTO NAUDE STREET,TURN LEFT INTO PONGOLA TAXI RANK DROP OFF AND LOAD AND RETURN SAME ROUTE TO SPRINGS MAIN TAXI RANK.
- 7.2.) Current List of Routes
- 7.2.1.) Long distance service
- 7.2.1.1. SPRINGS MAIN TAXI RANK (Origin), Witbank (Witbank) (Destination) -GPEMM(SLDTA)2108(1001OG8203FF10124035)FROM SPRINGS MAIN TAXI RANK LOAD, TURN LEFT INTO FIRST STREET, TURN RIGHT TO FIRST AVENUE, TURN LEFT INTO BOKSBURG ROAD, TURN RIGHT INTO WELGEDAGT ROAD (R555,)TURN RIGHT INTO STOFBERG ROAD, PROCEED STRAIGHT AND PASS THE FOLLOWING TOWNS : PERSIDA, ELOFF, DELMAS, OGIES DROP OFF, BLACKHILL DROP OFF, PROCEED STRAIGHT AND JOIN EADIE STREET, TURN LEFT INTO BURGER STREET, TURN RIGHT INTO ROGER STREET, TURN RIGHT INTO WITBANK TAXI RANK AND RETURN BACK SAME ROUTE TO SPRINGS MAIN TAXI RANK .
- 7.2.1.2. SPRINGS MAIN TAXI RANK (Origin), Witbank (Witbank) (Destination) -GPEMM(SLDTA)2108A1(1001OG8203FF10124036)FROM SPRINGS MAIN TAXI RANK LOAD,TURN LEFT INTO FIRST STREET,TURN RIGHT TO FIRST AVENUE,TURN RIGHT INTO 3RD AVENUE,PROCEED STRAIGHT INTO WELGEDACHT ROAD R555,TURN RIGHT INTO WITBANK ROAD N12,TURN LEFT INTO OGIES/BALMORAL OFF RAMP R545 DROP OFF,TURN RIGHT INTO VULINDLELA TAXI RANK AT PHOLA DROP OFF,RETURN BACK TO WITBANK N12,PROCEED STRAIGHT INTO BLACKHILL ROAD,TURN RIGHT INTO BLACKHILL R555, TURN RIGHT INTO STOFBERG ROAD,PROCEED STRAIGHT AND PASS THE FOLLOWING TOWNS :PERSIDA,ELOFF,DELMAS,OGIES DROP OFF, BLACKHILL DROP OFF ,PROCEED STRAIGHT AND JOIN EADIE STREET,TURN LEFT INTO BURGER STREET,TURN RIGHT INTO ROGER STREET,TURN RIGHT INTO WITBANK TAXI RANK AND RETURN BACK SAME ROUTE TO SPRINGS MAIN TAXI RANK .
- 7.2.1.3. SPRINGS MAIN TAXI RANK (Origin), Bushbuckridge (Bushbuckridge Rural) (Destination) -GPEMM(SLDTA)2109(1001OG820AMP10124037)FROM SPRINGS MAIN TAXI RANK LOAD,TURN LEFT INTO FIRST STREET,TURN RIGHT TO FIRST AVENUE,TURN LEFT INTO BOKSBURG ROAD,TURN RIGHT INTO WELGEDAGT ROAD (R555,)TURN RIGHT INTO WITBANK N12,PROCEED AND PASS MIDDELBURG TOLL PLAZA,PROCEED STRAIGHT INTO BELFAST,MACHADODORP PLAZA N4,TURN LEFT INTO HARDEKOOL STREET,PROCEED STRAIGHT AND JOIN OLD PRETRORIA ROAD,TURN LEFT INTO DAN PIENAAR ROAD R40,PROCEED STRAIGHT TO WHITE RIVER ROAD,PROCEED STRAIGHT AND JOIN KRUGER PARK ROAD,TURN LEFT INTO KLEINHANS STREET,TURN RIGHT INTO HAZYVIEW ROAD R538,PROCEED STRAIGHT INTO WHITE RIVER ENT. MAIN ROAD,PROCEED STRAIGHT INTO BOKSBOKRAND R40,TURN LEFT INTO BUSHBUCKRIDGE TAXI RANK DROP OFF AND LOAD AND RETURN BACK SAME TO SPRINGS MAIN TAXI RANK.
- 7.2.1.4. SPRINGS MAIN TAXI RANK (Origin), Delmas (Delmas) (Destination) -GPEMM(SLDTA)2111(1001OG8205RT10124040)FROM SPRINGS TAXI RANK LOAD,TURN LEFT INTO FIRST STREET,TURN RIGHT INTO FIRST AVENUE,TURN LEFT INTO BOKSBURG ROAD, AND TURN RIGHT INTO WELGEDACHT R555, TURN RIGHT INTO STOFBERG ROAD,PROCEED STRAIGHT AND JOIN WITBANK ROAD,PROCEED STRAIGHT INTO PERSIDA DROP OFF AND LOAD,PROCEED STRAIGHT INTO SANDRA DROP OFF AND LOAD,PROCED STRAIGHT INTO ELOFF DROP OFF AND LOAD,PROCEED STRAIGHT INTO DELMAS, PROCEED STRAIGHT INTO SAREL CILLIERS STREET DROP OFF AND LOAD ALONG THE ROUTE,INTO DELMAS TAXI RANK DROP OFF AND LOAD AND RETURN BACK SAME ROUTE TO SPRINGS MAIN TAXI RANK.
- 7.2.1.5. SPRINGS MAIN TAXI RANK (Origin), Pongola Taxi Rank (Destination) -GPEMM(SLDTA)2112(1001OG20019F10124042)FROM SPRINGS MAIN TAXI RANK LOAD, TURN LEFT INTO FIRST STREET, TURN RIGHT INTO FIRST AVENUE, PROCEED STRAIGHT INTO ERMELO ROAD R29, PROCEED

STRAIGHT AND PASS THE FOLLOWING TOWNS: DEVON, LEANDRA, PROCEED STRAIGHT INTO NODA STREET, PROCEED STRAIGHT AND JOIN N17, PROCEED STRAIGHT AND PASS KINROSS, PROCEED STRAIGHT INTO VOORTREKKER STREET, PROCEED STRAIGHT INTO MAIN ROAD, PROCEED STRAIGHT AND JOIN RASOL MALEK, PROCEED STRAIGHT AND PASS TRICHARD WITH VOORTREKKER, PROCEED STRAIGHT INTO VISSER STREET, PROCEED STRAIGHT BACK TO N17, TURN RIGHT INTO EEUFEES STREET IN BETHAL, TURN LEFT INTO CLECO STREET, TURN RIGHT INTO CLECO STREET, TURN RIGHT INTO CLECO STREET, PROCEED STRAIGHT BACK TO N17, TURN RIGHT INTO SCHEEPERS STREET, PROCEED STRAIGHT INTO CLECO STREET, TURN RIGHT INTO SCHEEPERS STREET, PROCEED STRAIGHT INTO VOORTREKKER ROAD, PROCEED STRAIGHT N17 ERMELO, PROCEED STRAIGHT INTO N2, TURN RIGHT INTO INDUSTRIA ROAD, TURN LEFT INTO BORDER STREET, TURN LEFT INTO VOORTREKKER ROAD, PROCEED STRAIGHT AND JOIN N2 PONGOLA ROAD, TURN LEFT INTO NAUDE STREET, TURN LEFT INTO PONGOLA TAXI RANK DROP OFF AND LOAD AND RETURN SAME ROUTE TO SPRINGS MAIN TAXI RANK.

- 7.2.1.6. SPRINGS MAIN TAXI RANK (Origin), Burgersfort Taxi Rank (Destination) -GPEMM(SLDTA)2113(1001OG5000ZA10124043)FROM SPRINGS TAXI RANK LOAD,TURN LEFT INTO FIRST STREET,TURN RIGHT INTO FIRST AVENUE,TURN LEFT INTO BOKSBURG ROAD, AND TURN RIGHT INTO WELGEDACHT R555, TURN RIGHT INTO STOFBERG ROAD,PROCEED STRAIGHT AND JOIN WITBANK ROAD,PROCEED STRAIGHT INTO PERSIDA DROP OFF AND LOAD,PROCEED STRAIGHT INTO SANDRA,PROCEED STRAIGHT INTO GELUK ROAD,PROCEED STRAIGHT INTO BAPSFONTEIN ROAD/PRETORIA ROAD R50,TURN RIGHT INTO GELUK ROAD,PROCEED STRAIGHT INTO BAPSFONTEIN ROAD/PRETORIA ROAD R50,TURN RIGHT INTO WITBANK N12,PROCEED STRAIGHT AND TURN LEFT INTO VAN DYKSDRIFT/ MIDDELBERG R575,TURN RIGHT INTO CHURCH STREET N11,PROCEED STRAIGHT AND TURN RIGHT INTO VAN RIEBEECK STREET, TURN LEFT INTO MEYER STREET,PROCEED STRAIGHT AND JOIN STOFBERG R555,PROCEED STRAIGHT AND PASS BLINK WATER,TURN RIGHT INTO ROSENEKAL DROP OFF,PROCEED STRAIGHT INTO STEL POORT DROP OFF,TURN RIGHT INTO DIRKWINTERBATCH ROAD R555/37,TURN LEFT NTO LIONVILLE ROAD,TURN RIGHT INTO BURGERSFORTH TAXI RANK DROP OFF AND LOAD AND RETURN BACK SAME ROUTE TO SPRINGS TAXI RANK.
- 7.2.1.7. SPRINGS MAIN TAXI RANK (Origin), Jane Furse Taxi rank(Ngwaritsi) (Destination) -GPEMM(SLDTA)2114(1001OG5000ZM10124044)FROM SPRINGS TAXI RANK LOAD, TURN LEFT INTO FIRST STREET, TURN RIGHT INTO FIRST AVENUE, TURN LEFT INTO BOKSBURG ROAD, AND TURN RIGHT INTO WELGEDACHT R555, TURN RIGHT INTO STOFBERG ROAD, PROCEED STRAIGHT AND JOIN WITBANK ROAD N12,OFF RAMP, AND TURN LEFT INTO BRONKHORSTPRUIT ROAD R42, TURN RIGHT INTO GROBLERSDAL ROAD R25, PROCEED STRAIGHT INTO THE FOLLOWING TOWNS: VERINA DROP OFF, PROCEED STRAIGHT INTO DENNILTON DROP OFF, TURN RIGHT INTO GLOBLERSDAL ROAD R33, PROCEED STRAIGHT INTO GLOBLERSDAL TAXI RANK DROP OFF AND LOAD, PROCEED STRAIGHT INTO MOTETEMA ROAD D1547, PROCEED STRAIGHT INTO TAFELKOP DROP OFF, ELUCAU DROP OFF AND LOAD, SEPHAKU MONSTERLOOS DROP OFF AND LOAD, VLEISCHBOOM DROP OFF AND LOAD, NEBO DROP OFF AND LOAD , POKWANE DROP OFF ANDLOAD, GLENCOWIE, PROCEED STRAIGHT AND TURN RIGHT INTO LEBOWAKGOMO ROAD, INTO JANE FURSE TAXI RANK DROP OFF AND LOAD AND RETURN BACK SAME ROUTE TO SPRINGS TAXI RANK.
- 7.2.1.8. SPRINGS MAIN TAXI RANK (Origin), Pietersburg Central (Pietersburg) (Destination) -GPEMM(SLDTA)2115(10010G52090G10124045)FROM SPRINGS TAXI RANK LOAD,TURN LEFT INTO FIRST STREET,TURN RIGHT INTO FIRST AVENUE,TURN LEFT INTO BOKSBURG ROAD,PROCEED STRAIGHT INTO FOURTH AVENUE,TURN RIGHT INTO PAUL KRUGER ROA,PROCEED STRAIGHT INTO PETIT R51 BAPSFONTEIN ROAD R25,PROCEED STRAIGHT INTO BRONKHORSTPRUIT,TURN LEFT INTO IKANDUSTRIA /CULLINAN ROAD R513/R568,PROCEED STRAIGHT AND JOIN LIBANGENI ROAD,TURN RIGHT INTO SIYABUSWA/MARBLEHALL R573,TURN LEFT INTO ROADTAN ROAD N11,TURN RIGHT INTO IMMERPAN ZEBEDIELA ROAD DROP OFF ALONG THE ROUTE,PROCEED STRAIGHT INTO LEBOWAKGOMO ROAD DROP OFF ALONG THE ROUTE,TURN RIGHT INTO POLOKWANE ROAD R101,PROCEED STRAIGHT AND JOIN N1,PROCEED STRAIGHT INTO SMUTS STREET,PROCEED STRAIGHT INTO GROBLER STREET,TURN LEFT INTO DAHL STREET,TURN RIGHT INTO PRIME SUPERMARKET TAXI RANK DROP OFF AND LOAD AND RETURN BACK SAME ROUTE TO SPRINGS MAIN TAXI RANK.
- 7.2.1.9. SPRINGS MAIN TAXI RANK (Origin), Pietersburg Central (Pietersburg) (Destination) -GPEMM(SLDTA)2115A1(1001OG52090G10124047)FROM SPRINGS TAXI RANK LOAD,TURN LEFT INTO FIRST STREET,TURN RIGHT INTO FIRST AVENUE,TURN LEFT INTO BOKSBURG ROAD,PROCEED STRAIGHT INTO FOURTH AVENUE,TURN RIGHT INTO PAUL KRUGER ROA,PROCEED STRAIGHT INTO PETIT R51,TURN LEFT INTO SPRINGS ROAD,TURN RIGHT INTO PRETORIA ROAD M44,TURN LEFT INTO BIRCH STREET M32,PROCEED STRAIGHT AND JOIN ELM ROAD,PROCEED AND JOIN THIRD AVENUE BRADEL,TURN RIGHT INTO HIGHT ROAD,M57/23,TURN RIGHT INTO PRETORIA ROAD R21,PROCEED STRAIGHT AND JOIN DANI JOUBERT N1,PROCEED INTO PHUMLANI PLAZA,PROCEED STRAIGHT INTO CAROUSEL PLAZA,PROPCEED STRAIGHT INTO KRANSKOP NYL PLAZA,PROCEED STRAIGHT INTO STREET,PROCEED STRAIGHT INTO GROBLER STREET,TURN LEFT INTO DAHL STREET,TURN RIGHT INTO PRIME SUPERMARKET TAXI RANK DROP OFF AND LOAD AND RETURN BACK SAME ROUTE TO SPRINGS MAIN TAXI RANK.

- 7.2.1.1 SPRINGS MAIN TAXI RANK (Origin), Kwamhlanga (Kwamahlanga) (Destination) -GPEMM(SLDTA)2117(10010G8201D610124180)FROM SPRINGS TAXI RANK LOAD,TURN LEFT INTO FIRST STREET,TURN RIGHT INTO FIRST AVENUE,TURN LEFT INTO BOKSBURG ROAD, AND TURN RIGHT INTO WELGEDACHT R555, TURN RIGHT INTO STOFBERG ROAD,PROCEED STRAIGHT AND JOIN WITBANK ROAD,PROCEED STRAIGHT INTO PERSIDA DROP OFF AND LOAD,PROCEED STRAIGHT INTO SANDRA DROP OFF AND LOAD,PROCED STRAIGHT INTO ELOFF DROP OFF AND LOAD,PROCEED STRAIGHT INTO DELMAS, PROCEED STRAIGHT INTO SAREL CILLIERS STREET,TURN LEFT INTO VAN DER WALT STREET,PROPCEED STRAIGHT AND JOIN BRONKHORSTPRUIT ROAD R42,TURN RIGHT INTO BRONKHORSTPRUIT ROAD R25,TURN LEFT NTO DE LAEY STREET,TURN RIGHT INTO LANHAM STREET,TURN RIGHT INTO BRONKHORSTPRUIT TAXI RANK DROP OFF,PROCEED STRAIGHT INTO EKANDUSTRIA /CULLINAN ROAD R568/R513,TURN RIGHT INTO LIBANGENI R568,PROCEED INTO EKNGAL DROP OFF,PROCEED STRAIGHT INTO KWA MHLANGA TAXI RANK DROP OFF AND LOAD AND RETURN BACK SAME ROUTE TO SPRINGS TAXI RANK.
- 7.2.1.1 SPRINGS MAIN TAXI RANK (Origin), Marble Hall (Marblehall) (Destination) -GPEMM(SLDTA)2121(1001OG5201N610124275)FROM SPRINGS TAXI RANK LOAD, TURN LEFT INTO FIRST STREET, TURN RIGHT INTO FIRST AVENUE, TURN LEFT INTO BOKSBURG ROAD, AND TURN RIGHT INTO WELGEDACHT R555, TURN RIGHT INTO STOFBERG ROAD, PROCEED STRAIGHT AND JOIN WITBANK ROAD N12,OFF RAMP, AND TURN LEFT INTO BRONKHORSTPRUIT ROAD R42, TURN RIGHT INTO GROBLERSDAL ROAD R25, PROCEED STRAIGHT INTO THE FOLLOWING TOWNS: VERINA DROP OFF, PROCEED STRAIGHT INTO DENNILTON DROP OFF, TURN LEFT INTO MARBLE HALL R33, AT T-JUNCTION PROCEED STRAIGHT AND TURN RIGHT INTO MARBLE HALL TAXI RANK DROP OFF AND LOAD AND RETURNBACK SAME ROUTE TO SPRINGS MAIN TAXI RANK.
- 7.2.1.1 SPRINGS MAIN TAXI RANK (Origin), Nelspruit (Nelspruit) (Destination) -GPEMM(SLDTA)2124(1001OG8207RO10124575)FROM SPRINGS MAIN TAXI RANK LOAD, TURN LEFT INTO FIRST STREET, TURN RIGHT TO FIRST AVENUE, TURN LEFT INTO BOKSBURG ROAD, TURN RIGHT INTO WELGEDAGT ROAD (R555,)TURN RIGHT INTO WITBANK N12, PROCEED AND PASS MIDDELBURG TOLL PLAZA, PROCEED STRAIGHT INTO BELFAST, MACHADODORP PLAZA N4, TURN LEFT INTO HARDEKOOL STREET, PROCEED STRAIGHT AND JOIN OLD PRETORIA ROAD, PROCEED STRAIGHT AND JOIN ANDREW STREET INTO NELSPRUIT TAXI RANK DROP OFF AND LOAD AND RETURN BACK SAME ROUTE TO SPRINGS MAIN TAXI RANK.
- 7.2.1.1 SPRINGS MAIN TAXI RANK (Origin), Ermelo (Ermelo) (Destination) -GPEMM(SLDTA)2125(10010G82026010124576)FROM SPRINGS MAIN TAXI RANK LOAD, TURN LEFT INTO FIRST STREET, TURN RIGHT INTO FIRST AVENUE, PROCEED STRAIGHT INTO ERMELO ROAD R29, PROCEED STRAIGHT AND PASS THE FOLLOWING TOWNS: DEVON, LEANDRA, PROCEED STRAIGHT INTO NODA STREET, PROCEED STRAIGHT AND JOIN N17, PROCEED STRAIGHT AND PASS KINROSS, PROCEED STRAIGHT INTO VOORTREKKER STREET, PROCEED STRAIGHT INTO MAIN ROAD, PROCEED STRAIGHT AND JOIN RASOL MALEK, PROCEED STRAIGHT AND PASS TRICHARD WITH VOORTREKKER, PROCEED STRAIGHT INTO VISSER STREET, PROCEED STRAIGHT BACK TO N17, TURN RIGHT INTO EEUFEES STREET IN BETHAL, TURN LEFT INTO CLECO STREET, TURN RIGHT INTO CLECO STREET, TURN RIGHT INTO SCHEEPERS STREET, PROCEED STRAIGHT WITH N17 ERMELO, TURN LEFT INTO OOSTHUIZEN STREET, TURN RIGHT INTO ENNIS STREET INTO ERMELO TAXI RANK DROP OFF AND LOAD AND RETURN BACK SAME ROUTE TO SPRINGS MAIN TAXI RANK.
- 7.2.1.1 SPRINGS MAIN TAXI RANK (Origin), Piet Retief (Piet Retief) (Destination) -GPEMM(SLDTA)2126(1001OG8201I410124577)FROM SPRINGS MAIN TAXI RANK LOAD, TURN LEFT INTO FIRST STREET, TURN RIGHT INTO FIRST AVENUE, PROCEED STRAIGHT INTO ERMELO ROAD R29, PROCEED STRAIGHT AND PASS THE FOLLOWING TOWNS: DEVON, LEANDRA, PROCEED STRAIGHT INTO NODA STREET, PROCEED STRAIGHT AND JOIN N17, PROCEED STRAIGHT AND PASS KINROSS, PROCEED STRAIGHT INTO VOORTREKKER STREET, PROCEED STRAIGHT INTO MAIN ROAD, PROCEED STRAIGHT AND JOIN RASOL MALEK, PROCEED STRAIGHT AND PASS TRICHARD WITH VOORTREKKER, PROCEED STRAIGHT INTO VISSER STREET, PROCEED STRAIGHT BACK TO N17, TURN RIGHT INTO EEUFEES STREET IN BETHAL, TURN LEFT INTO CLECO STREET, TURN RIGHT INTO CLECO STREET, TURN RIGHT INTO SCHEEPERS STREET, PROCEED STRAIGHT WITH N17 ERMELO, PROCEED STRAIGHT INTO JOUBERT STREET, TURN RIGHT INTO MURRAY STREET, TURN LEFT INTO TAUTE STREET, TURN RIGHT INTO KERK STREET, TURN LEFT INTO WORTREKKER STREET, PROCEED STRAIGHT INTO N2, PROCEED STRAIGHT INTO KERK STREET IN PIET RETIEF, TURN RIGHT INTO BRAND STREET TURN RIGHT INTO MARK STREET TURN RIGHT INTO PIET RETIEF TAXI RANK DROP OFF AND LOAD AND RETURN BACK SAME ROUTE TO SPRINGS MAIN TAXI RANK.
- 7.2.1.1 SPRINGS MAIN TAXI RANK (Origin), Piet Retief (Piet Retief) (Destination) -GPEMM(SLDTA)2126A1(1001OG8201I410124579)FROM SPRINGS MAIN TAXI RANK LOAD,TURN LEFT INTO FIRST STREET,TURN RIGHT INTO FIRST AVENUE,PROCEED STRAIGHT INTO ERMELO ROAD R29,PROCEED STRAIGHT AND PASS THE FOLLOWING TOWNS: DEVON,LEANDRA,PROCEED STRAIGHT INTO NODA STREET,PROCEED STRAIGHT AND JOIN N17,PROCEED STRAIGHT AND PASS KINROSS,PROCEED STRAIGHT INTO VOORTREKKER STREET,PROCEED STRAIGHT INTO MAIN ROAD,PROCEED STRAIGHT AND JOIN RASOL MALEK,PROCEED STRAIGHT AND PASS TRICHARD WITH VOORTREKKER,PROCEED STRAIGHT INTO VISSER STREET,PROCEED STRAIGHT BACK TO N17,TURN RIGHT INTO EEUFEES STREET IN BETHAL,TURN LEFT INTO

CLECO STREET, TURN RIGHT INTO CLECO STREET, TURN RIGHT INTO SCHEEPERS STREET, PROCEED STRAIGHT WITH N17 ERMELO, PROCEED STRAIGHT INTO JOUBERT N STREET, TURN RIGHT INTO SLUITER STREET, TURN LEFT INTO WEGDEWOOD STREET, TU PROCEED STRAIGHT INTO KERK STREET IN PIET RETIEF, TURN RIGHT INTO BRAND STREET TURN RIGHT INTO MARK STREET TURN RIGHT INTO PIET RETIEF TAXI RANK DROP OFF AND LOAD AND RETURN BACK SAME ROUTE TO SPRINGS MAIN TAXI RANK.

- 7.2.1.1 SPRINGS MAIN TAXI RANK (Origin), Secunda Taxi Rank(Secunda) (Destination) -GPCOJ(SLDTA)2103(1001OG8000RL10124939)FROM SPRINGS MAIN TAXI RANK LOAD, TURN LEFT INTO FIRST STREET, TURN RIGHT INTO FIRST AVENUE, PROCEED AND JOIN 3RD STREET, TURN LEFT INTO ERMELO ROAD R29, PROCEED STRAIGHT AND TURN RIGHT INTO ANCHOR ROAD, TURN LEFT INTO N17, PROCEED STRAIGHT AND TURN RIGHT INTO STANDERTON ROAD R50, PROCEED STRAIGHT AND TURN LEFT INTO KINROSS MINE ROAD, TURN RIGHT INTO STANDERTON ROAD R546, PROCEED STRAIGHT AND RIGHT INTO EMBHALENHLE TAXI RANK DROP OFF AND LOAD AND RETURN BACK SAME ROUTE TO SPRINGS MAIN TAXI RANK.
- 7.2.1.1 SPRINGS MAIN TAXI RANK (Origin), Secunda Taxi Rank(Secunda) (Destination) -GPCJ(SLDTA)2103.A1(1001OG8000RL10124941)FROM SPRINGS MAIN TAXI RANK LOAD,TURN LEFT INTO FIRST STREET,TURN RIGHT INTO FIRST AVENUE, PROCEED AND JOIN 3RD STREET,TURN L EFT INTO ERMELO ROAD R29,PROCEED STRAIGHT AND PASS DEVON,LESLEY,TURN RIGHT INTO R547 OLD STANDERTON ROAD,TURN LEFT INTO EVANDER R580,TURNLEFT INTO SECUNDA ROAD,TURN RIGHT INTO PAUL KRUGER ROAD,TURN LEFT INTO SECUNDA TAXI RANK DROP OFF AND LOAD AND RETURN BACK SAME ROUTE TO SPRINGS MAIN TAXI RANK.
- 7.2.1.1 SPRINGS MAIN TAXI RANK (Origin), Ladysmith (Ladysmith/Emnambithi) (Destination) -GPEMM(SLDTA)2118(10010G2202DH10124949)FROM SPRINGS TAXI RANK LOAD, TURN LEFT INTO FIRST STREET, TURN RIGHT INTO FIRST AVENUE, TURN RIGHT INTO ERMELO ROAD R29, TURN RIGHT INTO WIT ROAD M63, PROCEED STRAIGHT INTO NIGEL R51, PROCEED STRAIGHT AND JOIN HEIDELBURG ROAD R42, TURN LEFT INTO N3 ,OFF RAMP INTO BALFOUR R23, PASS GRYLINGSTAD, TURN LEFT INTO NELSON MANDELA DRIVE, PROCEED STRAIGHT AND JOIN VOLKRAST R23, PROCEED STRAIGHT INTO DAN PIENAAR, TURN LEFT INTO JOUBERT STREET, TURN RIGHT INTO LANGSNEK STREET, TURN LEFT INTO VOLKRAST TAXI RANK DROP OFF, TURN LEFT INTO ALLEN STREET, TURN RIGHT INTO KERKLAND STREET, TURN RIGHT INTO VOORTREKKER STREET, PROCEED STRAIGHT INTO NEW CASTLE ROAD N11./ R34, PROCEED STRAIGHT WITH VOORTREKKER STREET INTO NEW CASTLE TAXI RANK DROP OFF, PROCEED STRAIGHT WITH VOORTREKKER STREET, INTO KERKLAND STREET, TURN RIGHT INTO ALLEN STREET, PROCEED STRAIGHT INTO LADYSMITH ROAD N11, TURN LEFT INTO R68 DUNDEE ROAD, PROCEED STRAIGHT INTO KARREL LANDMAN STREET, PROCEED STRAIGHT INTO VICTORIA STREET, PROCEED STRAIGHT INTO DUNDEE MAIN TAXI RANK DROP OFF. TURN RIGHT INTO VICTORIA STREET, PROCEED STRAIGHT INTO DUNDEE MAIN TAXI RANK DROP OFF. TURN RIGHT INTO VICTORIA STREET, PROCEED STRAIGHT INTO DUNDEE MAIN TAXI RANK DROP OFF. TURN RIGHT INTO VICTORIA STREET, PROCEED STRAIGHT INTO DUNDEE MAIN TAXI RANK

DROP OFF, TURN RIGHT INTO WILSON STREET, PROCEED STRAIGHT INTO GREYTOWN ROAD R33, PROCEED STRAIGHT INTO POMEROY STREET, TURN LEFT INTO POMEROY TAXI RANK DROP OFF, RETURN BACK TO POMEROY ROAD R33, PROCEED STRAIGHT INTO CHIEFS SKRAAL DROP OFF ALONG THE ROUTE, PROCEED STRAIGHT INTO NGIDI STORE DROP OFF, PROCEED STRAIGHT INTO TUGELA FERRY MAIN STREET, TURN LEFT INTO INKANYEZI CASH & CARRY COMPLEX, INTO TUGELA FERRY TAXI RANK DROP OFF AND LOAD AND RETURN BACK SAME ROUTE TO SPRINGS TAXI RANK.

7.2.1.1 SPRINGS MAIN TAXI RANK (Origin), Leandra/Leslie (Highveld East Rural) (Destination) -GPEMM(SLDTA)2119(1001OG8203DS10124951)FROM SPRINGS TAXI RANK LOAD,TURN LEFT INTO FIRST STREET,TURN RIGHT INTO FIRST AVENUE,TURN RIGHT INTO ERMELO ROAD R29,PROCEDD STRAIGHT INTO DEVON DROP OFF AND LOAD ,TURN RIGHT INTO STANDERTON ROAD,R50,PROCEED STRAIGHT INTO LESLEY ,PROCEED STRAIGHT INTO LEBOHANG TAXI RANK DROP OFF AND LOAD AND RETURN BACK SAME ROUTE TO SPRINGS MAIN TAXI RANK.

1) AOGPGP0125133 2) PY MATHUMBU 7402025644080	<ol> <li>P.O. BOX 13454, RIVERFIELD, SPRINGS, 1564</li></ol>
2	Springs Long Distance Taxi Association
<ul><li>4) LGPGP0125904 Amendment of Route</li><li>6)</li></ul>	5) 1 x 15 (Seating) Gazette Number: EKU-AMEND24 (04 Sep 2018)

<sup>7.1.)</sup> Proposed List of Routes

7.1.1.) Minibus taxi-type service

7.1.1.1. SPRINGS MAIN TAXI RANK (Origin), Witbank (Witbank) (Destination) -

GPEMM(SLDTA)2108(10010G8203FF10124035)FROM SPRINGS MAIN TAXI RANK LOAD, TURN LEFT INTO FIRST STREET, TURN RIGHT TO FIRST AVENUE, TURN LEFT INTO BOKSBURG ROAD, TURN RIGHT INTO WELGEDAGT ROAD (R555,)TURN RIGHT INTO STOFBERG ROAD, PROCEED STRAIGHT AND PASS THE FOLLOWING TOWNS : PERSIDA, ELOFF, DELMAS, OGIES DROP OFF, BLACKHILL DROP OFF, PROCEED STRAIGHT AND JOIN EADIE STREET, TURN LEFT INTO BURGER STREET, TURN RIGHT INTO ROGER STREET, TURN RIGHT INTO WITBANK TAXI RANK AND RETURN BACK SAME ROUTE TO SPRINGS MAIN TAXI RANK . 7.1.1.2. SPRINGS MAIN TAXI RANK (Origin), Witbank (Witbank) (Destination) -GPEMM(SLDTA)2108A1(1001OG8203FF10124036)FROM SPRINGS MAIN TAXI RANK LOAD, TURN LEFT INTO FIRST STREET, TURN RIGHT TO FIRST AVENUE, TURN RIGHT INTO 3RD AVENUE, PROCEED STRAIGHT INTO WELGEDACHT ROAD R555, TURN RIGHT INTO WITBANK ROAD N12, TURN LEFT INTO OGIES/BALMORAL OFF RAMP R545 DROP OFF, TURN RIGHT INTO VULINDLELA TAXI RANK AT PHOLA DROP OFF, RETURN BACK TO WITBANK N12, PROCEED STRAIGHT INTO BLACKHILL ROAD, TURN RIGHT INTO BLACKHILL R555, TURN RIGHT INTO STOFBERG ROAD, PROCEED STRAIGHT AND PASS THE FOLLOWING TOWNS :PERSIDA, ELOFF, DELMAS, OGIES DROP OFF, BLACKHILL DROP OFF, PROCEED STRAIGHT AND JOIN EADIE STREET, TURN LEFT INTO BURGER STREET, TURN RIGHT INTO ROGER STREET, TURN RIGHT INTO WITBANK TAXI RANK AND RETURN BACK SAME ROUTE TO SPRINGS MAIN TAXI RANK .

- 7.1.1.3. SPRINGS MAIN TAXI RANK (Origin), Bushbuckridge (Bushbuckridge Rural) (Destination) -GPEMM(SLDTA)2109(1001OG820AMP10124037)FROM SPRINGS MAIN TAXI RANK LOAD,TURN LEFT INTO FIRST STREET,TURN RIGHT TO FIRST AVENUE,TURN LEFT INTO BOKSBURG ROAD,TURN RIGHT INTO WELGEDAGT ROAD (R555,)TURN RIGHT INTO WITBANK N12,PROCEED AND PASS MIDDELBURG TOLL PLAZA,PROCEED STRAIGHT INTO BELFAST,MACHADODORP PLAZA N4,TURN LEFT INTO HARDEKOOL STREET,PROCEED STRAIGHT AND JOIN OLD PRETRORIA ROAD,TURN LEFT INTO DAN PIENAAR ROAD R40,PROCEED STRAIGHT TO WHITE RIVER ROAD,PROCEED STRAIGHT AND JOIN KRUGER PARK ROAD,TURN LEFT INTO KLEINHANS STREET,TURN RIGHT INTO HAZYVIEW ROAD R538,PROCEED STRAIGHT INTO WHITE RIVER ENT. MAIN ROAD,PROCEED STRAIGHT INTO BOKSBOKRAND R40,TURN LEFT INTO BUSHBUCKRIDGE TAXI RANK DROP OFF AND LOAD AND RETURN BACK SAME TO SPRINGS MAIN TAXI RANK.
- 7.1.1.4. SPRINGS MAIN TAXI RANK (Origin), Delmas (Delmas) (Destination) -GPEMM(SLDTA)2111(1001OG8205RT10124040)FROM SPRINGS TAXI RANK LOAD,TURN LEFT INTO FIRST STREET,TURN RIGHT INTO FIRST AVENUE,TURN LEFT INTO BOKSBURG ROAD, AND TURN RIGHT INTO WELGEDACHT R555,TURN RIGHT INTO STOFBERG ROAD,PROCEED STRAIGHT AND JOIN WITBANK ROAD,PROCEED STRAIGHT INTO PERSIDA DROP OFF AND LOAD,PROCEED STRAIGHT INTO SANDRA DROP OFF AND LOAD,PROCED STRAIGHT INTO ELOFF DROP OFF AND LOAD,PROCEED STRAIGHT INTO DELMAS, PROCEED STRAIGHT INTO SAREL CILLIERS STREET DROP OFF AND LOAD ALONG THE ROUTE, INTO DELMAS TAXI RANK DROP OFF AND LOAD AND RETURN BACK SAME ROUTE TO SPRINGS MAIN TAXI RANK.
- 7.1.1.5. SPRINGS MAIN TAXI RANK (Origin), Pongola Taxi Rank (Destination) -GPEMM(SLDTA)2112(1001OG20019F10124042)FROM SPRINGS MAIN TAXI RANK LOAD, TURN LEFT INTO FIRST STREET, TURN RIGHT INTO FIRST AVENUE, PROCEED STRAIGHT INTO ERMELO ROAD R29, PROCEED STRAIGHT AND PASS THE FOLLOWING TOWNS: DEVON, LEANDRA, PROCEED STRAIGHT INTO NODA STREET, PROCEED STRAIGHT AND JOIN N17, PROCEED STRAIGHT AND PASS KINROSS, PROCEED STRAIGHT INTO VOORTREKKER STREET, PROCEED STRAIGHT INTO MAIN ROAD, PROCEED STRAIGHT AND JOIN RASOL MALEK, PROCEED STRAIGHT AND PASS TRICHARD WITH VOORTREKKER, PROCEED STRAIGHT INTO VISSER STREET, PROCEED STRAIGHT BACK TO N17, TURN RIGHT INTO EEUFEES STREET IN BETHAL, TURN LEFT INTO CLECO STREET, TURN RIGHT INTO CLECO STREET, TURN RIGHT INTO SCHEEPERS STREET, PROCEED STRAIGHT WITH N17 ERMELO, PROCEED STRAIGHT INTO N2, TURN RIGHT INTO INDUSTRIA ROAD, TURN LEFT INTO BORDER STREET, TURN LEFT INTO VOORTREKKER ROAD, PROCEED STRAIGHT AND JOIN N2 PONGOLA ROAD, TURN LEFT INTO NAUDE STREET, TURN LEFT INTO PONGOLA TAXI RANK DROP OFF AND LOAD AND RETURN SAME ROUTE TO SPRINGS MAIN TAXI RANK.
- 7.1.1.6. SPRINGS MAIN TAXI RANK (Origin), Burgersfort Taxi Rank (Destination) -GPEMM(SLDTA)2113(1001OG5000ZA10124043)FROM SPRINGS TAXI RANK LOAD,TURN LEFT INTO FIRST STREET,TURN RIGHT INTO FIRST AVENUE,TURN LEFT INTO BOKSBURG ROAD, AND TURN RIGHT INTO WELGEDACHT R555, TURN RIGHT INTO STOFBERG ROAD,PROCEED STRAIGHT AND JOIN WITBANK ROAD,PROCEED STRAIGHT INTO PERSIDA DROP OFF AND LOAD,PROCEED STRAIGHT INTO SANDRA,PROCEED STRAIGHT INTO GELUK ROAD,PROCEED STRAIGHT INTO BAPSFONTEIN ROAD/PRETORIA ROAD R50,TURN RIGHT INTO WITBANK N12,PROCEED STRAIGHT AND TURN LEFT INTO VAN DYKSDRIFT/ MIDDELBERG R575,TURN RIGHT INTO CHURCH STREET,PROCEED STRAIGHT AND TURN RIGHT INTO VAN RIEBEECK STREET, TURN LEFT INTO MEYER STREET,PROCEED STRAIGHT AND JOIN STOFBERG R555,PROCEED STRAIGHT AND PASS BLINK WATER,TURN RIGHT INTO ROSENEKAL DROP OFF,PROCEED STRAIGHT INTO STEEL POORT DROP OFF,TURN RIGHT INTO DIRKWINTERBATCH ROAD R555/37,TURN LEFT NTO LIONVILLE ROAD,TURN RIGHT INTO BURGERSFORTH TAXI RANK DROP OFF AND LOAD AND RETURN BACK SAME ROUTE TO SPRINGS TAXI RANK.
- 7.1.1.7. SPRINGS MAIN TAXI RANK (Origin), Jane Furse Taxi rank(Ngwaritsi) (Destination) -GPEMM(SLDTA)2114(1001OG5000ZM10124044)FROM SPRINGS TAXI RANK LOAD, TURN LEFT INTO FIRST STREET, TURN RIGHT INTO FIRST AVENUE, TURN LEFT INTO BOKSBURG ROAD, AND TURN RIGHT INTO WELGEDACHT R555, TURN RIGHT INTO STOFBERG ROAD,PROCEED STRAIGHT AND JOIN WITBANK ROAD N12,OFF RAMP,AND TURN LEFT INTO BRONKHORSTPRUIT ROAD R42,TURN RIGHT INTO GROBLERSDAL ROAD R25,PROCEED STRAIGHT INTO THE FOLLOWING TOWNS: VERINA DROP OFF,PROCEED STRAIGHT INTO

DENNILTON DROP OFF, TURN RIGHT INTO GLOBLERSDAL ROAD R33, PROCEED STRAIGHT INTO GLOBLERSDAL TAXI RANK DROP OFF AND LOAD, PROCEED STRAIGHT INTO MOTETEMA ROAD D1547, PROCEED STRAIGHT INTO TAFELKOP DROP OFF, ELUCAU DROP OFF AND LOAD, SEPHAKU MONSTERLOOS DROP OFF AND LOAD, VLEISCHBOOM DROP OFF AND LOAD, NEBO DROP OFF AND LOAD, PROCEED STRAIGHT AND TURN RIGHT INTO LEBOWAKGOMO ROAD, INTO JANE FURSE TAXI RANK DROP OFF AND LOAD AND RETURN BACK SAME ROUTE TO SPRINGS TAXI RANK.

- 7.1.1.8. SPRINGS MAIN TAXI RANK (Origin), Pietersburg Central (Pietersburg) (Destination) -GPEMM(SLDTA)2115(10010G52090G10124045)FROM SPRINGS TAXI RANK LOAD,TURN LEFT INTO FIRST STREET,TURN RIGHT INTO FIRST AVENUE,TURN LEFT INTO BOKSBURG ROAD,PROCEED STRAIGHT INTO FOURTH AVENUE,TURN RIGHT INTO PAUL KRUGER ROA,PROCEED STRAIGHT INTO PETIT R51 BAPSFONTEIN ROAD R25,PROCEED STRAIGHT INTO BRONKHORSTPRUIT,TURN LEFT INTO IKANDUSTRIA /CULLINAN ROAD R513/R568,PROCEED STRAIGHT AND JOIN LIBANGENI ROAD,TURN RIGHT INTO SIYABUSWA/MARBLEHALL R573,TURN LEFT INTO ROADTAN ROAD N11,TURN RIGHT INTO IMMERPAN ZEBEDIELA ROAD DROP OFF ALONG THE ROUTE,PROCEED STRAIGHT INTO LEBOWAKGOMO ROAD DROP OFF ALONG THE ROUTE,TURN RIGHT INTO POLOKWANE ROAD R101,PROCEED STRAIGHT AND JOIN N1,PROCEED STRAIGHT INTO SMUTS STREET,PROCEED STRAIGHT INTO GROBLER STREET,TURN LEFT INTO DAHL STREET,TURN RIGHT INTO PRIME SUPERMARKET TAXI RANK DROP OFF AND LOAD AND RETURN BACK SAME ROUTE TO SPRINGS MAIN TAXI RANK.
- 7.1.1.9. SPRINGS MAIN TAXI RANK (Origin), Pietersburg Central (Pietersburg) (Destination) -GPEMM(SLDTA)2115A1(1001OG52090G10124047)FROM SPRINGS TAXI RANK LOAD, TURN LEFT INTO FIRST STREET, TURN RIGHT INTO FIRST AVENUE, TURN LEFT INTO BOKSBURG ROAD, PROCEED STRAIGHT INTO FOURTH AVENUE, TURN RIGHT INTO PAUL KRUGER ROA, PROCEED STRAIGHT INTO PETIT R51, TURN LEFT INTO SPRINGS ROAD, TURN RIGHT INTO PRETORIA ROAD M44, TURN LEFT INTO BIRCH STREET M32, PROCEED STRAIGHT AND JOIN ELM ROAD, PROCEED AND JOIN THIRD AVENUE BRADEL, TURN RIGHT INTO HIGHT ROAD, M57/23, TURN RIGHT INTO PRETORIA ROAD R21, PROCEED STRAIGHT AND JOIN DANI JOUBERT N1, PROCEED INTO PHUMLANI PLAZA, PROCEED STRAIGHT INTO CAROUSEL PLAZA, PROPCEED STRAIGHT INTO KRANSKOP NYL PLAZA, PROCEED STRAIGHT INTO STREET, PROCEED STRAIGHT INTO GROBLER STREET, TURN LEFT INTO DAHL STREET, TURN RIGHT INTO PRIME SUPERMARKET TAXI RANK DROP OFF AND LOAD AND RETURN BACK SAME ROUTE TO SPRINGS MAIN TAXI RANK.
- 7.1.1.1 SPRINGS MAIN TAXI RANK (Origin), Kwamhlanga (Kwamahlanga) (Destination) -GPEMM(SLDTA)2117(10010G8201D610124180)FROM SPRINGS TAXI RANK LOAD,TURN LEFT INTO FIRST STREET,TURN RIGHT INTO FIRST AVENUE,TURN LEFT INTO BOKSBURG ROAD, AND TURN RIGHT INTO WELGEDACHT R555, TURN RIGHT INTO STOFBERG ROAD,PROCEED STRAIGHT AND JOIN WITBANK ROAD,PROCEED STRAIGHT INTO PERSIDA DROP OFF AND LOAD,PROCEED STRAIGHT INTO SANDRA DROP OFF AND LOAD,PROCED STRAIGHT INTO ELOFF DROP OFF AND LOAD,PROCEED STRAIGHT INTO DELMAS, PROCEED STRAIGHT INTO SAREL CILLIERS STREET,TURN LEFT INTO VAN DER WALT STREET,PROPCEED STRAIGHT AND JOIN BRONKHORSTPRUIT ROAD R42,TURN RIGHT INTO BRONKHORSTPRUIT ROAD R25,TURN LEFT NTO DE LAEY STREET,TURN RIGHT INTO EKANDUSTRIA /CULLINAN ROAD R568/R513,TURN RIGHT INTO LIBANGENI R568,PROCEED INTO EKNGAL DROP OFF,PROCEED STRAIGHT INTO KWA MHLANGA TAXI RANK DROP OFF AND LOAD AND RETURN BACK SAME ROUTE TO SPRINGS TAXI RANK.
- 7.1.1.1 SPRINGS MAIN TAXI RANK (Origin), Marble Hall (Marblehall) (Destination) -GPEMM(SLDTA)2121(1001OG5201N610124275)FROM SPRINGS TAXI RANK LOAD, TURN LEFT INTO FIRST STREET, TURN RIGHT INTO FIRST AVENUE, TURN LEFT INTO BOKSBURG ROAD, AND TURN RIGHT INTO WELGEDACHT R555, TURN RIGHT INTO STOFBERG ROAD, PROCEED STRAIGHT AND JOIN WITBANK ROAD N12,OFF RAMP, AND TURN LEFT INTO BRONKHORSTPRUIT ROAD R42, TURN RIGHT INTO GROBLERSDAL ROAD R25, PROCEED STRAIGHT INTO THE FOLLOWING TOWNS: VERINA DROP OFF, PROCEED STRAIGHT INTO DENNILTON DROP OFF, TURN LEFT INTO MARBLE HALL R33, AT T-JUNCTION PROCEED STRAIGHT AND TURN RIGHT INTO MARBLE HALL TAXI RANK DROP OFF AND LOAD AND RETURNBACK SAME ROUTE TO SPRINGS MAIN TAXI RANK.
- 7.1.1.1 SPRINGS MAIN TAXI RANK (Origin), Nelspruit (Nelspruit) (Destination) -GPEMM(SLDTA)2124(1001OG8207RO10124575)FROM SPRINGS MAIN TAXI RANK LOAD, TURN LEFT INTO FIRST STREET, TURN RIGHT TO FIRST AVENUE, TURN LEFT INTO BOKSBURG ROAD, TURN RIGHT INTO WELGEDAGT ROAD (R555,)TURN RIGHT INTO WITBANK N12, PROCEED AND PASS MIDDELBURG TOLL PLAZA, PROCEED STRAIGHT INTO BELFAST, MACHADODORP PLAZA N4, TURN LEFT INTO HARDEKOOL STREET, PROCEED STRAIGHT AND JOIN OLD PRETORIA ROAD, PROCEED STRAIGHT AND JOIN ANDREW STREET INTO NELSPRUIT TAXI RANK DROP OFF AND LOAD AND RETURN BACK SAME ROUTE TO SPRINGS MAIN TAXI RANK.

- 7.1.1.1 SPRINGS MAIN TAXI RANK (Origin), Ermelo (Ermelo) (Destination) -
  - GPEMM(SLDTA)2125(10010G82026010124576)FROM SPRINGS MAIN TAXI RANK LOAD, TURN LEFT INTO FIRST STREET, TURN RIGHT INTO FIRST AVENUE, PROCEED STRAIGHT INTO ERMELO ROAD R29, PROCEED STRAIGHT AND PASS THE FOLLOWING TOWNS: DEVON, LEANDRA, PROCEED STRAIGHT INTO NODA STREET, PROCEED STRAIGHT AND JOIN N17, PROCEED STRAIGHT AND PASS KINROSS, PROCEED STRAIGHT INTO VOORTREKKER STREET, PROCEED STRAIGHT INTO MAIN ROAD, PROCEED STRAIGHT AND JOIN RASOL MALEK, PROCEED STRAIGHT AND PASS TRICHARD WITH VOORTREKKER, PROCEED STRAIGHT INTO VISSER STREET, PROCEED STRAIGHT BACK TO N17, TURN RIGHT INTO EUFEES STREET IN BETHAL, TURN LEFT INTO CLECO STREET, TURN RIGHT INTO CLECO STREET, TURN RIGHT INTO SCHEEPERS STREET, PROCEED STRAIGHT WITH N17 ERMELO, TURN LEFT INTO OOSTHUIZEN STREET, TURN RIGHT INTO ENNIS STREET INTO ERMELO TAXI RANK DROP OFF AND LOAD AND RETURN BACK SAME ROUTE TO SPRINGS MAIN TAXI RANK.
- 7.1.1.1 SPRINGS MAIN TAXI RANK (Origin), Piet Retief (Piet Retief) (Destination) -GPEMM(SLDTA)2126(1001OG8201I410124577)FROM SPRINGS MAIN TAXI RANK LOAD, TURN LEFT INTO FIRST STREET, TURN RIGHT INTO FIRST AVENUE, PROCEED STRAIGHT INTO ERMELO ROAD R29, PROCEED STRAIGHT AND PASS THE FOLLOWING TOWNS: DEVON, LEANDRA, PROCEED STRAIGHT INTO NODA STREET, PROCEED STRAIGHT AND JOIN N17, PROCEED STRAIGHT AND PASS KINROSS, PROCEED STRAIGHT INTO VOORTREKKER STREET, PROCEED STRAIGHT INTO MAIN ROAD, PROCEED STRAIGHT AND JOIN RASOL MALEK, PROCEED STRAIGHT AND PASS TRICHARD WITH VOORTREKKER, PROCEED STRAIGHT INTO VISSER STREET, PROCEED STRAIGHT BACK TO N17, TURN RIGHT INTO EEUFEES STREET IN BETHAL, TURN LEFT INTO CLECO STREET, TURN RIGHT INTO CLECO STREET, TURN RIGHT INTO SCHEEPERS STREET, PROCEED STRAIGHT WITH N17 ERMELO, PROCEED STRAIGHT INTO JOUBERT STREET, TURN RIGHT INTO MURRAY STREET, TURN LEFT INTO TAUTE STREET, TURN RIGHT INTO KERK STREET, TURN LEFT INTO VOORTREKKER STREET, PROCEED STRAIGHT INTO N2, PROCEED STRAIGHT INTO KERK STREET IN PIET RETIEF, TURN RIGHT INTO BRAND STREET TURN RIGHT INTO MARK STREET TURN RIGHT INTO PIET RETIEF, TURN RIGHT INTO BRAND STREET TURN RIGHT INTO MARK STREET TURN RIGHT INTO PIET RETIEF TAXI RANK DROP OFF AND LOAD AND RETURN BACK SAME ROUTE TO SPRINGS MAIN TAXI RANK.
- 7.1.1.1 SPRINGS MAIN TAXI RANK (Origin), Piet Retief (Piet Retief) (Destination) -GPEMM(SLDTA)2126A1(1001OG8201I410124579)FROM SPRINGS MAIN TAXI RANK LOAD, TURN LEFT INTO FIRST STREET, TURN RIGHT INTO FIRST AVENUE, PROCEED STRAIGHT INTO ERMELO ROAD R29, PROCEED STRAIGHT AND PASS THE FOLLOWING TOWNS: DEVON, LEANDRA, PROCEED STRAIGHT INTO NODA STREET, PROCEED STRAIGHT AND JOIN N17, PROCEED STRAIGHT AND PASS KINROSS, PROCEED STRAIGHT INTO VOORTREKKER STREET, PROCEED STRAIGHT INTO MAIN ROAD, PROCEED STRAIGHT AND JOIN RASOL MALEK, PROCEED STRAIGHT AND PASS TRICHARD WITH VOORTREKKER, PROCEED STRAIGHT INTO VISSER STREET, PROCEED STRAIGHT BACK TO N17, TURN RIGHT INTO EEUFEES STREET IN BETHAL, TURN LEFT INTO CLECO STREET, TURN RIGHT INTO CLECO STREET, TURN RIGHT INTO SCHEEPERS STREET, PROCEED STRAIGHT WITH N17 ERMELO, PROCEED STRAIGHT INTO JOUBERT N STREET, TURN RIGHT INTO SLUITER STREET, TURN LEFT INTO WEGDEWOOD STREET, TU PROCEED STRAIGHT INTO KERK STREET IN PIET RETIEF, TURN RIGHT INTO BRAND STREET TURN RIGHT INTO MARK STREET TURN RIGHT INTO PIET RETIEF TAXI RANK DROP OFF AND LOAD AND RETURN BACK SAME ROUTE TO SPRINGS MAIN TAXI RANK.
- 7.1.1.1 SPRINGS MAIN TAXI RANK (Origin), Secunda Taxi Rank(Secunda) (Destination) -GPCOJ(SLDTA)2103(1001OG8000RL10124939)FROM SPRINGS MAIN TAXI RANK LOAD, TURN LEFT INTO FIRST STREET, TURN RIGHT INTO FIRST AVENUE, PROCEED AND JOIN 3RD STREET, TURN LEFT INTO ERMELO ROAD R29, PROCEED STRAIGHT AND TURN RIGHT INTO ANCHOR ROAD, TURN LEFT INTO N17, PROCEED STRAIGHT AND TURN RIGHT INTO STANDERTON ROAD R50, PROCEED STRAIGHT AND TURN LEFT INTO KINROSS MINE ROAD, TURN RIGHT INTO STANDERTON ROAD R546, PROCEED STRAIGHT AND RIGHT INTO EMBHALENHLE TAXI RANK DROP OFF AND LOAD AND RETURN BACK SAME ROUTE TO SPRINGS MAIN TAXI RANK.
- 7.1.1.1 SPRINGS MAIN TAXI RANK (Origin), Secunda Taxi Rank(Secunda) (Destination) -GPCJ(SLDTA)2103.A1(1001OG8000RL10124941)FROM SPRINGS MAIN TAXI RANK LOAD,TURN LEFT INTO FIRST STREET,TURN RIGHT INTO FIRST AVENUE, PROCEED AND JOIN 3RD STREET,TURN L EFT INTO ERMELO ROAD R29,PROCEED STRAIGHT AND PASS DEVON,LESLEY,TURN RIGHT INTO R547 OLD STANDERTON ROAD,TURN LEFT INTO EVANDER R580,TURNLEFT INTO SECUNDA ROAD,TURN RIGHT INTO PAUL KRUGER ROAD,TURN LEFT INTO SECUNDA TAXI RANK DROP OFF AND LOAD AND RETURN BACK SAME ROUTE TO SPRINGS MAIN TAXI RANK.
- 7.1.1.1 SPRINGS MAIN TAXI RANK (Origin), Ladysmith (Ladysmith/Emnambithi) (Destination) -GPEMM(SLDTA)2118(10010G2202DH10124949)FROM SPRINGS TAXI RANK LOAD, TURN LEFT INTO FIRST STREET, TURN RIGHT INTO FIRST AVENUE, TURN RIGHT INTO ERMELO ROAD R29, TURN RIGHT INTO WIT ROAD M63, PROCEED STRAIGHT INTO NIGEL R51, PROCEED STRAIGHT AND JOIN HEIDELBURG ROAD R42, TURN LEFT INTO N3, OFF RAMP INTO BALFOUR R23, PASS GRYLINGSTAD, TURN LEFT INTO NELSON MANDELA DRIVE, PROCEED STRAIGHT AND JOIN VOLKRAST R23, PROCEED STRAIGHT INTO DAN PIENAAR, TURN LEFT INTO JOUBERT STREET, TURN RIGHT INTO LANGSNEK STREET, TURN LEFT INTO VOLKRAST TAXI RANK DROP OFF, TURN LEFT INTO ALLEN STREET, TURN RIGHT INTO KERKLAND STREET, TURN RIGHT INTO VOORTREKKER STREET, PROCEED STRAIGHT INTO NEW CASTLE ROAD N11./ R34, PROCEED STRAIGHT WITH VOORTREKKER STREET INTO NEW CASTLE TAXI RANK DROP OFF, PROCEED STRAIGHT WITH VOORTREKKER STREET, INTO KERKLAND STREET, TURN RIGHT INTO ALLEN

STREET, PROCEED STRAIGHT INTO LADYSMITH

ROAD N11, TURN LEFT INTO R68 DUNDEE ROAD, PROCEED STRAIGHT INTO KARREL LANDMAN STREET, PROCEED STRAIGHT INTO VICTORIA STREET, PROCEED STRAIGHT INTO DUNDEE MAIN TAXI RANK DROP OFF, TURN RIGHT INTO WILSON STREET, PROCEED STRAIGHT INTO GREYTOWN ROAD R33, PROCEED STRAIGHT INTO POMEROY STREET, TURN LEFT INTO POMEROY TAXI RANK DROP OFF, RETURN BACK TO POMEROY ROAD R33, PROCEED STRAIGHT INTO CHIEFS SKRAAL DROP OFF ALONG THE ROUTE, PROCEED STRAIGHT INTO NGIDI STORE DROP OFF, PROCEED STRAIGHT INTO TUGELA FERRY MAIN STREET, TURN LEFT INTO INKANYEZI CASH & CARRY COMPLEX, INTO TUGELA FERRY TAXI RANK DROP OFF AND LOAD AND RETURN BACK SAME ROUTE TO SPRINGS TAXI RANK.

7.1.1.1 SPRINGS MAIN TAXI RANK (Origin), Leandra/Leslie (Highveld East Rural) (Destination) -GPEMM(SLDTA)2119(1001OG8203DS10124951)FROM SPRINGS TAXI RANK LOAD, TURN LEFT INTO FIRST STREET, TURN RIGHT INTO FIRST AVENUE, TURN RIGHT INTO ERMELO ROAD R29, PROCEDD STRAIGHT INTO DEVON DROP OFF AND LOAD, TURN RIGHT INTO STANDERTON ROAD,R50, PROCEED STRAIGHT INTO LESLEY , PROCEED STRAIGHT INTO LEBOHANG TAXI RANK DROP OFF AND LOAD AND RETURN BACK SAME ROUTE TO SPRINGS MAIN TAXI RANK.

- 7.1.1.2 SPRINGS MAIN TAXI RANK (Origin), Umtata Main Rank (Destination) -GPEMM(SLDTA)2203A2(1001OG30014B10170454)FROM SPRINGS MAIN TAXI RANK LOAD, TURN RIGHT INTO FIRST STREET, TURN RIGHT INTO MAIN REEF ROAD, TURN LEFT INTO PLANTATION ROAD, TURN RIGHT INTO WEST ROAD.TURN LEFT INTO THEMA ROAD.TURN RIGHT INTO JOB MASEKO ROAD.TURN LEF INTO 12TH ROAD, PROCEED STRAIGHT AND TURN RIGHT INTO GELUKSDAL ROAD, TURN LEFT INTO HEIDELBURG ROAD PROCEED STRAIGHT WITH N1, PASS KROONSTAD, VENTERSBURG, PARYS, PROCEED STRAIGHT INTO WYNBURG, PROCEED STRAIGHT INTO BLOEMFONTEIN TURN LEFT INTO N6, PROCEED STRAIGHT INTO RIEDERSBURG , PASS SMITHFIELD DROP OFF, ROUXVILLE DROP OFF, PROCEED STRAIGHT INTO ALIWAL NORTH DROP OFF, PROCEED STRAIGHT INTO JAMES TOWN DROP OFF, PROCEED STRAIGHT INTO QUEENSTOWN DROP OFF, PROCEED STRAIGHT AND TURN RIGHT INTO R61 COFIMVABA DROP OFF PROCEED STRAIGHT AND TURN RIGHT INTO TSOMO. PROCEED STRAIGHT INTO NOAMAKHWE DROP OFF ,PROCEED STRAIGHT INTO BUTTERWORTH,PROCEED STRAIGHT AND TURN LEFT INTO IDUTYWA, PROCEED STRAIGHT AND JOIN NELSON MANDELA DRIVE, LEFT INTO YORK ROAD, INTO UMTATA EAGLES STREET TEMPORARY ALLOCATED TAXI RANK DROP OFF AND LOAD RETURN ROUTE: LOAD AT IDUTYWA, BUTTERWORTH, COFIMVABA AND RETURN BACK SAME ROUTE TO SPRINGS MAIN TAXI RANK
- 7.1.1.2 SPRINGS MAIN TAXI RANK (Origin), Kwaggafontein (Thembisile Rural) (Destination) -GPEMM(STA)(SLDTA)2201(1001OG8200UG10170458)FROM SPRINGS MAIN TAXI RANK LOAD, TURN LEFT INTO FIRST STREET, TURN RIGHT TO FIRST AVENUE, TURN LEFT INTO SECOND STREET, TURN RIGHT WELGEDAGT ROAD (R555,)TURN RIGHT INTO N12 WITBANK, PROCEED STRAIGHT AND OFFRAMP INTO R25,BRONKHORSTPRUIT ROAD, DROP OFF ALONG THE ROUTE, PROCEED STRAIGHT AND TURN RIGHT INTO BAPSFONTEIN ROAD R25,PROCEED STRAIGHT AND TURN LEFT INTO CULLINAN ROAD, TURN RIGHT INTO ENKANDASTRIA ROAD R513,DROP OFF AT FOURWAY STOP AND ALONG THE ROUTE, PROCEED STRAIGHT INTO FOURWAY STOP DROP OFF, TURN RIGHT INTO MOLOTO ROAD DROP OFF, PROCEED STRAIGHT INTO KWAGAFONTEIN,TURN RIGHT INTO KWAGGA C, INTO KWAGAFONTEIN PLAZA TAXI RANK DROP OFF AND LOAD.

RETURN ROUTE: FROM RETURN BACK SAME ROUTE UNTIL WELGEDACHT ROAD, TURN LEFT INTO 3RD STREET, TURN RIGHT INTO FIRST AVENUE, TURN LEFT INTO FIRST STREET, INTO SPRINGS MAIN TAXI RANK.

7.1.1.2 SPRINGS MAIN TAXI RANK (Origin), Kwaggafontein (Thembisile Rural) (Destination) - GPEMM(STA) (SLDTA) 2201A1(1001OG8200UG10170460)FROM SPRINGS MAIN TAXI RANK LOAD, TURN LEFT INTO FIRST STREET, TURN RIGHT TO FIRST AVENUE, TURN LEFT INTO FOURTH AVENUE, TURN RIGHT INTO PAUL KRUGER ROAD, PROCEED STRAIGHT AND JOIN PETITE ROAD R51, PROCEED STRAIGHT INTO BAPSFONTEIN R25, PROCEED STRAIGHT INTO BRONKHORSTSPRUIT, TURN LEFT INTO ENKANDASTRIA CULLINAN, PROCEED STRAIGHT INTO LIBA NGENI ROAD, TURN RIGHT INTO MOLOTO ROAD DROP OFF, PROCEED STRAIGHT INTO KWAGAFONTEIN, TURN RIGHT INTO KWAGGA C, INTO KWAGAFONTEIN PLAZA TAXI RANK DROP OFF AND LOAD.

RETURN ROUTE: FROM RETURN BACK SAME ROUTE UNTIL FOURTH AVENUE, PROCEED STRAIGHT AND JOIN BOKSBURG STREET, TURN RIGHT INTO 3RD STREET, TURN RIGHT INTO SECOND STREET, TURN RIGHT INTO FIRST STREET INTO SPRINGS MAIN TAXI RANK.

7.1.1.2 SPRINGS MAIN TAXI RANK (Origin), Umtata Main Rank (Destination) - GPEMM(STA) (SLDTA) 2203(1001OG30014B10170461)FROM SPRINGS MAIN TAXI RANK LOAD, TURN RIGHT INTO FIRST STREET, TURN RIGHT INTO MAIN REEF ROAD, TURN LEFT INTO PLANTATION ROAD, TURN RIGHT INTO WEST ROAD, TURN LEFT INTO THEMA ROAD, TURN RIGHT INTO JOB MASEKO ROAD, TURN LEFT INTO 12TH ROAD, PROCEED STRAIGHT AND TURN RIGHT INTO GELUKSDAL ROAD, TURN LEFT INTO HEIDELBURG ROAD, TURN LEFT INTO N3, PROCEED STRAIGHT AND OFF RAMP INTO PIETERMARITZBURG, TURN RIGHT INTO ALBERT LUTHULI STREET, PROCEED STRAIGHT AND TURN LEFT INTO CHURCH STREET, PROCEED STRAIGHT AND TURN RIGHT INTO R56, PROCEED STRAIGHT INTO RICHMOND, PROCEED STRAIGHT AND

PASS IXOPO,UMZIMKHULU DROP OFF,KOKSTAD DROP OFF,PROCEED STRAIGHT INTO N2,PROCEED STRAIGHT INTO PHAKADE DROP OFF,PROCEED STRAIGHT INTO BIZANA DROP OFF,PROCEED STRAIGHT INTO FLAGSTAFF DROP OFF ALONG THE ROUTE,PROCEED STRAIGHT INTO LUSIKISIKI DROP OFF,PROCEED STRAIGHT INTO MOUNT AYLIFF DROP OFF,PROCEED STRAIGHT AND JOIN N2,PROCEED STRAIGHT INTO MOUNT FRERE DROP OFF,PROCEED STRAIGHT INTO QUMBU DROP OFF ALONG THE ROUTE,PROCEED STRAIGHT AND TURN RIGHT INTO T21, INTO TSOLO TAXI RANK DROP OFF,TURN RIGHT INTO N2,PROCEED STRAIGHT INTO MADEIRA STREET,TURN RIGHT INTO ELLIOT STREET,INTO UMTATA EAGLES STREET TEMPORARY ALLOCATED TAXI RANK(UMTATA) DROP OFF AND LOAD.

RETURN ROUTE: LOAD AT BIZANA, FLAGSTAFF, MATATIELE AND RETURN BACK SAME ROUTE TO SPRINGS MAIN TAXI RANK.

- 7.1.1.2 SPRINGS MAIN TAXI RANK (Origin), Umtata NU (King Sabata Dalindyebo Rural) (Destination) GPEMM(STA) (SLDTA) 2203A2(1001OG3202US10170464)FROM SPRINGS MAIN TAXI RANK LOAD, TURN RIGHT INTO FIRST STREET, TURN RIGHT INTO MAIN REEF ROAD, TURN LEFT INTO PLANTATION ROAD, TURN RIGHT INTO WEST ROAD, TURN LEFT INTO THEMA ROAD, TURN RIGHT INTO JOB MASEKO ROAD, TURN LEF INTO 12TH ROAD, PROCEED STRAIGHT AND TURN RIGHT INTO GELUKSDAL ROAD, TURN LEFT INTO HEIDELBURG ROAD PROCEED STRAIGHT WITH N1, PASS KROONSTAD, VENTERSBURG, PARYS, PROCEED STRAIGHT INTO WYNBURG, PROCEED STRAIGHT INTO BLOEMFONTEIN TURN LEFT INTO N6, PROCEED STRAIGHT INTO RIEDERSBURG , PASS SMITHFIELD DROP OFF, ROUXVILLE DROP OFF, PROCEED STRAIGHT INTO ALIWAL NORTH DROP OFF. PROCEED STRAIGHT INTO JAMES TOWN DROP OFF. PROCEED STRAIGHT INTO QUEENSTOWN DROP OFF, PROCEED STRAIGHT AND TURN RIGHT INTO R61 COFIMVABA DROP OFF PROCEED STRAIGHT AND TURN RIGHT INTO TSOMO, PROCEED STRAIGHT INTO NQAMAKHWE DROP OFF ,PROCEED STRAIGHT INTO BUTTERWORTH,PROCEED STRAIGHT AND TURN LEFT INTO IDUTYWA, PROCEED STRAIGHT AND JOIN NELSON MANDELA DRIVE, LEFT INTO YORK ROAD, INTO UMTATA EAGLES STREET TEMPORARY ALLOCATED TAXI RANK DROP OFF AND LOAD RETURN ROUTE: LOAD AT IDUTYWA, BUTTERWORTH, COFIMVABA AND RETURN BACK SAME ROUTE TO SPRINGS MAIN TAXI RANK.
- 7.1.1.2 SPRINGS MAIN TAXI RANK (Origin), Piet Retief (Piet Retief) (Destination) GPEMM(STA) (SLDTA) 2208(10010G82011410170465)FROM SPRINGS MAIN TAXI RANK LOAD, TURN LEFT INTO FIRST STREET, TURN RIGHT INTO FIRST AVENUE, PROCEED STRAIGHT INTO ERMELO ROAD R29, PROCEED STRAIGHT AND PASS THE FOLLOWING TOWNS: DEVON, PROCEED STRAIGHT INTO LEANDRA, PROCEED STRAIGHT INTO NAUDE STREET, PROCEED STRAIGHT AND JOIN N17, PROCEED STRAIGHT AND PASS KINROSS, PROCEED STRAIGHT INTO VOORTREKKER STREET, PROCEED STRAIGHT INTO MAIN ROAD, PROCEED STRAIGHT AND JOIN RASOL MALEK, PROCEED STRAIGHT AND PASS TRICHARD WITH VOORTREKKER, PROCEED STRAIGHT INTO VISSER STREET, PROCEED STRAIGHT BACK TO N17, TURN RIGHT INTO EEUFEES STREET IN BETHAL, TURN LEFT INTO CLECO STREET, TURN LEFT INTO SCHEEPERS STREET, PROCEED STRAIGHT WITH N17 ERMELO, PROCEED AND JOIN LOTHAIR ROAD R33 OFFLOAD, PROCEED TO FERNIE TAXI RANK OFFLOAD, PROCEED TO MAYFLOWER OFFLOAD, PROCEED TO DUNDONALD TAXI RANK OFFLOAD, PROCEED TO ENHLAZATSHE TAXI RANK OFFLOAD AND LOAD, RETURN BACK SAME ROUTE TO SPRINGS MAIN TAXI RANK.
- 7.1.1.2 SPRINGS MAIN TAXI RANK (Origin), Umtata NU (King Sabata Dalindyebo Rural) (Destination) -GPEMM(STA)2203A1(1001OG3202US10170468)FROM SPRINGS MAIN TAXI RANK LOAD, TURN RIGHT INTO FIRST STREET TURN RIGHT INTO MAIN REEF ROAD. TURN LEFT INTO PLANTATION ROAD TURN RIGHT INTO WEST ROAD, TURN LEFT INTO THEMA ROAD, TURN RIGHT INTO JOB MASEKO ROAD, TURN LEF INTO 12TH ROAD, PROCEED STRAIGHT AND TURN RIGHT INTO GELUKSDAL ROAD, TURN LEFT INTO HEIDELBURG ROAD, TURN LEFT INTO N3, PROCEED STRAIGHT AND PASS HEIDELBURG, VILLIERS, WARDEN, HARRY SMITH, ESCOURT, MOOI RIVER, HOWICK, OFF RAMP INTO R99, TURN RIGHT INTO BULWER R617, DROP OFF ,PROCEED STRAIGHT AND JOIN R617, PROCEED STRAIGHT INTO UNDERBERG, DROP OFF, PROCEED STRAIGHT INTO SWARTBERG DROP.PROCEED STRAIGHT INTO CEDARVILLE DROP OFF.PROCEED STRAIGHT INTO MATATIELE DROP OFF, PROCEED STRAIGHT INTO N2, KOKSTAD DROP OFF, PROCEED STRAIGHT INTO N2, PROCEED STRAIGHT INTO PHAKADE R61, DROP OFF, PROCEED STRAIGHT INTO BIZANA DROP OFF.PROCEED STRAIGHT INTO FLAGSTAFF DROP OFF ALONG THE ROUTE PROCEED STRAIGHT INTO LUSIKISIKI DROP OFF, PROCEED STRAIGHT INTO MOUNT AYLIFF DROP OFF, PROCEED STRAIGHT AND JOIN N2, PROCEED STRAIGHT INTO MOUNT FRERE DROP OFF, PROCEED STRAIGHT INTO QUMBU DROP OFF ALONG THE ROUTE, PROCEED STRAIGHT AND TURN RIGHT INTO T21, INTO TSOLO TAXI RANK DROP OFF, TURN RIGHT INTO N2, PROCEED STRAIGHT INTO UMTATA, TURN RIGHT INTO MADEIRA STREET, TURN RIGHT INTO ELLIOT STREET, INTO EAGLES STREET TEMPORARY ALLOCATED TAXI RANK(UMTATA) DROP OFF AND LOAD.

RETURN ROUTE: LOAD AT MATATIELE AND RETURN BACK SAME ROUTE TO SPRINGS MAIN TAXI RANK.

7.1.1.2 SPRINGS MAIN TAXI RANK (Origin), Piet Retief (Piet Retief) (Destination) -GPEMM(SLDTA)2126A2(1001OG8201I410172890)FROM SPRINGS MAIN TAXI RANK LOAD, TURN LEFT INTO FIRST STREET, TURN RIGHT INTO FIRST AVENUE, PROCEED STRAIGHT INTO ERMELO ROAD R29, PROCEED STRAIGHT AND PASS THE FOLLOWING TOWNS: DEVON, LEANDRA, PROCEED STRAIGHT INTO NODA

STREET,PROCEED STRAIGHT AND JOIN N17,PROCEED STRAIGHT AND PASS KINROSS,PROCEED STRAIGHT INTO VOORTREKKER STREET,PROCEED STRAIGHT INTO MAIN ROAD,PROCEED STRAIGHT AND JOIN RASOL MALEK,PROCEED STRAIGHT AND PASS TRICHARD WITH VOORTREKKER,PROCEED STRAIGHT INTO VISSER STREET,PROCEED STRAIGHT BACK TO N17,TURN RIGHT INTO EEUFEES STREET IN BETHAL,TURN LEFT INTO CLECO STREET,TURN RIGHT INTO CLECO STREET,TURN RIGHT INTO SCHEEPERS STREET,PROCEED STRAIGHT WITH N17 ERMELO,TURN LEFT INTO OOSTHUIZEN STREET,TURN RIGHT INTO ENNIS STREET,TURN LEFT INTO NAUDE,TURN LEFT INTO NAUDE STREET,TURN RIGHT INTO JOUBERT STREET,TURN LEFT INTO PIET RETIEF ROAD N12,TURN RIGHT INTO INDUSTRIA ROAD,TURN LEFT INTO BORDER STREET,TURN LEFT INTO VOORTREKKER ROAD,PROCEED STRAIGHT INTO PIET RETIEF ROAD N12, PROCEED STRAIGHT INTO KERK STREET, TURN LEFT INTO BRAND STREET,PROCEED STRAIGHT INTO MAHAMBA BORDER POST,PROCEED STRAIGHT AND JOIN MR 9,PROCEED STRAIGHT INTO INHLANGANO HLATHIKHULU ROAD,TURN RIGHT INTO NHLANGANO ROAD MR11,TURN RIGHT INTO NHLANGANO TAXI RANK DROP OFF AND LOAD

RETURN ROUTE: A1 FROM N17 TURN WITS RIFLE DRIVE, TURN RIGHT INTO RUSSEL ROAD, PROCEED AND JOIN LAKE ROAD, PROCEED AND JOIN JOUBERT STREET, PROCEED AND JOIN PRESIDENT STREET, TURN RIGHT INTO GEORGE STREET, LEFT INTO VICTORIA ROAD, TURN RIGHT INTO OOSTHUIZEN ROAD, TURN LEFT INTO RAILWAY STREET, TURN RIGHT INTO GERMISTON TAXI RANK, OFFLOAD ONLY AND RETURN BACK TO SPRINGS TAXI RANK EMPTY. A2 FROM N17 OFFRAMP INTO WEMMER PAN ROAD, TURN LEFT INTO FENNEL ROAD, TURN RIGHT INTO ROSSETENVILLE ROAD, PROCEED AND JOIN VON WILLIGH STREET, TURN LEFT INTO PLAIN AND OFFLOAD AT CORNER PLAIN AND WANDERERS STREET AND RETURN BACK TO SPRINGS EMPTY.

7.2.) Current List of Routes

### 7.2.1.) Long distance service

- 7.2.1.1. SPRINGS MAIN TAXI RANK (Origin), Witbank (Witbank) (Destination) -GPEMM(SLDTA)2108(1001OG8203FF10124035)FROM SPRINGS MAIN TAXI RANK LOAD, TURN LEFT INTO FIRST STREET, TURN RIGHT TO FIRST AVENUE, TURN LEFT INTO BOKSBURG ROAD, TURN RIGHT INTO WELGEDAGT ROAD (R555,)TURN RIGHT INTO STOFBERG ROAD, PROCEED STRAIGHT AND PASS THE FOLLOWING TOWNS : PERSIDA, ELOFF, DELMAS, OGIES DROP OFF, BLACKHILL DROP OFF, PROCEED STRAIGHT AND JOIN EADIE STREET, TURN LEFT INTO BURGER STREET, TURN RIGHT INTO ROGER STREET, TURN RIGHT INTO WITBANK TAXI RANK AND RETURN BACK SAME ROUTE TO SPRINGS MAIN TAXI RANK .
- 7.2.1.2. SPRINGS MAIN TAXI RANK (Origin), Witbank (Witbank) (Destination) -GPEMM(SLDTA)2108A1(1001OG8203FF10124036)FROM SPRINGS MAIN TAXI RANK LOAD, TURN LEFT INTO FIRST STREET, TURN RIGHT TO FIRST AVENUE, TURN RIGHT INTO 3RD AVENUE, PROCEED STRAIGHT INTO WELGEDACHT ROAD R555, TURN RIGHT INTO WITBANK ROAD N12, TURN LEFT INTO OGIES/BALMORAL OFF RAMP R545 DROP OFF, TURN RIGHT INTO VULINDLELA TAXI RANK AT PHOLA DROP OFF, RETURN BACK TO WITBANK N12, PROCEED STRAIGHT INTO BLACKHILL ROAD, TURN RIGHT INTO BLACKHILL R555, TURN RIGHT INTO STOFBERG ROAD, PROCEED STRAIGHT AND PASS THE FOLLOWING TOWNS :PERSIDA, ELOFF, DELMAS, OGIES DROP OFF, BLACKHILL DROP OFF, ROCEED STRAIGHT AND JOIN EADIE STREET, TURN LEFT INTO BURGER STREET, TURN RIGHT INTO ROGER STREET, TURN RIGHT INTO WITBANK TAXI RANK AND RETURN BACK SAME ROUTE TO SPRINGS MAIN TAXI RANK .
- 7.2.1.3. SPRINGS MAIN TAXI RANK (Origin), Bushbuckridge (Bushbuckridge Rural) (Destination) -GPEMM(SLDTA)2109(1001OG820AMP10124037)FROM SPRINGS MAIN TAXI RANK LOAD,TURN LEFT INTO FIRST STREET,TURN RIGHT TO FIRST AVENUE,TURN LEFT INTO BOKSBURG ROAD,TURN RIGHT INTO WELGEDAGT ROAD (R555,)TURN RIGHT INTO WITBANK N12,PROCEED AND PASS MIDDELBURG TOLL PLAZA,PROCEED STRAIGHT INTO BELFAST,MACHADODORP PLAZA N4,TURN LEFT INTO HARDEKOOL STREET,PROCEED STRAIGHT AND JOIN OLD PRETRORIA ROAD,TURN LEFT INTO DAN PIENAAR ROAD R40,PROCEED STRAIGHT TO WHITE RIVER ROAD,PROCEED STRAIGHT AND JOIN KRUGER PARK ROAD,TURN LEFT INTO KLEINHANS STREET,TURN RIGHT INTO HAZYVIEW ROAD R538,PROCEED STRAIGHT INTO WHITE RIVER ENT. MAIN ROAD,PROCEED STRAIGHT INTO BOKSBOKRAND R40,TURN LEFT INTO BUSHBUCKRIDGE TAXI RANK DROP OFF AND LOAD AND RETURN BACK SAME TO SPRINGS MAIN TAXI RANK.
- 7.2.1.4. SPRINGS MAIN TAXI RANK (Origin), Delmas (Delmas) (Destination) -GPEMM(SLDTA)2111(1001OG8205RT10124040)FROM SPRINGS TAXI RANK LOAD,TURN LEFT INTO FIRST STREET,TURN RIGHT INTO FIRST AVENUE,TURN LEFT INTO BOKSBURG ROAD, AND TURN RIGHT INTO WELGEDACHT R555, TURN RIGHT INTO STOFBERG ROAD,PROCEED STRAIGHT AND JOIN WITBANK ROAD,PROCEED STRAIGHT INTO PERSIDA DROP OFF AND LOAD,PROCEED STRAIGHT INTO SANDRA DROP OFF AND LOAD,PROCED STRAIGHT INTO ELOFF DROP OFF AND LOAD,PROCEED STRAIGHT INTO DELMAS, PROCEED STRAIGHT INTO SAREL CILLIERS STREET DROP OFF AND LOAD ALONG THE ROUTE,INTO DELMAS TAXI RANK DROP OFF AND LOAD AND RETURN BACK SAME ROUTE TO SPRINGS MAIN TAXI RANK.

7.2.1.5. SPRINGS MAIN TAXI RANK (Origin), Pongola Taxi Rank (Destination) -GPEMM(SLDTA)2112(10010G20019F10124042)FROM SPRINGS MAIN TAXI RANK LOAD, TURN LEFT INTO FIRST STREET, TURN RIGHT INTO FIRST AVENUE, PROCEED STRAIGHT INTO ERMELO ROAD R29, PROCEED STRAIGHT AND PASS THE FOLLOWING TOWNS: DEVON, LEANDRA, PROCEED STRAIGHT INTO NODA STREET, PROCEED STRAIGHT AND JOIN N17, PROCEED STRAIGHT AND PASS KINROSS, PROCEED STRAIGHT INTO VOORTREKKER STREET, PROCEED STRAIGHT INTO MAIN ROAD, PROCEED STRAIGHT AND JOIN RASOL MALEK, PROCEED STRAIGHT AND PASS TRICHARD WITH VOORTREKKER, PROCEED STRAIGHT INTO VISSER STREET, PROCEED STRAIGHT BACK TO N17, TURN RIGHT INTO EEUFEES STREET IN BETHAL, TURN LEFT INTO CLECO STREET, TURN RIGHT INTO CLECO STREET, TURN RIGHT INTO SCHEEPERS STREET, PROCEED STRAIGHT WITH N17 ERMELO, PROCEED STRAIGHT INTO N2, TURN RIGHT INTO INDUSTRIA ROAD, TURN LEFT INTO BORDER STREET, TURN LEFT INTO VOORTREKKER ROAD, PROCEED STRAIGHT AND JOIN N2 PONGOLA ROAD, TURN LEFT INTO NAUDE STREET, TURN LEFT INTO PONGOLA TAXI RANK DROP OFF AND LOAD AND RETURN SAME ROUTE TO SPRINGS MAIN TAXI RANK.

## 7.2.1.6. SPRINGS MAIN TAXI RANK (Origin), Burgersfort Taxi Rank (Destination) -GPEMM(SLDTA)2113(1001OG5000ZA10124043)FROM SPRINGS TAXI RANK LOAD,TURN LEFT INTO FIRST STREET,TURN RIGHT INTO FIRST AVENUE,TURN LEFT INTO BOKSBURG ROAD, AND TURN RIGHT INTO WELGEDACHT R555,TURN RIGHT INTO STOFBERG ROAD,PROCEED STRAIGHT AND JOIN WITBANK

ROAD,PROCEED STRAIGHT INTO PERSIDA DROP OFF AND LOAD,PROCEED STRAIGHT AND JOIN WITBANK ROAD,PROCEED STRAIGHT INTO PERSIDA DROP OFF AND LOAD,PROCEED STRAIGHT INTO SANDRA,PROCEED STRAIGHT INTO GELUK ROAD,PROCEED STRAIGHT INTO BAPSFONTEIN ROAD/PRETORIA ROAD R50,TURN RIGHT INTO WITBANK N12,PROCEED STRAIGHT AND TURN LEFT INTO VAN DYKSDRIFT/ MIDDELBERG R575,TURN RIGHT INTO CHURCH STREET N11,PROCEED STRAIGHT AND TURN RIGHT INTO VAN RIEBEECK STREET, TURN LEFT INTO MEYER STREET,PROCEED STRAIGHT AND JOIN STOFBERG R555,PROCEED STRAIGHT AND PASS BLINK WATER,TURN RIGHT INTO ROSENEKAL DROP OFF,PROCEED STRAIGHT INTO STEEL POORT DROP OFF,TURN RIGHT INTO DIRKWINTERBATCH ROAD R555/37,TURN LEFT NTO LIONVILLE ROAD,TURN RIGHT INTO BURGERSFORTH TAXI RANK DROP OFF AND LOAD AND RETURN BACK SAME ROUTE TO SPRINGS TAXI RANK.

7.2.1.7. SPRINGS MAIN TAXI RANK (Origin), Jane Furse Taxi rank(Ngwaritsi) (Destination) -GPEMM(SLDTA)2114(1001OG5000ZM10124044)FROM SPRINGS TAXI RANK LOAD,TURN LEFT INTO FIRST STREET,TURN RIGHT INTO FIRST AVENUE,TURN LEFT INTO BOKSBURG ROAD, AND TURN RIGHT INTO WELGEDACHT R555, TURN RIGHT INTO STOFBERG ROAD,PROCEED STRAIGHT AND JOIN WITBANK ROAD N12,OFF RAMP,AND TURN LEFT INTO BRONKHORSTPRUIT ROAD R42,TURN RIGHT INTO GROBLERSDAL ROAD R25,PROCEED STRAIGHT INTO THE FOLLOWING TOWNS: VERINA DROP OFF,PROCEED STRAIGHT INTO DENNILTON DROP OFF,TURN RIGHT INTO GLOBLERSDAL ROAD R33,PROCEED STRAIGHT INTO GLOBLERSDAL TAXI RANK DROP OFF AND LOAD,PROCEED STRAIGHT INTO MOTETEMA ROAD D1547,PROCEED STRAIGHT INTO TAFELKOP DROP OFF,ELUCAU DROP OFF AND LOAD,SEPHAKU MONSTERLOOS DROP OFF AND LOAD,VLEISCHBOOM DROP OFF AND LOAD,NEBO DROP OFF AND LOAD ,POKWANE DROP OFF ANDNOAD,GLENCOWIE,PROCEED STRAIGHT AND TURN RIGHT INTO LEBOWAKGOMO ROAD, INTO JANE FURSE TAXI RANK DROP OFF AND LOAD AND RETURN BACK SAME ROUTE TO SPRINGS TAXI RANK.

- 7.2.1.8. SPRINGS MAIN TAXI RANK (Origin), Pietersburg Central (Pietersburg) (Destination) -GPEMM(SLDTA)2115(10010G52090G10124045)FROM SPRINGS TAXI RANK LOAD,TURN LEFT INTO FIRST STREET,TURN RIGHT INTO FIRST AVENUE,TURN LEFT INTO BOKSBURG ROAD,PROCEED STRAIGHT INTO FOURTH AVENUE,TURN RIGHT INTO PAUL KRUGER ROA,PROCEED STRAIGHT INTO PETIT R51 BAPSFONTEIN ROAD R25,PROCEED STRAIGHT INTO BRONKHORSTPRUIT,TURN LEFT INTO IKANDUSTRIA /CULLINAN ROAD R513/R568,PROCEED STRAIGHT AND JOIN LIBANGENI ROAD,TURN RIGHT INTO SIYABUSWA/MARBLEHALL R573,TURN LEFT INTO ROADTAN ROAD N11,TURN RIGHT INTO IMMERPAN ZEBEDIELA ROAD DROP OFF ALONG THE ROUTE,PROCEED STRAIGHT INTO LEBOWAKGOMO ROAD DROP OFF ALONG THE ROUTE,TURN RIGHT INTO POLOKWANE ROAD R101,PROCEED STRAIGHT AND JOIN N1,PROCEED STRAIGHT INTO SMUTS STREET,PROCEED STRAIGHT INTO GROBLER STREET,TURN LEFT INTO DAHL STREET,TURN RIGHT INTO PRIME SUPERMARKET TAXI RANK DROP OFF AND LOAD AND RETURN BACK SAME ROUTE TO SPRINGS MAIN TAXI RANK.
- 7.2.1.9. SPRINGS MAIN TAXI RANK (Origin), Pietersburg Central (Pietersburg) (Destination) -GPEMM(SLDTA)2115A1(1001OG52090G10124047)FROM SPRINGS TAXI RANK LOAD,TURN LEFT INTO FIRST STREET,TURN RIGHT INTO FIRST AVENUE,TURN LEFT INTO BOKSBURG ROAD,PROCEED STRAIGHT INTO FOURTH AVENUE,TURN RIGHT INTO PAUL KRUGER ROA,PROCEED STRAIGHT INTO PETIT R51,TURN LEFT INTO SPRINGS ROAD,TURN RIGHT INTO PRETORIA ROAD M44,TURN LEFT INTO BIRCH STREET M32,PROCEED STRAIGHT AND JOIN ELM ROAD,PROCEED AND JOIN THIRD AVENUE BRADEL,TURN RIGHT INTO HIGHT ROAD,M57/23,TURN RIGHT INTO PRETORIA ROAD R21,PROCEED STRAIGHT AND JOIN DANI JOUBERT N1,PROCEED INTO PHUMLANI PLAZA,PROCEED STRAIGHT INTO CAROUSEL PLAZA,PROPCEED STRAIGHT INTO KRANSKOP NYL PLAZA,PROCEED STRAIGHT INTO SMUTS STREET,PROCEED STRAIGHT

INTO GROBLER STREET, TURN LEFT INTO DAHL STREET, TURN RIGHT INTO PRIME SUPERMARKET TAXI RANK DROP OFF AND LOAD AND RETURN BACK SAME ROUTE TO SPRINGS MAIN TAXI RANK.

- 7.2.1.1 SPRINGS MAIN TAXI RANK (Origin), Kwamhlanga (Kwamahlanga) (Destination) -GPEMM(SLDTA)2117(10010G8201D610124180)FROM SPRINGS TAXI RANK LOAD, TURN LEFT INTO FIRST STREET, TURN RIGHT INTO FIRST AVENUE, TURN LEFT INTO BOKSBURG ROAD, AND TURN RIGHT INTO WELGEDACHT R555, TURN RIGHT INTO STOFBERG ROAD, PROCEED STRAIGHT AND JOIN WITBANK ROAD, PROCEED STRAIGHT INTO PERSIDA DROP OFF AND LOAD, PROCEED STRAIGHT INTO SANDRA DROP OFF AND LOAD, PROCED STRAIGHT INTO ELOFF DROP OFF AND LOAD, PROCEED STRAIGHT INTO DELMAS, PROCEED STRAIGHT INTO SAREL CILLIERS STREET, TURN LEFT INTO VAN DER WALT STREET, PROPCEED STRAIGHT AND JOIN BRONKHORSTPRUIT ROAD R42, TURN RIGHT INTO BRONKHORSTPRUIT ROAD R25, TURN LEFT NTO DE LAEY STREET, TURN RIGHT INTO EKANDUSTRIA /CULLINAN ROAD R568/R513, TURN RIGHT INTO LIBANGENI R568, PROCEED INTO EKNGAL DROP OFF, PROCEED STRAIGHT INTO KWA MHLANGA TAXI RANK DROP OFF AND LOAD AND RETURN BACK SAME ROUTE TO SPRINGS TAXI RANK.
- 7.2.1.1 SPRINGS MAIN TAXI RANK (Origin), Marble Hall (Marblehall) (Destination) -GPEMM(SLDTA)2121(1001OG5201N610124275)FROM SPRINGS TAXI RANK LOAD, TURN LEFT INTO FIRST STREET, TURN RIGHT INTO FIRST AVENUE, TURN LEFT INTO BOKSBURG ROAD, AND TURN RIGHT INTO WELGEDACHT R555, TURN RIGHT INTO STOFBERG ROAD, PROCEED STRAIGHT AND JOIN WITBANK ROAD N12,OFF RAMP, AND TURN LEFT INTO BRONKHORSTPRUIT ROAD R42, TURN RIGHT INTO GROBLERSDAL ROAD R25, PROCEED STRAIGHT INTO THE FOLLOWING TOWNS: VERINA DROP OFF, PROCEED STRAIGHT INTO DENNILTON DROP OFF, TURN LEFT INTO MARBLE HALL R33, AT T-JUNCTION PROCEED STRAIGHT AND TURN RIGHT INTO MARBLE HALL TAXI RANK DROP OFF AND LOAD AND RETURNBACK SAME ROUTE TO SPRINGS MAIN TAXI RANK.
- 7.2.1.1 SPRINGS MAIN TAXI RANK (Origin), Nelspruit (Nelspruit) (Destination) -GPEMM(SLDTA)2124(1001OG8207RO10124575)FROM SPRINGS MAIN TAXI RANK LOAD, TURN LEFT INTO FIRST STREET, TURN RIGHT TO FIRST AVENUE, TURN LEFT INTO BOKSBURG ROAD, TURN RIGHT INTO WELGEDAGT ROAD (R555,)TURN RIGHT INTO WITBANK N12,PROCEED AND PASS MIDDELBURG TOLL PLAZA,PROCEED STRAIGHT INTO BELFAST,MACHADODORP PLAZA N4,TURN LEFT INTO HARDEKOOL STREET,PROCEED STRAIGHT AND JOIN OLD PRETORIA ROAD,PROCEED STRAIGHT AND JOIN ANDREW STREET INTO NELSPRUIT TAXI RANK DROP OFF AND LOAD AND RETURN BACK SAME ROUTE TO SPRINGS MAIN TAXI RANK.
- 7.2.1.1 SPRINGS MAIN TAXI RANK (Origin), Ermelo (Ermelo) (Destination) -GPEMM(SLDTA)2125(10010G82026010124576)FROM SPRINGS MAIN TAXI RANK LOAD, TURN LEFT INTO FIRST STREET, TURN RIGHT INTO FIRST AVENUE, PROCEED STRAIGHT INTO ERMELO ROAD R29, PROCEED STRAIGHT AND PASS THE FOLLOWING TOWNS: DEVON, LEANDRA, PROCEED STRAIGHT INTO NODA STREET, PROCEED STRAIGHT AND JOIN N17, PROCEED STRAIGHT AND PASS KINROSS, PROCEED STRAIGHT INTO VOORTREKKER STREET, PROCEED STRAIGHT INTO MAIN ROAD, PROCEED STRAIGHT AND JOIN RASOL MALEK, PROCEED STRAIGHT AND PASS TRICHARD WITH VOORTREKKER, PROCEED STRAIGHT INTO VISSER STREET, PROCEED STRAIGHT BACK TO N17, TURN RIGHT INTO EEUFEES STREET IN BETHAL, TURN LEFT INTO CLECO STREET, TURN RIGHT INTO CLECO STREET, TURN RIGHT INTO SCHEEPERS STREET, PROCEED STRAIGHT WITH N17 ERMELO, TURN LEFT INTO OOSTHUIZEN STREET, TURN RIGHT INTO ENNIS STREET INTO ERMELO TAXI RANK DROP OFF AND LOAD AND RETURN BACK SAME ROUTE TO SPRINGS MAIN TAXI RANK.
- 7.2.1.1 SPRINGS MAIN TAXI RANK (Origin), Piet Retief (Piet Retief) (Destination) -GPEMM(SLDTA)2126(10010G8201I410124577)FROM SPRINGS MAIN TAXI RANK LOAD, TURN LEFT INTO FIRST STREET, TURN RIGHT INTO FIRST AVENUE, PROCEED STRAIGHT INTO ERMELO ROAD R29, PROCEED STRAIGHT AND PASS THE FOLLOWING TOWNS: DEVON, LEANDRA, PROCEED STRAIGHT INTO NODA STREET, PROCEED STRAIGHT AND JOIN N17, PROCEED STRAIGHT AND PASS KINROSS, PROCEED STRAIGHT INTO VOORTREKKER STREET, PROCEED STRAIGHT INTO MAIN ROAD, PROCEED STRAIGHT AND JOIN RASOL MALEK, PROCEED STRAIGHT AND PASS TRICHARD WITH VOORTREKKER, PROCEED STRAIGHT INTO VISSER STREET, PROCEED STRAIGHT BACK TO N17, TURN RIGHT INTO EEUFEES STREET IN BETHAL, TURN LEFT INTO CLECO STREET, TURN RIGHT INTO CLECO STREET, TURN RIGHT INTO SCHEEPERS STREET, PROCEED STRAIGHT WITH N17 ERMELO, PROCEED STRAIGHT INTO JOUBERT STREET, TURN RIGHT INTO MURRAY STREET, TURN LEFT INTO TAUTE STREET, TURN RIGHT INTO KERK STREET, TURN LEFT INTO WORTREKKER STREET, PROCEED STRAIGHT INTO N2, PROCEED STRAIGHT INTO KERK STREET IN PIET RETIEF, TURN RIGHT INTO BRAND STREET TURN RIGHT INTO MARK STREET TURN RIGHT INTO PIET RETIEF TAXI RANK DROP OFF AND LOAD AND RETURN BACK SAME ROUTE TO SPRINGS MAIN TAXI RANK.
- 7.2.1.1 SPRINGS MAIN TAXI RANK (Origin), Piet Retief (Piet Retief) (Destination) -GPEMM(SLDTA)2126A1(1001OG8201I410124579)FROM SPRINGS MAIN TAXI RANK LOAD,TURN LEFT INTO FIRST STREET,TURN RIGHT INTO FIRST AVENUE,PROCEED STRAIGHT INTO ERMELO ROAD R29,PROCEED

STRAIGHT AND PASS THE FOLLOWING TOWNS: DEVON, LEANDRA, PROCEED STRAIGHT INTO NODA STREET, PROCEED STRAIGHT AND JOIN N17, PROCEED STRAIGHT AND PASS KINROSS, PROCEED STRAIGHT INTO VOORTREKKER STREET, PROCEED STRAIGHT INTO MAIN ROAD, PROCEED STRAIGHT AND JOIN RASOL MALEK, PROCEED STRAIGHT AND PASS TRICHARD WITH VOORTREKKER, PROCEED STRAIGHT INTO VISSER STREET, PROCEED STRAIGHT BACK TO N17, TURN RIGHT INTO EEUFEES STREET IN BETHAL, TURN LEFT INTO CLECO STREET, TURN RIGHT INTO CLECO STREET, TURN RIGHT INTO SCHEEPERS STREET, PROCEED STRAIGHT WITH N17 ERMELO, PROCEED STRAIGHT INTO JOUBERT N STREET, TURN RIGHT INTO SUITER STREET, TURN LEFT INTO WEGDEWOOD STREET, TU PROCEED STRAIGHT INTO KERK STREET IN PIET RETIEF, TURN RIGHT INTO BRAND STREET TURN RIGHT INTO MARK STREET TURN RIGHT INTO PIET RETIEF TAXI RANK DROP OFF AND LOAD AND RETURN BACK SAME ROUTE TO SPRINGS MAIN TAXI RANK.

- 7.2.1.1 SPRINGS MAIN TAXI RANK (Origin), Secunda Taxi Rank(Secunda) (Destination) -GPCOJ(SLDTA)2103(1001OG8000RL10124939)FROM SPRINGS MAIN TAXI RANK LOAD, TURN LEFT INTO FIRST STREET, TURN RIGHT INTO FIRST AVENUE, PROCEED AND JOIN 3RD STREET, TURN LEFT INTO ERMELO ROAD R29, PROCEED STRAIGHT AND TURN RIGHT INTO ANCHOR ROAD, TURN LEFT INTO N17, PROCEED STRAIGHT AND TURN RIGHT INTO STANDERTON ROAD R50, PROCEED STRAIGHT AND TURN LEFT INTO KINROSS MINE ROAD, TURN RIGHT INTO STANDERTON ROAD R546, PROCEED STRAIGHT AND RIGHT INTO EMBHALENHLE TAXI RANK DROP OFF AND LOAD AND RETURN BACK SAME ROUTE TO SPRINGS MAIN TAXI RANK.
- 7.2.1.1 SPRINGS MAIN TAXI RANK (Origin), Secunda Taxi Rank(Secunda) (Destination) -GPCJ(SLDTA)2103.A1(1001OG8000RL10124941)FROM SPRINGS MAIN TAXI RANK LOAD, TURN LEFT INTO FIRST STREET, TURN RIGHT INTO FIRST AVENUE, PROCEED AND JOIN 3RD STREET, TURN L EFT INTO ERMELO ROAD R29, PROCEED STRAIGHT AND PASS DEVON, LESLEY, TURN RIGHT INTO R547 OLD STANDERTON ROAD, TURN LEFT INTO EVANDER R580, TURNLEFT INTO SECUNDA ROAD, TURN RIGHT INTO PAUL KRUGER ROAD, TURN LEFT INTO SECUNDA TAXI RANK DROP OFF AND LOAD AND RETURN BACK SAME ROUTE TO SPRINGS MAIN TAXI RANK.

7.2.1.1 SPRINGS MAIN TAXI RANK (Origin), Ladysmith (Ladysmith/Emnambithi) (Destination) -GPEMM(SLDTA)2118(1001OG2202DH10124949)FROM SPRINGS TAXI RANK LOAD, TURN LEFT INTO FIRST STREET, TURN RIGHT INTO FIRST AVENUE, TURN RIGHT INTO ERMELO ROAD R29, TURN RIGHT INTO WIT ROAD M63, PROCEED STRAIGHT INTO NIGEL R51, PROCEED STRAIGHT AND JOIN HEIDELBURG ROAD R42, TURN LEFT INTO N3 , OFF RAMP INTO BALFOUR R23, PASS GRYLINGSTAD, TURN LEFT INTO NELSON MANDELA DRIVE, PROCEED STRAIGHT AND JOIN VOLKRAST R23, PROCEED STRAIGHT INTO DAN PIENAAR, TURN LEFT INTO JOUBERT STREET, TURN RIGHT INTO LANGSNEK STREET, TURN LEFT INTO VOLKRAST TAXI RANK DROP OFF, TURN LEFT INTO ALLEN STREET, TURN RIGHT INTO KERKLAND STREET, TURN RIGHT INTO VOORTREKKER STREET, PROCEED STRAIGHT INTO NEW CASTLE ROAD N11./ R34, PROCEED STRAIGHT WITH VOORTREKKER STREET INTO NEW CASTLE TAXI RANK DROP OFF, PROCEED STRAIGHT WITH VOORTREKKER STREET, INTO KERKLAND STREET, TURN RIGHT INTO ALLEN STREET, PROCEED STRAIGHT INTO LADYSMITH ROAD N11,TURN LEFT INTO R68 DUNDEE ROAD, PROCEED STRAIGHT INTO KARREL LANDMAN STREET, PROCEED STRAIGHT INTO VICTORIA STREET, PROCEED STRAIGHT INTO DUNDEE MAIN TAXI RANK DROP OFF, TURN RIGHT INTO WILSON STREET, PROCEED STRAIGHT INTO GREYTOWN ROAD R33, PROCEED STRAIGHT INTO POMEROY STREET, TURN LEFT INTO POMEROY TAXI RANK DROP OFF RETURN BACK TO POMEROY ROAD R33, PROCEED STRAIGHT INTO CHIEFS SKRAAL DROP OFF ALONG THE ROUTE, PROCEED STRAIGHT INTO NGIDI STORE DROP OFF, PROCEED STRAIGHT INTO TUGELA FERRY MAIN STREET, TURN

LEFT INTO INKANYEZI CASH & CARRY COMPLEX,INTO TUGELA FERRY TAXI RANK DROP OFF AND LOAD AND RETURN BACK SAME ROUTE TO SPRINGS TAXI RANK.
7.2.1.1 SPRINGS MAIN TAXI RANK (Origin), Leandra/Leslie (Highveld East Rural) (Destination) - GPEMM(SLDTA)2119(10010G8203DS10124951)FROM SPRINGS TAXI RANK LOAD,TURN LEFT INTO FIRST STREET,TURN RIGHT INTO FIRST AVENUE,TURN RIGHT INTO ERMELO ROAD R29,PROCEDD STRAIGHT INTO

STREET, TURN RIGHT INTO FIRST AVENUE, TURN RIGHT INTO ERMELO ROAD R29, PROCEDD STRAIGHT INTO DEVON DROP OFF AND LOAD, TURN RIGHT INTO STANDERTON ROAD, R50, PROCEED STRAIGHT INTO LESLEY, PROCEED STRAIGHT INTO LEBOHANG TAXI RANK DROP OFF AND LOAD AND RETURN BACK SAME ROUTE TO SPRINGS MAIN TAXI RANK.

1) AOGPGP0125205 2) BJ HABILE 6601245477087 6	<ol> <li>24 MADELEY ROAD, STRUBENVALE, SPRINGS, 1559 Springs Long Distance Taxi Association</li> </ol>
<ul><li>4) LGPGP0126893 Amendment of Route</li><li>6)</li></ul>	5) 1 x 15 (Seating) Gazette Number: EKU-AMEND24 (04 Sep 2018)
7.1.) Proposed List of Routes	

7.1.1.) Minibus taxi-type service

7.1.1.1. SPRINGS MAIN TAXI RANK (Origin), Piet Retief (Piet Retief) (Destination) -GPEMM(SLDTA)2126A2(1001OG8201I410172890)FROM SPRINGS MAIN TAXI RANK LOAD, TURN LEFT INTO FIRST STREET, TURN RIGHT INTO FIRST AVENUE, PROCEED STRAIGHT INTO ERMELO ROAD R29, PROCEED STRAIGHT AND PASS THE FOLLOWING TOWNS: DEVON, LEANDRA, PROCEED STRAIGHT INTO NODA

STREET,PROCEED STRAIGHT AND JOIN N17,PROCEED STRAIGHT AND PASS KINROSS,PROCEED STRAIGHT INTO VOORTREKKER STREET,PROCEED STRAIGHT INTO MAIN ROAD,PROCEED STRAIGHT AND JOIN RASOL MALEK,PROCEED STRAIGHT AND PASS TRICHARD WITH VOORTREKKER,PROCEED STRAIGHT INTO VISSER STREET,PROCEED STRAIGHT BACK TO N17,TURN RIGHT INTO EEUFEES STREET IN BETHAL,TURN LEFT INTO CLECO STREET,TURN RIGHT INTO CLECO STREET,TURN RIGHT INTO SCHEEPERS STREET,PROCEED STRAIGHT WITH N17 ERMELO,TURN LEFT INTO OOSTHUIZEN STREET,TURN RIGHT INTO ENNIS STREET,TURN LEFT INTO NAUDE,TURN LEFT INTO NAUDE STREET,TURN RIGHT INTO JOUBERT STREET,TURN LEFT INTO PIET RETIEF ROAD N12,TURN RIGHT INTO INDUSTRIA ROAD,TURN LEFT INTO BORDER STREET,TURN LEFT INTO VOORTREKKER ROAD,PROCEED STRAIGHT INTO PIET RETIEF ROAD N12, PROCEED STRAIGHT INTO KERK STREET, TURN LEFT INTO BRAND STREET,PROCEED STRAIGHT INTO MAHAMBA BORDER POST,PROCEED STRAIGHT AND JOIN MR 9,PROCEED STRAIGHT INTO INHLANGANO HLATHIKHULU ROAD,TURN RIGHT INTO NHLANGANO ROAD MR11,TURN RIGHT INTO NHLANGANO TAXI RANK DROP OFF AND LOAD

RETURN ROUTE: A1 FROM N17 TURN WITS RIFLE DRIVE, TURN RIGHT INTO RUSSEL ROAD, PROCEED AND JOIN LAKE ROAD, PROCEED AND JOIN JOUBERT STREET, PROCEED AND JOIN PRESIDENT STREET, TURN RIGHT INTO GEORGE STREET, LEFT INTO VICTORIA ROAD, TURN RIGHT INTO OOSTHUIZEN ROAD, TURN LEFT INTO RAILWAY STREET, TURN RIGHT INTO GERMISTON TAXI RANK, OFFLOAD ONLY AND RETURN BACK TO SPRINGS TAXI RANK EMPTY. A2 FROM N17 OFFRAMP INTO WEMMER PAN ROAD, TURN LEFT INTO FENNEL ROAD, TURN RIGHT INTO ROSSETENVILLE ROAD, PROCEED AND JOIN VON WILLIGH STREET, TURN LEFT INTO PLAIN AND OFFLOAD AT CORNER PLAIN AND WANDERERS STREET AND RETURN BACK TO SPRINGS EMPTY.

- 7.1.1.2. SPRINGS MAIN TAXI RANK (Origin), Witbank (Witbank) (Destination) -GPEMM(SLDTA)2108(1001OG8203FF10124035)FROM SPRINGS MAIN TAXI RANK LOAD, TURN LEFT INTO FIRST STREET, TURN RIGHT TO FIRST AVENUE, TURN LEFT INTO BOKSBURG ROAD, TURN RIGHT INTO WELGEDAGT ROAD (R555,)TURN RIGHT INTO STOFBERG ROAD, PROCEED STRAIGHT AND PASS THE FOLLOWING TOWNS : PERSIDA, ELOFF, DELMAS, OGIES DROP OFF, BLACKHILL DROP OFF, PROCEED STRAIGHT AND JOIN EADIE STREET, TURN LEFT INTO BURGER STREET, TURN RIGHT INTO ROGER STREET, TURN RIGHT INTO WITBANK TAXI RANK AND RETURN BACK SAME ROUTE TO SPRINGS MAIN TAXI RANK .
- 7.1.1.3. SPRINGS MAIN TAXI RANK (Origin), Witbank (Witbank) (Destination) -GPEMM(SLDTA)2108A1(1001OG8203FF10124036)FROM SPRINGS MAIN TAXI RANK LOAD, TURN LEFT INTO FIRST STREET, TURN RIGHT TO FIRST AVENUE, TURN RIGHT INTO 3RD AVENUE, PROCEED STRAIGHT INTO WELGEDACHT ROAD R555, TURN RIGHT INTO WITBANK ROAD N12, TURN LEFT INTO OGIES/BALMORAL OFF RAMP R545 DROP OFF, TURN RIGHT INTO VULINDLELA TAXI RANK AT PHOLA DROP OFF, RETURN BACK TO WITBANK N12, PROCEED STRAIGHT INTO BLACKHILL ROAD, TURN RIGHT INTO BLACKHILL R555, TURN RIGHT INTO STOFBERG ROAD, PROCEED STRAIGHT AND PASS THE FOLLOWING TOWNS :PERSIDA, ELOFF, DELMAS, OGIES DROP OFF, BLACKHILL DROP OFF, PROCEED STRAIGHT AND JOIN EADIE STREET, TURN LEFT INTO BURGER STREET, TURN RIGHT INTO ROGER STREET, TURN RIGHT INTO WITBANK TAXI RANK AND RETURN BACK SAME ROUTE TO SPRINGS MAIN TAXI RANK .
- 7.1.1.4. SPRINGS MAIN TAXI RANK (Origin), Bushbuckridge (Bushbuckridge Rural) (Destination) -GPEMM(SLDTA)2109(1001OG820AMP10124037)FROM SPRINGS MAIN TAXI RANK LOAD,TURN LEFT INTO FIRST STREET,TURN RIGHT TO FIRST AVENUE,TURN LEFT INTO BOKSBURG ROAD,TURN RIGHT INTO WELGEDAGT ROAD (R555,)TURN RIGHT INTO WITBANK N12,PROCEED AND PASS MIDDELBURG TOLL PLAZA,PROCEED STRAIGHT INTO BELFAST,MACHADODORP PLAZA N4,TURN LEFT INTO HARDEKOOL STREET,PROCEED STRAIGHT AND JOIN OLD PRETRORIA ROAD,TURN LEFT INTO DAN PIENAAR ROAD R40,PROCEED STRAIGHT TO WHITE RIVER ROAD,PROCEED STRAIGHT AND JOIN KRUGER PARK ROAD,TURN LEFT INTO KLEINHANS STREET,TURN RIGHT INTO HAZYVIEW ROAD R538,PROCEED STRAIGHT INTO WHITE RIVER ENT. MAIN ROAD,PROCEED STRAIGHT INTO BOKSBOKRAND R40,TURN LEFT INTO BUSHBUCKRIDGE TAXI RANK DROP OFF AND LOAD AND RETURN BACK SAME TO SPRINGS MAIN TAXI RANK.
- 7.1.1.5. SPRINGS MAIN TAXI RANK (Origin), Delmas (Delmas) (Destination) -GPEMM(SLDTA)2111(1001OG8205RT10124040)FROM SPRINGS TAXI RANK LOAD, TURN LEFT INTO FIRST STREET, TURN RIGHT INTO FIRST AVENUE, TURN LEFT INTO BOKSBURG ROAD, AND TURN RIGHT INTO WELGEDACHT R555, TURN RIGHT INTO STOFBERG ROAD, PROCEED STRAIGHT AND JOIN WITBANK ROAD, PROCEED STRAIGHT INTO PERSIDA DROP OFF AND LOAD, PROCEED STRAIGHT INTO SANDRA DROP OFF AND LOAD, PROCED STRAIGHT INTO ELOFF DROP OFF AND LOAD, PROCEED STRAIGHT INTO DELMAS, PROCEED STRAIGHT INTO SAREL CILLIERS STREET DROP OFF AND LOAD ALONG THE ROUTE, INTO DELMAS TAXI RANK DROP OFF AND LOAD AND RETURN BACK SAME ROUTE TO SPRINGS MAIN TAXI RANK.
- 7.1.1.6. SPRINGS MAIN TAXI RANK (Origin), Pongola Taxi Rank (Destination) -GPEMM(SLDTA)2112(1001OG20019F10124042)FROM SPRINGS MAIN TAXI RANK LOAD,TURN LEFT INTO FIRST STREET,TURN RIGHT INTO FIRST AVENUE,PROCEED STRAIGHT INTO ERMELO ROAD R29,PROCEED

STRAIGHT AND PASS THE FOLLOWING TOWNS: DEVON, LEANDRA, PROCEED STRAIGHT INTO NODA STREET, PROCEED STRAIGHT AND JOIN N17, PROCEED STRAIGHT AND PASS KINROSS, PROCEED STRAIGHT INTO VOORTREKKER STREET, PROCEED STRAIGHT INTO MAIN ROAD, PROCEED STRAIGHT AND JOIN RASOL MALEK, PROCEED STRAIGHT AND PASS TRICHARD WITH VOORTREKKER, PROCEED STRAIGHT INTO VISSER STREET, PROCEED STRAIGHT BACK TO N17, TURN RIGHT INTO EEUFEES STREET IN BETHAL, TURN LEFT INTO CLECO STREET, TURN RIGHT INTO CLECO STREET, TURN RIGHT INTO SCHEEPERS STREET, PROCEED STRAIGHT WITH N17 ERMELO, PROCEED STRAIGHT INTO N2, TURN RIGHT INTO INDUSTRIA ROAD, TURN LEFT INTO BORDER STREET, TURN LEFT INTO VOORTREKKER ROAD, PROCEED STRAIGHT AND JOIN N2 PONGOLA ROAD, TURN LEFT INTO NAUDE STREET, TURN LEFT INTO PONGOLA TAXI RANK DROP OFF AND LOAD AND RETURN SAME ROUTE TO SPRINGS MAIN TAXI RANK.

- 7.1.1.7. SPRINGS MAIN TAXI RANK (Origin), Burgersfort Taxi Rank (Destination) -GPEMM(SLDTA)2113(1001OG5000ZA10124043)FROM SPRINGS TAXI RANK LOAD,TURN LEFT INTO FIRST STREET,TURN RIGHT INTO FIRST AVENUE,TURN LEFT INTO BOKSBURG ROAD, AND TURN RIGHT INTO WELGEDACHT R555, TURN RIGHT INTO STOFBERG ROAD,PROCEED STRAIGHT AND JOIN WITBANK ROAD,PROCEED STRAIGHT INTO PERSIDA DROP OFF AND LOAD,PROCEED STRAIGHT INTO SANDRA,PROCEED STRAIGHT INTO GELUK ROAD,PROCEED STRAIGHT INTO BAPSFONTEIN ROAD/PRETORIA ROAD R50,TURN RIGHT INTO WITBANK N12,PROCEED STRAIGHT AND TURN LEFT INTO VAN DYKSDRIFT/ MIDDELBERG R575,TURN RIGHT INTO CHURCH STREET,PROCEED STRAIGHT AND TURN RIGHT INTO VAN RIEBEECK STREET, TURN LEFT INTO MEYER STREET,PROCEED STRAIGHT AND JOIN STOFBERG R555,PROCEED STRAIGHT AND PASS BLINK WATER,TURN RIGHT INTO ROSENEKAL DROP OFF,PROCEED STRAIGHT INTO STEEL POORT DROP OFF,TURN RIGHT INTO DIRKWINTERBATCH ROAD R555/37,TURN LEFT NTO LIONVILLE ROAD,TURN RIGHT INTO BURGERSFORTH TAXI RANK DROP OFF AND LOAD AND RETURN BACK SAME ROUTE TO SPRINGS TAXI RANK.
- 7.1.1.8. SPRINGS MAIN TAXI RANK (Origin), Jane Furse Taxi rank(Ngwaritsi) (Destination) -GPEMM(SLDTA)2114(1001OG5000ZM10124044)FROM SPRINGS TAXI RANK LOAD,TURN LEFT INTO FIRST STREET,TURN RIGHT INTO FIRST AVENUE,TURN LEFT INTO BOKSBURG ROAD, AND TURN RIGHT INTO WELGEDACHT R555, TURN RIGHT INTO STOFBERG ROAD,PROCEED STRAIGHT AND JOIN WITBANK ROAD N12,OFF RAMP,AND TURN LEFT INTO BRONKHORSTPRUIT ROAD R42,TURN RIGHT INTO GROBLERSDAL ROAD R25,PROCEED STRAIGHT INTO THE FOLLOWING TOWNS: VERINA DROP OFF,PROCEED STRAIGHT INTO DENNILTON DROP OFF,TURN RIGHT INTO GLOBLERSDAL ROAD R33,PROCEED STRAIGHT INTO GLOBLERSDAL TAXI RANK DROP OFF AND LOAD,PROCEED STRAIGHT INTO MOTETEMA ROAD D1547,PROCEED STRAIGHT INTO TAFELKOP DROP OFF,ELUCAU DROP OFF AND LOAD,SEPHAKU MONSTERLOOS DROP OFF AND LOAD,VLEISCHBOOM DROP OFF AND LOAD,NEBO DROP OFF AND LOAD ,POKWANE DROP OFF ANDNLOAD,GLENCOWIE,PROCEED STRAIGHT AND TURN RIGHT INTO LEBOWAKGOMO ROAD, INTO JANE FURSE TAXI RANK DROP OFF AND LOAD AND RETURN BACK SAME ROUTE TO SPRINGS TAXI RANK.
- 7.1.1.9. SPRINGS MAIN TAXI RANK (Origin), Pietersburg Central (Pietersburg) (Destination) -GPEMM(SLDTA)2115(10010G52090G10124045)FROM SPRINGS TAXI RANK LOAD,TURN LEFT INTO FIRST STREET,TURN RIGHT INTO FIRST AVENUE,TURN LEFT INTO BOKSBURG ROAD,PROCEED STRAIGHT INTO FOURTH AVENUE,TURN RIGHT INTO PAUL KRUGER ROA,PROCEED STRAIGHT INTO PETIT R51 BAPSFONTEIN ROAD R25,PROCEED STRAIGHT INTO BRONKHORSTPRUIT,TURN LEFT INTO IKANDUSTRIA /CULLINAN ROAD R513/R568,PROCEED STRAIGHT AND JOIN LIBANGENI ROAD,TURN RIGHT INTO SIYABUSWA/MARBLEHALL R573,TURN LEFT INTO ROADTAN ROAD N11,TURN RIGHT INTO IMMERPAN ZEBEDIELA ROAD DROP OFF ALONG THE ROUTE,PROCEED STRAIGHT INTO LEBOWAKGOMO ROAD DROP OFF ALONG THE ROUTE,TURN RIGHT INTO POLOKWANE ROAD R101,PROCEED STRAIGHT AND JOIN N1,PROCEED STRAIGHT INTO SMUTS STREET,PROCEED STRAIGHT INTO GROBLER STREET,TURN LEFT INTO DAHL STREET,TURN RIGHT INTO PRIME SUPERMARKET TAXI RANK DROP OFF AND LOAD AND RETURN BACK SAME ROUTE TO SPRINGS MAIN TAXI RANK.
- 7.1.1.1 SPRINGS MAIN TAXI RANK (Origin), Pietersburg Central (Pietersburg) (Destination) -GPEMM(SLDTA)2115A1(1001OG52090G10124047)FROM SPRINGS TAXI RANK LOAD, TURN LEFT INTO FIRST STREET, TURN RIGHT INTO FIRST AVENUE, TURN LEFT INTO BOKSBURG ROAD, PROCEED STRAIGHT INTO FOURTH AVENUE, TURN RIGHT INTO PAUL KRUGER ROA, PROCEED STRAIGHT INTO PETIT R51, TURN LEFT INTO SPRINGS ROAD, TURN RIGHT INTO PRETORIA ROAD M44, TURN LEFT INTO BIRCH STREET M32, PROCEED STRAIGHT AND JOIN ELM ROAD, PROCEED AND JOIN THIRD AVENUE BRADEL, TURN RIGHT INTO HIGHT ROAD, M57/23, TURN RIGHT INTO PRETORIA ROAD R21, PROCEED STRAIGHT AND JOIN DANI JOUBERT N1, PROCEED INTO PHUMLANI PLAZA, PROCEED STRAIGHT INTO CAROUSEL PLAZA, PROPCEED STRAIGHT INTO KRANSKOP NYL PLAZA, PROCEED STRAIGHT INTO SMUTS STREET, PROCEED STRAIGHT INTO GROBLER STREET, TURN LEFT INTO DAHL STREET, TURN RIGHT INTO PRIME SUPERMARKET TAXI RANK DROP OFF AND LOAD AND RETURN BACK SAME ROUTE TO SPRINGS MAIN TAXI RANK.

## 7.1.1.1 SPRINGS MAIN TAXI RANK (Origin), Kwamhlanga (Kwamahlanga) (Destination) -

GPEMM(SLDTA)2117(10010G8201D610124180)FROM SPRINGS TAXI RANK LOAD, TURN LEFT INTO FIRST STREET, TURN RIGHT INTO FIRST AVENUE, TURN LEFT INTO BOKSBURG ROAD, AND TURN RIGHT INTO WELGEDACHT R555, TURN RIGHT INTO STOFBERG ROAD, PROCEED STRAIGHT AND JOIN WITBANK ROAD, PROCEED STRAIGHT INTO PERSIDA DROP OFF AND LOAD, PROCEED STRAIGHT INTO SANDRA DROP OFF AND LOAD, PROCED STRAIGHT INTO ELOFF DROP OFF AND LOAD, PROCEED STRAIGHT INTO DELMAS, PROCEED STRAIGHT INTO SAREL CILLIERS STREET, TURN LEFT INTO VAN DER WALT STREET, PROPCEED STRAIGHT AND JOIN BRONKHORSTPRUIT ROAD R42, TURN RIGHT INTO BRONKHORSTPRUIT ROAD R25, TURN LEFT NTO DE LAEY STREET, TURN RIGHT INTO LANHAM STREET, TURN RIGHT INTO BRONKHORSTPRUIT TAXI RANK DROP OFF, PROCEED STRAIGHT INTO EKANDUSTRIA /CULLINAN ROAD R568/R513, TURN RIGHT INTO LIBANGENI R568, PROCEED INTO EKNGAL DROP OFF, PROCEED STRAIGHT INTO KWA MHLANGA TAXI RANK DROP OFF AND LOAD AND RETURN BACK SAME ROUTE TO SPRINGS TAXI RANK.

- 7.1.1.1 SPRINGS MAIN TAXI RANK (Origin), Marble Hall (Marblehall) (Destination) -GPEMM(SLDTA)2121(10010G5201N610124275)FROM SPRINGS TAXI RANK LOAD, TURN LEFT INTO FIRST STREET, TURN RIGHT INTO FIRST AVENUE, TURN LEFT INTO BOKSBURG ROAD, AND TURN RIGHT INTO WELGEDACHT R555, TURN RIGHT INTO STOFBERG ROAD, PROCEED STRAIGHT AND JOIN WITBANK ROAD N12, OFF RAMP, AND TURN LEFT INTO BRONKHORSTPRUIT ROAD R42, TURN RIGHT INTO GROBLERSDAL ROAD R25, PROCEED STRAIGHT INTO THE FOLLOWING TOWNS: VERINA DROP OFF, PROCEED STRAIGHT INTO DENNILTON DROP OFF, TURN LEFT INTO MARBLE HALL R33, AT T-JUNCTION PROCEED STRAIGHT AND TURN RIGHT INTO MARBLE HALL TAXI RANK DROP OFF AND LOAD AND RETURNBACK SAME ROUTE TO SPRINGS MAIN TAXI RANK.
- 7.1.1.1 SPRINGS MAIN TAXI RANK (Origin), Nelspruit (Nelspruit) (Destination) -GPEMM(SLDTA)2124(1001OG8207RO10124575)FROM SPRINGS MAIN TAXI RANK LOAD, TURN LEFT INTO FIRST STREET, TURN RIGHT TO FIRST AVENUE, TURN LEFT INTO BOKSBURG ROAD, TURN RIGHT INTO WELGEDAGT ROAD (R555,)TURN RIGHT INTO WITBANK N12,PROCEED AND PASS MIDDELBURG TOLL PLAZA,PROCEED STRAIGHT INTO BELFAST,MACHADODORP PLAZA N4,TURN LEFT INTO HARDEKOOL STREET,PROCEED STRAIGHT AND JOIN OLD PRETORIA ROAD,PROCEED STRAIGHT AND JOIN ANDREW STREET INTO NELSPRUIT TAXI RANK DROP OFF AND LOAD AND RETURN BACK SAME ROUTE TO SPRINGS MAIN TAXI RANK.
- 7.1.1.1 SPRINGS MAIN TAXI RANK (Origin), Ermelo (Ermelo) (Destination) -GPEMM(SLDTA)2125(10010G82026010124576)FROM SPRINGS MAIN TAXI RANK LOAD, TURN LEFT INTO FIRST STREET, TURN RIGHT INTO FIRST AVENUE, PROCEED STRAIGHT INTO ERMELO ROAD R29, PROCEED STRAIGHT AND PASS THE FOLLOWING TOWNS: DEVON, LEANDRA, PROCEED STRAIGHT INTO NODA STREET, PROCEED STRAIGHT AND JOIN N17, PROCEED STRAIGHT AND PASS KINROSS, PROCEED STRAIGHT INTO VOORTREKKER STREET, PROCEED STRAIGHT INTO MAIN ROAD, PROCEED STRAIGHT AND JOIN RASOL MALEK, PROCEED STRAIGHT AND PASS TRICHARD WITH VOORTREKKER, PROCEED STRAIGHT INTO VISSER STREET, PROCEED STRAIGHT BACK TO N17, TURN RIGHT INTO EEUFEES STREET IN BETHAL, TURN LEFT INTO CLECO STREET, TURN RIGHT INTO CLECO STREET, TURN RIGHT INTO SCHEEPERS STREET, PROCEED STRAIGHT WITH N17 ERMELO, TURN LEFT INTO OOSTHUIZEN STREET, TURN RIGHT INTO ENNIS STREET INTO ERMELO TAXI RANK DROP OFF AND LOAD AND RETURN BACK SAME ROUTE TO SPRINGS MAIN TAXI RANK.
- 7.1.1.1 SPRINGS MAIN TAXI RANK (Origin), Piet Retief (Piet Retief) (Destination) -GPEMM(SLDTA)2126(10010G8201I410124577)FROM SPRINGS MAIN TAXI RANK LOAD, TURN LEFT INTO FIRST STREET, TURN RIGHT INTO FIRST AVENUE, PROCEED STRAIGHT INTO ERMELO ROAD R29, PROCEED STRAIGHT AND PASS THE FOLLOWING TOWNS: DEVON, LEANDRA, PROCEED STRAIGHT INTO NODA STREET, PROCEED STRAIGHT AND JOIN N17, PROCEED STRAIGHT AND PASS KINROSS, PROCEED STRAIGHT INTO VOORTREKKER STREET, PROCEED STRAIGHT INTO MAIN ROAD, PROCEED STRAIGHT AND JOIN RASOL MALEK, PROCEED STRAIGHT AND PASS TRICHARD WITH VOORTREKKER, PROCEED STRAIGHT INTO VISSER STREET, PROCEED STRAIGHT BACK TO N17, TURN RIGHT INTO EEUFEES STREET IN BETHAL, TURN LEFT INTO CLECO STREET, TURN RIGHT INTO CLECO STREET, TURN RIGHT INTO SCHEEPERS STREET, PROCEED STRAIGHT WITH N17 ERMELO, PROCEED STRAIGHT INTO JOUBERT STREET, TURN RIGHT INTO MURRAY STREET, TURN LEFT INTO TAUTE STREET, TURN RIGHT INTO KERK STREET, TURN LEFT INTO MURRAY STREET, PROCEED STRAIGHT INTO N2, PROCEED STRAIGHT INTO KERK STREET IN PIET RETIEF, TURN RIGHT INTO BRAND STREET TURN RIGHT INTO MARK STREET TURN RIGHT INTO PIET RETIEF TAXI RANK DROP OFF AND LOAD AND RETURN BACK SAME ROUTE TO SPRINGS MAIN TAXI RANK.
- 7.1.1.1 SPRINGS MAIN TAXI RANK (Origin), Piet Retief (Piet Retief) (Destination) -GPEMM(SLDTA)2126A1(1001OG8201I410124579)FROM SPRINGS MAIN TAXI RANK LOAD, TURN LEFT INTO FIRST STREET, TURN RIGHT INTO FIRST AVENUE, PROCEED STRAIGHT INTO ERMELO ROAD R29, PROCEED STRAIGHT AND PASS THE FOLLOWING TOWNS: DEVON, LEANDRA, PROCEED STRAIGHT INTO NODA STREET, PROCEED STRAIGHT AND JOIN N17, PROCEED STRAIGHT AND PASS KINROSS, PROCEED STRAIGHT INTO VOORTREKKER STREET, PROCEED STRAIGHT INTO MAIN ROAD, PROCEED STRAIGHT AND JOIN RASOL MALEK, PROCEED STRAIGHT AND PASS TRICHARD WITH VOORTREKKER, PROCEED STRAIGHT INTO VISSER STREET, PROCEED STRAIGHT BACK TO N17, TURN RIGHT INTO EEUFEES STREET IN BETHAL, TURN LEFT INTO

CLECO STREET, TURN RIGHT INTO CLECO STREET, TURN RIGHT INTO SCHEEPERS STREET, PROCEED STRAIGHT WITH N17 ERMELO, PROCEED STRAIGHT INTO JOUBERT N STREET, TURN RIGHT INTO SLUITER STREET, TURN LEFT INTO WEGDEWOOD STREET, TU PROCEED STRAIGHT INTO KERK STREET IN PIET RETIEF, TURN RIGHT INTO BRAND STREET TURN RIGHT INTO MARK STREET TURN RIGHT INTO PIET RETIEF TAXI RANK DROP OFF AND LOAD AND RETURN BACK SAME ROUTE TO SPRINGS MAIN TAXI RANK.

- 7.1.1.1 SPRINGS MAIN TAXI RANK (Origin), Secunda Taxi Rank(Secunda) (Destination) -GPCOJ(SLDTA)2103(1001OG8000RL10124939)FROM SPRINGS MAIN TAXI RANK LOAD, TURN LEFT INTO FIRST STREET, TURN RIGHT INTO FIRST AVENUE, PROCEED AND JOIN 3RD STREET, TURN LEFT INTO ERMELO ROAD R29, PROCEED STRAIGHT AND TURN RIGHT INTO ANCHOR ROAD, TURN LEFT INTO N17, PROCEED STRAIGHT AND TURN RIGHT INTO STANDERTON ROAD R50, PROCEED STRAIGHT AND TURN LEFT INTO KINROSS MINE ROAD, TURN RIGHT INTO STANDERTON ROAD R546, PROCEED STRAIGHT AND RIGHT INTO EMBHALENHLE TAXI RANK DROP OFF AND LOAD AND RETURN BACK SAME ROUTE TO SPRINGS MAIN TAXI RANK.
- 7.1.1.1 SPRINGS MAIN TAXI RANK (Origin), Secunda Taxi Rank(Secunda) (Destination) -GPCJ(SLDTA)2103.A1(1001OG8000RL10124941)FROM SPRINGS MAIN TAXI RANK LOAD, TURN LEFT INTO FIRST STREET, TURN RIGHT INTO FIRST AVENUE, PROCEED AND JOIN 3RD STREET, TURN L EFT INTO ERMELO ROAD R29, PROCEED STRAIGHT AND PASS DEVON, LESLEY, TURN RIGHT INTO R547 OLD STANDERTON ROAD, TURN LEFT INTO EVANDER R580, TURNLEFT INTO SECUNDA ROAD, TURN RIGHT INTO PAUL KRUGER ROAD, TURN LEFT INTO SECUNDA TAXI RANK DROP OFF AND LOAD AND RETURN BACK SAME ROUTE TO SPRINGS MAIN TAXI RANK.
- 7.1.1.1 SPRINGS MAIN TAXI RANK (Origin), Ladysmith (Ladysmith/Emnambithi) (Destination) -GPEMM(SLDTA)2118(10010G2202DH10124949)FROM SPRINGS TAXI RANK LOAD, TURN LEFT INTO FIRST STREET, TURN RIGHT INTO FIRST AVENUE, TURN RIGHT INTO ERMELO ROAD R29, TURN RIGHT INTO WIT ROAD M63, PROCEED STRAIGHT INTO NIGEL R51, PROCEED STRAIGHT AND JOIN HEIDELBURG ROAD R42, TURN LEFT INTO N3, OFF RAMP INTO BALFOUR R23, PASS GRYLINGSTAD, TURN LEFT INTO NELSON MANDELA DRIVE, PROCEED STRAIGHT AND JOIN VOLKRAST R23, PROCEED STRAIGHT INTO DAN PIENAAR, TURN LEFT INTO JOUBERT STREET, TURN RIGHT INTO LANGSNEK STREET, TURN LEFT INTO VOLKRAST TAXI RANK DROP OFF, TURN LEFT INTO ALLEN STREET, TURN RIGHT INTO KERKLAND STREET, TURN RIGHT INTO VOORTREKKER STREET, PROCEED STRAIGHT INTO NEW CASTLE ROAD N11./ R34, PROCEED STRAIGHT WITH VOORTREKKER STREET INTO NEW CASTLE TAXI RANK DROP OFF, PROCEED STRAIGHT WITH VOORTREKKER STREET, INTO NEW CASTLE TAXI RANK DROP OFF, PROCEED STRAIGHT WITH VOORTREKKER STREET, INTO KERKLAND STREET, TURN RIGHT INTO ALLEN STREET, PROCEED STRAIGHT INTO LADYSMITH DOAD N111 TURN LEFT INTO LADYSMITH

ROAD N11,TURN LEFT INTO R68 DUNDEE ROAD,PROCEED STRAIGHT INTO KARREL LANDMAN STREET,PROCEED STRAIGHT INTO VICTORIA STREET, PROCEED STRAIGHT INTO DUNDEE MAIN TAXI RANK DROP OFF,TURN RIGHT INTO WILSON STREET,PROCEED STRAIGHT INTO GREYTOWN ROAD R33,PROCEED STRAIGHT INTO POMEROY STREET, TURN LEFT INTO POMEROY TAXI RANK DROP OFF,RETURN BACK TO POMEROY ROAD R33,PROCEED STRAIGHT INTO CHIEFS SKRAAL DROP OFF ALONG THE ROUTE,PROCEED STRAIGHT INTO NGIDI STORE DROP OFF, PROCEED STRAIGHT INTO TUGELA FERRY MAIN STREET,TURN LEFT INTO INKANYEZI CASH & CARRY COMPLEX,INTO TUGELA FERRY TAXI RANK DROP OFF AND LOAD AND RETURN BACK SAME ROUTE TO SPRINGS TAXI RANK.

- 7.1.1.2 SPRINGS MAIN TAXI RANK (Origin), Leandra/Leslie (Highveld East Rural) (Destination) -GPEMM(SLDTA)2119(1001OG8203DS10124951)FROM SPRINGS TAXI RANK LOAD,TURN LEFT INTO FIRST STREET,TURN RIGHT INTO FIRST AVENUE,TURN RIGHT INTO ERMELO ROAD R29,PROCEDD STRAIGHT INTO DEVON DROP OFF AND LOAD, TURN RIGHT INTO STANDERTON ROAD,R50,PROCEED STRAIGHT INTO LESLEY ,PROCEED STRAIGHT INTO LEBOHANG TAXI RANK DROP OFF AND LOAD AND RETURN BACK SAME ROUTE TO SPRINGS MAIN TAXI RANK.
- 7.1.1.2 SPRINGS MAIN TAXI RANK (Origin), Umtata Main Rank (Destination) -GPEMM(SLDTA)2203A2(1001OG30014B10170454)FROM SPRINGS MAIN TAXI RANK LOAD, TURN RIGHT INTO FIRST STREET, TURN RIGHT INTO MAIN REEF ROAD, TURN LEFT INTO PLANTATION ROAD, TURN RIGHT INTO WEST ROAD TURN LEFT INTO THEMA ROAD TURN RIGHT INTO JOB MASEKO ROAD TURN LEF INTO 12TH ROAD.PROCEED STRAIGHT AND TURN RIGHT INTO GELUKSDAL ROAD.TURN LEFT INTO HEIDELBURG ROAD PROCEED STRAIGHT WITH N1, PASS KROONSTAD, VENTERSBURG, PARYS, PROCEED STRAIGHT INTO WYNBURG, PROCEED STRAIGHT INTO BLOEMFONTEIN TURN LEFT INTO N6, PROCEED STRAIGHT INTO RIEDERSBURG , PASS SMITHFIELD DROP OFF, ROUXVILLE DROP OFF, PROCEED STRAIGHT INTO ALIWAL NORTH DROP OFF, PROCEED STRAIGHT INTO JAMES TOWN DROP OFF, PROCEED STRAIGHT INTO QUEENSTOWN DROP OFF, PROCEED STRAIGHT AND TURN RIGHT INTO R61 COFIMVABA DROP OFF PROCEED STRAIGHT AND TURN RIGHT INTO TSOMO, PROCEED STRAIGHT INTO NQAMAKHWE DROP OFF ,PROCEED STRAIGHT INTO BUTTERWORTH, PROCEED STRAIGHT AND TURN LEFT INTO IDUTYWA, PROCEED STRAIGHT AND JOIN NELSON MANDELA DRIVE, LEFT INTO YORK ROAD, INTO UMTATA EAGLES STREET TEMPORARY ALLOCATED TAXI RANK DROP OFF AND LOAD RETURN ROUTE: LOAD AT IDUTYWA, BUTTERWORTH, COFIMVABA AND RETURN BACK SAME ROUTE TO SPRINGS MAIN TAXI RANK.
- 7.1.1.2 SPRINGS MAIN TAXI RANK (Origin), Kwaggafontein (Thembisile Rural) (Destination) -GPEMM(STA)(SLDTA)2201(1001OG8200UG10170458)FROM SPRINGS MAIN TAXI RANK LOAD, TURN LEFT INTO

FIRST STREET, TURN RIGHT TO FIRST AVENUE, TURN LEFT INTO SECOND STREET, TURN RIGHT WELGEDAGT ROAD (R555,)TURN RIGHT INTO N12 WITBANK, PROCEED STRAIGHT AND OFFRAMP INTO R25, BRONKHORSTPRUIT ROAD, DROP OFF ALONG THE ROUTE, PROCEED STRAIGHT AND TURN RIGHT INTO BAPSFONTEIN ROAD R25, PROCEED STRAIGHT AND TURN LEFT INTO CULLINAN ROAD, TURN RIGHT INTO ENKANDASTRIA ROAD R513, DROP OFF AT FOURWAY STOP AND ALONG THE ROUTE, PROCEED STRAIGHT INTO FOURWAY STOP DROP OFF, TURN RIGHT INTO MOLOTO ROAD DROP OFF, PROCEED STRAIGHT INTO KWAGAFONTEIN, TURN RIGHT INTO KWAGGA C, INTO KWAGAFONTEIN PLAZA TAXI RANK DROP OFF AND LOAD.

RETURN ROUTE: FROM RETURN BACK SAME ROUTE UNTIL WELGEDACHT ROAD, TURN LEFT INTO 3RD STREET, TURN RIGHT INTO FIRST AVENUE, TURN LEFT INTO FIRST STREET, INTO SPRINGS MAIN TAXI RANK.

7.1.1.2 SPRINGS MAIN TAXI RANK (Origin), Kwaggafontein (Thembisile Rural) (Destination) - GPEMM(STA) (SLDTA) 2201A1(1001OG8200UG10170460)FROM SPRINGS MAIN TAXI RANK LOAD, TURN LEFT INTO FIRST STREET, TURN RIGHT TO FIRST AVENUE, TURN LEFT INTO FOURTH AVENUE, TURN RIGHT INTO PAUL KRUGER ROAD, PROCEED STRAIGHT AND JOIN PETITE ROAD R51, PROCEED STRAIGHT INTO BAPSFONTEIN R25, PROCEED STRAIGHT INTO BRONKHORSTSPRUIT, TURN LEFT INTO ENKANDASTRIA CULLINAN, PROCEED STRAIGHT INTO LIBA NGENI ROAD, TURN RIGHT INTO MOLOTO ROAD DROP OFF, PROCEED STRAIGHT INTO KWAGAFONTEIN, TURN RIGHT INTO KWAGGA C, INTO KWAGAFONTEIN PLAZA TAXI RANK DROP OFF AND LOAD.

RETURN ROUTE: FROM RETURN BACK SAME ROUTE UNTIL FOURTH AVENUE, PROCEED STRAIGHT AND JOIN BOKSBURG STREET, TURN RIGHT INTO 3RD STREET, TURN RIGHT INTO SECOND STREET, TURN RIGHT INTO FIRST STREET INTO SPRINGS MAIN TAXI RANK.

7.1.1.2 SPRINGS MAIN TAXI RANK (Origin), Umtata Main Rank (Destination) - GPEMM(STA) (SLDTA) 2203(1001OG30014B10170461)FROM SPRINGS MAIN TAXI RANK LOAD, TURN RIGHT INTO FIRST STREET, TURN RIGHT INTO MAIN REEF ROAD, TURN LEFT INTO PLANTATION ROAD, TURN RIGHT INTO WEST ROAD, TURN LEFT INTO THEMA ROAD.TURN RIGHT INTO JOB MASEKO ROAD.TURN LEF INTO 12TH ROAD, PROCEED STRAIGHT AND TURN RIGHT INTO GELUKSDAL ROAD, TURN LEFT INTO HEIDELBURG ROAD, TURN LEFT INTO N3, PROCEED STRAIGHT AND OFF RAMP INTO PIETERMARITZBURG, TURN RIGHT INTO ALBERT LUTHULI STREET, PROCEED STRAIGHT AND TURN LEFT INTO CHURCH STREET, PROCEED STRAIGHT AND TURN RIGHT INTO R56, PROCEED STRAIGHT INTO RICHMOND, PROCEED STRAIGHT AND PASS IXOPO, UMZIMKHULU DROP OFF, KOKSTAD DROP OFF, PROCEED STRAIGHT INTO N2, PROCEED STRAIGHT INTO PHAKADE DROP OFF.PROCEED STRAIGHT INTO BIZANA DROP OFF.PROCEED STRAIGHT INTO FLAGSTAFF DROP OFF ALONG THE ROUTE, PROCEED STRAIGHT INTO LUSIKISIKI DROP OFF, PROCEED STRAIGHT INTO MOUNT AYLIFF DROP OFF, PROCEED STRAIGHT AND JOIN N2, PROCEED STRAIGHT INTO MOUNT FRERE DROP OFF, PROCEED STRAIGHT INTO QUMBU DROP OFF ALONG THE ROUTE, PROCEED STRAIGHT AND TURN RIGHT INTO T21, INTO TSOLO TAXI RANK DROP OFF, TURN RIGHT INTO N2, PROCEED STRAIGHT INTO UMTATA, TURN RIGHT INTO MADEIRA STREET, TURN RIGHT INTO ELLIOT STREET, INTO UMTATA EAGLES STREET TEMPORARY ALLOCATED TAXI RANK(UMTATA) DROP OFF AND LOAD.

RETURN ROUTE: LOAD AT BIZANA, FLAGSTAFF, MATATIELE AND RETURN BACK SAME ROUTE TO SPRINGS MAIN TAXI RANK.

- 7.1.1.2 SPRINGS MAIN TAXI RANK (Origin), Umtata NU (King Sabata Dalindyebo Rural) (Destination) GPEMM(STA) (SLDTA) 2203A2(1001OG3202US10170464) FROM SPRINGS MAIN TAXI RANK LOAD, TURN RIGHT INTO FIRST STREET, TURN RIGHT INTO MAIN REEF ROAD, TURN LEFT INTO PLANTATION ROAD, TURN RIGHT INTO WEST ROAD, TURN LEFT INTO THEMA ROAD, TURN RIGHT INTO JOB MASEKO ROAD, TURN LEF INTO 12TH ROAD, PROCEED STRAIGHT AND TURN RIGHT INTO GELUKSDAL ROAD, TURN LEFT INTO HEIDELBURG ROAD PROCEED STRAIGHT WITH N1, PASS KROONSTAD, VENTERSBURG, PARYS, PROCEED STRAIGHT INTO WYNBURG, PROCEED STRAIGHT INTO BLOEMFONTEIN TURN LEFT INTO N6, PROCEED STRAIGHT INTO RIEDERSBURG , PASS SMITHFIELD DROP OFF, ROUXVILLE DROP OFF, PROCEED STRAIGHT INTO ALIWAL NORTH DROP OFF, PROCEED STRAIGHT INTO JAMES TOWN DROP OFF, PROCEED STRAIGHT INTO QUEENSTOWN DROP OFF. PROCEED STRAIGHT AND TURN RIGHT INTO R61 COFIMVABA DROP OFF PROCEED STRAIGHT AND TURN RIGHT INTO TSOMO, PROCEED STRAIGHT INTO NQAMAKHWE DROP OFF ,PROCEED STRAIGHT INTO BUTTERWORTH,PROCEED STRAIGHT AND TURN LEFT INTO IDUTYWA, PROCEED STRAIGHT AND JOIN NELSON MANDELA DRIVE, LEFT INTO YORK ROAD, INTO UMTATA EAGLES STREET TEMPORARY ALLOCATED TAXI RANK DROP OFF AND LOAD RETURN ROUTE: LOAD AT IDUTYWA, BUTTERWORTH, COFIMVABA AND RETURN BACK SAME ROUTE TO SPRINGS MAIN TAXI RANK.
- 7.1.1.2 SPRINGS MAIN TAXI RANK (Origin), Piet Retief (Piet Retief) (Destination) GPEMM(STA) (SLDTA) 2208(1001OG8201I410170465)FROM SPRINGS MAIN TAXI RANK LOAD, TURN LEFT INTO FIRST STREET, TURN RIGHT INTO FIRST AVENUE, PROCEED STRAIGHT INTO ERMELO ROAD R29, PROCEED STRAIGHT AND PASS THE FOLLOWING TOWNS: DEVON, PROCEED STRAIGHT INTO LEANDRA, PROCEED STRAIGHT INTO NAUDE STREET, PROCEED STRAIGHT AND JOIN N17, PROCEED STRAIGHT AND PASS KINROSS, PROCEED STRAIGHT INTO VOORTREKKER STREET, PROCEED STRAIGHT INTO MAIN ROAD, PROCEED STRAIGHT AND JOIN RASOL MALEK, PROCEED STRAIGHT AND PASS TRICHARD WITH VOORTREKKER, PROCEED STRAIGHT INTO VISSER

STREET, PROCEED STRAIGHT BACK TO N17, TURN RIGHT INTO EEUFEES STREET IN BETHAL, TURN LEFT INTO CLECO STREET, TURN LEFT INTO SCHEEPERS STREET, PROCEED STRAIGHT WITH N17 ERMELO, PROCEED AND JOIN LOTHAIR ROAD R33 OFFLOAD, PROCEED TO FERNIE TAXI RANK OFFLOAD, PROCEED TO MAYFLOWER OFFLOAD, PROCEED TO DUNDONALD TAXI RANK OFFLOAD, PROCEED TO ENHLAZATSHE TAXI RANK OFFLOAD AND LOAD, RETURN BACK SAME ROUTE TO SPRINGS MAIN TAXI RANK.

7.1.1.2 SPRINGS MAIN TAXI RANK (Origin), Umtata NU (King Sabata Dalindyebo Rural) (Destination) -GPEMM(STA)2203A1(1001OG3202US10170468)FROM SPRINGS MAIN TAXI RANK LOAD, TURN RIGHT INTO FIRST STREET, TURN RIGHT INTO MAIN REEF ROAD, TURN LEFT INTO PLANTATION ROAD, TURN RIGHT INTO WEST ROAD, TURN LEFT INTO THEMA ROAD, TURN RIGHT INTO JOB MASEKO ROAD, TURN LEF INTO 12TH ROAD, PROCEED STRAIGHT AND TURN RIGHT INTO GELUKSDAL ROAD, TURN LEFT INTO HEIDELBURG ROAD TURN LEFT INTO N3, PROCEED STRAIGHT AND PASS HEIDELBURG VILLIERS WARDEN HARRY SMITH.ESCOURT, MOOI RIVER , HOWICK, OFF RAMP INTO R99, TURN RIGHT INTO BULWER R617 , DROP OFF ,PROCEED STRAIGHT AND JOIN R617, PROCEED STRAIGHT INTO UNDERBERG, DROP OFF, PROCEED STRAIGHT INTO SWARTBERG DROP, PROCEED STRAIGHT INTO CEDARVILLE DROP OFF, PROCEED STRAIGHT INTO MATATIELE DROP OFF, PROCEED STRAIGHT INTO N2, KOKSTAD DROP OFF, PROCEED STRAIGHT INTO N2, PROCEED STRAIGHT INTO PHAKADE R61, DROP OFF, PROCEED STRAIGHT INTO BIZANA DROP OFF, PROCEED STRAIGHT INTO FLAGSTAFF DROP OFF ALONG THE ROUTE, PROCEED STRAIGHT INTO LUSIKISIKI DROP OFF.PROCEED STRAIGHT INTO MOUNT AYLIFF DROP OFF.PROCEED STRAIGHT AND JOIN N2, PROCEED STRAIGHT INTO MOUNT FRERE DROP OFF, PROCEED STRAIGHT INTO QUMBU DROP OFF ALONG THE ROUTE PROCEED STRAIGHT AND TURN RIGHT INTO T21, INTO TSOLO TAXI RANK DROP OFF, TURN RIGHT INTO N2, PROCEED STRAIGHT INTO UMTATA, TURN RIGHT INTO MADEIRA STREET, TURN RIGHT INTO ELLIOT STREET, INTO EAGLES STREET TEMPORARY ALLOCATED TAXI RANK(UMTATA) DROP OFF AND LOAD.

RETURN ROUTE: LOAD AT MATATIELE AND RETURN BACK SAME ROUTE TO SPRINGS MAIN TAXI RANK.

- 7.2.) Current List of Routes
- 7.2.1.) Long distance service
- 7.2.1.1. SPRINGS MAIN TAXI RANK (Origin), Witbank (Witbank) (Destination) -GPEMM(SLDTA)2108(1001OG8203FF10124035)FROM SPRINGS MAIN TAXI RANK LOAD, TURN LEFT INTO FIRST STREET, TURN RIGHT TO FIRST AVENUE, TURN LEFT INTO BOKSBURG ROAD, TURN RIGHT INTO WELGEDAGT ROAD (R555,)TURN RIGHT INTO STOFBERG ROAD, PROCEED STRAIGHT AND PASS THE FOLLOWING TOWNS : PERSIDA, ELOFF, DELMAS, OGIES DROP OFF, BLACKHILL DROP OFF, PROCEED STRAIGHT AND JOIN EADIE STREET, TURN LEFT INTO BURGER STREET, TURN RIGHT INTO ROGER STREET, TURN RIGHT INTO WITBANK TAXI RANK AND RETURN BACK SAME ROUTE TO SPRINGS MAIN TAXI RANK .
- 7.2.1.2. SPRINGS MAIN TAXI RANK (Origin), Witbank (Witbank) (Destination) -GPEMM(SLDTA)2108A1(1001OG8203FF10124036)FROM SPRINGS MAIN TAXI RANK LOAD,TURN LEFT INTO FIRST STREET,TURN RIGHT TO FIRST AVENUE,TURN RIGHT INTO 3RD AVENUE,PROCEED STRAIGHT INTO WELGEDACHT ROAD R555,TURN RIGHT INTO WITBANK ROAD N12,TURN LEFT INTO OGIES/BALMORAL OFF RAMP R545 DROP OFF,TURN RIGHT INTO VULINDLELA TAXI RANK AT PHOLA DROP OFF,RETURN BACK TO WITBANK N12,PROCEED STRAIGHT INTO BLACKHILL ROAD,TURN RIGHT INTO BLACKHILL R555, TURN RIGHT INTO STOFBERG ROAD,PROCEED STRAIGHT AND PASS THE FOLLOWING TOWNS :PERSIDA,ELOFF,DELMAS,OGIES DROP OFF, BLACKHILL DROP OFF ,PROCEED STRAIGHT AND JOIN EADIE STREET,TURN LEFT INTO BURGER STREET,TURN RIGHT INTO ROGER STREET,TURN RIGHT INTO WITBANK TAXI RANK AND RETURN BACK SAME ROUTE TO SPRINGS MAIN TAXI RANK .
- 7.2.1.3. SPRINGS MAIN TAXI RANK (Origin), Bushbuckridge (Bushbuckridge Rural) (Destination) -GPEMM(SLDTA)2109(1001OG820AMP10124037)FROM SPRINGS MAIN TAXI RANK LOAD,TURN LEFT INTO FIRST STREET,TURN RIGHT TO FIRST AVENUE,TURN LEFT INTO BOKSBURG ROAD,TURN RIGHT INTO WELGEDAGT ROAD (R555,)TURN RIGHT INTO WITBANK N12,PROCEED AND PASS MIDDELBURG TOLL PLAZA,PROCEED STRAIGHT INTO BELFAST,MACHADODORP PLAZA N4,TURN LEFT INTO HARDEKOOL STREET,PROCEED STRAIGHT AND JOIN OLD PRETRORIA ROAD,TURN LEFT INTO DAN PIENAAR ROAD R40,PROCEED STRAIGHT TO WHITE RIVER ROAD,PROCEED STRAIGHT AND JOIN KRUGER PARK ROAD,TURN LEFT INTO KLEINHANS STREET,TURN RIGHT INTO HAZYVIEW ROAD R538,PROCEED STRAIGHT INTO WHITE RIVER ENT. MAIN ROAD,PROCEED STRAIGHT INTO BOKSBOKRAND R40,TURN LEFT INTO BUSHBUCKRIDGE TAXI RANK DROP OFF AND LOAD AND RETURN BACK SAME TO SPRINGS MAIN TAXI RANK.
- 7.2.1.4. SPRINGS MAIN TAXI RANK (Origin), Delmas (Delmas) (Destination) -GPEMM(SLDTA)2111(1001OG8205RT10124040)FROM SPRINGS TAXI RANK LOAD,TURN LEFT INTO FIRST STREET,TURN RIGHT INTO FIRST AVENUE,TURN LEFT INTO BOKSBURG ROAD, AND TURN RIGHT INTO

WELGEDACHT R555, TURN RIGHT INTO STOFBERG ROAD, PROCEED STRAIGHT AND JOIN WITBANK ROAD, PROCEED STRAIGHT INTO PERSIDA DROP OFF AND LOAD, PROCEED STRAIGHT INTO SANDRA DROP OFF AND LOAD, PROCED STRAIGHT INTO ELOFF DROP OFF AND LOAD, PROCEED STRAIGHT INTO DELMAS, PROCEED STRAIGHT INTO SAREL CILLIERS STREET DROP OFF AND LOAD ALONG THE ROUTE , INTO DELMAS TAXI RANK DROP OFF AND LOAD AND RETURN BACK SAME ROUTE TO SPRINGS MAIN TAXI RANK.

- 7.2.1.5. SPRINGS MAIN TAXI RANK (Origin), Pongola Taxi Rank (Destination) -GPEMM(SLDTA)2112(1001OG20019F10124042)FROM SPRINGS MAIN TAXI RANK LOAD, TURN LEFT INTO FIRST STREET, TURN RIGHT INTO FIRST AVENUE, PROCEED STRAIGHT INTO ERMELO ROAD R29, PROCEED STRAIGHT AND PASS THE FOLLOWING TOWNS: DEVON, LEANDRA, PROCEED STRAIGHT INTO NODA STREET, PROCEED STRAIGHT AND JOIN N17, PROCEED STRAIGHT AND PASS KINROSS, PROCEED STRAIGHT INTO VOORTREKKER STREET, PROCEED STRAIGHT INTO MAIN ROAD, PROCEED STRAIGHT AND JOIN RASOL MALEK, PROCEED STRAIGHT AND PASS TRICHARD WITH VOORTREKKER, PROCEED STRAIGHT INTO VISSER STREET, PROCEED STRAIGHT BACK TO N17, TURN RIGHT INTO EEUFEES STREET IN BETHAL, TURN LEFT INTO CLECO STREET, TURN RIGHT INTO CLECO STREET, TURN RIGHT INTO SCHEEPERS STREET, PROCEED STRAIGHT WITH N17 ERMELO, PROCEED STRAIGHT INTO N2, TURN RIGHT INTO INDUSTRIA ROAD, TURN LEFT INTO BORDER STREET, TURN LEFT INTO VOORTREKKER ROAD, PROCEED STRAIGHT AND JOIN N2 PONGOLA ROAD, TURN LEFT INTO NAUDE STREET, TURN LEFT INTO PONGOLA TAXI RANK DROP OFF AND LOAD AND RETURN SAME ROUTE TO SPRINGS MAIN TAXI RANK.
- 7.2.1.6. SPRINGS MAIN TAXI RANK (Origin), Burgersfort Taxi Rank (Destination) -GPEMM(SLDTA)2113(1001OG5000ZA10124043)FROM SPRINGS TAXI RANK LOAD, TURN LEFT INTO FIRST STREET, TURN RIGHT INTO FIRST AVENUE, TURN LEFT INTO BOKSBURG ROAD, AND TURN RIGHT INTO WELGEDACHT R555, TURN RIGHT INTO STOFBERG ROAD, PROCEED STRAIGHT AND JOIN WITBANK ROAD, PROCEED STRAIGHT INTO PERSIDA DROP OFF AND LOAD, PROCEED STRAIGHT INTO SANDRA, PROCEED STRAIGHT INTO GELUK ROAD, PROCEED STRAIGHT INTO BAPSFONTEIN ROAD/PRETORIA ROAD R50, TURN RIGHT INTO WITBANK N12, PROCEED STRAIGHT AND TURN LEFT INTO VAN DYKSDRIFT/ MIDDELBERG R575, TURN RIGHT INTO CHURCH STREET N11, PROCEED STRAIGHT AND TURN RIGHT INTO VAN RIEBEECK STREET, TURN LEFT INTO MEYER STREET, PROCEED STRAIGHT AND JOIN STOFBERG R555, PROCEED STRAIGHT AND PASS BLINK WATER, TURN RIGHT INTO ROSENEKAL DROP OFF, PROCEED STRAIGHT INTO STEL POORT DROP OFF, TURN RIGHT INTO DIRKWINTERBATCH ROAD R555/37, TURN LEFT NTO LIONVILLE ROAD, TURN RIGHT INTO BURGERSFORTH TAXI RANK DROP OFF AND LOAD AND RETURN BACK SAME ROUTE TO SPRINGS TAXI RANK.
- 7.2.1.7. SPRINGS MAIN TAXI RANK (Origin), Jane Furse Taxi rank(Ngwaritsi) (Destination) -GPEMM(SLDTA)2114(1001OG5000ZM10124044)FROM SPRINGS TAXI RANK LOAD, TURN LEFT INTO FIRST STREET, TURN RIGHT INTO FIRST AVENUE, TURN LEFT INTO BOKSBURG ROAD, AND TURN RIGHT INTO WELGEDACHT R555, TURN RIGHT INTO STOFBERG ROAD,PROCEED STRAIGHT AND JOIN WITBANK ROAD N12,OFF RAMP,AND TURN LEFT INTO BRONKHORSTPRUIT ROAD R42,TURN RIGHT INTO GROBLERSDAL ROAD R25,PROCEED STRAIGHT INTO THE FOLLOWING TOWNS: VERINA DROP OFF,PROCEED STRAIGHT INTO DENNILTON DROP OFF,TURN RIGHT INTO GLOBLERSDAL ROAD R33,PROCEED STRAIGHT INTO GLOBLERSDAL TAXI RANK DROP OFF AND LOAD,PROCEED STRAIGHT INTO MOTETEMA ROAD D1547,PROCEED STRAIGHT INTO TAFELKOP DROP OFF,ELUCAU DROP OFF AND LOAD,SEPHAKU MONSTERLOOS DROP OFF AND LOAD,VLEISCHBOOM DROP OFF AND LOAD,NEBO DROP OFF AND LOAD ,POKWANE DROP OFF ANDLOAD,GLENCOWIE,PROCEED STRAIGHT AND TURN RIGHT INTO LEBOWAKGOMO ROAD, INTO JANE FURSE TAXI RANK DROP OFF AND LOAD AND RETURN BACK SAME ROUTE TO SPRINGS TAXI RANK.
- 7.2.1.8. SPRINGS MAIN TAXI RANK (Origin), Pietersburg Central (Pietersburg) (Destination) -GPEMM(SLDTA)2115(10010G52090G10124045)FROM SPRINGS TAXI RANK LOAD, TURN LEFT INTO FIRST STREET, TURN RIGHT INTO FIRST AVENUE, TURN LEFT INTO BOKSBURG ROAD, PROCEED STRAIGHT INTO FOURTH AVENUE, TURN RIGHT INTO PAUL KRUGER ROA, PROCEED STRAIGHT INTO PETIT R51 BAPSFONTEIN ROAD R25, PROCEED STRAIGHT INTO BRONKHORSTPRUIT, TURN LEFT INTO IKANDUSTRIA /CULLINAN ROAD R513/R568, PROCEED STRAIGHT AND JOIN LIBANGENI ROAD, TURN RIGHT INTO SIYABUSWA/MARBLEHALL R573, TURN LEFT INTO ROADTAN ROAD N11, TURN RIGHT INTO IMMERPAN ZEBEDIELA ROAD DROP OFF ALONG THE ROUTE, PROCEED STRAIGHT INTO LEBOWAKGOMO ROAD DROP OFF ALONG THE ROUTE, TURN RIGHT INTO POLOKWANE ROAD R101, PROCEED STRAIGHT AND JOIN N1, PROCEED STRAIGHT INTO SMUTS STREET, PROCEED STRAIGHT INTO GROBLER STREET, TURN LEFT INTO DAHL STREET, TURN RIGHT INTO PRIME SUPERMARKET TAXI RANK DROP OFF AND LOAD AND RETURN BACK SAME ROUTE TO SPRINGS MAIN TAXI RANK.
- 7.2.1.9. SPRINGS MAIN TAXI RANK (Origin), Pietersburg Central (Pietersburg) (Destination) -GPEMM(SLDTA)2115A1(1001OG52090G10124047)FROM SPRINGS TAXI RANK LOAD,TURN LEFT INTO FIRST STREET,TURN RIGHT INTO FIRST AVENUE,TURN LEFT INTO BOKSBURG ROAD,PROCEED STRAIGHT INTO FOURTH AVENUE,TURN RIGHT INTO PAUL KRUGER ROA,PROCEED STRAIGHT INTO PETIT R51,TURN LEFT

INTO SPRINGS ROAD, TURN RIGHT INTO PRETORIA ROAD M44, TURN LEFT INTO BIRCH STREEET M32, PROCEED STRAIGHT AND JOIN ELM ROAD, PROCEED AND JOIN THIRD AVENUE BRADEL, TURN RIGHT INTO HIGHT ROAD, M57/23, TURN RIGHT INTO PRETORIA ROAD R21, PROCEED STRAIGHT AND JOIN DANI JOUBERT N1, PROCEED INTO PHUMLANI PLAZA, PROCEED STRAIGHT INTO CAROUSEL PLAZA, PROPCEED STRAIGHT INTO KRANSKOP NYL PLAZA, PROCEED STRAIGHT INTO SMUTS STREET, PROCEED STRAIGHT INTO GROBLER STREET, TURN LEFT INTO DAHL STREET, TURN RIGHT INTO PRIME SUPERMARKET TAXI RANK DROP OFF AND LOAD AND RETURN BACK SAME ROUTE TO SPRINGS MAIN TAXI RANK.

- 7.2.1.1 SPRINGS MAIN TAXI RANK (Origin), Kwamhlanga (Kwamahlanga) (Destination) -GPEMM(SLDTA)2117(1001OG8201D610124180)FROM SPRINGS TAXI RANK LOAD, TURN LEFT INTO FIRST STREET, TURN RIGHT INTO FIRST AVENUE, TURN LEFT INTO BOKSBURG ROAD, AND TURN RIGHT INTO WELGEDACHT R555 ,TURN RIGHT INTO STOFBERG ROAD, PROCEED STRAIGHT AND JOIN WITBANK ROAD, PROCEED STRAIGHT INTO PERSIDA DROP OFF AND LOAD, PROCEED STRAIGHT INTO SANDRA DROP OFF AND LOAD, PROCED STRAIGHT INTO ELOFF DROP OFF AND LOAD, PROCEED STRAIGHT INTO DELMAS, PROCEED STRAIGHT INTO SAREL CILLIERS STREET, TURN LEFT INTO VAN DER WALT STREET, PROPCEED STRAIGHT AND JOIN BRONKHORSTPRUIT ROAD R42, TURN RIGHT INTO BRONKHORSTPRUIT ROAD R25, TURN LEFT NTO DE LAEY STREET, TURN RIGHT INTO EKANDUSTRIA /CULLINAN ROAD R568/R513, TURN RIGHT INTO LIBANGENI R568, PROCEED INTO EKNGAL DROP OFF, PROCEED STRAIGHT INTO KWA MHLANGA TAXI RANK DROP OFF AND LOAD AND RETURN BACK SAME ROUTE TO SPRINGS TAXI RANK.
- 7.2.1.1 SPRINGS MAIN TAXI RANK (Origin), Marble Hall (Marblehall) (Destination) -GPEMM(SLDTA)2121(1001OG5201N610124275)FROM SPRINGS TAXI RANK LOAD, TURN LEFT INTO FIRST STREET, TURN RIGHT INTO FIRST AVENUE, TURN LEFT INTO BOKSBURG ROAD, AND TURN RIGHT INTO WELGEDACHT R555, TURN RIGHT INTO STOFBERG ROAD, PROCEED STRAIGHT AND JOIN WITBANK ROAD N12,OFF RAMP, AND TURN LEFT INTO BRONKHORSTPRUIT ROAD R42, TURN RIGHT INTO GROBLERSDAL ROAD R25, PROCEED STRAIGHT INTO THE FOLLOWING TOWNS: VERINA DROP OFF, PROCEED STRAIGHT INTO DENNILTON DROP OFF, TURN LEFT INTO MARBLE HALL R33, AT T-JUNCTION PROCEED STRAIGHT AND TURN RIGHT INTO MARBLE HALL TAXI RANK DROP OFF AND LOAD AND RETURNBACK SAME ROUTE TO SPRINGS MAIN TAXI RANK.
- 7.2.1.1 SPRINGS MAIN TAXI RANK (Origin), Nelspruit (Nelspruit) (Destination) -GPEMM(SLDTA)2124(1001OG8207RO10124575)FROM SPRINGS MAIN TAXI RANK LOAD, TURN LEFT INTO FIRST STREET, TURN RIGHT TO FIRST AVENUE, TURN LEFT INTO BOKSBURG ROAD, TURN RIGHT INTO WELGEDAGT ROAD (R555,)TURN RIGHT INTO WITBANK N12, PROCEED AND PASS MIDDELBURG TOLL PLAZA, PROCEED STRAIGHT INTO BELFAST, MACHADODORP PLAZA N4, TURN LEFT INTO HARDEKOOL STREET, PROCEED STRAIGHT AND JOIN OLD PRETORIA ROAD, PROCEED STRAIGHT AND JOIN ANDREW STREET INTO NELSPRUIT TAXI RANK DROP OFF AND LOAD AND RETURN BACK SAME ROUTE TO SPRINGS MAIN TAXI RANK.
- 7.2.1.1 SPRINGS MAIN TAXI RANK (Origin), Ermelo (Ermelo) (Destination) -GPEMM(SLDTA)2125(10010G82026010124576)FROM SPRINGS MAIN TAXI RANK LOAD, TURN LEFT INTO FIRST STREET, TURN RIGHT INTO FIRST AVENUE, PROCEED STRAIGHT INTO ERMELO ROAD R29, PROCEED STRAIGHT AND PASS THE FOLLOWING TOWNS: DEVON, LEANDRA, PROCEED STRAIGHT INTO NODA STREET, PROCEED STRAIGHT AND JOIN N17, PROCEED STRAIGHT AND PASS KINROSS, PROCEED STRAIGHT INTO VOORTREKKER STREET, PROCEED STRAIGHT INTO MAIN ROAD, PROCEED STRAIGHT AND JOIN RASOL MALEK, PROCEED STRAIGHT AND PASS TRICHARD WITH VOORTREKKER, PROCEED STRAIGHT INTO VISSER STREET, PROCEED STRAIGHT BACK TO N17, TURN RIGHT INTO EEUFEES STREET IN BETHAL, TURN LEFT INTO CLECO STREET, TURN RIGHT INTO CLECO STREET, TURN RIGHT INTO SCHEEPERS STREET, PROCEED STRAIGHT WITH N17 ERMELO, TURN LEFT INTO OOSTHUIZEN STREET, TURN RIGHT INTO ENNIS STREET INTO ERMELO TAXI RANK DROP OFF AND LOAD AND RETURN BACK SAME ROUTE TO SPRINGS MAIN TAXI RANK.
- 7.2.1.1 SPRINGS MAIN TAXI RANK (Origin), Piet Retief (Piet Retief) (Destination) -GPEMM(SLDTA)2126(1001OG8201I410124577)FROM SPRINGS MAIN TAXI RANK LOAD, TURN LEFT INTO FIRST STREET, TURN RIGHT INTO FIRST AVENUE, PROCEED STRAIGHT INTO ERMELO ROAD R29, PROCEED STRAIGHT AND PASS THE FOLLOWING TOWNS: DEVON, LEANDRA, PROCEED STRAIGHT INTO NODA STREET, PROCEED STRAIGHT AND JOIN N17, PROCEED STRAIGHT AND PASS KINROSS, PROCEED STRAIGHT INTO VOORTREKKER STREET, PROCEED STRAIGHT INTO MAIN ROAD, PROCEED STRAIGHT AND JOIN RASOL MALEK, PROCEED STRAIGHT AND PASS TRICHARD WITH VOORTREKKER, PROCEED STRAIGHT INTO VISSER STREET, PROCEED STRAIGHT BACK TO N17, TURN RIGHT INTO EEUFEES STREET IN BETHAL, TURN LEFT INTO CLECO STREET, TURN RIGHT INTO CLECO STREET, TURN RIGHT INTO SCHEEPERS STREET, PROCEED STRAIGHT WITH N17 ERMELO, PROCEED STRAIGHT INTO JOUBERT STREET, TURN RIGHT INTO MURRAY STREET, TURN LEFT INTO TAUTE STREET, TURN RIGHT INTO KERK STREET, TURN LEFT INTO VOORTREKKER STREET, PROCEED STRAIGHT INTO N2, PROCEED STRAIGHT INTO KERK STREET IN PIET RETIEF, TURN RIGHT INTO BRAND STREET TURN RIGHT INTO MARK STREET TURN RIGHT INTO PIET RETIEF TAXI RANK DROP OFF

AND LOAD AND RETURN BACK SAME ROUTE TO SPRINGS MAIN TAXI RANK.

7.2.1.1 SPRINGS MAIN TAXI RANK (Origin), Piet Retief (Piet Retief) (Destination) -

- GPEMM(SLDTA)2126A1(1001OG8201I410124579)FROM SPRINGS MAIN TAXI RANK LOAD, TURN LEFT INTO FIRST STREET, TURN RIGHT INTO FIRST AVENUE, PROCEED STRAIGHT INTO ERMELO ROAD R29, PROCEED STRAIGHT AND PASS THE FOLLOWING TOWNS: DEVON, LEANDRA, PROCEED STRAIGHT INTO NODA STREET, PROCEED STRAIGHT AND JOIN N17, PROCEED STRAIGHT AND PASS KINROSS, PROCEED STRAIGHT INTO VOORTREKKER STREET, PROCEED STRAIGHT INTO MAIN ROAD, PROCEED STRAIGHT AND JOIN RASOL MALEK, PROCEED STRAIGHT AND PASS TRICHARD WITH VOORTREKKER, PROCEED STRAIGHT INTO VISSER STREET, PROCEED STRAIGHT BACK TO N17, TURN RIGHT INTO EEUFEES STREET IN BETHAL, TURN LEFT INTO CLECO STREET, TURN RIGHT INTO CLECO STREET, TURN RIGHT INTO SCHEEPERS STREET, PROCEED STRAIGHT WITH N17 ERMELO, PROCEED STRAIGHT INTO JOUBERT N STREET, TURN RIGHT INTO SLUITER STREET, TURN LEFT INTO WEGDEWOOD STREET, TU PROCEED STRAIGHT INTO KERK STREET IN PIET RETIEF, TURN RIGHT INTO BRAND STREET TURN RIGHT INTO MARK STREET TURN RIGHT INTO PIET RETIEF TAXI RANK DROP OFF AND LOAD AND RETURN BACK SAME ROUTE TO SPRINGS MAIN TAXI RANK.
- 7.2.1.1 SPRINGS MAIN TAXI RANK (Origin), Secunda Taxi Rank(Secunda) (Destination) -GPCOJ(SLDTA)2103(1001OG8000RL10124939)FROM SPRINGS MAIN TAXI RANK LOAD, TURN LEFT INTO FIRST STREET, TURN RIGHT INTO FIRST AVENUE, PROCEED AND JOIN 3RD STREET, TURN LEFT INTO ERMELO ROAD R29,PROCEED STRAIGHT AND TURN RIGHT INTO ANCHOR ROAD, TURN LEFT INTO N17,PROCEED STRAIGHT AND TURN RIGHT INTO STANDERTON ROAD R50,PROCEED STRAIGHT AND TURN LEFT INTO KINROSS MINE ROAD, TURN RIGHT INTO STANDERTON ROAD R546,PROCEED STRAIGHT AND RIGHT INTO EMBHALENHLE TAXI RANK DROP OFF AND LOAD AND RETURN BACK SAME ROUTE TO SPRINGS MAIN TAXI RANK.
- 7.2.1.1 SPRINGS MAIN TAXI RANK (Origin), Secunda Taxi Rank(Secunda) (Destination) -GPCJ(SLDTA)2103.A1(1001OG8000RL10124941)FROM SPRINGS MAIN TAXI RANK LOAD, TURN LEFT INTO FIRST STREET, TURN RIGHT INTO FIRST AVENUE, PROCEED AND JOIN 3RD STREET, TURN L EFT INTO ERMELO ROAD R29,PROCEED STRAIGHT AND PASS DEVON, LESLEY, TURN RIGHT INTO R547 OLD STANDERTON ROAD, TURN LEFT INTO EVANDER R580, TURNLEFT INTO SECUNDA ROAD, TURN RIGHT INTO PAUL KRUGER ROAD, TURN LEFT INTO SECUNDA TAXI RANK DROP OFF AND LOAD AND RETURN BACK SAME ROUTE TO SPRINGS MAIN TAXI RANK.
- 7.2.1.1 SPRINGS MAIN TAXI RANK (Origin), Ladysmith (Ladysmith/Emnambithi) (Destination) -GPEMM(SLDTA)2118(10010G2202DH10124949)FROM SPRINGS TAXI RANK LOAD TURN LEFT INTO FIRST STREET, TURN RIGHT INTO FIRST AVENUE, TURN RIGHT INTO ERMELO ROAD R29, TURN RIGHT INTO WIT ROAD M63, PROCEED STRAIGHT INTO NIGEL R51, PROCEED STRAIGHT AND JOIN HEIDELBURG ROAD R42, TURN LEFT INTO N3, OFF RAMP INTO BALFOUR R23, PASS GRYLINGSTAD, TURN LEFT INTO NELSON MANDELA DRIVE, PROCEED STRAIGHT AND JOIN VOLKRAST R23, PROCEED STRAIGHT INTO DAN PIENAAR, TURN LEFT INTO JOUBERT STREET, TURN RIGHT INTO LANGSNEK STREET, TURN LEFT INTO VOLKRAST TAXI RANK DROP OFF, TURN LEFT INTO ALLEN STREET, TURN RIGHT INTO KERKLAND STREET, TURN RIGHT INTO VOORTREKKER STREET, PROCEED STRAIGHT INTO NEW CASTLE ROAD N11./ R34, PROCEED STRAIGHT WITH VOORTREKKER STREET INTO NEW CASTLE TAXI RANK DROP OFF, PROCEED STRAIGHT WITH VOORTREKKER STREET, INTO KERKLAND STREET, TURN RIGHT INTO ALLEN STREET, PROCEED STRAIGHT INTO LADYSMITH ROAD N11,TURN LEFT INTO R68 DUNDEE ROAD, PROCEED STRAIGHT INTO KARREL LANDMAN STREET, PROCEED STRAIGHT INTO VICTORIA STREET, PROCEED STRAIGHT INTO DUNDEE MAIN TAXI RANK DROP OFF, TURN RIGHT INTO WILSON STREET, PROCEED STRAIGHT INTO GREYTOWN ROAD R33, PROCEED STRAIGHT INTO POMEROY STREET, TURN LEFT INTO POMEROY TAXI RANK DROP OFF, RETURN BACK TO POMEROY ROAD R33, PROCEED STRAIGHT INTO CHIEFS SKRAAL DROP OFF ALONG THE ROUTE, PROCEED STRAIGHT INTO NGIDI STORE DROP OFF, PROCEED STRAIGHT INTO TUGELA FERRY MAIN STREET, TURN LEFT INTO INKANYEZI CASH & CARRY COMPLEX, INTO TUGELA FERRY TAXI RANK DROP OFF AND LOAD AND RETURN BACK SAME ROUTE TO SPRINGS TAXI RANK.
- 7.2.1.1 SPRINGS MAIN TAXI RANK (Origin), Leandra/Leslie (Highveld East Rural) (Destination) -GPEMM(SLDTA)2119(1001OG8203DS10124951)FROM SPRINGS TAXI RANK LOAD,TURN LEFT INTO FIRST STREET,TURN RIGHT INTO FIRST AVENUE,TURN RIGHT INTO ERMELO ROAD R29,PROCEDD STRAIGHT INTO DEVON DROP OFF AND LOAD ,TURN RIGHT INTO STANDERTON ROAD,R50,PROCEED STRAIGHT INTO LESLEY ,PROCEED STRAIGHT INTO LEBOHANG TAXI RANK DROP OFF AND LOAD AND RETURN BACK SAME ROUTE TO SPRINGS MAIN TAXI RANK.

1) AOGPGP0125370 2) RL MOLOBELA 4912255834089

6

4) LGPGP0115992 Amendment of Route

6)

3) PO BOX 27019, BENROSE, BENROSE, 2011 Bushbuck Transport Service
5) 1 x 13 (Seating)
Gazette Number: EKU-AMEND24 (04 Sep 2018)

7.1.) Proposed List of Routes

# 7.1.1.) Minibus taxi-type service

- 7.1.1.1. GERMISTON MAIN TAXI RANK (Origin), BUSHBUCK RIDGE TELKOM TAXI RANK\* (Destination) -GPEMM(BTS)0201(1001MM1001WY10056298)FROM GERMISTON TAXI RANK LOAD PROCEED STRAIGHT AND TURN LEFT INTO RAILWAY STREET, TURN LEFT INTO LINTON JONES STREET PROCEED STRAIGHT AND TURN LEFT INTO WITDEEP STREET, PROCEED STRAIGHT TURN LEFT INTO MAIN REEF ROAD, TURN LEFT INTO MAIN ROAD TURN RIGHT INTO JET PARK STREET OFF RAMP LEFT ONTO N12 MOTOR HIGHWAY PROCEED AND JOIN N4, OFF RAMP INTO BLACKHILL ROAD TURN RIGHT INTO BLACKHILL STREET PROCEED STRAIGHT AND DROP OFF AT WITBANK TAXI RANK BACK ON THE SAME ROUTE TO N4 PROCEED STRAIGHT TURN RIGHT INTO OLD WITBANK ROAD (R544)AT THE FOURWAYS STOP TURN RIGHT INTO VOORTREKKER STREET PROCEED STRAIGHT AND DROP OFF IN MIDDLEBURG TAXI RANK. PROCEED STRAIGHT ON VOORTREKKER STREET AND JOIN N4, PASS WONDERFONTEIN, OFF RAMP LEFT INTO R33 INTO BELFAST TAXI RANK DROP OFF, RETURN THE SAME ROUTE TO N4 PASS MACHODODORP, PASS WATERBOVEN, PASS NGODWANA, PROCEED STRAIGHT AND TURN LEFT INTO OLD PRETORIA ROAD PROCEED STRAIGHT INTO ANDREW ROAD DROP OFF AND LOAD AT NELSPRUIT TAXI RANK BACK TO R40 AND TURN RIGHT AND JOIN R40 TO WHITE RIVER TAXI RANK DRO OFF JOIN R40 OR R538 DROP OFF AT HAZYVIEW TAXI RANK TURN RIGHT INTO SKUKUZA TAXI RANK DROP OFF AT MKUHLU TAXI RANK RETURN BACK TO R40 PROCEED STRAIGHT TO BUSHBUCK RIDGE TELKOM TAXI RANK PROCEED STRAIGHT ON R40 TO ACKONHOEK RAILWAY STATION DROP OFF AND RETURN TO BUSHBUCKRIDGE TAXI RANK AND RETRN BACK SAME ROUTE DROP OFF AT THE FOLLOWING PLACES, OFF RAMP AT R42 TO DELMAS TAXI RANK BACK SAME ROUTE TO N12 OFF RAMP ON LEFT AT R555 PROCEED STRAIGHT TO WELGEDACHT ROAD PROCEED AND TURN LEFT INTO 1ST AVENUE TURN RIGHT INTO 1ST AVENJE DROP OFF AT SPRINGS TAXI RANK PROCEED WITH 1ST AVENUE TURN LEFT INTO 4TH AVENUE TURN RIGHT INTO PAUL KRUGER ROAD (R51) PROCEED STRAIGHT AND TURN RIGHT INTO KINGSWAY STREET TURN LEFT INTO HEALD STREET TO ISLAND STREET DROP OFF AT DAVEYTON TAXI RANK RETURN BACK SAME TO JOIN R12 OFF RAMP AT SNAKE ROAD TURN LEFT AT SNAKE ROAD TURN RIGHT INTO NEW MODDER ROAD TURN RIGHT INTO MAIN REEF ROAD PROCEED STRAIGHT INTO AMPTHILL ROAD TURN LEFT INTO VOORTREKKER STREET TURN RIGHT TO HARPER ROAD DROP OFF AT BENONI TAXI RANK PROCEED AT HARPER ROAD TURN RIGHT INTO HARRISON ROAD TURN LEFT INTO AMPTHILL ROAD PROCEED STRAIGHT INTO MAIN REEF ROAD TURN LEFT INTO COMMISIONER STREET PROCEED STREET INTO LEEUWPOORT ROAD DROP OFF AT BOKSBURG TAXI RANK NEXT TO THE POST OFFICE ,RETURN ROUTE FROM BOKSBURG TURN RIGHT INTO RONDEBULT ROAD PROCEED STRAIGHT INTO (M46) AND JOIN COMMISSIONER STREET PROCEED STRAIGHT INTO LOWER BOKSBURG ROAD INTO LINTON JONES ROAD TURN RIGHT INTO RAILWAY STREET INTO GERMISTON TAXI RANK.
- 7.1.1.2. GERMISTON MAIN TAXI RANK (Origin), NAAS(KOMATIPOORT) TAXI RANK\* (Destination) -GPEMM(BTS)0202(1001MM1001WZ10056299)FROM GERMISTON TAXI RANK LOAD PROCEED STRAIGHT AND TURN LEFT INTO RAILWAY STREET, TURN LEFT INTO LINTON JONES STREET PROCEED STRAIGHT AND TURN LEFT INTO WITDEEP STREET, PROCEED STRAIGHT TURN LEFT INTO MAIN REEF ROAD, TURN RIGHT INTO MAIN ROAD TURN RIGHT INTO JET PARK STREET OFF RAMP LEFT ONTO N12 MOTOR HIGHWAY PROCEED AND JOIN N4. OFF RAMP INTO BLACKHILL ROAD TURN RIGHT INTO BLACKHILL STREET PROCEED STRAIGHT AND DROP OFF AT WITBANK TAXI RANK BACK ON THE SAME ROUTE TO N4 PROCEED STRAIGHT AND TURN RIGHT INTO OLD WITBANK ROAD (R544)THE FOURWAYS STOP TURN RIGHT INTO VOORTREKKER STREET PROCEED STRAIGHT AND DROP OFF IN MIDDLEBURG TAXI RANK. PROCEED STRAIGHT ON VOORTREKKER STREET AND JOIN N4, PASS WONDERFONTEIN, OFF RAMP LEFT INTO BELFAST TAXI RANK DROP OFF RETURN THE SAME ROUTE TO N4 PASS MACHODODORP, WATERBOVEN, PASS NGODWANA PROCEED STRAIGHT AND TURN LEFT INTO OLD PRETORIA ROAD PROCEED STRAIGHT INTO ANDREW ROAD PROCEED STRAIGHT INTO NELSPRUIT TAXI RANK DROP OFF AND RETURN BACK TO N4 PROCEED STRAIGHT ON N4 DROP OFF AT KAPMADEN RAXI RANK BACK TO N4 PROCEED STRAIGHT TO MALELANE TAXI RANK DROP OFFT PROCEED STRAIGHT ON N4 TURN RIGHT INTO CHAPPIES RIVER ROAD TURN LEFT INTO TONGA(RESIDENTIAL AREA) PROCEED TO NAAS IN KOMATIPOORT TAXI RANK DROP OFF AND LOAD RETURN BACK SAME ROUTE TO GERMISTON TAXI RANK.
- 7.1.1.3. GERMISTON MAIN TAXI RANK (Origin), Thulamahashe (Bushbuckridge Rural) (Destination) -GPEMM(BTS)0205(1001MM1209BH10258496)FROM GERMISTON TAXI RANK LOAD PROCEED STRAIGHT AND TURN LEFT INTO RAILWAY STREEET, TURN LEFT INTO LINTON JONES STREET PROCEED STRAIGHT TURN LEFT INTO MAIN REEF ROAD, TURN LEFT INTO MAIN ROAD TURN RIGHT INTO JET PARK STREET OFF RAMP LEFT TO JOIN N12 EAST MOTOR HIGHWAY PROCEED AND JOIN N4, PROCEED AND JOIN R40, PASS WHITE RIVER, PASS HAZYVIEW, PASS MKHUHLU, PROCEED AND PASS OAKLEY, CUNNINGMORE "A", CUNNINGMORE "B", XIMHUNGWE POST OFFICE PROCEED TO CROGUETLAWN LOCATION PROCEED ANGINCOURT, MP STREAM, QHITHANI, PROCEED TO WISANI SCHOOL, PROCEED TO TWALA CROSSING PROCEED/PASS MAPHATI AND ERIC TURN LEFT INTO ROLLE ROAD PASS ERIC PROCEED STRAIGHT TO THULAMAHASHE TAXI RANK, DROP OFF AND LOAD AND RETURN SAME ROUTE TO GERMISTON TAXI RANK.
- 7.1.1.4. GERMISTON MAIN TAXI RANK (Origin), Malelane (Malelane) (Destination) -GPEMM(BTS)0206(1001MM1207B110270039)FROM GERMISTON TAXI RANK LOAD PROCEED STRAIGHT AND TURN LEFT INTO RAILWAY STREEET, TURN LEFT INTO LINTON JONES STREET, PROCEED STRAIGHT TURN LEFT INTO MAIN REEF ROAD, TURN LEFT INTO MAIN ROAD TURN RIGHT INTO JET PARK STRRET OFF RAMP LEFT ONTO N12 MOTOR HIGHWAY PROCEED AND JOIN N4, OFF RAMP INTO BLACKHILL ROAD TURN RIGHT INTO BLACKHILL STREET PROCEED STRAIGHT AND DROP OFF AT WITBANK TAXI RANK BACK ON THE SAME

ROUTE TO N4 PROCEED STRAIGHT TURN RIGHT INTO OLD WITBANK ROAD (544) AT THE FOURWAYS STOP TURN RIGHTT INTO VORTREKKER STREET PROCEED STRAIGHT AND DROP OFF IN MIDDLEBURG TAXI RANK. PROCEED STRAIGHT ON VOORTREKKER STREET AND JOIN N4, PASS WONDERFONTEIN, OFF RAMP LEFT INTO R33 INTO BELFAST TAXI RNK DROP OFF, RETURN THE SAME ROUTE TO N4 PASS MACHODODORP. PASS WATERBOVEN, PASS NGODWANA, PROCEED STRAIGHT AND TURN LEFT INTO OLD PRETORIA ROAD PROCEED STRAIGHT INTO ANDREW ROAD DROP OFF AT NELSPRUIT TAXI RANK PROCEED TO MALELANE TAXI RANK DROP OFF AND LOAD AND RETURN BACK SAME ROUTE TO GERMISTON TAXI RANK.

- 7.2.) Current List of Routes
- 7.2.1.) Long distance service
- 7.2.1.1. GERMISTON MAIN TAXI RANK (Origin), BUSHBUCK RIDGE TELKOM TAXI RANK\* (Destination) -GPEMM(BTS)0201(1001MM1001WY10056298)FROM GERMISTON TAXI RANK LOAD PROCEED STRAIGHT AND TURN LEFT INTO RAILWAY STREET, TURN LEFT INTO LINTON JONES STREET PROCEED STRAIGHT AND TURN LEFT INTO WITDEEP STREET, PROCEED STRAIGHT TURN LEFT INTO MAIN REEF ROAD, TURN LEFT INTO MAIN ROAD TURN RIGHT INTO JET PARK STREET OFF RAMP LEFT ONTO N12 MOTOR HIGHWAY PROCEED AND JOIN N4, OFF RAMP INTO BLACKHILL ROAD TURN RIGHT INTO BLACKHILL STREET PROCEED STRAIGHT AND DROP OFF AT WITBANK TAXI RANK BACK ON THE SAME ROUTE TO N4 PROCEED STRAIGHT TURN RIGHT INTO OLD WITBANK ROAD (R544)AT THE FOURWAYS STOP TURN RIGHT INTO VOORTREKKER STREET PROCEED STRAIGHT AND DROP OFF IN MIDDLEBURG TAXI RANK. PROCEED STRAIGHT ON VOORTREKKER STREET AND JOIN N4, PASS WONDERFONTEIN, OFF RAMP LEFT INTO R33 INTO BELFAST TAXI RANK DROP OFF, RETURN THE SAME ROUTE TO N4 PASS MACHODODORP, PASS WATERBOVEN, PASS NGODWANA, PROCEED STRAIGHT AND TURN LEFT INTO OLD PRETORIA ROAD PROCEED STRAIGHT INTO ANDREW ROAD DROP OFF AND LOAD AT NELSPRUIT TAXI RANK BACK TO R40 AND TURN RIGHT AND JOIN R40 TO WHITE RIVER TAXI RANK DRO OFF JOIN R40 OR R538 DROP OFF AT HAZYVIEW TAXI RANK TURN RIGHT INTO SKUKUZA TAXI RANK DROP OFF AT MKUHLU TAXI RANK RETURN BACK TO R40 PROCEED STRAIGHT TO BUSHBUCK RIDGE TELKOM TAXI RANK PROCEED STRAIGHT ON R40 TO ACKONHOEK RAILWAY STATION DROP OFF AND RETURN TO BUSHBUCKRIDGE TAXI RANK AND RETRN BACK SAME ROUTE DROP OFF AT THE FOLLOWING PLACES. OFF RAMP AT R42 TO DELMAS TAXI RANK BACK SAME ROUTE TO N12 OFF RAMP ON LEFT AT R555 PROCEED STRAIGHT TO WELGEDACHT ROAD PROCEED AND TURN LEFT INTO 1ST AVENUE TURN RIGHT INTO 1ST AVENJE DROP OFF AT SPRINGS TAXI RANK PROCEED WITH 1ST AVENUE TURN LEFT INTO 4TH AVENUE TURN RIGHT INTO PAUL KRUGER ROAD (R51) PROCEED STRAIGHT AND TURN RIGHT INTO KINGSWAY STREET TURN LEFT INTO HEALD STREET TO ISLAND STREET DROP OFF AT DAVEYTON TAXI RANK RETURN BACK SAME TO JOIN R12 OFF RAMP AT SNAKE ROAD TURN LEFT AT SNAKE ROAD TURN RIGHT INTO NEW MODDER ROAD TURN RIGHT INTO MAIN REEF ROAD PROCEED STRAIGHT INTO AMPTHILL ROAD TURN LEFT INTO VOORTREKKER STREET TURN RIGHT TO HARPER ROAD DROP OFF AT BENONI TAXI RANK PROCEED AT HARPER ROAD TURN RIGHT INTO HARRISON ROAD TURN LEFT INTO AMPTHILL ROAD PROCEED STRAIGHT INTO MAIN REEF ROAD TURN LEFT INTO COMMISIONER STREET PROCEED STREET INTO LEEUWPOORT ROAD DROP OFF AT BOKSBURG TAXI RANK NEXT TO THE POST OFFICE ,RETURN ROUTE FROM BOKSBURG TURN RIGHT INTO RONDEBULT ROAD PROCEED STRAIGHT INTO (M46) AND JOIN COMMISSIONER STREET PROCEED STRAIGHT INTO LOWER BOKSBURG ROAD INTO LINTON JONES ROAD TURN RIGHT INTO RAILWAY STREET INTO GERMISTON TAXI RANK.
- 7.2.1.2. GERMISTON MAIN TAXI RANK (Origin), NAAS(KOMATIPOORT) TAXI RANK\* (Destination) -GPEMM(BTS)0202(1001MM1001WZ10056299)FROM GERMISTON TAXI RANK LOAD PROCEED STRAIGHT AND TURN LEFT INTO RAILWAY STREET, TURN LEFT INTO LINTON JONES STREET PROCEED STRAIGHT AND TURN LEFT INTO WITDEEP STREET. PROCEED STRAIGHT TURN LEFT INTO MAIN REEF ROAD. TURN RIGHT INTO MAIN ROAD TURN RIGHT INTO JET PARK STREET OFF RAMP LEFT ONTO N12 MOTOR HIGHWAY PROCEED AND JOIN N4, OFF RAMP INTO BLACKHILL ROAD TURN RIGHT INTO BLACKHILL STREET PROCEED STRAIGHT AND DROP OFF AT WITBANK TAXI RANK BACK ON THE SAME ROUTE TO N4 PROCEED STRAIGHT AND TURN RIGHT INTO OLD WITBANK ROAD (R544)THE FOURWAYS STOP TURN RIGHT INTO VOORTREKKER STREET PROCEED STRAIGHT AND DROP OFF IN MIDDLEBURG TAXI RANK. PROCEED STRAIGHT ON VOORTREKKER STREET AND JOIN N4, PASS WONDERFONTEIN, OFF RAMP LEFT INTO BELFAST TAXI RANK DROP OFF. RETURN THE SAME ROUTE TO N4 PASS MACHODODORP, WATERBOVEN , PASS NGODWANA PROCEED STRAIGHT AND TURN LEFT INTO OLD PRETORIA ROAD PROCEED STRAIGHT INTO ANDREW ROAD PROCEED STRAIGHT INTO NELSPRUIT TAXI RANK DROP OFF AND RETURN BACK TO N4 PROCEED STRAIGHT ON N4 DROP OFF AT KAPMADEN RAXI RANK BACK TO N4 PROCEED STRAIGHT TO MALELANE TAXI RANK DROP OFFT PROCEED STRAIGHT ON N4 TURN RIGHT INTO CHAPPIES RIVER ROAD TURN LEFT INTO TONGA(RESIDENTIAL AREA) PROCEED TO NAAS IN KOMATIPOORT TAXI RANK DROP OFF AND LOAD RETURN BACK SAME ROUTE TO GERMISTON TAXI RANK.

1) AOGPGP0125542 2) DN NGWENYA 5505230328083 7	3) 20296 MAKHAMBULE STREET, ETWATWA, DAVEYTON, 1519 Benoni Taxi Association
4) LGPGP0112706 Amendment of Route	5) 1 x 15 (Seating)
6)	Gazette Number: EKU-AMEND24 (04 Sep 201

2018)

- 7.1.) Proposed List of Routes
- 7.1.1.) Minibus taxi-type service
- 7.1.1.1. DAVEYTON MAIN TAXI RANK (Origin), Graskop (Graskop) (Destination) -GPEMM(BTALD)0159(1001K08200XO10225148)FROM DAVEYTON TAXI RANK TO MATIBIDI TAXI RANK.

FORWARD JOURNEY:

FROM DAVEYTON MAIN TAXI RANK, DAVEYTON, DISTRICT BENONI IN EKURHULENI METROPOLITAN MUNICIPALITY AT GAUTENG PROVINCE, PROCEED TO HEALD STREET, TURN LEFT INTO KINGSWAY AND CONTINUE WITH KINGSWAY TO THE R22 ON-RAMP. PROCEED ALONG THE R22 TO WITBANK WHERE THE R22 BECOMES THE N4. CONTINUE ON THE N4 VIA MIDDLEBURG TO BELFAST. AT BELFAST TURN ONTO THE R540 TO LYDENBURG AT LYDENBURG TURN ONTO THE R36 AND TRAVEL VIA OHRIGSTAD TO MOGABA WHERETHE VEHILCE WILL TURN ONTO R532 AND TRAVEL TO 96 MATIBIDI LOCATION, SITUATED ON ELANDSFONTEIN 435, DISTRUCT PLIGRIMS REST IN MPUMALANGA PROVINCE.

#### **RETURN JOURNEY:**

FROM 96 MATIBIDI LOCATION, SITUATED ON ELANDSFONTEIN 435 DISTRICT PILGRIMS REST, THE VEHICLE WILL TRAVEL ALONG R532 TO MOGABA AND THEN TURN ONTO THE R36 AND TRAVEL VIA OHRIGSTAD TO LYDENBURG AT LYDENBURG THE VEHICLE WILL TURN ONTO THE R540 AND TRAVEL TO BELFAST AT BELFAST CONTINUE ON THE N4 VIA MIDDLEBURG PROCEED ALONG N4 TO WITBANK WHERE THE N4 BECOMES THE R22 TAKE THE R22 OFF-RAMP AND TRAVEL TO KINGSWAY AND CONTINUE WITH KINGSWAY TURNING RIGHT INTO HEALD STREET AND PROCEED TO DAVEYTON MAIN TAXI RANK, DAVEYTON DISTRICT BENONI AT EKURHULENI METROPOLITAN MUNICIPALITY IN GAUTENG PROVINCE.

- 7.1.1.2. BENONI STATION TAXI RANK (Origin), Polokwane Indian Centre Taxi rank (Destination) -GPEMM(BTA-LD)0137(1000P150023G10198710)BENONI STATION TAXI RANK TO POLOKWANE TAXI RANK FROM BENONI STATION TAXI RANK LOAD,TURN RIGHT INTO LUTON ROAD,TURN LEFT INTO LIVERPOOL STREET,TURN RIGHT INTO HARPUR STREET,TURN LEFT INTO BUNYAN STREET,PROCEED STRAIGHT AND JOIN GREAT NORTH,TURN RIGHT INTO HIGH ROAD,PROCEED STRAIGHT AND JOIN R23,TURN RIGHT INTO R21,OFF RAMP INTO NI NORTH,TURN LEFT INTO R101,PROCEED STRAIGHT AND PASS NABOOMSPRUIT,POTGIETERRUS,PROCEED STRAIGHT WITH R101, PROCEED STRAIGHT INTO POLOKWANE TOWNLANDS,TURN RIGHT INTO POLOKWANE TAXI RANK DROP OFF AND LOAD AND RETURN BACK SAME ROUTE TO BENONI STATION TAXI RANK.
- 7.1.1.3. Benoni Taxi Rank (Origin), Leporogong(Lebowakgomo) (Lepelle-Nkumpi Rural) (Destination) -GPEMM(BTALD)0138B(1000XP520ALB10198777)FROM BENONI STATION TAXI RANK LOAD,ITURN LEFT INTO LUTON ROAD,TURN LEFT INTO LIVERPOOL ROAD, TURN RIGHT INTO HAPUR AVENUE,TURN LEFT INTO BUNYAN STREET,PROCEED STRAIGHT AND JOIN GREAT NORTH, TURN RIGHT INTO HIGH ROAD,TURN RIGHT INTO R21,OFF-RAMP AND TURN RIGHT INTO N1, OFF-RAMP AND TURN RIGHT INTO SETTLERS, PROCEED STRAIGHT AND PASS ROADTAN, ZEBEDIELA, GROOTHOEK, TURN RIGHT TO LEBOWA-KGOMO, HABAKUK CHIKOANE TAXI RANK DROP OFF AND LOAD AND RETURN BACK SAME ROUTE TO BENONI STATION TAXI RANK.
- 7.1.1.4. Daveyton Central (Daveyton Central) (Origin), Bushbuckridge (Bushbuckridge Rural) (Destination) -GPEMM(BTALD)0144(1000P8820AMP10198781)FROM DAVEYTON CBD TAXI RANK LOAD ,TURN RIGHT INTO EISELEN STREET,PROCEED STRAIGHT AND JOIN HEALD STREET, TURN RIGHT INTO KINGSWAY STREET, TURN LEFT INTO PAUL KRUGER ROAD R51, TURN LEFT INTO N12 WITBANK, PROCEED STRAIGHT AND JOIN N4,TURN LEFT INTO R40 WHITE RIVER,DROP OFF ALONG THE ROUTE,PROCEED STRAIGHT WITH R40 TO HAZYVIEW DROP OFF,PROCEED STRAIGHT INTO PAULIAN DRO OFF,PROCEED STRAIGHT WITH R40 TO BUSHBUCKRIDGE TAXI RANK DROP OFF AND LOAD AND RETURN BACK SAME ROUTE TO DAVEYTON CBD TAXI RANK.
- 7.1.1.5. BENONI STATION TAXI RANK (Origin), Jane Furse Taxi rank(Ngwaritsi) (Destination) -GPEMM(BTALD)0143(1000P15000ZM10198782)FROM BENONI STATION RAXI RANK LOAD TURN LEFT INOT LUTON ROAD TURN RIGHT INTO LIVERPOOL ROAD TURN LEFT IOHARPUR STREET TURN RIGHT INO VOORTREEKEER TURN LEFT IO SNAKE ROAD PROCEED STRAIGHT ADNJOIN PRETORIA ROAD PROCEED STRAIGHT INO BAPSFONTEIN R25 PROCEED STRAIGHT INTO BRONKHORSTSPRUIT PROCEES INO DENNILTON PROCEED STRAIGHT INO GROBLESDAL PROCEED INTO STRAIGHT INO MOTETEMA PROCEED STRAIGHT INO TEFELKOP PROCEED STRAIGHT INTO MOSTERLOOS PROCEED STRAIGHT INO VLEISBOOM (MALAITA) PROCEED STRAIGHT INO NEBO PROCEED STRAIGHT INO GLENCOWIE PROCEED STRAIGHT INTO JANE FURSE TAXI RANK DROP OFF AND LOAD AND RETURN BACK SME ROUTE TO BENONI STATION TAXI RANK. KRUGER ROAD R51 TURN LEFT INTO N12 WITBANK PROCEED STRAIGHT AND JOIN N4 TURN LEFT INTO R40 WHIT RIVER DROP OFF ALONG THE ROUTE PROCEED STRAIGHT WITH R40 TO RETURN BACK SAME ROUTE TO DAVEYTON CBD TAXI RANK.

- 7.1.1.6. DAVEYTON CENTRAL TAXI RANK (Origin), ATLASVILLE TAXI RANK (Destination) -GPEMMBTA0125(1000P81205LI00051002)FROM DAVEYTON CENTRAL TAXI RANK LOAD,PROCEED STRAIGHT INTO TURTON STREET,PROCEED STRAIGHT AND JOIN LURRIE ROAD,TURN LEFT INTO KERK STREET,TURN LEFT INTO R51 PAUL KRUGER ROAD,DROP OFF AND LOAD,TURN RIGHT INTO BEDFONTEIN ROAD DROP OFF AND LOAD,TURN RIGHT INTO N12,OFF RAMP AND TURN RIGHT INTO ATLAS ROAD DROP OFF AND LOAD ALONG THE ROUTE,TURN RIGHT INTO FINCH ROAD,TURN LEFT INTO ATLAS TAXI RANK DROP OFF AND LOAD AND RETURN BACK SAME ROUTE TO DAVEYTON CENTRAL TAXI RANK.
- 7.1.1.7. LAS VEGAS TAXI RANK (ETWATWA) (Origin), SPRINGS STATION MAIN TAXI RANK (Destination) -GPEMMBTA0124(1000PE1000OS00051000)FROM LASVEGAS TAXI RANK (ETHWATHWA) LOAD, TURN LEFT INTO EISELEN STREET, TURN RIGHT INTO R555, PROCEED STRAIGHT INTO PANSY STREET, PROCEED STRAIGHT INTO MAIN WELGEDACHT DROP OFF AND LOAD, TURN LEFT INTO R29 SPRINGS ROAD DROP OFF AND LOAD, TURN RIGHT INTO SECOND STREET DROP OFF AND LOAD, PROCEED STRAIGHT INTO SPRINGS STATION TAXI RANK DROP OFF AND LOAD AND RETURN BACK SAME ROUTE TO LASVEGAS TAXI RANK(ETHWATHWA).
- 7.1.1.8. DUNSWART STATION TAXI RANK (Origin), ATLAS TAXI RANK (Destination) -GPEMMBTA0123(1000P81000J400050998)FROM DUNSWART STATION TAXI RANK LOAD, TURN LEFT INTO COMMISIONER STREET, TURN RIGHT INTO MAIN REEF ROAD, TURN LEFT INTO EDWARD STREET DROP OFF AND LOAD, TURN RIGHT INTO SUNNYSIDE STREET DROP OFF AND LOAD, TURN RIGHT INTO LAKEFIELD ROAD DROP OFF AND LOAD, PROCEED STRAIGHT INTO MAIN REEF ROAD DROP OFF AND LOAD , TURN LEFT INTO FUELED STREET DROP OFF AND LOAD, PROCEED STRAIGHT INTO MAIN REEF ROAD DROP OFF AND LOAD , TURN LEFT INTO FUELED STREET DROP OFF AND LOAD, PROCEED STRAIGHT INTO MERCURY STREET DROP OFF AND LOAD, PROCEED STRAIGHT INTO ATLAS TAXI RANK DROP OFF AND LOAD AND RETURN BACK SAME ROUTE TO DUNSWART STATION TAXI RANK.
- 7.1.1.9. BENONI STATION TAXI RANK (Origin), OAKMOOR A (OAKMOOR STATION) (Destination) -GPEMMBTA0121(1000P11000J00050997)FROM BENONI STATION TAXI RANK LOAD,TURN LEFT INTO LURTON ROAD,TURN LEFT INTO LIVERPOOL ROAD, TURN RIGHT INTO HARPUR AVENUE,TURN LEFT INTO BUNYAN STREET, PROCEED STRAIGHT INTO GREAT NORTH ROAD,TURN RIGHT INTO HIGH ROAD,PROCEED STRAIGHT INTO R23,TURN RIGHT INTO WORTHS STREET,TURN LEFT INTO OAKMORE STATION TAXI RANK DROP OFF AND LOAD AND RETURN BACK SAME ROUTE TO BENONI STATION TAXI RANK.
- 7.1.1.1 LAKESIDE TAXI RANK (Lake Side Mall) (Origin), SEYISO & EISELEN STREET TEMPORARY ALLOCATED TAXI RANK (DAVEYTON) (Destination) - GPEMMBTA0103(1384361A2UYM00050996)FROM TEMPORARY ALLOCATED TAXI RANK NEXT TO LAKESIDE MALL IN BENONI LOAD, TURN LEFT INTO VOORTREKKER STREET, TURN LEFT INTO KEMPSTON STREET.TURN RIGHT INTO WILLSTEAD STREET.TURN LEFT INTO PRINCESS STREET, PROCEED STRAIGHT AND JOIN NEW MODDER ROAD, TURN LEFT INTO DAVEYTON ROAD, PROCEED STRAIGHT INTO HEALD STREET DROP OFF AND LOAD, PROCEED STRAIGHT INTO MATHEWSON STREET DROP OFF AND LOAD, PROCEED STRAIGHT INTO PHASWANA STREET DROP OFF AND LOAD, PROCEED STREET INTO NGOMANE STREET DROP OFF AND LOAD, PROCEED STRAIGHT INTO MPISANE STREET DROP OFF AND LOAD, PROCEED STRAIGHT INTO TRAFFIC CIRCLE DROP OFF AND LOAD, PROCEED STRAIGHT INTO EISELEN STREEET DROP OFF AND LOAD, PROCEED STRAIGHT INTO DAVEYTON MALL TAXI RANK DROP OFF AND LOAD, PROCEED STRAIGHT INTO EISELEN AND DUNGENI STREET DROP OFF AND LOAD, PROCEED STRAIGHT INTO WESLEY, PROCEED STRAIGHT INTO GUMEDE STREET, PROCEED STRAIGHT INTO THITHA THEATRE DROP OFF AND LOAD.PROCEED STRAIGHT INTO TUTON STREET DROP OFF AND LOAD.PROCEED STRAIGHT INTO CATHOLIC CHURCH DROP OFF AND LOAD, PROCEED STRAIGHT INTO GUMBI STREET DROP OFF AND LOAD, PROCEEED STRAIGHT INTO KWA KHUMALO SHOP DROP OFF AND LOAD, PROCEED STRAIGHT INTO POLONY PASSAGE DROP OFF AND LOAD , PROCEED STRAIGHT INTO NKABINDE STREET DROP OFF AND LOAD, PROCEED STRAIGHT INTO BHEKUZULU AND EISELEN STREET DROP OFF AND LOAD, PROCEED STRAIGHT INTO INAMA STREET DROP OFF AND LOAD, PROCEED STRAIGHT INTO SEYISO AND EISELEN TEMPORARY ALLOCATED TAXI RANK DROP- OFF AND LOAD AND RETURN BACK SAME ROUTE TO LAKESIDE TAXI RANK.
- 7.1.1.1 LAKESIDE TAXI RANK (Lake Side Mall) (Origin), SEYISO & EISELEN STREET TEMPORARY ALLOCATED TAXI RANK (DAVEYTON) (Destination) - GPEMMBTA0103A1(1000P21000P800051265)FROM TEMPORARY ALLOCATED TAXI RANK NEXT TO LAKESIDE MALL IN BENONI LOAD,TURN LEFT INTO VOORTREKKER STREET,TURN LEFT INTO KEMPSTON STREET,TURN RIGHT INTO WILLSTEAD STREET,TURN LEFT INTO PRINCESS STREET,PROCEED STRAIGHT AND JOIN NEW MODDER ROAD,TURN LEFT INTO DAVEYTON ROAD,PROCEED STRAIGHT INTO HEALD STREET DROP OFF AND LOAD, PROCEED STRAIGHT INTO MATHEWSON STREET DROP OFF AND LOAD,PROCEED STRAIGHT INTO BRITS STREET DROP OFF AND LOAD,U-TURN AT MATHEWSON STREET,TURN LEFT INTO SEHOKO STREET DROP OFF AND LOAD,PROCEED STRAIGHT INTO THONGA STREET DROP OFF AND LOAD, TURN LEFT INTO DUNGENI STREET DROP OFF AND LOAD,U-TURN AT DUNGENI STREET, INTO EISELEN STREET TEMPORARY ALLOCATED TAXI RANK DROP OFF AND LOAD,U-TURN AT DUNGENI STREET, INTO EISELEN STREET TEMPORARY ALLOCATED TAXI RANK DROP OFF AND LOAD AND RETURN BACK SAME ROUTE TO LAKESIDE TAXI RANK.
- 7.1.1.1 DAVEYTON CENTRAL TAXI RANK (Origin), Ermelo (Ermelo) (Destination) -GPEMM(BTALD)0140(1001JU82026010198869)FROM DAVEYTON CBD TAXI RANK LOAD,TURN RIGHT INTO EISELEN STREET,PROCEED STRAIGHT AND JOIN HEALD STREET, TURN RIGHT KINGSWAY ROAD, TURN LEFT

INTO PAUL KRUGER ROAD R51,TURN LEFT INTO FOURTH STREET, TURN LEFT INTO ERMELO ROAD R29, PROCEED STRAIGHT AND PASS BETHAL N17, PROCEED STRAIGHT AND TURN RIGHT INTO ERMELO TAXI RANK DROP OFF AND LOAD AND RETURN BACK SAME ROUTE TO DAVEYTON CBD TAXI RANK.

- 7.1.1.1 LAKESIDE TAXI RANK (Lake Side Mall) (Origin), SEYISO & EISELEN STREET TEMPORARY ALLOCATED TAXI RANK (DAVEYTON) (Destination) - GPEMMBTA0103A2(1000P21000P800051268)FROM TEMPORARY ALLOCATED TAXI RANK NEXT TO LAKESIDE MALL IN BENONI LOAD,TURN LEFT INTO VOORTREKKER STREET,TURN LEFT INTO KEMPSTON STREET,TURN RIGHT INTO WILLSTEAD STREET,TURN LEFT INTO PRINCESS STREET,PROCEED STRAIGHT AND JOIN NEW MODDER ROAD,TURN LEFT INTO DAVEYTON ROAD,PROCEED STRAIGHT INTO HEALD STREET DROP OFF AND LOAD,PROCEED STRAIGHT INTO MATHEWSON STREET DROP OFF AND LOAD,TURN LEFT INTO PHASWANA STREET DROP OFF AND LOAD,PROCEED STRAIGHT AND TURN RIGHT INTO SEHOKO STREET DROP OFF AND LOAD,PROCEED STRAIGHT INTO THONGA STREET,DROP OFF AND LOAD, PROCEED STRAIGHT INTO RHAMZA STREET DROP OFF AND LOAD,PROCEED STRAIGHT AND TURN RIGHT INTO GUMEDE STREET DROP- OFF AND LOAD,TURN LEFT INTO MOCKE STREET DROP OFF AND LOAD,PROCEED STRAIGHT INTO RHAMZA STREET DROP OFF AND LOAD,PROCEED STRAIGHT AND TURN RIGHT INTO GUMEDE STREET DROP- OFF AND LOAD,TURN LEFT INTO MOCKE STREET DROP OFF AND LOAD,TURN LEFT INTO EISELEN STREET DROP-OFF AND LOAD,PROCEED STRAIGHT INTO EISELEN STREET TEMPORARY ALLOCATED TAXI RANK DROP OFF AND LOAD,PROCEED STRAIGHT INTO EISELEN STREET MALL TAXI RANK(BENONI).
- 7.1.1.1 BENONI STATION TAXI RANK (Origin), Piet Retief (Piet Retief) (Destination) -GPEMM(BTALD)0141(1000P18201I410198861)FROM BENONI STATION TAXI RANK LOAD, TURN LEFT INTO LUTON ROAD, TURN RIGHT INTO LIVERPOOL ROAD, TURN LEFT INTO LANCASTER ROAD,TURN LEFT INTO R23,TURN RIGHT INTO MAIN REEF ROAD, TURN RIGHT INTO R51,TURN LEFT INTO FOURTH STREET,TURN LEFT INTO R29,ERMELO ROAD,PROCEED STRAIGHT AND PASS BETHAL N17,PROCEED STRAIGHT INTO ERMELLO R29,PROCEED STRAIGHT AND TURN RIGHT INTO PIET RETIEF ,TURN RIGHT INTO VOORTREKKER STREET INTO PIET RETIEF TAXI RANK DROP OFF AND LOAD AND RETURN BACK SAME ROUTE TO BENONI STATION TAXI RANK.
- 7.1.1.1 DUNSWART STATION TAXI RANK (Origin), Dennilton (Greater Groblersdal Rural) (Destination) -GPEMM(BTALD)0145(1001JS5200UX10198863)FROM DUNSWART STATION TAXI RANK LOAD, TURN LEFT INTO COMMISIONER STREET,TURN RIGHT INTO MAIN REEF,PROCEED STRAIGHT INTO PRINCESS, PROCEED STRAIGHT AND JOIN NEW MODDER ROAD,TURN LEFT INTO SNAKE ROAD,INTO PRETORIA ROAD, PROCEED STRAIGHT INTO R25 (BAPSFONTEIN),PROCEED STRAIGHT AND PASS BRONKHORSTPRUIT,PROCEED STRAIGHT AND PASS VERENA DROP OFF ALONG THE ROUTE,PROCEED STRAIGHT INTO DENNILTON, TURN RIGHT INTO DENNILTON TAXI RANK DROP OFF AND LOAD AND RETURN SAME ROUTE TO DUNSWART STATION AXI RANK.
- 7.1.1.1 LAKESIDE TAXI RANK (Lake Side Mall) (Origin), SEYISO & EISELEN STREET TEMPORARY ALLOCATED TAXI RANK (DAVEYTON) (Destination) - GPEMMBTA0103A3(1000P21000P800051269)FROM TEMPORARY ALLOCATED TAXI RANK NEXT TO LAKESIDE MALL IN BENONI LOAD,TURN LEFT INTO VOORTREKKER STREET,TURN LEFT INTO KEMPSTON STREET,TURN RIGHT INTO WILLSTEAD STREET,TURN LEFT INTO PRINCESS STREET,PROCEED STRAIGHT AND JOIN NEW MODDER ROAD,TURN LEFT INTO DAVEYTON ROAD,PROCEED STRAIGHT INTO HEALD STREET DROP OFF AND LOAD,TURN LEFT INTO NGOMANI STREET DROP OFF AND LOAD,TUN RIGHT INTO SIGALO STREET DROP OFF AND LOAD,TURN RIGHT INTI GJA STREET DROP-OFF AND LOAD,PROCEED STRAIGHT INTO HLAKWANE STREET DROP OFF AND LOAD,PROCEED STRAIGHT INTO HID TURN LEFT INTO TUTON STREET DROP-OFF AND LOAD,PROCEED STRAIGHT INTO EISELEN DROP OFF AND LOAD,PROCEED STRAIGHT INTO SEYISO AND EISELEN STREET TEMPORARY ALLCATED TAXI RANK DROP OFF AND LOAD AND RETURN BACK SAME ROUTE TO LAKESIDE MALL TAXI RANK(BENONI).
- 7.1.1.1 LAKESIDE TAXI RANK (Lake Side Mall) (Origin), SEYISO & EISELEN STREET TEMPORARY ALLOCATED TAXI RANK (DAVEYTON) (Destination) - GPEMMBTA0103A4(1000P21000P800051271)FROM TEMPORARY ALLOCATED TAXI RANK NEXT TO LAKESIDE MALL LOAD, TURN LEFT INTO VOORTREKKER STREET, TURN LEFT INTO KEMPSTON STREET, TURN RIGHT INTO WILLSTEAD STREET, TURN LEFT INTO PRINCESS STREET, PROCEED STRAIGHT AND JOIN NEW MODDE ROAD, TURN LEFT INTO DAVEYTON ROAD, PROCEED STRAIGHT INTO HEALD STREET DROP OFF AND LOAD, PROCEED STRAIGHT AND JOIN EISELEN STREET, TURN LEFT INTO MOCKE STREET DROP OFF AND LOAD, PROCEED STRAIGHT AND TURN LEFT INTO EISELEN STREET, PROCEED STRAIGHT INTO SEYISO AND EISELEN TEMPORARY ALLOCATED TAXI RANK DROP OFF AND LOAD, AND RETURN BACK SAME ROUTE TO LAKESIDE TAXI RANK.
- 7.1.1.1 LAKESIDE TAXI RANK (Lake Side Mall) (Origin), SEYISO & EISELEN STREET TEMPORARY ALLOCATED TAXI RANK (DAVEYTON) (Destination) - GPEMMBTA0103A5(1000P21000P800051272)FROM TEMPORARY ALLOCATED TAXI RANK NEXT TO LAKESIDE MALL IN BENONI LOAD, TURN RIGHT INTO VOORTREKKER STREET, PROCEED STRAIGHT AND JOIN 7TH STREET, TURN RIGHT INTO 5TH STREEET, TURN LEFT INTO 2ND STREET DROP OFF AND LOAD, TURN RIGHT INTO ELEVENTH STREET DROP OFF AND LOAD, TURN LEFT INTO PRETORIA ROAD DROP OFF AND LOAD, TURN RIGHT INTO SPRINGS ROAD R51 DROP OFF AND LOAD, TURN RIGHT INTO CONCOURT STREET/SENTRAST STREET DROP OFF AND LOAD, TURN LEFT INTO TOTIUS STREET DROP OFF AND LOAD, TURN RIGHT AND JOIN SPRINGS ROAD DROP OFFAND LOAD, TURN RIGHT INTO KINGSWAY ROAD

DROP OFF AND LOAD, TURN LEFT INTO HEALD STREET, DROP OFF AND LOAD AND PROCEED STRAIGHT INTO VARIOUS ALTERNATIVES, DROP OFF AND LOAD AND RETURN BACK TO LAKESIDE TAXI RANK.

- 7.1.1.1 SEYISO & EISELEN STREET TEMPORARY ALLOCATED TAXI RANK (DAVEYTON) (Origin), BENONI TRAFFIC CIRCLE CORNER OF LIVERPOOL, BIRNMINGHAM & READING STREET (Destination) GPEMMBTA0104(1000P81000XP00051273)FROM SEYISO & EISELEN TEMPORARY ALLOCATED TAXI RANK LOAD, TURN RIGHT INTO MOCKE STREET, TURN RIGHT5 INTO EISELEN STREET, PROCEED STRAIGHT INTO HEALD STREET, PROCEED STRAIGHT INTO DAVEYTON ROAD, TURN RIGHT INTO NEW MODDER ROAD, TURN RIGHT INTO AMPHILL AVENUE DROP OFF AND LOAD ALONG THE ROUTE, PROCEED STRAIGHT INTO KIMBOLTON ROAD DROP OFF ANHD LOAD ALONG THE ROUTE, PROCEED STRAIGHT INTO KIMBOLTON ROAD DROP OFF AND LOAD ALONG THE ROUTE, PROCEED STRAIGHT INTO LUVERPOOL ROAD, TURN RIGHT INTO LUTON ROAD DROP OFF AND LOAD ALONG THE ROUTE, PROCEED STRAIGHT AND TURN LEFT INTO BIRMINGHAM ROAD DROP OFF AND LOAD ALONG THE ROUTE, PROCEED STRAIGHT INTO TURN LEFT INTO BIRMINGHAM ROAD DROP OFF AND LOAD ALONG THE ROUTE, PROCEED STRAIGHT INTO KINS AND READING STREET DROP OFF AND LOAD AND RETRUN BACK SAME ROUTE TO SEYISO & EISELEN TEMPORARY ALLOCATED TAXI RANK. ORIGIN & DESTINATION VISA VERSA???????
- 7.1.1.2 Daveyton Central (Daveyton Central) (Origin), Burgersfort Taxi Rank (Destination) -GPEMM(BTALD)0147(1000P85000ZA10198850)FROM DAVEYTON CBD TAXI RANK LOAD ,TURN RIGHT INTO EISELEN STREET,PROCEED STRAIGHT AND JOIN HEALD STREET, TURN RIGHT INTO KINGSWAY STREET, TURN LEFT INTO PAUL KRUGER ROAD R51, TURN LEFT INTO N12 WITBANK, PROCEED STRAIGHT AND JOIN N4,PROCEED STRAIGHT AND PASS TOLL GATE,TURN LEFT INTO VAN DYKSDRIFT,TURN RIGHT INTO HOSPITAL ROAD,PROCEED STRAIGHT INTO CHURCH STREET,TURN RIGHT INTO COWAN NTULI STREET,TURN LEFT INTO MEYER STREET,PROCEED STRAIGHT INTO R555,PROCEED STRAIGHT AND PASS STEELPOORT, TURN RIGHT INTO R555,TURN LEFT INTO BURGESFORT TAXI RANK DROP OFF AND LOAD AND RETURN BACK SAME ROUTE TO DAVEYTON CBD TAXI RANK.
- 7.1.1.2 DUNSWART STATION TAXI RANK (Origin), SIYABUSWA TAXI RANK (Destination) -GPEMM(BTALD)0166(1001JS10024O10198864)FROM DUNSWART STATION TAXI RANK LOAD, TURN LEFT COMMISSIONER STREET, TURN RIGHT INTO MAIN REEF ROAD PROCEED STRAIGHT AND JOIN PRINCESS AVENUE, PROCEED STRAIGHT AND JOIN NEW MODDER ROAD,TURN LEFT INTO SNAKE ROAD,PROCEED STRAIGHT AND JOIN PRETORIA ROAD, PROCEED STRAIGHT AND JOIN BAPSFONTAIN R25, TURN LEFT INTO EKANDUSTRIA R568,PROCEED STRAIGHT AND PASS KWA-MHLANGA, PROCEED STRAIGHT AND PASS VAALBANK TURN RIGHT INTO MAPHOHLA INTO SIYABUSWA TAXI RANK DROP OFF AND LOAD AND RETURN BACK SAME ROUTE TO DUNSWART STATION TAXI RANK.
- 7.1.1.2 BENONI STATION TAXI RANK (Origin), Groblersdal (Groblersdal) (Destination) -GPEMM(BTALD)0169(1000P15201NM10198865)FROM BENONI STATION TAXI RANK LOAD, TURN LEFT INTO LUTON ROAD, TURN LEFT INTO LIVERPOOL ROAD, TURN RIGHT INTO HARPUR AVENUE, TURN RIGHT INTO VOORTREKKER STREET, TURN LEFT INTO R23, PROCEED STRAIGHT AND JOIN SNAKE ROAD, PROCEED STRAIGHT AND JOIN PRETORIA ROAD R25 (BAPSFONTEIN), PROCEED STRAIGHT AND PASS BRONKHORSPRUIT, PAS VERENA, PROCEED STRAIGHT AND PASS DENNILTON .TURNRIGHTITNO R25, PROCEED STRAIGHT AND JOIN VAN RIEBEECK STREET, TURN RIGHT INTO VOORTREKKER STREET, TURN LEFT INTO KLIP STREET INTO GROBLERSDAL TAXI RANK DROP OFF AND LOAD AND RETURN BACK SAME ROUTE TO BENONI STATION TAXI RANK.
- 7.1.1.2 BENONI STATION TAXI RANK (Origin), Vryheid Taxi Rank (Destination) -GPEMM(BTALD)1133(1000P12001A410198868)BENONI STATION TAXI RANK VRYHEID TAXI RANK FROM BENONI STATION TAXI RANK LOAD, TURN RIGHT INTO LUTON ROAD, TURN RIGHT INTO LIVERPOOL STREET, TURN LEFT INTO LANCASTER ROAD, TURN RIGHT INTO R23 HEIDELBURG ROAD, TURN LEFT INTO N3, TURN LEFT ITNO R23, PROCEED STRAIGHT INTO BALFOUR ROAD, PROCEED STRAIGHT INTO STANDERTON, TURN RIGHT INTO WALTER SISULU DRIVE, TURN LEFT INTO DR. NELSON MANDELA DRIVE, RETURN BACK TO R23, PROCEED STRAIGHT INTO DAN PIENAAR STREET IN VOLKRUST, TURN LEFT INTO JOUBERT STREET, TURN RIGHT INTO LAINGSNEK STREET, PROCEED STRAIGHT INTO N11, PROCEED STRAIGHT AND TURN RIGHT INTO ALLEN STREET IN NEW CASTLE, INTO NEWCASTLE TAXI RANK DROP OFF, TURN LEFT INTO ALLEN STREET, PROCEED STRAIGHT AND JOIN N11, PROCEED STRAIGHT AND TURN LEFT INTO R68, TURN LEFT INTO R621, PROCEED STRAIGHT INTO KARREL LANDMAN STREET, TURN LEFT INTO VICTORIA STREET, INTO DUNDEE TAXI RANK DROP OFF, PROCEED STRAIGHT INTO R34, PROCEED STRAIGHT AND PASS KNGSLEY, BLOODRIVER, PROCEED STRAIGHT INTO CHURH STREET, TURNLEFT INTO VRYHEID TAXI RANK DROP OFF AND LOAD AND RETURN BACK SAME ROUTE TO BENONI STATION TAXI RANK.
- 7.1.1.2 BENONI STATION TAXI RANK (Origin), Kwamhlanga (Kwamahlanga) (Destination) -GPEMM(BTALD)0101(1000P18201D610198778)FROM BENONI STATION TAXI RANK LOAD,PROCEED STRAIGHT INTO LUTON ROAD,TURN LEFT INTO LIVERPOOL ROAD,TURN RIGHT INTO HARPUR AVENUE,TURN RIGHT INTO VOORTREKKER STREET,TURN LEFT INTO RANGEVIEW ROAD,PROCEED STRAIGHT AND JOIN SNAKE ROAD,PROCEED STRAIGHT AND JOIN PRETORIA ROAD,PROCEED STRAIGHT AND JOIN R25,BAPSFONTEIN ROAD,TURN LEFT INTO R568,PROCEED STRAIGHT INTO EKANGALA DROP OFF ALONG THE ROUTE,PROCEED

STRAIGHT INTO KWAMHLANGA DROP OFF ALONG THE ROUTE, PROCEED STRAIGHT AND TURN RIGHT INTO KWA MHLANGA TAXI RANK DROP OFF AND LOAD AND RETURN BACK SAME ROUTE TO BENONI STATION TAXI RANK.

- 7.1.1.2 BENONI STATION TAXI RANK (Origin), BARCELONA TAXI RANK (Destination) -GPEMMBTA0127(1000P81000PM10051005)FROM BENONI STATION TAXI RANK LOAD, TURN LEFT INTO LURTON ROAD, TURN LEFT INTO LIVERPOOL ROAD, TURN RIGHT INTO HAPUR AVENUE, TURN LEFT INTO BUNYAN STREET, TURN RIGHT INTO N12, OFF-RAMP AND TURN LEFT INTO PUTFONTEIN ROAD DROP OFF AND LOAD, TURN LEFT INTO R51 DROP OFF AND LOAD, PROCEED STRAIGHT INTO DURANT ROAD DROP OFF AND LOAD, PROCEED STRAIGHT INTO MORGAN TEBATABA ROAD DROP OFF AND LOAD, PROCEED STRAIGHT INTO BARCELONA TAXI RANK DROP OFF AND LOAD AND RETURN BACK SAME ROUTE TO BENONI STATION TAXI RANK,
- 7.1.1.2 BENONI STATION TAXI RANK (Origin), KEMPTON PARK STATION TAXI RANK (Destination) -GPEMMBTA0128(1000J41000P800051006)FROM BENONI STATION TAXI RANK LOAD, TURN LEFT INTO LURTON ROAD, TURN LEFT INTO LIVERPOOL ROAD, TURN RIGHT INTO HAPUR AVENUE, TURN LEFT INTO BUNYAN STREET , PROCEED STRAIGHT INTO GREAT NORTH ROAD, POMONA M32, TURN LEFT INTO ALBERTROSS ROAD, TURN RIGHT INTO LANGHOVEN STREET, TURN LEFT INTO CENTRAL AVENUE, TURN LEFT INTO PRETORIA ROAD, TURN RIGHT INTO KEPMTON PARK STATION TAXI RANK DROP OFF AND LOAD AND RETURN BACK SAME ROUTE TO BENONI STATION TAXI RANK.
- 7.1.1.2 BENONI STATION TAXI RANK (Origin), OAKMORE STATION TAXI RANK (Destination) -GPEMMBTA0129(1000P81000OS00051007)FROM BENONI STATION TAXI RANK LOAD, TURN LEFT INTO LURTON ROAD, TURN LEFT INTO LIVERPOOL ROAD, TURN RIGHT INTO HARPUR AVENUE, TURN LEFT INTO BUNYAN STREET, PROCEED STRAIGHT INTO GREAT NORTH ROAD, TURN RIGHT INTO HIGH ROAD, PROCEED STRAIGHT INTO R23, TURN RIGHT INTO WORTHS STREET, TURN LEFT INTO OAKMORE STATION TAXI RANK DROP OFF AND LOAD AND RETURN BACK SAME ROUTE TO BENONI STATION TAXI RANK.
- 7.1.1.2 DAVEYTON MAIN TAXI RANK (Origin), APEX-INDUSTRIES TAXI RANK (Destination) -GPEMMBTA0130(1000J11000P500051009)FROM DAVEYTON TAXI RANK LOAD,TURN RIGHT INTO EISELEN STREET, PROCEED STRAIGHT INTO HEALD STREET,PROCEED STRAIGHT INTO DAVEYTON ROAD,TURN LEFT INTO MAIN REEF ROAD,TURN RIGHT INTO APEX ROAD DROP OFF AND LOAD,TURN LEFT INTO DE TROIT ROAD,TURN RIGHT INTO APEX STREET,IN APEX INDUSTRIES DROP OFF AND LOAD AND RETURN BACK SAME ROUTE TO DAVEYTON TAXI RANK.
- 7.1.1.2 DAVEYTON CENTRAL TAXI RANK (Origin), ATLASVILLE TAXI RANK (Destination) -GPEMMBTA0134(1000P81000P700050995)FROM DAVEYTON CENTRAL TAXI RANK LOAD, PROCEED STRAIGHT INTO TURTON STREET, PROCEED STRAIGHT AND JOIN LURRIE ROAD, TURN LEFT INTO KERK STREET, TURN LEFT INTO R51 PAUL KRUGER ROAD, DROP OFF AND LOAD, TURN RIGHT INTO BEDFONTEIN ROAD DROP OFF AND LOAD, TURN RIGHT INTO N12, OFF RAMP AND TURN RIGHT INTO ATLAS ROAD DROP OFF AND LOAD ALONG THE ROUTE, TURN RIGHT INTO FINCH ROAD, TURN LEFT INTO ATLAS TAXI RANK DROP OFF AND LOAD AND RETURN BACK SAME ROUTE TO DAVEYTON CENTRAL TAXI RANK.
- 7.1.1.3 BARCELONA TAXI RANK (Origin), RYNFIELD TEMPORARY ALLOCATED TAXI RANK (Destination) -GPEMMBTA0133(1000PD1203E900050994)FROM BARCELONA TAXI RANK LOAD, PROCEED STRAIGHT INTO MORGAN MTEBATEBA ROAD, PROCEED STRAIGHT INTO DURANT ROAD, PROCEED STRAIGHT INTO SPRINGS ROAD DROP OFF AND LOAD, TURN LEFT INTO PRETORIA ROAD DROP OFF AND LOAD, PROCEED STRAIGHT INTO HASSIE PARK IN RYNFIELD DROP OFF AND LOAD AND RETURN BACK SAME ROUTE TO BARCELONA TAXI RANK.
- 7.1.1.3 LAS VEGAS TAXI RANK (ETWATWA) (Origin), SPRINGS STATION MAIN TAXI RANK (Destination) -GPEMMBTA0132(1000BX1000P500050993)FROM LASVEGAS TAXI RANK (ETWATWA) LOAD, TURN LEFT INTO EISELEN STREET, TURN RIGHT INTO R555, PROCEED STRAIGHT INTO PANSY STREET, PROCEED STRAIGHT INTO MAIN WELGEDACHT DROP OFF AND LOAD, TURN LEFT INTO R29 SPRINGS ROAD DROP OFF AND LOAD, TURN RIGHT INTO SECOND STREET DROP OFF AND LOAD, PROCEED STRAIGHT INTO SPRINGS STATION TAXI RANK DROP OFF AND LOAD AND RETURN BACK SAME ROUTE TO LASVEGAS TAXI RANK(ETWATWA).
- 7.1.1.3 LAKESIDE TAXI RANK (Lake Side Mall) (Origin), DUNGENI (Daveyton) (Destination) -GPEMMBTA0102(1000P21383T900050992)FROM LAKESIDE MALL TAXI RANK LOAD, TURN LEFT INTO VOORTREKKER STREET, TURN LEFT INTO KEMPSTON STREET, TURN RIGHT INTO WILLSTEAD STREET, TURN LEFT INTO PRINCESS STREET, PROCEED STRAIGHT AND JOIN NEW MODDE ROAD, TURN LEFT INTO DAVEYTON ROAD, PROCEED STRAIGHT INTO HEALD STREET DROP OFF AND LOAD, PROCEED STRAIGHT INTO MATHEWSON STREET DROP OFF AND LOAD, PROCEED STRAIGHT INTO BRITS STREET DROP OFF AND LOAD, U-TURN AT MATHEWSON STREET, TURN LEFT INTO SEHOKO STREET DROP OFF AND LOAD, PROCEED STRAIGHT INTO THONGA STREET DROP OFF AND LOAD, TURN LEFT INTO DUNGENI STREET DROP OFF AND LOAD, U-TURN AT DUNGENI STREET, INTO EISELEN STREET DROP OFF AND LOAD AND RETURN BACK SAME ROUTE TO LAKESIDE TAXI RANK.

- 7.1.1.3 BENONI STATION TAXI RANK (Origin), BARCELONA TAXI RANK (Destination) -GPEMMBTA0119(1000P11000PD00050981)FROM BENONI STATION TAXI RANK LOAD,TURN LEFT INTO LURTON ROAD,TURN LEFT INTO LIVERPOOL ROAD,TURN RIGHT INTO HAPUR AVENUE,TURN LEFT INTO BUNYAN STREET,TURN RIGHT INTO N12, OFF-RAMP AND TURN LEFT INTO PUTFONTEIN ROAD DROP OFF AND LOAD,TURN LEFT INTO R51 DROP OFF AND LOAD,PROCEED STRAIGHT INTO DURANT ROAD DROP OFF AND LOAD,PROCEED STRAIGHT INTO MORGAN TEBATABA ROAD DROP OFF AND LOAD,PROCEED STRAIGHT INTO BARCELONA TAXI RANK DROP OFF AND LOAD AND RETURN BACK SAME ROUTE TO BENONI STATION TAXI RANK.
- 7.1.1.3 ETWATWA EAST LASVEGAS TAXI RANK (Origin), BENONI TRAFFIC CIRCLE CORNER OF LIVERPOOL, BIRNMINGHAM & READING STREET (Destination) - GPEMMBTA0116(1000P81000XP00050977)FROM ETWATWA EAST LASVEGAS TAXI RANK LOAD,INTO EISELEN STREET,PROCEED STRAIGHT AND TURN RIGHT INTO MADIKIZELA STREET,TURN RIGHT INTO HOLLFONTEIN PROCEED STRAIGHT AND JOIN N12, OFF RAMP INTO SNAKE ROAD TURN RIGHT INTO NEW MODDER ROAD,PROCEED STRAIGHT AND JOIN AMPHILL ROAD DROP OFF AND LOAD, TURN LEFT INTO TOM JONES STREET DROP OFF AND LOAD,TURN RIGHT INTO HAPUR AVENUE DROP OFF AND LOAD, TURN LEFT INTO LIVERPOOL ROAD,TURN RIGHT INTO LURTON ROAD DROP OFF AND LOAD,TURN LEFT INTO BIRMINGHAM ROAD DROP OFF AND LOAD,PROCEED STRAIGHT INTO TRAFFIC CIRCLE AT BIRMINGHAM,LIVERPOOL AND READING DROP OFF AND LOAD AND RETURN BACK SAME ROUTE TO ETWATWA EAST LASVEGAS TAXI RANK.
- 7.1.1.3 ETWATWA EAST LASVEGAS TAXI RANK (Origin), HOSPITAL ROAD TAXI RANK (FARAMEYER) (Destination) -GPEMMBTA0105(1001JI1000KP00051274)FROM ETWATWA EAST LASVEGAS TAXI RANK LOAD,PROCEED STRAIGHT EISELEN STREET,TURN RIGHT INTO MADIKIZELA STREET ,PROCEED STRAIGHT AND TURN RIGHT INTO HOLLFONTEIN ROAD,TURN RIGHT INTO N12,OFF RAMP INTO TOM JONES,TURN RIGHT INTO GREAT NORTH ROAD,TURN LEFT INTO MAIN STREET,TURN RIGHT INTO BAYLEY STREET,PROCEED STRAIGHT INTO SOUTH STREET,PROCEED STRAIGHT INTO KEI ROAD,TURN LEFT INTO HOSPITAL ROAD TAXI RANK DROP OFF AND LOAD AND RETURN BACK SAME ROUTE TO THWATHWA EAST LASVEGAS TAXI RANK.
- 7.1.1.3 BARCELONA TAXI RANK & ETWATWA WEST TAXI RANK (Origin), HOSPITAL ROAD TAXI RANK (FARAMEYER) (Destination) - GPEMMBTA0105A1(1000PD1000KP00051275)FROM BARCELONA TAXI RANK LOAD,PROCEED STRAIGHT INTO ETWATWA WEST TAXI RANK LOAD,PROCEED STRAIGHT INTO KOPIE MOTEBANG AVENUE,TURN RIGHT INTO HOLLFONTEIN ROAD,TURN RIGHT INTO N12,OFF RAMP INTO TOM JONES,TURN RIGHT INTO GREAT NORTH ROAD,TURN LEFT INTO MAIN STREET,TURN RIGHT INTO BAYLEY STREET,PROCEED STRAIGHT INTO SOUTHY STREET,PROCEED STRAIGHT INTO KEI ROAD,TURN LEFT INTO HOSPITAL ROAD TAXI RANK DROP OFF AND LOAD AND RETURN BACK SAME ROUTE TO THWATHWA EAST LASVEGAS TAXI RANK.
- 7.1.1.3 ETWATWA EAST LASVEGAS TAXI RANK (Origin), HOSPITAL ROAD TAXI RANK (NORTHMEAD) (Destination) -GPEMMBTA0106(1001JI1000KP00051276)FROM ETWATWA EAST LASVEGAS TAXI RANK LOAD,PROCEED STRAIGHT INTO EISELEN STREET, TURN RIGHT INTO MADIKIZELA STREET,TURN RIGHT INTO HOLLFONTEIN ROAD TURN RIGHT INTO N12,OFF RAMP INTO SNAKE ROAD,TURN RIGHT INTO PRETORIA ROAD,TURN LEFT INTO 11TH STREET,TURN RIGHT INTO O'LLERYMEIL STREET DROP- OFF AND LOAD,PROCEED STRAIGHT INTO STOCKROS STREET,DROP OFF AND LOAD,PROCEED STRAIGHT INTO HANNEKOM STREET DROP OFF AND LOAD ALONG THE ROUTE,PROCEED STRAIGHT INTO OAKS STREET DROP OFF AND LOAD ALONG THE ROUTE,PROCEED STRAIGHT INTO GREAT NORTH ROAD DROP OFF ALONG THE ROUTE,PROCEED STRAIGHT INTO HOSPITAL ROAD DROP OFF,PROCEED STRAIGHT INTO WEBB STREET DROP OFF,PROCEED STRAIGHT INTO HOSPITAL ROAD TAXI RANK DROP OFF AND LOAD AND RETURN BACK SAME ROUTE TO ETWATWA EAST LASVEGAS TAXI RANK.
- 7.1.1.3 LAS VEGAS TAXI RANK (ETWATWA) (Origin), ATLASVILLE TAXI RANK (Destination) -GPEMMBTA0126(1000PE1205LI00051004)FROM LASVEGAS TAXI RANK(ETWATWA) LOAD, TURN LEFT INTO EISELEN STREET, TURN RIGHT INTO MADIKIZELA STREET, TURN RIGHT INTO HOLLFONTEIN ROAD, TURN RIGHT INTO N12, OFF RAMP AND TURN RIGHT INTO ATLAS ROAD DROP OFF AND LOAD, TURN RIGHT INTO FINCH ROAD, TURN LEFT INTO FINCH ROAD DROP OFF AND LOAD AND RETURN BACK SAME ROUTE TO ETWATWA TAXI RANK (ETWATWA).
- 7.1.1.3 DAVEYTON MAIN TAXI RANK (Origin), NORTHMEAD TAXI RANK (Destination) -GPEMMBTA0131(1205LB1000P500050976)FROM DAVEYTON TAXI RANK LOAD, PROCEED STRAIGHT INTO TURTON STREET, PROCEED STRAIGHT INTO LURRIE ROAD, TURN LEFT INTO KERK STREET, TURN LEFT INTO R51, TURN RIGHT INTO PUTFONTEIN ROAD, TURN RIGHT INTO N12, OFF RAMP INTO SNAKE ROAD, TURN RIGHT INTO PRETORIA ROAD, TURN LEFT INTO ELEVENTH STREET, TURN RIGHT INTO O'LERRYMEIL STREET, PROCEED STRAIGHT INTO STOCKROSS STREET, PROCEED STRAIGHT AND JOIN HANNEKOM STREET, PROCEED STRAIGHT INTO WEBB STREET DROP OFF AND LOAD, TURN RIGHT INTO GREAT NBORTH ROAD DROP OFF AND LOAD, TURN LEFT INTO HOSPITAL ROAD DROP OFF AND LOAD, TURN LEFT INTO NORTHMEAD TAXI RANK DROP OFF AND LOAD AND RETURN BACK SAME ROUTE TO DAVEYTON TAXI RANK.
- 7.1.1.4 BENONI STATION TAXI RANK (Origin), PRETORIA BOSMAN STATION TAXI RANK (Destination) -GPEMMBTA0114(1000P71000L810050975)FROM BENONI STATION TAXI RANK LOAD,PROCEED STRAIGHT INTO

LURTON ROAD, TURN LEFT INTO LIVERPOOL STREET, TURN RIGHT INTO HARPUR AVENUE, TURN LEFT INTO BUNYAN STREET, PROCEED STRAIGHT AND JOIN GREAT NORTH ROAD, TURN RIGHT INTO HIGH ROAD, PROCEED STRAIGHT AND JOIN R25 (OLIFANTS ROAD) TURN RIGHT INTO FREEWAY R21, PROCEED STRAIGHT INTO MANDELA DRIVE, TURN LEFT INTO BOSMAN STREET, PROCEED STRAIGHT INTO BOSMAN STATION TAXI RANK DROP OFF AND LOAD AND RETURN BACK SAME ROUTE TO BENONI TAXI RANK.

- 7.1.1.4 ETWATWA WEST TAXI RANK (Origin), HOSPITAL ROAD TAXI RANK (NORTHMEAD) (Destination) -GPEMMBTA0106A1(1001JI1000KP00051277)FROM BARCELONA TAXI RANK LOAD,PROCEED STRAIGHT INTO ETWATWA WEST TAXI RANK LOAD,PROCEED STRAIGHT INTO KOPIE MOTEBANG AVENUE,TURN RIGHT INTO HOLLFONTEIN ROAD,TURN RIGHT INTO N12,OFF RAMP INTO SNAKE ROAD,TURN RIGHT INTO PRETORIA ROAD,TURN LEFT INTO 11TH STREET,TURN RIGHT INTO O'LLERYMEIL STREET DROP- OFF AND LOAD,PROCEED STRAIGHT INTO STOCKROS STREET,DROP OFF AND LOAD,PROCEED STRAIGHT INTO HANNEKOM STREET DROP OFF AND LOAD ALONG THE ROUTE,PROCEED STRAIGHT INTO OAKS STREET DROP OFF AND LOAD ALONG THE ROUTE,PROCEED STRAIGHT INTO OAKS STREET ALONG THE ROUTE,PROCEED STRAIGHT INTO HOSPITAL ROAD DROP OFF,PROCEED STRAIGHT INTO WEBB STREET DROP OFF,PROCEED STRAIGHT INTO HOSPITAL ROAD TAXI RANK DROP OFF AND LOAD AND RETURN BACK SAME ROUTE TO ETWATWA WEST TAXI RANK.
- 7.1.1.4 ETWATWA EAST LASVEGAS TAXI RANK (Origin), DUNSWART STATION TAXI RANK (Destination) -GPEMMBTA0107(1001JI1000J200051278)FROM ETWATWA EAST LASVEGAS TAXI RANK LOAD,PROCEED STRAIGHT INTO EISELEN STREET,TURN RIGHT INTO MADIKIZELA STREET ,PROCEED STRAIGHT AND TURN RIGHT INTO HOLLFONTEIN ROAD,TURN RIGHT INTO N12,OFF RAMP INTO ATLAS ROAD,TURN RIGHT INTO COMMISIONER STREET,PROCEED STRAIGHT INTO DUNSWARD STATION TAXI RANK DROP OFF AND LOAD AND RETURN BACK SAME ROUTE TO THWATHWA EAST LASVEGAS TAXI RANK.
- 7.1.1.4 ETWATWA WEST TAXI RANK (Origin), DUNSWART STATION TAXI RANK (Destination) -GPEMMBTA0107A1(1001JI1000J300051279)FROM BARCELONA TAXI RANK LOAD,PROCEED STRAIGHT INTO TWATWA WEST TAXI RANK LOAD,PROCEED STRAIGHT INTO KOPIE MOTEBANG AVENUE,TURN RIGHT INTO HOLLFONTEIN ROAD,TURN RIGHT INTO N12,OFF RAMP INTO ATLAS ROAD, TURN RIGHT INTO COMMISIONER STREET,PROCEED STRAIGHT INTO DUNSWARD STATION TAXI RANK DROP OFF AND LOAD AND RETURN BACK SAME ROUTE TO TWATWA WEST TAXI RANK.
- 7.1.1.4 DAVEYTON CENTRAL TAXI RANK (Origin), FARAMEYER HOSPITAL ROAD TAXI RANK (Destination) -GPEMMBTA0108(1000P81000KP00051280)FROM DAVEYTON CENTRAL TAXI RANK LOAD,PROCEED STRAIGHT INTO TURTON STREET,PROCEED STRAIGHT AND JOIN LURRIE ROAD,TURN LEFT INTO KERK STREET,PROCEED STRAIGHT INTO KINGSWAY ROAD, TURN RIGHT INTO PUTFONTEIN, PROCEED STRAIGHT INTO N12,TURN LEFT INTO TOM JONES STREET,TURN RIGHT INTO GREAT NORTH ROAD,TURN LEFT INTO MAIN ROAD,TURN RIGHT INTO BAILEY ROAD,PROCEED STRAIGHT AND JOIN MERCURY STREET,TURN RIGHT INTO SOUTHY STREET,PROCEED STRAIGHT INTO KEI STREET,PROCEED STRAIGHT INTO HOSPITAL ROAD TURN LEFT INTO HOSPITAL TAXI RANK DROP OFF AND LOAD AND RETURN BACK SAME ROUTE TO DAVEYTON CENTRAL TAXI RANK.
- 7.1.1.4 LAKESIDE TAXI RANK (Lake Side Mall) (Origin), NORTHMEAD TAXI RANK (Destination) -GPEMMBTA0109(1000P21000J400051281)FROM BENONI LAKESIDE TAXI RANK LOAD, PROCEED STRAIGHT INTO KEMPSTON STREET, TURN RIGHT INTO VOORTREKKER STREET, PROCEED STRAIGHT AND JOIN SEVENTH STREET, TURN RIGHT INTO WEBB STREET, PROCEED STRAIGHT AND JOIN HANNEKOM STREET, TURN LEFT INTO OAK STREET, PROCEED STRAIGHT AND JOIN BENONI ROAD, TURN RIGHT INTO QUEENSBERRY STREET DROP OFF AND LOAD, TURN LEFT AND TURN RIGHT INTO HIGH ROAD, PROCEED STRAIGHT INTO GREAT NORTH ROAD DROP OFF AND LOAD, TURN RIGHT INTO BAILEY STREET DROP OFF AND LOAD, PROCEED STRAIGHT INTO STOCKROSS STREET, PROCEED STRAIGHT INTO SOUTHY STREET DROP OFF AND LOAD, PROCEED STRAIGHT INTO MAIN ROAD , PROCEED STRAIGHT INTO NORTHMEAD TAXI RANK DROP OFF AND LOAD AND RETURN BACK SAME ROUTE BACK TO BENONI LAKESIDE TAXI RANK.
- 7.1.1.4 LAKESIDE TAXI RANK (Lake Side Mall) (Origin), FOURWAY STOP BP GARAGE TEMPORARY ALLOCATED TAXI RANK (BAPSFONTEIN) (Destination) - GPEMMBTA0110(1000P21000P800051282)FROM BENONI LAKESIDE TAXI RANK LOAD, TURN RIGHT INTO VOORTREKKER STREET, PROCEED AND JOIN SEVENTH STREET, TURN RIGHT INTO FIFTH STREET, TURN LEFT INTO PRETORIA ROAD, PROCEED STRAIGHT INTO BAPSFONTEIN FOURWAY STOP BP GARAGE TEMPORARY ALLOCATED TAXI RANK DROP OFF AND LOAD AND RETURN BACK SAME ROUTE TO BENONI LAKESIDE TAXI RANK.
- 7.1.1.4 ETWATWA WEST TAXI RANK (Origin), BENONI TRAFFIC CIRCLE CORNER OF LIVERPOOL, BIRNMINGHAM & READING STREET (Destination) GPEMMBTA0116A1(1001JI1000XP00051288)FROM BARCELONA TAXI RANK LOAD,PROCEED STRAIGHT INTO ETWATWA WEST TAXI RANK LOAD,PROCEED STRAIGHT INTO KOPIE MOTEBANG AVENUE,TURN RIGHT INTO HOLLFONTEIN ROAD,TURN RIGHT INTO N12,OFF RAMP INTO TOM JONES,TURN RIGHT INTO HARPUR STREET DROP OFF AND LOAD,TURN LEFT INTO LIVERPOOL STREET DROP OFF AND LOAD,TURN LEFT INTO BIRMINGHAM ROAD DROP OFF AND LOAD,PROCEED STRAIGHT INTO BIRMINGHAM ROAD DROP OFF AND LOAD,PROCEED STRAIGHT INTO TRAFFIC CIRCLE AT BIRMINGHAM,LIVERPOOL AND READING STREET DROP OFF AND LOAD AND RETURN BACK SAME ROUTE TO ETWATWA WEST TAXI RANK.

- 7.1.1.4 ETWATWA WEST TAXI RANK (Origin), BENONI TRAFFIC CIRCLE CORNER OF LIVERPOOL, BIRNMINGHAM & READING STREET (Destination) GPEMMBTA0116A2(1001JI1000XP00051289)FROM BARCELONA TAXI RANK LOAD,PROCEED STRAIGHT INTO ETWATWA WEST TAXI RANK LOAD,PROCEED STRAIGHT INTO KOPIE MOTEBANG AVENUE,TURN RIGHT INTO HOLLFONTEIN ROAD,TURN RIGHT INTO N12,OFF RAMP INTO SNAKE ROAD,TURN RIGHT INTO NEW MODDER ROAD,PROCEED STRAIGHT AND JOIN AMPHILL ROAD DROP OFF AND LOAD, TURN LEFT INTO KIMBOLTON ROAD DROP OFF AND LOAD,PROCEED STRAIGHT AND JOIN LIVERPOOL ROAD,TURN RIGHT INTO LURTON ROAD DROP OFF AND LOAD,TURN LEFT INTO BIRMINGHAM ROAD DROP OFF AND LOAD,PROCEED STRAIGHT INTO BIRMINGHAM ROAD DROP OFF AND LOAD,PROCEED STRAIGHT INTO TRAFFIC CIRCLE AT BIRMINGHAM,LIVERPOOL AND READING STREET DROP OFF AND LOAD AND RETURN BACK SAME ROUTE TO ETWATWA WEST TAXI RANK.
- 7.1.1.4 LAS VEGAS TAXI RANK (ETWATWA) (Origin), ATLAS TAXI RANK (Destination) -GPEMMBTA0135(1000PE1205LI00051298)FROM LASVEGAS TAXI RANK(ETWATWA) LOAD, TURN LEFT INTO EISELEN STREET, TURN RIGHT INTO MADIKIZELA STREET, TURN RIGHT INTO HOLLFONTEIN ROAD, TURN RIGHT INTO N12, OFF RAMP AND TURN RIGHT INTO ATLAS ROAD DROP OFF AND LOAD, TURN RIGHT INTO FINCH ROAD, TURN LEFT INTO FINCH ROADAT ATLAS TAXI RANK DROP OFF AND LOAD AND RETURN BACK SAME ROUTE TO LASVEGAS TAXI RANK(ETWATWA).
- 7.1.1.5 DAVEYTON MAIN TAXI RANK (Origin), MAMELODI DENNEBOOM TAXI RANK (Destination) -GPEMMBTA0136(1000P81000PM10051299)FROM DAVEYTON MAIN TAXI RANK LOAD, TURN LEFT INTO EISELEN STREET, TURN LEFT INTO TURTON STREET PROCEED STRAIGHT AND JOIN LURRIE ROAD, TURN RIGHT INTO KERK STREET, TURN LEFT INTO GELDENHUIS ROAD, TURN RIGHT INTO R25 BAPSFONTEIN ROAD, TURN LEFT INTO WAPADRAND LYNWOOD ROAD, PROCEED STRAIGHT INTO SIMON VERMOOD ROAD, TURN RIGHT INTO WATLOO ROAD TURN RIGHT INTO TSAMAYA ROAD, TURN RIGHT INTO MAMELODI DENNEBOOM TAXI RANK DROP 0FF AND LOAD AND RETURN BACK SAME TO DAVEYTON MAIN TAXI RANK.
- 7.1.1.5 NORTHMEAD MALL TAXI RANK (Origin), DAVEYTON MAIN TAXI RANK (Destination) -GPEMMBTA0139(1000J41000P800051300)FROM NORTHMEAD MALL TAXI RANK LOAD, PROCEED STRAIGHT INTO SECOND STREET, TURN LEFT INTO FIFTH STREET, TURN RIGHT INTO SNAKE ROAD, TURN LEFT INTO N12, OFF-RAMP AND TURN LEFT INTO R51 PAUL KRUGER ROAD, TURN RIGHT INTO KINGSWAY ROAD, TURN LEFT INTO HEALD ROAD DROP OFF AND LOAD, TURN LEFT INTO PASWANE STREET DROP OFF AND LOAD, TURN LEFT INTO NGOMANE STREET DROP OFF AND LOAD, TURN RIGHT INTO SEHOKO STREET DROP OFF AND LOAD, PROCEED STRAIGHT INTO SIGALO STREET DROP OFF AND LOAD ALONG THE ROUTE, PROCEED STRAIGHT INTO TONGA STREET DROP 0FF ALONG THE ROUTE , PROCEED STRAIGHT INTO RAMZA STREET DROP OFF AND LOAD ALONG THE ROUTE, PROCEED STRAIGHT INTO DUNGENI STREET DROP OFF AND LOAD ALONG THE ROUTE, TURN RIGHT INTO GUMEDE STREETDROP OFF AND LOAD ALONG THE ROUTE, PROCEED STRAIGHT INTO TURTON STREET DROP OFF AND LOAD, PROCEED STRAIGHT INTO MOCKE STREET DROP OFF AND LOAD ALONG THE ROUTE, PROCEED STRAIGHT INTO EISELEN STREET DROP OFF AND LOAD, TURN RIGHT INTO SEYISO STREET DROP OFF AND LOAD TURN RIGHT INTO MOLOKO STREET DROP OFF AND LOAD, TURN RIGHT INTO INAMA STREET DROP OFF AND LOAD, TURN LEFT INTO EISELEN STREET DROP OFF AND LOAD ALONG THE ROUTE, PROCEED STRAIGHT INTO DAVEYTON MAIN TAXI RANK DROP OFF AND LOAD AND RETURN BACK SAME ROUTE TO NORTHMEAD MALL TAXI RANK.
- 7.1.1.5 DAVEYTON MAIN TAXI RANK (Origin), SPRINGS STATION MAIN TAXI RANK (Destination) -GPEMMBTA0142(1000P81000OS00051301)FROM DAVEYTON STATION TAXI RANK LOAD,TURN RIGHT INTO EISELEN STREET, PROCEED STRAIGHT INTO HEALD ROAD,TURN RIGHT INTO KINGSWAY ROAD,TURN LEFT INTO R51 PAUL KRUGER ROAD,TURN LEFT INTO FOURTH AVENUE DROP OFF AND LOAD,TURN RIGHT INTO FIRST AVENUE DROP OFF AND LOAD,TURN LEFT INTO FIRST STREET DROP OFF AND LOAD,PROCEED STRAIGHT INTO SPRINGS STATION TAXI RANK DROP OFF AND LOAD AND RETURN BACK SAME ROUTE TO DAVEYTON MAIN TAXI RANK.
- 7.1.1.5 DUNSWART STATION TAXI RANK (Origin), KINGSWAY TAXI RANK (Destination) -GPEMMBTA0151(1000J31000P500051302)FROM DUNSWART STATION TAXI RANK LOAD, TURN LEFT INTO LINCOLN STREET, TURN RIGHT INTO BENLEY STREET, TURN LEFT INTO READING ROAD, TURN LEFT INTO LANCASTER STREET, TURN LEFT INTO R23, TURN RIGHT INTO MAIN REEF ROAD, TURN LEFT INTO R29, TURN LEFT INTO R51, DROP OFF AND LOAD, TURN LEFT INTO KINGSWAY TAXI RANK DROP OFF LOAD AND RETURN BACK SAME ROUTE TO DUNSWART STATION TAXI RANK.
- 7.1.1.5 ACTONVILLE CIRCLE TAXI RANK (Origin), KINGSWAY TAXI RANK (Destination) -GPEMMBTA0153(1000BW1000P500051303)FROM ACTONVILLE CIRCLE TAXI RANK LOAD,PROCEED STRAIGHT INTO READING ROAD,TURN LEFT INTO LANCASTER ROAD,TURN LEFT INTO R23,TURN RTGHT INTO MAIN REEF ROAD,TURN LOEFT INTO R29,TURN LEFT INTO R51, DROP OFF AND LOAD,TURN LEFT INTO KINGSWAY TAXI RANK DROP OFF AND LOAD AND RETURN BACK SAME ROUTE TO ACTONVILLE CIRCLE TAXI RANK.
- 7.1.1.5 MAHAMBA TAXI RANK (Origin), KINGSWAY TAXI RANK (Destination) -GPEMMBTA0154(1000BX1000P500051304)FROM APEX INDUSTRIAL TEMPORARY ALLOCATED TAXI RANK LOAD, PROCEED STRAIGHT INTO APEX STREET, TURN RIGHT INTO DE TROIT ROAD, PROCEED STRAIGHT INTO APEX ROAD, TURN LEFT INTO MAIN REEF ROAD, TURN RIGHT INTO R29, TURN LEFT INTO R51 DROP

OFF AND LOAD, TURN LEFT INTO KINGSWAY TAXI RANK DROP OFF AND LOAD AND RETURN BACK SAME ROUTE TO APEX INDUSTRIAL TEMPORARY ALLOCATED TAXI RANK.,

- 7.1.1.5 BARCELONA TAXI RANK (Origin), RYNFIELD TEMPORARY ALLOCATED TAXI RANK (Destination) -GPEMMBTA0155(1000PD1203E900051305)FROM BARCELONA TAXI RANK LOAD, PROCEED STRAIGHT INTO MORGAN MTEBATEBA ROAD, PROCEED STRAIGHT INTO DURANT ROAD, PROCEED STRAIGHT INTO SPRINGS ROAD DROP OFF AND LOAD, TURN LEFT INTO PRETORIA ROAD DROP OFF AND LOAD, PROCEED STRAIGHT INTO HASSIE PARK IN RYNFIELD DROP OFF AND LOAD AND RETURN BACK SAME ROUTE TO BARCELONA TAXI RANK.
- 7.1.1.5 DAVEYTON MAIN TAXI RANK (Origin), PRETORIA LONG DISTANCE TAX RANK (Destination) -GPEMMBTA0156(1000P81001FJ10051306)FROM DAVEYTON TAXI RANK LOAD,PROCEED STRAIGHT INTO EISELEN STREET,TURN LEFT INTO TURTON STREET,PROCEED STRAIGHT INTO LURRIE ROAD,TURN RIGHT INTO KERK STREET,TURN LEFT INTO GELDENHUIS STREET R32,PROCEED STRAIGHT INTO BIRCH ROAD,PROCEED STRAIGHT AND JOIN ELMA ROAD,PROCEED STRAIGHT AND JOIN THIRD STREET,TURN RIGHT INTO R23,TURN RIGHT INTO R21,PROCEED STRAIGHT INTO MANDELA DRIVE,TURN LEFT INTO BOSMAN STREET,PROCEED STRAIGHT INTO PRETORIA LONG DISTANCE TAXI RANK DROP OFF AND LOAD,AND RETURN BACK SAME ROUTE TO DAVEYTON TAXI RANK.
- 7.1.1.5 DAVEYTON CENTRAL TAXI RANK (Origin), ETWATWA EAST LASVEGAS TAXI RANK (Destination) -GPEMMBTA0158(1000P61001JI00051307)FROM DAVEYTON MAIN TAXI RANK LOAD, TURN LEFT INTO EISELEN STREET,TURN RIGHT INTO EISELEN STREET,TURN LEFT INTO KOPPIE MOTIBANG STREET DROP OFF AND LOAD,PROCEED STRAIGHT INTO LONDON CITY STREET DROP OFF AND LOAD,TURN LEFT INTO NGUNGUNYANE STREET DROP OFF AND LOD,TURN RIGHT ITO EMPILWENI STREET DROP OFF AND LOAD,PROCEED STRAIGHT INTO STATION STREET DROP OFF AND LOAD,TURN LEFT INTO BROP OFF AND LOAD,TURN LEFT INTO CHRIS HANI DRIVE DROP OFF AND LOAD, TURN RIGHT INTO MADIKIZELA ROAD DROP OFF AND LOAD,TURN RIGHT INTO GUINEA FOUL STREET DROP OFF AND LOAD,PROCEED STRAIGHT INTO MAIN STREET DROP OFF AND LOAD,TURN LEFT INTO EISELEN STREET DROP OFF AND LOAD,TURN RIGHT INTO CHRIS HANI DRIVE DROP OFF AND LOAD, TURN RIGHT INTO MADIKIZELA ROAD DROP OFF AND LOAD,TURN RIGHT INTO GUINEA FOUL STREET DROP OFF AND LOAD,PROCEED STRAIGHT INTO MAIN STREET DROP OFF AND LOAD,TURN LEFT INTO EISELEN STREET DROP OFF AND LOAD TURN RIGHT INTO ETWATWA EAST (LASVEGAS) TAXI RANK DROP OFF AND LOAD AND RETURN BACK SAME ROUTE TO DAVEYTON MAIN TAXI RANK.
- 7.1.1.5 BENONI STATION TAXI RANK (Origin), DAVEYTON MAIN TAXI RANK (Destination) -GPEMMBTA0113(1000XP1001FJ10050974)FROM BENONI STATION TAXI RANK LOAD, TURN LEFT INTO LIVERPOOL ROAD, TURN RIGHT INTO HARPER AVENUE, TURN RIGHT INTO VOORTREKKER STREET, TURN LEFT INTO SNAKE ROAD, TURN RIGHT INTO MAIN REEF ROAD, TURN LEFT INTO DAVEYTON ROAD, PROCEED STRAIGHT AND JOIN HEALD STREET, PROCEED STRAIGHT INTO PHASWANE STREET DROP OFF AND LOAD, PROCEED STRAIGHT INTO NGOMANE STREET DROP OFF AND LOAD, PROCEED STRAIGHT INTO DUNGENI STREET DROP OFF AND LOAD, PROCEED STRAIGHT INTO SEHOKO STREET DROP OFF AND LOAD, PROCEED STRAIGHT INTO MOCKE STREET DROP OFF AND LOAD, PROCEED STRAIGHT INTO RAMZA STREET DROP OFF AND LOAD, PROCEED STRAIGHT INTO SEHOKO STREET DROP OFF AND LOAD, PROCEED STRAIGHT INTO MOCKE STREET DROP OFF AND LOAD, PROCEED STRAIGHT INTO RAMZA STREET DROP OFF AND LOAD, PROCEED STRAIGHT INTO ITHONGA STREET DROP OFF AND LOAD, PROCEED STRAIGHT INTO ISIGALO STREET DROP OFF AND LOAD, PROCEED STRAIGHT INTO GUMEDE STREET DROP OFF AND LOAD, PROCEED STRAIGHT INTO TURTON STREET DROP OFF AND LOAD, PROCEED STRAIGHT INTO MOLOKO STREET DROP OFF AND LOAD, PROCEED STRAIGHT INTO EISELEN STREET DROP OFF AND LOAD, TURN LEFT INTO SEYISO STREET, TURN RIGHT INTO MOLOKO STREET, TURN RIGHT INTO INAMA STREET, TURN LEFT INTO EISELEN STREET, PROCEED STRAIGHT INTO DAVEYTON MAIN TAXI RANK DROP OFF AND LOAD AND RETURN BACK SAME ROUTE TO BENONI STATION TAXI RANK.
- 7.1.1.6 BENONI MARKET TAXI RANK (Origin), MAMKELI STREET TEMPORARY ALLOCATED TAXI RANK (WATTVILLE) (Destination) - GPEMMBTA0115(1000XP1000P100050973)FROM BENONI MARKET TAXI RANK LOAD, TURN RIGHT INTO LURTON ROAD, TURN LEFT INTO BIRMINGHAM ROAD, TURN RIGHT INTO READING ROAD, PROCEED STRAIGHT AND JOIN MABUYA STREET DROP OFF AND LOAD, TURN LEFT INTO DUBE STREET DROP OFF AND LOAD, PROCEED STRAIGHT AND TURN RIGHT INTO XABA STREET DROP OFF AND LOAD, PROCEED STRAIGHT INTO MAMKELI STREET DROP OFF AND LOAD AND RETURN BACK SAME ROUTE TO BENONI MARKET TAXI RANK.
- 7.1.1.6 DAVEYTON MAIN TAXI RANK (Origin), DUNSWART STATION TAXI RANK (Destination) -GPEMMBTA0112(1000XP1000P800050972)FROM DAVEYTON MAIN TAXI RANK LOAD,PROCEED STRAIGHT INTO EISELEN STREET,PROCEED STRAIGHT AND JOIN HEALD STREET,PROCEED STRAIGHT INTO DAVEYTON ROAD,TURN RIGHT INTO NEW MODDER ROAD,PROCEED STRAIGHT AND JOIN AMPHILL AVENUE,PROCEED STRAIGHT AND JOIN MAIN REEF ROAD,TURN LEFT INTO COMMISSIONER STREET,TURN RIGHT INTO DUNSWART TAXI RANK DROP OFF AND LOAD AND RETURN BACK SAME ROUTE TO DAVEYTON MAIN TAXI RANK.
- 7.1.1.6 BARCELONA TAXI RANK (Origin), DUNSWART STATION TAXI RANK (Destination) -GPEMMBTA0111(1000P81000J100050971)FROM BARCELONA TAXI RANK LOAD, PROCEED STRAIGHT INTO ETWATWA WEST TAXI RANK LOAD,PROCEED STRAIGHT INTO KOPIE MOTEBANG AVENUE,TURN RIGHT INTO HOLLFONTEIN ROAD,TURN RIGHT INTO N12,OFF RAMP INTO ATLAS ROAD, TURN RIGHT INTO COMMISIONER STREET,PROCEED STRAIGHT INTO DUNSWARD STATION TAXI RANK DROP OFF AND LOAD AND RETURN

BACK SAME ROUTE TO BARCELONA TAXI RANK.

- 7.1.1.6 DAVEYTON MAIN TAXI RANK (Origin), OAKMORE STATION TAXI RANK (Destination) -GPEMMBTA0118(1000J21000J300050980)FROM DAVEYTON MAIN TAXI RANK LOAD, TURN RIGHT INTO EISELEN STREET, PROCEED STRAIGHT INTO HEALD STREET, TURN RIGHT INTO KINGSWAY ROAD, TURN RIGHT INTO R51, TURN LEFT INTO SPRINGS ROAD, PROCEED STRAIGHT AND TURN RIGHT INTO PRETORIA ROAD, TURN LEFT INTO PUTFONTEIN ROAD, TURN RIGHT INTO R23, TURN RIGHT INTO OLD PRETORIA ROAD, TURN LEFT INTO OAKMOOR STATION TAXI RANK DROP OFF AND LOAD AND RETURN BACK SAME ROUTE TO DAVEYTON MAIN TAXI RANK.
- 7.2.) Current List of Routes
- 7.2.1.) Minibus taxi-type service
- 7.2.1.1. ETWATWA EAST LASVEGAS TAXI RANK (Origin), HOSPITAL ROAD TAXI RANK (FARAMEYER) (Destination) -GPEMMBTA0105(1001JI1000KP00051274)FROM ETWATWA EAST LASVEGAS TAXI RANK LOAD,PROCEED STRAIGHT EISELEN STREET,TURN RIGHT INTO MADIKIZELA STREET ,PROCEED STRAIGHT AND TURN RIGHT INTO HOLLFONTEIN ROAD,TURN RIGHT INTO N12,OFF RAMP INTO TOM JONES,TURN RIGHT INTO GREAT NORTH ROAD,TURN LEFT INTO MAIN STREET,TURN RIGHT INTO BAYLEY STREET,PROCEED STRAIGHT INTO SOUTH STREET,PROCEED STRAIGHT INTO KEI ROAD,TURN LEFT INTO HOSPITAL ROAD TAXI RANK DROP OFF AND LOAD AND RETURN BACK SAME ROUTE TO THWATHWA EAST LASVEGAS TAXI RANK.
- 7.2.1.2. BARCELONA TAXI RANK & ETWATWA WEST TAXI RANK (Origin), HOSPITAL ROAD TAXI RANK (FARAMEYER) (Destination) - GPEMMBTA0105A1(1000PD1000KP00051275)FROM BARCELONA TAXI RANK LOAD,PROCEED STRAIGHT INTO ETWATWA WEST TAXI RANK LOAD,PROCEED STRAIGHT INTO KOPIE MOTEBANG AVENUE,TURN RIGHT INTO HOLLFONTEIN ROAD,TURN RIGHT INTO N12,OFF RAMP INTO TOM JONES,TURN RIGHT INTO GREAT NORTH ROAD,TURN LEFT INTO MAIN STREET,TURN RIGHT INTO BAYLEY STREET,PROCEED STRAIGHT INTO SOUTHY STREET,PROCEED STRAIGHT INTO KEI ROAD,TURN LEFT INTO HOSPITAL ROAD TAXI RANK DROP OFF AND LOAD AND RETURN BACK SAME ROUTE TO THWATHWA EAST LASVEGAS TAXI RANK.
- 7.2.1.3. ETWATWA EAST LASVEGAS TAXI RANK (Origin), HOSPITAL ROAD TAXI RANK (NORTHMEAD) (Destination) -GPEMMBTA0106(1001JI1000KP00051276)FROM ETWATWA EAST LASVEGAS TAXI RANK LOAD,PROCEED STRAIGHT INTO EISELEN STREET, TURN RIGHT INTO MADIKIZELA STREET,TURN RIGHT INTO HOLLFONTEIN ROAD TURN RIGHT INTO N12,OFF RAMP INTO SNAKE ROAD ,TURN RIGHT INTO PRETORIA ROAD,TURN LEFT INTO 11TH STREET,TURN RIGHT INTO O'LLERYMEIL STREET DROP- OFF AND LOAD,PROCEED STRAIGHT INTO STOCKROS STREET,DROP OFF AND LOAD,PROCEED STRAIGHT INTO HANNEKOM STREET DROP OFF AND LOAD ALONG THE ROUTE,PROCEED STRAIGHT INTO OAKS STREET DROP OFF AND LOAD ALONG THE ROUTE,PROCEED STRAIGHT INTO GREAT NORTH ROAD DROP OFF ALONG THE ROUTE,PROCEED STRAIGHT INTO HOSPITAL ROAD DROP OFF,PROCEED STRAIGHT INTO WEBB STREET DROP OFF,PROCEED STRAIGHT INTO HOSPITAL ROAD TAXI RANK DROP OFF AND LOAD AND RETURN BACK SAME ROUTE TO ETWATWA EAST LASVEGAS TAXI RANK.
- 7.2.1.4. ETWATWA WEST TAXI RANK (Origin), HOSPITAL ROAD TAXI RANK (NORTHMEAD) (Destination) -GPEMMBTA0106A1(1001JI1000KP00051277)FROM BARCELONA TAXI RANK LOAD,PROCEED STRAIGHT INTO ETWATWA WEST TAXI RANK LOAD,PROCEED STRAIGHT INTO KOPIE MOTEBANG AVENUE,TURN RIGHT INTO HOLLFONTEIN ROAD,TURN RIGHT INTO N12,OFF RAMP INTO SNAKE ROAD,TURN RIGHT INTO PRETORIA ROAD,TURN LEFT INTO 11TH STREET,TURN RIGHT INTO O'LLERYMEIL STREET DROP- OFF AND LOAD,PROCEED STRAIGHT INTO STOCKROS STREET,DROP OFF AND LOAD,PROCEED STRAIGHT INTO HANNEKOM STREET DROP OFF AND LOAD ALONG THE ROUTE,PROCEED STRAIGHT INTO OAKS STREET DROP OFF AND LOAD ALONG THE ROUTE,PROCEED STRAIGHT INTO OAKS STREET DROP OFF AND LOAD ALONG THE ROUTE,PROCEED STRAIGHT INTO WEBB STREET DROP OFF,PROCEED STRAIGHT INTO HOSPITAL ROAD DROP OFF AND LOAD AND RETURN BACK SAME ROUTE TO ETWATWA WEST TAXI RANK.
- 7.2.1.5. ETWATWA EAST LASVEGAS TAXI RANK (Origin), DUNSWART STATION TAXI RANK (Destination) -GPEMMBTA0107(1001JI1000J200051278)FROM ETWATWA EAST LASVEGAS TAXI RANK LOAD,PROCEED STRAIGHT INTO EISELEN STREET,TURN RIGHT INTO MADIKIZELA STREET ,PROCEED STRAIGHT AND TURN RIGHT INTO HOLLFONTEIN ROAD,TURN RIGHT INTO N12,OFF RAMP INTO ATLAS ROAD,TURN RIGHT INTO COMMISIONER STREET,PROCEED STRAIGHT INTO DUNSWARD STATION TAXI RANK DROP OFF AND LOAD AND RETURN BACK SAME ROUTE TO THWATHWA EAST LASVEGAS TAXI RANK.
- 7.2.1.6. ETWATWA WEST TAXI RANK (Origin), DUNSWART STATION TAXI RANK (Destination) -GPEMMBTA0107A1(1001JI1000J300051279)FROM BARCELONA TAXI RANK LOAD,PROCEED STRAIGHT INTO TWATWA WEST TAXI RANK LOAD,PROCEED STRAIGHT INTO KOPIE MOTEBANG AVENUE,TURN RIGHT INTO HOLLFONTEIN ROAD,TURN RIGHT INTO N12,OFF RAMP INTO ATLAS ROAD, TURN RIGHT INTO COMMISIONER STREET,PROCEED STRAIGHT INTO DUNSWARD STATION TAXI RANK DROP OFF AND LOAD AND RETURN BACK SAME ROUTE TO TWATWA WEST TAXI RANK.

7.2.1.7. ETWATWA WEST TAXI RANK (Origin), BENONI TRAFFIC CIRCLE CORNER OF LIVERPOOL, BIRNMINGHAM & READING STREET (Destination) - GPEMMBTA0116A2(1001JI1000XP00051289)FROM BARCELONA TAXI RANK LOAD,PROCEED STRAIGHT INTO ETWATWA WEST TAXI RANK LOAD,PROCEED STRAIGHT INTO KOPIE MOTEBANG AVENUE,TURN RIGHT INTO HOLLFONTEIN ROAD,TURN RIGHT INTO N12,OFF RAMP INTO SNAKE ROAD,TURN RIGHT INTO NEW MODDER ROAD,PROCEED STRAIGHT AND JOIN AMPHILL ROAD DROP OFF AND LOAD, TURN LEFT INTO KIMBOLTON ROAD DROP OFF AND LOAD,PROCEED STRAIGHT AND JOIN LIVERPOOL ROAD,TURN RIGHT INTO LURTON ROAD DROP OFF AND LOAD,TURN LEFT INTO BIRMINGHAM ROAD DROP OFF AND LOAD,PROCEED STRAIGHT INTO BIRMINGHAM ROAD DROP OFF AND LOAD,PROCEED STRAIGHT INTO TRAFFIC CIRCLE AT BIRMINGHAM,LIVERPOOL AND READING STREET DROP OFF AND LOAD AND RETURN BACK SAME ROUTE TO ETWATWA WEST TAXI RANK.

# **JOHANNESBURG**

Address to which representations must be submitted: The Secretary, Local Road Transportation Board, Private Bag X12, Johannesburg, 2000, and the respective applicant.

Adres waarheen vertoë gerig moet word: Die Sekretaris, Plaaslike Padvervoerraad, Privaat Sak X12, Johannesburg, 2000, en die betrokke applikant.

Full particulars in respect of each application are open to inspection at the Local Road Transportation Board's office.

Volle besonderhede ten opsigte van elke aansoek lê ter insae by die Plaaslike Padvervoerraad se kantoor.

ASSOCIATION 5) 1 x 15 (Seating)

3) 691 EMFIHLWENI SECTION, TEMBISA, KEMPTON PARK, 1632 GREATER GERMISTON TAXI

Gazette Number: EKU - New App 31 (10 Sep 2018)

# EKU - NEW APP 31

- 1) AOGPGP0124392 2) SJ DHLAMINI 4801215325082
- 4) not available New OL

6)

- 7.1.) Proposed List of Routes
- 7.1.1.) Minibus taxi-type service
- 7.1.1.1. GERMISTON MAIN TAXI RANK (Origin), Duduza (Duduza) (Destination) -GPEMMGGTA1010(1001MM1000A00185833)FROM GERMISTON STATION RANK TURN LEFT INTO RAILWAY STREET, TURN RIGHT INTO DUNKIRK ROAD, TURN LEFT INTO ELSBURG ROAD,, PROCEED TO OLIVER ROAD, WEBBER ROAD, TURN LEFT INTO N17, OFFRAMP INTO BRAKPAN ROAD, TURN RIGHT INTO ERGO ROAD M45, TURN RIGHT INTO 14TH VAENUE, OFFLOAD AND TURN LEFT INTO VLAKFONTEIN ROAD,TURN RIGHT INTO DUDUZA MAIN TAXI RANK, RETURN BACK THE SAME ROUTE.

B. FROM DEKEMA MALL WADEVILLE TURN RIGHT INTO OSBORN ROAD M53, PROCEED STRAIGHT AND TURN LEFT INTO R554, PPROCEED STRAIGHT AND JOIN M63 SPRINGS ROAD LOAD AND OFFLOAD, TURN RIGHT INTO ERGO ROAD M45, TURN RIGHT INTO 12TH AVENUE, OFFLOAD AND LOAD, PROCEED TO VLAKFONTEIN ROAD OFFLOAD AND LOAD, PROCEED AND JOIN BLACK ROAD TO DUDUZA MAIN TAXI RANK OFFLOD AND LOAD, RETURN BACK THE SAME ROUTE

7.1.1.2. GERMISTON MAIN TAXI RANK (Origin), Duduza (Duduza) (Destination) -GPEMM(GGTA)1010(1001MM1000OA00185829)FROM GERMISTON STATION RANK TURN LEFT INTO RAILWAY STREET, TURN RIGHT INTO DUNKIRK ROAD, TURN LEFT INTO ELSBURG ROAD,, PROCEED TO OLIVER ROAD, WEBBER ROAD, TURN LEFT INTO N17, OFFRAMP INTO BRAKPAN ROAD, TURN RIGHT INTO ERGO ROAD M45, TURN RIGHT INTO 14TH VAENUE, OFFLOAD AND TURN LEFT INTO VLAKFONTEIN ROAD,TURN RIGHT INTO DUDUZA MAIN TAXI RANK, RETURN BACK THE SAME ROUTE.
B. FROM DEKEMA MALL WADEVILLE TURN RIGHT INTO OSBORN ROAD M53, PROCEED STRAIGHT AND TURN

B. FROM DEREMA MALL WADEVILLE TURN RIGHT INTO OSBORN ROAD M53, PROCEED STRAIGHT AND TURN LEFT INTO R554, PPROCEED STRAIGHT AND JOIN M63 SPRINGS ROAD LOAD AND OFFLOAD, TURN RIGHT INTO ERGO ROAD M45, TURN RIGHT INTO 12TH AVENUE, OFFLOAD AND LOAD, PROCEED TO VLAKFONTEIN ROAD OFFLOAD AND LOAD, PROCEED AND JOIN BLACK ROAD TO DUDUZA MAIN TAXI RANK OFFLOD AND LOAD, RETURN BACK THE SAME ROUTE

7.1.1.3. GERMISTON MAIN TAXI RANK (Origin), ALBERTON TAXI RANK (Destination) -

GPEMM(GGTA)1012(1001MM1001OU00185828)FROM GERMISTON TAXI RANK TURN LEFT INTO RAILWAY STREET, TURN RIGHT INTO DUNKIRK ROAD, TURRN LEFT INTO M53 ELSBURG ROAD, PROCEED STRAIGHT AND TURN LEFT INTO VOORTREKKER STREET, TURN LEFT INTO DRUG ROAD, TURN RIGHT INTO M35 ELSPARK ROAD, TURN LEFT INTO R554 BRAKPAN ROAD, OFF LOAD AND LOAD, PROCEED AND TURN RIGHT TO JOIN R550 NIGEL ROAD, PROCEED AND TURN RIGHT INTO M63, PROCEED AND TURN RIGHT TO JOIN NORTH ROAD, TURN LEFT INTO NIGEL TAXI RANK, DROP OFF, PROCEED AND TURN LEFT INTO NORTHERN ROAD, TURN LEFT TO R51, TURN RIGHT TO NANNA STREET TURN LEFT TO ARALA PARK TAXI RANK, DROP OFF AND LOAD, RETURN BACK TO NIGEL TAXI RANK, TURN LEFT TO R51, TURM LEFT TO M63 DUNNO TIAR, TURN LEFT TO N17, TURN RIGHT TO M53 OSBORN ROAD, TURN LEFT TO ELSBURG ROAD, PROCEED AND JOIN PRESIDENT STREET TO JOIN MEYER STREET, TURN RIGHT TO JACK STREET, PROCEED AND JOIN PARK ROAD PROCEED, TURN RIGHT AND JOIN RAILWAY STREET, TURN LEFT INTO GERMISTON TAXI RANK DROP OFF AND LOAD.

ALTERNATIVE: FROM GERMISTON TAXI RANK TURN LEFT INTO RAILWAY STREET, TURN RIGHT INTO DUNKIRK ROAD, TURRN LEFT INTO M53 ELSBURG ROAD, LOAD FROM DEKEMA MALL WADEVILLE TURN LEFT AND RIGHT INTO DEKEMA ROAD, TURN RIGHT TO JOIN OSBORN ROAD M53, TURN LEFT TO JOIN R554 BRAKPAN ROAD, TURN RIGHT INTO M35 RONDEBULT ROAD, LEFT INTO R550 NIGEL ROAD, PROCEED STRAIGHT AND TURN LEFT INTO SONOROR STREET, TURN INTO DUDUZA TAXI RANK OFFLOAD AND LOAD, TURN LEFT ON THE SAME ROUTE AND RIGHT INTO R550 KLIPRIVIER ROAD, TURN RIGHT TO JOIN R103 ALBERTON ROAD, TURN LEFT INTO R554, RIGHT INTO BLACK REEF ROAD, PROCEED STRAIGHT AND JOIN M37, TURN RIGHT INTO DEKEMA ROAD M94 DROP OFF AND LOAD, RETURN THE SAME ROUTE.

- 7.1.1.4. GERMISTON MAIN TAXI RANK (Origin), RANDBURG MAIN TAXI RANK (Destination) -GPEMM(GGTA)1019A(1001MM1001RB10185827)FROM GERMISTON TAXI RANK TURN RIGHT TO PLANTATION ROAD, TURN RIGHT TO HIGH ROAD, TURN LEFT TO PARK ROAD, PROCEED STRAIGHT TO JACK STREET, M2 WEST AND TURN RIGHT TO N3 NORTH FREEWAY OFFRAMP TO MARLBORO DRIVE, TURN LEFT DROP OFF AND LOAD, PROCEED STRAIGHT AND TURN LEFT TO KATHERINE STREET VIA SANDTON DROP AND LOAD AND PROCEED AND TURN RIGHT INTO WILLIAM NICOL DRIVE, TURN LEFT TO REPUBLIC DRIVE, TURN RIGHT INTO JAN SMUTS DRIVE, PROCEED STRAGHT TO RANDBURG TAXI RANK AND RETURN BACK TO GERMISTON THE SANE ROUTE.
- 7.1.1.5. GERMISTON MAIN TAXI RANK (Origin), Chris Hani Informal (Benoni) (Destination) GPEMMGGTA1001 (1001MM1203EJ00185825)GERMISTON MAIN TAXI RANK RONDEBUILT / MAPLETON CHRIS HANI MALL TAXI RANK FROM RONDERBUILT CORNER RATAMELA AND PHILINDABA STREET TURN LEFT INTO PHELINDABA, TURN RIGHT INTO HEIDELBURG ROAD, TURN LEFT INTO LEONDALE ROAD, PROCEED AND JOIN BRICKFIELD ROAD, PROCEED STRAIGHT AND TURN LEFT INTO CHRIS HANI MALL TAXI RANK DROP OFF AND

## LOAD. RETURN BACK THE SAME ROUTE

ROUTE B. FROM MAPLETON TAXI RANK TURN RIGHT LUTHANDO STREET, PROCEED STRAIGHT AND TURN LEFT INTO LEONDALE ROAD, PROCEED AND JOIN BRICKSFIELD ROAD, PROCEED STRAIGHT AND TURN LEFT INTO CHRISHANI MALL TAXI RANK, RETURN BACK THE SAME ROUTE.

- 7.1.1.6. GERMISTON MAIN TAXI RANK (Origin), GELDENHUIS (Germiston Other) (Destination) -GPEMMGGTA0908(1001MM133SMP00185824)FROM GERMISTON STATION TAXI RANK LOAD, TURN RIGHT INTO PLANTATION ROAD,TURN RIGHT INTO RAND ROAD,TURN LEFT INTO PARK ROAD,TURN RIGHT INTO MAYER STREET DROP OFF AND LOAD ALL THE WAY UNTIL GELDENHUIS ROAD ,TURN LEFT INTO JOHANN RISSIK STREET,TURN LEFT INTO WOYGHWOOD ROAD,TURN RIGHT INTO LOBELLA ROAD,TURN LEFT INTO CYDORVIA ROAD, JOIN GELDENHUIS ROAD TEMPORARY ALLOCATED TAXI RANK DROP OFF AND LOAD AND RETURN BACK SAME ROUTE TO GERMISTON STATION TAXI RANK.
- 7.1.1.7. GERMISTON STATION MAIN TAXI RANK (Origin), VEREENIGING TAXIDO JUCTION TAXI RANK (Destination) -GPEMM(GGTA)0908a(1001N31001I310185822)GERMISTON STATION TAXI RANK TAXIDO JUNCTION PLATFORM 37, VEREENIGING FROM GERMISTON STATION TAXI RANK LOAD, TURN TURN RIGHT INTO PLANTATION STREET, TURN RIGHT INTO RAND ROAD, TURN LEFT INTO PARK STREET, TURN LEFT INTO JACK STREET, PROCEED STRAIGHT INTO M2 WEST, TURN RIGHT INTO N3 SOUTH, PROCEED STRAIGHT INTO N12, PROCEED STRAIGHT AND JOIN R59, OFF RAMP INTO SWARTKPOPPIES DROP OFF AND LOAD, OFF RAMP INTO KLIPRIVIER DROP OFF, OFF RAMP INTO RAND VAAL 39 DROP OFF AND LOAD, PROCEED STRAIGHT INTO BLOCKHOUSE STOP ONE DROP OFF AND LOAD, OFF RAMP INTO RAND EVATON DROP OFF AND LOAD, OFF RAMP INTO RAND VAAL WALKERVILLE.PROCEED STRAIGHT INTO HENLEY DRIVE DRO OFF AND LOAD, PROCEED STRAIGHT INTO MEYER STREET DROP OFF, OFF RAMP INTO JOHANDEO ROAD DROP OFF AND LOAD, OFF RAMP INTO VERWOERD DROP OFF AND LOAD, PROCEED STRAIGHT INTO VILLIERS REDAN DROP OFF AND LOAD, OFF RAMP INTO VOORTREKKER STREET, DROP OFF, TURN LEFT INTO BEACONSFIELD, PROCEED STRAIGHT INTO VEREENIGING TAXIDO JUNCTION TAXI DROP OFF AND LOAD. RETURN ROUTE : RETURN BACK SAME ROUTE UNTIL GERMISTON, TURN RIGHT ITMO REFINERY ROAD., TURN LEFT INTO JACK STREET DROP OFF. PROCEED STRAIGHT INTO PARLK ROAD DROP OFF. TURN RIGHT INTO RAILWAY STREET. DROP OFF.TURN LEFT INTO GERMISTON STATION TAXI RANK. ALTINATIVE: FROM GERMISTON STATION MAIN TAXI RANK LOAD, TURN RIGHT INTO PLANTATION STREET, TURN RIGHT INTO RAND ROAD, TURN LEFT INTO PARK STREET, LEFT INTO JACK STREET, PROCEED STRAIGHT AND JOIN M2 WEST, TURN RIGHT INTO N3 SOUTH, PROCEED STRAGHT AND JOIN N12, PROCEED AND JOIN R59, OFF RAMP AT ROUX ROAD, PROCEED AND JOIN ST. PATRICK ROAD, DROP OFF AND LOAD, TURN LEFT INTO FALCON ROAD, TURN RIGHT INTO PALM SPRINS MALL TAXI RANK, TURN LEFT INTO R55, PROCEED STRAIGHT AND JOIN RESIDENSIA ROAD TO JOIN R82, TURN RIGHT AND PROCEED STRAIGHT TO VEREENIGING, TURN RIGHT INTO VEREENIGING TAXIDO JUNKTION TAXI RANK OFFPLOAD AND LOAD, RETURN ROUTE: TURN RIGHT INTO UNION STREET, TURN RIGHT INTO VOORTREKKER STREET R82, PROCEED AND JOIN R59, PROCEED AND AND JOIN MEYERTON ROAD, PROCEED AND TURN LEFT TO JOIN **R59 TO GERMISTON TAXI RANK.**
- 7.1.1.8. SPRUITVIEW SHOPPING CENTRE (Origin), ALBERTON TAXI RANK (Destination) -GPEMM(GGTA)0926A1(1001US1001OU00184914)SPRUITVIEW TAXI RANK ALBERTON TAXI RANK FROM SPRUITVIEW TAXI RANK TURN RIGHT INTO R53 AND PROCEED STRAIGHT AND TURN LEFT INTO R103, PROCEED AND TURN LEFT INTO R554, PROCEED STRAIGHT AND JOIN VOORTREKKER TO ALBERTON TAXI RANK. ALTERNATIVEL 1. FROM PHUMULA EXTENTION 21 TAXI RANK, TURN RIGHT INTO R53 AND PROCEED

ALTERNATIVEL 1. FROM PHOMOLA EXTENTION 21 TAXI RANK, TURN RIGHT INTO R53 AND PROCEED STRAIGHT AND TURN LEFT INTO R103, PROCEED AND TURN LEFT INTO R554, PROCEED STRAIGHT AND JOIN VOORTREKKER TO ALBERTON TAXI RANK.

ALTERNATIVEL 2. FROM SPAR TAXI RANK TURN RIGHT INTO GUOSBLOM STREET, TURN LEFT INTO NEDERVEENWEG, PROCEED AND JOIN R554, PROCEED AND JOIN VOORTREKKER STREET TO ALBERTON TAXI RANK, RETURN BACK THE SAME ROUTE/S

7.1.1.9. GERMISTON MAIN TAXI RANK (Origin), Villa Lisa (Boksburg) (Destination) -

GPEMM(GGTA)1005(1001MM1205DC00184913) GERMISTON MAIN TAXI RANK DAWN PARK – VILLA LISSA TAXI RANK FROM GERMISTON TAXI RANK TURN LEFT INTO RAILWAY STREET, TURN RIGHT INTO OOSTHUISEN STREET, TURN LEFT INTO VICTORIA STREET, TURN LEFT INTO VOORTREKKER STREET, PROCEED STRAIGHT AND TURN LEFT INTO BRUG STREET, TURN LEFT INTO HEIDELBURG ROAD, TURN LEFT INTO WEST CENTRAL ROAD, OFFLOAD AND LOAD, TURN RIGHT INTO SABLE STREET OFFLOAD, PROCEED STRAIGHT AAND JOIN HASSIK STREET, PROCEED AND JOIN PATRIDGE STREET OFFLOAD AND LOAD, TURN RIGHT INTO ELEPHANT STREET, TURN LEFT INTO WATERBURG STREET, TURN LEFT INTO LAMA STREET, PROCEED TO MABATO STREET, PROCEED STRAIGHT TO VILLA VISSA TAXI RANK AND RETURN BACK THE SAME ROUTE.

7.1.1.1 GERMISTON MAIN TAXI RANK (Origin), Plein & Wanderas (Plein & Wanderers) (Destination) -GPEMM(GGTA)0924A1(1001MM1000FM10184912)FROM GERMISTON STATION TAXI RANK,TURN RIGHT INTO PLANTATION ROAD,TURN RIGHT RAND ROAD,TURN LEFT INTO PARK ROAD, TURN RIGHT INTO MAYER STREET,TURN RIGHT INTO MILNER ROAD,PROCEED STRAIGHT AND JOIN KNIGHTS ROAD,TURN RIGHT INTO MAIN REEF ROAD,TURN LEFT INTO HOMESTEAD ROAD, PROCEED STRAIGHT AND JOIN BARBARA ROAD,PROCEED STRAIGHT INTO ISANDO ROAD DROP OFF AND LOAD TURN RIGHT INTO ANDRE GREYVENSTEIN ROAD, DROP OFF AND LOAD, TURN RIGHT INTO ELECTRON AVENUE,TURN RIGHT INTO

PRETORIA ROAD, TURN LEFT INTO HOLIDAY, TURN LEFT INTO AIRPORT, DROP OFF, ALONG THE AIRPORT, TURN LEFT IMTO VOORTREKKER STREET, PROCEED STRAIGHT AND JOIN CENTRAL AVENUE, DROP OFF, TURN LEFT OIMT PRETORIA ROAD, TURN RIGHT INTO PLEIN STREET DROP OFF AND LOAD.

RETURN ROUTE :FROM RANK TURN RIGHT INTO PRETORIA ROAD,PROCEED STRAIGHT AND JOIN JET PARK ROAD,TURN RIGHT INTO MAIN REEF ROAD,TURN LEFT INTO KRAFT ROAD AND RETURN BACK SAME ROUTE TO GERMISTON STATION TAXI RANK.

7.1.1.1 Leondale (Old Heidelberg) (Origin), KLEIN (Hillbrow) (Destination) - GPEMM(GGTA)1004(1000BG13612B10184911) LEONDALE TAXI RANK JOHANNESBURG FROM LEONDALE TAXI RANK PROCEED STRAIGHT NAD JOIN GOUSBLOM WEG, TURN LEFT INTO DEDERVEN WEG, TURN RIGHT INTO BLOU BOK WEG, TURN LEFT INTO ALBERTON ROAD, TURN RIGHT INTO N3, PROCEED STRAIGHT AND OFF RAMP INTO M2, PROCEED AND OFFLOAD AT CLEVELAND, PROCEED WITH M2 AND OFFLOAD AT DENVER, PROCEED AND OFFLOAD AT BENROSE, PROCEED AND OFFRAMP INTO JOE SLOVO STREET, TURN LEFT INTO MOSELEY STREET, TURN RIGHT INTO END STREET, TURN LEFT INTO JEPPE STREET, TURN RIGHT INTO KRUIS STREET, PROCEED AND JOIN WANDERES STREET, TURN RIGHT INTO PLEIN STREET, PROCEED AND JOIN KLEIN STREET OFFLOAD AND LOAD, RETURN BACK THE SAME ROAD.

ROUTE B. FROM PHUMLA TAXI RANK LUTHANDO STREET, TURN LEFT INTO LEONDALE ROAD, TURN RIGHT TO JOIN N3, PROCEED STRAIGHT AND OFF RAMP INTO M2, PROCEED AND OFFLOAD AT CLEVELAND, PROCEED WITH M2 AND OFFLOAD AT DENVER, PROCEED AND OFFLOAD AT BENROSE, PROCEED AND OFFRAMP INTO JOE SLOVO STREET, TURN LEFT INTO MOSELEY STREET, TURN RIGHT INTO END STREET, TURN LEFT INTO JEPPE STREET, TURN RIGHT INTO KRUIS STREET, PROCEED AND JOIN WANDERES STREET, TURN RIGHT INTO PLEIN STREET, PROCEED AND JOIN KLEIN STREET OFFLOAD AND LOAD, RETURN BACK THE SAME ROAD.

ROUTE C. FROM RONDERBUILT PHELANDABA STREET, TURN LEFT INTO RATAMELA, TURN RIGHT INTO HEIDELBURG ROAD, PROCEED AND JOIN ALBERTON ROAD, TURN RIGHT INTO N3, PROCEED STRAIGHT AND OFF RAMP INTO M2, PROCEED AND OFFLOAD AT CLEVELAND, PROCEED WITH M2 AND OFFLOAD AT DENVER, PROCEED AND OFFLOAD AT BENROSE, PROCEED AND OFFRAMP INTO JOE SLOVO STREET, TURN LEFT INTO MOSELEY STREET, TURN RIGHT INTO END STREET, TURN LEFT INTO JEPPE STREET, TURN RIGHT INTO KRUIS STREET, PROCEED AND JOIN WANDERES STREET, TURN RIGHT INTO PLEIN STREET, PROCEED AND JOIN KLEIN STREET OFFLOAD AND LOAD, RETURN BACK THE SAME ROAD.

ROUTE D. FROM BUHLE PARK NITROGEN TAXI RANK, TURN RIGHT INTO OABORN ROAD, TURN RIGHT AND JOIN ALBERTON ROAD, PROCEED STRAIGHT AND JOIN N3, PROCEED STRAIGHT AND OFF RAMP INTO M2, PROCEED AND OFFLOAD AT CLEVELAND, PROCEED WITH M2 AND OFFLOAD AT DENVER, PROCEED AND OFFLOAD AT BENROSE, PROCEED AND OFFRAMP INTO JOE SLOVO STREET, TURN LEFT INTO MOSELEY STREET, TURN RIGHT INTO END STREET, TURN LEFT INTO JEPPE STREET, TURN RIGHT INTO KRUIS STREET, PROCEED AND JOIN WANDERES STREET, TURN RIGHT INTO PLEIN STREET, PROCEED AND JOIN KLEIN STREET OFFLOAD AND LOAD, RETURN BACK THE SAME ROAD.

7.1.1.1 GERMISTON MAIN TAXI RANK (Origin), CARNIVAL CITY TAXI RANK (Destination) -

GPEMM(GGTA)1008(1001MM1001ZX00184909)GERMISTON MAIN TÀXI RANK CARNIVAL MALL TAXI RANK PHUMLA –CARNIVAL MALL

LUTHANDO TAXI RANK STOP TURN RIGHT LEONDALE ROAD PROCEED STRAIGHT TURN RIGHT BRAKPAN RD PROCEED STRAIGHT OFF LOADING AT CARNIVAL TURN LEFT BENONI HRD TURN LEFT BOKSBURG ROAD (M56) TURN LEFT RANGE VIEW CARNIVAL TAXI RANK AND RETURN SAME ROUTE BUHLE PARK TO CARNIVAL MALL

NITROGEN TAXI RANK TURN RIGHT TO OSBON TURN LEFT JOIN VYN DYK BRAKPAN RD PROCEED STRAIGHT OFF LOADING AT CARNIVAL TURN LEFT BENONI RD TURN LEFT BOKSBURG ROAD(M56) TURN LEFT RANGE VIEW CARNIVAL TAXI RANK AND RETURN SAME ROUTE

RONDERBULT TO CARNIVAL MALL

PHELANDABA STR TURN LEFT TO RADAMELA TO JOIN HEIDELBURG ROAD TO TURN RIGHT LEONDALE ROAD BRAKPAN RD PROCEED STRAIGHT OFF LOADING AT CARNIVAL TURN LEFT BENONI RD TURN LEFT BOKSBURG RAOD (M56) TURN LEFT RANGE VIEW CARNIVAL TAXI RANK AND RETURN SAME ROUTE RONDERBULT – EAST RAND MALL

PHELANDABA STR TURN LEFT TO JOIN RADAMELA STR STOP SIGN TURN RIGHT TO JOIN HEIDELBURG RD TURN RIGHT JOIN LEONDALE RD TO JOIN VYN DYK RD TURN LEFT TO RICHARD ST PROCEED STRAIGHT BOKSBURG DROP OFF RIGHT OOSERLIG ST TURN LEFT COMMISSIONER RD TURN RIGHT TO COME T ROAD TURN RIGHT TO RONDERBULT ST PROCEED STRAIGHT TURN REETFONTEIN RD PROCEED STRAIGHT TURN RIGHT BENTHAL AVE TURN RIGHT EAST RAND MALL TAXI RANK AND RETURN

7.1.1.1 GERMISTON MAIN TAXI RANK (Origin), CARNIVAL CITY TAXI RANK (Destination) -

GPEMM(GGTA)1002(1001MM1001ZX00184907)GERMISTON PHUMLÀ/ BUHLE/ RONDEBUILT CARNIVAL TAXI RANK FROM PHUMLA LUTHANDO TAXI RANK, TURN RIGHT INTO LEONDALE ROAD, PROCEED STRAIGHT, TURN RIGHT INTO BRAKPAN ROAD, PROCEED STRAIGHT TO CARNIVAL, TURN LEFT INTO BENONI ROAD, TURN LEFT BOKSBURG ROAD M56, TURN LEFT INTO CARNIVAL TAXI RANK AND RETURN BURG THE SAME ROUTE

ROUTE B. FROM BUHLE PARK NITROGEN TAXI RANK, TURN RIGHT INTO OABORN ROAD, TURN LEFT AND JOIN VAN DYK, PROCEED AND JOIN BRAKPAN ROAD, PROCEED STRAIGHT TO AND OFFLOAD AT CARNIVAL, TURN LEFT INTO BENONI ROAD, TURN LEFT INTO BOKSBURG ROAD M56, TURN LEFT INTO TANGE VIEW AT

CARNIVAL TAXI RANK, RETURN BACK THE SAME ROUTE.

ROUTE B. FROM RONDERBUILT PHELINDABA STREET, TURN LEFT TO RADAMELA ROAD, PROCEED AND JOIN HEIDELBURG ROAD, TURN RIGHT INTO LEONDALE ROAD, TUNR RIGHT INTO BRAKPAN ROAD, PROCEED STRAIGHT TO CARNIVAL OFFLOAD AND LOAD, TURN LEFT INTO BENONI ROAD, TURN LEFT INTO BOKSBURG ROAD M56, TURN LEFT INTO RANGE VIEW AND PROCEED STRAIGHT INTO CARNIVAL TAXI RANK, OFFLOD AND LOAD, RETURN BACK THE SAME ROUTE.

- 7.1.1.1 GERMISTON MAIN TAXI RANK (Origin), WINDMILL PARK TEMPORARY ALLOCATED TAXI RANK (Destination) -GPEMM(GGTA)1011(1001MM1001NZ00184906)FROM GERMISTON TAXI RANK TURN LEFT INTO RAILWAY STREET, TURN RIGHT INTO OOSTHUISEN STREET, TURN LEFT INTO VICTORIA STREET, TURN LEFT INTO VOORTREKKER STREET, PROCEED STRAIGHT AND TURN LEFT INTO BRUG STREET, TURN LEFT INTO HEIDELBURG ROAD, PROCEED STRAIGHT AND TURN LEFT INTO VAN-DYK ROAD, TURN RIGHT INTO (R21 BOKBURG) RONDEBUILT ROAD, TURN LEFT INTO EAST CENTRAL ROAD, PROCEED TO WIND MILL PARK TAXI RANK OFFLOAD AND LOAD, RETURN BACK THE SAME ROUTE.
- 7.1.1.1 GERMISTON MAIN TAXI RANK (Origin), Malvern (Jules Str.& Geldenhuis Stenlope) (Destination) -GPEMM(GGTA)0923A(1001MM1000HO10184905)FROM GERMISTON STATION TAXI RANK LOAD, TURN RIGHT INTO PLANTATION ROAD,TURN RIGHT INTO RAND ROAD,TURN LEFT INTO PARK ROAD,TURN RIGHT INTO MAYER STREET DROP OFF AND LOAD ALL THE WAY UNTIL GELDENHUIS ROAD ,TURN LEFT INTO JOHANN RISSIK STREET,TURN LEFT INTO WOYGHWOOD ROAD,TURN RIGHT INTO LOBELLA ROAD,TURN LEFT INTO CYDORVIA ROAD, JOIN GELDENHUIS ROAD TEMPORARY ALLOCATED TAXI RANK DROP OFF AND LOAD AND RETURN BACK SAME ROUTE TO GERMISTON STATION TAXI RANK.
- 7.1.1.1 GERMISTON MAIN TAXI RANK (Origin), RAMAPHOSA/REIGER PARK EXT1,2&5 TEMPORARY ALLOCATED TAXI RANK(FISH EAGLE TRAFFIC CIRCLE) (Destination - GPEMM(GGTA)1013(1001MM1001O300184904) GERMISTON MAIN TAXI RANK RAMAPHOSA TAXI RANK FROM GERMISTON TAXI RANK TURN LEFT INTO RAILWAY STREET, PROCEED AND JOIN LABASSEC STREET, TURN RIGHT INTO DUNKIRK STREET, TURN LEFT ELSBURG ROAD, PROCEED STRAIGHT AND TURN LEFT INTO VOORTREWKKER STREET, TURN LEFT INTO BRUG ROAD, PROCEED AND JOIN ELSBURG ROAD, TURN LEFT INTO RAMOPHOSA TAXI RANK AND RETURN BARG THE SAME ROUTE.
- 7.1.1.1 GERMISTON STATION MAIN TAXI RANK (Origin), FIELD WEG TEMPORARY ALLOCATED TAXI RANK (ENGELO) (Destination) - GPEMM(GGTA)0927(1001N31001V100055637)FROM GERMISTON STATION TAXI RANK LOAD, TURN RIGHT INTO PLANTATION, TURN RIGHT INTO RAND ROAD, TURN LEFT INTO PARK ROAD, TURN RIGHT INTO MAYER STREET, PROCEED STRAIGHT AND JOIN JOHANN RISSIK STREET, PROCEED STRAIGHT AND JOIN MAIN REEF ROAD, DROP OFF AND LOAD, PROCEED STRAIGHT INTO FIELD WEG TEMPORARY ALLOCATED TAXI RANK (ENGELO)DROP OFF AND LOAD AND RETURN BACK SAME ROUTE TO GERMISTON STATION TAXI RANK.
- 7.1.1.1 GERMISTON STATION MAIN TAXI RANK (Origin), PLEIN STREET TEMPORARY ALLOCATED TAXI RANK(KEMPTON PARK) (Destination) - GPEMM(GGTA)0926(1001N31001V000055636)FROM GERMISTON STATION TAXI RANK, TURN RIGHT INTO PLANTATION ROAD, TURN RIGHT RAND ROAD, TURN LEFT INTO PARK ROAD, TURN RIGHT INTO MAYER STREET, TURN RIGHT INTO MILNER ROAD, PROCEED STRAIGHT AND JOIN KNIGHTS ROAD, TURN RIGHT INTO MAIN REEF ROAD, TURN LEFT INTO HOMESTEAD ROAD, PROCEED STRAIGHT AND JOIN BARBARA ROAD, PROCEED STRAIGHT INTO HOMESTEAD ROAD PROCEED STRAIGHT AND JOIN BARBARA ROAD, PROCEED STRAIGHT INTO ISANDO ROAD DROP OFF AND LOAD TURN RIGHT INTO ANDRE GREYVENSTEIN ROAD, DROP OFF AND LOAD, TURN RIGHT INTO ELECTRON AVENUE, TURN RIGHT INTO PRETORIA ROAD, TURN LEFT INTO HOLIDAY, TURN LEFT INTO AIRPORT, DROP OFF, ALONG THE AIRPORT, TURN LEFT IMTO VOORTREKKER STREET, PROCEED STRAIGHT AND JOIN CENTRAL AVENUE, DROP OFF, TURN LEFT OIMT PRETORIA ROAD, TURN RIGHT INTO PLEIN STREET DROP OFF AND LOAD.

RETURN ROUTE :FROM RANK TURN RIGHT INTO PRETORIA ROAD,PROCEED STRAIGHT AND JOIN JET PARK ROAD,TURN RIGHT INTO MAIN REEF ROAD,TURN LEFT INTO KRAFT ROAD AND RETURN BACK SAME ROUTE TO GERMISTON STATION TAXI RANK.

- 7.1.1.1 GERMISTON STATION MAIN TAXI RANK (Origin), GELDENHUIS ROAD TEMPORARY ALLOCATED TAXI RANK(MALVERN) (Destination) - GPEMM(GGTA)0925(1001N31001UZ10055635)FROM GERMISTON STATION TAXI RANK LOAD, TURN RIGHT INTO PLANTATION ROAD,TURN RIGHT INTO RAND ROAD,TURN LEFT INTO PARK ROAD,TURN RIGHT INTO MAYER STREET DROP OFF AND LOAD ALL THE WAY UNTIL GELDENHUIS ROAD ,TURN LEFT INTO JOHANN RISSIK STREET,TURN LEFT INTO WOYGHWOOD ROAD,TURN RIGHT INTO LOBELLA ROAD,TURN LEFT INTO CYDORVIA ROAD, JOIN GELDENHUIS ROAD TEMPORARY ALLOCATED TAXI RANK DROP OFF AND LOAD AND RETURN BACK SAME ROUTE TO GERMISTON STATION TAXI RANK.
- 7.1.1.2 GERMISTON STATION MAIN TAXI RANK (Origin), KRAFT STREET & AMBER ROAD TEMPORARY ALOOCATED TAXI RANK(ELANDSFONTEIN) (Destination) - GPEMM(GGTA)0924.A1(1001N31001UY00055634)FROM GERMISTON TAXI RANK LOAD, TURN RIGHT INTO PLANTATION, TURN RIGHT TO RAND ROAD TURN LEFT TO PARK ROAD, TURN RIGHT TO MEYER STREET, TURN RIGHT INTO MILNER STREET, PROCEED STRAIGHT AND JOIN KNIGHTS ROAD, DROP OFF AND LOAD, TURN RIGHT INTO SHAFT ROAD, DROP OFF AND LOAD, TURN LEFTINTO STANLEY STREET DROP OFF AND LOAD, TURN RIGHT INTO MAIN REEF ROAD, DROP OFF AND

LOAD, TURJN LEFT INTO PIET ROAD DROP OFF AAND LOAD, PROCEED STRAIGHT AND JOIN HOMESSTAD ROAD DROP OFF AND LOAD, PROCEED STRAIGHT AND JOIN BARBARA ROAD DROP OFF AND LOAD, TURN LEFT INTO RICHARD AVE, TURN RIGHT INTO ECTAVIA ROAD, TURN RIGHT INTO NORTH REEF ROAD DROP OFF AND LOAD, TURN LEFT INTO BARBARA ROAD, PROCEED STRAIGHT AND JOIN NORTH ROAD, PROCEED STRAIGHT AND JOIN ATLAS ROAD, TURN LEFT INTO SERENADE WEG, TURN LEFT INTO AMBER ROAD IN TO ELANDSFONTEIN TAXI RANK DROP OFF AND LOAD AND RETURN BACK SAME ROUTE TO GERMISTON STATION TAXI RANK.

ALTERNATIVE RETURN ROUTE:FROM ELANDSFONTEIN RANK, TURN RIGHT INTO TURN RIGHT INTO SERENADE WEG ,PROCEED STRAIGHT AND JOIN LOLIFANT STREET,TURN RIGHT INTO BARBARA ROAD,TURN RIGHT INTO TUNEY WEG DROP OFF AND LOAD,TURTNN LEFT INTO GROSS STREET,DROP OFF AND LOAD,PROCEED STRIAGHT INTO EXCESS STREET,DROP OFF AND LOAD,PROCEED STRAIGHT INTO GROSS STREET,TURN RIGHTINTO EVERGREEEN ROAD,TURN LEFT INTO SAMEGREEN ROAD DROP OFF AND LOAD,TURN RIGHT INTO WINDSOR STREET,DROP OFF AND LOAD,TURN LEFT INTO ROAD AVENUE,TURN RIGHT INTO PRETORIA ROAD,DROP- OFF AND LOAD,TURN LEFT INTO SHAMROCK ROAD,PROCEED STRAIGHT AND JOIN MAIN REEF ROAD,TURN RIGHT INTO JOHANN RISSIK ROAD, PROCEED STRAIGHT AND JOIN VICTORIA STREET,TURN LEFT INTO SIMMER STREET,TURN RIGHT INTO WATSON STREET,TURN LEFT INTO KNOX STREET DROP OFF,PROCEED STRAIGHT AND JOIN SATATION STREET,PROCEED STRAIGHT INTO RAILWAY STREET DROP OFF, INTO GERMISTON STATION TAXI RANK.

- 7.1.1.2 GERMISTON STATION MAIN TAXI RANK (Origin), KRAFT STREET & AMBER ROAD TEMPORARY ALOOCATED TAXI RANK(ELANDSFONTEIN) (Destination) - GPEMM(GGTA)0924(1001N31001UY00055633)FROM GERMISTON TAXI RANK LOAD, TURN RIGHT INTO PLANTATION, TURN RIGHT TO RAND ROAD TURN LEFT TO PARK ROAD, TURN RIGHT TO MEYER STREET, TURN LEFT INTO JOHANN RISSIK STREET, TURN RIGHT INTO RIETFONTEIN ROAD DROP OFF AND LOAD, PROCEED STRAIGHT AND JOIN PRETORIA ROAD, PROCEED STRAIGHT AND JOIN KRAFT ROAD DROP OFF AND LOAD, TURN LEFT INTO AMBER ROAD, TURN RIGHT INTO ELANDSFONTEIN TAXI RANK DROP OFF AND LOAD AND RETURN BACK THE SAME ROUTE UNTIL VICTORIA STREET, PROCEED STRAIGHT INTO STATION STREET, PROCEED STRAIGHT INTO RAILWAY STREET, TURN LEFT INTO GERMISTON STATION TAXI RANK.
- 7.1.1.2 GERMISTON STATION MAIN TAXI RANK (Origin), PHOLA PARK TEMPORARY ALLOCATED TAXI RANK (Destination) - GPEMM(GGTA)0923.A2(1001N31001UX00055632)FROM GERMISTON STATION TAXI RANK LOAD,PROCEED STRAIGHT AND JOIN PLANTATION ROAD,TURN RIGHT INTO RAND ROAD,TURN LEFT INTO PARK STREET,TURN LEFT INTO JACK STREET,PROCEED STRAIGHT AND JOIN M2 WEST,TURNN LEFT INTO N3,PROCEED STRAIGHT AND JOIN R59 VEREENIGING ROAD,OFF RAMP INTO JACKSON STREET,PROCEED STRAIGHT AND JOIN K146,TURN LEFT INTO PHOLA PARK TEMPORARY ALLOCATED TAXI RANK AND RETURN BACK SAME ROUTE TO GERMISTON STATION TAXI RANK
- 7.1.1.2 GERMISTON STATION MAIN TAXI RANK (Origin), PHOLA PARK TEMPORARY ALLOCATED TAXI RANK (Destination) - GPEMM(GGTA)0923(1001N31001UX00055631)FROM GERMISTON STATION TAXI RANK LOAD,TURN RIGHT INTO RAILWAY STREET,TURN RIGHT INTO LINTON JONES STREET, PROCEED STRAIGHT INTO POWER STREET, WERBER ROAD DROP OFF AND LOAD,PROCEED STRAIGHT AND JOIN ALBERTON ROAD,TURN LEFT INTO 2ND AVENUE,TURN RIGHT INTO DU PLESSIS STREET DROP OFF,TURN RIGHT INTO VOORTREKKER STREET DROP OFF,TURN RIGHT INTO DU PLESSIS STREET DROP OFF,PROCEED STRAIGHT AND JOIN HEIDELBURG ROAD, PROCEED STRAIGHTAND JOIN VEREENIGING ROAD, TURN RIGHT AND JOIN BOSWORTH STREET DROP OFF, PROCEED STRAIGHT AND JOIN KHUMALO STREET, PROCEED STRAIGHT INTO PHJOL PARK TEMPORARY ALLOCATED TAXI RANK DROP OFF AND LOAD, AND RETURN BACK SAME ROUTE TO GERMISTON STATION TAXI RANK.
- 7.1.1.2 GERMISTON STATION MAIN TAXI RANK (Origin), PHOLA PARK TEMPORARY ALLOCATED TAXI RANK (Destination) - GPEMM(GGTA)0923.A1(1001N31001UX00055630)FROM GERMISTON STATION TAXI RANK LOAD, TURN RIGHT INTO RAILWAY STREET, TURN RIGHT INTO LINTON JONES STREET, PROCEED STRAIGHT INTO POWER STREET, WERBER ROAD DROP OFF AND LOAD, PROCEED STRAIGHT AND JOIN ALBERTON ROAD, TURN LEFT INTO 2ND AVENUE, TURN RIGHT INTO DU PLESSIS STREET DROP OFF, TURN RIGHT INTO VOORTREKKER STREET DROP OFF, ROAD, RIGHT INTO SWARTKPOPPIES ROAD DROP OFF, PROCEED STRAIGHT AND JOIN POTGIETER STREET DROP OFF, TURN LEFT INTO JACOB STREET DROP OFF, TURN RIGHT AND JOIN BOSWORTH STREET DROP OFF, PROCEED STRAIGHT AND JOIN KHUMALO STREET, PROCEED STRAIGHT INTO PHJOL PARK TEMPORARY ALLOCATED TAXI RANK DROP OFF AND LOAD, AND RETURN BACK SAME ROUTE TO GERMISTON STATION TAXI RANK.
- 7.1.1.2 GERMISTON STATION MAIN TAXI RANK (Origin), DUKATHOLE EXTENSION 9 TEMPORARY ALLOCATED TAXI RANK (Destination) - GPEMM(GGTA)0922. A1(1001N31001UW00055629)FROM GERMISTON STATION TAXI RANK LOAD, TURN LEFT INTO RAILWAY STREET, DROP OFF AND LOAD, PROCEED STRAIGHT AND JOIN LABBAS ROAD, DROP OFF AND LOAD, TURN RIGHT INTO DUNKIRK ROAD, TURN LEFT INTO ELLISBURG ROAD DROP OFF AND LOAD, TURN LEFT INTO OSTEND STREET, PROCEED STRAIGHT INTO SIMON BEKKER ROAD, DROP OFF AND LOAD, TURN LEFT INTO HENDERSON ROAD, TURN RIGHT INTO MFULA ROAD, INTO DUKATHOLE EXTENSIN 9 TEMPORARY ALLOOCATED TAXI RANK DROP OFF AND LOAD AND RETURN BACK SAME ROUTE TO GERMISTON STATION TAXI RANK.

RETURN ROUTE :FROM EXTENSION 9 RANK, PROCEED STRAIGHT INTO MZIMAYI STREET, TURN LEFT INTO

SENZELA STREET, TURN LEFT INTO SIMON BEKKER STREET, TURN LEFT INTO LOWER BOKSBURG DROP OFF AND LOAD, PROCEED STRAIGHT AND JOIN LINTON JONES ROAD, TURN RIGHT INTO RAILWAY STREET, TURN RIGHT INTO GERMISTON STATION TAXI RANK.

- 7.1.1.2 GERMISTON STATION MAIN TAXI RANK (Origin), DUKATHOLE TAXI RANK (Destination) -GPEMM(GGTA)0922(1001N31000B400055628)FROM GERMISTON STATION TAXI RANK LOAD,TURN LEFT INTO RAILWAY STREET,DROP OFF AND LOAD,PROCRED STRAIGHT AND JOIN LABBAS ROAD, DROP OFF AND LOAD,TURN LEFT INTO VAN LINGEN STREET DROP OFF AND LOAD,TURN RIGHT INTO MOLLER ROAD DROP OFF AND LOAD,TURN RIGHT INTO LINK STREET DROP OFF AJND LOAD,TURN LEFT INTO JACK PINAAR STREET DROP OFF AND LOAD,PROCEED STRAIGHT AND JOIN VAN LINGEN STREET,PROCEED STRAIGHT INTO DUKATHOLE TAXI RANK DROP OFF AND LOAD AND RETURN BACK SAME ROUTE TO GERMISTON STATION TAXI RANK .
- 7.1.1.2 GERMISTON STATION MAIN TAXI RANK (Origin), MANAKO SHOPPING CENTRE(WADEVILLE) (Destination) -GPEMM(GGTA)0921.A1(1001N31001UV00055627)FROM GERMISTON STATION TAXI RANK LOAD,TURN RIGHT INTO QUARRY STREET,TURN RIGHT INTO RAILWAY STREET,TURN RIGHT INTO LINTON JONES STREET,PROCEED STRAIGHT INTO POWER STREET, WERBER ROAD DROP OFF AND LOAD,PROCEED STRAIGHT AND JOIN OSBORN ROAD DROP OFF AND LOAD, TURN LEFT INTO LAMP STREET,TURN RIGHT INTO MANCHESTER STREET DROP OFF AND LOAD,TURN LEFT INTO DEKEMA STREET DROP OFF AND LOAD , TURN RIGHT INTO DEKEMA STREET,INTO MANAKO SHOPPING CENTRE DROP OFF AND LOAD. RETURN ROUTE:FROM MANAKO,TURN RIGHT INTO BLACK REEF ROAD,TURN RIGHT INTO RUSSEL ROAD DROP OFF AND LOAD,PROCEED STRAIGHT AND JOIN JOUBERT STREET,TURN LEFT INTO MEYER STREET,TURN RIGHT INTO JACK STREET,TURN RIGHT INTO RAILWAY STREET,INTO GERMISTON STATION TAXI RANK.
- 7.1.1.2 GERMISTON STATION MAIN TAXI RANK (Origin), MANAKO SHOPPING CENTRE(WADEVILLE) (Destination) -GPEMM(GGTA)0921(1001N31001UV00055626)FROM GERMISTON STATION TAXI RANK LOAD, TURN LEFT INTO RAILWAY STREET, TURN RIGHT INTO OOSTHUIZEN STREET, TURN LEFT INTO VICTORIA STREET, PROCEED STRAIGHT AND JOIN ELSBURG ROAD DROP OFF, PROCEED STRAIGHT AND JOIN OLIVIER ROAD DROP OFF, PROCEED STRAIGHT AND JOIN WERBER ROAD DROP OFF, PROCEED STRAIGHT AND JOIN OSBORN ROAD DROP OFF, TURN RIGHT INTO DEKEMA ROAD DROP OFF, INTO MANAKO SHPOPPING CENTRE DROP OFF AND LOAD AND RETURN BACK SAME ROUTE TO GERMISTON STATION TAXI RANK.
- 7.1.1.2 ZONKIZIZWE TAXI RANK (Origin), GERMISTON STATION MAIN TAXI RANK (Destination) -GPEMM(GGTA)0919.A1(1001OT1001N300055625)FROM ZONKIZIZWE TAXI RANK LOAD, TURN RIGHT INTO M53, PROCEED STRAIGHT AND JOIN MERCURY STREET DROP OFF, PROCEED STRAIGHT AND JOIN OSBORN STREET DROP OFF, PROCEED STRAIGHT AND JOIN OLIVER STREET DROP OFF, PROCEED STRAIGHT INTO ELSBURG DROP OFF AND LOAD, TURN RIGHT INTO AND DUNKIRK STREET DROP OFF AND LOAD, TURN LEFT INTO RAILWAY STREET DROP OFF, TURN RIGHT INTO GERMISTON STATION TAXI RANK DROP OFF AND LOAD AND RETURN BACK SAME ROUTE TO ZONKIZIZWE TAXI RANK.
- 7.1.1.3 GERMISTON STATION MAIN TAXI RANK (Origin), CORNER RADAMELA STREET & PHELANDABA STREET(RONDEBUILT) (Destination) - GPEMM(GGTA)0920(1001N31001UU00055624)FROM GERMISTON STATION TAXI RANK LOAD,TURN LEFT INTO RAILWAY STREET, TURN RIGHT INTO OOSTHUIZEN STREET,TURN LEFT INTO VICTORIA STREET, PROCEED STRAIGHT AND JOIN ELSBURG ROAD,PROCEED STRAIGHT AND JOIN OLIVIER ROAD,PROCEED STRAIGHT AND JOIN WERBER ROAD,PROCEED STRAIGHT AND JOIN OSBORN ROAD,TURN LEFT INTO NITROGEN STREET DROP OFF AND LOAD,TURN LEFT INTO DRAGON STREET DROP OFF AND LOAD,TURN RIGHT INTO OSBORN ROAD,PROCEED STRAIGHT INTO LEONDALE ROAD,TURN LEFT INTO R103,OLD HEIDELBURG ROAD, TURN LEFT INTO KERATANANG STREET DROP OFF,TURN RIGHT INTO PHELANDABA STREET AND RADAMELA STREET DROP OFF AND LOAD, AND RETURN BACK UNTIL ELSBURG JOIN MEYER STREET,TURN RIGHT INTO JACK STREET,TURN RIGHT INTO RAILWAY STREET,TURN LET INTO GERMISTON STATION TAXI RANK.
- 7.1.1.3 ZONKIZIZWE TAXI RANK (Origin), GERMISTON STATION MAIN TAXI RANK (Destination) -GPEMM(GGTA)0919(1001OT1001N300055623)FROM ZONKIZIZWE TAXI RANK LOAD, TURN LEFT INTO NIGEL ROAD R550, TURN LEFT INTO MAGAGULA STREET, DROP OFF AND LOAD, TURN LEFT INTO VLAKPLAAS, PROCEED STRAIGHT AND TURN LEFT INTO ALBERTON ROAD DROP OFF AND LOAD, TURN RIGHT INTO HEIDELBURG ROAD R35 DROP OFF AND LOAD, PROCEED STRAIGHT INTO RONDEBULT, PROCEED STRAIGHT INTO VAN DYK STREET, PASS ELSPARK DROP OFF AND LOAD, PROCEED STRAIGHT INTO GRACELAND DROP OFF AND LOAD, PROCEED STRAIGHT INTO EGOLI VILLAGE, DROP OFF, PROCEED STRAIGHT INTO SAREL HATTINGH STREET, TURN LEFT INTO HEIDELBURG ROAD, TURN LEFT INTO BRUG STREET, TURN RIGHT INTO VOORTREKKER STREET DROP OFF AND LOAD, TURN RIGHT INTO ELSBURG ROAD, PROCEED STRAIGHT AND JOIN MEYER STREET DROP OFF AND LOAD, TURN RIGHT INTO JACK STREET DROP OFF, PROCEED STRAIGHT INTO RAILWAY STREET DROP OFF, PROCEED STRAIGHT INTO GERMISTON STATION TAXI RANK.

RETURN ROUTE: FROM TAXI RANK TURN LEFT INTO INSTITUTE STREET, TURN RIGHT INTO QUARRY STREET, TURN LEFT INTO RAILWAY STREET.TURN RIGHT INTO DUNKIRK STREET, TURN LEFT INTO ELSBURG AND RETURN BACK SAME ROUTE TO ZONKIZIZWE TAXI RANK.

ALTERNATIVE RETURN ROUTE: FROM TAXI RANK TURN LEFT INTO LINTON JONES, PROCEED STRAIGHT AND

JOIN LOWER BOKSBURG ROAD, PROCEED STRAIGHT AND JOIN COMMISIONER STREET, TURN RIGHT INTO ELSBURG ROAD M35, PROCEED STRAIGHT INTO RAMAPHOSA DROP OFF AND LOAD ALONG THE ROUTE UNTIL ZONKIZIZWE TAXI RANK,, TURN LEFT INTO HEIDELBURG ROAD, TURN LEFT IT O KING FISHER STREET, PROCEED STRAIGHT INTO FREEWAY PARK DROP OFF AND LOAD, PROCEED STRAIGHT INTO SUNWARD PARK, U-TURN INTO KING FISHER STREET, TURN LEFT INTO HEIDELBURG ROAD, TURN LEFT INTO KALBEJOU STREET, TURN LEFT INTO GROONEWALT STREET, TURN RIGHT INTO AGULLHAS STREET, PROCEED STRAIGHT INTO HEIDELBURG ROAD, TURN RIGHT INTO ROODEKOP ROAD, TURN LEFT INTO OUTENIQUE STREET, JOIN HEIDELBURG ROAD M35, TURN LEFT INTO HEIDELBURG R103, TURN RIGHT INTO VLAKPAAS AND KLIP RIVIER , TURN RIGHT INTO MAGAGULA STREET DROP OFF, TURN RIGHT INTO RAND VAAL DROP OFF AND LOAD, TURN RIGHT INTO ZONKIZIZWE TAXI RANK DROP OFF AND LOAD.

- 7.1.1.3 GERMISTON STATION MAIN TAXI RANK (Origin), Brakpan Station (Station & Victoria) (Destination) -GPEMM(GGTA)0918(1001N31000OJ00055622)FROM GERMISTON STATION TAXI RANK LOAD, TURN LEFT INTO RAILWAY STREET, TURN LEFT INTO LINTON JONES STREET, PROCEED STRAIGHT AND JOIN TIDE ROAD, PROCEED STRAIGHT INTO LOWER BOKSBURG ROAD, PROCEED STRAIGHT INTO RONDEBULT ROAD, TURN LEFT INTO COMMISIONER STREET DROP OFF, PROCEED STRAIGHT INTO LEEUWPOORT STREET, TURN RIGHT INTO JUBILLE ROAD, PROCEED STRAIGHT AND JOIN AIRPORT ROAD, PROCEED STRAIGHT AND JOIN ATHLONE DRIVE, TURN LEFT INTO VAN DER WALT ROAD, DROP OFF, TURN RIGHT INTO VOORTREKKER STREET DROP OFF, PROCEED STRAIGHT INTO BRAKPAN STATION TAXI RANK DROP OFF AND LOAD AND RETURN BACK SAME ROUTE TO GERMISTON STATION TAXI RANK.
- 7.1.1.3 GERMISTON STATION MAIN TAXI RANK (Origin), JOHANNESBURG NOORD STREET TEMPORARY ALLOCATED TAXI RANK (Destination) - GPEMM(GGTA)0917(1001N31001ND10055621)FROM GERMISTON STATION TAXI RANK LOAD,PROCEED STRAIGHT AND JOIN PLANTATION ROAD,TURN RIGHT INTO RAND ROAD,TURN LEFT INTO PARK STREET,TURN LEFT INTO JACK STREET,PROCEED STRAIGHT AND JOIN M2 WEST,OFF RAMP INTO CLEVELAND DROP OFF,ON RAMP AND JOIN M2 WEST,OFF RAMP INTO DENVER DROP OFF,ON RAMP INTO M2 WEST AND OFF RAMP INTO BENROSE DROP OFF,ON RAMP INTO M2 WEST,OFF RAMP INTO GAZAINE,ON RAMP INTO M2 WEST,ON RAMP INTO JOE SLOVO DRIVE,OFF RAMP INTO ANDERSON STREET DROP OFF,TURN RIGHT INTO TROYE STREET DROP OFF,PROCEED STRAIGHT AND JOIN TWIST STREET,TURN RIGHT INTO NOORD STREET TEMPORARY ALLOCATED TAXI RANK DROP OFF AND LOAD . RETURN ROUTE: FROM NOORD STREET,TURN RIGHT INTO END STREET,TURN LEFT INTO ROCKEY STREET,TURN RIGHT INTO SIVEWRIGHT STREET,PROCEED STRAIGHT AND ON RAMP INTO M2 EAST,TURN RIGHT INTO REFINERY ROAD,TURN LEFT INTO JACK STREET DROP OFF,PROCEED STRAIGHT AND JOIN TWIST STREET,TURN RIGHT INTO REFINERY ROAD,TURN LEFT INTO JACK STREET DROP OFF,PROCEED STRAIGHT AND JON RAMP INTO M2 EAST,TURN RIGHT INTO REFINERY ROAD,TURN LEFT INTO JACK STREET DROP OFF,PROCEED STRAIGHT AND JOIN TAXI RANK.
- 7.1.1.3 GERMISTON STATION MAIN TAXI RANK (Origin), JOHANNESBURG NOORD STREET TEMPORARY ALLOCATED TAXI RANK (Destination) - GPEMM(GGTA)0917.A1(1001N31001ND10055620)FROM GERMISTON STATION TAXI RANK LOAD,PROCEED STRAIGHT AND JOIN PLANTATION ROAD,TURN RIGHT INTO RAND ROAD,TURN LEFT INTO PARK STREET,TURN LEFT INTO JACK STREET,PROCEED STRAIGHT AND JOIN M2 WEST,OFF RAMP INTO CLEVELAND DROP OFF,ON RAMP AND JOIN M2 WEST,OFF RAMP INTO DENVER DROP OFF,ON RAMP INTO M2 WEST AND OFF RAMP INTO BENROSE DROP OFF,ON RAMP INTO M2 WEST,OFF RAMP INTO GAZAINE,ON RAMP INTO M2 WEST,ON RAMP INTO JOE SLOVO DRIVE,PROCEED STRAIGHT AND TURN LEFT INTO MOOI STREET DROP OFF,TURN RIGHT INTO END STREET,PROCEED STRAIGHT AND JOIN NOORD STREET TEMPORARY ALLOCATED TAXI RANK DROP OFF AND LOAD.

RETURN ROUTE: FROM NOORD STREET, TURN RIGHT INTO END STREET, TURN LEFT INTO ROCKEY STREET, TURN RIGHT INTO SIVEWRIGHT STREET, PROCEED STRAIGHT AND ON RAMP INTO M2 EAST, TURN RIGHT INTO REFINERY ROAD, TURN LEFT INTO JACK STREET DROP OFF, PROCEED STRAIGHT AND JOIN PARK ROAD DROP OFF, TURN RIGHT INTO RAILWAY STREET DROP OFF, TURN LEFT INTO GERNISTON STATION TAXI RANK.

- 7.1.1.3 GERMISTON STATION MAIN TAXI RANK (Origin), CORNER LUTHANDO STREET & LEONDALE ROAD (LEONDALE) (Destination) - GPEMM(GGTA)0915(1001N31001UR00055617)FROM GERMISTON STATION RANK LOAD, FROM GERMISTON STATION TAXI RANK LOAD, TURN LEFT INTO RAILWAY STREET, TURN RIGHT INTO OOSTHUIZEN STREET,TURN LEFT INTO VICTORIA STREET, PROCEED STRAIGHT AND JOIN ELSBURG ROAD DROP OFF AND LOAD,PROCEED STRAIGHT AND JOIN OLIVIER ROAD DROP OFF AND LOAD,PROCEED STRAIGHT AND JOIN WERBER ROAD,PROCEED STRAIGHT AND JOIN OSBORN ROAD,PROCEED STRAIGHT AND DROP OFF AND LOAD AT LICENCE DEPARTMENT,TURN RIGHT INTO VAN DYK ROAD R554,PROCEED STRAIGHT AND JOIN LEONDALE ROAD,TURN LEFT INTO LUTHANDO STREET DROP OFF AND LOAD,TURN LEFT INTO LITHEMBA STREET,TURN RIGHT INTO BUSASA STREET,RETURN BACK TO LUTHANDO STREET AND LITHEMBA STREET DROP OFF AND LOAD AND RETURN BACK SAME ROUTE UNTIL ELSBURG JOIN MEYER STREET,TURN RIGHT INTO JACK STREET,TURN RIGHT INTO RAILWAY STREET,TURN LET INTO GERMISTON STATION TAXI RANK.
- 7.1.1.3 GERMISTON STATION MAIN TAXI RANK (Origin), VOSLOORUS TRANSFER TAXI RANK (Destination) -GPEMM(GGTA)0916(1001N31001OV00055616)FROM GERMISTON STATION TAXI RANK LOAD, TURN LEFT INTO

RAILWAY STREET, TURN RIGHT INTO OOSTHUIZEN STREET, TURN LEFT INTO VICTORIA STREET, PROCEED STRAIGHT AND JOIN ELSBURG ROAD, PROCEED STRAIGHT AND JOIN OLIVIER ROAD, PROCEED STRAIGHT AND JOIN WERBER ROAD, PROCEED STRAIGHT AND JOIN OSBORN ROAD, TURN LEFT INTO NITROGEN STREET DROP OFF AND LOAD, TURN LEFT INTO DRAGON STREET DROP OFF AND LOAD, TURN RIGHT INTO LEONDALE ROAD, TURN LEFT INTO R103, OLD HEIDELBURG ROAD DROP OFF AND LOAD, TURN RIGHT INTO BARRY MARAIS DRIVE, TURN LEFT INTO VOSLOORUS TRANSFER TAXI RANK DROP OFF AND LOAD AND RETURN BACK UNTIL ELSBURG JOIN MEYER STREET, TURN RIGHT INTO RAILWAY STREET, TURN LET INTO GERMISTON STATION TAXI RANK.

- 7.1.1.3 GERMISTON STATION MAIN TAXI RANK (Origin), SPRUITVIEW SHOPPING CENTRE (Destination) -GPEMM(GGTA)0913(1001N31001US00055612)FROM GERMISTON STATION TAXI RANK LOAD, TURN LEFT INTO RAILWAY STREET, TURN RIGHT INTO OOSTHUIZEN STREET,TURN LEFT INTO VICTORIA STREET, PROCEED STRAIGHT AND JOIN ELSBURG ROAD DROP OFF AND LOAD,PROCEED STRAIGHT AND JOIN OLIVIER ROAD DROP OFF AND LOAD,PROCEED STRAIGHT AND JOIN WERBER ROAD,PROCEED STRAIGHT AND JOIN OSBORN ROAD,PROCEED STRAIGHT AND DOP OFF AND LOAD AT LICENCE DEPARTMENT,TURN RIGHT INTO VAN DYK ROAD R554,PROCEED STRAIGHT INTO LEONDALE ROAD,PROCEED STRAIGHT AND TURN RIGHT INTO SILUMA DRIVE DROP OFF AND LOAD,TURN LEFT INTO TSOMI STREET,TURN RIGHT INTO LEONDALE ROAD,TURN RIGHT INTO NOMBHELA ROAD DROP OFF AND LOAD,TURN RIGHT INTO THEKWANE DRIVE DROP OFF AND LOAD,TURN LEFT INTO RED SQUARE STREET(MFUNDO PARK) DROP OFF AND LOAD,TURN RIGHT INTO NGOLWANE STREET,TURN LEFT INTO LEFOKOANE STREET DROP OFF AND LOAD,TURN RIGHT INTO NOMBHELA ROAD,TURN RIGHT INTO SPRUITVIEW SHOPPING CENTER DROP OFF AND LOAD,TURN RIGHT INTO NOMBHELA ROAD,TURN RIGHT INTO SPRUITVIEW SHOPPING CENTER DROP OFF AND LOAD AND RETURN BACK SAME ROUTE UNTIL ELSBURG,JOIN MEYER STREET,TURN RIGHT INTO JACK STREET,TURN RIGHT INTO RAILWAY STREET,TURN LET INTO GERMISTON STATION TAXI RANK.
- 7.1.1.3 GERMISTON STATION MAIN TAXI RANK (Origin), LESEDI TAXI RANK (VOSLOORUS) (Destination) -GPEMM(GGTA)0914(1001N31001UT00055610)FROM GERMISTON STATION TAXI RANK LOAD,TURN LEFT INTO RAILWAY STREET, TURN RIGHT INTO OOSTHUIZEN STREET,TURN LEFT INTO VICTORIA STREET, PROCEED STRAIGHT AND JOIN ELSBURG ROAD,PROCEED STRAIGHT AND JOIN OLIVIER ROAD,PROCEED STRAIGHT AND JOIN WERBER ROAD,PROCEED STRAIGHT AND JOIN OSBORN ROAD AND DEKEMA STREET, DROP OFF AND LOAD,PROCEED STRAIGHT AND JOIN LEONDALE ROAD,TURN LEFT INTO R103, OLD HEIDELBURG ROAD DROP OFF AND LOAD,TURN RIGHT INTO BARRY MARAIS DRIVE,TURN RIGHT INTO SAM SEKOATI AVENUE DROP OFF AND LOAD,PROCEED STRAIGHT AND JOIN UKUSAKUSA STREET DROP OFF AND LOAD,PROCEED STRAIGHT AND TURN RIGHT INTO UMZUKUZA STREET DROP OFF AND LOAD, PROCEED STRAIGHT INTO EXTENSION 25 DROP OFF AND LOAD,RETURN BACK TO SAM SEKOATI AVENUE,TURN LEFT INTO NGUZA STREET DROP OFF AND LOAD,PROCEED STRAIGHT INTO EXTENSION 28 DROP OFF AND LOAD ALONG THE ROUTE,TURN RIGHT INTO UMZILA STREET DROP OFF AND LOAD ALONG THE ROUTE,TURN RIGHT INTO UMZILA STREET DROP OFF AND LOAD ALONG THE ROUTE,TURN RIGHT INTO UMZILA STREET DROP OFF AND LOAD ALONG THE ROUTE,TURN RIGHT INTO UMZILA STREET DROP OFF AND LOAD, TURN LEFT INTO BOTSWANA STREET DROP OFF AND LOAD,TURN RIGHT INTO KHOZA STREET DROP OFF AND LOAD ALONG THE ROUTE,TURN RIGHT INTO KHOZA STREET DROP OFF AND LOAD, TURN LEFT INTO BOTSWANA STREET DROP OFF AND LOAD,TURN RIGHT INTO KHOZA STREET DFRO OFF AND LOAD,TURN LEFT INTO ROETS DRIVE,TURN RIGHT INOT M.C. BOTHA DRIVE,TURN RIGHT INTO LESEDI TAXI RANK(VOSLOORUS) DROP OFF AND LOAD.

RETURN ROUTE: FROM LESEDI TAXI RANK TURN RIGHT INTO M.C.BOTHA DRIVE, PROCEED STRAIGHT AND JOIN BARRY MARAIS DRIVE, TURN RIGHT INTO OLD HEIDELBURG ROAD, LOAD, AND REUTRN BACK SAME ROUTE TO GERMISTON STATION TAXI RANK.

ALTERNATIVE RETURN ROUTE: FROM LESEDI TAXI RANK TURN RIGHT INTO M.C.BOTHA DRIVE, PROCEED STRAIGHT AND JOIN BARRY MARAIS DRIVE, ON RAMP INTO N3, OFF RAMP INTO GERMISTON, PROCEED STRAIGHT AND JOIN REFINERY ROAD DROP OFF, TURN LEFT INTO JACK STREET DROP OFF, TURN RIGHT INTO RAILWAY STREET, TURN LEFT INTO GERMISTON STATION TAXI RANK.

- 7.1.1.3 GERMISTON STATION MAIN TAXI RANK (Origin), CORNER LUTHANDO STREET & LEONDALE ROAD (LEONDALE) (Destination) GPEMM(GGTA)0912(1001N31001UR00055605)FROM GERMISTON STATION TAXI RANK LOAD,TURN LEFT INTO RAILWAY STREET, TURN RIGHT INTO OOSTHUIZEN STREET,TURN LEFT INTO VICTORIA STREET, PROCEED STRAIGHT AND JOIN ELSBURG ROAD DROP OFF AND LOAD,PROCEED STRAIGHT AND JOIN OLIVIER ROAD DROP OFF AND LOAD,PROCEED STRAIGHT AND JOIN OLIVIER ROAD DROP OFF AND LOAD,PROCEED STRAIGHT AND JOIN OLIVIER ROAD DROP OFF AND LOAD,PROCEED STRAIGHT AND JOIN OLIVIER ROAD DROP OFF AND LOAD,PROCEED STRAIGHT AND JOIN OSBORN ROAD,PROCEED STRAIGHT AND DROP OFF AND LOAD AT LICENCE DEPARTMENT,TURN RIGHT INTO VAN DYK ROAD R554,PROCEED STRAIGHT INTO HEIDELBURG ROAD DROP OFF AND LOAD,TURN LEFT INTO CALTEX GARAGE,BLOUBOK WEG DROP OFF AND LOAD,TURN RIGHT INTO CURRY STREET DROP OFF AND LOAD,TURN LEFT INTO AGAPANTUS WEG DROP OFF AND LOAD,TURN LEFT INTO LUTHANDO STREET AND LEONDALE ROAD DROP OFF AND LOAD,TURN LEFT INTO LUTHANDO STREET AND LEONDALE ROAD DROP OFF AND LOAD,TURN LEFT INTO LUTHANDO STREET AND LEONDALE ROAD DROP OFF AND LOAD,TURN RIGHT INTO LUNDLELO STREET, DROP OFF AND LOAD,TURN LEFT INTO LUTHANDO STREET, TURN RIGHT INTO JACK STREET,TURN RIGHT INTO RAILWAY STREET,TURN LET INTO GERMISTON STATION TAXI RANK.
- 7.1.1.4 GERMISTON STATION MAIN TAXI RANK (Origin), BENONI STATION TAXI RANK (Destination) -GPEMM(GGTA)0911(1001N31000P100055604)FROM GERMISTON STATION TAXI RANK LOAD,TURN LEFT INTO RAILWAY STREET,TURN LEFT INTO LINTON JONES STREET,PROCEED STRAIGHT AND JOIN TIDE ROAD,PROCEED STRAIGHT INTO LOWER BOKSBURG ROAD,PROCEED STRAIGHT INTO RONDEBULT ROAD,TURN LEFT INTO COMMISIONER STREET DROP OFF,PROCEED STRAIGHT INTO LEUWPOORT STREET,PROCEED STRAIGHT AND JOIN COMMISIONER STREET DROP OFF ,TURN RIGHT INTO LINCOLN

ROAD DROP OFF, TURN RIGHT INTO BIRMINGHAM STREET, TURN LEFT INTO LYNTON STREET, DROP OFF AND LOAD, PROCEED STRAIGHT INTO BENONI STATION TAXI RANK DROP OFF AND LOAD AND RETURN BACK SAME ROUTE TO GERMISTON STATION TAXI RANK.

- 7.1.1.4 GERMISTON STATION MAIN TAXI RANK (Origin), TAXIDO JUNCTION PLATFORM 37, VEREENIGING (Destination) -GPEMM(GGTA)0910(1001N31001V210055603)FROM GERMISTON STATION TAXI RANK LOAD, TURN TURN RIGHT INTO PLANTATION STREET, TURN RIGHT INTO RAND ROAD, TURN LEFT INTO PARK STREET , TURN LEFT INTO JACK STREET, PROCEED STRAIGHT INTO M2 WEST, TURN RIGHT INTO N3 SOUTH, PROCEED STRAIGHT INTO N12, PROCEED STRAIGHT AND JOIN R59, OFF RAMP INTO SWARTKPOPPIES DROP OFF AND LOAD, OFF RAMP INTO KLIPRIVIER DROP OFF, OFF RAMP INTO RAND VAAL 39 DROP OFF AND LOAD, PROCEED STRAIGHT INTO BLOCKHOUSE STOP ONE DROP OFF AND LOAD, OFF RAMP INTO RAND EVATON DROP OFF AND LOAD, OFF RAMP INTO RAND VAAL WALKERVILLE, PROCEED STRAIGHT INTO HENLEY DRIVE DRO OFF AND LOAD, PROCEED STRAIGHT INTO MEYER STREET DROP OFF, OFF RAMP INTO VILLIERS REDAN DROP OFF AND LOAD, OFF RAMP INTO VOOR TREKKER STREET, DROP OFF, TURN LEFT INTO BLACONSFIELD, PROCEED STRAIGHT INTO VORTREKKER STREET, DROP OFF, TURN LEFT INTO BEACONSFIELD, PROCEED STRAIGHT INTO VEREIGING TAXIDO JUNCTION TAXI DROP OFF AND LOAD. RETURN ROUTE : RETURN BACK SAME ROUTE UNTIL GERMISTON, TURN RIGHT ITMO REFINERY ROAD., TURN LEFT INTO JACK STREET DROP OFF, PROCEED STRAIGHT INTO PARLK ROAD DROP OFF, TURN RIGHT INTO RAILWAY STREET, DROP OFF, TURN LEFT INTO GERMISTON STATION TAXI RANK.
- 7.1.1.4 GERMISTON STATION MAIN TAXI RANK (Origin), MIDRAND MAIN TAXI RANK (Destination) -GPEMM(GGTA)0909(1001N31001KO10055600)FROM GERMISTON STATION TAXI RANK LOAD, TURN TURN RIGHT INTO PLANTATION STREET, TURN RIGHT INTO RAND ROAD, TURN LEFT INTO PARK STREET , TURN LEFT INTO JACK STREET, PROCEED STRAIGHT INTO M2 WEST, TURN RIGHT INTO N3 NORTH , TURN RIGHT INTO MODDERFONTEIN OFF RAMP, DROP OFF AND LOAD, RETURN BACK TO N3 NORTH, TURN RIGHT INTO N1 NORTH, TURN RIGHT INTO ALANDALE ROAD, TURN LEFT INTO OLD PRETORIA ROAD DROP OFF AND LOAD AND RETURN BACK SAME ROUTE TO GERMISTON STATION TAXI RANK.
- 7.1.1.4 GERMISTON STATION MAIN TAXI RANK (Origin), EASTGATE MAIN TAXI RANK @ THE SHOPPING CENTRE (Destination) - GPEMM(GGTA)0908.A2(1001N31001LD00055599)FROM GERMISTON STATION TAXI RANK LOAD,PROCEED STRAIGHT AND JOIN PLANTATION ROAD,TURN RIGHT INTO RAND ROAD,TURN LEFT INTO PARK STREET,TURN LEFT INTO JACK STREET,PROCEED STRAIGHT AND JOIN M2 WEST,PROCEED STRAIGHT AND JOIN N3 NORTH,VAN BUREN OFF RAMP DROP OFF AND LOAD,PROCEED STRSIGHT AND JOIN VANDEN LINDEN ROAD DROP OFF AND LOAD,TUTRN LEFT ITNO SMITH ROAD DROP OFF AND LOAD,TURN RIGHT ITNO ABROATH ROAD DROP OFF AND LOAD,TUTRN LEFT ITNO VISCOUNT ROAD,TURN LEFT INTO EAST GATE SHOPPING CENTRE DROP OFF AND LOAD AND RREWTURNBACK SAME ROUTE TO GERMISTON STATION TAXI RANK.
- 7.1.1.4 GERMISTON STATION MAIN TAXI RANK (Origin), EASTGATE MAIN TAXI RANK @ THE SHOPPING CENTRE (Destination) - GPEMM(GGTA)0908.A1(1001N31001LD00055597)FROM GERMISTON STATION TAXI RANK LOAD,TURN RIGHT INTO HIGH ROAD,TURN RIGHT INTO PARK ROAD,TURN RIGHT INTO JOUBERT STREET,TURN LEFT INTO ODENDAAL ROAD,TURN RIGHT INTO MEYER STREET,PROCEED STRAIGHT AND JOIN RISSIK STREET,TURN LEFT INTO MAIN REEF ROAD DROP OFF AND LOAD,PROCEED STRAIGHT AND JOIN SHAMROCK ROAD DROP OFF AND LOAD,PROCEED STRAIGHT AND JOIN A.G. DE WET ROAD,DROP OFF AND LOAD,TURN LEFT INTO KLOOF ROAD DROP OFF AND LOAD,TURN RIGHT INTO KINGSROAD DROP OFF AND DORD,TURN LEFT INTO VAN BUREN ROAD DROP OFF AND LOAD,PROCEED STRAIGHT AND JOIN SMITH DROP OFF, TURN RIGHT INTO BRAAD FORD ROAD DROP OFF AND LOAD,PROCEED STRAIGHT AND JOIN SMITH DROP OFF, TURN RIGHT INTO BRAAD FORD ROAD DROP OFF AND LOAD, AND RETURN BACK SAME ROUTE TO GERMISTON STATION TAXI RANK.
- 7.1.1.4 GERMISTON STATION MAIN TAXI RANK (Origin), EASTGATE MAIN TAXI RANK @ THE SHOPPING CENTRE (Destination) - GPEMM(GGTA)0908(1001N31001LD00055596)FROM GERMISTON STATION TAXI RANK LOAD, TURN RIGHT INTO PLANTATION STREET, TURN RIGHT INTO RAND ROAD, TURN LEFT INTO PARK STREET , TURN LETF INTO JACK STREET, TURN RIGHT INTO MEYER STREET, TURN LEFT INTO EXODUS STREET, TURN LEFT INTO MAIN REEF ROAD, PROCEED STRAIGHT AND JOIN STANHOPE STREET, TURN RIGHT INTO MULLINS STREET, TURN RIGHT INTO OXFORD ROAD DROP OFF AND LOAD, TURN LEFT INTO SMITH ROAD DROP OFF AND LOAD, TURN RIGHT INTO BRAADFORD ROAD DROP OFF , TURN LEFT INTO VISCOUNT ROAD, TURN LEFT INTO EASTGATE SHOPPING CENTRE TAXI RANK DROP OFF AND LOAD,

RETURN ROUTE: RETURN BACK SAME ROUTE UNTIL EXODUS STREET, PROCEED STRAIGHT AND JOIN VICTORIA STREET, TURN LEFT INTO JACK STREET, PROCEED STRAIGHT AND JOIN RAILWAY STREET, TURN LEFT INTO GERMISTON STATION TAXI RANK.

ALTERNATIVE RETURN ROUTE: FROM EASTGATE TAXI RANK ,TURN LEFT INTO BRAAD FORD STREET,PROCEED STRAIGHT INTO N12,PROCEED STRAIGHT AND JOIN N3,OFF RAMP INTO REFINERY,TURN LEFT INTO JACK STREET AND RETURN BACK SAME ROUTE TO GERMISTON STATION TAXI RANK.

7.1.1.4 GERMISTON STATION MAIN TAXI RANK (Origin), TEMBISA THITENG TAXI RANK (Destination) -

GPEMM(GGTA)0907.A1(1001N31001MK00055595)FROM GERMISTON STATION TAXI RANK LOAD, TURN RIGHT INTO PLANTATION ROAD, TURN RIGHT INTO RAND ROAD, TURN LEFT IN TO PARK ROAD, TURN RIGHT INTO MEYERS STREET, PROCEED STRAIGHT INTO JOHAN RISSIK ROAD DROP OFF AND LOAD, PROCEED STRAIGHT INTO MAY DEEP ROAD TO PARK ROAD TURN RIGHT TO MEYER STREET, DROP OFF AND LOAD, TURN LEFT INTO MAIN REEF ROAD, PROCEEED STRAIGHT INTO SHAMROCK ROAD DROP OFF AND LOAD, PROCEED STRAIGHT INTO A.G. DE WET AVENUE, DROP OFF AND LOAD, PROCEED STRAIGHT INTO EDENVALE ROAD, TURN RIGHT INTO DICKCAM ROAD, TURN RIGHT INTO HERMAN STREET DROP OFF AND LOAD, TURN LEFT INTO SHERLTON STREET, TURN RIGHT INTO SAND VALLE ROAD, PROCEED STRAIGHT INTO BRABAZONE ROAD, TURN LEFT INTO ISANDO ROAD, PROCEED STRAIGHT INTO ZUURFONTEIN ROAD DROP OFF AND LOAD, PROCEED STRAIGHT INTO ANDREW MAPHETHO DRIVE, DROP OFF AND LOAD, TURN RIGHT INTO BENJI STREET, TURN LEFT INTO THITENG TAXI RANK DROP OFF AND LOAD AND RETURN BACK SAME ROUTE TO GERMISTON STATION TAXI RANK.

- 7.1.1.4 GERMISTON STATION MAIN TAXI RANK (Origin), TEMBISA THITENG TAXI RANK (Destination) -GPEMM(GGTA)0907(1001N31001MK00055594)FROM GERMISTON STATION TAXI RANK LOAD, TURN RIGHT INTO PLANTATION ROAD,TURN RIGHT INTO RAND ROAD,TURN LEFT IN TO PARK ROAD,TURN RIGHT INTO MEYERS STREET,PROCEED STRAIGHT INTO JOHAN RISSIK ROAD DROP OFF AND LOAD,PROCEED STRAIGHT INTO MAY DEEP ROAD TO PARK ROAD TURN RIGHT TO MEYER STREET,TUTRN RIGHT INTO MILNER STREET,PROCEED STRAIGHT INTO KESWICK STREET,TURN LEFT INTO STANLEY STREET,TURN RIGHT INTO MAIN REEF ROAD,TURN LFET INTO HOMESTEAD ROAD,PROCEED STRAIGHT INTO ACACIA ROAD,PROCEED STRAIGHT INTO BARBARA ROAD,TURN RIGHT INTO ELECTRON AVENUE,DROP OFF AND LOAD,TURN LEFT INTO ISANDO ROAD,DROP OFF AND LOAD,PROCEED STRAIGHT INTO ZUURFONTEIN ROAD DROP OFF AND LOAD,PROCEED STRAIGHT INTO ANDREW MAPHETHO DRIVE,DROP OFF AND LOAD,TURN RIGHT INTO BENJI STREET,TURN LEFT INTO THITENG TAXI RANK DROP OFF AND LOAD AND RETURN BACK SAME ROUTE TO GERMISTON STATION TAXI RANK.
- 7.1.1.4 GERMISTON STATION MAIN TAXI RANK (Origin), SEBENZA TAXI RANK (Destination) -GPEMM(GGTA)0906(1001N31001UQ00055593)FROM GERMISTON STATION TAXI RANK LOAD, TURN RIGHT INTO PLANTATION ROAD, TURN RIGHT INTO RAND ROAD, TURN LEFT IN TO PARK ROAD, TURN RIGHT INTO MEYERS STREET, PROCEED STRRAIGHT INTO JOHAN RISSIK ROAD DROP OFF AND LOAD,PROCEED STRAIGHT INTO MAY DEEP ROAD TO PARK ROAD TURN RIGHT TO MEYER STREET, DROP OFF AND LOAD, TURN LEFT INTO MAIN REEF ROAD, PROCEEED STRAIGHT INTO SHAMROCK ROAD DROP OFF AND LOAD, PROCEED STRAIGHT INTO A.G. DE WET AVENUE, DROP OFF AND LOAD,PROCEED STRAIGHT INTO EDENVALE ROAD, TURN RIGHT INTO A.G. DE WET AVENUE, DROP OFF AND LOAD,PROCEED STRAIGHT INTO EDENVALE ROAD, TURN RIGHT INTO DICKCAM ROAD, TURN RIGHT INTO HERMAN STREET DROP OFF AND LOAD,TURN LEFT INTO SHERLTON STREET DROP OFF AND LOAD,PROCEED STRAIGHT INTO HARRIS ROAD,PROCEED STRAIGHTINTO BESCHANA ROAD DROP OFF AND LOAD,TURN RIGHT INTO VENDA ROAD DROP OFF AND LOAD,TURN LEFT INTO BEUKES ROAD DROP OFF AND LOAD,TURN LEFT INTO BEWBES NORTH ROAD,TURN RIGHT INTO SEBENZA TAXI RANK DROP OFF AND LOAD AND

RETURN ROUTE: RETURN BACK UNTIL GERMISTON, TURN RIGHT INTO VICTORIA STREET, TURN LEFT INTO PARK ROAD DRO OFF, TURN RIGHT INTO RAILWAY STREET, DROP OFF, AND TURN LEFT INTO GERMISTON STATION TAXI RANK.

- 7.1.1.4 GERMISTON STATION MAIN TAXI RANK (Origin), EDENMALL TAXI RANK (Destination) -GPEMM(GGTA)0905(1001N31001MN00055592)FROM GERMISTON STATION TAXI RANK LOAD,TURN RIGHT INTO PLANTATION ROAD,TURN RIGHT INTO RAND ROAD,TURN LEFT IN TO PARK ROAD,TURN RIGHT INTO MEYERS STREET,PROCEED STRRAIGHT INTO JOHAN RISSIK ROAD DROP OFF AND LOAD,PROCEED STRAIGHT INTO MAY DEEP ROAD TO PARK ROAD TURN RIGHT TO MEYER STREET,DROP OFF AND LOAD,TURN LEFT INTO MAIN REEF ROAD,PROCEED STRAIGHT INTO SHAMROCK ROAD DROP OFF AND LOAD,TURN RIGHT INTO CHURCH HILL AVENUE,PROCEED STRAIGHT INTO SHAMROCK ROAD DROP OFF AND LOAD,TURN RIGHT INTO A.G. DE WET AVENUE,DROP OFF AND LOAD,PROCEED STRAIGHT INTO EDENVALE ROAD DROP OFF AND LOAD,PROCEED STRAIGHT INTO VAN RIEBEECK AVENUE DROP OFF AND LOAD,TURN RIGHT INTO 3RD STREET,TURN LEFT INTO VOORTREKKER STREET,TURN LEFT INTO EDEN MALL TAXI RANK DROP OFF AND LOAD AND RETURN BACK SAME ROUTE TO GERMISTON STATION TAXI RANK.
- 7.1.1.5 GERMISTON STATION MAIN TAXI RANK (Origin), EDENVALE EXTENSION 1 TEMPORARY ALLOCATED TAXI RANK (Destination) - GPEMM(GGTA)0904(1001N31001UP00055586)FROM GERMISTON STATION TAXI RANK LOAD,TURN RIGHT INTO PLANTATION ROAD,TURN RIGHT INTO RAND ROAD,TURN LEFT IN TO PARK ROAD,TURN RIGHT INTO MEYERS STREET,PROCEED STRRAIGHT INTO JOHAN RISSIK ROAD DROP OFF AND LOAD,PROCEED STRAIGHT INTO MAY DEEP ROAD TO PARK ROAD TURN RIGHT TO MEYER STREET,DROP OFF AND LOAD, TURN LEFT INTO MAIN REEF ROAD,PROCEEED STRAIGHT INTO SHAMROCK ROAD DROP OFF AND LOAD,TURN RIGHT INTO CHURCH HILL AVENUE,PROCEED STRAIGHT INTO MAIN ROAD DROP OFF AND LOAD,TURN RIGHT INTO A.G. DE WET AVENUE,DROP OFF AND LOAD,PROCEED STRAIGHT INTO MAIN ROAD DROP OFF AND LOAD,TURN RIGHT INTO A.G. DE WET AVENUE,DROP OFF AND LOAD,PROCEED STRAIGHT INTO EDENVALE ROAD DROP OFF AND LOAD,PROCEED STRAIGHT INTO VAN RIEBEECK AVENUE DROP OFF AND LOAD AND RETURN BACK SAME ROUTE TO GERMISTON STATION TAXI RANK.
- 7.1.1.5 GERMISTON STATION MAIN TAXI RANK (Origin), EASTLEIGH COMMUTA CENTRE TAXI RANK (EDENVALE)

(Destination) - GPEMM(GGTA)0903.A2(1001N31001U000055583)FROM GERMISTON STATION TAXI RANK LOAD, TURN RIGHT INTO PLANTATION ROAD, TURN RIGHT INTO RAND ROAD, TURN LEFT IN TO PARK ROAD, TURN RIGHT INTO MEYERS STREET, PROCEED STRAIGHT INTO JOHAN RISSIK ROAD DROP OFF AND LOAD, PROCEED STRAIGHT INTO MAY DEEP ROAD TO PARK ROAD TURN RIGHT TO MEYER STREET, DROP OFF AND LOAD, TURN LEFT INTO MAIN REEF ROAD, PROCEED STRAIGHT INTO SHAMROCK ROAD DROP OFF AND LOAD, TURN RIGHT INTO CHURCH HILL AVENUE, PROCEED STRAIGHT INTO MAIN ROAD DROP OFF AND LOAD, TURN RIGHT INTO A.G. DE WET AVENUE, DROP OFF AND LOAD, PROCEED STRAIGHT INTO BENVALE ROAD DROP OFF AND LOAD, PROCEED STRAIGHT INTO VAN RIEBEECK AVENUE DROP OFF AND LOAD, TURN RIGHT INTO POT GIETER STREET DROP OFF AND LOAD, PROCEED STRAIGHT AND JOIN EDENVALE ROAD DROP OFF AND LOAD, PROCEED STRAIGHT INTO VAN RIEBEECK AVENUE DROP OFF AND LOAD, TURN RIGHT INTO POT GIETER STREET DROP OFF AND LOAD, PROCEED STRAIGHT AND JOIN EDENVALE ROAD DROP OFF AND LOAD, PROCEED STRAIGHT INTO EASTLEIGH TAXI RANK DROP OFF AND LOAD, AND RETURN BACK SAME ROUTE TO GERMISTON STATION TAXI RANK

7.1.1.5 GERMISTON STATION MAIN TAXI RANK (Origin), EASTLEIGH COMMUTA CENTRE TAXI RANK (EDENVALE) (Destination) - GPEMM(GGTA)0903.A1(1001N31001UO00055582)FROM GERMISTON STATION TAXI RANK LOAD, TURN RIGHT INTO PLANTATION ROAD, TURN RIGHT INTO RAND ROAD, TURN LEFT IN TO PARK ROAD, TURN RIGHT INTO MEYERS STREET, PROCEED STRAIGHT INTO JOHAN RISSIK ROAD DROP OFF AND LOAD, PROCEED STRAIGHT INTO MAY DEEP ROAD TO PARK ROAD TURN RIGHT TO MEYER STREET, DROP OFF AND LOAD, TURN LEFT INTO MAIN REEF ROAD, PROCEEED STRAIGHT INTO SHAMROCK ROAD DROP OFF AND LOAD, TURN RIGHT INTO CHURCH HILL AVENUE, PROCEED STRAIGHT INTO MAIN ROAD DROP OFF AND LOAD, TURN RIGHT INTO A.G. DE WET AVENUE, DROP OFF AND LOAD, PROCEED STRAIGHT INTO BENVALE ROAD DROP OFF AND LOAD, PROCEED STRAIGHT INTO VAN RIEBEECK AVENUE DROP OFF AND LOAD, TURN RIGHT INTO 2ND STREET, DROP OFF AND LOAD, TURN LEFT INTO MAIN ROAD, DROP OFF AND LOAD, PROCEED STRAIGHT INTO EASTLEIGH COMMUNITY MAIN TAXI RANK DROP OFF AND LOAD.

RETURN ROUTE: TURN RIGHT INTO MAIN ROAD, TURN LEFT INTO EDENVALE ROAD, PROCEED STRAIGHT AND TURN RIGHT INTO HOUT STREET DROP OFF AND LOAD, AND RETURN BACK SAME ROUTE TO GERMISTON STATION TAXI RANK.

ALTERNATIVE RETURN ROUTE: TURN LEFT INTO MAIN ROAD, PROCEED STRAIGHT AND TURN RIGHT INTO HOUT STREET DROP OFF AND LOAD, AND RETURN BACK SAME ROUTE TO GERMISTON STATION TAXI RANK.

7.1.1.5 GERMISTON STATION MAIN TAXI RANK (Origin), EASTLEIGH COMMUTA CENTRE TAXI RANK (EDENVALE) (Destination) - GPEMM(GGTA)0903(1001N31001U000055581)FROM GERMISTON STATION TAXI RANK LOAD, TURN RIGHT INTO PLANTATION ROAD, TURN RIGHT INTO RAND ROAD, TURN LEFT IN TO PARK ROAD, TURN RIGHT INTO MEYERS STREET, PROCEED STRRAIGHT INTO JOHAN RISSIK ROAD DROP OFF AND LOAD, PROCEED STRAIGHT INTO MAY DEEP ROAD TO PARK ROAD TURN RIGHT TO MEYER STREET, DROP OFF AND LOAD, TURN LEFT INTO MAIN REEF ROAD, PROCEEED STRAIGHT INTO SHAMROCK ROAD DROP OFF AND LOAD, PROCEED STRAIGHT INTO A.G. DE WET AVENUE, DROP OFF AND LOAD, PROCEED STRAIGHT INTO EDENVALE ROAD DROP OFF AND LOAD, PROCEED STRAIGHT INTO VAN RIEBEECK AVENUE DROP OFF AND LOAD, TURN RIGHT INTO 2ND STREET, DROP OFF AND LOAD, TURN LEFT INTO MAIN ROAD, DROP OFF AND LOAD, PROCEED STRAIGHT INTO EASTLEIGH COMMUNITY MAIN TAXI RANK DROP OFF AND LOAD.

RETURN ROUTE: TURN RIGHT INTO MAIN ROAD, PROCEED STRAIGHT AND TURN RIGHT INTO HOUT STREET DROP OFF AND LOAD, AND RETURN BACK SAME ROUTE TO GERMISTON STATION TAXI RANK.

7.1.1.5 EASTGATE MAIN TAXI RANK @ THE SHOPPING CENTRE (Origin), EDENMALL TAXI RANK (Destination) -GPEMM(GGTA)0902(1001LD1001MN00055580)FROM EAST GATE SHOPPING CENTRE TAXI RANK LOAD,TURN LEFT INTO BRAAD FORD STREET,TURN RIGHT INTO VISCOUNT ROAD, TURN LEFT INTO ABROATH ROAD,TURN LET INTO VAN DER LINDEN ROAD DROP OFF AND LOAD,TURN RIGHT INTO BOEING WEST DROP OFF AND LOAD,PROCEED STRAIGHT INTO CIVIC DRIVE DROP OFF AND LOAD,TURN LEFT INTO PEN HURST STREET DROP OFF AND LOAD,TURN RIGHT INTO FAIRWAY AVENUE DROP OFF AND LOAD,TURN RIGHT INTO MARAIS STREET DROP OFF AND LOAD, TURN LET INTO BOEING EAST DROP OFF AND LOAD,TURN LEFT INTO 1ST STREET DROP OFF AND LOAD,TURN RIGHT INTO 2ND STREET DROP OFF AND LOAD,TURN LEFT INTO VOORTREKKER STREET DROP OFF AND LOAD,TURN RIGHT INTO EDENMALL TAXI RANK DROP OFF AND LOAD.

RETURN ROUTE : FROM EDENMALL TAXI RANK, TURN RIGHT INTO VOORTREKKER STREET, TURN RIGHT INTO 3RD STREET, TURN LEFT INTO 8TH STREET LOAD, TURN RIGHT INTO HOWARD ROAD DROP OFF AND LOAD, TURN LEFT INTO 1ST STREET AND RETURN BACK SAME ROUTE TO EASTGATE SHOPPING CENTRE TAXI RANK.

7.1.1.5 EASTGATE MAIN TAXI RANK @ THE SHOPPING CENTRE (Origin), ELANDSFONTEIN STATION TAXI RANK (Destination) - GPEMM(GGTA)0901.A2(1001LD1000IP00055579)FROM EASTGATE SHOPPING CENTRE TAXI RANK LOAD, TURN LEFT INTO BRAADFORD ROAD, PROCEED STRAIGHT INTO N12, PROCEED STRAIGHT AND TURN LEFT INTO KRAFT ROAD, TURN LEFT INTO AMBER ROAD, TURN RIGHT INTO ELANDSFONTEIN STATION TAXI RANK. RETURN ROUTE: TURN RIGHT INTO AMBER ROAD, TURN LEFT ITNO SERENADE STREET, TURN RIGHT INTO ATLAS ROAD, AND RETURN BACK SAME ROUTE TO EASTGATE SHOPPING CENTRE TAXI RANK.

7.1.1.5 EASTGATE MAIN TAXI RANK @ THE SHOPPING CENTRE (Origin), ELANDSFONTEIN STATION TAXI RANK (Destination) - GPEMM(GGTA)0901.A1(1001LD1000IP00055578)FROM EASTGATE SHOPPING CENTRE TAXI RANK LOAD, TURN RIGHT INTO BRAADFORD ROAD, TURN LEFT INTO NICOL ROAD, TURN RIGHT INTO ABROATH ROAD, TURN LEFT INTO SMITH ROAD, PROCEED STRAIGHT AND JOIN KLOOF, TURN LEFT INTO VAN BUREN STREET DROP OFF AND LOAD, PROCEED STRAIGHT AND JOIN NORTH REEF ROAD DROP OFF AND LOAD, TURN LEFT INTO SAM GREEN ROAD DROP OFF AND LOAD, PROCEED STRAIGHT AND JOIN NORTH REEF, TORIGHT AND JOIN TUNEY STREET, TURN LEFT INTO BARBARA STREET, TURN RIGHT INTO OLIFANTS STREET, PROCEED STRAIGHT AND JOIN SERENADE ROAD, TURN LEFT INTO ELANDFONTEIN STATION TAXI RANK DROP OFF AND LOAD.

RETURN ROUTE: TURN RIGHT INTO AMBER ROAD, TURN LEFT ITNO SERENADE STREET, TURN RIGHT INTO ATLAS ROAD, AND RETURN BACK SAME ROUTE TO EASTGATE SHOPPING CENTRE TAXI RANK.

7.1.1.5 EASTGATE MAIN TAXI RANK @ THE SHOPPING CENTRE (Origin), ELANDSFONTEIN STATION TAXI RANK (Destination) - GPEMM(GGTA)0901(1001LD1000IP00055577)FROM EASTGATE SHOPPING CENTRE TAXI RANK LOAD, TURN RIGHT INTO BRAADFORD ROAD, TURN LEFT INTO SMITH ROAD DROP OFF AND LOAD, PROCEED STRAIGHT INTO KLOOF STREET DROP OFF AND LOAD, TURN LEFT INTO VAN BUREN STREET DROP OFF AND LOAD, PROCEED STRAIGHT AND JOIN NORTH REEF ROAD DROP OFF AND LOAD, TURN LEFT INTO BARBARA ROAD DROP OFF AND LOAD, TURN RIGHT INTO ATLAS ROAD DROP OFF AND LOAD, TURN LEFT INTO CRAFT ROAD DROP OFF AND LOAD, TURN LEFT INTO AMBER STREET DROP OFF AND LOAD, TURN RIGHT INTO ELANDFONTEIN STATION TAXI RANK DROP OFF AND LOAD.

RETURN ROUTE: TURN RIGHT INTO AMBER ROAD, TURN LEFT INTO SERENADE STREET, TURN RIGHT INTO ATLAS ROAD, AND RETURN BACK SAME ROUTE TO EASTGATE SHOPPING CENTRE TAXI RANK.

1) AOGPGP012539	3 2) PRINCE BONGANI MOKGOSI	<ol> <li>11229 PHUTI STREET, DAVEYTON, BENONI, 1520</li></ol>
3	8706156035085	Benoni Taxi Association
4) not available 6)	New OL	5) 1 x 15 (Seating) Gazette Number: EKU - New App 31 (10 Sep 2018)

- 7.1.) Proposed List of Routes
- 7.1.1.) Minibus taxi-type service
- 7.1.1.1. LAKESIDE TAXI RANK (Lake Side Mall) (Origin), SEYISO & EISELEN STREET TEMPORARY ALLOCATED TAXI RANK (DAVEYTON) (Destination) - GPEMMBTA0103A4(1000P21000P800051271)FROM TEMPORARY ALLOCATED TAXI RANK NEXT TO LAKESIDE MALL LOAD,TURN LEFT INTO VOORTREKKER STREET,TURN LEFT INTO KEMPSTON STREET,TURN RIGHT INTO WILLSTEAD STREET,TURN LEFT INTO PRINCESS STREET,PROCEED STRAIGHT AND JOIN NEW MODDE ROAD,TURN LEFT INTO DAVEYTON ROAD,PROCEED STRAIGHT INTO HEALD STREET DROP OFF AND LOAD,PROCEED STRAIGHT AND JOIN EISELEN STREET,TURN LEFT INTO MOCKE STREET DROP OFF AND LOAD,PROCEED STRAIGHT AND TURN LEFT INTO EISELEN STREET,PROCEED STRAIGHT INTO SEYISO AND EISELEN TEMPORARY ALLOCATED TAXI RANK DROP OFF AND LOAD,AND RETURN BACK SAME ROUTE TO LAKESIDE TAXI RANK.
- 7.1.1.2. LAKESIDE TAXI RANK (Lake Side Mall) (Origin), SEYISO & EISELEN STREET TEMPORARY ALLOCATED TAXI RANK (DAVEYTON) (Destination) - GPEMMBTA0103A5(1000P21000P800051272)FROM TEMPORARY ALLOCATED TAXI RANK NEXT TO LAKESIDE MALL IN BENONI LOAD,TURN RIGHT INTO VOORTREKKER STREET,PROCEED STRAIGHT AND JOIN 7TH STREET,TURN RIGHT INTO 5TH STREET,TURN LEFT INTO 2ND STREET DROP OFF AND LOAD,TURN RIGHT INTO ELEVENTH STREET DROP OFF AND LOAD,TURN LEFT INTO PRETORIA ROAD DROP OFF AND LOAD,TURN RIGHT INTO SPRINGS ROAD R51 DROP OFF AND LOAD,TURN RIGHT INTO CONCOURT STREET/SENTRAST STREET DROP OFF AND LOAD,TURN LEFT INTO TOTIUS STREET DROP OFF AND LOAD,TURN RIGHT AND JOIN SPRINGS ROAD DROP OFFAND LOAD,TURN RIGHT INTO KINGSWAY ROAD DROP OFF AND LOAD,TURN LEFT INTO HEALD STREET, DROP OFF AND LOAD AND PROCEED STRAIGHT INTO VARIOUS ALTERNATIVES,DROP OFF AND LOAD AND RETURN BACK TO LAKESIDE TAXI RANK.
- 7.1.1.3. DUNSWART STATION TAXI RANK (Origin), KINGSWAY TAXI RANK (Destination) -GPEMMBTA0151(1000J31000P500051302)FROM DUNSWART STATION TAXI RANK LOAD, TURN LEFT INTO LINCOLN STREET, TURN RIGHT INTO BENLEY STREET, TURN LEFT INTO READING ROAD, TURN LEFT INTO LANCASTER STREET, TURN LEFT INTO R23, TURN RIGHT INTO MAIN REEF ROAD, TURN LEFT INTO R29, TURN LEFT INTO R51, DROP OFF AND LOAD, TURN LEFT INTO KINGSWAY TAXI RANK DROP OFF LOAD AND RETURN BACK SAME ROUTE TO DUNSWART STATION TAXI RANK.
- 7.1.1.4. ACTONVILLE CIRCLE TAXI RANK (Origin), KINGSWAY TAXI RANK (Destination) -GPEMMBTA0153(1000BW1000P500051303)FROM ACTONVILLE CIRCLE TAXI RANK LOAD, PROCEED STRAIGHT INTO READING ROAD, TURN LEFT INTO LANCASTER ROAD, TURN LEFT INTO R23, TURN RTGHT INTO MAIN

REEF ROAD, TURN LOEFT INTO R29, TURN LEFT INTO R51, DROP OFF AND LOAD, TURN LEFT INTO KINGSWAY TAXI RANK DROP OFF AND LOAD AND RETURN BACK SAME ROUTE TO ACTONVILLE CIRCLE TAXI RANK.

- 7.1.1.5. LAS VEGAS TAXI RANK (ETWATWA) (Origin), ATLASVILLE TAXI RANK (Destination) -GPEMMBTA0126(1000PE1205LI00051004)FROM LASVEGAS TAXI RANK(ETWATWA) LOAD, TURN LEFT INTO EISELEN STREET, TURN RIGHT INTO MADIKIZELA STREET, TURN RIGHT INTO HOLLFONTEIN ROAD, TURN RIGHT INTO N12, OFF RAMP AND TURN RIGHT INTO ATLAS ROAD DROP OFF AND LOAD, TURN RIGHT INTO FINCH ROAD, TURN LEFT INTO FINCH ROAD DROP OFF AND LOAD AND RETURN BACK SAME ROUTE TO ETWATWA TAXI RANK (ETWATWA).
- 7.1.1.6. ETWATWA WEST TAXI RANK (Origin), BENONI TRAFFIC CIRCLE CORNER OF LIVERPOOL, BIRNMINGHAM & READING STREET (Destination) GPEMMBTA0116A1(1001JI1000XP00051288)FROM BARCELONA TAXI RANK LOAD,PROCEED STRAIGHT INTO ETWATWA WEST TAXI RANK LOAD,PROCEED STRAIGHT INTO KOPIE MOTEBANG AVENUE,TURN RIGHT INTO HOLLFONTEIN ROAD,TURN RIGHT INTO N12,OFF RAMP INTO TOM JONES,TURN RIGHT INTO HARPUR STREET DROP OFF AND LOAD,TURN LEFT INTO LIVERPOOL STREET DROP OFF AND LOAD ,TURN LEFT INTO BIRMINGHAM ROAD DROP OFF AND LOAD,PROCEED STRAIGHT INTO BIRMINGHAM ROAD DROP OFF AND LOAD,PROCEED STRAIGHT INTO TRAFFIC CIRCLE AT BIRMINGHAM,LIVERPOOL AND READING STREET DROP OFF AND LOAD AND RETURN BACK SAME ROUTE TO ETWATWA WEST TAXI RANK.
- 7.1.1.7. ETWATWA WEST TAXI RANK (Origin), BENONI TRAFFIC CIRCLE CORNER OF LIVERPOOL, BIRNMINGHAM & READING STREET (Destination) GPEMMBTA0116A2(1001JI1000XP00051289)FROM BARCELONA TAXI RANK LOAD,PROCEED STRAIGHT INTO ETWATWA WEST TAXI RANK LOAD,PROCEED STRAIGHT INTO KOPIE MOTEBANG AVENUE,TURN RIGHT INTO HOLLFONTEIN ROAD,TURN RIGHT INTO N12,OFF RAMP INTO SNAKE ROAD,TURN RIGHT INTO NEW MODDER ROAD,PROCEED STRAIGHT AND JOIN AMPHILL ROAD DROP OFF AND LOAD, TURN LEFT INTO KIMBOLTON ROAD DROP OFF AND LOAD,PROCEED STRAIGHT AND JOIN LIVERPOOL ROAD,TURN RIGHT INTO LURTON ROAD DROP OFF AND LOAD,TURN LEFT INTO BIRMINGHAM ROAD DROP OFF AND LOAD,PROCEED STRAIGHT INTO BIRMINGHAM ROAD DROP OFF AND LOAD,PROCEED STRAIGHT INTO TRAFFIC CIRCLE AT BIRMINGHAM,LIVERPOOL AND READING STREET DROP OFF AND LOAD AND RETURN BACK SAME ROUTE TO ETWATWA WEST TAXI RANK.
- 7.1.1.8. MAHAMBA TAXI RANK (Origin), KINGSWAY TAXI RANK (Destination) -GPEMMBTA0154(1000BX1000P500051304)FROM APEX INDUSTRIAL TEMPORARY ALLOCATED TAXI RANK LOAD, PROCEED STRAIGHT INTO APEX STREET, TURN RIGHT INTO DE TROIT ROAD, PROCEED STRAIGHT INTO APEX ROAD, TURN LEFT INTO MAIN REEF ROAD, TURN RIGHT INTO R29, TURN LEFT INTO R51 DROP OFF AND LOAD, TURN LEFT INTO KINGSWAY TAXI RANK DROP OFF AND LOAD AND RETURN BACK SAME ROUTE TO APEX INDUSTRIAL TEMPORARY ALLOCATED TAXI RANK.,
- 7.1.1.9. BARCELONA TAXI RANK (Origin), RYNFIELD TEMPORARY ALLOCATED TAXI RANK (Destination) -GPEMMBTA0155(1000PD1203E900051305)FROM BARCELONA TAXI RANK LOAD,PROCEED STRAIGHT INTO MORGAN MTEBATEBA ROAD,PROCEED STRAIGHT INTO DURANT ROAD, PROCEED STRAIGHT INTO SPRINGS ROAD DROP OFF AND LOAD,TURN LEFT INTO PRETORIA ROAD DROP OFF AND LOAD,PROCEED STRAIGHT INTO HASSIE PARK IN RYNFIELD DROP OFF AND LOAD AND RETURN BACK SAME ROUTE TO BARCELONA TAXI RANK.
- 7.1.1.1 LAKESIDE TAXI RANK (Lake Side Mall) (Origin), NORTHMEAD TAXI RANK (Destination) -GPEMMBTA0109(1000P21000J400051281)FROM BENONI LAKESIDE TAXI RANK LOAD, PROCEED STRAIGHT INTO KEMPSTON STREET, TURN RIGHT INTO VOORTREKKER STREET, PROCEED STRAIGHT AND JOIN SEVENTH STREET, TURN RIGHT INTO WEBB STREET, PROCEED STRAIGHT AND JOIN HANNEKOM STREET, TURN LEFT INTO OAK STREET, PROCEED STRAIGHT AND JOIN BENONI ROAD, TURN RIGHT INTO QUEENSBERRY STREET DROP OFF AND LOAD, TURN LEFT AND TURN RIGHT INTO HIGH ROAD, PROCEED STRAIGHT INTO GREAT NORTH ROAD DROP OFF AND LOAD, TURN RIGHT INTO BAILEY STREET DROP OFF AND LOAD, PROCEED STRAIGHT INTO STOCKROSS STREET, PROCEED STRAIGHT INTO SOUTHY STREET DROP OFF AND LOAD, PROCEED STRAIGHT INTO MAIN ROAD, PROCEED STRAIGHT INTO NORTHMEAD TAXI RANK DROP OFF AND LOAD AND RETURN BACK SAME ROUTE BACK TO BENONI LAKESIDE TAXI RANK.
- 7.1.1.1 LAKESIDE TAXI RANK (Lake Side Mall) (Origin), FOURWAY STOP BP GARAGE TEMPORARY ALLOCATED TAXI RANK (BAPSFONTEIN) (Destination) - GPEMMBTA0110(1000P21000P800051282)FROM BENONI LAKESIDE TAXI RANK LOAD, TURN RIGHT INTO VOORTREKKER STREET, PROCEED AND JOIN SEVENTH STREET, TURN RIGHT INTO FIFTH STREET, TURN LEFT INTO PRETORIA ROAD, PROCEED STRAIGHT INTO BAPSFONTEIN FOURWAY STOP BP GARAGE TEMPORARY ALLOCATED TAXI RANK DROP OFF AND LOAD AND RETURN BACK SAME ROUTE TO BENONI LAKESIDE TAXI RANK.
- 7.1.1.1 DUNSWART STATION TAXI RANK (Origin), ATLAS TAXI RANK (Destination) -GPEMMBTA0123(1000P81000J400050998)FROM DUNSWART STATION TAXI RANK LOAD, TURN LEFT INTO COMMISIONER STREET, TURN RIGHT INTO MAIN REEF ROAD, TURN LEFT INTO EDWARD STREET DROP OFF AND LOAD, TURN RIGHT INTO SUNNYSIDE STREET DROP OFF AND LOAD, TURN RIGHT INTO LAKEFIELD ROAD DROP OFF AND LOAD, PROCEED STRAIGHT INTO MAIN REEF ROAD DROP OFF AND LOAD, TURN LEFT INTO FUELED STREET DROP OFF AND LOAD, PROCEED STRAIGHT INTO MERCURY STREET DROP OFF AND

LOAD, PROCEED STRAIGHT INTO ATLAS TAXI RANK DROP OFF AND LOAD AND RETURN BACK SAME ROUTE TO DUNSWART STATION TAXI RANK.

- 7.1.1.1 BENONI STATION TAXI RANK (Origin), OAKMOOR A (OAKMOOR STATION) (Destination) -GPEMMBTA0121(1000P11000J00050997)FROM BENONI STATION TAXI RANK LOAD,TURN LEFT INTO LURTON ROAD,TURN LEFT INTO LIVERPOOL ROAD, TURN RIGHT INTO HARPUR AVENUE,TURN LEFT INTO BUNYAN STREET, PROCEED STRAIGHT INTO GREAT NORTH ROAD,TURN RIGHT INTO HIGH ROAD,PROCEED STRAIGHT INTO R23,TURN RIGHT INTO WORTHS STREET,TURN LEFT INTO OAKMORE STATION TAXI RANK DROP OFF AND LOAD AND RETURN BACK SAME ROUTE TO BENONI STATION TAXI RANK.
- 7.1.1.1 LAKESIDE TAXI RANK (Lake Side Mall) (Origin), SEYISO & EISELEN STREET TEMPORARY ALLOCATED TAXI RANK (DAVEYTON) (Destination) - GPEMMBTA0103(1384361A2UYM00050996)FROM TEMPORARY ALLOCATED TAXI RANK NEXT TO LAKESIDE MALL IN BENONI LOAD TURN LEFT INTO VOORTREKKER STREET TURN LEFT INTO KEMPSTON STREET, TURN RIGHT INTO WILLSTEAD STREET, TURN LEFT INTO PRINCESS STREET, PROCEED STRAIGHT AND JOIN NEW MODDER ROAD, TURN LEFT INTO DAVEYTON ROAD, PROCEED STRAIGHT INTO HEALD STREET DROP OFF AND LOAD, PROCEED STRAIGHT INTO MATHEWSON STREET DROP OFF AND LOAD, PROCEED STRAIGHT INTO PHASWANA STREET DROP OFF AND LOAD, PROCEED STREET INTO NGOMANE STREET DROP OFF AND LOAD, PROCEED STRAIGHT INTO MPISANE STREET DROP OFF AND LOAD.PROCEED STRAIGHT INTO TRAFFIC CIRCLE DROP OFF AND LOAD.PROCEED STRAIGHT INTO EISELEN STREEET DROP OFF AND LOAD, PROCEED STRAIGHT INTO DAVEYTON MALL TAXI RANK DROP OFF AND LOAD, PROCEED STRAIGHT INTO EISELEN AND DUNGENI STREET DROP OFF AND LOAD, PROCEED STRAIGHT INTO WESLEY PROCEED STRAIGHT INTO GUMEDE STREET PROCEED STRAIGHT INTO THITHA THEATRE DROP OFF AND LOAD, PROCEED STRAIGHT INTO TUTON STREET DROP OFF AND LOAD, PROCEED STRAIGHT INTO CATHOLIC CHURCH DROP OFF AND LOAD, PROCEED STRAIGHT INTO GUMBI STREET DROP OFF AND LOAD, PROCEEED STRAIGHT INTO KWA KHUMALO SHOP DROP OFF AND LOAD, PROCEED STRAIGHT INTO POLONY PASSAGE DROP OFF AND LOAD , PROCEED STRAIGHT INTO NKABINDE STREET DROP OFF AND LOAD, PROCEED STRAIGHT INTO BHEKUZULU AND EISELEN STREET DROP OFF AND LOAD, PROCEED STRAIGHT INTO INAMA STREET DROP OFF AND LOAD PROCEED STRAIGHT INTO SEYISO AND EISELEN TEMPORARY ALLOCATED TAXI RANK DROP- OFF AND LOAD AND RETURN BACK SAME ROUTE TO LAKESIDE TAXI RANK.
- 7.1.1.1 LAS VEGAS TAXI RANK (ETWATWA) (Origin), SPRINGS STATION MAIN TAXI RANK (Destination) -GPEMMBTA0124(1000PE1000OS00051000)FROM LASVEGAS TAXI RANK (ETHWATHWA) LOAD, TURN LEFT INTO EISELEN STREET, TURN RIGHT INTO R555, PROCEED STRAIGHT INTO PANSY STREET, PROCEED STRAIGHT INTO MAIN WELGEDACHT DROP OFF AND LOAD, TURN LEFT INTO R29 SPRINGS ROAD DROP OFF AND LOAD, TURN RIGHT INTO SECOND STREET DROP OFF AND LOAD, PROCEED STRAIGHT INTO SPRINGS STATION TAXI RANK DROP OFF AND LOAD AND RETURN BACK SAME ROUTE TO LASVEGAS TAXI RANK(ETHWATHWA).
- 7.1.1.1 BENONI STATION TAXI RANK (Origin), KEMPTON PARK STATION TAXI RANK (Destination) -GPEMMBTA0128(1000J41000P800051006)FROM BENONI STATION TAXI RANK LOAD,TURN LEFT INTO LURTON ROAD,TURN LEFT INTO LIVERPOOL ROAD,TURN RIGHT INTO HAPUR AVENUE,TURN LEFT INTO BUNYAN STREET ,PROCEED STRAIGHT INTO GREAT NORTH ROAD, POMONA M32,TURN LEFT INTO ALBERTROSS ROAD,TURN RIGHT INTO LANGHOVEN STREET,TURN LEFT INTO CENTRAL AVENUE, TURN LEFT INTO PRETORIA ROAD,TURN RIGHT INTO KEPMTON PARK STATION TAXI RANK DROP OFF AND LOAD AND RETURN BACK SAME ROUTE TO BENONI STATION TAXI RANK.
- 7.1.1.1 BENONI STATION TAXI RANK (Origin), OAKMORE STATION TAXI RANK (Destination) -GPEMMBTA0129(1000P81000OS00051007)FROM BENONI STATION TAXI RANK LOAD,TURN LEFT INTO LURTON ROAD,TURN LEFT INTO LIVERPOOL ROAD, TURN RIGHT INTO HARPUR AVENUE,TURN LEFT INTO BUNYAN STREET, PROCEED STRAIGHT INTO GREAT NORTH ROAD,TURN RIGHT INTO HIGH ROAD,PROCEED STRAIGHT INTO R23,TURN RIGHT INTO WORTHS STREET,TURN LEFT INTO OAKMORE STATION TAXI RANK DROP OFF AND LOAD AND RETURN BACK SAME ROUTE TO BENONI STATION TAXI RANK.
- 7.1.1.1 DAVEYTON MAIN TAXI RANK (Origin), APEX-INDUSTRIES TAXI RANK (Destination) -GPEMMBTA0130(1000J11000P500051009)FROM DAVEYTON TAXI RANK LOAD, TURN RIGHT INTO EISELEN STREET, PROCEED STRAIGHT INTO HEALD STREET, PROCEED STRAIGHT INTO DAVEYTON ROAD, TURN LEFT INTO MAIN REEF ROAD, TURN RIGHT INTO APEX ROAD DROP OFF AND LOAD, TURN LEFT INTO DE TROIT ROAD, TURN RIGHT INTO APEX STREET, IN APEX INDUSTRIES DROP OFF AND LOAD AND RETURN BACK SAME ROUTE TO DAVEYTON TAXI RANK.
- 7.1.1.1 DAVEYTON MAIN TAXI RANK (Origin), NORTHMEAD TAXI RANK (Destination) -GPEMMBTA0131(1205LB1000P500050976)FROM DAVEYTON TAXI RANK LOAD, PROCEED STRAIGHT INTO TURTON STREET, PROCEED STRAIGHT INTO LURRIE ROAD, TURN LEFT INTO KERK STREET, TURN LEFT INTO R51, TURN RIGHT INTO PUTFONTEIN ROAD, TURN RIGHT INTO N12, OFF RAMP INTO SNAKE ROAD, TURN RIGHT INTO PRETORIA ROAD, TURN LEFT INTO ELEVENTH STREET, TURN RIGHT INTO O'LERRYMEIL STREET, PROCEED STRAIGHT INTO STOCKROSS STREET, PROCEED STRAIGHT AND JOIN HANNEKOM STREET, PROCEED STRAIGHT INTO WEBB STREET DROP OFF AND LOAD, TURN RIGHT INTO GREAT NBORTH ROAD DROP OFF AND LOAD, TURN LEFT INTO HOSPITAL ROAD DROP OFF AND LOAD, TURN LEFT INTO NORTHMEAD TAXI RANK DROP OFF AND LOAD AND RETURN BACK SAME ROUTE TO DAVEYTON TAXI RANK .

- 7.1.1.2 BENONI STATION TAXI RANK (Origin), PRETORIA BOSMAN STATION TAXI RANK (Destination) -GPEMMBTA0114(1000P71000L810050975)FROM BENONI STATION TAXI RANK LOAD,PROCEED STRAIGHT INTO LURTON ROAD, TURN LEFT INTO LIVERPOOL STREET,TURN RIGHT INTO HARPUR AVENUE,TURN LEFT INTO BUNYAN STREET,PROCEED STRAIGHT AND JOIN GREAT NORTH ROAD,TURN RIGHT INTO HIGH ROAD,PROCEED STRAIGHT AND JOIN R25 (OLIFANTS ROAD) TURN RIGHT INTO FREEWAY R21,PROCEED STRAIGHT INTO MANDELA DRIVE ,TURN LEFT INTO BOSMAN STREET, PROCEED STRAIGHT INTO BOSMAN STATION TAXI RANK DROP OFF AND LOAD AND RETURN BACK SAME ROUTE TO BENONI TAXI RANK.
- 7.1.1.2 BENONI STATION TAXI RANK (Origin), DAVEYTON MAIN TAXI RANK (Destination) -GPEMMBTA0113(1000XP1001FJ10050974)FROM BENONI STATION TAXI RANK LOAD, TURN LEFT INTO LIVERPOOL ROAD, TURN RIGHT INTO HARPER AVENUE, TURN RIGHT INTO VOORTREKKER STREET, TURN LEFT INTO SNAKE ROAD, TURN RIGHT INTO MAIN REEF ROAD, TURN LEFT INTO DAVEYTON ROAD, PROCEED STRAIGHT AND JOIN HEALD STREET, PROCEED STRAIGHT INTO PHASWANE STREET DROP OFF AND LOAD, PROCEED STRAIGHT INTO NGOMANE STREET DROP OFF AND LOAD, PROCEED STRAIGHT INTO DUNGENI STREET DROP OFF AND LOAD, PROCEED STRAIGHT INTO SEHOKO STREET DROP OFF AND LOAD, PROCEED STRAIGHT INTO MOCKE STREET DROP OFF AND LOAD, PROCEED STRAIGHT INTO RAMZA STREET DROP OFF AND LOAD, PROCEED STRAIGHT INTO SEHOKO STREET DROP OFF AND LOAD, PROCEED STRAIGHT INTO MOCKE STREET DROP OFF AND LOAD, PROCEED STRAIGHT INTO RAMZA STREET DROP OFF AND LOAD, PROCEED STRAIGHT INTO ITHONGA STREET DROP OFF AND LOAD, PROCEED STRAIGHT INTO ISIGALO STREET DROP OFF AND LOAD, PROCEED STRAIGHT INTO GUMEDE STREET DROP OFF AND LOAD ,PROCEED STRAIGHT INTO TURTON STREET DROP OFF AND LOAD, PROCEED STRAIGHT INTO MOLOKO STREET DROP OFF AND LOAD,PROCEED STRAIGHT INTO EISELEN STREET DROP OFF AND LOAD,TURN LEFT INTO SEYISO STREET,TURN RIGHT INTO MOLOKO STREET ,TURN RIGHT INTO SEVISO STREET, PROCEED STRAIGHT INTO DAVEYTON MAIN TAXI RANK DROP OFF AND LOAD AND RETURN BACK SAME ROUTE TO BENONI STATION TAXI RANK.
- 7.1.1.2 BENONI MARKET TAXI RANK (Origin), MAMKELI STREET TEMPORARY ALLOCATED TAXI RANK (WATTVILLE) (Destination) - GPEMMBTA0115(1000XP1000P100050973)FROM BENONI MARKET TAXI RANK LOAD, TURN RIGHT INTO LURTON ROAD, TURN LEFT INTO BIRMINGHAM ROAD, TURN RIGHT INTO READING ROAD, PROCEED STRAIGHT AND JOIN MABUYA STREET DROP OFF AND LOAD, TURN LEFT INTO DUBE STREET DROP OFF AND LOAD, PROCEED STRAIGHT AND TURN RIGHT INTO XABA STREET DROP OFF AND LOAD, PROCEED STRAIGHT INTO MAMKELI STREET DROP OFF AND LOAD AND RETURN BACK SAME ROUTE TO BENONI MARKET TAXI RANK.
- 7.1.1.2 DAVEYTON MAIN TAXI RANK (Origin), DUNSWART STATION TAXI RANK (Destination) -GPEMMBTA0112(1000XP1000P800050972)FROM DAVEYTON MAIN TAXI RANK LOAD,PROCEED STRAIGHT INTO EISELEN STREET,PROCEED STRAIGHT AND JOIN HEALD STREET,PROCEED STRAIGHT INTO DAVEYTON ROAD,TURN RIGHT INTO NEW MODDER ROAD,PROCEED STRAIGHT AND JOIN AMPHILL AVENUE,PROCEED STRAIGHT AND JOIN MAIN REEF ROAD,TURN LEFT INTO COMMISSIONER STREET,TURN RIGHT INTO DUNSWART TAXI RANK DROP OFF AND LOAD AND RETURN BACK SAME ROUTE TO DAVEYTON MAIN TAXI RANK.
- 7.1.1.2 BARCELONA TAXI RANK (Origin), DUNSWART STATION TAXI RANK (Destination) -GPEMMBTA0111(1000P81000J100050971)FROM BARCELONA TAXI RANK LOAD, PROCEED STRAIGHT INTO ETWATWA WEST TAXI RANK LOAD,PROCEED STRAIGHT INTO KOPIE MOTEBANG AVENUE,TURN RIGHT INTO HOLLFONTEIN ROAD,TURN RIGHT INTO N12,OFF RAMP INTO ATLAS ROAD, TURN RIGHT INTO COMMISIONER STREET,PROCEED STRAIGHT INTO DUNSWARD STATION TAXI RANK DROP OFF AND LOAD AND RETURN BACK SAME ROUTE TO BARCELONA TAXI RANK.
- 7.1.1.2 BARCELONA TAXI RANK (Origin), RYNFIELD TEMPORARY ALLOCATED TAXI RANK (Destination) -GPEMMBTA0133(1000PD1203E900050994)FROM BARCELONA TAXI RANK LOAD, PROCEED STRAIGHT INTO MORGAN MTEBATEBA ROAD, PROCEED STRAIGHT INTO DURANT ROAD, PROCEED STRAIGHT INTO SPRINGS ROAD DROP OFF AND LOAD, TURN LEFT INTO PRETORIA ROAD DROP OFF AND LOAD, PROCEED STRAIGHT INTO HASSIE PARK IN RYNFIELD DROP OFF AND LOAD AND RETURN BACK SAME ROUTE TO BARCELONA TAXI RANK.
- 7.1.1.2 LAS VEGAS TAXI RANK (ETWATWA) (Origin), SPRINGS STATION MAIN TAXI RANK (Destination) -GPEMMBTA0132(1000BX1000P500050993)FROM LASVEGAS TAXI RANK (ETWATWA) LOAD,TURN LEFT INTO EISELEN STREET,TURN RIGHT INTO R555, PROCEED STRAIGHT INTO PANSY STREET,PROCEED STRAIGHT INTO MAIN WELGEDACHT DROP OFF AND LOAD,TURN LEFT INTO R29 SPRINGS ROAD DROP OFF AND LOAD,TURN RIGHT INTO SECOND STREET DROP OFF AND LOAD,PROCEED STRAIGHT INTO SPRINGS STATION TAXI RANK DROP OFF AND LOAD AND RETURN BACK SAME ROUTE TO LASVEGAS TAXI RANK(ETWATWA).
- 7.1.1.2 LAKESIDE TAXI RANK (Lake Side Mall) (Origin), DUNGENI (Daveyton) (Destination) -GPEMMBTA0102(1000P21383T900050992)FROM LAKESIDE MALL TAXI RANK LOAD, TURN LEFT INTO VOORTREKKER STREET, TURN LEFT INTO KEMPSTON STREET, TURN RIGHT INTO WILLSTEAD STREET, TURN LEFT INTO PRINCESS STREET, PROCEED STRAIGHT AND JOIN NEW MODDE ROAD, TURN LEFT INTO DAVEYTON ROAD, PROCEED STRAIGHT INTO HEALD STREET DROP OFF AND LOAD , PROCEED STRAIGHT INTO MATHEWSON STREET DROP OFF AND LOAD, PROCEED STRAIGHT INTO BRITS STREET DROP OFF AND

LOAD,U-TURN AT MATHEWSON STREET,TURN LEFT INTO SEHOKO STREET DROP OFF AND LOAD,PROCEED STRAIGHT INTO THONGA STREET DROP OFF AND LOAD, TURN LEFT INTO DUNGENI STREET DROP OFF AND LOAD,U-TURN AT DUNGENI STREET, INTO EISELEN STREET DROP OFF AND LOAD AND RETURN BACK SAME ROUTE TO LAKESIDE TAXI RANK.

- 7.1.1.2 BENONI STATION TAXI RANK (Origin), BARCELONA TAXI RANK (Destination) -GPEMMBTA0119(1000P11000PD00050981)FROM BENONI STATION TAXI RANK LOAD, TURN LEFT INTO LURTON ROAD, TURN LEFT INTO LIVERPOOL ROAD, TURN RIGHT INTO HAPUR AVENUE, TURN LEFT INTO BUNYAN STREET, TURN RIGHT INTO N12, OFF-RAMP AND TURN LEFT INTO PUTFONTEIN ROAD DROP OFF AND LOAD, TURN LEFT INTO R51 DROP OFF AND LOAD, PROCEED STRAIGHT INTO DURANT ROAD DROP OFF AND LOAD, PROCEED STRAIGHT INTO MORGAN TEBATABA ROAD DROP OFF AND LOAD, PROCEED STRAIGHT INTO BARCELONA TAXI RANK DROP OFF AND LOAD AND RETURN BACK SAME ROUTE TO BENONI STATION TAXI RANK,
- 7.1.1.2 DAVEYTON CENTRAL TAXI RANK (Origin), ATLASVILLE TAXI RANK (Destination) -GPEMMBTA0134(1000P81000P700050995)FROM DAVEYTON CENTRAL TAXI RANK LOAD, PROCEED STRAIGHT INTO TURTON STREET, PROCEED STRAIGHT AND JOIN LURRIE ROAD, TURN LEFT INTO KERK STREET, TURN LEFT INTO R51 PAUL KRUGER ROAD, DROP OFF AND LOAD, TURN RIGHT INTO BEDFONTEIN ROAD DROP OFF AND LOAD, TURN RIGHT INTO N12, OFF RAMP AND TURN RIGHT INTO ATLAS ROAD DROP OFF AND LOAD ALONG THE ROUTE, TURN RIGHT INTO FINCH ROAD, TURN LEFT INTO ATLAS TAXI RANK DROP OFF AND LOAD AND RETURN BACK SAME ROUTE TO DAVEYTON CENTRAL TAXI RANK.
- 7.1.1.3 DAVEYTON CENTRAL TAXI RANK (Origin), ATLASVILLE TAXI RANK (Destination) -GPEMMBTA0125(1000P81205LI00051002)FROM DAVEYTON CENTRAL TAXI RANK LOAD, PROCEED STRAIGHT INTO TURTON STREET, PROCEED STRAIGHT AND JOIN LURRIE ROAD, TURN LEFT INTO KERK STREET, TURN LEFT INTO R51 PAUL KRUGER ROAD, DROP OFF AND LOAD, TURN RIGHT INTO BEDFONTEIN ROAD DROP OFF AND LOAD, TURN RIGHT INTO N12, OFF RAMP AND TURN RIGHT INTO ATLAS ROAD DROP OFF AND LOAD ALONG THE ROUTE, TURN RIGHT INTO FINCH ROAD, TURN LEFT INTO ATLAS TAXI RANK DROP OFF AND LOAD AND RETURN BACK SAME ROUTE TO DAVEYTON CENTRAL TAXI RANK.
- 7.1.1.3 DAVEYTON MAIN TAXI RANK (Origin), OAKMORE STATION TAXI RANK (Destination) -GPEMMBTA0118(1000J21000J300050980)FROM DAVEYTON MAIN TAXI RANK LOAD, TURN RIGHT INTO EISELEN STREET, PROCEED STRAIGHT INTO HEALD STREET, TURN RIGHT INTO KINGSWAY ROAD, TURN RIGHT INTO R51, TURN LEFT INTO SPRINGS ROAD, PROCEED STRAIGHT AND TURN RIGHT INTO PRETORIA ROAD, TURN LEFT INTO PUTFONTEIN ROAD, TURN RIGHT INTO R23, TURN RIGHT INTO OLD PRETORIA ROAD, TURN LEFT INTO OAKMOOR STATION TAXI RANK DROP OFF AND LOAD AND RETURN BACK SAME ROUTE TO DAVEYTON MAIN TAXI RANK.
- 7.1.1.3 ETWATWA EAST LASVEGAS TAXI RANK (Origin), BENONI TRAFFIC CIRCLE CORNER OF LIVERPOOL, BIRNMINGHAM & READING STREET (Destination) - GPEMMBTA0116(1000P81000XP00050977)FROM ETWATWA EAST LASVEGAS TAXI RANK LOAD,INTO EISELEN STREET,PROCEED STRAIGHT AND JOIN N12, OFF RAMP INTO MADIKIZELA STREET,TURN RIGHT INTO HOLLFONTEIN PROCEED STRAIGHT AND JOIN N12, OFF RAMP INTO SNAKE ROAD TURN RIGHT INTO NEW MODDER ROAD,PROCEED STRAIGHT AND JOIN AMPHILL ROAD DROP OFF AND LOAD, TURN LEFT INTO TOM JONES STREET DROP OFF AND LOAD,TURN RIGHT INTO HAPUR AVENUE DROP OFF AND LOAD, TURN LEFT INTO LIVERPOOL ROAD,TURN RIGHT INTO LURTON ROAD DROP OFF AND LOAD,TURN LEFT INTO BIRMINGHAM ROAD DROP OFF AND LOAD,PROCEED STRAIGHT INTO TRAFFIC CIRCLE AT BIRMINGHAM,LIVERPOOL AND READING DROP OFF AND LOAD AND RETURN BACK SAME ROUTE TO ETWATWA EAST LASVEGAS TAXI RANK.
- 7.1.1.3 BENONI STATION TAXI RANK (Origin), BARCELONA TAXI RANK (Destination) -GPEMMBTA0127(1000P81000PM10051005)FROM BENONI STATION TAXI RANK LOAD,TURN LEFT INTO LURTON ROAD,TURN LEFT INTO LIVERPOOL ROAD,TURN RIGHT INTO HAPUR AVENUE,TURN LEFT INTO BUNYAN STREET,TURN RIGHT INTO N12, OFF-RAMP AND TURN LEFT INTO PUTFONTEIN ROAD DROP OFF AND LOAD,TURN LEFT INTO R51 DROP OFF AND LOAD,PROCEED STRAIGHT INTO DURANT ROAD DROP OFF AND LOAD,PROCEED STRAIGHT INTO MORGAN TEBATABA ROAD DROP OFF AND LOAD,PROCEED STRAIGHT INTO BARCELONA TAXI RANK DROP OFF AND LOAD AND RETURN BACK SAME ROUTE TO BENONI STATION TAXI RANK,
- 7.1.1.3 SEYISO & EISELEN STREET TEMPORARY ALLOCATED TAXI RANK (DAVEYTON) (Origin), BENONI TRAFFIC CIRCLE CORNER OF LIVERPOOL, BIRNMINGHAM & READING STREET (Destination) GPEMMBTA0104(1000P81000XP00051273)FROM SEYISO & EISELEN TEMPORARY ALLOCATED TAXI RANK LOAD, TURN RIGHT INTO MOCKE STREET, TURN RIGHT5 INTO EISELEN STREET, PROCEED STRAIGHT INTO HEALD STREET, PROCEED STRAIGHT INTO DAVEYTON ROAD, TURN RIGHT INTO NEW MODDER ROAD, TURN RIGHT INTO AMPHILL AVENUE DROP OFF AND LOAD ALONG THE ROUTE, PROCEED STRAIGHT INTO KIMBOLTON ROAD DROP OFF ANHD LOAD ALONG THE ROUTE, PROCEED STRAIGHT INTO LIVERPOOL ROAD, TURN RIGHT INTO LUTON ROAD DROP OFF AN DLOAD ALONG THE ROUTE, PROCEED STRAIGHT AND

TURN LEFT INTO BIRMINGHAM ROAD DROP OFF AND LOAD ,PROCEED STRAIGHT INTO TRAFRIC CIRCLE CORNER OF LIVERPOOL,BIRMINGHSAM AND READING STREET DROP OFF AND LOAD AND RETRUN BACK SAME ROUTE TO SEYISO & EISELEN TEMPORARY ALLOCATED TAXI RANK. ORIGIN & DESTINATION VISA VERSA???????

- 7.1.1.3 ETWATWA EAST LASVEGAS TAXI RANK (Origin), HOSPITAL ROAD TAXI RANK (FARAMEYER) (Destination) -GPEMMBTA0105(1001JI1000KP00051274)FROM ETWATWA EAST LASVEGAS TAXI RANK LOAD,PROCEED STRAIGHT EISELEN STREET,TURN RIGHT INTO MADIKIZELA STREET ,PROCEED STRAIGHT AND TURN RIGHT INTO HOLLFONTEIN ROAD,TURN RIGHT INTO N12,OFF RAMP INTO TOM JONES,TURN RIGHT INTO GREAT NORTH ROAD,TURN LEFT INTO MAIN STREET,TURN RIGHT INTO BAYLEY STREET,PROCEED STRAIGHT INTO SOUTH STREET,PROCEED STRAIGHT INTO KEI ROAD,TURN LEFT INTO HOSPITAL ROAD TAXI RANK DROP OFF AND LOAD AND RETURN BACK SAME ROUTE TO THWATHWA EAST LASVEGAS TAXI RANK.
- 7.1.1.3 BARCELONA TAXI RANK & ETWATWA WEST TAXI RANK (Origin), HOSPITAL ROAD TAXI RANK (FARAMEYER) (Destination) - GPEMMBTA0105A1(1000PD1000KP00051275)FROM BARCELONA TAXI RANK LOAD,PROCEED STRAIGHT INTO ETWATWA WEST TAXI RANK LOAD,PROCEED STRAIGHT INTO KOPIE MOTEBANG AVENUE,TURN RIGHT INTO HOLLFONTEIN ROAD,TURN RIGHT INTO N12,OFF RAMP INTO TOM JONES,TURN RIGHT INTO GREAT NORTH ROAD,TURN LEFT INTO MAIN STREET,TURN RIGHT INTO BAYLEY STREET,PROCEED STRAIGHT INTO SOUTHY STREET,PROCEED STRAIGHT INTO KEI ROAD,TURN LEFT INTO HOSPITAL ROAD TAXI RANK DROP OFF AND LOAD AND RETURN BACK SAME ROUTE TO THWATHWA EAST LASVEGAS TAXI RANK.
- 7.1.1.3 ETWATWA EAST LASVEGAS TAXI RANK (Origin), HOSPITAL ROAD TAXI RANK (NORTHMEAD) (Destination) -GPEMMBTA0106(1001JI1000KP00051276)FROM ETWATWA EAST LASVEGAS TAXI RANK LOAD,PROCEED STRAIGHT INTO EISELEN STREET, TURN RIGHT INTO MADIKIZELA STREET,TURN RIGHT INTO HOLLFONTEIN ROAD TURN RIGHT INTO N12,OFF RAMP INTO SNAKE ROAD ,TURN RIGHT INTO PRETORIA ROAD,TURN LEFT INTO 11TH STREET,TURN RIGHT INTO O'LLERYMEIL STREET DROP- OFF AND LOAD,PROCEED STRAIGHT INTO STOCKROS STREET,DROP OFF AND LOAD,PROCEED STRAIGHT INTO HANNEKOM STREET DROP OFF AND LOAD ALONG THE ROUTE,PROCEED STRAIGHT INTO OAKS STREET DROP OFF AND LOAD ALONG THE ROUTE,PROCEED STRAIGHT INTO GREAT NORTH ROAD DROP OFF ALONG THE ROUTE,PROCEED STRAIGHT INTO HOSPITAL ROAD DROP OFF,PROCEED STRAIGHT INTO WEBB STREET DROP OFF,PROCEED STRAIGHT INTO HOSPITAL ROAD TAXI RANK DROP OFF AND LOAD AND RETURN BACK SAME ROUTE TO ETWATWA EAST LASVEGAS TAXI RANK.
- 7.1.1.3 ETWATWA WEST TAXI RANK (Origin), HOSPITAL ROAD TAXI RANK (NORTHMEAD) (Destination) -GPEMMBTA0106A1(1001JI1000KP00051277)FROM BARCELONA TAXI RANK LOAD,PROCEED STRAIGHT INTO ETWATWA WEST TAXI RANK LOAD,PROCEED STRAIGHT INTO KOPIE MOTEBANG AVENUE,TURN RIGHT INTO HOLLFONTEIN ROAD,TURN RIGHT INTO N12,OFF RAMP INTO SNAKE ROAD,TURN RIGHT INTO PRETORIA ROAD,TURN LEFT INTO 11TH STREET,TURN RIGHT INTO O'LLERYMEIL STREET DROP- OFF AND LOAD,PROCEED STRAIGHT INTO STOCKROS STREET,DROP OFF AND LOAD,PROCEED STRAIGHT INTO HANNEKOM STREET DROP OFF AND LOAD ALONG THE ROUTE,PROCEED STRAIGHT INTO OAKS STREET DROP OFF AND LOAD ALONG THE ROUTE,PROCEED STRAIGHT INTO OAKS STREET DROP OFF AND LOAD ALONG THE ROUTE,PROCEED STRAIGHT INTO WEBB STREET DROP OFF,PROCEED STRAIGHT INTO HOSPITAL ROAD DROP OFF,PROCEED STRAIGHT INTO WEBB STREET DROP OFF,PROCEED STRAIGHT INTO HOSPITAL ROAD TAXI RANK DROP OFF AND LOAD AND RETURN BACK SAME ROUTE TO ETWATWA WEST TAXI RANK.
- 7.1.1.3 LAKESIDE TAXI RANK (Lake Side Mall) (Origin), SEYISO & EISELEN STREET TEMPORARY ALLOCATED TAXI RANK (DAVEYTON) (Destination) - GPEMMBTA0103A1(1000P21000P800051265)FROM TEMPORARY ALLOCATED TAXI RANK NEXT TO LAKESIDE MALL IN BENONI LOAD,TURN LEFT INTO VOORTREKKER STREET,TURN LEFT INTO KEMPSTON STREET,TURN RIGHT INTO WILLSTEAD STREET,TURN LEFT INTO PRINCESS STREET,PROCEED STRAIGHT AND JOIN NEW MODDER ROAD,TURN LEFT INTO DAVEYTON ROAD,PROCEED STRAIGHT INTO HEALD STREET DROP OFF AND LOAD ,PROCEED STRAIGHT INTO MATHEWSON STREET DROP OFF AND LOAD,PROCEED STRAIGHT INTO BRITS STREET DROP OFF AND LOAD,U-TURN AT MATHEWSON STREET,TURN LEFT INTO SEHOKO STREET DROP OFF AND LOAD,PROCEED STRAIGHT INTO THONGA STREET DROP OFF AND LOAD, TURN LEFT INTO DUNGENI STREET DROP OFF AND LOAD,U-TURN AT DUNGENI STREET, INTO EISELEN STREET TEMPORARY ALLOCATED TAXI RANK DROP OFF AND LOAD,U-TURN AT DUNGENI STREET, INTO EISELEN STREET TEMPORARY ALLOCATED TAXI RANK DROP OFF AND LOAD AND RETURN BACK SAME ROUTE TO LAKESIDE TAXI RANK.
- 7.1.1.4 LAKESIDE TAXI RANK (Lake Side Mall) (Origin), SEYISO & EISELEN STREET TEMPORARY ALLOCATED TAXI RANK (DAVEYTON) (Destination) - GPEMMBTA0103A2(1000P21000P800051268)FROM TEMPORARY ALLOCATED TAXI RANK NEXT TO LAKESIDE MALL IN BENONI LOAD,TURN LEFT INTO VOORTREKKER STREET,TURN LEFT INTO KEMPSTON STREET,TURN RIGHT INTO WILLSTEAD STREET,TURN LEFT INTO PRINCESS STREET,PROCEED STRAIGHT AND JOIN NEW MODDER ROAD,TURN LEFT INTO DAVEYTON ROAD,PROCEED STRAIGHT INTO HEALD STREET DROP OFF AND LOAD,PROCEED STRAIGHT INTO MATHEWSON STREET DROP OFF AND LOAD,TURN LEFT INTO PHASWANA STREET DROP OFF AND LOAD,PROCEED STRAIGHT AND TURN RIGHT INTO SEHOKO STREET DROP OFF AND LOAD,PROCEED STRAIGHT INTO THONGA STREET,DROP OFF AND LOAD ,PROCEED STRAIGHT INTO RHAMZA STREET DROP OFF AND LOAD,PROCEED STRAIGHT AND TURN RIGHT INTO GUMEDE STREET DROP- OFF AND LOAD,TURN LEFT INTO MOCKE STREET DROP OFF AND LOAD ,PROCEED STRAIGHT INTO RHAMZA STREET DROP OFF AND LOAD,PROCEED STRAIGHT AND TURN RIGHT INTO GUMEDE STREET DROP- OFF AND LOAD,TURN LEFT INTO MOCKE STREET DROP OFF AND LOAD ,TURN LEFT INTO EISELEN STREET DROP-OFF AND LOAD,PROCEED STRAIGHT INTO EISELEN STREET TEMPORARY ALLOCATED TAXI RANK DROP OFF AND LOAD AND RETURN BACK SAME ROUTE TO LAKESIDE

MALL TAXI RANK(BENONI).

- 7.1.1.4 LAKESIDE TAXI RANK (Lake Side Mall) (Origin), SEYISO & EISELEN STREET TEMPORARY ALLOCATED TAXI RANK (DAVEYTON) (Destination) - GPEMMBTA0103A3(1000P21000P800051269)FROM TEMPORARY ALLOCATED TAXI RANK NEXT TO LAKESIDE MALL IN BENONI LOAD,TURN LEFT INTO VOORTREKKER STREET,TURN LEFT INTO KEMPSTON STREET,TURN RIGHT INTO WILLSTEAD STREET,TURN LEFT INTO PRINCESS STREET,PROCEED STRAIGHT AND JOIN NEW MODDER ROAD,TURN LEFT INTO DAVEYTON ROAD,PROCEED STRAIGHT INTO HEALD STREET DROP OFF AND LOAD,TURN LEFT INTO NGOMANI STREET DROP OFF AND LOAD,TUN RIGHT INTO SIGALO STREET DROP OFF AND LOAD,TURN RIGHT INTI GJA STREET DROP-OFF AND LOAD,PROCEED STRAIGHT INTO HLAKWANE STREET DROP OFF AND LOAD,PROCEED STRAIGHT INTO BISELEN DROP OFF AND LOAD,PROCEED STRAIGHT INTO HLAKWANE STREET DROP OFF AND LOAD,PROCEED STRAIGHT NDTO EISELEN DROP OFF AND LOAD,PROCEED STRAIGHT INTO SEYISO AND EISELEN STREET TEMPORARY ALLCATED TAXI RANK (BENONI).
- 7.1.1.4 DAVEYTON MAIN TAXI RANK (Origin), PRETORIA LONG DISTANCE TAX RANK (Destination) -GPEMMBTA0156(1000P81001FJ10051306)FROM DAVEYTON TAXI RANK LOAD,PROCEED STRAIGHT INTO EISELEN STREET,TURN LEFT INTO TURTON STREET,PROCEED STRAIGHT INTO LURRIE ROAD,TURN RIGHT INTO KERK STREET,TURN LEFT INTO GELDENHUIS STREET R32,PROCEED STRAIGHT INTO BIRCH ROAD,PROCEED STRAIGHT AND JOIN ELMA ROAD,PROCEED STRAIGHT AND JOIN THIRD STREET,TURN RIGHT INTO R23,TURN RIGHT INTO R21,PROCEED STRAIGHT INTO MANDELA DRIVE,TURN LEFT INTO BOSMAN STREET,PROCEED STRAIGHT INTO PRETORIA LONG DISTANCE TAXI RANK DROP OFF AND LOAD,AND RETURN BACK SAME ROUTE TO DAVEYTON TAXI RANK.
- 7.1.1.4 ETWATWA EAST LASVEGAS TAXI RANK (Origin), DUNSWART STATION TAXI RANK (Destination) -GPEMMBTA0107(1001JI1000J200051278)FROM ETWATWA EAST LASVEGAS TAXI RANK LOAD,PROCEED STRAIGHT INTO EISELEN STREET,TURN RIGHT INTO MADIKIZELA STREET ,PROCEED STRAIGHT AND TURN RIGHT INTO HOLLFONTEIN ROAD,TURN RIGHT INTO N12,OFF RAMP INTO ATLAS ROAD,TURN RIGHT INTO COMMISIONER STREET,PROCEED STRAIGHT INTO DUNSWARD STATION TAXI RANK DROP OFF AND LOAD AND RETURN BACK SAME ROUTE TO THWATHWA EAST LASVEGAS TAXI RANK.
- 7.1.1.4 ETWATWA WEST TAXI RANK (Origin), DUNSWART STATION TAXI RANK (Destination) -GPEMMBTA0107A1(1001JI1000J300051279)FROM BARCELONA TAXI RANK LOAD,PROCEED STRAIGHT INTO TWATWA WEST TAXI RANK LOAD,PROCEED STRAIGHT INTO KOPIE MOTEBANG AVENUE,TURN RIGHT INTO HOLLFONTEIN ROAD,TURN RIGHT INTO N12,OFF RAMP INTO ATLAS ROAD, TURN RIGHT INTO COMMISIONER STREET,PROCEED STRAIGHT INTO DUNSWARD STATION TAXI RANK DROP OFF AND LOAD AND RETURN BACK SAME ROUTE TO TWATWA WEST TAXI RANK.
- 7.1.1.4 DAVEYTON CENTRAL TAXI RANK (Origin), FARAMEYER HOSPITAL ROAD TAXI RANK (Destination) -GPEMMBTA0108(1000P81000KP00051280)FROM DAVEYTON CENTRAL TAXI RANK LOAD,PROCEED STRAIGHT INTO TURTON STREET,PROCEED STRAIGHT AND JOIN LURRIE ROAD,TURN LEFT INTO KERK STREET,PROCEED STRAIGHT INTO KINGSWAY ROAD, TURN RIGHT INTO PUTFONTEIN, PROCEED STRAIGHT INTO N12,TURN LEFT INTO TOM JONES STREET,TURN RIGHT INTO GREAT NORTH ROAD,TURN LEFT INTO MAIN ROAD,TURN RIGHT INTO BAILEY ROAD,PROCEED STRAIGHT AND JOIN MERCURY STREET,TURN RIGHT INTO SOUTHY STREET,PROCEED STRAIGHT INTO KEI STREET,PROCEED STRAIGHT INTO HOSPITAL ROAD TURN LEFT INTO HOSPITAL TAXI RANK DROP OFF AND LOAD AND RETURN BACK SAME ROUTE TO DAVEYTON CENTRAL TAXI RANK.
- 7.1.1.4 LAS VEGAS TAXI RANK (ETWATWA) (Origin), ATLAS TAXI RANK (Destination) -GPEMMBTA0135(1000PE1205LI00051298)FROM LASVEGAS TAXI RANK(ETWATWA) LOAD, TURN LEFT INTO EISELEN STREET, TURN RIGHT INTO MADIKIZELA STREET, TURN RIGHT INTO HOLLFONTEIN ROAD, TURN RIGHT INTO N12, OFF RAMP AND TURN RIGHT INTO ATLAS ROAD DROP OFF AND LOAD, TURN RIGHT INTO FINCH ROAD, TURN LEFT INTO FINCH ROADAT ATLAS TAXI RANK DROP OFF AND LOAD AND RETURN BACK SAME ROUTE TO LASVEGAS TAXI RANK(ETWATWA).
- 7.1.1.4 DAVEYTON MAIN TAXI RANK (Origin), MAMELODI DENNEBOOM TAXI RANK (Destination) -GPEMMBTA0136(1000P81000PM10051299)FROM DAVEYTON MAIN TAXI RANK LOAD,TURN LEFT INTO EISELEN STREET,TURN LEFT INTO TURTON STREET PROCEED STRAIGHT AND JOIN LURRIE ROAD,TURN RIGHT INTO KERK STREET,TURN LEFT INTO GELDENHUIS ROAD,TURN RIGHT INTO R25 BAPSFONTEIN ROAD,TURN LEFT INTO WAPADRAND LYNWOOD ROAD,PROCEED STRAIGHT INTO SIMON VERMOOD ROAD,TURN RIGHT INTO WATLOO ROAD TURN RIGHT INTO TSAMAYA ROAD,TURN RIGHT INTO MAMELODI DENNEBOOM TAXI RANK DROP 0FF AND LOAD AND RETURN BACK SAME TO DAVEYTON MAIN TAXI RANK.
- 7.1.1.4 NORTHMEAD MALL TAXI RANK (Origin), DAVEYTON MAIN TAXI RANK (Destination) -GPEMMBTA0139(1000J41000P800051300)FROM NORTHMEAD MALL TAXI RANK LOAD, PROCEED STRAIGHT INTO SECOND STREET, TURN LEFT INTO FIFTH STREET, TURN RIGHT INTO SNAKE ROAD, TURN LEFT INTO N12, OFF-RAMP AND TURN LEFT INTO R51 PAUL KRUGER ROAD, TURN RIGHT INTO KINGSWAY ROAD, TURN LEFT INTO HEALD ROAD DROP OFF AND LOAD, TURN LEFT INTO PASWANE STREET DROP OFF AND LOAD, TURN LEFT INTO NGOMANE STREET DROP OFF AND LOAD, TURN RIGHT INTO SEHOKO STREET DROP OFF AND LOAD, PROCEED STRAIGHT INTO SIGALO STREET DROP OFF AND LOAD ALONG THE ROUTE, PROCEED STRAIGHT INTO TONGA STREET DROP OFF ALONG THE ROUTE , PROCEED STRAIGHT INTO RAMZA STREET

DROP OFF AND LOAD ALONG THE ROUTE, PROCEED STRAIGHT INTO DUNGENI STREET DROP OFF AND LOAD ALONG THE ROUTE, TURN RIGHT INTO GUMEDE STREETDROP OFF AND LOAD ALONG THE ROUTE, PROCEED STRAIGHT INTO TURTON STREET DROP OFF AND LOAD, PROCEED STRAIGHT INTO MOCKE STREET DROP OFF AND LOAD ALONG THE ROUTE, PROCEED STRAIGHT INTO EISELEN STREET DROP OFF AND LOAD, TURN RIGHT INTO SEYISO STREET DROP OFF AND LOAD, TURN RIGHT INTO MOLOKO STREET DROP OFF AND LOAD, TURN RIGHT INTO INAMA STREET DROP OFF AND LOAD, TURN LEFT INTO EISELEN STREET DROP OFF AND LOAD, TURN RIGHT INTO INAMA STREET DROP OFF AND LOAD, TURN LEFT INTO EISELEN STREET DROP OFF AND LOAD ALONG THE ROUTE, PROCEED STRAIGHT INTO DAVEYTON MAIN TAXI RANK DROP OFF AND LOAD AND RETURN BACK SAME ROUTE TO NORTHMEAD MALL TAXI RANK.

- 7.1.1.4 DAVEYTON MAIN TAXI RANK (Origin), SPRINGS STATION MAIN TAXI RANK (Destination) -GPEMMBTA0142(1000P81000OS00051301)FROM DAVEYTON STATION TAXI RANK LOAD, TURN RIGHT INTO EISELEN STREET, PROCEED STRAIGHT INTO HEALD ROAD, TURN RIGHT INTO KINGSWAY ROAD, TURN LEFT INTO R51 PAUL KRUGER ROAD, TURN LEFT INTO FOURTH AVENUE DROP OFF AND LOAD, TURN RIGHT INTO FIRST AVENUE DROP OFF AND LOAD, TURN LEFT INTO FIRST STREET DROP OFF AND LOAD, PROCEED STRAIGHT INTO SPRINGS STATION TAXI RANK DROP OFF AND LOAD AND RETURN BACK SAME ROUTE TO DAVEYTON MAIN TAXI RANK.
- 7.1.1.5 BENONI STATION TAXI RANK (Origin), Polokwane Indian Centre Taxi rank (Destination) -GPEMM(BTA-LD)0137(1000P150023G10198710)BENONI STATION TAXI RANK TO POLOKWANE TAXI RANK FROM BENONI STATION TAXI RANK LOAD,TURN RIGHT INTO LUTON ROAD,TURN LEFT INTO LIVERPOOL STREET,TURN RIGHT INTO HARPUR STREET,TURN LEFT INTO BUNYAN STREET,PROCEED STRAIGHT AND JOIN GREAT NORTH,TURN RIGHT INTO HIGH ROAD,PROCEED STRAIGHT AND JOIN R23,TURN RIGHT INTO R21,OFF RAMP INTO NI NORTH,TURN LEFT INTO R101,PROCEED STRAIGHT AND PASS NABOOMSPRUIT,POTGIETERRUS,PROCEED STRAIGHT WITH R101, PROCEED STRAIGHT INTO POLOKWANE TOWNLANDS,TURN RIGHT INTO POLOKWANE TAXI RANK DROP OFF AND LOAD AND RETURN BACK SAME ROUTE TO BENONI STATION TAXI RANK.
- 7.1.1.5 Benoni Taxi Rank (Origin), Leporogong(Lebowakgomo) (Lepelle-Nkumpi Rural) (Destination) -GPEMM(BTALD)0138B(1000XP520ALB10198777)FROM BENONI STATION TAXI RANK LOAD,ITURN LEFT INTO LUTON ROAD,TURN LEFT INTO LIVERPOOL ROAD, TURN RIGHT INTO HAPUR AVENUE,TURN LEFT INTO BUNYAN STREET,PROCEED STRAIGHT AND JOIN GREAT NORTH, TURN RIGHT INTO HIGH ROAD,TURN RIGHT INTO R21,OFF-RAMP AND TURN RIGHT INTO N1, OFF-RAMP AND TURN RIGHT INTO SETTLERS, PROCEED STRAIGHT AND PASS ROADTAN, ZEBEDIELA, GROOTHOEK, TURN RIGHT TO LEBOWA-KGOMO, HABAKUK CHIKOANE TAXI RANK DROP OFF AND LOAD AND RETURN BACK SAME ROUTE TO BENONI STATION TAXI RANK.
- 7.1.1.5 BENONI STATION TAXI RANK (Origin), Kwamhlanga (Kwamahlanga) (Destination) -GPEMM(BTALD)0101(1000P18201D610198778)FROM BENONI STATION TAXI RANK LOAD,PROCEED STRAIGHT INTO LUTON ROAD,TURN LEFT INTO LIVERPOOL ROAD,TURN RIGHT INTO HARPUR AVENUE,TURN RIGHT INTO VOORTREKKER STREET,TURN LEFT INTO RANGEVIEW ROAD,PROCEED STRAIGHT AND JOIN SNAKE ROAD,PROCEED STRAIGHT AND JOIN PRETORIA ROAD,PROCEED STRAIGHT AND JOIN R25,BAPSFONTEIN ROAD,TURN LEFT INTO R568,PROCEED STRAIGHT INTO EKANGALA DROP OFF ALONG THE ROUTE,PROCEED STRAIGHT INTO KWAMHLANGA DROP OFF ALONG THE ROUTE, PROCEED STRAIGHT AND TURN RIGHT INTO KWA MHLANGA TAXI RANK DROP OFF AND LOAD AND RETURN BACK SAME ROUTE TO BENONI STATION TAXI RANK.

7.1.1.5 Daveyton Central (Daveyton Central) (Origin), Umtata Main Rank (Destination) -GPEMM(BTALD)0120(1000P830014B10198779)FROM DAVEYTON CBD TAXI RANK LOAD, TURN RIGHT INTO EISELEN STREET, PROCEED STRAIGHT INTO HEALD STREET, TURN RIGHT INTO KINGSWAY ROAD, TURN LEFT INTO PAUL KRUGER ROAD R51, TURN RIGHT INTO N12, TURN LEFT INTO N1, TURN RIGHT INTO 12, PROCEED STRAIGHT AND PASS THE FOLLOWING TOWNS SASOL, KROONSTAD, VENTERSBURG, WYNBURG, BLOEMFONTEIN, RIEDERSBURG, SMITHFIELD, ROUXVILLE, PROCEED STRAIGHT INTO ALIWAL NORTH, DROP OFF, PROCEED STRAIGHT INTO JAMESTOWN DROP OFF, PROCEED STRAIGHT INTO DODRECHT DROP OFF, PROCEED STRAIGHT INTO INDWE DROP OFF, PROCEED STRAIGHT INTO ELLIOT DROP OFF, PROCEED STRAIGHT INTO CALA DROP OFF, PROCEED STRAIGHT INTO ENGCOBO, DROP OFF, PROCEED STRAIGHT INTO UMTATA EAGLES TEMPORARY ALLOCATED TAXI RANK, DROP OFF AND LOD AND RETURN BACK SAME ROUTE TO DAVEYTON CBD TAXI RANK.

7.1.1.5 Daveyton Central (Daveyton Central) (Origin), Umtata Main Rank (Destination) -GPEMM(BTALD)0120A1(1000P830014B10198780)FROM DAVEYTON CBD TAXI RANK LOAD, TURN RIGHT INTO EISELEN STREET, PROCEED STRAIGHT INTO HEADLD STREET, TURN RIGHT INTO KINGSWAY ROAD, TURN LEFT INTO PAUL KRUGER ROAD R51, TURN RIGHT INTO N12, PROCEED STRAIGHT AND PASS HEIDELBURG, VILLIERS, WARDEN , HARRY SMITH, ESCOURT, MOOI RIVER , HOWICK, OFF RAMP INTO R99, TURN RIGHT INTO PIETERMARITZBURG, PROCEED STRAIGHT AMND PASS THE FOLLWING TOWNS RICHMOND, IXOPO, DROP OFF, PROCEED STRAIGHT AINOT UM, ZIMKHULU TAXI RANK DROP OFF, PROCEED STRAIGHT INTO KOKSTAD, DROP OFF, PROCEED STRAIGHT INTO MOUNT AYLIFF, DROP OFF, PROCEED

STRAIGHT INTO MOUNT FRERE, DROP OFF, PROCEED STRAIGHT INTO QUMBU DROP OFF, PROCEED STRAIGHT INTO TSOLO DROP OFF, PROCEED STRAIGHT AND TURN RIGHT INTO MADEIRA STREET INTO EAGLES STREET TEMPORARY ALLOCATED TAXI RANK AND RETUIRN BACK SAME ROUTE TO DAVEYTTON CBD TAXI RANK.

- 7.1.1.5 Daveyton Central (Daveyton Central) (Origin), Bushbuckridge (Bushbuckridge Rural) (Destination) -GPEMM(BTALD)0144(1000P8820AMP10198781)FROM DAVEYTON CBD TAXI RANK LOAD ,TURN RIGHT INTO EISELEN STREET,PROCEED STRAIGHT AND JOIN HEALD STREET, TURN RIGHT INTO KINGSWAY STREET, TURN LEFT INTO PAUL KRUGER ROAD R51, TURN LEFT INTO N12 WITBANK, PROCEED STRAIGHT AND JOIN N4,TURN LEFT INTO R40 WHITE RIVER,DROP OFF ALONG THE ROUTE,PROCEED STRAIGHT WITH R40 TO HAZYVIEW DROP OFF,PROCEED STRAIGHT INTO PAULIAN DRO OFF,PROCEED STRAIGHT WITH R40 TO BUSHBUCKRIDGE TAXI RANK DROP OFF AND LOAD AND RETURN BACK SAME ROUTE TO DAVEYTON CBD TAXI RANK.
- 7.1.1.5 BENONI STATION TAXI RANK (Origin), Jane Furse Taxi rank(Ngwaritsi) (Destination) -GPEMM(BTALD)0143(1000P15000ZM10198782)FROM BENONI STATION RAXI RANK LOAD TURN LEFT INOT LUTON ROAD TURN RIGHT INTO LIVERPOOL ROAD TURN LEFT IOHARPUR STREET TURN RIGHT INO VOORTREEKEER TURN LEFT IO SNAKE ROAD PROCEED STRAIGHT ADNJOIN PRETORIA ROAD PROCEED STRAIGHT INO BAPSFONTEIN R25 PROCEED STRAIGHT INTO BRONKHORSTSPRUIT PROCEES INO DENNILTON PROCEED STRAIGHT INO GROBLESDAL PROCEED INTO STRAIGHT INO MOTETEMA PROCEED STRAIGHT INO TEFELKOP PROCEED STRAIGHT INTO MOSTERLOOS PROCEED STRAIGHT INO VLEISBOOM (MALAITA) PROCEED STRAIGHT INO NEBO PROCEED STRAIGHT INO GLENCOWIE PROCEED STRAIGHT INTO JANE FURSE TAXI RANK DROP OFF AND LOAD AND RETURN BACK SME ROUTE TO BENONI STATION TAXI RANK. KRUGER ROAD R51 TURN LEFT INTO N12 WITBANK PROCEED STRAIGHT AND JOIN N4 TURN LEFT INTO R40 WHIT RIVER DROP OFF ALONG THE ROUTE PROCEED STRAIGHT WITH R40 TO HAZYVIEW DROP OFF PROCEED STRAIGHT INO PAULIAN DROP OFF PROCEED STRAIGHT WITH R40 TO RETURN BACK SAME ROUTE TO DAVEYTON CBD TAXI RANK.
- 7.1.1.5 Daveyton Central (Daveyton Central) (Origin), Burgersfort Taxi Rank (Destination) -GPEMM(BTALD)0147(1000P85000ZA10198850)FROM DAVEYTON CBD TAXI RANK LOAD ,TURN RIGHT INTO EISELEN STREET,PROCEED STRAIGHT AND JOIN HEALD STREET, TURN RIGHT INTO KINGSWAY STREET, TURN LEFT INTO PAUL KRUGER ROAD R51, TURN LEFT INTO N12 WITBANK, PROCEED STRAIGHT AND JOIN N4,PROCEED STRAIGHT AND PASS TOLL GATE,TURN LEFT INTO VAN DYKSDRIFT,TURN RIGHT INTO HOSPITAL ROAD,PROCEED STRAIGHT INTO CHURCH STREET,TURN RIGHT INTO COWAN NTULI STREET,TURN LEFT INTO MEYER STREET,PROCEED STRAIGHT INTO R555,PROCEED STRAIGHT AND PASS STEELPOORT, TURN RIGHT INTO R555,TURN LEFT INTO BURGESFORT TAXI RANK DROP OFF AND LOAD AND RETURN BACK SAME ROUTE TO DAVEYTON CBD TAXI RANK.
- 7.1.1.5 DUNSWART STATION TAXI RANK (Origin), Dennilton (Greater Groblersdal Rural) (Destination) -GPEMM(BTALD)0145(1001JS5200UX10198863)FROM DUNSWART STATION TAXI RANK LOAD, TURN LEFT INTO COMMISIONER STREET,TURN RIGHT INTO MAIN REEF,PROCEED STRAIGHT INTO PRINCESS, PROCEED STRAIGHT AND JOIN NEW MODDER ROAD,TURN LEFT INTO SNAKE ROAD,INTO PRETORIA ROAD, PROCEED STRAIGHT INTO R25 (BAPSFONTEIN),PROCEED STRAIGHT AND PASS BRONKHORSTPRUIT,PROCEED STRAIGHT AND PASS VERENA DROP OFF ALONG THE ROUTE,PROCEED STRAIGHT INTO DENNILTON, TURN RIGHT INTO DENNILTON TAXI RANK DROP OFF AND LOAD AND RETURN SAME ROUTE TO DUNSWART STATION AXI RANK.
- 7.1.1.5 DAVEYTON CENTRAL TAXI RANK (Origin), ETWATWA EAST LASVEGAS TAXI RANK (Destination) -GPEMMBTA0158(1000P61001JI00051307)FROM DAVEYTON MAIN TAXI RANK LOAD, TURN LEFT INTO EISELEN STREET, TURN RIGHT INTO EISELEN STREET, TURN LEFT INTO KOPPIE MOTIBANG STREET DROP OFF AND LOAD,PROCEED STRAIGHT INTO LONDON CITY STREET DROP OFF AND LOAD,TURN LEFT INTO NGUNGUNYANE STREET DROP OFF AND LOD,TURN RIGHT ITO EMPILWENI STREET DROP OFF AND LOAD,PROCEED STRAIGHT INTO STATION STREET DROP OFF AND LOAD,TURN LEFT INTO EISELEN STREET DROP OFF AND LOAD,TURN LEFT INTO CHRIS HANI DRIVE DROP OFF AND LOAD, TURN RIGHT INTO MADIKIZELA ROAD DROP OFF AND LOAD,TURN RIGHT INTO GUINEA FOUL STREET DROP OFF AND LOAD,PROCEED STRAIGHT INTO MAIN STREET DROP OFF AND LOAD,TURN LEFT INTO EISELEN STREET DROP OFF AND LOAD TURN RIGHT INTO MAIN STREET DROP OFF AND LOAD,TURN LEFT INTO EISELEN STREET DROP OFF AND LOAD TURN RIGHT INTO ETWATWA EAST (LASVEGAS) TAXI RANK DROP OFF AND LOAD AND RETURN BACK SAME ROUTE TO DAVEYTON MAIN TAXI RANK.

1) AOGPGP0125394 2) M.N.V PHARAMELA 7507135747084 3		<ol> <li>25600 BARCELONA EXT 25, DAVEYTON, BENONI, 1520 Benoni Taxi Association</li> </ol>	
4) not available	New OL	5) 1 x 15 (Seating)	)
6)		Gazette Number:	EKU - New App 31 (10 Sep 2018)
			20

Calotto Hambon. End Hommphon (10 cop 2010)

7.1.) Proposed List of Routes

ς,

7.1.1.) Minibus taxi-type service

- 7.1.1.1. DAVEYTON MAIN TAXI RANK (Origin), APEX-INDUSTRIES TAXI RANK (Destination) -GPEMMBTA0130(1000J11000P500051009)FROM DAVEYTON TAXI RANK LOAD, TURN RIGHT INTO EISELEN STREET, PROCEED STRAIGHT INTO HEALD STREET, PROCEED STRAIGHT INTO DAVEYTON ROAD, TURN LEFT INTO MAIN REEF ROAD, TURN RIGHT INTO APEX ROAD DROP OFF AND LOAD, TURN LEFT INTO DE TROIT ROAD, TURN RIGHT INTO APEX STREET, IN APEX INDUSTRIES DROP OFF AND LOAD AND RETURN BACK SAME ROUTE TO DAVEYTON TAXI RANK.
- 7.1.1.2. LAKESIDE TAXI RANK (Lake Side Mall) (Origin), SEYISO & EISELEN STREET TEMPORARY ALLOCATED TAXI RANK (DAVEYTON) (Destination) - GPEMMBTA0103A1(1000P21000P800051265)FROM TEMPORARY ALLOCATED TAXI RANK NEXT TO LAKESIDE MALL IN BENONI LOAD,TURN LEFT INTO VOORTREKKER STREET,TURN LEFT INTO KEMPSTON STREET,TURN RIGHT INTO WILLSTEAD STREET,TURN LEFT INTO PRINCESS STREET,PROCEED STRAIGHT AND JOIN NEW MODDER ROAD,TURN LEFT INTO DAVEYTON ROAD,PROCEED STRAIGHT INTO HEALD STREET DROP OFF AND LOAD ,PROCEED STRAIGHT INTO MATHEWSON STREET DROP OFF AND LOAD,PROCEED STRAIGHT INTO BRITS STREET DROP OFF AND LOAD,U-TURN AT MATHEWSON STREET,TURN LEFT INTO SEHOKO STREET DROP OFF AND LOAD,PROCEED STRAIGHT INTO THONGA STREET DROP OFF AND LOAD, TURN LEFT INTO DUNGENI STREET DROP OFF AND LOAD,U-TURN AT DUNGENI STREET, INTO EISELEN STREET TEMPORARY ALLOCATED TAXI RANK DROP OFF AND LOAD,U-TURN AT DUNGENI STREET, INTO EISELEN STREET TEMPORARY ALLOCATED TAXI RANK DROP OFF AND LOAD AND RETURN BACK SAME ROUTE TO LAKESIDE TAXI RANK.
- 7.1.1.3. LAKESIDE TAXI RANK (Lake Side Mall) (Origin), SEYISO & EISELEN STREET TEMPORARY ALLOCATED TAXI RANK (DAVEYTON) (Destination) - GPEMMBTA0103A2(1000P21000P800051268)FROM TEMPORARY ALLOCATED TAXI RANK NEXT TO LAKESIDE MALL IN BENONI LOAD, TURN LEFT INTO VOORTREKKER STREET, TURN LEFT INTO KEMPSTON STREET, TURN RIGHT INTO WILLSTEAD STREET, TURN LEFT INTO PRINCESS STREET, PROCEED STRAIGHT AND JOIN NEW MODDER ROAD, TURN LEFT INTO DAVEYTON ROAD, PROCEED STRAIGHT INTO HEALD STREET DROP OFF AND LOAD, PROCEED STRAIGHT INTO MATHEWSON STREET DROP OFF AND LOAD, TURN LEFT INTO PHASWANA STREET DROP OFF AND LOAD, PROCEED STRAIGHT AND TURN RIGHT INTO SEHOKO STREET DROP OFF AND LOAD, PROCEED STRAIGHT INTO THONGA STREET, DROP OFF AND LOAD, PROCEED STRAIGHT INTO RHAMZA STREET DROP OFF AND LOAD, PROCEED STRAIGHT AND TURN RIGHT INTO GUMEDE STREET DROP- OFF AND LOAD, TURN LEFT INTO MOCKE STREET DROP OFF AND LOAD, TURN LEFT INTO FISELEN STREET DROP- OFF AND LOAD, PROCEED STRAIGHT AND TURN RIGHT INTO GUMEDE STREET DROP- OFF AND LOAD, TURN LEFT INTO MOCKE STREET DROP OFF AND LOAD, TURN LEFT INTO EISELEN STREET DROP-OFF AND LOAD, PROCEED STRAIGHT AND TURN RIGHT INTO EISELEN STREET DROP-OFF AND LOAD, PROCEED STRAIGHT INTO EISELEN STREET DROP OFF AND LOAD, TURN LEFT INTO PROPOFF AND LOAD, PROCEED STRAIGHT AND TURN RIGHT INTO GUMEDE STREET DROP-OFF AND LOAD, TURN LEFT INTO MOCKE STREET DROP OFF AND LOAD, TURN LEFT INTO EISELEN STREET DROP-OFF AND LOAD, PROCEED STRAIGHT INTO EISELEN STREET TEMPORARY ALLOCATED TAXI RANK DROP OFF AND LOAD AND RETURN BACK SAME ROUTE TO LAKESIDE MALL TAXI RANK(BENONI).
- 7.1.1.4. LAKESIDE TAXI RANK (Lake Side Mall) (Origin), SEYISO & EISELEN STREET TEMPORARY ALLOCATED TAXI RANK (DAVEYTON) (Destination) - GPEMMBTA0103A3(1000P21000P800051269)FROM TEMPORARY ALLOCATED TAXI RANK NEXT TO LAKESIDE MALL IN BENONI LOAD,TURN LEFT INTO VOORTREKKER STREET,TURN LEFT INTO KEMPSTON STREET,TURN RIGHT INTO WILLSTEAD STREET,TURN LEFT INTO PRINCESS STREET,PROCEED STRAIGHT AND JOIN NEW MODDER ROAD,TURN LEFT INTO DAVEYTON ROAD,PROCEED STRAIGHT INTO HEALD STREET DROP OFF AND LOAD,TURN LEFT INTO NGOMANI STREET DROP OFF AND LOAD,TUN RIGHT INTO SIGALO STREET DROP OFF AND LOAD,TURN RIGHT INTI GJA STREET DROP-OFF AND LOAD,PROCEED STRAIGHT INTO HLAKWANE STREET DROP OFF AND LOAD,PROCEED STRAIGHT AND TURN LEFT INTO TUTON STREET DROP-OFF AND LOAD,PROCEED STRAIGHT AND TURN LOFF AND LOAD,PROCEED STRAIGHT INTO SEYISO AND EISELEN STREET TEMPORARY ALLCATED TAXI RANK DROP OFF AND LOAD AND RETURN BACK SAME ROUTE TO LAKESIDE MALL TAXI RANK(BENONI).
- 7.1.1.5. LAKESIDE TAXI RANK (Lake Side Mall) (Origin), SEYISO & EISELEN STREET TEMPORARY ALLOCATED TAXI RANK (DAVEYTON) (Destination) - GPEMMBTA0103A4(1000P21000P800051271)FROM TEMPORARY ALLOCATED TAXI RANK NEXT TO LAKESIDE MALL LOAD, TURN LEFT INTO VOORTREKKER STREET, TURN LEFT INTO KEMPSTON STREET, TURN RIGHT INTO WILLSTEAD STREET, TURN LEFT INTO PRINCESS STREET, PROCEED STRAIGHT AND JOIN NEW MODDE ROAD, TURN LEFT INTO DAVEYTON ROAD, PROCEED STRAIGHT INTO HEALD STREET DROP OFF AND LOAD, PROCEED STRAIGHT AND JOIN EISELEN STREET, TURN LEFT INTO MOCKE STREET DROP OFF AND LOAD, PROCEED STRAIGHT AND TURN LEFT INTO EISELEN STREET, PROCEED STRAIGHT INTO SEYISO AND EISELEN TEMPORARY ALLOCATED TAXI RANK DROP OFF AND LOAD, AND RETURN BACK SAME ROUTE TO LAKESIDE TAXI RANK.
- 7.1.1.6. LAKESIDE TAXI RANK (Lake Side Mall) (Origin), SEYISO & EISELEN STREET TEMPORARY ALLOCATED TAXI RANK (DAVEYTON) (Destination) - GPEMMBTA0103A5(1000P21000P800051272)FROM TEMPORARY ALLOCATED TAXI RANK NEXT TO LAKESIDE MALL IN BENONI LOAD,TURN RIGHT INTO VOORTREKKER STREET,PROCEED STRAIGHT AND JOIN 7TH STREET,TURN RIGHT INTO 5TH STREEET,TURN LEFT INTO 2ND STREET DROP OFF AND LOAD,TURN RIGHT INTO ELEVENTH STREET DROP OFF AND LOAD,TURN LEFT INTO PRETORIA ROAD DROP OFF AND LOAD,TURN RIGHT INTO SPRINGS ROAD R51 DROP OFF AND LOAD,TURN RIGHT INTO CONCOURT STREET/SENTRAST STREET DROP OFF AND LOAD,TURN LEFT INTO TOTIUS STREET DROP OFF AND LOAD,TURN RIGHT AND JOIN SPRINGS ROAD DROP OFFAND LOAD,TURN RIGHT INTO CONCOURT STREET/SENTRAST STREET DROP OFF AND LOAD,TURN RIGHT INTO KINGSWAY ROAD DROP OFF AND LOAD,TURN LEFT INTO HEALD STREET, DROP OFF AND LOAD AND PROCEED STRAIGHT INTO VARIOUS ALTERNATIVES,DROP OFF AND LOAD AND RETURN BACK TO LAKESIDE TAXI RANK.

- 7.1.1.7. SEYISO & EISELEN STREET TEMPORARY ALLOCATED TAXI RANK (DAVEYTON) (Origin), BENONI TRAFFIC CIRCLE CORNER OF LIVERPOOL, BIRNMINGHAM & READING STREET (Destination) GPEMMBTA0104(1000P81000XP00051273)FROM SEYISO & EISELEN TEMPORARY ALLOCATED TAXI RANK LOAD, TURN RIGHT INTO MOCKE STREET, TURN RIGHT5 INTO EISELEN STREET, PROCEED STRAIGHT INTO HEALD STREET, PROCEED STRAIGHT INTO DAVEYTON ROAD, TURN RIGHT INTO NEW MODDER ROAD, TURN RIGHT INTO AMPHILL AVENUE DROP OFF AND LOAD ALONG THE ROUTE, PROCEED STRAIGHT INTO KIMBOLTON ROAD DROP OFF ANHD LOAD ALONG THE ROUTE, PROCEED STRAIGHT INTO LIVERPOOL ROAD, TURN RIGHT INTO LUTON ROAD DROP OFF AND LOAD ALONG THE ROUTE, PROCEED STRAIGHT INTO LIVERPOOL ROAD, TURN RIGHT INTO LUTON ROAD DROP OFF AND LOAD ALONG THE ROUTE, PROCEED STRAIGHT AND TURN LEFT INTO BIRMINGHAM ROAD DROP OFF AND LOAD ALONG THE ROUTE PROCEED STRAIGHT INTO TAFRIC CIRCLE CORNER OF LIVERPOOL, BIRMINGHSAM AND READING STREET DROP OFF AND LOAD AND RETRUN BACK SAME ROUTE TO SEYISO & EISELEN TEMPORARY ALLOCATED TAXI RANK. ORIGIN & DESTINATION VISA VERSA???????
- 7.1.1.8. ETWATWA EAST LASVEGAS TAXI RANK (Origin), HOSPITAL ROAD TAXI RANK (FARAMEYER) (Destination) -GPEMMBTA0105(1001JI1000KP00051274)FROM ETWATWA EAST LASVEGAS TAXI RANK LOAD, PROCEED STRAIGHT EISELEN STREET, TURN RIGHT INTO MADIKIZELA STREET, PROCEED STRAIGHT AND TURN RIGHT INTO HOLLFONTEIN ROAD, TURN RIGHT INTO N12, OFF RAMP INTO TOM JONES, TURN RIGHT INTO GREAT NORTH ROAD, TURN LEFT INTO MAIN STREET, TURN RIGHT INTO BAYLEY STREET, PROCEED STRAIGHT INTO SOUTH STREET, PROCEED STRAIGHT INTO KEI ROAD, TURN LEFT INTO HOSPITAL ROAD TAXI RANK DROP OFF AND LOAD AND RETURN BACK SAME ROUTE TO THWATHWA EAST LASVEGAS TAXI RANK.
- 7.1.1.9. BARCELONA TAXI RANK & ETWATWA WEST TAXI RANK (Origin), HOSPITAL ROAD TAXI RANK (FARAMEYER) (Destination) - GPEMMBTA0105A1(1000PD1000KP00051275)FROM BARCELONA TAXI RANK LOAD, PROCEED STRAIGHT INTO ETWATWA WEST TAXI RANK LOAD, PROCEED STRAIGHT INTO KOPIE MOTEBANG AVENUE, TURN RIGHT INTO HOLLFONTEIN ROAD, TURN RIGHT INTO N12, OFF RAMP INTO TOM JONES, TURN RIGHT INTO GREAT NORTH ROAD, TURN LEFT INTO MAIN STREET, TURN RIGHT INTO BAYLEY STREET, PROCEED STRAIGHT INTO SOUTHY STREET, PROCEED STRAIGHT INTO KEI ROAD, TURN LEFT INTO HOSPITAL ROAD TAXI RANK DROP OFF AND LOAD AND RETURN BACK SAME ROUTE TO THWATHWA EAST LASVEGAS TAXI RANK.
- 7.1.1.1 ETWATWA EAST LASVEGAS TAXI RANK (Origin), HOSPITAL ROAD TAXI RANK (NORTHMEAD) (Destination) -GPEMMBTA0106(1001JI1000KP00051276)FROM ETWATWA EAST LASVEGAS TAXI RANK LOAD,PROCEED STRAIGHT INTO EISELEN STREET, TURN RIGHT INTO MADIKIZELA STREET,TURN RIGHT INTO HOLLFONTEIN ROAD TURN RIGHT INTO N12,OFF RAMP INTO SNAKE ROAD,TURN RIGHT INTO PRETORIA ROAD,TURN LEFT INTO 11TH STREET,TURN RIGHT INTO O'LLERYMEIL STREET DROP- OFF AND LOAD,PROCEED STRAIGHT INTO STOCKROS STREET,DROP OFF AND LOAD,PROCEED STRAIGHT INTO HANNEKOM STREET DROP OFF AND LOAD ALONG THE ROUTE,PROCEED STRAIGHT INTO OAKS STREET DROP OFF AND LOAD ALONG THE ROUTE,PROCEED STRAIGHT INTO GREAT NORTH ROAD DROP OFF ALONG THE ROUTE,PROCEED STRAIGHT INTO HOSPITAL ROAD DROP OFF,PROCEED STRAIGHT INTO WEBB STREET DROP OFF,PROCEED STRAIGHT INTO HOSPITAL ROAD TAXI RANK DROP OFF AND LOAD AND RETURN BACK SAME ROUTE TO ETWATWA EAST LASVEGAS TAXI RANK.
- 7.1.1.1 ETWATWA WEST TAXI RANK (Origin), HOSPITAL ROAD TAXI RANK (NORTHMEAD) (Destination) -GPEMMBTA0106A1(1001JI1000KP00051277)FROM BARCELONA TAXI RANK LOAD,PROCEED STRAIGHT INTO ETWATWA WEST TAXI RANK LOAD,PROCEED STRAIGHT INTO KOPIE MOTEBANG AVENUE,TURN RIGHT INTO HOLLFONTEIN ROAD,TURN RIGHT INTO N12,OFF RAMP INTO SNAKE ROAD,TURN RIGHT INTO PRETORIA ROAD,TURN LEFT INTO 11TH STREET,TURN RIGHT INTO O'LLERYMEIL STREET DROP- OFF AND LOAD,PROCEED STRAIGHT INTO STOCKROS STREET,DROP OFF AND LOAD,PROCEED STRAIGHT INTO HANNEKOM STREET DROP OFF AND LOAD ALONG THE ROUTE,PROCEED STRAIGHT INTO OAKS STREET DROP OFF AND LOAD ALONG THE ROUTE,PROCEED STRAIGHT INTO OAKS STREET DROP OFF AND LOAD ALONG THE ROUTE,PROCEED STRAIGHT INTO WEBB STREET DROP OFF,PROCEED STRAIGHT INTO HOSPITAL ROAD DROP OFF,PROCEED STRAIGHT INTO WEBB STREET DROP OFF,PROCEED STRAIGHT INTO HOSPITAL ROAD TAXI RANK DROP OFF AND LOAD AND RETURN BACK SAME ROUTE TO ETWATWA WEST TAXI RANK.
- 7.1.1.1 ETWATWA EAST LASVEGAS TAXI RANK (Origin), DUNSWART STATION TAXI RANK (Destination) -GPEMMBTA0107(1001JI1000J200051278)FROM ETWATWA EAST LASVEGAS TAXI RANK LOAD,PROCEED STRAIGHT INTO EISELEN STREET,TURN RIGHT INTO MADIKIZELA STREET ,PROCEED STRAIGHT AND TURN RIGHT INTO HOLLFONTEIN ROAD,TURN RIGHT INTO N12,OFF RAMP INTO ATLAS ROAD,TURN RIGHT INTO COMMISIONER STREET,PROCEED STRAIGHT INTO DUNSWARD STATION TAXI RANK DROP OFF AND LOAD AND RETURN BACK SAME ROUTE TO THWATHWA EAST LASVEGAS TAXI RANK.
- 7.1.1.1 ETWATWA WEST TAXI RANK (Origin), DUNSWART STATION TAXI RANK (Destination) -GPEMMBTA0107A1(1001JI1000J300051279)FROM BARCELONA TAXI RANK LOAD,PROCEED STRAIGHT INTO TWATWA WEST TAXI RANK LOAD,PROCEED STRAIGHT INTO KOPIE MOTEBANG AVENUE,TURN RIGHT INTO HOLLFONTEIN ROAD,TURN RIGHT INTO N12,OFF RAMP INTO ATLAS ROAD, TURN RIGHT INTO COMMISIONER STREET,PROCEED STRAIGHT INTO DUNSWARD STATION TAXI RANK DROP OFF AND LOAD AND RETURN BACK SAME ROUTE TO TWATWA WEST TAXI RANK.
- 7.1.1.1 DAVEYTON CENTRAL TAXI RANK (Origin), FARAMEYER HOSPITAL ROAD TAXI RANK (Destination) -GPEMMBTA0108(1000P81000KP00051280)FROM DAVEYTON CENTRAL TAXI RANK LOAD, PROCEED STRAIGHT

INTO TURTON STREET, PROCEED STRAIGHT AND JOIN LURRIE ROAD, TURN LEFT INTO KERK STREET, PROCEED STRAIGHT INTO KINGSWAY ROAD, TURN RIGHT INTO PUTFONTEIN, PROCEED STRAIGHT INTO N12, TURN LEFT INTO TOM JONES STREET, TURN RIGHT INTO GREAT NORTH ROAD, TURN LEFT INTO MAIN ROAD, TURN RIGHT INTO BAILEY ROAD, PROCEED STRAIGHT AND JOIN MERCURY STREET, TURN RIGHT INTO SOUTHY STREET, PROCEED STRAIGHT INTO KEI STREET, PROCEED STRAIGHT INTO HOSPITAL ROAD TURN LEFT INTO HOSPITAL TAXI RANK DROP OFF AND LOAD AND RETURN BACK SAME ROUTE TO DAVEYTON CENTRAL TAXI RANK.

- 7.1.1.1 LAKESIDE TAXI RANK (Lake Side Mall) (Origin), NORTHMEAD TAXI RANK (Destination) -GPEMMBTA0109(1000P21000J400051281)FROM BENONI LAKESIDE TAXI RANK LOAD, PROCEED STRAIGHT INTO KEMPSTON STREET, TURN RIGHT INTO VOORTREKKER STREET, PROCEED STRAIGHT AND JOIN SEVENTH STREET, TURN RIGHT INTO WEBB STREET, PROCEED STRAIGHT AND JOIN HANNEKOM STREET, TURN LEFT INTO OAK STREET, PROCEED STRAIGHT AND JOIN BENONI ROAD, TURN RIGHT INTO QUEENSBERRY STREET DROP OFF AND LOAD, TURN LEFT AND TURN RIGHT INTO HIGH ROAD , PROCEED STRAIGHT INTO GREAT NORTH ROAD DROP OFF AND LOAD, TURN RIGHT INTO BAILEY STREET DROP OFF AND LOAD, PROCEED STRAIGHT INTO STOCKROSS STREET, PROCEED STRAIGHT INTO SOUTHY STREET DROP OFF AND LOAD, PROCEED STRAIGHT INTO MAIN ROAD , PROCEED STRAIGHT INTO NORTHMEAD TAXI RANK DROP OFF AND LOAD AND RETURN BACK SAME ROUTE BACK TO BENONI LAKESIDE TAXI RANK.
- 7.1.1.1 LAKESIDE TAXI RANK (Lake Side Mall) (Origin), FOURWAY STOP BP GARAGE TEMPORARY ALLOCATED TAXI RANK (BAPSFONTEIN) (Destination) - GPEMMBTA0110(1000P21000P800051282)FROM BENONI LAKESIDE TAXI RANK LOAD, TURN RIGHT INTO VOORTREKKER STREET, PROCEED AND JOIN SEVENTH STREET, TURN RIGHT INTO FIFTH STREET, TURN LEFT INTO PRETORIA ROAD, PROCEED STRAIGHT INTO BAPSFONTEIN FOURWAY STOP BP GARAGE TEMPORARY ALLOCATED TAXI RANK DROP OFF AND LOAD AND RETURN BACK SAME ROUTE TO BENONI LAKESIDE TAXI RANK.
- 7.1.1.1 ETWATWA WEST TAXI RANK (Origin), BENONI TRAFFIC CIRCLE CORNER OF LIVERPOOL, BIRNMINGHAM & READING STREET (Destination) GPEMMBTA0116A1(1001JI1000XP00051288)FROM BARCELONA TAXI RANK LOAD,PROCEED STRAIGHT INTO ETWATWA WEST TAXI RANK LOAD,PROCEED STRAIGHT INTO KOPIE MOTEBANG AVENUE,TURN RIGHT INTO HOLLFONTEIN ROAD,TURN RIGHT INTO N12,OFF RAMP INTO TOM JONES,TURN RIGHT INTO HARPUR STREET DROP OFF AND LOAD,TURN LEFT INTO LIVERPOOL STREET DROP OFF AND LOAD ,TURN LEFT INTO BIRMINGHAM ROAD DROP OFF AND LOAD,PROCEED STRAIGHT INTO BIRMINGHAM ROAD DROP OFF AND LOAD,PROCEED STRAIGHT INTO TRAFFIC CIRCLE AT BIRMINGHAM,LIVERPOOL AND READING STREET DROP OFF AND LOAD AND RETURN BACK SAME ROUTE TO ETWATWA WEST TAXI RANK.
- 7.1.1.1 ETWATWA WEST TAXI RANK (Origin), BENONI TRAFFIC CIRCLE CORNER OF LIVERPOOL, BIRNMINGHAM & READING STREET (Destination) GPEMMBTA0116A2(1001JI1000XP00051289)FROM BARCELONA TAXI RANK LOAD,PROCEED STRAIGHT INTO ETWATWA WEST TAXI RANK LOAD,PROCEED STRAIGHT INTO KOPIE MOTEBANG AVENUE,TURN RIGHT INTO HOLLFONTEIN ROAD,TURN RIGHT INTO N12,OFF RAMP INTO SNAKE ROAD,TURN RIGHT INTO NEW MODDER ROAD,PROCEED STRAIGHT AND JOIN AMPHILL ROAD DROP OFF AND LOAD, TURN LEFT INTO KIMBOLTON ROAD DROP OFF AND LOAD,PROCEED STRAIGHT AND JOIN LIVERPOOL ROAD,TURN RIGHT INTO LURTON ROAD DROP OFF AND LOAD,TURN LEFT INTO BIRMINGHAM ROAD DROP OFF AND LOAD,PROCEED STRAIGHT INTO BIRMINGHAM ROAD DROP OFF AND LOAD,PROCEED STRAIGHT INTO TRAFFIC CIRCLE AT BIRMINGHAM,LIVERPOOL AND READING STREET DROP OFF AND LOAD AND RETURN BACK SAME ROUTE TO ETWATWA WEST TAXI RANK.
- 7.1.1.1 LAS VEGAS TAXI RANK (ETWATWA) (Origin), ATLAS TAXI RANK (Destination) -GPEMMBTA0135(1000PE1205LI00051298)FROM LASVEGAS TAXI RANK(ETWATWA) LOAD, TURN LEFT INTO EISELEN STREET, TURN RIGHT INTO MADIKIZELA STREET, TURN RIGHT INTO HOLLFONTEIN ROAD, TURN RIGHT INTO N12, OFF RAMP AND TURN RIGHT INTO ATLAS ROAD DROP OFF AND LOAD, TURN RIGHT INTO FINCH ROAD, TURN LEFT INTO FINCH ROADAT ATLAS TAXI RANK DROP OFF AND LOAD AND RETURN BACK SAME ROUTE TO LASVEGAS TAXI RANK(ETWATWA).
- 7.1.1.2 DAVEYTON MAIN TAXI RANK (Origin), MAMELODI DENNEBOOM TAXI RANK (Destination) -GPEMMBTA0136(1000P81000PM10051299)FROM DAVEYTON MAIN TAXI RANK LOAD, TURN LEFT INTO EISELEN STREET, TURN LEFT INTO TURTON STREET PROCEED STRAIGHT AND JOIN LURRIE ROAD, TURN RIGHT INTO KERK STREET, TURN LEFT INTO GELDENHUIS ROAD, TURN RIGHT INTO R25 BAPSFONTEIN ROAD, TURN LEFT INTO WAPADRAND LYNWOOD ROAD, PROCEED STRAIGHT INTO SIMON VERMOOD ROAD, TURN RIGHT INTO WATLOO ROAD TURN RIGHT INTO TSAMAYA ROAD, TURN RIGHT INTO MAMELODI DENNEBOOM TAXI RANK DROP 0FF AND LOAD AND RETURN BACK SAME TO DAVEYTON MAIN TAXI RANK.
- 7.1.1.2 NORTHMEAD MALL TAXI RANK (Origin), DAVEYTON MAIN TAXI RANK (Destination) -GPEMMBTA0139(1000J41000P800051300)FROM NORTHMEAD MALL TAXI RANK LOAD, PROCEED STRAIGHT INTO SECOND STREET, TURN LEFT INTO FIFTH STREET, TURN RIGHT INTO SNAKE ROAD, TURN LEFT INTO N12, OFF-RAMP AND TURN LEFT INTO R51 PAUL KRUGER ROAD, TURN RIGHT INTO KINGSWAY ROAD, TURN LEFT INTO HEALD ROAD DROP OFF AND LOAD, TURN LEFT INTO PASWANE STREET DROP OFF AND LOAD, TURN LEFT INTO NGOMANE STREET DROP OFF AND LOAD, TURN RIGHT INTO SEHOKO STREET DROP OFF AND LOAD, PROCEED STRAIGHT INTO SIGALO STREET DROP OFF AND LOAD ALONG THE ROUTE, PROCEED

STRAIGHT INTO TONGA STREET DROP 0FF ALONG THE ROUTE ,PROCEED STRAIGHT INTO RAMZA STREET DROP OFF AND LOAD ALONG THE ROUTE,PROCEED STRAIGHT INTO DUNGENI STREET DROP OFF AND LOAD ALONG THE ROUTE,TURN RIGHT INTO GUMEDE STREETDROP OFF AND LOAD ALONG THE ROUTE,PROCEED STRAIGHT INTO TURTON STREET DROP OFF AND LOAD, PROCEED STRAIGHT INTO MOCKE STREET DROP OFF AND LOAD ALONG THE ROUTE,PROCEED STRAIGHT INTO EISELEN STREET DROP OFF AND LOAD,TURN RIGHT INTO SEYISO STREET DROP OFF AND LOAD,TURN RIGHT INTO STREET DROP OFF AND LOAD,TURN RIGHT INTO INAMA STREET DROP OFF AND LOAD,TURN LEFT INTO EISELEN STREET DROP OFF AND LOAD,TURN RIGHT INTO INAMA STREET DROP OFF AND LOAD,TURN LEFT INTO EISELEN STREET DROP OFF AND LOAD,TURN RIGHT INTO BALONG THE ROUTE, PROCEED STRAIGHT INTO DAVEYTON MAIN TAXI RANK DROP OFF AND LOAD AND RETURN BACK SAME ROUTE TO NORTHMEAD MALL TAXI RANK.

- 7.1.1.2 DAVEYTON MAIN TAXI RANK (Origin), SPRINGS STATION MAIN TAXI RANK (Destination) -GPEMMBTA0142(1000P81000OS00051301)FROM DAVEYTON STATION TAXI RANK LOAD, TURN RIGHT INTO EISELEN STREET, PROCEED STRAIGHT INTO HEALD ROAD, TURN RIGHT INTO KINGSWAY ROAD, TURN LEFT INTO R51 PAUL KRUGER ROAD, TURN LEFT INTO FOURTH AVENUE DROP OFF AND LOAD, TURN RIGHT INTO FIRST AVENUE DROP OFF AND LOAD, TURN LEFT INTO FIRST STREET DROP OFF AND LOAD, PROCEED STRAIGHT INTO SPRINGS STATION TAXI RANK DROP OFF AND LOAD AND RETURN BACK SAME ROUTE TO DAVEYTON MAIN TAXI RANK.
- 7.1.1.2 DUNSWART STATION TAXI RANK (Origin), KINGSWAY TAXI RANK (Destination) -GPEMMBTA0151(1000J31000P500051302)FROM DUNSWART STATION TAXI RANK LOAD, TURN LEFT INTO LINCOLN STREET, TURN RIGHT INTO BENLEY STREET, TURN LEFT INTO READING ROAD, TURN LEFT INTO LANCASTER STREET, TURN LEFT INTO R23, TURN RIGHT INTO MAIN REEF ROAD, TURN LEFT INTO R29, TURN LEFT INTO R51, DROP OFF AND LOAD, TURN LEFT INTO KINGSWAY TAXI RANK DROP OFF LOAD AND RETURN BACK SAME ROUTE TO DUNSWART STATION TAXI RANK.
- 7.1.1.2 ACTONVILLE CIRCLE TAXI RANK (Origin), KINGSWAY TAXI RANK (Destination) -GPEMMBTA0153(1000BW1000P500051303)FROM ACTONVILLE CIRCLE TAXI RANK LOAD,PROCEED STRAIGHT INTO READING ROAD,TURN LEFT INTO LANCASTER ROAD,TURN LEFT INTO R23,TURN RTGHT INTO MAIN REEF ROAD,TURN LOEFT INTO R29,TURN LEFT INTO R51, DROP OFF AND LOAD,TURN LEFT INTO KINGSWAY TAXI RANK DROP OFF AND LOAD AND RETURN BACK SAME ROUTE TO ACTONVILLE CIRCLE TAXI RANK.
- 7.1.1.2 MAHAMBA TAXI RANK (Origin), KINGSWAY TAXI RANK (Destination) -GPEMMBTA0154(1000BX1000P500051304)FROM APEX INDUSTRIAL TEMPORARY ALLOCATED TAXI RANK LOAD, PROCEED STRAIGHT INTO APEX STREET, TURN RIGHT INTO DE TROIT ROAD, PROCEED STRAIGHT INTO APEX ROAD, TURN LEFT INTO MAIN REEF ROAD, TURN RIGHT INTO R29, TURN LEFT INTO R51 DROP OFF AND LOAD, TURN LEFT INTO KINGSWAY TAXI RANK DROP OFF AND LOAD AND RETURN BACK SAME ROUTE TO APEX INDUSTRIAL TEMPORARY ALLOCATED TAXI RANK.,
- 7.1.1.2 BARCELONA TAXI RANK (Origin), RYNFIELD TEMPORARY ALLOCATED TAXI RANK (Destination) -GPEMMBTA0155(1000PD1203E900051305)FROM BARCELONA TAXI RANK LOAD,PROCEED STRAIGHT INTO MORGAN MTEBATEBA ROAD,PROCEED STRAIGHT INTO DURANT ROAD, PROCEED STRAIGHT INTO SPRINGS ROAD DROP OFF AND LOAD,TURN LEFT INTO PRETORIA ROAD DROP OFF AND LOAD,PROCEED STRAIGHT INTO HASSIE PARK IN RYNFIELD DROP OFF AND LOAD AND RETURN BACK SAME ROUTE TO BARCELONA TAXI RANK.
- 7.1.1.2 BENONI STATION TAXI RANK (Origin), DAVEYTON MAIN TAXI RANK (Destination) -GPEMMBTA0113(1000XP1001FJ10050974)FROM BENONI STATION TAXI RANK LOAD, TURN LEFT INTO LIVERPOOL ROAD, TURN RIGHT INTO HARPER AVENUE, TURN RIGHT INTO VOORTREKKER STREET, TURN LEFT INTO SNAKE ROAD, TURN RIGHT INTO MAIN REEF ROAD, TURN LEFT INTO DAVEYTON ROAD, PROCEED STRAIGHT AND JOIN HEALD STREET, PROCEED STRAIGHT INTO PHASWANE STREET DROP OFF AND LOAD, PROCEED STRAIGHT INTO NGOMANE STREET DROP OFF AND LOAD, PROCEED STRAIGHT INTO DUNGENI STREET DROP OFF AND LOAD, PROCEED STRAIGHT INTO SEHOKO STREET DROP OFF AND LOAD, PROCEED STRAIGHT INTO MOCKE STREET DROP OFF AND LOAD, PROCEED STRAIGHT INTO RAMZA STREET DROP OFF AND LOAD, PROCEED STRAIGHT INTO ITHONGA STREET DROP OFF AND LOAD, PROCEED STRAIGHT INTO ISIGALO STREET DROP OFF AND LOAD, PROCEED STRAIGHT INTO RAMZA STREET DROP OFF AND LOAD, PROCEED STRAIGHT INTO ITHONGA STREET DROP OFF AND LOAD, PROCEED STRAIGHT INTO ISIGALO STREET DROP OFF AND LOAD, PROCEED STRAIGHT INTO GUMEDE STREET DROP OFF AND LOAD, PROCEED STRAIGHT INTO TURTON STREET DROP OFF AND LOAD, PROCEED STRAIGHT INTO MOLOKO STREET DROP OFF AND LOAD, PROCEED STRAIGHT INTO GUMEDE STREET DROP OFF AND LOAD, PROCEED STRAIGHT INTO TURTON STREET DROP OFF AND LOAD, PROCEED STRAIGHT INTO MOLOKO STREET DROP OFF AND LOAD, PROCEED STRAIGHT INTO BUMEDE STREET DROP OFF AND LOAD, PROCEED STRAIGHT INTO TURTON STREET DROP OFF AND LOAD, PROCEED STRAIGHT INTO MOLOKO STREET DROP OFF AND LOAD, PROCEED STRAIGHT INTO BUDEN STREET DROP OFF AND LOAD, TURN LEFT INTO SEYISO STREET, TURN RIGHT INTO MOLOKO STREET DROP OFF AND LOAD, TURN LEFT INTO EISELEN STREET, PROCEED STRAIGHT INTO DAVEYTON MAIN TAXI RANK DROP OFF AND LOAD AND RETURN BACK SAME ROUTE TO BENONI STATION TAXI RANK.
- 7.1.1.2 BENONI MARKET TAXI RANK (Origin), MAMKELI STREET TEMPORARY ALLOCATED TAXI RANK (WATTVILLE) (Destination) - GPEMMBTA0115(1000XP1000P100050973)FROM BENONI MARKET TAXI RANK LOAD, TURN RIGHT INTO LURTON ROAD, TURN LEFT INTO BIRMINGHAM ROAD, TURN RIGHT INTO READING ROAD, PROCEED STRAIGHT AND JOIN MABUYA STREET DROP OFF AND LOAD, TURN LEFT INTO DUBE STREET DROP OFF AND LOAD, PROCEED STRAIGHT AND TURN RIGHT INTO XABA STREET DROP OFF AND LOAD, PROCEED STRAIGHT INTO MAMKELI STREET DROP OFF AND LOAD AND RETURN BACK SAME ROUTE TO BENONI MARKET TAXI RANK.

- 7.1.1.2 DAVEYTON MAIN TAXI RANK (Origin), DUNSWART STATION TAXI RANK (Destination) -GPEMMBTA0112(1000XP1000P800050972)FROM DAVEYTON MAIN TAXI RANK LOAD,PROCEED STRAIGHT INTO EISELEN STREET,PROCEED STRAIGHT AND JOIN HEALD STREET,PROCEED STRAIGHT INTO DAVEYTON ROAD,TURN RIGHT INTO NEW MODDER ROAD,PROCEED STRAIGHT AND JOIN AMPHILL AVENUE,PROCEED STRAIGHT AND JOIN MAIN REEF ROAD,TURN LEFT INTO COMMISSIONER STREET,TURN RIGHT INTO DUNSWART TAXI RANK DROP OFF AND LOAD AND RETURN BACK SAME ROUTE TO DAVEYTON MAIN TAXI RANK.
- 7.1.1.3 BARCELONA TAXI RANK (Origin), DUNSWART STATION TAXI RANK (Destination) -GPEMMBTA0111(1000P81000J100050971)FROM BARCELONA TAXI RANK LOAD, PROCEED STRAIGHT INTO ETWATWA WEST TAXI RANK LOAD,PROCEED STRAIGHT INTO KOPIE MOTEBANG AVENUE,TURN RIGHT INTO HOLLFONTEIN ROAD,TURN RIGHT INTO N12,OFF RAMP INTO ATLAS ROAD, TURN RIGHT INTO COMMISIONER STREET,PROCEED STRAIGHT INTO DUNSWARD STATION TAXI RANK DROP OFF AND LOAD AND RETURN BACK SAME ROUTE TO BARCELONA TAXI RANK.
- 7.1.1.3 ETWATWA EAST LASVEGAS TAXI RANK (Origin), BENONI TRAFFIC CIRCLE CORNER OF LIVERPOOL, BIRNMINGHAM & READING STREET (Destination) - GPEMMBTA0116(1000P81000XP00050977)FROM ETWATWA EAST LASVEGAS TAXI RANK LOAD,INTO EISELEN STREET,PROCEED STRAIGHT AND TURN RIGHT INTO MADIKIZELA STREET,TURN RIGHT INTO HOLLFONTEIN PROCEED STRAIGHT AND JOIN N12, OFF RAMP INTO SNAKE ROAD TURN RIGHT INTO NEW MODDER ROAD,PROCEED STRAIGHT AND JOIN AMPHILL ROAD DROP OFF AND LOAD, TURN LEFT INTO TOM JONES STREET DROP OFF AND LOAD,TURN RIGHT INTO HAPUR AVENUE DROP OFF AND LOAD, TURN LEFT INTO LIVERPOOL ROAD,TURN RIGHT INTO LURTON ROAD DROP OFF AND LOAD,TURN LEFT INTO BIRMINGHAM ROAD DROP OFF AND LOAD,PROCEED STRAIGHT INTO TRAFFIC CIRCLE AT BIRMINGHAM,LIVERPOOL AND READING DROP OFF AND LOAD AND RETURN BACK SAME ROUTE TO ETWATWA EAST LASVEGAS TAXI RANK.
- 7.1.1.3 DAVEYTON MAIN TAXI RANK (Origin), NORTHMEAD TAXI RANK (Destination) -GPEMMBTA0131(1205LB1000P500050976)FROM DAVEYTON TAXI RANK LOAD, PROCEED STRAIGHT INTO TURTON STREET, PROCEED STRAIGHT INTO LURRIE ROAD, TURN LEFT INTO KERK STREET, TURN LEFT INTO R51, TURN RIGHT INTO PUTFONTEIN ROAD, TURN RIGHT INTO N12, OFF RAMP INTO SNAKE ROAD, TURN RIGHT INTO PRETORIA ROAD, TURN LEFT INTO ELEVENTH STREET, TURN RIGHT INTO O'LERRYMEIL STREET, PROCEED STRAIGHT INTO STOCKROSS STREET, PROCEED STRAIGHT AND JOIN HANNEKOM STREET, PROCEED STRAIGHT INTO WEBB STREET DROP OFF AND LOAD, TURN RIGHT INTO GREAT NBORTH ROAD DROP OFF AND LOAD, TURN LEFT INTO HOSPITAL ROAD DROP OFF AND LOAD, TURN LEFT INTO NORTHMEAD TAXI RANK DROP OFF AND LOAD AND RETURN BACK SAME ROUTE TO DAVEYTON TAXI RANK.
- 7.1.1.3 BENONI STATION TAXI RANK (Origin), PRETORIA BOSMAN STATION TAXI RANK (Destination) -GPEMMBTA0114(1000P71000L810050975)FROM BENONI STATION TAXI RANK LOAD, PROCEED STRAIGHT INTO LURTON ROAD, TURN LEFT INTO LIVERPOOL STREET, TURN RIGHT INTO HARPUR AVENUE, TURN LEFT INTO BUNYAN STREET, PROCEED STRAIGHT AND JOIN GREAT NORTH ROAD, TURN RIGHT INTO HIGH ROAD, PROCEED STRAIGHT AND JOIN R25 (OLIFANTS ROAD) TURN RIGHT INTO FREEWAY R21, PROCEED STRAIGHT INTO MANDELA DRIVE, TURN LEFT INTO BOSMAN STREET, PROCEED STRAIGHT INTO BOSMAN STATION TAXI RANK DROP OFF AND LOAD AND RETURN BACK SAME ROUTE TO BENONI TAXI RANK.
- 7.1.1.3 LAKESIDE TAXI RANK (Lake Side Mall) (Origin), DUNGENI (Daveyton) (Destination) -GPEMMBTA0102(1000P21383T900050992)FROM LAKESIDE MALL TAXI RANK LOAD, TURN LEFT INTO VOORTREKKER STREET, TURN LEFT INTO KEMPSTON STREET, TURN RIGHT INTO WILLSTEAD STREET, TURN LEFT INTO PRINCESS STREET, PROCEED STRAIGHT AND JOIN NEW MODDE ROAD, TURN LEFT INTO DAVEYTON ROAD, PROCEED STRAIGHT INTO HEALD STREET DROP OFF AND LOAD, PROCEED STRAIGHT INTO MATHEWSON STREET DROP OFF AND LOAD, PROCEED STRAIGHT INTO BRITS STREET DROP OFF AND LOAD, U-TURN AT MATHEWSON STREET, TURN LEFT INTO SEHOKO STREET DROP OFF AND LOAD, PROCEED STRAIGHT INTO THONGA STREET DROP OFF AND LOAD, TURN LEFT INTO DUNGENI STREET DROP OFF AND LOAD, U-TURN AT DUNGENI STREET, INTO EISELEN STREET DROP OFF AND LOAD AND RETURN BACK SAME ROUTE TO LAKESIDE TAXI RANK.
- 7.1.1.3 BENONI STATION TAXI RANK (Origin), BARCELONA TAXI RANK (Destination) -GPEMMBTA0119(1000P11000PD00050981)FROM BENONI STATION TAXI RANK LOAD, TURN LEFT INTO LURTON ROAD, TURN LEFT INTO LIVERPOOL ROAD, TURN RIGHT INTO HAPUR AVENUE, TURN LEFT INTO BUNYAN STREET, TURN RIGHT INTO N12, OFF-RAMP AND TURN LEFT INTO PUTFONTEIN ROAD DROP OFF AND LOAD, TURN LEFT INTO R51 DROP OFF AND LOAD, PROCEED STRAIGHT INTO DURANT ROAD DROP OFF AND LOAD, PROCEED STRAIGHT INTO MORGAN TEBATABA ROAD DROP OFF AND LOAD, PROCEED STRAIGHT INTO BARCELONA TAXI RANK DROP OFF AND LOAD AND RETURN BACK SAME ROUTE TO BENONI STATION TAXI RANK,
- 7.1.1.3 LAS VEGAS TAXI RANK (ETWATWA) (Origin), ATLASVILLE TAXI RANK (Destination) -GPEMMBTA0126(1000PE1205LI00051004)FROM LASVEGAS TAXI RANK(ETWATWA) LOAD, TURN LEFT INTO EISELEN STREET, TURN RIGHT INTO MADIKIZELA STREET, TURN RIGHT INTO HOLLFONTEIN ROAD, TURN

RIGHT INTO N12,OFF RAMP AND TURN RIGHT INTO ATLAS ROAD DROP OFF AND LOAD,TURN RIGHT INTO FINCH ROAD,TURN LEFT INTO FINCH ROAD DROP OFF AND LOAD AND RETURN BACK SAME ROUTE TO ETWATWA TAXI RANK (ETWATWA).

- 7.1.1.3 BENONI STATION TAXI RANK (Origin), BARCELONA TAXI RANK (Destination) -GPEMMBTA0127(1000P81000PM10051005)FROM BENONI STATION TAXI RANK LOAD, TURN LEFT INTO LURTON ROAD, TURN LEFT INTO LIVERPOOL ROAD, TURN RIGHT INTO HAPUR AVENUE, TURN LEFT INTO BUNYAN STREET, TURN RIGHT INTO N12, OFF-RAMP AND TURN LEFT INTO PUTFONTEIN ROAD DROP OFF AND LOAD, TURN LEFT INTO R51 DROP OFF AND LOAD, PROCEED STRAIGHT INTO DURANT ROAD DROP OFF AND LOAD, PROCEED STRAIGHT INTO MORGAN TEBATABA ROAD DROP OFF AND LOAD, PROCEED STRAIGHT INTO BARCELONA TAXI RANK DROP OFF AND LOAD AND RETURN BACK SAME ROUTE TO BENONI STATION TAXI RANK,
- 7.1.1.3 DAVEYTON CENTRAL TAXI RANK (Origin), ATLASVILLE TAXI RANK (Destination) -GPEMMBTA0134(1000P81000P700050995)FROM DAVEYTON CENTRAL TAXI RANK LOAD, PROCEED STRAIGHT INTO TURTON STREET, PROCEED STRAIGHT AND JOIN LURRIE ROAD, TURN LEFT INTO KERK STREET, TURN LEFT INTO R51 PAUL KRUGER ROAD, DROP OFF AND LOAD, TURN RIGHT INTO BEDFONTEIN ROAD DROP OFF AND LOAD, TURN RIGHT INTO N12, OFF RAMP AND TURN RIGHT INTO ATLAS ROAD DROP OFF AND LOAD ALONG THE ROUTE, TURN RIGHT INTO FINCH ROAD, TURN LEFT INTO ATLAS TAXI RANK DROP OFF AND LOAD AND RETURN BACK SAME ROUTE TO DAVEYTON CENTRAL TAXI RANK.
- 7.1.1.3 LAS VEGAS TAXI RANK (ETWATWA) (Origin), SPRINGS STATION MAIN TAXI RANK (Destination) -GPEMMBTA0124(1000PE1000OS00051000)FROM LASVEGAS TAXI RANK (ETHWATHWA) LOAD,TURN LEFT INTO EISELEN STREET,TURN RIGHT INTO R555, PROCEED STRAIGHT INTO PANSY STREET,PROCEED STRAIGHT INTO MAIN WELGEDACHT DROP OFF AND LOAD,TURN LEFT INTO R29 SPRINGS ROAD DROP OFF AND LOAD,TURN RIGHT INTO SECOND STREET DROP OFF AND LOAD,PROCEED STRAIGHT INTO SPRINGS STATION TAXI RANK DROP OFF AND LOAD AND RETURN BACK SAME ROUTE TO LASVEGAS TAXI RANK(ETHWATHWA).
- 7.1.1.4 DAVEYTON CENTRAL TAXI RANK (Origin), ATLASVILLE TAXI RANK (Destination) -GPEMMBTA0125(1000P81205LI00051002)FROM DAVEYTON CENTRAL TAXI RANK LOAD,PROCEED STRAIGHT INTO TURTON STREET,PROCEED STRAIGHT AND JOIN LURRIE ROAD,TURN LEFT INTO KERK STREET,TURN LEFT INTO R51 PAUL KRUGER ROAD,DROP OFF AND LOAD,TURN RIGHT INTO BEDFONTEIN ROAD DROP OFF AND LOAD,TURN RIGHT INTO N12,OFF RAMP AND TURN RIGHT INTO ATLAS ROAD DROP OFF AND LOAD ALONG THE ROUTE,TURN RIGHT INTO FINCH ROAD,TURN LEFT INTO ATLAS TAXI RANK DROP OFF AND LOAD AND RETURN BACK SAME ROUTE TO DAVEYTON CENTRAL TAXI RANK.
- 7.1.1.4 LAS VEGAS TAXI RANK (ETWATWA) (Origin), SPRINGS STATION MAIN TAXI RANK (Destination) -GPEMMBTA0132(1000BX1000P500050993)FROM LASVEGAS TAXI RANK (ETWATWA) LOAD,TURN LEFT INTO EISELEN STREET,TURN RIGHT INTO R555, PROCEED STRAIGHT INTO PANSY STREET,PROCEED STRAIGHT INTO MAIN WELGEDACHT DROP OFF AND LOAD,TURN LEFT INTO R29 SPRINGS ROAD DROP OFF AND LOAD,TURN RIGHT INTO SECOND STREET DROP OFF AND LOAD,PROCEED STRAIGHT INTO SPRINGS STATION TAXI RANK DROP OFF AND LOAD AND RETURN BACK SAME ROUTE TO LASVEGAS TAXI RANK(ETWATWA).
- 7.1.1.4 BARCELONA TAXI RANK (Origin), RYNFIELD TEMPORARY ALLOCATED TAXI RANK (Destination) -GPEMMBTA0133(1000PD1203E900050994)FROM BARCELONA TAXI RANK LOAD, PROCEED STRAIGHT INTO MORGAN MTEBATEBA ROAD, PROCEED STRAIGHT INTO DURANT ROAD, PROCEED STRAIGHT INTO SPRINGS ROAD DROP OFF AND LOAD, TURN LEFT INTO PRETORIA ROAD DROP OFF AND LOAD, PROCEED STRAIGHT INTO HASSIE PARK IN RYNFIELD DROP OFF AND LOAD AND RETURN BACK SAME ROUTE TO BARCELONA TAXI RANK.
- 7.1.1.4 BENONI STATION TAXI RANK (Origin), KEMPTON PARK STATION TAXI RANK (Destination) -GPEMMBTA0128(1000J41000P800051006)FROM BENONI STATION TAXI RANK LOAD, TURN LEFT INTO LURTON ROAD, TURN LEFT INTO LIVERPOOL ROAD, TURN RIGHT INTO HAPUR AVENUE, TURN LEFT INTO BUNYAN STREET , PROCEED STRAIGHT INTO GREAT NORTH ROAD, POMONA M32, TURN LEFT INTO ALBERTROSS ROAD, TURN RIGHT INTO LANGHOVEN STREET, TURN LEFT INTO CENTRAL AVENUE, TURN LEFT INTO PRETORIA ROAD, TURN RIGHT INTO KEPMTON PARK STATION TAXI RANK DROP OFF AND LOAD AND RETURN BACK SAME ROUTE TO BENONI STATION TAXI RANK.
- 7.1.1.4 BENONI STATION TAXI RANK (Origin), OAKMORE STATION TAXI RANK (Destination) -GPEMMBTA0129(1000P81000OS00051007)FROM BENONI STATION TAXI RANK LOAD,TURN LEFT INTO LURTON ROAD,TURN LEFT INTO LIVERPOOL ROAD, TURN RIGHT INTO HARPUR AVENUE,TURN LEFT INTO BUNYAN STREET, PROCEED STRAIGHT INTO GREAT NORTH ROAD,TURN RIGHT INTO HIGH ROAD,PROCEED STRAIGHT INTO R23,TURN RIGHT INTO WORTHS STREET,TURN LEFT INTO OAKMORE STATION TAXI RANK DROP OFF AND LOAD AND RETURN BACK SAME ROUTE TO BENONI STATION TAXI RANK.
- 7.1.1.4 DAVEYTON MAIN TAXI RANK (Origin), OAKMORE STATION TAXI RANK (Destination) -

GPEMMBTA0118(1000J21000J300050980)FROM DAVEYTON MAIN TAXI RANK LOAD, TURN RIGHT INTO EISELEN STREET, PROCEED STRAIGHT INTO HEALD STREET, TURN RIGHT INTO KINGSWAY ROAD, TURN RIGHT INTO R51, TURN LEFT INTO SPRINGS ROAD, PROCEED STRAIGHT AND TURN RIGHT INTO PRETORIA ROAD, TURN LEFT INTO PUTFONTEIN ROAD, TURN RIGHT INTO R23, TURN RIGHT INTO OLD PRETORIA ROAD, TURN LEFT INTO OAKMOOR STATION TAXI RANK DROP OFF AND LOAD AND RETURN BACK SAME ROUTE TO DAVEYTON MAIN TAXI RANK .

- 7.1.1.4 LAKESIDE TAXI RANK (Lake Side Mall) (Origin), SEYISO & EISELEN STREET TEMPORARY ALLOCATED TAXI RANK (DAVEYTON) (Destination) - GPEMMBTA0103(1384361A2UYM00050996)FROM TEMPORARY ALLOCATED TAXI RANK NEXT TO LAKESIDE MALL IN BENONI LOAD, TURN LEFT INTO VOORTREKKER STREET, TURN LEFT INTO KEMPSTON STREET, TURN RIGHT INTO WILLSTEAD STREET, TURN LEFT INTO PRINCESS STREET, PROCEED STRAIGHT AND JOIN NEW MODDER ROAD, TURN LEFT INTO DAVEYTON ROAD, PROCEED STRAIGHT INTO HEALD STREET DROP OFF AND LOAD PROCEED STRAIGHT INTO MATHEWSON STREET DROP OFF AND LOAD, PROCEED STRAIGHT INTO PHASWANA STREET DROP OFF AND LOAD, PROCEED STREET INTO NGOMANE STREET DROP OFF AND LOAD, PROCEED STRAIGHT INTO MPISANE STREET DROP OFF AND LOAD, PROCEED STRAIGHT INTO TRAFFIC CIRCLE DROP OFF AND LOAD, PROCEED STRAIGHT INTO EISELEN STREEET DROP OFF AND LOAD, PROCEED STRAIGHT INTO DAVEYTON MALL TAXI RANK DROP OFF AND LOAD, PROCEED STRAIGHT INTO EISELEN AND DUNGENI STREET DROP OFF AND LOAD, PROCEED STRAIGHT INTO WESLEY, PROCEED STRAIGHT INTO GUMEDE STREET, PROCEED STRAIGHT INTO THITHA THEATRE DROP OFF AND LOAD, PROCEED STRAIGHT INTO TUTON STREET DROP OFF AND LOAD, PROCEED STRAIGHT INTO CATHOLIC CHURCH DROP OFF AND LOAD, PROCEED STRAIGHT INTO GUMBI STREET DROP OFF AND LOAD PROCEEED STRAIGHT INTO KWA KHUMALO SHOP DROP OFF AND LOAD PROCEED STRAIGHT INTO POLONY PASSAGE DROP OFF AND LOAD, PROCEED STRAIGHT INTO NKABINDE STREET DROP OFF AND LOAD, PROCEED STRAIGHT INTO BHEKUZULU AND EISELEN STREET DROP OFF AND LOAD, PROCEED STRAIGHT INTO INAMA STREET DROP OFF AND LOAD, PROCEED STRAIGHT INTO SEYISO AND EISELEN TEMPORARY ALLOCATED TAXI RANK DROP- OFF AND LOAD AND RETURN BACK SAME ROUTE TO LAKESIDE TAXI RANK.
- 7.1.1.4 DUNSWART STATION TAXI RANK (Origin), ATLAS TAXI RANK (Destination) -GPEMMBTA0123(1000P81000J400050998)FROM DUNSWART STATION TAXI RANK LOAD, TURN LEFT INTO COMMISIONER STREET, TURN RIGHT INTO MAIN REEF ROAD, TURN LEFT INTO EDWARD STREET DROP OFF AND LOAD, TURN RIGHT INTO SUNNYSIDE STREET DROP OFF AND LOAD, TURN RIGHT INTO LAKEFIELD ROAD DROP OFF AND LOAD, PROCEED STRAIGHT INTO MAIN REEF ROAD DROP OFF AND LOAD , TURN LEFT INTO FUELED STREET DROP OFF AND LOAD, PROCEED STRAIGHT INTO MERCURY STREET DROP OFF AND LOAD, PROCEED STRAIGHT INTO ATLAS TAXI RANK DROP OFF AND LOAD AND RETURN BACK SAME ROUTE TO DUNSWART STATION TAXI RANK.
- 7.1.1.4 BENONI STATION TAXI RANK (Origin), OAKMOOR A (OAKMOOR STATION) (Destination) -GPEMMBTA0121(1000P11000J00050997)FROM BENONI STATION TAXI RANK LOAD, TURN LEFT INTO LURTON ROAD, TURN LEFT INTO LIVERPOOL ROAD, TURN RIGHT INTO HARPUR AVENUE, TURN LEFT INTO BUNYAN STREET, PROCEED STRAIGHT INTO GREAT NORTH ROAD, TURN RIGHT INTO HIGH ROAD, PROCEED STRAIGHT INTO R23, TURN RIGHT INTO WORTHS STREET, TURN LEFT INTO OAKMORE STATION TAXI RANK DROP OFF AND LOAD AND RETURN BACK SAME ROUTE TO BENONI STATION TAXI RANK.
- 7.1.1.4 DAVEYTON MAIN TAXI RANK (Origin), PRETORIA LONG DISTANCE TAX RANK (Destination) -GPEMMBTA0156(1000P81001FJ10051306)FROM DAVEYTON TAXI RANK LOAD, PROCEED STRAIGHT INTO EISELEN STREET, TURN LEFT INTO TURTON STREET, PROCEED STRAIGHT INTO LURRIE ROAD, TURN RIGHT INTO KERK STREET, TURN LEFT INTO GELDENHUIS STREET R32, PROCEED STRAIGHT INTO BIRCH ROAD, PROCEED STRAIGHT AND JOIN ELMA ROAD, PROCEED STRAIGHT AND JOIN THIRD STREET, TURN RIGHT INTO R23, TURN RIGHT INTO R21, PROCEED STRAIGHT INTO MANDELA DRIVE, TURN LEFT INTO BOSMAN STREET, PROCEED STRAIGHT INTO PRETORIA LONG DISTANCE TAXI RANK DROP OFF AND LOAD, AND RETURN BACK SAME ROUTE TO DAVEYTON TAXI RANK.
- 7.1.1.5 DAVEYTON CENTRAL TAXI RANK (Origin), ETWATWA EAST LASVEGAS TAXI RANK (Destination) -GPEMMBTA0158(1000P61001JI00051307)FROM DAVEYTON MAIN TAXI RANK LOAD, TURN LEFT INTO EISELEN STREET,TURN RIGHT INTO EISELEN STREET,TURN LEFT INTO KOPPIE MOTIBANG STREET DROP OFF AND LOAD,PROCEED STRAIGHT INTO LONDON CITY STREET DROP OFF AND LOAD,TURN LEFT INTO NGUNGUNYANE STREET DROP OFF AND LOD,TURN RIGHT ITO EMPILWENI STREET DROP OFF AND LOAD,PROCEED STRAIGHT INTO STATION STREET DROP OFF AND LOAD,TURN LEFT INTO EISELEN STREET DROP OFF AND LOAD,TURN LEFT INTO CHRIS HANI DRIVE DROP OFF AND LOAD, TURN RIGHT INTO MADIKIZELA ROAD DROP OFF AND LOAD,TURN RIGHT INTO GUINEA FOUL STREET DROP OFF AND LOAD,PROCEED STRAIGHT INTO MAIN STREET DROP OFF AND LOAD,TURN LEFT INTO EISELEN STREET DROP OFF AND LOAD TURN RIGHT INTO MAIN STREET DROP OFF AND LOAD,TURN LEFT INTO EISELEN STREET DROP OFF AND LOAD TURN RIGHT INTO ETWATWA EAST (LASVEGAS) TAXI RANK DROP OFF AND LOAD AND RETURN BACK SAME ROUTE TO DAVEYTON MAIN TAXI RANK.
- 7.1.1.5 BENONI STATION TAXI RANK (Origin), Polokwane Indian Centre Taxi rank (Destination) -GPEMM(BTA-LD)0137(1000P150023G10198710)BENONI STATION TAXI RANK TO POLOKWANE TAXI RANK FROM BENONI STATION TAXI RANK LOAD,TURN RIGHT INTO LUTON ROAD,TURN LEFT INTO LIVERPOOL STREET,TURN RIGHT INTO HARPUR STREET,TURN LEFT INTO BUNYAN STREET,PROCEED

STRAIGHT AND JOIN GREAT NORTH, TURN RIGHT INTO HIGH ROAD, PROCEED STRAIGHT AND JOIN R23, TURN RIGHT INTO R21, OFF RAMP INTO NI NORTH, TURN LEFT INTO R101, PROCEED STRAIGHT AND PASS NABOOMSPRUIT, POTGIETERRUS, PROCEED STRAIGHT WITH R101, PROCEED STRAIGHT INTO POLOKWANE TOWNLANDS, TURN RIGHT INTO POLOKWANE TAXI RANK DROP OFF AND LOAD AND RETURN BACK SAME ROUTE TO BENONI STATION TAXI RANK.

- 7.1.1.5 Benoni Taxi Rank (Origin), Leporogong(Lebowakgomo) (Lepelle-Nkumpi Rural) (Destination) -GPEMM(BTALD)0138B(1000XP520ALB10198777)FROM BENONI STATION TAXI RANK LOAD,ITURN LEFT INTO LUTON ROAD,TURN LEFT INTO LIVERPOOL ROAD, TURN RIGHT INTO HAPUR AVENUE,TURN LEFT INTO BUNYAN STREET,PROCEED STRAIGHT AND JOIN GREAT NORTH, TURN RIGHT INTO HIGH ROAD,TURN RIGHT INTO R21,OFF-RAMP AND TURN RIGHT INTO N1, OFF-RAMP AND TURN RIGHT INTO SETTLERS, PROCEED STRAIGHT AND PASS ROADTAN, ZEBEDIELA, GROOTHOEK, TURN RIGHT TO LEBOWA-KGOMO, HABAKUK CHIKOANE TAXI RANK DROP OFF AND LOAD AND RETURN BACK SAME ROUTE TO BENONI STATION TAXI RANK.
- 7.1.1.5 BENONI STATION TAXI RANK (Origin), Kwamhlanga (Kwamahlanga) (Destination) -GPEMM(BTALD)0101(1000P18201D610198778)FROM BENONI STATION TAXI RANK LOAD, PROCEED STRAIGHT INTO LUTON ROAD, TURN LEFT INTO LIVERPOOL ROAD, TURN RIGHT INTO HARPUR AVENUE, TURN RIGHT INTO VOORTREKKER STREET, TURN LEFT INTO RANGEVIEW ROAD, PROCEED STRAIGHT AND JOIN SNAKE ROAD, PROCEED STRAIGHT AND JOIN PRETORIA ROAD, PROCEED STRAIGHT AND JOIN R25, BAPSFONTEIN ROAD, TURN LEFT INTO R568, PROCEED STRAIGHT INTO EKANGALA DROP OFF ALONG THE ROUTE, PROCEED STRAIGHT INTO KWAMHLANGA DROP OFF ALONG THE ROUTE, PROCEED STRAIGHT AND TURN RIGHT INTO KWA MHLANGA TAXI RANK DROP OFF AND LOAD AND RETURN BACK SAME ROUTE TO BENONI STATION TAXI RANK.
- 7.1.1.5 Daveyton Central (Daveyton Central) (Origin), Umtata Main Rank (Destination) -GPEMM(BTALD)0120(1000P830014B10198779)FROM DAVEYTON CBD TAXI RANK LOAD, TURN RIGHT INTO EISELEN STREET, PROCEED STRAIGHT INTO HEALD STREET, TURN RIGHT INTO KINGSWAY ROAD, TURN LEFT INTO PAUL KRUGER ROAD R51, TURN RIGHT INTO N12, TURN LEFT INTO N1, TURN RIGHT INTO 12, PROCEED STRAIGHT AND PASS THE FOLLOWING TOWNS SASOL, KROONSTAD, VENTERSBURG, WYNBURG, BLOEMFONTEIN, RIEDERSBURG, SMITHFIELD, ROUXVILLE, PROCEED STRAIGHT INTO ALIWAL NORTH, DROP OFF, PROCEED STRAIGHT INTO JAMESTOWN DROP OFF, PROCEED STRAIGHT INTO DODRECHT DROP OFF, PROCEED STRAIGHT INTO INDWE DROP OFF, PROCEED STRAIGHT INTO ELLIOT DROP OFF, PROCEED STRAIGHT INTO CALA DROP OFF, PROCEED STRAIGHT INTO ENGCOBO, DROP OFF, PROCEED STRAIGHT INTO UMTATA EAGLES TEMPORARY ALLOCATED TAXI RANK, DROP OFF AND LOD AND RETURN BACK SAME ROUTE TO DAVEYTON CBD TAXI RANK.
- 7.1.1.5 Daveyton Central (Daveyton Central) (Origin), Umtata Main Rank (Destination) -GPEMM(BTALD)0120A1(1000P830014B10198780)FROM DAVEYTON CBD TAXI RANK LOAD, TURN RIGHT INTO EISELEN STREET, PROCEED STRAIGHT INTO HEADLD STREET, TURN RIGHT INTO KINGSWAY ROAD, TURN LEFT INTO PAUL KRUGER ROAD R51, TURN RIGHT INTO N12, PROCEED STRAIGHT AND PASS HEIDELBURG, VILLIERS, WARDEN , HARRY SMITH, ESCOURT, MOOI RIVER , HOWICK, OFF RAMP INTO R99, TURN RIGHT INTO PIETERMARITZBURG, PROCEED STRAIGHT AMND PASS THE FOLLWING TOWNS RICHMOND, IXOPO, DROP OFF, PROCEED STRAIGHT AINOT UM, ZIMKHULU TAXI RANK DROP OFF, PROCEED STRAIGHT INTO KOKSTAD, DROP OFF, PROCEED STRAIGHT INTO MOUNT AYLIFF, DROP OFF, PROCEED STRAIGHT INTO MOUNT FRERE, DROP OFF, PROCEED STRAIGHT INTO QUMBU DROP OFF, PROCEED STRAIGHT INTO TSOLO DROP OFF, PROCEED STRAIGHT AND TURN RIGHT INTO MADEIRA STREET INTO EAGLES STREET TEMPORARY ALLOCATED TAXI RANK AND RETUIRN BACK SAME ROUTE TO DAVEYTTON CBD TAXI RANK.
- 7.1.1.5 Daveyton Central (Daveyton Central) (Origin), Bushbuckridge (Bushbuckridge Rural) (Destination) -GPEMM(BTALD)0144(1000P8820AMP10198781)FROM DAVEYTON CBD TAXI RANK LOAD ,TURN RIGHT INTO EISELEN STREET,PROCEED STRAIGHT AND JOIN HEALD STREET, TURN RIGHT INTO KINGSWAY STREET, TURN LEFT INTO PAUL KRUGER ROAD R51, TURN LEFT INTO N12 WITBANK, PROCEED STRAIGHT AND JOIN N4,TURN LEFT INTO R40 WHITE RIVER,DROP OFF ALONG THE ROUTE,PROCEED STRAIGHT WITH R40 TO HAZYVIEW DROP OFF,PROCEED STRAIGHT INTO PAULIAN DRO OFF,PROCEED STRAIGHT WITH R40 TO BUSHBUCKRIDGE TAXI RANK DROP OFF AND LOAD AND RETURN BACK SAME ROUTE TO DAVEYTON CBD TAXI RANK.
- 7.1.1.5 BENONI STATION TAXI RANK (Origin), Jane Furse Taxi rank(Ngwaritsi) (Destination) -GPEMM(BTALD)0143(1000P15000ZM10198782)FROM BENONI STATION RAXI RANK LOAD TURN LEFT INOT LUTON ROAD TURN RIGHT INTO LIVERPOOL ROAD TURN LEFT IOHARPUR STREET TURN RIGHT INO VOORTREEKEER TURN LEFT IO SNAKE ROAD PROCEED STRAIGHT ADNJOIN PRETORIA ROAD PROCEED STRAIGHT INO BAPSFONTEIN R25 PROCEED STRAIGHT INTO BRONKHORSTSPRUIT PROCEES INO DENNILTON PROCEED STRAIGHT INO GROBLESDAL PROCEED INTO STRAIGHT INO MOTETEMA PROCEED STRAIGHT INO TEFELKOP PROCEED STRAIGHT INTO MOSTERLOOS PROCEED STRAIGHT INO VLEISBOOM

(MALAITA) PROCEED STRAIGHT INO NEBO PROCEED STRAIGHT INO GLENCOWIE PROCEED STRAIGHT INTO JANE FURSE TAXI RANK DROP OFF AND LOAD AND RETURN BACK SME ROUTE TO BENONI STATION TAXI RANK. KRUGER ROAD R51 TURN LEFT INTO N12 WITBANK PROCEED STRAIGHT AND JOIN N4 TURN LEFT INTO R40 WHIT RIVER DROP OFF ALONG THE ROUTE PROCEED STRAIGHT WITH R40 TO HAZYVIEW DROP OFF PROCEED STRAIGHT INO PAULIAN DROP OFF PROCEED STRAIGHT WITH R40 TO RETURN BACK SAME ROUTE TO DAVEYTON CBD TAXI RANK.

- 7.1.1.5 Daveyton Central (Daveyton Central) (Origin), Burgersfort Taxi Rank (Destination) -GPEMM(BTALD)0147(1000P85000ZA10198850)FROM DAVEYTON CBD TAXI RANK LOAD ,TURN RIGHT INTO EISELEN STREET,PROCEED STRAIGHT AND JOIN HEALD STREET, TURN RIGHT INTO KINGSWAY STREET, TURN LEFT INTO PAUL KRUGER ROAD R51, TURN LEFT INTO N12 WITBANK, PROCEED STRAIGHT AND JOIN N4,PROCEED STRAIGHT AND PASS TOLL GATE,TURN LEFT INTO VAN DYKSDRIFT,TURN RIGHT INTO HOSPITAL ROAD,PROCEED STRAIGHT INTO CHURCH STREET,TURN RIGHT INTO COWAN NTULI STREET,TURN LEFT INTO MEYER STREET,PROCEED STRAIGHT INTO R555,PROCEED STRAIGHT AND PASS STEELPOORT, TURN RIGHT INTO R555,TURN LEFT INTO BURGESFORT TAXI RANK DROP OFF AND LOAD AND RETURN BACK SAME ROUTE TO DAVEYTON CBD TAXI RANK.
- 7.1.1.5 DUNSWART STATION TAXI RANK (Origin), Dennilton (Greater Groblersdal Rural) (Destination) -GPEMM(BTALD)0145(1001JS5200UX10198863)FROM DUNSWART STATION TAXI RANK LOAD, TURN LEFT INTO COMMISIONER STREET,TURN RIGHT INTO MAIN REEF,PROCEED STRAIGHT INTO PRINCESS, PROCEED STRAIGHT AND JOIN NEW MODDER ROAD,TURN LEFT INTO SNAKE ROAD,INTO PRETORIA ROAD, PROCEED STRAIGHT INTO R25 (BAPSFONTEIN),PROCEED STRAIGHT AND PASS BRONKHORSTPRUIT,PROCEED STRAIGHT AND PASS VERENA DROP OFF ALONG THE ROUTE,PROCEED STRAIGHT INTO DENNILTON, TURN RIGHT INTO DENNILTON TAXI RANK DROP OFF AND LOAD AND RETURN SAME ROUTE TO DUNSWART STATION AXI RANK.

1) AOGPGP0125394 2) M.N.V PHARAMELA 7507135747084		3) 25600 BARCELONA EXT 25, DAVEYTON, BENON	I,
4		1520 Benoni Taxi Association	
<ol><li>not available</li></ol>	New OL	5) 1 x 15 (Seating)	
6)		Gazette Number: EKU - New App 31 (10 Sep 2018)	

7.1.) Proposed List of Routes

- 7.1.1.) Minibus taxi-type service
- 7.1.1.1. DUNSWART STATION TAXI RANK (Origin), SIYABUSWA TAXI RANK (Destination) -GPEMM(BTALD)0166(1001JS10024O10198864)FROM DUNSWART STATION TAXI RANK LOAD, TURN LEFT COMMISSIONER STREET, TURN RIGHT INTO MAIN REEF ROAD PROCEED STRAIGHT AND JOIN PRINCESS AVENUE, PROCEED STRAIGHT AND JOIN NEW MODDER ROAD,TURN LEFT INTO SNAKE ROAD,PROCEED STRAIGHT AND JOIN PRETORIA ROAD, PROCEED STRAIGHT AND JOIN BAPSFONTAIN R25, TURN LEFT INTO EKANDUSTRIA R568,PROCEED STRAIGHT AND PASS KWA-MHLANGA, PROCEED STRAIGHT AND PASS VAALBANK TURN RIGHT INTO MAPHOHLA INTO SIYABUSWA TAXI RANK DROP OFF AND LOAD AND RETURN BACK SAME ROUTE TO DUNSWART STATION TAXI RANK.
- 7.1.1.2. BENONI STATION TAXI RANK (Origin), Groblersdal (Groblersdal) (Destination) -GPEMM(BTALD)0169(1000P15201NM10198865)FROM BENONI STATION TAXI RANK LOAD, TURN LEFT INTO LUTON ROAD, TURN LEFT INTO LIVERPOOL ROAD, TURN RIGHT INTO HARPUR AVENUE, TURN RIGHT INTO VOORTREKKER STREET, TURN LEFT INTO R23, PROCEED STRAIGHT AND JOIN SNAKE ROAD, PROCEED STRAIGHT AND JOIN PRETORIA ROAD R25 (BAPSFONTEIN), PROCEED STRAIGHT AND PASS BRONKHORSPRUIT, PAS VERENA, PROCEED STRAIGHT AND PASS DENNILTON .TURNRIGHTITNO R25, PROCEED STRAIGHT AND JOIN VAN RIEBEECK STREET, TURN RIGHT INTO VOORTREKKER STREET, TURN LEFT INTO KLIP STREET INTO GROBLERSDAL TAXI RANK DROP OFF AND LOAD AND RETURN BACK SAME ROUTE TO BENONI STATION TAXI RANK.
- 7.1.1.3. DAVEYTON CENTRAL TAXI RANK (Origin), Ermelo (Ermelo) (Destination) -GPEMM(BTALD)0140(1001JU82026010198869)FROM DAVEYTON CBD TAXI RANK LOAD, TURN RIGHT INTO EISELEN STREET, PROCEED STRAIGHT AND JOIN HEALD STREET, TURN RIGHT KINGSWAY ROAD, TURN LEFT INTO PAUL KRUGER ROAD R51, TURN LEFT INTO FOURTH STREET, TURN LEFT INTO ERMELO ROAD R29 , PROCEED STRAIGHT AND PASS BETHAL N17 , PROCEED STRAIGHT AND TURN RIGHT INTO ERMELO TAXI RANK DROP OFF AND LOAD AND RETURN BACK SAME ROUTE TO DAVEYTON CBD TAXI RANK.
- 7.1.1.4. DAVEYTON MAIN TAXI RANK (Origin), Graskop (Graskop) (Destination) -GPEMM(BTALD)0159(1001K08200XO10225148)FROM DAVEYTON TAXI RANK TO MATIBIDI TAXI RANK.

FORWARD JOURNEY:

FROM DAVEYTON MAIN TAXI RANK, DAVEYTON, DISTRICT BENONI IN EKURHULENI METROPOLITAN MUNICIPALITY AT GAUTENG PROVINCE, PROCEED TO HEALD STREET, TURN LEFT INTO KINGSWAY AND CONTINUE WITH KINGSWAY TO THE R22 ON-RAMP. PROCEED ALONG THE R22 TO WITBANK WHERE THE R22 BECOMES THE N4. CONTINUE ON THE N4 VIA MIDDLEBURG TO BELFAST. AT BELFAST TURN ONTO THE R540 TO LYDENBURG AT LYDENBURG TURN ONTO THE R36 AND TRAVEL VIA OHRIGSTAD TO MOGABA WHERETHE VEHILCE WILL TURN ONTO R532 AND TRAVEL TO 96 MATIBIDI LOCATION, SITUATED ON ELANDSFONTEIN 435, DISTRUCT PLIGRIMS REST IN MPUMALANGA PROVINCE.

**RETURN JOURNEY:** 

FROM 96 MATIBIDI LOCATION, SITUATED ON ELANDSFONTEIN 435 DISTRICT PILGRIMS REST, THE VEHICLE WILL TRAVEL ALONG R532 TO MOGABA AND THEN TURN ONTO THE R36 AND TRAVEL VIA OHRIGSTAD TO LYDENBURG AT LYDENBURG THE VEHICLE WILL TURN ONTO THE R540 AND TRAVEL TO BELFAST AT BELFAST CONTINUE ON THE N4 VIA MIDDLEBURG PROCEED ALONG N4 TO WITBANK WHERE THE N4 BECOMES THE R22 TAKE THE R22 OFF-RAMP AND TRAVEL TO KINGSWAY AND CONTINUE WITH KINGSWAY TURNING RIGHT INTO HEALD STREET AND PROCEED TO DAVEYTON MAIN TAXI RANK, DAVEYTON DISTRICT BENONI AT EKURHULENI METROPOLITAN MUNICIPALITY IN GAUTENG PROVINCE.

- 7.1.1.5. Daveyton Central (Daveyton Central) (Origin), Burgersfort Taxi Rank (Destination) -GPEMM(BTALD)0147(1000P85000ZA10198850)FROM DAVEYTON CBD TAXI RANK LOAD ,TURN RIGHT INTO EISELEN STREET,PROCEED STRAIGHT AND JOIN HEALD STREET, TURN RIGHT INTO KINGSWAY STREET, TURN LEFT INTO PAUL KRUGER ROAD R51, TURN LEFT INTO N12 WITBANK, PROCEED STRAIGHT AND JOIN N4,PROCEED STRAIGHT AND PASS TOLL GATE,TURN LEFT INTO VAN DYKSDRIFT,TURN RIGHT INTO HOSPITAL ROAD,PROCEED STRAIGHT INTO CHURCH STREET,TURN RIGHT INTO COWAN NTULI STREET,TURN LEFT INTO MEYER STREET,PROCEED STRAIGHT INTO R555,PROCEED STRAIGHT AND PASS STEELPOORT, TURN RIGHT INTO R555,TURN LEFT INTO BURGESFORT TAXI RANK DROP OFF AND LOAD AND RETURN BACK SAME ROUTE TO DAVEYTON CBD TAXI RANK.
- 7.1.1.6. BENONI STATION TAXI RANK (Origin), Piet Retief (Piet Retief) (Destination) -GPEMM(BTALD)0141(1000P18201I410198861)FROM BENONI STATION TAXI RANK LOAD, TURN LEFT INTO LUTON ROAD, TURN RIGHT INTO LIVERPOOL ROAD, TURN LEFT INTO LANCASTER ROAD,TURN LEFT INTO R23,TURN RIGHT INTO MAIN REEF ROAD, TURN RIGHT INTO R51,TURN LEFT INTO FOURTH STREET,TURN LEFT INTO R29,ERMELO ROAD,PROCEED STRAIGHT AND PASS BETHAL N17,PROCEED STRAIGHT INTO ERMELLO R29,PROCEED STRAIGHT AND TURN RIGHT INTO PIET RETIEF ,TURN RIGHT INTO VOORTREKKER STREET INTO PIET RETIEF TAXI RANK DROP OFF AND LOAD AND RETURN BACK SAME ROUTE TO BENONI STATION TAXI RANK.
- 7.1.1.7. DUNSWART STATION TAXI RANK (Origin), Dennilton (Greater Groblersdal Rural) (Destination) -GPEMM(BTALD)0145(1001JS5200UX10198863)FROM DUNSWART STATION TAXI RANK LOAD, TURN LEFT INTO COMMISIONER STREET,TURN RIGHT INTO MAIN REEF,PROCEED STRAIGHT INTO PRINCESS, PROCEED STRAIGHT AND JOIN NEW MODDER ROAD,TURN LEFT INTO SNAKE ROAD,INTO PRETORIA ROAD, PROCEED STRAIGHT INTO R25 (BAPSFONTEIN),PROCEED STRAIGHT AND PASS BRONKHORSTPRUIT,PROCEED STRAIGHT AND PASS VERENA DROP OFF ALONG THE ROUTE,PROCEED STRAIGHT INTO DENNILTON, TURN RIGHT INTO DENNILTON TAXI RANK DROP OFF AND LOAD AND RETURN SAME ROUTE TO DUNSWART STATION AXI RANK.
- 7.1.1.8. Daveyton Central (Daveyton Central) (Origin), Bushbuckridge (Bushbuckridge Rural) (Destination) -GPEMM(BTALD)0144(1000P8820AMP10198781)FROM DAVEYTON CBD TAXI RANK LOAD ,TURN RIGHT INTO EISELEN STREET,PROCEED STRAIGHT AND JOIN HEALD STREET, TURN RIGHT INTO KINGSWAY STREET, TURN LEFT INTO PAUL KRUGER ROAD R51, TURN LEFT INTO N12 WITBANK, PROCEED STRAIGHT AND JOIN N4,TURN LEFT INTO R40 WHITE RIVER,DROP OFF ALONG THE ROUTE,PROCEED STRAIGHT WITH R40 TO HAZYVIEW DROP OFF,PROCEED STRAIGHT INTO PAULIAN DRO OFF,PROCEED STRAIGHT WITH R40 TO BUSHBUCKRIDGE TAXI RANK DROP OFF AND LOAD AND RETURN BACK SAME ROUTE TO DAVEYTON CBD TAXI RANK.
- 7.1.1.9. BENONI STATION TAXI RANK (Origin), Jane Furse Taxi rank(Ngwaritsi) (Destination) -GPEMM(BTALD)0143(1000P15000ZM10198782)FROM BENONI STATION RAXI RANK LOAD TURN LEFT INOT LUTON ROAD TURN RIGHT INTO LIVERPOOL ROAD TURN LEFT IOHARPUR STREET TURN RIGHT INO VOORTREEKEER TURN LEFT IO SNAKE ROAD PROCEED STRAIGHT ADNJOIN PRETORIA ROAD PROCEED STRAIGHT INO BAPSFONTEIN R25 PROCEED STRAIGHT INTO BRONKHORSTSPRUIT PROCEES INO DENNILTON PROCEED STRAIGHT INO GROBLESDAL PROCEED INTO STRAIGHT INO MOTETEMA PROCEED STRAIGHT INO TEFELKOP PROCEED STRAIGHT INTO MOSTERLOOS PROCEED STRAIGHT INO VLEISBOOM

(MALAITA) PROCEED STRAIGHT INO NEBO PROCEED STRAIGHT INO GLENCOWIE PROCEED STRAIGHT INTO JANE FURSE TAXI RANK DROP OFF AND LOAD AND RETURN BACK SME ROUTE TO BENONI STATION TAXI RANK. KRUGER ROAD R51 TURN LEFT INTO N12 WITBANK PROCEED STRAIGHT AND JOIN N4 TURN LEFT INTO R40 WHIT RIVER DROP OFF ALONG THE ROUTE PROCEED STRAIGHT WITH R40 TO HAZYVIEW DROP OFF PROCEED STRAIGHT INO PAULIAN DROP OFF PROCEED STRAIGHT WITH R40 TO RETURN BACK SAME ROUTE TO DAVEYTON CBD TAXI RANK.

- 7.1.1.1 Daveyton Central (Daveyton Central) (Origin), Umtata Main Rank (Destination) -GPEMM(BTALD)0120(1000P830014B10198779)FROM DAVEYTON CBD TAXI RANK LOAD, TURN RIGHT INTO EISELEN STREET, PROCEED STRAIGHT INTO HEALD STREET, TURN RIGHT INTO KINGSWAY ROAD, TURN LEFT INTO PAUL KRUGER ROAD R51, TURN RIGHT INTO N12, TURN LEFT INTO N1, TURN RIGHT INTO 12, PROCEED STRAIGHT AND PASS THE FOLLOWING TOWNS SASOL, KROONSTAD, VENTERSBURG, WYNBURG, BLOEMFONTEIN, RIEDERSBURG, SMITHFIELD, ROUXVILLE, PROCEED STRAIGHT INTO ALIWAL NORTH, DROP OFF, PROCEED STRAIGHT INTO JAMESTOWN DROP OFF, PROCEED STRAIGHT INTO DODRECHT DROP OFF, PROCEED STRAIGHT INTO INDWE DROP OFF, PROCEED STRAIGHT INTO ELLIOT DROP OFF, PROCEED STRAIGHT INTO CALA DROP OFF, PROCEED STRAIGHT INTO ENGCOBO, DROP OFF, PROCEED STRAIGHT INTO UMTATA EAGLES TEMPORARY ALLOCATED TAXI RANK, DROP OFF AND LOD AND RETURN BACK SAME ROUTE TO DAVEYTON CBD TAXI RANK.
- 7.1.1.1 Daveyton Central (Daveyton Central) (Origin), Umtata Main Rank (Destination) -GPEMM(BTALD)0120A1(1000P830014B10198780)FROM DAVEYTON CBD TAXI RANK LOAD, TURN RIGHT INTO EISELEN STREET, PROCEED STRAIGHT INTO HEADLD STREET, TURN RIGHT INTO KINGSWAY ROAD, TURN LEFT INTO PAUL KRUGER ROAD R51, TURN RIGHT INTO N12, PROCEED STRAIGHT AND PASS HEIDELBURG, VILLIERS, WARDEN, HARRY SMITH, ESCOURT, MOOI RIVER, HOWICK, OFF RAMP INTO R99, TURN RIGHT INTO PIETERMARITZBURG, PROCEED STRAIGHT AMND PASS THE FOLLWING TOWNS RICHMOND, IXOPO, DROP OFF, PROCEED STRAIGHT AINOT UM, ZIMKHULU TAXI RANK DROP OFF, PROCEED STRAIGHT INTO KOKSTAD, DROP OFF, PROCEED STRAIGHT INTO MOUNT AYLIFF, DROP OFF, PROCEED STRAIGHT INTO MOUNT FRERE, DROP OFF, PROCEED STRAIGHT INTO QUMBU DROP OFF, PROCEED STRAIGHT INTO TSOLO DROP OFF, PROCEED STRAIGHT AND TURN RIGHT INTO MADEIRA STREET INTO EAGLES STREET TEMPORARY ALLOCATED TAXI RANK AND RETUIRN BACK SAME ROUTE TO DAVEYTTON CBD TAXI RANK.
- 7.1.1.1 Benoni Taxi Rank (Origin), Leporogong(Lebowakgomo) (Lepelle-Nkumpi Rural) (Destination) -GPEMM(BTALD)0138B(1000XP520ALB10198777)FROM BENONI STATION TAXI RANK LOAD,ITURN LEFT INTO LUTON ROAD,TURN LEFT INTO LIVERPOOL ROAD, TURN RIGHT INTO HAPUR AVENUE,TURN LEFT INTO BUNYAN STREET,PROCEED STRAIGHT AND JOIN GREAT NORTH, TURN RIGHT INTO HIGH ROAD,TURN RIGHT INTO R21,OFF-RAMP AND TURN RIGHT INTO N1, OFF-RAMP AND TURN RIGHT INTO SETTLERS, PROCEED STRAIGHT AND PASS ROADTAN, ZEBEDIELA, GROOTHOEK, TURN RIGHT TO LEBOWA-KGOMO, HABAKUK CHIKOANE TAXI RANK DROP OFF AND LOAD AND RETURN BACK SAME ROUTE TO BENONI STATION TAXI RANK.
- 7.1.1.1 BENONI STATION TAXI RANK (Origin), Kwamhlanga (Kwamahlanga) (Destination) -GPEMM(BTALD)0101(1000P18201D610198778)FROM BENONI STATION TAXI RANK LOAD,PROCEED STRAIGHT INTO LUTON ROAD,TURN LEFT INTO LIVERPOOL ROAD,TURN RIGHT INTO HARPUR AVENUE,TURN RIGHT INTO VOORTREKKER STREET,TURN LEFT INTO RANGEVIEW ROAD,PROCEED STRAIGHT AND JOIN SNAKE ROAD,PROCEED STRAIGHT AND JOIN PRETORIA ROAD,PROCEED STRAIGHT AND JOIN R25,BAPSFONTEIN ROAD,TURN LEFT INTO R568,PROCEED STRAIGHT INTO EKANGALA DROP OFF ALONG THE ROUTE,PROCEED STRAIGHT INTO KWAMHLANGA DROP OFF ALONG THE ROUTE, PROCEED STRAIGHT AND TURN RIGHT INTO KWA MHLANGA TAXI RANK DROP OFF AND LOAD AND RETURN BACK SAME ROUTE TO BENONI STATION TAXI RANK.
- 7.1.1.1 BENONI STATION TAXI RANK (Origin), Polokwane Indian Centre Taxi rank (Destination) -GPEMM(BTA-LD)0137(1000P150023G10198710)BENONI STATION TAXI RANK TO POLOKWANE TAXI RANK FROM BENONI STATION TAXI RANK LOAD,TURN RIGHT INTO LUTON ROAD,TURN LEFT INTO LIVERPOOL STREET,TURN RIGHT INTO HARPUR STREET,TURN LEFT INTO BUNYAN STREET,PROCEED STRAIGHT AND JOIN GREAT NORTH,TURN RIGHT INTO HIGH ROAD,PROCEED STRAIGHT AND JOIN R23,TURN RIGHT INTO R21,OFF RAMP INTO NI NORTH,TURN LEFT INTO R101,PROCEED STRAIGHT AND PASS NABOOMSPRUIT,POTGIETERRUS,PROCEED STRAIGHT WITH R101, PROCEED STRAIGHT INTO POLOKWANE TOWNLANDS,TURN RIGHT INTO POLOKWANE TAXI RANK DROP OFF AND LOAD AND RETURN BACK SAME ROUTE TO BENONI STATION TAXI RANK.
- 7.1.1.1 BARCELONA TAXI RANK (Origin), RYNFIELD TEMPORARY ALLOCATED TAXI RANK (Destination) -GPEMMBTA0155(1000PD1203E900051305)FROM BARCELONA TAXI RANK LOAD,PROCEED STRAIGHT INTO MORGAN MTEBATEBA ROAD,PROCEED STRAIGHT INTO DURANT ROAD, PROCEED STRAIGHT INTO SPRINGS ROAD DROP OFF AND LOAD,TURN LEFT INTO PRETORIA ROAD DROP OFF AND LOAD,PROCEED STRAIGHT INTO HASSIE PARK IN RYNFIELD DROP OFF AND LOAD AND RETURN BACK SAME ROUTE TO BARCELONA TAXI RANK.

- 7.1.1.1 DAVEYTON MAIN TAXI RANK (Origin), PRETORIA LONG DISTANCE TAX RANK (Destination) -GPEMMBTA0156(1000P81001FJ10051306)FROM DAVEYTON TAXI RANK LOAD,PROCEED STRAIGHT INTO EISELEN STREET,TURN LEFT INTO TURTON STREET,PROCEED STRAIGHT INTO LURRIE ROAD,TURN RIGHT INTO KERK STREET,TURN LEFT INTO GELDENHUIS STREET R32,PROCEED STRAIGHT INTO BIRCH ROAD,PROCEED STRAIGHT AND JOIN ELMA ROAD,PROCEED STRAIGHT AND JOIN THIRD STREET,TURN RIGHT INTO R23,TURN RIGHT INTO R21,PROCEED STRAIGHT INTO MANDELA DRIVE,TURN LEFT INTO BOSMAN STREET,PROCEED STRAIGHT INTO PRETORIA LONG DISTANCE TAXI RANK DROP OFF AND LOAD,AND RETURN BACK SAME ROUTE TO DAVEYTON TAXI RANK.
- 7.1.1.1 DAVEYTON CENTRAL TAXI RANK (Origin), ETWATWA EAST LASVEGAS TAXI RANK (Destination) -GPEMMBTA0158(1000P61001JI00051307)FROM DAVEYTON MAIN TAXI RANK LOAD, TURN LEFT INTO EISELEN STREET,TURN RIGHT INTO EISELEN STREET,TURN LEFT INTO KOPPIE MOTIBANG STREET DROP OFF AND LOAD,PROCEED STRAIGHT INTO LONDON CITY STREET DROP OFF AND LOAD,TURN LEFT INTO NGUNGUNYANE STREET DROP OFF AND LOD,TURN RIGHT ITO EMPILWENI STREET DROP OFF AND LOAD,PROCEED STRAIGHT INTO STATION STREET DROP OFF AND LOAD,TURN LEFT INTO BROP OFF AND LOAD,TURN LEFT INTO CHRIS HANI DRIVE DROP OFF AND LOAD, TURN RIGHT INTO MADIKIZELA ROAD DROP OFF AND LOAD,TURN RIGHT INTO GUINEA FOUL STREET DROP OFF AND LOAD,PROCEED STRAIGHT INTO MAIN STREET DROP OFF AND LOAD,TURN LEFT INTO MADIKIZELA ROAD DROP OFF AND LOAD,TURN RIGHT INTO GUINEA FOUL STREET DROP OFF AND LOAD,PROCEED STRAIGHT INTO MAIN STREET DROP OFF AND LOAD,TURN LEFT INTO EISELEN STREET DROP OFF AND LOAD TURN RIGHT INTO ETWATWA EAST (LASVEGAS) TAXI RANK DROP OFF AND LOAD AND RETURN BACK SAME ROUTE TO DAVEYTON MAIN TAXI RANK.
- 7.1.1.1 BARCELONA TAXI RANK (Origin), DUNSWART STATION TAXI RANK (Destination) -GPEMMBTA0111(1000P81000J100050971)FROM BARCELONA TAXI RANK LOAD, PROCEED STRAIGHT INTO ETWATWA WEST TAXI RANK LOAD,PROCEED STRAIGHT INTO KOPIE MOTEBANG AVENUE,TURN RIGHT INTO HOLLFONTEIN ROAD,TURN RIGHT INTO N12,OFF RAMP INTO ATLAS ROAD, TURN RIGHT INTO COMMISIONER STREET,PROCEED STRAIGHT INTO DUNSWARD STATION TAXI RANK DROP OFF AND LOAD AND RETURN BACK SAME ROUTE TO BARCELONA TAXI RANK.
- 7.1.1.1 DAVEYTON MAIN TAXI RANK (Origin), DUNSWART STATION TAXI RANK (Destination) -GPEMMBTA0112(1000XP1000P800050972)FROM DAVEYTON MAIN TAXI RANK LOAD,PROCEED STRAIGHT INTO EISELEN STREET,PROCEED STRAIGHT AND JOIN HEALD STREET,PROCEED STRAIGHT INTO DAVEYTON ROAD,TURN RIGHT INTO NEW MODDER ROAD,PROCEED STRAIGHT AND JOIN AMPHILL AVENUE,PROCEED STRAIGHT AND JOIN MAIN REEF ROAD,TURN LEFT INTO COMMISSIONER STREET,TURN RIGHT INTO DUNSWART TAXI RANK DROP OFF AND LOAD AND RETURN BACK SAME ROUTE TO DAVEYTON MAIN TAXI RANK.
- 7.1.1.2 BENONI MARKET TAXI RANK (Origin), MAMKELI STREET TEMPORARY ALLOCATED TAXI RANK (WATTVILLE) (Destination) - GPEMMBTA0115(1000XP1000P100050973)FROM BENONI MARKET TAXI RANK LOAD,TURN RIGHT INTO LURTON ROAD,TURN LEFT INTO BIRMINGHAM ROAD, TURN RIGHT INTO READING ROAD,PROCEED STRAIGHT AND JOIN MABUYA STREET DROP OFF AND LOAD,TURN LEFT INTO DUBE STREET DROP OFF AND LOAD,PROCEED STRAIGHT AND TURN RIGHT INTO XABA STREET DROP OFF AND LOAD,PROCEED STRAIGHT INTO MAMKELI STREET DROP OFF AND LOAD AND RETURN BACK SAME ROUTE TO BENONI MARKET TAXI RANK.
- 7.1.1.2 BENONI STATION TAXI RANK (Origin), DAVEYTON MAIN TAXI RANK (Destination) -GPEMMBTA0113(1000XP1001FJ10050974)FROM BENONI STATION TAXI RANK LOAD, TURN LEFT INTO LIVERPOOL ROAD, TURN RIGHT INTO HARPER AVENUE, TURN RIGHT INTO VOORTREKKER STREET, TURN LEFT INTO SNAKE ROAD, TURN RIGHT INTO MAIN REEF ROAD, TURN LEFT INTO DAVEYTON ROAD, PROCEED STRAIGHT AND JOIN HEALD STREET, PROCEED STRAIGHT INTO PHASWANE STREET DROP OFF AND LOAD, PROCEED STRAIGHT INTO NGOMANE STREET DROP OFF AND LOAD, PROCEED STRAIGHT INTO NGOMANE STREET DROP OFF AND LOAD, PROCEED STRAIGHT INTO MOCKE STREET DROP OFF AND LOAD, PROCEED STRAIGHT INTO SHOKO STREET DROP OFF AND LOAD, PROCEED STRAIGHT INTO MOCKE STREET DROP OFF AND LOAD, PROCEED STRAIGHT INTO RAMZA STREET DROP OFF AND LOAD, PROCEED STRAIGHT INTO SHOKO STREET DROP OFF AND LOAD, PROCEED STRAIGHT INTO ISIGALO STREET DROP OFF AND LOAD, PROCEED STRAIGHT INTO RAMZA STREET DROP OFF AND LOAD, PROCEED STRAIGHT INTO GUMEDE STREET DROP OFF AND LOAD, PROCEED STRAIGHT INTO TURTON STREET DROP OFF AND LOAD, PROCEED STRAIGHT INTO MOLOKO STREET DROP OFF AND LOAD, PROCEED STRAIGHT INTO GUMEDE STREET DROP OFF AND LOAD, PROCEED STRAIGHT INTO TURTON STREET DROP OFF AND LOAD, PROCEED STRAIGHT INTO MOLOKO STREET DROP OFF AND LOAD, PROCEED STRAIGHT INTO BUNCED STRAIGHT INTO MOLOKO STREET DROP OFF AND LOAD, PROCEED STRAIGHT INTO BUNCED STRAIGHT INTO MOLOKO STREET DROP OFF AND LOAD, PROCEED STRAIGHT INTO INAMA STREET, TURN LEFT INTO SEYISO STREET, TURN RIGHT INTO MOLOKO STREET , TURN RIGHT INTO FISELEN STREET, PROCEED STRAIGHT INTO DAVEYTON MAIN TAXI RANK DROP OFF AND LOAD AND RETURN BACK SAME ROUTE TO BENONI STATION TAXI RANK.
- 7.1.1.2 BENONI STATION TAXI RANK (Origin), PRETORIA BOSMAN STATION TAXI RANK (Destination) -GPEMMBTA0114(1000P71000L810050975)FROM BENONI STATION TAXI RANK LOAD,PROCEED STRAIGHT INTO LURTON ROAD, TURN LEFT INTO LIVERPOOL STREET,TURN RIGHT INTO HARPUR AVENUE,TURN LEFT INTO BUNYAN STREET,PROCEED STRAIGHT AND JOIN GREAT NORTH ROAD,TURN RIGHT INTO HIGH ROAD,PROCEED STRAIGHT AND JOIN R25 (OLIFANTS ROAD) TURN RIGHT INTO FREEWAY R21,PROCEED STRAIGHT INTO MANDELA DRIVE ,TURN LEFT INTO BOSMAN STREET, PROCEED STRAIGHT INTO BOSMAN STATION TAXI RANK DROP OFF AND LOAD AND RETURN BACK SAME ROUTE TO BENONI TAXI RANK.

- 7.1.1.2 DAVEYTON MAIN TAXI RANK (Origin), NORTHMEAD TAXI RANK (Destination) -GPEMMBTA0131(1205LB1000P500050976)FROM DAVEYTON TAXI RANK LOAD, PROCEED STRAIGHT INTO TURTON STREET, PROCEED STRAIGHT INTO LURRIE ROAD, TURN LEFT INTO KERK STREET, TURN LEFT INTO R51, TURN RIGHT INTO PUTFONTEIN ROAD, TURN RIGHT INTO N12, OFF RAMP INTO SNAKE ROAD, TURN RIGHT INTO PRETORIA ROAD, TURN LEFT INTO ELEVENTH STREET, TURN RIGHT INTO O'LERRYMEIL STREET, PROCEED STRAIGHT INTO STOCKROSS STREET, PROCEED STRAIGHT AND JOIN HANNEKOM STREET, PROCEED STRAIGHT INTO WEBB STREET DROP OFF AND LOAD, TURN RIGHT INTO GREAT NBORTH ROAD DROP OFF AND LOAD, TURN LEFT INTO HOSPITAL ROAD DROP OFF AND LOAD, TURN LEFT INTO NORTHMEAD TAXI RANK DROP OFF AND LOAD AND RETURN BACK SAME ROUTE TO DAVEYTON TAXI RANK.
- 7.1.1.2 ETWATWA EAST LASVEGAS TAXI RANK (Origin), BENONI TRAFFIC CIRCLE CORNER OF LIVERPOOL, BIRNMINGHAM & READING STREET (Destination) - GPEMMBTA0116(1000P81000XP00050977)FROM ETWATWA EAST LASVEGAS TAXI RANK LOAD,INTO EISELEN STREET,PROCEED STRAIGHT AND TURN RIGHT INTO MADIKIZELA STREET,TURN RIGHT INTO HOLLFONTEIN PROCEED STRAIGHT AND JOIN N12, OFF RAMP INTO SNAKE ROAD TURN RIGHT INTO NEW MODDER ROAD,PROCEED STRAIGHT AND JOIN AMPHILL ROAD DROP OFF AND LOAD, TURN LEFT INTO TOM JONES STREET DROP OFF AND LOAD,TURN RIGHT INTO HAPUR AVENUE DROP OFF AND LOAD, TURN LEFT INTO LIVERPOOL ROAD,TURN RIGHT INTO LURTON ROAD DROP OFF AND LOAD,TURN LEFT INTO BIRMINGHAM ROAD DROP OFF AND LOAD,PROCEED STRAIGHT INTO TRAFFIC CIRCLE AT BIRMINGHAM,LIVERPOOL AND READING DROP OFF AND LOAD AND RETURN BACK SAME ROUTE TO ETWATWA EAST LASVEGAS TAXI RANK.
- 7.1.1.2 DAVEYTON MAIN TAXI RANK (Origin), OAKMORE STATION TAXI RANK (Destination) -GPEMMBTA0118(1000J21000J300050980)FROM DAVEYTON MAIN TAXI RANK LOAD, TURN RIGHT INTO EISELEN STREET, PROCEED STRAIGHT INTO HEALD STREET, TURN RIGHT INTO KINGSWAY ROAD, TURN RIGHT INTO R51, TURN LEFT INTO SPRINGS ROAD, PROCEED STRAIGHT AND TURN RIGHT INTO PRETORIA ROAD, TURN LEFT INTO PUTFONTEIN ROAD, TURN RIGHT INTO R23, TURN RIGHT INTO OLD PRETORIA ROAD, TURN LEFT INTO OAKMOOR STATION TAXI RANK DROP OFF AND LOAD AND RETURN BACK SAME ROUTE TO DAVEYTON MAIN TAXI RANK.
- 7.1.1.2 BENONI STATION TAXI RANK (Origin), BARCELONA TAXI RANK (Destination) -GPEMMBTA0119(1000P11000PD00050981)FROM BENONI STATION TAXI RANK LOAD, TURN LEFT INTO LURTON ROAD, TURN LEFT INTO LIVERPOOL ROAD, TURN RIGHT INTO HAPUR AVENUE, TURN LEFT INTO BUNYAN STREET, TURN RIGHT INTO N12, OFF-RAMP AND TURN LEFT INTO PUTFONTEIN ROAD DROP OFF AND LOAD, TURN LEFT INTO R51 DROP OFF AND LOAD, PROCEED STRAIGHT INTO DURANT ROAD DROP OFF AND LOAD, PROCEED STRAIGHT INTO MORGAN TEBATABA ROAD DROP OFF AND LOAD, PROCEED STRAIGHT INTO BARCELONA TAXI RANK DROP OFF AND LOAD AND RETURN BACK SAME ROUTE TO BENONI STATION TAXI RANK,
- 7.1.1.2 ACTONVILLE CIRCLE TAXI RANK (Origin), KINGSWAY TAXI RANK (Destination) -GPEMMBTA0153(1000BW1000P500051303)FROM ACTONVILLE CIRCLE TAXI RANK LOAD, PROCEED STRAIGHT INTO READING ROAD, TURN LEFT INTO LANCASTER ROAD, TURN LEFT INTO R23, TURN RTGHT INTO MAIN REEF ROAD, TURN LOEFT INTO R29, TURN LEFT INTO R51, DROP OFF AND LOAD, TURN LEFT INTO KINGSWAY TAXI RANK DROP OFF AND LOAD AND RETURN BACK SAME ROUTE TO ACTONVILLE CIRCLE TAXI RANK.
- 7.1.1.2 MAHAMBA TAXI RANK (Origin), KINGSWAY TAXI RANK (Destination) -GPEMMBTA0154(1000BX1000P500051304)FROM APEX INDUSTRIAL TEMPORARY ALLOCATED TAXI RANK LOAD, PROCEED STRAIGHT INTO APEX STREET, TURN RIGHT INTO DE TROIT ROAD, PROCEED STRAIGHT INTO APEX ROAD, TURN LEFT INTO MAIN REEF ROAD, TURN RIGHT INTO R29, TURN LEFT INTO R51 DROP OFF AND LOAD, TURN LEFT INTO KINGSWAY TAXI RANK DROP OFF AND LOAD AND RETURN BACK SAME ROUTE TO APEX INDUSTRIAL TEMPORARY ALLOCATED TAXI RANK.,
- 7.1.1.2 DAVEYTON MAIN TAXI RANK (Origin), SPRINGS STATION MAIN TAXI RANK (Destination) -GPEMMBTA0142(1000P81000OS00051301)FROM DAVEYTON STATION TAXI RANK LOAD, TURN RIGHT INTO EISELEN STREET, PROCEED STRAIGHT INTO HEALD ROAD, TURN RIGHT INTO KINGSWAY ROAD, TURN LEFT INTO R51 PAUL KRUGER ROAD, TURN LEFT INTO FOURTH AVENUE DROP OFF AND LOAD, TURN RIGHT INTO FIRST AVENUE DROP OFF AND LOAD, TURN LEFT INTO FIRST STREET DROP OFF AND LOAD, PROCEED STRAIGHT INTO SPRINGS STATION TAXI RANK DROP OFF AND LOAD AND RETURN BACK SAME ROUTE TO DAVEYTON MAIN TAXI RANK.
- 7.1.1.3 DUNSWART STATION TAXI RANK (Origin), KINGSWAY TAXI RANK (Destination) -GPEMMBTA0151(1000J31000P500051302)FROM DUNSWART STATION TAXI RANK LOAD, TURN LEFT INTO LINCOLN STREET, TURN RIGHT INTO BENLEY STREET, TURN LEFT INTO READING ROAD, TURN LEFT INTO LANCASTER STREET, TURN LEFT INTO R23, TURN RIGHT INTO MAIN REEF ROAD, TURN LEFT INTO R29, TURN LEFT INTO R51, DROP OFF AND LOAD, TURN LEFT INTO KINGSWAY TAXI RANK DROP OFF LOAD AND RETURN BACK SAME ROUTE TO DUNSWART STATION TAXI RANK.

- 7.1.1.3 DAVEYTON MAIN TAXI RANK (Origin), MAMELODI DENNEBOOM TAXI RANK (Destination) -GPEMMBTA0136(1000P81000PM10051299)FROM DAVEYTON MAIN TAXI RANK LOAD, TURN LEFT INTO EISELEN STREET, TURN LEFT INTO TURTON STREET PROCEED STRAIGHT AND JOIN LURRIE ROAD, TURN RIGHT INTO KERK STREET, TURN LEFT INTO GELDENHUIS ROAD, TURN RIGHT INTO R25 BAPSFONTEIN ROAD, TURN LEFT INTO WAPADRAND LYNWOOD ROAD, PROCEED STRAIGHT INTO SIMON VERMOOD ROAD, TURN RIGHT INTO WATLOO ROAD TURN RIGHT INTO TSAMAYA ROAD, TURN RIGHT INTO MAMELODI DENNEBOOM TAXI RANK DROP 0FF AND LOAD AND RETURN BACK SAME TO DAVEYTON MAIN TAXI RANK.
- 7.1.1.3 NORTHMEAD MALL TAXI RANK (Origin), DAVEYTON MAIN TAXI RANK (Destination) -GPEMMBTA0139(1000J41000P800051300)FROM NORTHMEAD MALL TAXI RANK LOAD. PROCEED STRAIGHT INTO SECOND STREET, TURN LEFT INTO FIFTH STREET, TURN RIGHT INTO SNAKE ROAD, TURN LEFT INTO N12, OFF-RAMP AND TURN LEFT INTO R51 PAUL KRUGER ROAD, TURN RIGHT INTO KINGSWAY ROAD, TURN LEFT INTO HEALD ROAD DROP OFF AND LOAD TURN LEFT INTO PASWANE STREET DROP OFF AND LOAD TURN LEFT INTO NGOMANE STREET DROP OFF AND LOAD, TURN RIGHT INTO SEHOKO STREET DROP OFF AND LOAD, PROCEED STRAIGHT INTO SIGALO STREET DROP OFF AND LOAD ALONG THE ROUTE, PROCEED STRAIGHT INTO TONGA STREET DROP 0FF ALONG THE ROUTE , PROCEED STRAIGHT INTO RAMZA STREET DROP OFF AND LOAD ALONG THE ROUTE, PROCEED STRAIGHT INTO DUNGENI STREET DROP OFF AND LOAD ALONG THE ROUTE, TURN RIGHT INTO GUMEDE STREETDROP OFF AND LOAD ALONG THE ROUTE, PROCEED STRAIGHT INTO TURTON STREET DROP OFF AND LOAD, PROCEED STRAIGHT INTO MOCKE STREET DROP OFF AND LOAD ALONG THE ROUTE, PROCEED STRAIGHT INTO EISELEN STREET DROP OFF AND LOAD, TURN RIGHT INTO SEYISO STREET DROP OFF AND LOAD, TURN RIGHT INTO MOLOKO STREET DROP OFF AND LOAD, TURN RIGHT INTO INAMA STREET DROP OFF AND LOAD, TURN LEFT INTO EISELEN STREET DROP OFF AND LOAD ALONG THE ROUTE, PROCEED STRAIGHT INTO DAVEYTON MAIN TAXI RANK DROP OFF AND LOAD AND RETURN BACK SAME ROUTE TO NORTHMEAD MALL TAXI RANK.
- 7.1.1.3 ETWATWA WEST TAXI RANK (Origin), BENONI TRAFFIC CIRCLE CORNER OF LIVERPOOL, BIRNMINGHAM & READING STREET (Destination) GPEMMBTA0116A2(1001JI1000XP00051289)FROM BARCELONA TAXI RANK LOAD,PROCEED STRAIGHT INTO ETWATWA WEST TAXI RANK LOAD,PROCEED STRAIGHT INTO KOPIE MOTEBANG AVENUE,TURN RIGHT INTO HOLLFONTEIN ROAD,TURN RIGHT INTO N12,OFF RAMP INTO SNAKE ROAD,TURN RIGHT INTO NEW MODDER ROAD,PROCEED STRAIGHT AND JOIN AMPHILL ROAD DROP OFF AND LOAD, TURN LEFT INTO KIMBOLTON ROAD DROP OFF AND LOAD,PROCEED STRAIGHT AND JOIN LIVERPOOL ROAD,TURN RIGHT INTO LURTON ROAD DROP OFF AND LOAD,TURN LEFT INTO BIRMINGHAM ROAD DROP OFF AND LOAD,PROCEED STRAIGHT INTO BIRMINGHAM ROAD DROP OFF AND LOAD,PROCEED STRAIGHT INTO BIRMINGHAM ROAD DROP OFF AND LOAD,PROCEED STRAIGHT INTO TRAFFIC CIRCLE AT BIRMINGHAM,LIVERPOOL AND READING STREET DROP OFF AND LOAD AND RETURN BACK SAME ROUTE TO ETWATWA WEST TAXI RANK.
- 7.1.1.3 LAS VEGAS TAXI RANK (ETWATWA) (Origin), ATLAS TAXI RANK (Destination) -GPEMMBTA0135(1000PE1205LI00051298)FROM LASVEGAS TAXI RANK(ETWATWA) LOAD, TURN LEFT INTO EISELEN STREET, TURN RIGHT INTO MADIKIZELA STREET, TURN RIGHT INTO HOLLFONTEIN ROAD, TURN RIGHT INTO N12, OFF RAMP AND TURN RIGHT INTO ATLAS ROAD DROP OFF AND LOAD, TURN RIGHT INTO FINCH ROAD, TURN LEFT INTO FINCH ROADAT ATLAS TAXI RANK DROP OFF AND LOAD AND RETURN BACK SAME ROUTE TO LASVEGAS TAXI RANK(ETWATWA).
- 7.1.1.3 LAKESIDE TAXI RANK (Lake Side Mall) (Origin), FOURWAY STOP BP GARAGE TEMPORARY ALLOCATED TAXI RANK (BAPSFONTEIN) (Destination) - GPEMMBTA0110(1000P21000P800051282)FROM BENONI LAKESIDE TAXI RANK LOAD, TURN RIGHT INTO VOORTREKKER STREET, PROCEED AND JOIN SEVENTH STREET, TURN RIGHT INTO FIFTH STREET, TURN LEFT INTO PRETORIA ROAD, PROCEED STRAIGHT INTO BAPSFONTEIN FOURWAY STOP BP GARAGE TEMPORARY ALLOCATED TAXI RANK DROP OFF AND LOAD AND RETURN BACK SAME ROUTE TO BENONI LAKESIDE TAXI RANK.
- 7.1.1.3 ETWATWA WEST TAXI RANK (Origin), BENONI TRAFFIC CIRCLE CORNER OF LIVERPOOL, BIRNMINGHAM & READING STREET (Destination) GPEMMBTA0116A1(1001JI1000XP00051288)FROM BARCELONA TAXI RANK LOAD,PROCEED STRAIGHT INTO ETWATWA WEST TAXI RANK LOAD,PROCEED STRAIGHT INTO KOPIE MOTEBANG AVENUE,TURN RIGHT INTO HOLLFONTEIN ROAD,TURN RIGHT INTO N12,OFF RAMP INTO TOM JONES,TURN RIGHT INTO HARPUR STREET DROP OFF AND LOAD,TURN LEFT INTO LIVERPOOL STREET DROP OFF AND LOAD ,TURN LEFT INTO BIRMINGHAM ROAD DROP OFF AND LOAD,PROCEED STRAIGHT INTO BIRMINGHAM ROAD DROP OFF AND LOAD,PROCEED STRAIGHT INTO AND RETURN BACK SAME ROUTE TO ETWATWA WEST TAXI RANK.
- 7.1.1.3 DAVEYTON CENTRAL TAXI RANK (Origin), FARAMEYER HOSPITAL ROAD TAXI RANK (Destination) -GPEMMBTA0108(1000P81000KP00051280)FROM DAVEYTON CENTRAL TAXI RANK LOAD, PROCEED STRAIGHT INTO TURTON STREET, PROCEED STRAIGHT AND JOIN LURRIE ROAD, TURN LEFT INTO KERK STREET, PROCEED STRAIGHT INTO KINGSWAY ROAD, TURN RIGHT INTO PUTFONTEIN, PROCEED STRAIGHT INTO N12, TURN LEFT INTO TOM JONES STREET, TURN RIGHT INTO GREAT NORTH ROAD, TURN LEFT INTO MAIN ROAD, TURN RIGHT INTO BAILEY ROAD, PROCEED STRAIGHT AND JOIN MERCURY STREET, TURN RIGHT INTO SOUTHY STREET, PROCEED STRAIGHT INTO KEI STREET, PROCEED STRAIGHT INTO HOSPITAL ROAD TURN LEFT INTO HOSPITAL TAXI RANK DROP OFF AND LOAD AND RETURN BACK SAME ROUTE TO DAVEYTON CENTRAL TAXI RANK.

- 7.1.1.3 LAKESIDE TAXI RANK (Lake Side Mall) (Origin), NORTHMEAD TAXI RANK (Destination) -GPEMMBTA0109(1000P21000J400051281)FROM BENONI LAKESIDE TAXI RANK LOAD, PROCEED STRAIGHT INTO KEMPSTON STREET, TURN RIGHT INTO VOORTREKKER STREET, PROCEED STRAIGHT AND JOIN SEVENTH STREET, TURN RIGHT INTO WEBB STREET, PROCEED STRAIGHT AND JOIN HANNEKOM STREET, TURN LEFT INTO OAK STREET, PROCEED STRAIGHT AND JOIN BENONI ROAD, TURN RIGHT INTO QUEENSBERRY STREET DROP OFF AND LOAD, TURN LEFT AND TURN RIGHT INTO HIGH ROAD, PROCEED STRAIGHT INTO GREAT NORTH ROAD DROP OFF AND LOAD, TURN RIGHT INTO BAILEY STREET DROP OFF AND LOAD, PROCEED STRAIGHT INTO STOCKROSS STREET, PROCEED STRAIGHT INTO SOUTHY STREET DROP OFF AND LOAD, PROCEED STRAIGHT INTO MAIN ROAD, PROCEED STRAIGHT INTO NORTHMEAD TAXI RANK DROP OFF AND LOAD AND RETURN BACK SAME ROUTE BACK TO BENONI LAKESIDE TAXI RANK.
- 7.1.1.3 ETWATWA EAST LASVEGAS TAXI RANK (Origin), DUNSWART STATION TAXI RANK (Destination) -GPEMMBTA0107(1001JI1000J200051278)FROM ETWATWA EAST LASVEGAS TAXI RANK LOAD,PROCEED STRAIGHT INTO EISELEN STREET,TURN RIGHT INTO MADIKIZELA STREET ,PROCEED STRAIGHT AND TURN RIGHT INTO HOLLFONTEIN ROAD,TURN RIGHT INTO N12,OFF RAMP INTO ATLAS ROAD,TURN RIGHT INTO COMMISIONER STREET,PROCEED STRAIGHT INTO DUNSWARD STATION TAXI RANK DROP OFF AND LOAD AND RETURN BACK SAME ROUTE TO THWATHWA EAST LASVEGAS TAXI RANK.
- 7.1.1.4 ETWATWA WEST TAXI RANK (Origin), DUNSWART STATION TAXI RANK (Destination) -GPEMMBTA0107A1(1001JI1000J300051279)FROM BARCELONA TAXI RANK LOAD,PROCEED STRAIGHT INTO TWATWA WEST TAXI RANK LOAD,PROCEED STRAIGHT INTO KOPIE MOTEBANG AVENUE,TURN RIGHT INTO HOLLFONTEIN ROAD,TURN RIGHT INTO N12,OFF RAMP INTO ATLAS ROAD, TURN RIGHT INTO COMMISIONER STREET,PROCEED STRAIGHT INTO DUNSWARD STATION TAXI RANK DROP OFF AND LOAD AND RETURN BACK SAME ROUTE TO TWATWA WEST TAXI RANK.
- 7.1.1.4 ETWATWA EAST LASVEGAS TAXI RANK (Origin), HOSPITAL ROAD TAXI RANK (NORTHMEAD) (Destination) -GPEMMBTA0106(1001JI1000KP00051276)FROM ETWATWA EAST LASVEGAS TAXI RANK LOAD,PROCEED STRAIGHT INTO EISELEN STREET, TURN RIGHT INTO MADIKIZELA STREET,TURN RIGHT INTO HOLLFONTEIN ROAD TURN RIGHT INTO N12,OFF RAMP INTO SNAKE ROAD ,TURN RIGHT INTO PRETORIA ROAD,TURN LEFT INTO 11TH STREET,TURN RIGHT INTO O'LLERYMEIL STREET DROP- OFF AND LOAD,PROCEED STRAIGHT INTO STOCKROS STREET,DROP OFF AND LOAD,PROCEED STRAIGHT INTO HANNEKOM STREET DROP OFF AND LOAD ALONG THE ROUTE,PROCEED STRAIGHT INTO OAKS STREET DROP OFF AND LOAD ALONG THE ROUTE,PROCEED STRAIGHT INTO GREAT NORTH ROAD DROP OFF ALONG THE ROUTE,PROCEED STRAIGHT INTO HOSPITAL ROAD DROP OFF,PROCEED STRAIGHT INTO WEBB STREET DROP OFF,PROCEED STRAIGHT INTO HOSPITAL ROAD TAXI RANK DROP OFF AND LOAD AND RETURN BACK SAME ROUTE TO ETWATWA EAST LASVEGAS TAXI RANK.
- 7.1.1.4 ETWATWA WEST TAXI RANK (Origin), HOSPITAL ROAD TAXI RANK (NORTHMEAD) (Destination) -GPEMMBTA0106A1(1001JI1000KP00051277)FROM BARCELONA TAXI RANK LOAD,PROCEED STRAIGHT INTO ETWATWA WEST TAXI RANK LOAD,PROCEED STRAIGHT INTO KOPIE MOTEBANG AVENUE,TURN RIGHT INTO HOLLFONTEIN ROAD,TURN RIGHT INTO N12,OFF RAMP INTO SNAKE ROAD,TURN RIGHT INTO PRETORIA ROAD,TURN LEFT INTO 11TH STREET,TURN RIGHT INTO O'LLERYMEIL STREET DROP- OFF AND LOAD,PROCEED STRAIGHT INTO STOCKROS STREET,DROP OFF AND LOAD,PROCEED STRAIGHT INTO HANNEKOM STREET DROP OFF AND LOAD ALONG THE ROUTE,PROCEED STRAIGHT INTO OAKS STREET DROP OFF AND LOAD ALONG THE ROUTE,PROCEED STRAIGHT INTO OAKS STREET DROP OFF AND LOAD ALONG THE ROUTE,PROCEED STRAIGHT INTO WEBB STREET DROP OFF,PROCEED STRAIGHT INTO HOSPITAL ROAD DROP OFF,PROCEED STRAIGHT INTO WEBB STREET DROP OFF,PROCEED STRAIGHT INTO HOSPITAL ROAD TAXI RANK DROP OFF AND LOAD AND RETURN BACK SAME ROUTE TO ETWATWA WEST TAXI RANK.
- 7.1.1.4 ETWATWA EAST LASVEGAS TAXI RANK (Origin), HOSPITAL ROAD TAXI RANK (FARAMEYER) (Destination) -GPEMMBTA0105(1001JI1000KP00051274)FROM ETWATWA EAST LASVEGAS TAXI RANK LOAD,PROCEED STRAIGHT EISELEN STREET,TURN RIGHT INTO MADIKIZELA STREET ,PROCEED STRAIGHT AND TURN RIGHT INTO HOLLFONTEIN ROAD,TURN RIGHT INTO N12,OFF RAMP INTO TOM JONES,TURN RIGHT INTO GREAT NORTH ROAD,TURN LEFT INTO MAIN STREET,TURN RIGHT INTO BAYLEY STREET,PROCEED STRAIGHT INTO SOUTH STREET,PROCEED STRAIGHT INTO KEI ROAD,TURN LEFT INTO HOSPITAL ROAD TAXI RANK DROP OFF AND LOAD AND RETURN BACK SAME ROUTE TO THWATHWA EAST LASVEGAS TAXI RANK.
- 7.1.1.4 BARCELONA TAXI RANK & ETWATWA WEST TAXI RANK (Origin), HOSPITAL ROAD TAXI RANK (FARAMEYER) (Destination) - GPEMMBTA0105A1(1000PD1000KP00051275)FROM BARCELONA TAXI RANK LOAD,PROCEED STRAIGHT INTO ETWATWA WEST TAXI RANK LOAD,PROCEED STRAIGHT INTO KOPIE MOTEBANG AVENUE,TURN RIGHT INTO HOLLFONTEIN ROAD,TURN RIGHT INTO N12,OFF RAMP INTO TOM JONES,TURN RIGHT INTO GREAT NORTH ROAD,TURN LEFT INTO MAIN STREET,TURN RIGHT INTO BAYLEY STREET,PROCEED STRAIGHT INTO SOUTHY STREET,PROCEED STRAIGHT INTO KEI ROAD,TURN LEFT INTO HOSPITAL ROAD TAXI RANK DROP OFF AND LOAD AND RETURN BACK SAME ROUTE TO THWATHWA EAST LASVEGAS TAXI RANK.
- 7.1.1.4 LAKESIDE TAXI RANK (Lake Side Mall) (Origin), SEYISO & EISELEN STREET TEMPORARY ALLOCATED TAXI RANK (DAVEYTON) (Destination) - GPEMMBTA0103A5(1000P21000P800051272)FROM TEMPORARY ALLOCATED TAXI RANK NEXT TO LAKESIDE MALL IN BENONI LOAD, TURN RIGHT INTO VOORTREKKER STREET, PROCEED

STRAIGHT AND JOIN 7TH STREET, TURN RIGHT INTO 5TH STREET, TURN LEFT INTO 2ND STREET DROP OFF AND LOAD, TURN RIGHT INTO ELEVENTH STREET DROP OFF AND LOAD, TURN LEFT INTO PRETORIA ROAD DROP OFF AND LOAD, TURN RIGHT INTO SPRINGS ROAD R51 DROP OFF AND LOAD, TURN RIGHT INTO CONCOURT STREET/SENTRAST STREET DROP OFF AND LOAD, TURN LEFT INTO TOTIUS STREET DROP OFF AND LOAD, TURN RIGHT AND JOIN SPRINGS ROAD DROP OFFAND LOAD, TURN RIGHT INTO KINGSWAY ROAD DROP OFF AND LOAD, TURN LEFT INTO HEALD STREET, DROP OFF AND LOAD AND PROCEED STRAIGHT INTO VARIOUS ALTERNATIVES, DROP OFF AND LOAD AND RETURN BACK TO LAKESIDE TAXI RANK.

- 7.1.1.4 SEYISO & EISELEN STREET TEMPORARY ALLOCATED TAXI RANK (DAVEYTON) (Origin), BENONI TRAFFIC CIRCLE CORNER OF LIVERPOOL, BIRNMINGHAM & READING STREET (Destination) GPEMMBTA0104(1000P81000XP00051273)FROM SEYISO & EISELEN TEMPORARY ALLOCATED TAXI RANK LOAD, TURN RIGHT INTO MOCKE STREET, TURN RIGHT5 INTO EISELEN STREET, PROCEED STRAIGHT INTO HEALD STREET, PROCEED STRAIGHT INTO DAVEYTON ROAD, TURN RIGHT INTO NEW MODDER ROAD, TURN RIGHT INTO AMPHILL AVENUE DROP OFF AND LOAD ALONG THE ROUTE, PROCEED STRAIGHT INTO KIMBOLTON ROAD DROP OFF ANHD LOAD ALONG THE ROUTE, PROCEED STRAIGHT INTO LIVERPOOL ROAD, TURN RIGHT INTO LUTON ROAD DROP OFF AND LOAD ALONG THE ROUTE, PROCEED STRAIGHT INTO LIVERPOOL ROAD, TURN RIGHT INTO LUTON ROAD DROP OFF AND LOAD ALONG THE ROUTE, PROCEED STRAIGHT AND TURN LEFT INTO BIRMINGHAM ROAD DROP OFF AND LOAD ALONG THE ROUTE PROCEED STRAIGHT INTO TAFRIC CIRCLE CORNER OF LIVERPOOL, BIRMINGHSAM AND READING STREET DROP OFF AND LOAD AND RETRUN BACK SAME ROUTE TO SEYISO & EISELEN TEMPORARY ALLOCATED TAXI RANK. ORIGIN & DESTINATION VISA VERSA??????
- 7.1.1.4 LAKESIDE TAXI RANK (Lake Side Mall) (Origin), SEYISO & EISELEN STREET TEMPORARY ALLOCATED TAXI RANK (DAVEYTON) (Destination) - GPEMMBTA0103A3(1000P21000P800051269)FROM TEMPORARY ALLOCATED TAXI RANK NEXT TO LAKESIDE MALL IN BENONI LOAD,TURN LEFT INTO VOORTREKKER STREET,TURN LEFT INTO KEMPSTON STREET,TURN RIGHT INTO WILLSTEAD STREET,TURN LEFT INTO PRINCESS STREET,PROCEED STRAIGHT AND JOIN NEW MODDER ROAD,TURN LEFT INTO DAVEYTON ROAD,PROCEED STRAIGHT INTO HEALD STREET DROP OFF AND LOAD,TURN LEFT INTO NGOMANI STREET DROP OFF AND LOAD,TUN RIGHT INTO SIGALO STREET DROP OFF AND LOAD,TURN RIGHT INTI GIJA STREET DROP-OFF AND LOAD,PROCEED STRAIGHT INTO HLAKWANE STREET DROP OFF AND LOAD,PROCEED STRAIGHT AND TURN LEFT INTO TUTON STREET DROP-OFF AND LOAD,PROCEED STRAIGHT AND TURN RIGHT INTO EISELEN DROP OFF AND LOAD,PROCEED STRAIGHT INTO SEYISO AND EISELEN STREET TEMPORARY ALLCATED TAXI RANK DROP OFF AND LOAD AND RETURN BACK SAME ROUTE TO LAKESIDE MALL TAXI RANK(BENONI).
- 7.1.1.4 LAKESIDE TAXI RANK (Lake Side Mall) (Origin), SEYISO & EISELEN STREET TEMPORARY ALLOCATED TAXI RANK (DAVEYTON) (Destination) - GPEMMBTA0103A4(1000P21000P800051271)FROM TEMPORARY ALLOCATED TAXI RANK NEXT TO LAKESIDE MALL LOAD, TURN LEFT INTO VOORTREKKER STREET, TURN LEFT INTO KEMPSTON STREET, TURN RIGHT INTO WILLSTEAD STREET, TURN LEFT INTO PRINCESS STREET, PROCEED STRAIGHT AND JOIN NEW MODDE ROAD, TURN LEFT INTO DAVEYTON ROAD, PROCEED STRAIGHT INTO HEALD STREET DROP OFF AND LOAD, PROCEED STRAIGHT AND JOIN EISELEN STREET, TURN LEFT INTO MOCKE STREET DROP OFF AND LOAD, PROCEED STRAIGHT AND TURN LEFT INTO EISELEN STREET, PROCEED STRAIGHT INTO SEYISO AND EISELEN TEMPORARY ALLOCATED TAXI RANK DROP OFF AND LOAD, AND RETURN BACK SAME ROUTE TO LAKESIDE TAXI RANK.
- 7.1.1.4 LAKESIDE TAXI RANK (Lake Side Mall) (Origin), SEYISO & EISELEN STREET TEMPORARY ALLOCATED TAXI RANK (DAVEYTON) (Destination) - GPEMMBTA0103A1(1000P21000P800051265)FROM TEMPORARY ALLOCATED TAXI RANK NEXT TO LAKESIDE MALL IN BENONI LOAD,TURN LEFT INTO VOORTREKKER STREET,TURN LEFT INTO KEMPSTON STREET,TURN RIGHT INTO WILLSTEAD STREET,TURN LEFT INTO PRINCESS STREET,PROCEED STRAIGHT AND JOIN NEW MODDER ROAD,TURN LEFT INTO DAVEYTON ROAD,PROCEED STRAIGHT INTO HEALD STREET DROP OFF AND LOAD ,PROCEED STRAIGHT INTO MATHEWSON STREET DROP OFF AND LOAD,PROCEED STRAIGHT INTO BRITS STREET DROP OFF AND LOAD,U-TURN AT MATHEWSON STREET,TURN LEFT INTO SEHOKO STREET DROP OFF AND LOAD,PROCEED STRAIGHT INTO THONGA STREET DROP OFF AND LOAD, TURN LEFT INTO DUNGENI STREET DROP OFF AND LOAD,U-TURN AT DUNGENI STREET, INTO EISELEN STREET TEMPORARY ALLOCATED TAXI RANK DROP OFF AND LOAD,U-TURN AT DUNGENI STREET, INTO EISELEN STREET TEMPORARY ALLOCATED TAXI RANK DROP OFF AND LOAD AND RETURN BACK SAME ROUTE TO LAKESIDE TAXI RANK.
- 7.1.1.5 LAKESIDE TAXI RANK (Lake Side Mall) (Origin), SEYISO & EISELEN STREET TEMPORARY ALLOCATED TAXI RANK (DAVEYTON) (Destination) - GPEMMBTA0103A2(1000P21000P800051268)FROM TEMPORARY ALLOCATED TAXI RANK NEXT TO LAKESIDE MALL IN BENONI LOAD, TURN LEFT INTO VOORTREKKER STREET, TURN LEFT INTO KEMPSTON STREET, TURN RIGHT INTO WILLSTEAD STREET, TURN LEFT INTO PRINCESS STREET, PROCEED STRAIGHT AND JOIN NEW MODDER ROAD, TURN LEFT INTO DAVEYTON ROAD, PROCEED STRAIGHT INTO HEALD STREET DROP OFF AND LOAD, PROCEED STRAIGHT INTO MATHEWSON STREET DROP OFF AND LOAD, TURN LEFT INTO PHASWANA STREET DROP OFF AND LOAD, PROCEED STRAIGHT AND TURN RIGHT INTO SEHOKO STREET DROP OFF AND LOAD, PROCEED STRAIGHT INTO THONGA STREET, DROP OFF AND LOAD , PROCEED STRAIGHT INTO RHAMZA STREET DROP OFF AND LOAD, PROCEED STRAIGHT AND TURN RIGHT INTO GUMEDE STREET DROP- OFF AND LOAD, TURN LEFT INTO MOCKE STREET DROP OFF AND LOAD , TURN LEFT INTO EISELEN STREET DROP- OFF AND LOAD, PROCEED STRAIGHT AND TURN RIGHT INTO EISELEN STREET DROP-OFF AND LOAD, PROCEED STRAIGHT INTO EISELEN STREET DROP OFF AND LOAD, TURN LEFT INTO PHAMZA STREET DROP OFF AND LOAD, PROCEED STRAIGHT AND TURN RIGHT INTO GUMEDE STREET DROP- OFF AND LOAD, TURN LEFT INTO MOCKE STREET DROP OFF AND LOAD , TURN LEFT INTO EISELEN STREET DROP-OFF AND LOAD, PROCEED STRAIGHT INTO EISELEN STREET TEMPORARY ALLOCATED TAXI RANK DROP OFF AND LOAD AND RETURN BACK SAME ROUTE TO LAKESIDE MALL TAXI RANK(BENONI).
- 7.1.1.5 BENONI STATION TAXI RANK (Origin), OAKMORE STATION TAXI RANK (Destination) -

GPEMMBTA0129(1000P81000OS00051007)FROM BENONI STATION TAXI RANK LOAD, TURN LEFT INTO LURTON ROAD, TURN LEFT INTO LIVERPOOL ROAD, TURN RIGHT INTO HARPUR AVENUE, TURN LEFT INTO BUNYAN STREET, PROCEED STRAIGHT INTO GREAT NORTH ROAD, TURN RIGHT INTO HIGH ROAD, PROCEED STRAIGHT INTO R23, TURN RIGHT INTO WORTHS STREET, TURN LEFT INTO OAKMORE STATION TAXI RANK DROP OFF AND LOAD AND RETURN BACK SAME ROUTE TO BENONI STATION TAXI RANK.

- 7.1.1.5 DAVEYTON MAIN TAXI RANK (Origin), APEX-INDUSTRIES TAXI RANK (Destination) -GPEMMBTA0130(1000J11000P500051009)FROM DAVEYTON TAXI RANK LOAD, TURN RIGHT INTO EISELEN STREET, PROCEED STRAIGHT INTO HEALD STREET, PROCEED STRAIGHT INTO DAVEYTON ROAD, TURN LEFT INTO MAIN REEF ROAD, TURN RIGHT INTO APEX ROAD DROP OFF AND LOAD, TURN LEFT INTO DE TROIT ROAD, TURN RIGHT INTO APEX STREET, IN APEX INDUSTRIES DROP OFF AND LOAD AND RETURN BACK SAME ROUTE TO DAVEYTON TAXI RANK.
- 7.1.1.5 BENONI STATION TAXI RANK (Origin), BARCELONA TAXI RANK (Destination) -GPEMMBTA0127(1000P81000PM10051005)FROM BENONI STATION TAXI RANK LOAD, TURN LEFT INTO LURTON ROAD, TURN LEFT INTO LIVERPOOL ROAD, TURN RIGHT INTO HAPUR AVENUE, TURN LEFT INTO BUNYAN STREET, TURN RIGHT INTO N12, OFF-RAMP AND TURN LEFT INTO PUTFONTEIN ROAD DROP OFF AND LOAD, TURN LEFT INTO R51 DROP OFF AND LOAD, PROCEED STRAIGHT INTO DURANT ROAD DROP OFF AND LOAD, PROCEED STRAIGHT INTO MORGAN TEBATABA ROAD DROP OFF AND LOAD, PROCEED STRAIGHT INTO BARCELONA TAXI RANK DROP OFF AND LOAD AND RETURN BACK SAME ROUTE TO BENONI STATION TAXI RANK,
- 7.1.1.5 BENONI STATION TAXI RANK (Origin), KEMPTON PARK STATION TAXI RANK (Destination) -GPEMMBTA0128(1000J41000P800051006)FROM BENONI STATION TAXI RANK LOAD, TURN LEFT INTO LURTON ROAD, TURN LEFT INTO LIVERPOOL ROAD, TURN RIGHT INTO HAPUR AVENUE, TURN LEFT INTO BUNYAN STREET , PROCEED STRAIGHT INTO GREAT NORTH ROAD, POMONA M32, TURN LEFT INTO ALBERTROSS ROAD, TURN RIGHT INTO LANGHOVEN STREET, TURN LEFT INTO CENTRAL AVENUE, TURN LEFT INTO PRETORIA ROAD, TURN RIGHT INTO KEPMTON PARK STATION TAXI RANK DROP OFF AND LOAD AND RETURN BACK SAME ROUTE TO BENONI STATION TAXI RANK.
- 7.1.1.5 LAS VEGAS TAXI RANK (ETWATWA) (Origin), SPRINGS STATION MAIN TAXI RANK (Destination) -GPEMMBTA0124(1000PE1000OS00051000)FROM LASVEGAS TAXI RANK (ETHWATHWA) LOAD,TURN LEFT INTO EISELEN STREET,TURN RIGHT INTO R555, PROCEED STRAIGHT INTO PANSY STREET,PROCEED STRAIGHT INTO MAIN WELGEDACHT DROP OFF AND LOAD,TURN LEFT INTO R29 SPRINGS ROAD DROP OFF AND LOAD,TURN RIGHT INTO SECOND STREET DROP OFF AND LOAD,PROCEED STRAIGHT INTO SPRINGS STATION TAXI RANK DROP OFF AND LOAD AND RETURN BACK SAME ROUTE TO LASVEGAS TAXI RANK(ETHWATHWA).
- 7.1.1.5 DAVEYTON CENTRAL TAXI RANK (Origin), ATLASVILLE TAXI RANK (Destination) -GPEMMBTA0125(1000P81205LI00051002)FROM DAVEYTON CENTRAL TAXI RANK LOAD,PROCEED STRAIGHT INTO TURTON STREET,PROCEED STRAIGHT AND JOIN LURRIE ROAD,TURN LEFT INTO KERK STREET,TURN LEFT INTO R51 PAUL KRUGER ROAD,DROP OFF AND LOAD,TURN RIGHT INTO BEDFONTEIN ROAD DROP OFF AND LOAD,TURN RIGHT INTO N12,OFF RAMP AND TURN RIGHT INTO ATLAS ROAD DROP OFF AND LOAD ALONG THE ROUTE,TURN RIGHT INTO FINCH ROAD,TURN LEFT INTO ATLAS TAXI RANK DROP OFF AND LOAD AND RETURN BACK SAME ROUTE TO DAVEYTON CENTRAL TAXI RANK.
- 7.1.1.5 LAS VEGAS TAXI RANK (ETWATWA) (Origin), ATLASVILLE TAXI RANK (Destination) -GPEMMBTA0126(1000PE1205LI00051004)FROM LASVEGAS TAXI RANK(ETWATWA) LOAD, TURN LEFT INTO EISELEN STREET, TURN RIGHT INTO MADIKIZELA STREET, TURN RIGHT INTO HOLLFONTEIN ROAD, TURN RIGHT INTO N12, OFF RAMP AND TURN RIGHT INTO ATLAS ROAD DROP OFF AND LOAD, TURN RIGHT INTO FINCH ROAD, TURN LEFT INTO FINCH ROAD DROP OFF AND LOAD AND RETURN BACK SAME ROUTE TO ETWATWA TAXI RANK (ETWATWA).
- 7.1.1.5 DUNSWART STATION TAXI RANK (Origin), ATLAS TAXI RANK (Destination) -GPEMMBTA0123(1000P81000J400050998)FROM DUNSWART STATION TAXI RANK LOAD, TURN LEFT INTO COMMISIONER STREET, TURN RIGHT INTO MAIN REEF ROAD, TURN LEFT INTO EDWARD STREET DROP OFF AND LOAD, TURN RIGHT INTO SUNNYSIDE STREET DROP OFF AND LOAD, TURN RIGHT INTO LAKEFIELD ROAD DROP OFF AND LOAD, PROCEED STRAIGHT INTO MAIN REEF ROAD DROP OFF AND LOAD, TURN LEFT INTO FUELED STREET DROP OFF AND LOAD, PROCEED STRAIGHT INTO MAIN REEF ROAD DROP OFF AND LOAD TURN LEFT INTO FUELED STREET DROP OFF AND LOAD, PROCEED STRAIGHT INTO MERCURY STREET DROP OFF AND LOAD, PROCEED STRAIGHT INTO ATLAS TAXI RANK DROP OFF AND LOAD AND RETURN BACK SAME ROUTE TO DUNSWART STATION TAXI RANK.
- 7.1.1.5 LAKESIDE TAXI RANK (Lake Side Mall) (Origin), SEYISO & EISELEN STREET TEMPORARY ALLOCATED TAXI RANK (DAVEYTON) (Destination) - GPEMMBTA0103(1384361A2UYM00050996)FROM TEMPORARY ALLOCATED TAXI RANK NEXT TO LAKESIDE MALL IN BENONI LOAD,TURN LEFT INTO VOORTREKKER STREET,TURN LEFT INTO KEMPSTON STREET,TURN RIGHT INTO WILLSTEAD STREET,TURN LEFT INTO PRINCESS STREET,PROCEED STRAIGHT AND JOIN NEW MODDER ROAD,TURN LEFT INTO DAVEYTON ROAD,PROCEED STRAIGHT INTO HEALD STREET DROP OFF AND LOAD,PROCEED STRAIGHT INTO MATHEWSON STREET

DROP OFF AND LOAD, PROCEED STRAIGHT INTO PHASWANA STREET DROP OFF AND LOAD, PROCEED STREET INTO NGOMANE STREET DROP OFF AND LOAD, PROCEED STRAIGHT INTO MPISANE STREET DROP OFF AND LOAD, PROCEED STRAIGHT INTO TRAFFIC CIRCLE DROP OFF AND LOAD, PROCEED STRAIGHT INTO EISELEN STREET DROP OFF AND LOAD, PROCEED STRAIGHT INTO DAVEYTON MALL TAXI RANK DROP OFF AND LOAD, PROCEED STRAIGHT INTO EISELEN AND DUNGENI STREET DROP OFF AND LOAD, PROCEED STRAIGHT INTO THITHA THEATRE DROP OFF AND LOAD, PROCEED STRAIGHT INTO TUTON STREET DROP OFF AND LOAD, PROCEED STRAIGHT INTO TUTON STREET DROP OFF AND LOAD, PROCEED STRAIGHT INTO TUTON STREET DROP OFF AND LOAD, PROCEED STRAIGHT INTO TUTON STREET DROP OFF AND LOAD, PROCEED STRAIGHT INTO TUTON STREET DROP OFF AND LOAD, PROCEED STRAIGHT INTO CATHOLIC CHURCH DROP OFF AND LOAD, PROCEED STRAIGHT INTO GUMBI STREET DROP OFF AND LOAD, PROCEED STRAIGHT INTO POLONY PASSAGE DROP OFF AND LOAD, PROCEED STRAIGHT INTO NKABINDE STREET DROP OFF AND LOAD, PROCEED STRAIGHT INTO BHEKUZULU AND EISELEN STREET DROP OFF AND LOAD, PROCEED STRAIGHT INTO BHEKUZULU AND EISELEN STREET DROP OFF AND LOAD, PROCEED STRAIGHT INTO SUISO AND EISELEN STREET DROP OFF AND LOAD, PROCEED STRAIGHT INTO SUISO AND EISELEN TEMPORARY ALLOCATED TAXI RANK DROP- OFF AND LOAD AND RETURN BACK SAME ROUTE TO LAKESIDE TAXI RANK.

- 7.1.1.6 BENONI STATION TAXI RANK (Origin), OAKMOOR A (OAKMOOR STATION) (Destination) -GPEMMBTA0121(1000P11000J000050997)FROM BENONI STATION TAXI RANK LOAD,TURN LEFT INTO LURTON ROAD,TURN LEFT INTO LIVERPOOL ROAD, TURN RIGHT INTO HARPUR AVENUE,TURN LEFT INTO BUNYAN STREET, PROCEED STRAIGHT INTO GREAT NORTH ROAD,TURN RIGHT INTO HIGH ROAD,PROCEED STRAIGHT INTO R23,TURN RIGHT INTO WORTHS STREET,TURN LEFT INTO OAKMORE STATION TAXI RANK DROP OFF AND LOAD AND RETURN BACK SAME ROUTE TO BENONI STATION TAXI RANK.
- 7.1.1.6 LAKESIDE TAXI RANK (Lake Side Mall) (Origin), DUNGENI (Daveyton) (Destination) -GPEMMBTA0102(1000P21383T900050992)FROM LAKESIDE MALL TAXI RANK LOAD, TURN LEFT INTO VOORTREKKER STREET, TURN LEFT INTO KEMPSTON STREET, TURN RIGHT INTO WILLSTEAD STREET, TURN LEFT INTO PRINCESS STREET, PROCEED STRAIGHT AND JOIN NEW MODDE ROAD, TURN LEFT INTO DAVEYTON ROAD, PROCEED STRAIGHT INTO HEALD STREET DROP OFF AND LOAD , PROCEED STRAIGHT INTO MATHEWSON STREET DROP OFF AND LOAD, PROCEED STRAIGHT INTO BRITS STREET DROP OFF AND LOAD, U-TURN AT MATHEWSON STREET, TURN LEFT INTO SEHOKO STREET DROP OFF AND LOAD, PROCEED STRAIGHT INTO THONGA STREET DROP OFF AND LOAD, TURN LEFT INTO DUNGENI STREET DROP OFF AND LOAD, U-TURN AT DUNGENI STREET, INTO EISELEN STREET DROP OFF AND LOAD AND RETURN BACK SAME ROUTE TO LAKESIDE TAXI RANK.
- 7.1.1.6 LAS VEGAS TAXI RANK (ETWATWA) (Origin), SPRINGS STATION MAIN TAXI RANK (Destination) -GPEMMBTA0132(1000BX1000P500050993)FROM LASVEGAS TAXI RANK (ETWATWA) LOAD, TURN LEFT INTO EISELEN STREET, TURN RIGHT INTO R555, PROCEED STRAIGHT INTO PANSY STREET, PROCEED STRAIGHT INTO MAIN WELGEDACHT DROP OFF AND LOAD, TURN LEFT INTO R29 SPRINGS ROAD DROP OFF AND LOAD, TURN RIGHT INTO SECOND STREET DROP OFF AND LOAD, PROCEED STRAIGHT INTO SPRINGS STATION TAXI RANK DROP OFF AND LOAD AND RETURN BACK SAME ROUTE TO LASVEGAS TAXI RANK(ETWATWA).
- 7.1.1.6 BARCELONA TAXI RANK (Origin), RYNFIELD TEMPORARY ALLOCATED TAXI RANK (Destination) -GPEMMBTA0133(1000PD1203E900050994)FROM BARCELONA TAXI RANK LOAD, PROCEED STRAIGHT INTO MORGAN MTEBATEBA ROAD, PROCEED STRAIGHT INTO DURANT ROAD, PROCEED STRAIGHT INTO SPRINGS ROAD DROP OFF AND LOAD, TURN LEFT INTO PRETORIA ROAD DROP OFF AND LOAD, PROCEED STRAIGHT INTO HASSIE PARK IN RYNFIELD DROP OFF AND LOAD AND RETURN BACK SAME ROUTE TO BARCELONA TAXI RANK.
- 7.1.1.6 DAVEYTON CENTRAL TAXI RANK (Origin), ATLASVILLE TAXI RANK (Destination) -GPEMMBTA0134(1000P81000P700050995)FROM DAVEYTON CENTRAL TAXI RANK LOAD, PROCEED STRAIGHT INTO TURTON STREET, PROCEED STRAIGHT AND JOIN LURRIE ROAD, TURN LEFT INTO KERK STREET, TURN LEFT INTO R51 PAUL KRUGER ROAD, DROP OFF AND LOAD, TURN RIGHT INTO BEDFONTEIN ROAD DROP OFF AND LOAD, TURN RIGHT INTO N12, OFF RAMP AND TURN RIGHT INTO ATLAS ROAD DROP OFF AND LOAD ALONG THE ROUTE, TURN RIGHT INTO FINCH ROAD, TURN LEFT INTO ATLAS TAXI RANK DROP OFF AND LOAD AND RETURN BACK SAME ROUTE TO DAVEYTON CENTRAL TAXI RANK.

1) AOGPGP0125394 2) WINILE PROMISE NDLANGAMANDLA 3) 1541 UVENGANE STREET, BENONI, EKURHULENI,<br/>1501 Benoni Taxi Association4) not availableNew OL6)5) 1 x 15 (Seating)<br/>Gazette Number:6LEKU - New App 31 (10 Sep 2018)

7.1.) Proposed List of Routes

7.1.1.) Minibus taxi-type service

7.1.1.1. ETWATWA EAST LASVEGAS TAXI RANK (Origin), HOSPITAL ROAD TAXI RANK (FARAMEYER) (Destination) -GPEMMBTA0105(1001JI1000KP00051274)FROM ETWATWA EAST LASVEGAS TAXI RANK LOAD,PROCEED STRAIGHT EISELEN STREET,TURN RIGHT INTO MADIKIZELA STREET ,PROCEED STRAIGHT AND TURN RIGHT INTO HOLLFONTEIN ROAD,TURN RIGHT INTO N12,OFF RAMP INTO TOM JONES,TURN RIGHT INTO GREAT

NORTH ROAD, TURN LEFT INTO MAIN STREET, TURN RIGHT INTO BAYLEY STREET, PROCEED STRAIGHT INTO SOUTH STREET, PROCEED STRAIGHT INTO KEI ROAD, TURN LEFT INTO HOSPITAL ROAD TAXI RANK DROP OFF AND LOAD AND RETURN BACK SAME ROUTE TO THWATHWA EAST LASVEGAS TAXI RANK.

- 7.1.1.2. BARCELONA TAXI RANK & ETWATWA WEST TAXI RANK (Origin), HOSPITAL ROAD TAXI RANK (FARAMEYER) (Destination) - GPEMMBTA0105A1(1000PD1000KP00051275)FROM BARCELONA TAXI RANK LOAD,PROCEED STRAIGHT INTO ETWATWA WEST TAXI RANK LOAD,PROCEED STRAIGHT INTO KOPIE MOTEBANG AVENUE,TURN RIGHT INTO HOLLFONTEIN ROAD,TURN RIGHT INTO N12,OFF RAMP INTO TOM JONES,TURN RIGHT INTO GREAT NORTH ROAD,TURN LEFT INTO MAIN STREET,TURN RIGHT INTO BAYLEY STREET,PROCEED STRAIGHT INTO SOUTHY STREET,PROCEED STRAIGHT INTO KEI ROAD,TURN LEFT INTO HOSPITAL ROAD TAXI RANK DROP OFF AND LOAD AND RETURN BACK SAME ROUTE TO THWATHWA EAST LASVEGAS TAXI RANK.
- 7.1.1.3. ETWATWA EAST LASVEGAS TAXI RANK (Origin), DUNSWART STATION TAXI RANK (Destination) -GPEMMBTA0107(1001JI1000J200051278)FROM ETWATWA EAST LASVEGAS TAXI RANK LOAD,PROCEED STRAIGHT INTO EISELEN STREET,TURN RIGHT INTO MADIKIZELA STREET ,PROCEED STRAIGHT AND TURN RIGHT INTO HOLLFONTEIN ROAD,TURN RIGHT INTO N12,OFF RAMP INTO ATLAS ROAD,TURN RIGHT INTO COMMISIONER STREET,PROCEED STRAIGHT INTO DUNSWARD STATION TAXI RANK DROP OFF AND LOAD AND RETURN BACK SAME ROUTE TO THWATHWA EAST LASVEGAS TAXI RANK.
- 7.1.1.4. ETWATWA WEST TAXI RANK (Origin), DUNSWART STATION TAXI RANK (Destination) -GPEMMBTA0107A1(1001JI1000J300051279)FROM BARCELONA TAXI RANK LOAD,PROCEED STRAIGHT INTO TWATWA WEST TAXI RANK LOAD,PROCEED STRAIGHT INTO KOPIE MOTEBANG AVENUE,TURN RIGHT INTO HOLLFONTEIN ROAD,TURN RIGHT INTO N12,OFF RAMP INTO ATLAS ROAD, TURN RIGHT INTO COMMISIONER STREET,PROCEED STRAIGHT INTO DUNSWARD STATION TAXI RANK DROP OFF AND LOAD AND RETURN BACK SAME ROUTE TO TWATWA WEST TAXI RANK.
- 7.1.1.5. LAKESIDE TAXI RANK (Lake Side Mall) (Origin), SEYISO & EISELEN STREET TEMPORARY ALLOCATED TAXI RANK (DAVEYTON) (Destination) - GPEMMBTA0103A3(1000P21000P800051269)FROM TEMPORARY ALLOCATED TAXI RANK NEXT TO LAKESIDE MALL IN BENONI LOAD,TURN LEFT INTO VOORTREKKER STREET,TURN LEFT INTO KEMPSTON STREET,TURN RIGHT INTO WILLSTEAD STREET,TURN LEFT INTO PRINCESS STREET,PROCEED STRAIGHT AND JOIN NEW MODDER ROAD,TURN LEFT INTO DAVEYTON ROAD,PROCEED STRAIGHT INTO HEALD STREET DROP OFF AND LOAD,TURN LEFT INTO NGOMANI STREET DROP OFF AND LOAD,TUN RIGHT INTO SIGALO STREET DROP OFF AND LOAD,TURN RIGHT INTI GIJA STREET DROP-OFF AND LOAD,PROCEED STRAIGHT INTO HLAKWANE STREET DROP OFF AND LOAD,PROCEED STRAIGHT AND TURN LEFT INTO TUTON STREET DROP-OFF AND LOAD,PROCEED STRAIGHT AND TURN RIGHT INTO EISELEN DROP OFF AND LOAD,PROCEED STRAIGHT INTO SEYISO AND EISELEN STREET TEMPORARY ALLCATED TAXI RANK DROP OFF AND LOAD AND RETURN BACK SAME ROUTE TO LAKESIDE MALL TAXI RANK(BENONI).
- 7.1.1.6. LAKESIDE TAXI RANK (Lake Side Mall) (Origin), SEYISO & EISELEN STREET TEMPORARY ALLOCATED TAXI RANK (DAVEYTON) (Destination) - GPEMMBTA0103A4(1000P21000P800051271)FROM TEMPORARY ALLOCATED TAXI RANK NEXT TO LAKESIDE MALL LOAD,TURN LEFT INTO VOORTREKKER STREET,TURN LEFT INTO KEMPSTON STREET,TURN RIGHT INTO WILLSTEAD STREET,TURN LEFT INTO PRINCESS STREET,PROCEED STRAIGHT AND JOIN NEW MODDE ROAD,TURN LEFT INTO DAVEYTON ROAD,PROCEED STRAIGHT INTO HEALD STREET DROP OFF AND LOAD,PROCEED STRAIGHT AND JOIN EISELEN STREET,TURN LEFT INTO MOCKE STREET DROP OFF AND LOAD,PROCEED STRAIGHT AND TURN LEFT INTO EISELEN STREET,PROCEED STRAIGHT INTO SEYISO AND EISELEN TEMPORARY ALLOCATED TAXI RANK DROP OFF AND LOAD,AND RETURN BACK SAME ROUTE TO LAKESIDE TAXI RANK.
- 7.1.1.7. LAKESIDE TAXI RANK (Lake Side Mall) (Origin), SEYISO & EISELEN STREET TEMPORARY ALLOCATED TAXI RANK (DAVEYTON) (Destination) - GPEMMBTA0103A1(1000P21000P800051265)FROM TEMPORARY ALLOCATED TAXI RANK NEXT TO LAKESIDE MALL IN BENONI LOAD,TURN LEFT INTO VOORTREKKER STREET,TURN LEFT INTO KEMPSTON STREET,TURN RIGHT INTO WILLSTEAD STREET,TURN LEFT INTO PRINCESS STREET,PROCEED STRAIGHT AND JOIN NEW MODDER ROAD,TURN LEFT INTO DAVEYTON ROAD,PROCEED STRAIGHT INTO HEALD STREET DROP OFF AND LOAD ,PROCEED STRAIGHT INTO MATHEWSON STREET DROP OFF AND LOAD,PROCEED STRAIGHT INTO BRITS STREET DROP OFF AND LOAD,U-TURN AT MATHEWSON STREET,TURN LEFT INTO SEHOKO STREET DROP OFF AND LOAD,PROCEED STRAIGHT INTO THONGA STREET DROP OFF AND LOAD, TURN LEFT INTO DUNGENI STREET DROP OFF AND LOAD,U-TURN AT DUNGENI STREET, INTO EISELEN STREET TEMPORARY ALLOCATED TAXI RANK DROP OFF AND LOAD,U-TURN AT DUNGENI STREET, INTO EISELEN STREET TEMPORARY ALLOCATED TAXI RANK DROP OFF AND LOAD AND RETURN BACK SAME ROUTE TO LAKESIDE TAXI RANK.
- 7.1.1.8. LAKESIDE TAXI RANK (Lake Side Mall) (Origin), SEYISO & EISELEN STREET TEMPORARY ALLOCATED TAXI RANK (DAVEYTON) (Destination) - GPEMMBTA0103A2(1000P21000P800051268)FROM TEMPORARY ALLOCATED TAXI RANK NEXT TO LAKESIDE MALL IN BENONI LOAD, TURN LEFT INTO VOORTREKKER STREET, TURN LEFT INTO KEMPSTON STREET, TURN RIGHT INTO WILLSTEAD STREET, TURN LEFT INTO PRINCESS STREET, PROCEED STRAIGHT AND JOIN NEW MODDER ROAD, TURN LEFT INTO DAVEYTON ROAD, PROCEED STRAIGHT INTO HEALD STREET DROP OFF AND LOAD, PROCEED STRAIGHT INTO MATHEWSON STREET DROP OFF AND LOAD, TURN LEFT INTO PHASWANA STREET DROP OFF AND LOAD, PROCEED STRAIGHT AND TURN RIGHT INTO SEHOKO STREET DROP OFF AND LOAD, PROCEED STRAIGHT INTO THONGA STREET, DROP OFF AND LOAD, PROCEED STRAIGHT INTO RHAMZA STREET DROP OFF AND LOAD, PROCEED STRAIGHT AND

TURN RIGHT INTO GUMEDE STREET DROP- OFF AND LOAD, TURN LEFT INTO MOCKE STREET DROP OFF AND LOAD, TURN LEFT INTO EISELEN STREET DROP-OFF AND LOAD, PROCEED STRAIGHT INTO EISELEN STREET TEMPORARY ALLOCATED TAXI RANK DROP OFF AND LOAD AND RETURN BACK SAME ROUTE TO LAKESIDE MALL TAXI RANK(BENONI).

- 7.1.1.9. ETWATWA EAST LASVEGAS TAXI RANK (Origin), HOSPITAL ROAD TAXI RANK (NORTHMEAD) (Destination) -GPEMMBTA0106(1001JI1000KP00051276)FROM ETWATWA EAST LASVEGAS TAXI RANK LOAD,PROCEED STRAIGHT INTO EISELEN STREET, TURN RIGHT INTO MADIKIZELA STREET,TURN RIGHT INTO HOLLFONTEIN ROAD TURN RIGHT INTO N12,OFF RAMP INTO SNAKE ROAD ,TURN RIGHT INTO PRETORIA ROAD,TURN LEFT INTO 11TH STREET,TURN RIGHT INTO O'LLERYMEIL STREET DROP- OFF AND LOAD,PROCEED STRAIGHT INTO STOCKROS STREET,DROP OFF AND LOAD,PROCEED STRAIGHT INTO HANNEKOM STREET DROP OFF AND LOAD ALONG THE ROUTE,PROCEED STRAIGHT INTO OAKS STREET DROP OFF AND LOAD ALONG THE ROUTE,PROCEED STRAIGHT INTO GREAT NORTH ROAD DROP OFF ALONG THE ROUTE,PROCEED STRAIGHT INTO HOSPITAL ROAD DROP OFF,PROCEED STRAIGHT INTO WEBB STREET DROP OFF,PROCEED STRAIGHT INTO HOSPITAL ROAD TAXI RANK DROP OFF AND LOAD AND RETURN BACK SAME ROUTE TO ETWATWA EAST LASVEGAS TAXI RANK.
- 7.1.1.1 ETWATWA WEST TAXI RANK (Origin), HOSPITAL ROAD TAXI RANK (NORTHMEAD) (Destination) -GPEMMBTA0106A1(1001JI1000KP00051277)FROM BARCELONA TAXI RANK LOAD,PROCEED STRAIGHT INTO ETWATWA WEST TAXI RANK LOAD,PROCEED STRAIGHT INTO KOPIE MOTEBANG AVENUE,TURN RIGHT INTO HOLLFONTEIN ROAD,TURN RIGHT INTO N12,OFF RAMP INTO SNAKE ROAD,TURN RIGHT INTO PRETORIA ROAD,TURN LEFT INTO 11TH STREET,TURN RIGHT INTO O'LLERYMEIL STREET DROP- OFF AND LOAD,PROCEED STRAIGHT INTO STOCKROS STREET,DROP OFF AND LOAD,PROCEED STRAIGHT INTO HANNEKOM STREET DROP OFF AND LOAD ALONG THE ROUTE,PROCEED STRAIGHT INTO OAKS STREET DROP OFF AND LOAD ALONG THE ROUTE,PROCEED STRAIGHT INTO OAKS STREET DROP OFF AND LOAD ALONG THE ROUTE,PROCEED STRAIGHT INTO WEBB STREET DROP OFF,PROCEED STRAIGHT INTO HOSPITAL ROAD DROP OFF,PROCEED STRAIGHT INTO WEBB STREET DROP OFF,PROCEED STRAIGHT INTO HOSPITAL ROAD TAXI RANK DROP OFF AND LOAD AND RETURN BACK SAME ROUTE TO ETWATWA WEST TAXI RANK.
- 7.1.1.1 DUNSWART STATION TAXI RANK (Origin), SIYABUSWA TAXI RANK (Destination) -GPEMM(BTALD)0166(1001JS10024O10198864)FROM DUNSWART STATION TAXI RANK LOAD, TURN LEFT COMMISSIONER STREET, TURN RIGHT INTO MAIN REEF ROAD PROCEED STRAIGHT AND JOIN PRINCESS AVENUE, PROCEED STRAIGHT AND JOIN NEW MODDER ROAD,TURN LEFT INTO SNAKE ROAD,PROCEED STRAIGHT AND JOIN PRETORIA ROAD, PROCEED STRAIGHT AND JOIN BAPSFONTAIN R25, TURN LEFT INTO EKANDUSTRIA R568,PROCEED STRAIGHT AND PASS KWA-MHLANGA, PROCEED STRAIGHT AND PASS VAALBANK TURN RIGHT INTO MAPHOHLA INTO SIYABUSWA TAXI RANK DROP OFF AND LOAD AND RETURN BACK SAME ROUTE TO DUNSWART STATION TAXI RANK.
- 7.1.1.1 BENONI STATION TAXI RANK (Origin), Groblersdal (Groblersdal) (Destination) -GPEMM(BTALD)0169(1000P15201NM10198865)FROM BENONI STATION TAXI RANK LOAD, TURN LEFT INTO LUTON ROAD, TURN LEFT INTO LIVERPOOL ROAD, TURN RIGHT INTO HARPUR AVENUE, TURN RIGHT INTO VOORTREKKER STREET, TURN LEFT INTO R23, PROCEED STRAIGHT AND JOIN SNAKE ROAD, PROCEED STRAIGHT AND JOIN PRETORIA ROAD R25 (BAPSFONTEIN), PROCEED STRAIGHT AND PASS BRONKHORSPRUIT, PAS VERENA, PROCEED STRAIGHT AND PASS DENNILTON. TURNRIGHTITNO R25, PROCEED STRAIGHT AND JOIN VAN RIEBEECK STREET, TURN RIGHT INTO VOORTREKKER STREET, TURN LEFT INTO KLIP STREET INTO GROBLERSDAL TAXI RANK DROP OFF AND LOAD AND RETURN BACK SAME ROUTE TO BENONI STATION TAXI RANK.
- 7.1.1.1 BENONI STATION TAXI RANK (Origin), Vryheid Taxi Rank (Destination) -GPEMM(BTALD)1133(1000P12001A410198868)BENONI STATION TAXI RANK VRYHEID TAXI RANK FROM BENONI STATION TAXI RANK LOAD, TURN RIGHT INTO LUTON ROAD, TURN RIGHT INTO LIVERPOOL STREET, TURN LEFT INTO LANCASTER ROAD, TURN RIGHT INTO R23 HEIDELBURG ROAD, TURN LEFT INTO N3, TURN LEFT ITNO R23, PROCEED STRAIGHT INTO BALFOUR ROAD, PROCEED STRAIGHT INTO STANDERTON, TURN RIGHT INTO WALTER SISULU DRIVE, TURN LEFT INTO DR. NELSON MANDELA DRIVE, RETURN BACK TO R23, PROCEED STRAIGHT INTO DAN PIENAAR STREET IN VOLKRUST, TURN LEFT INTO JOUBERT STREET, TURN RIGHT INTO LAINGSNEK STREET, PROCEED STRAIGHT INTO N11, PROCEED STRAIGHT AND TURN RIGHT INTO ALLEN STREET IN NEW CASTLE, INTO NEWCASTLE TAXI RANK DROP OFF, TURN LEFT INTO ALLEN STREET, PROCEED STRAIGHT AND JOIN N11, PROCEED STRAIGHT AND TURN LEFT INTO R68, TURN LEFT INTO R621, PROCEED STRAIGHT INTO KARREL LANDMAN STREET, TURN LEFT INTO VICTORIA STREET, INTO DUNDEE TAXI RANK DROP OFF, PROCEED STRAIGHT INTO R34, PROCEED STRAIGHT AND PASS KNGSLEY, BLOODRIVER, PROCEED STRAIGHT INTO CHURH STREET, TURNLEFT INTO VRYHEID TAXI RANK DROP OFF AND LOAD AND RETURN BACK SAME ROUTE TO BENONI STATION TAXI RANK.
- 7.1.1.1 DAVEYTON CENTRAL TAXI RANK (Origin), Ermelo (Ermelo) (Destination) -GPEMM(BTALD)0140(1001JU82026010198869)FROM DAVEYTON CBD TAXI RANK LOAD,TURN RIGHT INTO EISELEN STREET,PROCEED STRAIGHT AND JOIN HEALD STREET, TURN RIGHT KINGSWAY ROAD, TURN LEFT INTO PAUL KRUGER ROAD R51,TURN LEFT INTO FOURTH STREET, TURN LEFT INTO ERMELO ROAD R29

,PROCEED STRAIGHT AND PASS BETHAL N17 ,PROCEED STRAIGHT AND TURN RIGHT INTO ERMELO TAXI RANK DROP OFF AND LOAD AND RETURN BACK SAME ROUTE TO DAVEYTON CBD TAXI RANK.

- 7.1.1.1 DAVEYTON CENTRAL TAXI RANK (Origin), KING WILLIAMSTOWN TAXI RANK (Destination) -GPEMM(BTALD)1121(1001JU10024Q00198871)FROM DAVEYTON CBD TAXI RANK LOAD,TURN RIGHT INTO EISELEN STREET, PROCEED STRAIGHT INTO HEADLD STREET,TURN RIGHT INTO KINGSWAY ROAD,TURN LEFT INTO PAUL KRUGER ROAD R51, TURN LEFT INTO N1, TURN RIGHT INTO 12, PROCEED STRAIGHT AND PASS THE FOLLOWING TOWNS :SASOL, KROONSTAD, VENTERSBURG,WYNBURG,BLOEMFONTEIN, RIEDERSBURG,SMITHFIELD,ROUXVILLE,PROCEED STRAIGHT INTO ALIWAL NORTH, DROP OFF,PROCEED STRAIGHT INTO JAMESTOWN DROP OFF,PROCEED STRAIGHT INTO QUEENSTOWN DROP OFF,PROCEED STRAIGHT INTO CATHCART DROP OFF,PROCEED STRAIGHT INTO STUTTERHEIM DROP OFF,PROCEED STRAIGHT AND TURN RIGHT INTO R46,PROCEED STRAIGHT INTO KING WILLIAM STOWN ,INTO KING WILLIAMSTOWN TAXI RANK DROP OFF AND LOAD AND RETURN BACK SAME ROUTE TO DAVEYTON CBD TAXI RANK .
- 7.1.1.1 DAVEYTON MAIN TAXI RANK (Origin), Graskop (Graskop) (Destination) -GPEMM(BTALD)0159(1001K08200XO10225148)FROM DAVEYTON TAXI RANK TO MATIBIDI TAXI RANK.

FORWARD JOURNEY:

FROM DAVEYTON MAIN TAXI RANK, DAVEYTON, DISTRICT BENONI IN EKURHULENI METROPOLITAN MUNICIPALITY AT GAUTENG PROVINCE, PROCEED TO HEALD STREET, TURN LEFT INTO KINGSWAY AND CONTINUE WITH KINGSWAY TO THE R22 ON-RAMP. PROCEED ALONG THE R22 TO WITBANK WHERE THE R22 BECOMES THE N4. CONTINUE ON THE N4 VIA MIDDLEBURG TO BELFAST. AT BELFAST TURN ONTO THE R540 TO LYDENBURG AT LYDENBURG TURN ONTO THE R36 AND TRAVEL VIA OHRIGSTAD TO MOGABA WHERETHE VEHILCE WILL TURN ONTO R532 AND TRAVEL TO 96 MATIBIDI LOCATION, SITUATED ON ELANDSFONTEIN 435, DISTRUCT PLIGRIMS REST IN MPUMALANGA PROVINCE.

### **RETURN JOURNEY:**

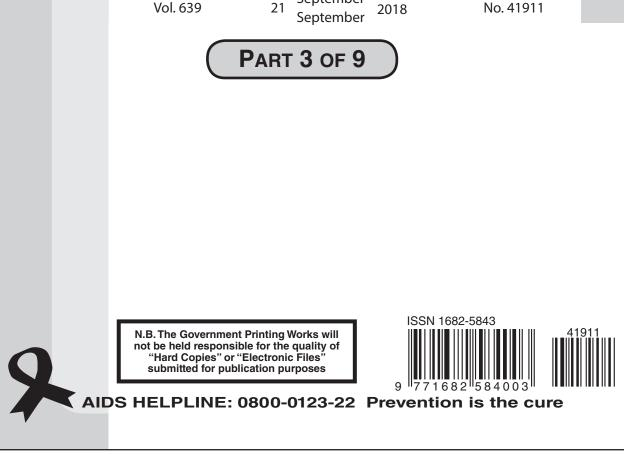
FROM 96 MATIBIDI LOCATION, SITUATED ON ELANDSFONTEIN 435 DISTRICT PILGRIMS REST, THE VEHICLE WILL TRAVEL ALONG R532 TO MOGABA AND THEN TURN ONTO THE R36 AND TRAVEL VIA OHRIGSTAD TO LYDENBURG AT LYDENBURG THE VEHICLE WILL TURN ONTO THE R540 AND TRAVEL TO BELFAST AT BELFAST CONTINUE ON THE N4 VIA MIDDLEBURG PROCEED ALONG N4 TO WITBANK WHERE THE N4 BECOMES THE R22 TAKE THE R22 OFF-RAMP AND TRAVEL TO KINGSWAY AND CONTINUE WITH KINGSWAY TURNING RIGHT INTO HEALD STREET AND PROCEED TO DAVEYTON MAIN TAXI RANK, DAVEYTON DISTRICT BENONI AT EKURHULENI METROPOLITAN MUNICIPALITY IN GAUTENG PROVINCE.

- 7.1.1.1 Daveyton Central (Daveyton Central) (Origin), Burgersfort Taxi Rank (Destination) -GPEMM(BTALD)0147(1000P85000ZA10198850)FROM DAVEYTON CBD TAXI RANK LOAD ,TURN RIGHT INTO EISELEN STREET,PROCEED STRAIGHT AND JOIN HEALD STREET, TURN RIGHT INTO KINGSWAY STREET, TURN LEFT INTO PAUL KRUGER ROAD R51, TURN LEFT INTO N12 WITBANK, PROCEED STRAIGHT AND JOIN N4,PROCEED STRAIGHT AND PASS TOLL GATE,TURN LEFT INTO VAN DYKSDRIFT,TURN RIGHT INTO HOSPITAL ROAD,PROCEED STRAIGHT INTO CHURCH STREET,TURN RIGHT INTO COWAN NTULI STREET,TURN LEFT INTO MEYER STREET,PROCEED STRAIGHT INTO R555,PROCEED STRAIGHT AND PASS STEELPOORT, TURN RIGHT INTO R555,TURN LEFT INTO BURGESFORT TAXI RANK DROP OFF AND LOAD AND RETURN BACK SAME ROUTE TO DAVEYTON CBD TAXI RANK.
- 7.1.1.1 BENONI STATION TAXI RANK (Origin), Piet Retief (Piet Retief) (Destination) -GPEMM(BTALD)0141(1000P18201I410198861)FROM BENONI STATION TAXI RANK LOAD, TURN LEFT INTO LUTON ROAD, TURN RIGHT INTO LIVERPOOL ROAD, TURN LEFT INTO LANCASTER ROAD,TURN LEFT INTO R23,TURN RIGHT INTO MAIN REEF ROAD, TURN RIGHT INTO R51,TURN LEFT INTO FOURTH STREET,TURN LEFT INTO R29,ERMELO ROAD,PROCEED STRAIGHT AND PASS BETHAL N17,PROCEED STRAIGHT INTO ERMELLO R29,PROCEED STRAIGHT AND TURN RIGHT INTO PIET RETIEF ,TURN RIGHT INTO VOORTREKKER STREET INTO PIET RETIEF TAXI RANK DROP OFF AND LOAD AND RETURN BACK SAME ROUTE TO BENONI STATION TAXI RANK.
- 7.1.1.1 DUNSWART STATION TAXI RANK (Origin), Dennilton (Greater Groblersdal Rural) (Destination) -GPEMM(BTALD)0145(1001JS5200UX10198863)FROM DUNSWART STATION TAXI RANK LOAD, TURN LEFT INTO COMMISIONER STREET,TURN RIGHT INTO MAIN REEF,PROCEED STRAIGHT INTO PRINCESS, PROCEED STRAIGHT AND JOIN NEW MODDER ROAD,TURN LEFT INTO SNAKE ROAD,INTO PRETORIA ROAD, PROCEED STRAIGHT INTO R25 (BAPSFONTEIN),PROCEED STRAIGHT AND PASS BRONKHORSTPRUIT,PROCEED STRAIGHT AND PASS VERENA DROP OFF ALONG THE ROUTE,PROCEED STRAIGHT INTO DENNILTON, TURN RIGHT INTO DENNILTON TAXI RANK DROP OFF AND LOAD AND RETURN SAME ROUTE TO DUNSWART STATION AXI RANK.

# **CONTINUES ON PAGE 258 - PART 3**

This gazette is also available free online at www.gpwonline.co.za





- 7.1.1.2 Daveyton Central (Daveyton Central) (Origin), Bushbuckridge (Bushbuckridge Rural) (Destination) -GPEMM(BTALD)0144(1000P8820AMP10198781)FROM DAVEYTON CBD TAXI RANK LOAD ,TURN RIGHT INTO EISELEN STREET,PROCEED STRAIGHT AND JOIN HEALD STREET, TURN RIGHT INTO KINGSWAY STREET, TURN LEFT INTO PAUL KRUGER ROAD R51, TURN LEFT INTO N12 WITBANK, PROCEED STRAIGHT AND JOIN N4,TURN LEFT INTO R40 WHITE RIVER,DROP OFF ALONG THE ROUTE,PROCEED STRAIGHT WITH R40 TO HAZYVIEW DROP OFF,PROCEED STRAIGHT INTO PAULIAN DRO OFF,PROCEED STRAIGHT WITH R40 TO BUSHBUCKRIDGE TAXI RANK DROP OFF AND LOAD AND RETURN BACK SAME ROUTE TO DAVEYTON CBD TAXI RANK.
- 7.1.1.2 BENONI STATION TAXI RANK (Origin), Jane Furse Taxi rank(Ngwaritsi) (Destination) -GPEMM(BTALD)0143(1000P15000ZM10198782)FROM BENONI STATION RAXI RANK LOAD TURN LEFT INOT LUTON ROAD TURN RIGHT INTO LIVERPOOL ROAD TURN LEFT IOHARPUR STREET TURN RIGHT INO VOORTREEKEER TURN LEFT IO SNAKE ROAD PROCEED STRAIGHT ADNJOIN PRETORIA ROAD PROCEED STRAIGHT INO BAPSFONTEIN R25 PROCEED STRAIGHT INTO BRONKHORSTSPRUIT PROCEES INO DENNILTON PROCEED STRAIGHT INO GROBLESDAL PROCEED INTO STRAIGHT INO MOTETEMA PROCEED STRAIGHT INO TEFELKOP PROCEED STRAIGHT INTO MOSTERLOOS PROCEED STRAIGHT INO VLEISBOOM (MALAITA) PROCEED STRAIGHT INO NEBO PROCEED STRAIGHT INO GLENCOWIE PROCEED STRAIGHT INTO JANE FURSE TAXI RANK DROP OFF AND LOAD AND RETURN BACK SME ROUTE TO BENONI STATION TAXI RANK. KRUGER ROAD R51 TURN LEFT INTO N12 WITBANK PROCEED STRAIGHT AND JOIN N4 TURN LEFT INTO R40 WHIT RIVER DROP OFF ALONG THE ROUTE PROCEED STRAIGHT WITH R40 TO RETURN BACK SAME ROUTE TO DAVEYTON CBD TAXI RANK.
- 7.1.1.2 Daveyton Central (Daveyton Central) (Origin), Umtata Main Rank (Destination) -GPEMM(BTALD)0120(1000P830014B10198779)FROM DAVEYTON CBD TAXI RANK LOAD, TURN RIGHT INTO EISELEN STREET, PROCEED STRAIGHT INTO HEALD STREET, TURN RIGHT INTO KINGSWAY ROAD, TURN LEFT INTO PAUL KRUGER ROAD R51, TURN RIGHT INTO N12, TURN LEFT INTO N1, TURN RIGHT INTO 12, PROCEED STRAIGHT AND PASS THE FOLLOWING TOWNS SASOL, KROONSTAD, VENTERSBURG,WYNBURG,BLOEMFONTEIN, RIEDERSBURG,SMITHFIELD,ROUXVILLE,PROCEED STRAIGHT INTO ALIWAL NORTH, DROP OFF,PROCEED STRAIGHT INTO JAMESTOWN DROP OFF,PROCEED STRAIGHT INTO DODRECHT DROP OFF,PROCEED STRAIGHT INTO INDWE DROP OFF, PROCEED STRAIGHT INTO ELLIOT DROP OFF, PROCEED STRAIGHT INTO CALA DROP OFF,PROCEED STRIAGHT INTO ENGCOBO, DROP OFF,PROCEED STRAIGHT INTO UMTATA EAGLES TEMPORARY ALLOCATED TAXI RANK, DROP OFF AND LOD AND RETURN BACK SAME ROUTE TO DAVEYTON CBD TAXI RANK.
- 7.1.1.2 Daveyton Central (Daveyton Central) (Origin), Umtata Main Rank (Destination) -GPEMM(BTALD)0120A1(1000P830014B10198780)FROM DAVEYTON CBD TAXI RANK LOAD, TURN RIGHT INTO EISELEN STREET, PROCEED STRAIGHT INTO HEADLD STREET, TURN RIGHT INTO KINGSWAY ROAD, TURN LEFT INTO PAUL KRUGER ROAD R51, TURN RIGHT INTO N12, PROCEED STRAIGHT AND PASS HEIDELBURG, VILLIERS, WARDEN, HARRY SMITH, ESCOURT, MOOI RIVER, HOWICK, OFF RAMP INTO R99, TURN RIGHT INTO PIETERMARITZBURG, PROCEED STRAIGHT AMND PASS THE FOLLWING TOWNS RICHMOND, IXOPO, DROP OFF, PROCEED STRAIGHT AINOT UM, ZIMKHULU TAXI RANK DROP OFF, PROCEED STRAIGHT INTO KOKSTAD, DROP OFF, PROCEED STRAIGHT INTO MOUNT AYLIFF, DROP OFF, PROCEED STRAIGHT INTO MOUNT FRERE, DROP OFF, PROCEED STRAIGHT INTO QUMBU DROP OFF, PROCEED STRAIGHT INTO TSOLO DROP OFF, PROCEED STRAIGHT AND TURN RIGHT INTO MADEIRA STREET INTO EAGLES STREET TEMPORARY ALLOCATED TAXI RANK AND RETUIRN BACK SAME ROUTE TO DAVEYTTON CBD TAXI RANK.
- 7.1.1.2 Benoni Taxi Rank (Origin), Leporogong(Lebowakgomo) (Lepelle-Nkumpi Rural) (Destination) -GPEMM(BTALD)0138B(1000XP520ALB10198777)FROM BENONI STATION TAXI RANK LOAD,ITURN LEFT INTO LUTON ROAD,TURN LEFT INTO LIVERPOOL ROAD, TURN RIGHT INTO HAPUR AVENUE,TURN LEFT INTO BUNYAN STREET,PROCEED STRAIGHT AND JOIN GREAT NORTH, TURN RIGHT INTO HIGH ROAD,TURN RIGHT INTO R21,OFF-RAMP AND TURN RIGHT INTO N1, OFF-RAMP AND TURN RIGHT INTO SETTLERS, PROCEED STRAIGHT AND PASS ROADTAN, ZEBEDIELA, GROOTHOEK, TURN RIGHT TO LEBOWA-KGOMO, HABAKUK CHIKOANE TAXI RANK DROP OFF AND LOAD AND RETURN BACK SAME ROUTE TO BENONI STATION TAXI RANK.
- 7.1.1.2 BENONI STATION TAXI RANK (Origin), Kwamhlanga (Kwamahlanga) (Destination) -GPEMM(BTALD)0101(1000P18201D610198778)FROM BENONI STATION TAXI RANK LOAD,PROCEED STRAIGHT INTO LUTON ROAD,TURN LEFT INTO LIVERPOOL ROAD,TURN RIGHT INTO HARPUR AVENUE,TURN RIGHT INTO VOORTREKKER STREET,TURN LEFT INTO RANGEVIEW ROAD,PROCEED STRAIGHT AND JOIN SNAKE ROAD,PROCEED STRAIGHT AND JOIN PRETORIA ROAD,PROCEED STRAIGHT AND JOIN R25,BAPSFONTEIN ROAD,TURN LEFT INTO R568,PROCEED STRAIGHT INTO EKANGALA DROP OFF ALONG THE ROUTE,PROCEED STRAIGHT INTO KWAMHLANGA DROP OFF ALONG THE ROUTE, PROCEED STRAIGHT AND TURN RIGHT INTO KWA MHLANGA TAXI RANK DROP OFF AND LOAD AND RETURN BACK SAME ROUTE TO BENONI STATION TAXI RANK.

- 7.1.1.2 DAVEYTON MAIN TAXI RANK (Origin), SPRINGS STATION MAIN TAXI RANK (Destination) -GPEMMBTA0142(1000P81000OS00051301)FROM DAVEYTON STATION TAXI RANK LOAD,TURN RIGHT INTO EISELEN STREET, PROCEED STRAIGHT INTO HEALD ROAD,TURN RIGHT INTO KINGSWAY ROAD,TURN LEFT INTO R51 PAUL KRUGER ROAD,TURN LEFT INTO FOURTH AVENUE DROP OFF AND LOAD,TURN RIGHT INTO FIRST AVENUE DROP OFF AND LOAD,TURN LEFT INTO FIRST STREET DROP OFF AND LOAD,PROCEED STRAIGHT INTO SPRINGS STATION TAXI RANK DROP OFF AND LOAD AND RETURN BACK SAME ROUTE TO DAVEYTON MAIN TAXI RANK.
- 7.1.1.2 DUNSWART STATION TAXI RANK (Origin), KINGSWAY TAXI RANK (Destination) -GPEMMBTA0151(1000J31000P500051302)FROM DUNSWART STATION TAXI RANK LOAD, TURN LEFT INTO LINCOLN STREET, TURN RIGHT INTO BENLEY STREET, TURN LEFT INTO READING ROAD, TURN LEFT INTO LANCASTER STREET, TURN LEFT INTO R23, TURN RIGHT INTO MAIN REEF ROAD, TURN LEFT INTO R29, TURN LEFT INTO R51, DROP OFF AND LOAD, TURN LEFT INTO KINGSWAY TAXI RANK DROP OFF LOAD AND RETURN BACK SAME ROUTE TO DUNSWART STATION TAXI RANK.
- 7.1.1.2 DAVEYTON MAIN TAXI RANK (Origin), MAMELODI DENNEBOOM TAXI RANK (Destination) -GPEMMBTA0136(1000P81000PM10051299)FROM DAVEYTON MAIN TAXI RANK LOAD, TURN LEFT INTO EISELEN STREET, TURN LEFT INTO TURTON STREET PROCEED STRAIGHT AND JOIN LURRIE ROAD, TURN RIGHT INTO KERK STREET, TURN LEFT INTO GELDENHUIS ROAD, TURN RIGHT INTO R25 BAPSFONTEIN ROAD, TURN LEFT INTO WAPADRAND LYNWOOD ROAD, PROCEED STRAIGHT INTO SIMON VERMOOD ROAD, TURN RIGHT INTO WATLOO ROAD TURN RIGHT INTO TSAMAYA ROAD, TURN RIGHT INTO MAMELODI DENNEBOOM TAXI RANK DROP 0FF AND LOAD AND RETURN BACK SAME TO DAVEYTON MAIN TAXI RANK.
- 7.1.1.2 NORTHMEAD MALL TAXI RANK (Origin), DAVEYTON MAIN TAXI RANK (Destination) -GPEMMBTA0139(1000J41000P800051300)FROM NORTHMEAD MALL TAXI RANK LOAD, PROCEED STRAIGHT INTO SECOND STREET, TURN LEFT INTO FIFTH STREET, TURN RIGHT INTO SNAKE ROAD, TURN LEFT INTO N12, OFF-RAMP AND TURN LEFT INTO R51 PAUL KRUGER ROAD, TURN RIGHT INTO KINGSWAY ROAD, TURN LEFT INTO HEALD ROAD DROP OFF AND LOAD, TURN LEFT INTO PASWANE STREET DROP OFF AND LOAD, TURN LEFT INTO NGOMANE STREET DROP OFF AND LOAD, TURN RIGHT INTO SEHOKO STREET DROP OFF AND LOAD, PROCEED STRAIGHT INTO SIGALO STREET DROP OFF AND LOAD ALONG THE ROUTE, PROCEED STRAIGHT INTO TONGA STREET DROP 0FF ALONG THE ROUTE ,PROCEED STRAIGHT INTO RAMZA STREET DROP OFF AND LOAD ALONG THE ROUTE PROCEED STRAIGHT INTO DUNGENI STREET DROP OFF AND LOAD ALONG THE ROUTE, TURN RIGHT INTO GUMEDE STREETDROP OFF AND LOAD ALONG THE ROUTE, PROCEED STRAIGHT INTO TURTON STREET DROP OFF AND LOAD, PROCEED STRAIGHT INTO MOCKE STREET DROP OFF AND LOAD ALONG THE ROUTE, PROCEED STRAIGHT INTO EISELEN STREET DROP OFF AND LOAD, TURN RIGHT INTO SEYISO STREET DROP OFF AND LOAD, TURN RIGHT INTO MOLOKO STREET DROP OFF AND LOAD, TURN RIGHT INTO INAMA STREET DROP OFF AND LOAD, TURN LEFT INTO EISELEN STREET DROP OFF AND LOAD ALONG THE ROUTE, PROCEED STRAIGHT INTO DAVEYTON MAIN TAXI RANK DROP OFF AND LOAD AND RETURN BACK SAME ROUTE TO NORTHMEAD MALL TAXI RANK.
- 7.1.1.3 DAVEYTON CENTRAL TAXI RANK (Origin), FARAMEYER HOSPITAL ROAD TAXI RANK (Destination) -GPEMMBTA0108(1000P81000KP00051280)FROM DAVEYTON CENTRAL TAXI RANK LOAD,PROCEED STRAIGHT INTO TURTON STREET,PROCEED STRAIGHT AND JOIN LURRIE ROAD,TURN LEFT INTO KERK STREET,PROCEED STRAIGHT INTO KINGSWAY ROAD, TURN RIGHT INTO PUTFONTEIN, PROCEED STRAIGHT INTO N12,TURN LEFT INTO TOM JONES STREET,TURN RIGHT INTO GREAT NORTH ROAD,TURN LEFT INTO MAIN ROAD,TURN RIGHT INTO BAILEY ROAD,PROCEED STRAIGHT AND JOIN MERCURY STREET,TURN RIGHT INTO SOUTHY STREET,PROCEED STRAIGHT INTO KEI STREET,PROCEED STRAIGHT INTO HOSPITAL ROAD TURN LEFT INTO HOSPITAL TAXI RANK DROP OFF AND LOAD AND RETURN BACK SAME ROUTE TO DAVEYTON CENTRAL TAXI RANK.
- 7.1.1.3 LAKESIDE TAXI RANK (Lake Side Mall) (Origin), NORTHMEAD TAXI RANK (Destination) -GPEMMBTA0109(1000P21000J400051281)FROM BENONI LAKESIDE TAXI RANK LOAD, PROCEED STRAIGHT INTO KEMPSTON STREET, TURN RIGHT INTO VOORTREKKER STREET, PROCEED STRAIGHT AND JOIN SEVENTH STREET, TURN RIGHT INTO WEBB STREET, PROCEED STRAIGHT AND JOIN HANNEKOM STREET, TURN LEFT INTO OAK STREET, PROCEED STRAIGHT AND JOIN BENONI ROAD, TURN RIGHT INTO QUEENSBERRY STREET DROP OFF AND LOAD, TURN LEFT AND TURN RIGHT INTO HIGH ROAD, PROCEED STRAIGHT INTO GREAT NORTH ROAD DROP OFF AND LOAD, TURN RIGHT INTO BAILEY STREET DROP OFF AND LOAD, PROCEED STRAIGHT INTO STOCKROSS STREET, PROCEED STRAIGHT INTO SOUTHY STREET DROP OFF AND LOAD, PROCEED STRAIGHT INTO MAIN ROAD, PROCEED STRAIGHT INTO NORTHMEAD TAXI RANK DROP OFF AND LOAD AND RETURN BACK SAME ROUTE BACK TO BENONI LAKESIDE TAXI RANK.
- 7.1.1.3 LAS VEGAS TAXI RANK (ETWATWA) (Origin), ATLAS TAXI RANK (Destination) -GPEMMBTA0135(1000PE1205LI00051298)FROM LASVEGAS TAXI RANK(ETWATWA) LOAD, TURN LEFT INTO EISELEN STREET, TURN RIGHT INTO MADIKIZELA STREET, TURN RIGHT INTO HOLLFONTEIN ROAD, TURN RIGHT INTO N12, OFF RAMP AND TURN RIGHT INTO ATLAS ROAD DROP OFF AND LOAD, TURN RIGHT INTO FINCH ROAD, TURN LEFT INTO FINCH ROADAT ATLAS TAXI RANK DROP OFF AND LOAD AND RETURN BACK SAME ROUTE TO LASVEGAS TAXI RANK(ETWATWA).

- 7.1.1.3 DAVEYTON CENTRAL TAXI RANK (Origin), ETWATWA EAST LASVEGAS TAXI RANK (Destination) -GPEMMBTA0158(1000P61001JI00051307)FROM DAVEYTON MAIN TAXI RANK LOAD, TURN LEFT INTO EISELEN STREET,TURN RIGHT INTO EISELEN STREET,TURN LEFT INTO KOPPIE MOTIBANG STREET DROP OFF AND LOAD,PROCEED STRAIGHT INTO LONDON CITY STREET DROP OFF AND LOAD,TURN LEFT INTO NGUNGUNYANE STREET DROP OFF AND LOD,TURN RIGHT ITO EMPILWENI STREET DROP OFF AND LOAD,PROCEED STRAIGHT INTO STATION STREET DROP OFF AND LOAD,TURN LEFT INTO EISELEN STREET DROP OFF AND LOAD,TURN LEFT INTO CHRIS HANI DRIVE DROP OFF AND LOAD, TURN RIGHT INTO MADIKIZELA ROAD DROP OFF AND LOAD,TURN RIGHT INTO GUINEA FOUL STREET DROP OFF AND LOAD,PROCEED STRAIGHT INTO MAIN STREET DROP OFF AND LOAD,TURN LEFT INTO EISELEN STREET DROP OFF AND LOAD TURN RIGHT INTO ETWATWA EAST (LASVEGAS) TAXI RANK DROP OFF AND LOAD AND RETURN BACK SAME ROUTE TO DAVEYTON MAIN TAXI RANK.
- 7.1.1.3 BENONI STATION TAXI RANK (Origin), Polokwane Indian Centre Taxi rank (Destination) -GPEMM(BTA-LD)0137(1000P150023G10198710)BENONI STATION TAXI RANK TO POLOKWANE TAXI RANK FROM BENONI STATION TAXI RANK LOAD,TURN RIGHT INTO LUTON ROAD,TURN LEFT INTO LIVERPOOL STREET,TURN RIGHT INTO HARPUR STREET,TURN LEFT INTO BUNYAN STREET,PROCEED STRAIGHT AND JOIN GREAT NORTH,TURN RIGHT INTO HIGH ROAD,PROCEED STRAIGHT AND JOIN R23,TURN RIGHT INTO R21,OFF RAMP INTO NI NORTH,TURN LEFT INTO R101,PROCEED STRAIGHT AND PASS NABOOMSPRUIT,POTGIETERRUS,PROCEED STRAIGHT WITH R101, PROCEED STRAIGHT INTO POLOKWANE TOWNLANDS,TURN RIGHT INTO POLOKWANE TAXI RANK DROP OFF AND LOAD AND RETURN BACK SAME ROUTE TO BENONI STATION TAXI RANK.
- 7.1.1.3 LAKESIDE TAXI RANK (Lake Side Mall) (Origin), SEYISO & EISELEN STREET TEMPORARY ALLOCATED TAXI RANK (DAVEYTON) (Destination) - GPEMMBTA0103A5(1000P21000P800051272)FROM TEMPORARY ALLOCATED TAXI RANK NEXT TO LAKESIDE MALL IN BENONI LOAD,TURN RIGHT INTO VOORTREKKER STREET,PROCEED STRAIGHT AND JOIN 7TH STREET,TURN RIGHT INTO 5TH STREEET,TURN LEFT INTO 2ND STREET DROP OFF AND LOAD,TURN RIGHT INTO ELEVENTH STREET DROP OFF AND LOAD,TURN LEFT INTO PRETORIA ROAD DROP OFF AND LOAD,TURN RIGHT INTO SPRINGS ROAD R51 DROP OFF AND LOAD,TURN RIGHT INTO CONCOURT STREET/SENTRAST STREET DROP OFF AND LOAD,TURN LEFT INTO TOTIUS STREET DROP OFF AND LOAD,TURN RIGHT AND JOIN SPRINGS ROAD DROP OFFAND LOAD,TURN RIGHT INTO KINGSWAY ROAD DROP OFF AND LOAD,TURN LEFT INTO HEALD STREET, DROP OFF AND LOAD AND PROCEED STRAIGHT INTO VARIOUS ALTERNATIVES,DROP OFF AND LOAD AND RETURN BACK TO LAKESIDE TAXI RANK.
- 7.1.1.3 SEYISO & EISELEN STREET TEMPORARY ALLOCATED TAXI RANK (DAVEYTON) (Origin), BENONI TRAFFIC CIRCLE CORNER OF LIVERPOOL, BIRNMINGHAM & READING STREET (Destination) GPEMMBTA0104(1000P81000XP00051273)FROM SEYISO & EISELEN TEMPORARY ALLOCATED TAXI RANK LOAD, TURN RIGHT INTO MOCKE STREET, TURN RIGHT5 INTO EISELEN STREET, PROCEED STRAIGHT INTO HEALD STREET, PROCEED STRAIGHT INTO DAVEYTON ROAD, TURN RIGHT INTO NEW MODDER ROAD, TURN RIGHT INTO AMPHILL AVENUE DROP OFF AND LOAD ALONG THE ROUTE, PROCEED STRAIGHT INTO KIMBOLTON ROAD DROP OFF ANHD LOAD ALONG THE ROUTE, PROCEED STRAIGHT INTO LIVERPOOL ROAD, TURN RIGHT INTO LUTON ROAD DROP OFF AND LOAD ALONG THE ROUTE, PROCEED STRAIGHT INTO LIVERPOOL ROAD, TURN RIGHT INTO LUTON ROAD DROP OFF AND LOAD ALONG THE ROUTE, PROCEED STRAIGHT AND TURN LEFT INTO BIRMINGHAM ROAD DROP OFF AND LOAD, PROCEED STRAIGHT INTO TRAFRIC CIRCLE CORNER OF LIVERPOOL, BIRMINGHSAM AND READING STREET DROP OFF AND LOAD AND RETRUN BACK SAME ROUTE TO SEYISO & EISELEN TEMPORARY ALLOCATED TAXI RANK. ORIGIN & DESTINATION VISA VERSA???????
- 7.1.1.3 BARCELONA TAXI RANK (Origin), RYNFIELD TEMPORARY ALLOCATED TAXI RANK (Destination) -GPEMMBTA0155(1000PD1203E900051305)FROM BARCELONA TAXI RANK LOAD, PROCEED STRAIGHT INTO MORGAN MTEBATEBA ROAD, PROCEED STRAIGHT INTO DURANT ROAD, PROCEED STRAIGHT INTO SPRINGS ROAD DROP OFF AND LOAD, TURN LEFT INTO PRETORIA ROAD DROP OFF AND LOAD, PROCEED STRAIGHT INTO HASSIE PARK IN RYNFIELD DROP OFF AND LOAD AND RETURN BACK SAME ROUTE TO BARCELONA TAXI RANK.
- 7.1.1.3 DAVEYTON MAIN TAXI RANK (Origin), PRETORIA LONG DISTANCE TAX RANK (Destination) -GPEMMBTA0156(1000P81001FJ10051306)FROM DAVEYTON TAXI RANK LOAD,PROCEED STRAIGHT INTO EISELEN STREET,TURN LEFT INTO TURTON STREET,PROCEED STRAIGHT INTO LURRIE ROAD,TURN RIGHT INTO KERK STREET,TURN LEFT INTO GELDENHUIS STREET R32,PROCEED STRAIGHT INTO BIRCH ROAD,PROCEED STRAIGHT AND JOIN ELMA ROAD,PROCEED STRAIGHT AND JOIN THIRD STREET,TURN RIGHT INTO R23,TURN RIGHT INTO R21,PROCEED STRAIGHT INTO MANDELA DRIVE,TURN LEFT INTO BOSMAN STREET,PROCEED STRAIGHT INTO PRETORIA LONG DISTANCE TAXI RANK DROP OFF AND LOAD,AND RETURN BACK SAME ROUTE TO DAVEYTON TAXI RANK.
- 7.1.1.3 ETWATWA WEST TAXI RANK (Origin), BENONI TRAFFIC CIRCLE CORNER OF LIVERPOOL, BIRNMINGHAM & READING STREET (Destination) - GPEMMBTA0116A2(1001JI1000XP00051289)FROM BARCELONA TAXI RANK LOAD,PROCEED STRAIGHT INTO ETWATWA WEST TAXI RANK LOAD,PROCEED STRAIGHT INTO KOPIE MOTEBANG AVENUE,TURN RIGHT INTO HOLLFONTEIN ROAD,TURN RIGHT INTO N12,OFF RAMP INTO SNAKE ROAD,TURN RIGHT INTO NEW MODDER ROAD,PROCEED STRAIGHT AND JOIN AMPHILL ROAD DROP OFF

AND LOAD, TURN LEFT INTO KIMBOLTON ROAD DROP OFF AND LOAD, PROCEED STRAIGHT AND JOIN LIVERPOOL ROAD, TURN RIGHT INTO LURTON ROAD DROP OFF AND LOAD, TURN LEFT INTO BIRMINGHAM ROAD DROP OFF AND LOAD, PROCEED STRAIGHT INTO TRAFFIC CIRCLE AT BIRMINGHAM, LIVERPOOL AND READING STREET DROP OFF AND LOAD AND RETURN BACK SAME ROUTE TO ETWATWA WEST TAXI RANK.

- 7.1.1.4 LAS VEGAS TAXI RANK (ETWATWA) (Origin), SPRINGS STATION MAIN TAXI RANK (Destination) -GPEMMBTA0132(1000BX1000P500050993)FROM LASVEGAS TAXI RANK (ETWATWA) LOAD,TURN LEFT INTO EISELEN STREET,TURN RIGHT INTO R555, PROCEED STRAIGHT INTO PANSY STREET,PROCEED STRAIGHT INTO MAIN WELGEDACHT DROP OFF AND LOAD,TURN LEFT INTO R29 SPRINGS ROAD DROP OFF AND LOAD,TURN RIGHT INTO SECOND STREET DROP OFF AND LOAD,PROCEED STRAIGHT INTO SPRINGS STATION TAXI RANK DROP OFF AND LOAD AND RETURN BACK SAME ROUTE TO LASVEGAS TAXI RANK(ETWATWA).
- 7.1.1.4 ACTONVILLE CIRCLE TAXI RANK (Origin), KINGSWAY TAXI RANK (Destination) -GPEMMBTA0153(1000BW1000P500051303)FROM ACTONVILLE CIRCLE TAXI RANK LOAD,PROCEED STRAIGHT INTO READING ROAD,TURN LEFT INTO LANCASTER ROAD,TURN LEFT INTO R23,TURN RTGHT INTO MAIN REEF ROAD,TURN LOEFT INTO R29,TURN LEFT INTO R51, DROP OFF AND LOAD,TURN LEFT INTO KINGSWAY TAXI RANK DROP OFF AND LOAD AND RETURN BACK SAME ROUTE TO ACTONVILLE CIRCLE TAXI RANK.
- 7.1.1.4 MAHAMBA TAXI RANK (Origin), KINGSWAY TAXI RANK (Destination) -GPEMMBTA0154(1000BX1000P500051304)FROM APEX INDUSTRIAL TEMPORARY ALLOCATED TAXI RANK LOAD, PROCEED STRAIGHT INTO APEX STREET, TURN RIGHT INTO DE TROIT ROAD, PROCEED STRAIGHT INTO APEX ROAD, TURN LEFT INTO MAIN REEF ROAD, TURN RIGHT INTO R29, TURN LEFT INTO R51 DROP OFF AND LOAD, TURN LEFT INTO KINGSWAY TAXI RANK DROP OFF AND LOAD AND RETURN BACK SAME ROUTE TO APEX INDUSTRIAL TEMPORARY ALLOCATED TAXI RANK.,
- 7.1.1.4 BENONI STATION TAXI RANK (Origin), OAKMOOR A (OAKMOOR STATION) (Destination) -GPEMMBTA0121(1000P11000J00050997)FROM BENONI STATION TAXI RANK LOAD, TURN LEFT INTO LURTON ROAD, TURN LEFT INTO LIVERPOOL ROAD, TURN RIGHT INTO HARPUR AVENUE, TURN LEFT INTO BUNYAN STREET, PROCEED STRAIGHT INTO GREAT NORTH ROAD, TURN RIGHT INTO HIGH ROAD, PROCEED STRAIGHT INTO R23, TURN RIGHT INTO WORTHS STREET, TURN LEFT INTO OAKMORE STATION TAXI RANK DROP OFF AND LOAD AND RETURN BACK SAME ROUTE TO BENONI STATION TAXI RANK.
- 7.1.1.4 LAKESIDE TAXI RANK (Lake Side Mall) (Origin), SEYISO & EISELEN STREET TEMPORARY ALLOCATED TAXI RANK (DAVEYTON) (Destination) - GPEMMBTA0103(1384361A2UYM00050996)FROM TEMPORARY ALLOCATED TAXI RANK NEXT TO LAKESIDE MALL IN BENONI LOAD, TURN LEFT INTO VOORTREKKER STREET, TURN LEFT INTO KEMPSTON STREET, TURN RIGHT INTO WILLSTEAD STREET, TURN LEFT INTO PRINCESS STREET, PROCEED STRAIGHT AND JOIN NEW MODDER ROAD, TURN LEFT INTO DAVEYTON ROAD, PROCEED STRAIGHT INTO HEALD STREET DROP OFF AND LOAD, PROCEED STRAIGHT INTO MATHEWSON STREET DROP OFF AND LOAD, PROCEED STRAIGHT INTO PHASWANA STREET DROP OFF AND LOAD, PROCEED STREET INTO NGOMANE STREET DROP OFF AND LOAD, PROCEED STRAIGHT INTO MPISANE STREET DROP OFF AND LOAD.PROCEED STRAIGHT INTO TRAFFIC CIRCLE DROP OFF AND LOAD.PROCEED STRAIGHT INTO EISELEN STREEET DROP OFF AND LOAD, PROCEED STRAIGHT INTO DAVEYTON MALL TAXI RANK DROP OFF AND LOAD, PROCEED STRAIGHT INTO EISELEN AND DUNGENI STREET DROP OFF AND LOAD, PROCEED STRAIGHT INTO WESLEY, PROCEED STRAIGHT INTO GUMEDE STREET, PROCEED STRAIGHT INTO THITHA THEATRE DROP OFF AND LOAD, PROCEED STRAIGHT INTO TUTON STREET DROP OFF AND LOAD, PROCEED STRAIGHT INTO CATHOLIC CHURCH DROP OFF AND LOAD, PROCEED STRAIGHT INTO GUMBI STREET DROP OFF AND LOAD PROCEEED STRAIGHT INTO KWA KHUMALO SHOP DROP OFF AND LOAD PROCEED STRAIGHT INTO POLONY PASSAGE DROP OFF AND LOAD , PROCEED STRAIGHT INTO NKABINDE STREET DROP OFF AND LOAD, PROCEED STRAIGHT INTO BHEKUZULU AND EISELEN STREET DROP OFF AND LOAD, PROCEED STRAIGHT INTO INAMA STREET DROP OFF AND LOAD, PROCEED STRAIGHT INTO SEVISO AND EISELEN TEMPORARY ALLOCATED TAXI RANK DROP- OFF AND LOAD AND RETURN BACK SAME ROUTE TO LAKESIDE TAXI RANK.
- 7.1.1.4 LAS VEGAS TAXI RANK (ETWATWA) (Origin), SPRINGS STATION MAIN TAXI RANK (Destination) -GPEMMBTA0124(1000PE1000OS00051000)FROM LASVEGAS TAXI RANK (ETHWATHWA) LOAD, TURN LEFT INTO EISELEN STREET, TURN RIGHT INTO R555, PROCEED STRAIGHT INTO PANSY STREET, PROCEED STRAIGHT INTO MAIN WELGEDACHT DROP OFF AND LOAD, TURN LEFT INTO R29 SPRINGS ROAD DROP OFF AND LOAD, TURN RIGHT INTO SECOND STREET DROP OFF AND LOAD, PROCEED STRAIGHT INTO SPRINGS STATION TAXI RANK DROP OFF AND LOAD AND RETURN BACK SAME ROUTE TO LASVEGAS TAXI RANK(ETHWATHWA).
- 7.1.1.4 LAS VEGAS TAXI RANK (ETWATWA) (Origin), ATLASVILLE TAXI RANK (Destination) -GPEMMBTA0126(1000PE1205LI00051004)FROM LASVEGAS TAXI RANK(ETWATWA) LOAD, TURN LEFT INTO EISELEN STREET, TURN RIGHT INTO MADIKIZELA STREET, TURN RIGHT INTO HOLLFONTEIN ROAD, TURN RIGHT INTO N12, OFF RAMP AND TURN RIGHT INTO ATLAS ROAD DROP OFF AND LOAD, TURN RIGHT INTO FINCH ROAD, TURN LEFT INTO FINCH ROAD DROP OFF AND LOAD AND RETURN BACK SAME ROUTE TO ETWATWA TAXI RANK (ETWATWA).

- 7.1.1.4 LAKESIDE TAXI RANK (Lake Side Mall) (Origin), FOURWAY STOP BP GARAGE TEMPORARY ALLOCATED TAXI RANK (BAPSFONTEIN) (Destination) - GPEMMBTA0110(1000P21000P800051282)FROM BENONI LAKESIDE TAXI RANK LOAD, TURN RIGHT INTO VOORTREKKER STREET, PROCEED AND JOIN SEVENTH STREET, TURN RIGHT INTO FIFTH STREET, TURN LEFT INTO PRETORIA ROAD, PROCEED STRAIGHT INTO BAPSFONTEIN FOURWAY STOP BP GARAGE TEMPORARY ALLOCATED TAXI RANK DROP OFF AND LOAD AND RETURN BACK SAME ROUTE TO BENONI LAKESIDE TAXI RANK.
- 7.1.1.4 ETWATWA WEST TAXI RANK (Origin), BENONI TRAFFIC CIRCLE CORNER OF LIVERPOOL, BIRNMINGHAM & READING STREET (Destination) GPEMMBTA0116A1(1001JI1000XP00051288)FROM BARCELONA TAXI RANK LOAD,PROCEED STRAIGHT INTO ETWATWA WEST TAXI RANK LOAD,PROCEED STRAIGHT INTO KOPIE MOTEBANG AVENUE,TURN RIGHT INTO HOLLFONTEIN ROAD,TURN RIGHT INTO N12,OFF RAMP INTO TOM JONES,TURN RIGHT INTO HARPUR STREET DROP OFF AND LOAD,TURN LEFT INTO LIVERPOOL STREET DROP OFF AND LOAD ,TURN LEFT INTO BIRMINGHAM ROAD DROP OFF AND LOAD,PROCEED STRAIGHT INTO BIRMINGHAM ROAD DROP OFF AND LOAD,PROCEED STRAIGHT INTO AND RETURN BACK SAME ROUTE TO ETWATWA WEST TAXI RANK.
- 7.1.1.4 BENONI STATION TAXI RANK (Origin), DAVEYTON MAIN TAXI RANK (Destination) -GPEMMBTA0113(1000XP1001FJ10050974)FROM BENONI STATION TAXI RANK LOAD, TURN LEFT INTO LIVERPOOL ROAD, TURN RIGHT INTO HARPER AVENUE, TURN RIGHT INTO VOORTREKKER STREET, TURN LEFT INTO SNAKE ROAD, TURN RIGHT INTO MAIN REEF ROAD, TURN LEFT INTO DAVEYTON ROAD, PROCEED STRAIGHT AND JOIN HEALD STREET, PROCEED STRAIGHT INTO PHASWANE STREET DROP OFF AND LOAD, PROCEED STRAIGHT INTO NGOMANE STREET DROP OFF AND LOAD, PROCEED STRAIGHT INTO DUNGENI STREET DROP OFF AND LOAD, PROCEED STRAIGHT INTO SEHOKO STREET DROP OFF AND LOAD, PROCEED STRAIGHT INTO MOCKE STREET DROP OFF AND LOAD, PROCEED STRAIGHT INTO RAMZA STREET DROP OFF AND LOAD, PROCEED STRAIGHT INTO SEHOKO STREET DROP OFF AND LOAD, PROCEED STRAIGHT INTO MOCKE STREET DROP OFF AND LOAD, PROCEED STRAIGHT INTO RAMZA STREET DROP OFF AND LOAD, PROCEED STRAIGHT INTO INTO GUMEDE STREET DROP OFF AND LOAD, PROCEED STRAIGHT INTO TURTON STREET DROP OFF AND LOAD, PROCEED STRAIGHT INTO MOLOKO STREET DROP OFF AND LOAD, PROCEED STRAIGHT INTO GUMEDE STREET DROP OFF AND LOAD, PROCEED STRAIGHT INTO TURTON STREET DROP OFF AND LOAD, PROCEED STRAIGHT INTO MOLOKO STREET DROP OFF AND LOAD, PROCEED STRAIGHT INTO EISELEN STREET DROP OFF AND LOAD, TURN LEFT INTO SEYISO STREET, TURN RIGHT INTO MOLOKO STREET , TURN RIGHT INTO INAMA STREET, TURN LEFT INTO EISELEN STREET, PROCEED STRAIGHT INTO DAVEYTON MAIN TAXI RANK DROP OFF AND LOAD AND RETURN BACK SAME ROUTE TO BENONI STATION TAXI RANK.
- 7.1.1.5 BENONI STATION TAXI RANK (Origin), BARCELONA TAXI RANK (Destination) -GPEMMBTA0127(1000P81000PM10051005)FROM BENONI STATION TAXI RANK LOAD, TURN LEFT INTO LURTON ROAD, TURN LEFT INTO LIVERPOOL ROAD, TURN RIGHT INTO HAPUR AVENUE, TURN LEFT INTO BUNYAN STREET, TURN RIGHT INTO N12, OFF-RAMP AND TURN LEFT INTO PUTFONTEIN ROAD DROP OFF AND LOAD, TURN LEFT INTO R51 DROP OFF AND LOAD, PROCEED STRAIGHT INTO DURANT ROAD DROP OFF AND LOAD, PROCEED STRAIGHT INTO MORGAN TEBATABA ROAD DROP OFF AND LOAD, PROCEED STRAIGHT INTO BARCELONA TAXI RANK DROP OFF AND LOAD AND RETURN BACK SAME ROUTE TO BENONI STATION TAXI RANK,
- 7.1.1.5 BENONI STATION TAXI RANK (Origin), KEMPTON PARK STATION TAXI RANK (Destination) -GPEMMBTA0128(1000J41000P800051006)FROM BENONI STATION TAXI RANK LOAD, TURN LEFT INTO LURTON ROAD, TURN LEFT INTO LIVERPOOL ROAD, TURN RIGHT INTO HAPUR AVENUE, TURN LEFT INTO BUNYAN STREET , PROCEED STRAIGHT INTO GREAT NORTH ROAD, POMONA M32, TURN LEFT INTO ALBERTROSS ROAD, TURN RIGHT INTO LANGHOVEN STREET, TURN LEFT INTO CENTRAL AVENUE, TURN LEFT INTO PRETORIA ROAD, TURN RIGHT INTO KEPMTON PARK STATION TAXI RANK DROP OFF AND LOAD AND RETURN BACK SAME ROUTE TO BENONI STATION TAXI RANK.
- 7.1.1.5 BENONI STATION TAXI RANK (Origin), OAKMORE STATION TAXI RANK (Destination) -GPEMMBTA0129(1000P81000OS00051007)FROM BENONI STATION TAXI RANK LOAD, TURN LEFT INTO LURTON ROAD, TURN LEFT INTO LIVERPOOL ROAD, TURN RIGHT INTO HARPUR AVENUE, TURN LEFT INTO BUNYAN STREET, PROCEED STRAIGHT INTO GREAT NORTH ROAD, TURN RIGHT INTO HIGH ROAD, PROCEED STRAIGHT INTO R23, TURN RIGHT INTO WORTHS STREET, TURN LEFT INTO OAKMORE STATION TAXI RANK DROP OFF AND LOAD AND RETURN BACK SAME ROUTE TO BENONI STATION TAXI RANK.
- 7.1.1.5 DAVEYTON MAIN TAXI RANK (Origin), APEX-INDUSTRIES TAXI RANK (Destination) -GPEMMBTA0130(1000J11000P500051009)FROM DAVEYTON TAXI RANK LOAD, TURN RIGHT INTO EISELEN STREET, PROCEED STRAIGHT INTO HEALD STREET, PROCEED STRAIGHT INTO DAVEYTON ROAD, TURN LEFT INTO MAIN REEF ROAD, TURN RIGHT INTO APEX ROAD DROP OFF AND LOAD, TURN LEFT INTO DE TROIT ROAD, TURN RIGHT INTO APEX STREET, IN APEX INDUSTRIES DROP OFF AND LOAD AND RETURN BACK SAME ROUTE TO DAVEYTON TAXI RANK.
- 7.1.1.5 DUNSWART STATION TAXI RANK (Origin), ATLAS TAXI RANK (Destination) -GPEMMBTA0123(1000P81000J400050998)FROM DUNSWART STATION TAXI RANK LOAD, TURN LEFT INTO COMMISIONER STREET, TURN RIGHT INTO MAIN REEF ROAD, TURN LEFT INTO EDWARD STREET DROP OFF AND LOAD, TURN RIGHT INTO SUNNYSIDE STREET DROP OFF AND LOAD, TURN RIGHT INTO LAKEFIELD ROAD DROP OFF AND LOAD, PROCEED STRAIGHT INTO MAIN REEF ROAD DROP OFF AND LOAD , TURN LEFT INTO

FUELED STREET DROP OFF AND L0AD,PROCEED STRAIGHT INTO MERCURY STREET DROP OFF AND LOAD,PROCEED STRAIGHT INTO ATLAS TAXI RANK DROP OFF AND LOAD AND RETURN BACK SAME ROUTE TO DUNSWART STATION TAXI RANK.

- 7.1.1.5 BARCELONA TAXI RANK (Origin), RYNFIELD TEMPORARY ALLOCATED TAXI RANK (Destination) -GPEMMBTA0133(1000PD1203E900050994)FROM BARCELONA TAXI RANK LOAD, PROCEED STRAIGHT INTO MORGAN MTEBATEBA ROAD, PROCEED STRAIGHT INTO DURANT ROAD, PROCEED STRAIGHT INTO SPRINGS ROAD DROP OFF AND LOAD, TURN LEFT INTO PRETORIA ROAD DROP OFF AND LOAD, PROCEED STRAIGHT INTO HASSIE PARK IN RYNFIELD DROP OFF AND LOAD AND RETURN BACK SAME ROUTE TO BARCELONA TAXI RANK.
- 7.1.1.5 DAVEYTON CENTRAL TAXI RANK (Origin), ATLASVILLE TAXI RANK (Destination) -GPEMMBTA0134(1000P81000P700050995)FROM DAVEYTON CENTRAL TAXI RANK LOAD, PROCEED STRAIGHT INTO TURTON STREET, PROCEED STRAIGHT AND JOIN LURRIE ROAD, TURN LEFT INTO KERK STREET, TURN LEFT INTO R51 PAUL KRUGER ROAD, DROP OFF AND LOAD, TURN RIGHT INTO BEDFONTEIN ROAD DROP OFF AND LOAD, TURN RIGHT INTO N12, OFF RAMP AND TURN RIGHT INTO ATLAS ROAD DROP OFF AND LOAD ALONG THE ROUTE, TURN RIGHT INTO FINCH ROAD, TURN LEFT INTO ATLAS TAXI RANK DROP OFF AND LOAD AND RETURN BACK SAME ROUTE TO DAVEYTON CENTRAL TAXI RANK.
- 7.1.1.5 DAVEYTON CENTRAL TAXI RANK (Origin), ATLASVILLE TAXI RANK (Destination) -GPEMMBTA0125(1000P81205LI00051002)FROM DAVEYTON CENTRAL TAXI RANK LOAD,PROCEED STRAIGHT INTO TURTON STREET,PROCEED STRAIGHT AND JOIN LURRIE ROAD,TURN LEFT INTO KERK STREET,TURN LEFT INTO R51 PAUL KRUGER ROAD,DROP OFF AND LOAD,TURN RIGHT INTO BEDFONTEIN ROAD DROP OFF AND LOAD,TURN RIGHT INTO N12,OFF RAMP AND TURN RIGHT INTO ATLAS ROAD DROP OFF AND LOAD ALONG THE ROUTE,TURN RIGHT INTO FINCH ROAD,TURN LEFT INTO ATLAS TAXI RANK DROP OFF AND LOAD AND RETURN BACK SAME ROUTE TO DAVEYTON CENTRAL TAXI RANK.
- 7.1.1.5 BENONI STATION TAXI RANK (Origin), BARCELONA TAXI RANK (Destination) -GPEMMBTA0119(1000P11000PD00050981)FROM BENONI STATION TAXI RANK LOAD, TURN LEFT INTO LURTON ROAD, TURN LEFT INTO LIVERPOOL ROAD, TURN RIGHT INTO HAPUR AVENUE, TURN LEFT INTO BUNYAN STREET, TURN RIGHT INTO N12, OFF-RAMP AND TURN LEFT INTO PUTFONTEIN ROAD DROP OFF AND LOAD, TURN LEFT INTO R51 DROP OFF AND LOAD, PROCEED STRAIGHT INTO DURANT ROAD DROP OFF AND LOAD, PROCEED STRAIGHT INTO MORGAN TEBATABA ROAD DROP OFF AND LOAD, PROCEED STRAIGHT INTO BARCELONA TAXI RANK DROP OFF AND LOAD AND RETURN BACK SAME ROUTE TO BENONI STATION TAXI RANK,
- 7.1.1.5 DAVEYTON MAIN TAXI RANK (Origin), OAKMORE STATION TAXI RANK (Destination) -GPEMMBTA0118(1000J21000J300050980)FROM DAVEYTON MAIN TAXI RANK LOAD, TURN RIGHT INTO EISELEN STREET, PROCEED STRAIGHT INTO HEALD STREET, TURN RIGHT INTO KINGSWAY ROAD, TURN RIGHT INTO R51, TURN LEFT INTO SPRINGS ROAD, PROCEED STRAIGHT AND TURN RIGHT INTO PRETORIA ROAD, TURN LEFT INTO PUTFONTEIN ROAD, TURN RIGHT INTO R23, TURN RIGHT INTO OLD PRETORIA ROAD, TURN LEFT INTO OAKMOOR STATION TAXI RANK DROP OFF AND LOAD AND RETURN BACK SAME ROUTE TO DAVEYTON MAIN TAXI RANK.
- 7.1.1.6 BENONI STATION TAXI RANK (Origin), PRETORIA BOSMAN STATION TAXI RANK (Destination) -GPEMMBTA0114(1000P71000L810050975)FROM BENONI STATION TAXI RANK LOAD,PROCEED STRAIGHT INTO LURTON ROAD, TURN LEFT INTO LIVERPOOL STREET,TURN RIGHT INTO HARPUR AVENUE,TURN LEFT INTO BUNYAN STREET,PROCEED STRAIGHT AND JOIN GREAT NORTH ROAD,TURN RIGHT INTO HIGH ROAD,PROCEED STRAIGHT AND JOIN R25 (OLIFANTS ROAD) TURN RIGHT INTO FREEWAY R21,PROCEED STRAIGHT INTO MANDELA DRIVE ,TURN LEFT INTO BOSMAN STREET, PROCEED STRAIGHT INTO BOSMAN STATION TAXI RANK DROP OFF AND LOAD AND RETURN BACK SAME ROUTE TO BENONI TAXI RANK.
- 7.1.1.6 LAKESIDE TAXI RANK (Lake Side Mall) (Origin), DUNGENI (Daveyton) (Destination) -GPEMMBTA0102(1000P21383T900050992)FROM LAKESIDE MALL TAXI RANK LOAD, TURN LEFT INTO VOORTREKKER STREET, TURN LEFT INTO KEMPSTON STREET, TURN RIGHT INTO WILLSTEAD STREET, TURN LEFT INTO PRINCESS STREET, PROCEED STRAIGHT AND JOIN NEW MODDE ROAD, TURN LEFT INTO DAVEYTON ROAD, PROCEED STRAIGHT INTO HEALD STREET DROP OFF AND LOAD , PROCEED STRAIGHT INTO MATHEWSON STREET DROP OFF AND LOAD, PROCEED STRAIGHT INTO BRITS STREET DROP OFF AND LOAD, U-TURN AT MATHEWSON STREET, TURN LEFT INTO SEHOKO STREET DROP OFF AND LOAD, PROCEED STRAIGHT INTO THONGA STREET DROP OFF AND LOAD, TURN LEFT INTO DUNGENI STREET DROP OFF AND LOAD, U-TURN AT DUNGENI STREET, INTO EISELEN STREET DROP OFF AND LOAD AND RETURN BACK SAME ROUTE TO LAKESIDE TAXI RANK.
- 7.1.1.6 ETWATWA EAST LASVEGAS TAXI RANK (Origin), BENONI TRAFFIC CIRCLE CORNER OF LIVERPOOL, BIRNMINGHAM & READING STREET (Destination) - GPEMMBTA0116(1000P81000XP00050977)FROM ETWATWA EAST LASVEGAS TAXI RANK LOAD,INTO EISELEN STREET,PROCEED STRAIGHT AND TURN RIGHT INTO MADIKIZELA STREET,TURN RIGHT INTO HOLLFONTEIN PROCEED STRAIGHT AND JOIN N12, OFF RAMP INTO SNAKE ROAD TURN RIGHT INTO NEW MODDER ROAD,PROCEED STRAIGHT AND JOIN AMPHILL ROAD DROP

OFF AND LOAD, TURN LEFT INTO TOM JONES STREET DROP OFF AND LOAD, TURN RIGHT INTO HAPUR AVENUE DROP OFF AND LOAD, TURN LEFT INTO LIVERPOOL ROAD,TURN RIGHT INTO LURTON ROAD DROP OFF AND LOAD,TURN LEFT INTO BIRMINGHAM ROAD DROP OFF AND LOAD,PROCEED STRAIGHT INTO TRAFFIC CIRCLE AT BIRMINGHAM,LIVERPOOL AND READING DROP OFF AND LOAD AND RETURN BACK SAME ROUTE TO ETWATWA EAST LASVEGAS TAXI RANK.

7.1.1.6 DAVEYTON MAIN TAXI RANK (Origin), NORTHMEAD TAXI RANK (Destination) -GPEMMBTA0131(1205LB1000P500050976)FROM DAVEYTON TAXI RANK LOAD,PROCEED STRAIGHT INTO TURTON STREET, PROCEED STRAIGHT INTO LURRIE ROAD,TURN LEFT INTO KERK STREET,TURN LEFT INTO R51,TURN RIGHT INTO PUTFONTEIN ROAD,TURN RIGHT INTO N12, OFF RAMP INTO SNAKE ROAD,TURN RIGHT INTO PRETORIA ROAD,TURN LEFT INTO ELEVENTH STREET,TURN RIGHT INTO O'LERRYMEIL STREET,PROCEED STRAIGHT INTO STOCKROSS STREET,PROCEED STRAIGHT AND JOIN HANNEKOM STREET,PROCEED STRAIGHT INTO WEBB STREET DROP OFF AND LOAD,TURN RIGHT INTO GREAT NBORTH ROAD DROP OFF AND LOAD,TURN LEFT INTO HOSPITAL ROAD DROP OFF AND LOAD,TURN LEFT INTO NORTHMEAD TAXI RANK DROP OFF AND LOAD AND RETURN BACK SAME ROUTE TO DAVEYTON TAXI RANK.

7.1.1.6 BARCELONA TAXI RANK (Origin), DUNSWART STATION TAXI RANK (Destination) -GPEMMBTA0111(1000P81000J100050971)FROM BARCELONA TAXI RANK LOAD, PROCEED STRAIGHT INTO ETWATWA WEST TAXI RANK LOAD,PROCEED STRAIGHT INTO KOPIE MOTEBANG AVENUE,TURN RIGHT INTO HOLLFONTEIN ROAD,TURN RIGHT INTO N12,OFF RAMP INTO ATLAS ROAD, TURN RIGHT INTO COMMISIONER STREET,PROCEED STRAIGHT INTO DUNSWARD STATION TAXI RANK DROP OFF AND LOAD AND RETURN BACK SAME ROUTE TO BARCELONA TAXI RANK.

7.1.1.6 BENONI MARKET TAXI RANK (Origin), MAMKELI STREET TEMPORARY ALLOCATED TAXI RANK (WATTVILLE) (Destination) - GPEMMBTA0115(1000XP1000P100050973)FROM BENONI MARKET TAXI RANK LOAD,TURN RIGHT INTO LURTON ROAD,TURN LEFT INTO BIRMINGHAM ROAD, TURN RIGHT INTO READING ROAD,PROCEED STRAIGHT AND JOIN MABUYA STREET DROP OFF AND LOAD,TURN LEFT INTO DUBE STREET DROP OFF AND LOAD,PROCEED STRAIGHT AND TURN RIGHT INTO XABA STREET DROP OFF AND LOAD,PROCEED STRAIGHT INTO MAMKELI STREET DROP OFF AND LOAD AND RETURN BACK SAME ROUTE TO BENONI MARKET TAXI RANK.

7.1.1.6 DAVEYTON MAIN TAXI RANK (Origin), DUNSWART STATION TAXI RANK (Destination) -GPEMMBTA0112(1000XP1000P800050972)FROM DAVEYTON MAIN TAXI RANK LOAD,PROCEED STRAIGHT INTO EISELEN STREET,PROCEED STRAIGHT AND JOIN HEALD STREET,PROCEED STRAIGHT INTO DAVEYTON ROAD,TURN RIGHT INTO NEW MODDER ROAD,PROCEED STRAIGHT AND JOIN AMPHILL AVENUE,PROCEED STRAIGHT AND JOIN MAIN REEF ROAD,TURN LEFT INTO COMMISSIONER STREET,TURN RIGHT INTO DUNSWART TAXI RANK DROP OFF AND LOAD AND RETURN BACK SAME ROUTE TO DAVEYTON MAIN TAXI RANK.

1) AOGPGP0125394 2) AR SIEBANI 6711085736086	3) 1640 CHRIS HANI EXT1, DAVEYTON, BENONI, 1520
7	Benoni Taxi Association
4) not available New OL	5) 1 x 15 (Seating)
6)	Gazette Number: EKU - New App 31 (10 Sep 2018)

7.1.) Proposed List of Routes

7.1.1.) Minibus taxi-type service

- 7.1.1.1. BARCELONA TAXI RANK (Origin), DUNSWART STATION TAXI RANK (Destination) -GPEMMBTA0111(1000P81000J100050971)FROM BARCELONA TAXI RANK LOAD, PROCEED STRAIGHT INTO ETWATWA WEST TAXI RANK LOAD,PROCEED STRAIGHT INTO KOPIE MOTEBANG AVENUE,TURN RIGHT INTO HOLLFONTEIN ROAD,TURN RIGHT INTO N12,OFF RAMP INTO ATLAS ROAD, TURN RIGHT INTO COMMISIONER STREET,PROCEED STRAIGHT INTO DUNSWARD STATION TAXI RANK DROP OFF AND LOAD AND RETURN BACK SAME ROUTE TO BARCELONA TAXI RANK.
- 7.1.1.2. DAVEYTON MAIN TAXI RANK (Origin), DUNSWART STATION TAXI RANK (Destination) -GPEMMBTA0112(1000XP1000P800050972)FROM DAVEYTON MAIN TAXI RANK LOAD,PROCEED STRAIGHT INTO EISELEN STREET,PROCEED STRAIGHT AND JOIN HEALD STREET,PROCEED STRAIGHT INTO DAVEYTON ROAD,TURN RIGHT INTO NEW MODDER ROAD,PROCEED STRAIGHT AND JOIN AMPHILL AVENUE,PROCEED STRAIGHT AND JOIN MAIN REEF ROAD,TURN LEFT INTO COMMISSIONER STREET,TURN RIGHT INTO DUNSWART TAXI RANK DROP OFF AND LOAD AND RETURN BACK SAME ROUTE TO DAVEYTON MAIN TAXI RANK.
- 7.1.1.3. BENONI STATION TAXI RANK (Origin), BARCELONA TAXI RANK (Destination) -GPEMMBTA0119(1000P11000PD00050981)FROM BENONI STATION TAXI RANK LOAD, TURN LEFT INTO LURTON ROAD, TURN LEFT INTO LIVERPOOL ROAD, TURN RIGHT INTO HAPUR AVENUE, TURN LEFT INTO BUNYAN

STREET, TURN RIGHT INTO N12, OFF-RAMP AND TURN LEFT INTO PUTFONTEIN ROAD DROP OFF AND LOAD, TURN LEFT INTO R51 DROP OFF AND LOAD, PROCEED STRAIGHT INTO DURANT ROAD DROP OFF AND LOAD, PROCEED STRAIGHT INTO MORGAN TEBATABA ROAD DROP OFF AND LOAD, PROCEED STRAIGHT INTO BARCELONA TAXI RANK DROP OFF AND LOAD AND RETURN BACK SAME ROUTE TO BENONI STATION TAXI RANK,

- 7.1.1.4. LAKESIDE TAXI RANK (Lake Side Mall) (Origin), DUNGENI (Daveyton) (Destination) -GPEMMBTA0102(1000P21383T900050992)FROM LAKESIDE MALL TAXI RANK LOAD, TURN LEFT INTO VOORTREKKER STREET, TURN LEFT INTO KEMPSTON STREET, TURN RIGHT INTO WILLSTEAD STREET, TURN LEFT INTO PRINCESS STREET, PROCEED STRAIGHT AND JOIN NEW MODDE ROAD, TURN LEFT INTO DAVEYTON ROAD, PROCEED STRAIGHT INTO HEALD STREET DROP OFF AND LOAD , PROCEED STRAIGHT INTO MATHEWSON STREET DROP OFF AND LOAD, PROCEED STRAIGHT INTO BRITS STREET DROP OFF AND LOAD, U-TURN AT MATHEWSON STREET, TURN LEFT INTO SEHOKO STREET DROP OFF AND LOAD, PROCEED STRAIGHT INTO THONGA STREET DROP OFF AND LOAD, TURN LEFT INTO DUNGENI STREET DROP OFF AND LOAD, U-TURN AT DUNGENI STREET, INTO EISELEN STREET DROP OFF AND LOAD AND RETURN BACK SAME ROUTE TO LAKESIDE TAXI RANK.
- 7.1.1.5. ETWATWA EAST LASVEGAS TAXI RANK (Origin), BENONI TRAFFIC CIRCLE CORNER OF LIVERPOOL, BIRNMINGHAM & READING STREET (Destination) - GPEMMBTA0116(1000P81000XP00050977)FROM ETWATWA EAST LASVEGAS TAXI RANK LOAD,INTO EISELEN STREET,PROCEED STRAIGHT AND TURN RIGHT INTO MADIKIZELA STREET,TURN RIGHT INTO HOLLFONTEIN PROCEED STRAIGHT AND JOIN N12, OFF RAMP INTO SNAKE ROAD TURN RIGHT INTO NEW MODDER ROAD,PROCEED STRAIGHT AND JOIN AMPHILL ROAD DROP OFF AND LOAD, TURN LEFT INTO TOM JONES STREET DROP OFF AND LOAD,TURN RIGHT INTO HAPUR AVENUE DROP OFF AND LOAD, TURN LEFT INTO LIVERPOOL ROAD,TURN RIGHT INTO LURTON ROAD DROP OFF AND LOAD,TURN LEFT INTO BIRMINGHAM ROAD DROP OFF AND LOAD,PROCEED STRAIGHT INTO TRAFFIC CIRCLE AT BIRMINGHAM,LIVERPOOL AND READING DROP OFF AND LOAD AND RETURN BACK SAME ROUTE TO ETWATWA EAST LASVEGAS TAXI RANK.
- 7.1.1.6. DAVEYTON MAIN TAXI RANK (Origin), OAKMORE STATION TAXI RANK (Destination) -GPEMMBTA0118(1000J21000J300050980)FROM DAVEYTON MAIN TAXI RANK LOAD, TURN RIGHT INTO EISELEN STREET, PROCEED STRAIGHT INTO HEALD STREET, TURN RIGHT INTO KINGSWAY ROAD, TURN RIGHT INTO R51, TURN LEFT INTO SPRINGS ROAD, PROCEED STRAIGHT AND TURN RIGHT INTO PRETORIA ROAD, TURN LEFT INTO PUTFONTEIN ROAD, TURN RIGHT INTO R23, TURN RIGHT INTO OLD PRETORIA ROAD, TURN LEFT INTO OAKMOOR STATION TAXI RANK DROP OFF AND LOAD AND RETURN BACK SAME ROUTE TO DAVEYTON MAIN TAXI RANK.
- 7.1.1.7. BENONI STATION TAXI RANK (Origin), PRETORIA BOSMAN STATION TAXI RANK (Destination) -GPEMMBTA0114(1000P71000L810050975)FROM BENONI STATION TAXI RANK LOAD, PROCEED STRAIGHT INTO LURTON ROAD, TURN LEFT INTO LIVERPOOL STREET, TURN RIGHT INTO HARPUR AVENUE, TURN LEFT INTO BUNYAN STREET, PROCEED STRAIGHT AND JOIN GREAT NORTH ROAD, TURN RIGHT INTO HIGH ROAD, PROCEED STRAIGHT AND JOIN R25 (OLIFANTS ROAD) TURN RIGHT INTO FREEWAY R21, PROCEED STRAIGHT INTO MANDELA DRIVE, TURN LEFT INTO BOSMAN STREET, PROCEED STRAIGHT INTO BOSMAN STATION TAXI RANK DROP OFF AND LOAD AND RETURN BACK SAME ROUTE TO BENONI TAXI RANK.
- 7.1.1.8. DAVEYTON MAIN TAXI RANK (Origin), NORTHMEAD TAXI RANK (Destination) -GPEMMBTA0131(1205LB1000P500050976)FROM DAVEYTON TAXI RANK LOAD, PROCEED STRAIGHT INTO TURTON STREET, PROCEED STRAIGHT INTO LURRIE ROAD, TURN LEFT INTO KERK STREET, TURN LEFT INTO R51, TURN RIGHT INTO PUTFONTEIN ROAD, TURN RIGHT INTO N12, OFF RAMP INTO SNAKE ROAD, TURN RIGHT INTO PRETORIA ROAD, TURN LEFT INTO ELEVENTH STREET, TURN RIGHT INTO O'LERRYMEIL STREET, PROCEED STRAIGHT INTO STOCKROSS STREET, PROCEED STRAIGHT AND JOIN HANNEKOM STREET, PROCEED STRAIGHT INTO WEBB STREET DROP OFF AND LOAD, TURN RIGHT INTO GREAT NBORTH ROAD DROP OFF AND LOAD, TURN LEFT INTO HOSPITAL ROAD DROP OFF AND LOAD, TURN LEFT INTO NORTHMEAD TAXI RANK DROP OFF AND LOAD AND RETURN BACK SAME ROUTE TO DAVEYTON TAXI RANK.
- 7.1.1.9. BENONI MARKET TAXI RANK (Origin), MAMKELI STREET TEMPORARY ALLOCATED TAXI RANK (WATTVILLE) (Destination) - GPEMMBTA0115(1000XP1000P100050973)FROM BENONI MARKET TAXI RANK LOAD,TURN RIGHT INTO LURTON ROAD,TURN LEFT INTO BIRMINGHAM ROAD, TURN RIGHT INTO READING ROAD,PROCEED STRAIGHT AND JOIN MABUYA STREET DROP OFF AND LOAD,TURN LEFT INTO DUBE STREET DROP OFF AND LOAD,PROCEED STRAIGHT AND TURN RIGHT INTO XABA STREET DROP OFF AND LOAD,PROCEED STRAIGHT INTO MAMKELI STREET DROP OFF AND LOAD AND RETURN BACK SAME ROUTE TO BENONI MARKET TAXI RANK.
- 7.1.1.1 BENONI STATION TAXI RANK (Origin), DAVEYTON MAIN TAXI RANK (Destination) -GPEMMBTA0113(1000XP1001FJ10050974)FROM BENONI STATION TAXI RANK LOAD, TURN LEFT INTO LIVERPOOL ROAD, TURN RIGHT INTO HARPER AVENUE, TURN RIGHT INTO VOORTREKKER STREET, TURN LEFT INTO SNAKE ROAD, TURN RIGHT INTO MAIN REEF ROAD, TURN LEFT INTO DAVEYTON ROAD, PROCEED STRAIGHT AND JOIN HEALD STREET, PROCEED STRAIGHT INTO PHASWANE STREET DROP OFF AND LOAD, PROCEED STRAIGHT INTO NGOMANE STREET DROP OFF AND LOAD, PROCEED STRAIGHT INTO

DUNGENI STREET DROP OFF AND LOAD, PROCEED STRAIGHT INTO SEHOKO STREET DROP OFF AND LOAD,PROCEED STRAIGHT INTO MOCKE STREET DROP OFF AND LOAD, PROCEED STRAIGHT INTO RAMZA STREET DROP OFF AND LOAD,PROCEED STRAIGHT INTO ITHONGA STREET DROP OFF AND LOAD, PROCEED STRAIGHT INTO ISIGALO STREET DROP OFF AND LOAD, PROCEED STRAIGHT INTO GUMEDE STREET DROP OFF AND LOAD ,PROCEED STRAIGHT INTO TURTON STREET DROP OFF AND LOAD,PROCEED STRAIGHT INTO MOLOKO STREET DROP OFF AND LOAD,PROCEED STRAIGHT INTO EISELEN STREET DROP OFF AND LOAD,TURN LEFT INTO SEYISO STREET,TURN RIGHT INTO MOLOKO STREET ,TURN RIGHT INTO INAMA STREET,TURN LEFT INTO EISELEN STREET,PROCEED STRAIGHT INTO DAVEYTON MAIN TAXI RANK DROP OFF AND LOAD AND RETURN BACK SAME ROUTE TO BENONI STATION TAXI RANK.

- 7.1.1.1 LAS VEGAS TAXI RANK (ETWATWA) (Origin), SPRINGS STATION MAIN TAXI RANK (Destination) -GPEMMBTA0124(1000PE1000OS00051000)FROM LASVEGAS TAXI RANK (ETHWATHWA) LOAD,TURN LEFT INTO EISELEN STREET,TURN RIGHT INTO R555, PROCEED STRAIGHT INTO PANSY STREET,PROCEED STRAIGHT INTO MAIN WELGEDACHT DROP OFF AND LOAD,TURN LEFT INTO R29 SPRINGS ROAD DROP OFF AND LOAD,TURN RIGHT INTO SECOND STREET DROP OFF AND LOAD,PROCEED STRAIGHT INTO SPRINGS STATION TAXI RANK DROP OFF AND LOAD AND RETURN BACK SAME ROUTE TO LASVEGAS TAXI RANK(ETHWATHWA).
- 7.1.1.1 DAVEYTON CENTRAL TAXI RANK (Origin), ATLASVILLE TAXI RANK (Destination) -GPEMMBTA0125(1000P81205LI00051002)FROM DAVEYTON CENTRAL TAXI RANK LOAD,PROCEED STRAIGHT INTO TURTON STREET,PROCEED STRAIGHT AND JOIN LURRIE ROAD,TURN LEFT INTO KERK STREET,TURN LEFT INTO R51 PAUL KRUGER ROAD,DROP OFF AND LOAD,TURN RIGHT INTO BEDFONTEIN ROAD DROP OFF AND LOAD,TURN RIGHT INTO N12,OFF RAMP AND TURN RIGHT INTO ATLAS ROAD DROP OFF AND LOAD ALONG THE ROUTE,TURN RIGHT INTO FINCH ROAD,TURN LEFT INTO ATLAS TAXI RANK DROP OFF AND LOAD AND RETURN BACK SAME ROUTE TO DAVEYTON CENTRAL TAXI RANK.
- 7.1.1.1 LAS VEGAS TAXI RANK (ETWATWA) (Origin), ATLASVILLE TAXI RANK (Destination) -GPEMMBTA0126(1000PE1205LI00051004)FROM LASVEGAS TAXI RANK(ETWATWA) LOAD,TURN LEFT INTO EISELEN STREET,TURN RIGHT INTO MADIKIZELA STREET,TURN RIGHT INTO HOLLFONTEIN ROAD,TURN RIGHT INTO N12,OFF RAMP AND TURN RIGHT INTO ATLAS ROAD DROP OFF AND LOAD,TURN RIGHT INTO FINCH ROAD,TURN LEFT INTO FINCH ROAD DROP OFF AND LOAD AND RETURN BACK SAME ROUTE TO ETWATWA TAXI RANK (ETWATWA).
- 7.1.1.1 BENONI STATION TAXI RANK (Origin), BARCELONA TAXI RANK (Destination) -GPEMMBTA0127(1000P81000PM10051005)FROM BENONI STATION TAXI RANK LOAD, TURN LEFT INTO LURTON ROAD, TURN LEFT INTO LIVERPOOL ROAD, TURN RIGHT INTO HAPUR AVENUE, TURN LEFT INTO BUNYAN STREET, TURN RIGHT INTO N12, OFF-RAMP AND TURN LEFT INTO PUTFONTEIN ROAD DROP OFF AND LOAD, TURN LEFT INTO R51 DROP OFF AND LOAD, PROCEED STRAIGHT INTO DURANT ROAD DROP OFF AND LOAD, PROCEED STRAIGHT INTO MORGAN TEBATABA ROAD DROP OFF AND LOAD, PROCEED STRAIGHT INTO BARCELONA TAXI RANK DROP OFF AND LOAD AND RETURN BACK SAME ROUTE TO BENONI STATION TAXI RANK,
- 7.1.1.1 BENONI STATION TAXI RANK (Origin), KEMPTON PARK STATION TAXI RANK (Destination) -GPEMMBTA0128(1000J41000P800051006)FROM BENONI STATION TAXI RANK LOAD,TURN LEFT INTO LURTON ROAD,TURN LEFT INTO LIVERPOOL ROAD,TURN RIGHT INTO HAPUR AVENUE,TURN LEFT INTO BUNYAN STREET ,PROCEED STRAIGHT INTO GREAT NORTH ROAD, POMONA M32,TURN LEFT INTO ALBERTROSS ROAD,TURN RIGHT INTO LANGHOVEN STREET,TURN LEFT INTO CENTRAL AVENUE, TURN LEFT INTO PRETORIA ROAD,TURN RIGHT INTO KEPMTON PARK STATION TAXI RANK DROP OFF AND LOAD AND RETURN BACK SAME ROUTE TO BENONI STATION TAXI RANK.
- 7.1.1.1 BENONI STATION TAXI RANK (Origin), OAKMORE STATION TAXI RANK (Destination) -GPEMMBTA0129(1000P81000OS00051007)FROM BENONI STATION TAXI RANK LOAD,TURN LEFT INTO LURTON ROAD,TURN LEFT INTO LIVERPOOL ROAD, TURN RIGHT INTO HARPUR AVENUE,TURN LEFT INTO BUNYAN STREET, PROCEED STRAIGHT INTO GREAT NORTH ROAD,TURN RIGHT INTO HIGH ROAD,PROCEED STRAIGHT INTO R23,TURN RIGHT INTO WORTHS STREET,TURN LEFT INTO OAKMORE STATION TAXI RANK DROP OFF AND LOAD AND RETURN BACK SAME ROUTE TO BENONI STATION TAXI RANK.
- 7.1.1.1 DAVEYTON MAIN TAXI RANK (Origin), APEX-INDUSTRIES TAXI RANK (Destination) -GPEMMBTA0130(1000J11000P500051009)FROM DAVEYTON TAXI RANK LOAD, TURN RIGHT INTO EISELEN STREET, PROCEED STRAIGHT INTO HEALD STREET, PROCEED STRAIGHT INTO DAVEYTON ROAD, TURN LEFT INTO MAIN REEF ROAD, TURN RIGHT INTO APEX ROAD DROP OFF AND LOAD, TURN LEFT INTO DE TROIT ROAD, TURN RIGHT INTO APEX STREET, IN APEX INDUSTRIES DROP OFF AND LOAD AND RETURN BACK SAME ROUTE TO DAVEYTON TAXI RANK.
- 7.1.1.1 LAKESIDE TAXI RANK (Lake Side Mall) (Origin), SEYISO & EISELEN STREET TEMPORARY ALLOCATED TAXI RANK (DAVEYTON) (Destination) - GPEMMBTA0103A1(1000P21000P800051265)FROM TEMPORARY ALLOCATED TAXI RANK NEXT TO LAKESIDE MALL IN BENONI LOAD,TURN LEFT INTO VOORTREKKER STREET,TURN LEFT INTO KEMPSTON STREET,TURN RIGHT INTO WILLSTEAD STREET,TURN LEFT INTO PRINCESS

STREET, PROCEED STRAIGHT AND JOIN NEW MODDER ROAD, TURN LEFT INTO DAVEYTON ROAD, PROCEED STRAIGHT INTO HEALD STREET DROP OFF AND LOAD , PROCEED STRAIGHT INTO MATHEWSON STREET DROP OFF AND LOAD, PROCEED STRAIGHT INTO BRITS STREET DROP OFF AND LOAD, U-TURN AT MATHEWSON STREET, TURN LEFT INTO SEHOKO STREET DROP OFF AND LOAD, PROCEED STRAIGHT INTO THONGA STREET DROP OFF AND LOAD, TURN LEFT INTO DUNGENI STREET DROP OFF AND LOAD, U-TURN AT DUNGENI STREET, INTO EISELEN STREET TEMPORARY ALLOCATED TAXI RANK DROP OFF AND LOAD AND RETURN BACK SAME ROUTE TO LAKESIDE TAXI RANK.

- 7.1.1.1 LAKESIDE TAXI RANK (Lake Side Mall) (Origin), SEYISO & EISELEN STREET TEMPORARY ALLOCATED TAXI RANK (DAVEYTON) (Destination) - GPEMMBTA0103A2(1000P21000P800051268)FROM TEMPORARY ALLOCATED TAXI RANK NEXT TO LAKESIDE MALL IN BENONI LOAD, TURN LEFT INTO VOORTREKKER STREET, TURN LEFT INTO KEMPSTON STREET, TURN RIGHT INTO WILLSTEAD STREET, TURN LEFT INTO PRINCESS STREET, PROCEED STRAIGHT AND JOIN NEW MODDER ROAD, TURN LEFT INTO DAVEYTON ROAD, PROCEED STRAIGHT INTO HEALD STREET DROP OFF AND LOAD, PROCEED STRAIGHT INTO MATHEWSON STREET DROP OFF AND LOAD, TURN LEFT INTO PHASWANA STREET DROP OFF AND LOAD, PROCEED STRAIGHT AND TURN RIGHT INTO SEHOKO STREET DROP OFF AND LOAD, PROCEED STRAIGHT INTO THONGA STREET, DROP OFF AND LOAD, PROCEED STRAIGHT INTO RHAMZA STREET DROP OFF AND LOAD, PROCEED STRAIGHT AND TURN RIGHT INTO GUMEDE STREET DROP- OFF AND LOAD, TURN LEFT INTO MOCKE STREET DROP OFF AND LOAD, TURN LEFT INTO FISELEN STREET DROP- OFF AND LOAD, PROCEED STRAIGHT AND TURN RIGHT INTO GUMEDE STREET DROP- OFF AND LOAD, TURN LEFT INTO MOCKE STREET DROP OFF AND LOAD, TURN LEFT INTO EISELEN STREET DROP-OFF AND LOAD, PROCEED STRAIGHT AND TURN RIGHT INTO EISELEN STREET DROP-OFF AND LOAD, PROCEED STRAIGHT INTO EISELEN STREET DROP OFF AND LOAD, TURN LEFT INTO PROPOFF AND LOAD, PROCEED STRAIGHT AND TURN RIGHT INTO GUMEDE STREET DROP-OFF AND LOAD, TURN LEFT INTO MOCKE STREET DROP OFF AND LOAD, TURN LEFT INTO EISELEN STREET DROP-OFF AND LOAD, PROCEED STRAIGHT INTO EISELEN STREET TEMPORARY ALLOCATED TAXI RANK DROP OFF AND LOAD AND RETURN BACK SAME ROUTE TO LAKESIDE MALL TAXI RANK(BENONI).
- 7.1.1.2 LAKESIDE TAXI RANK (Lake Side Mall) (Origin), SEYISO & EISELEN STREET TEMPORARY ALLOCATED TAXI RANK (DAVEYTON) (Destination) - GPEMMBTA0103A3(1000P21000P800051269)FROM TEMPORARY ALLOCATED TAXI RANK NEXT TO LAKESIDE MALL IN BENONI LOAD,TURN LEFT INTO VOORTREKKER STREET,TURN LEFT INTO KEMPSTON STREET,TURN RIGHT INTO WILLSTEAD STREET,TURN LEFT INTO PRINCESS STREET,PROCEED STRAIGHT AND JOIN NEW MODDER ROAD,TURN LEFT INTO DAVEYTON ROAD,PROCEED STRAIGHT INTO HEALD STREET DROP OFF AND LOAD,TURN LEFT INTO NGOMANI STREET DROP OFF AND LOAD,TUN RIGHT INTO SIGALO STREET DROP OFF AND LOAD,TURN RIGHT INTI GIJA STREET DROP-OFF AND LOAD,PROCEED STRAIGHT INTO HLAKWANE STREET DROP OFF AND LOAD,PROCEED STRAIGHT INTO BIGHT INTO HLAKWANE STREET DROP OFF AND LOAD,PROCEED STRAIGHT INTO SIGALO STREET DROP-OFF AND LOAD,PROCEED STRAIGHT INTO EISELEN DROP OFF AND LOAD,PROCEED STRAIGHT INTO SEYISO AND EISELEN STREET TEMPORARY ALLCATED TAXI DROP OFF AND LOAD AND RETURN BACK SAME ROUTE TO LAKESIDE MALL TAXI RANK(BENONI).
- 7.1.1.2 LAKESIDE TAXI RANK (Lake Side Mall) (Origin), SEYISO & EISELEN STREET TEMPORARY ALLOCATED TAXI RANK (DAVEYTON) (Destination) - GPEMMBTA0103A4(1000P21000P800051271)FROM TEMPORARY ALLOCATED TAXI RANK NEXT TO LAKESIDE MALL LOAD, TURN LEFT INTO VOORTREKKER STREET, TURN LEFT INTO KEMPSTON STREET, TURN RIGHT INTO WILLSTEAD STREET, TURN LEFT INTO PRINCESS STREET, PROCEED STRAIGHT AND JOIN NEW MODDE ROAD, TURN LEFT INTO DAVEYTON ROAD, PROCEED STRAIGHT INTO HEALD STREET DROP OFF AND LOAD, PROCEED STRAIGHT AND JOIN EISELEN STREET, TURN LEFT INTO MOCKE STREET DROP OFF AND LOAD, PROCEED STRAIGHT AND TURN LEFT INTO EISELEN STREET, PROCEED STRAIGHT INTO SEYISO AND EISELEN TEMPORARY ALLOCATED TAXI RANK DROP OFF AND LOAD, AND RETURN BACK SAME ROUTE TO LAKESIDE TAXI RANK.
- 7.1.1.2 LAKESIDE TAXI RANK (Lake Side Mall) (Origin), SEYISO & EISELEN STREET TEMPORARY ALLOCATED TAXI RANK (DAVEYTON) (Destination) - GPEMMBTA0103A5(1000P21000P800051272)FROM TEMPORARY ALLOCATED TAXI RANK NEXT TO LAKESIDE MALL IN BENONI LOAD,TURN RIGHT INTO VOORTREKKER STREET,PROCEED STRAIGHT AND JOIN 7TH STREET,TURN RIGHT INTO 5TH STREEET,TURN LEFT INTO 2ND STREET DROP OFF AND LOAD,TURN RIGHT INTO ELEVENTH STREET DROP OFF AND LOAD,TURN LEFT INTO PRETORIA ROAD DROP OFF AND LOAD,TURN RIGHT INTO SPRINGS ROAD R51 DROP OFF AND LOAD,TURN RIGHT INTO CONCOURT STREET/SENTRAST STREET DROP OFF AND LOAD,TURN LEFT INTO TOTIUS STREET DROP OFF AND LOAD,TURN RIGHT AND JOIN SPRINGS ROAD DROP OFFAND LOAD,TURN RIGHT INTO KINGSWAY ROAD DROP OFF AND LOAD,TURN LEFT INTO HEALD STREET, DROP OFF AND LOAD AND PROCEED STRAIGHT INTO VARIOUS ALTERNATIVES,DROP OFF AND LOAD AND RETURN BACK TO LAKESIDE TAXI RANK.
- 7.1.1.2 SEYISO & EISELEN STREET TEMPORARY ALLOCATED TAXI RANK (DAVEYTON) (Origin), BENONI TRAFFIC CIRCLE CORNER OF LIVERPOOL, BIRNMINGHAM & READING STREET (Destination) GPEMMBTA0104(1000P81000XP00051273)FROM SEYISO & EISELEN TEMPORARY ALLOCATED TAXI RANK LOAD, TURN RIGHT INTO MOCKE STREET, TURN RIGHT5 INTO EISELEN STREET, PROCEED STRAIGHT INTO HEALD STREET, PROCEED STRAIGHT INTO DAVEYTON ROAD, TURN RIGHT INTO NEW MODDER ROAD, TURN RIGHT INTO AMPHILL AVENUE DROP OFF AND LOAD ALONG THE ROUTE, PROCEED STRAIGHT INTO KIMBOLTON ROAD DROP OFF AND LOAD ALONG THE ROUTE, PROCEED STRAIGHT INTO LUVERPOOL ROAD, TURN RIGHT INTO LUTON ROAD DROP OFF AND LOAD ALONG THE ROUTE, PROCEED STRAIGHT INTO LIVERPOOL ROAD, TURN RIGHT INTO LUTON ROAD DROP OFF AND LOAD ALONG THE ROUTE, PROCEED STRAIGHT AND TURN LEFT INTO BIRMINGHAM ROAD DROP OFF AND LOAD ALONG THE ROUTE PROCEED STRAIGHT INTO TURN LEFT INTO BIRMINGHAM ROAD DROP OFF AND LOAD ALONG THE ROUTE DESTRAIGHT INTO TRAFRIC CIRCLE CORNER OF LIVERPOOL, BIRMINGHSAM AND READING STREET DROP OFF AND LOAD AND RETRUN BACK SAME ROUTE TO SEYISO & EISELEN TEMPORARY ALLOCATED TAXI RANK. ORIGIN & DESTINATION VISA VERSA??????
- 7.1.1.2 ETWATWA EAST LASVEGAS TAXI RANK (Origin), HOSPITAL ROAD TAXI RANK (FARAMEYER) (Destination) GPEMMBTA0105(1001JI1000KP00051274)FROM ETWATWA EAST LASVEGAS TAXI RANK LOAD, PROCEED

STRAIGHT EISELEN STREET, TURN RIGHT INTO MADIKIZELA STREET, PROCEED STRAIGHT AND TURN RIGHT INTO HOLLFONTEIN ROAD, TURN RIGHT INTO N12, OFF RAMP INTO TOM JONES, TURN RIGHT INTO GREAT NORTH ROAD, TURN LEFT INTO MAIN STREET, TURN RIGHT INTO BAYLEY STREET, PROCEED STRAIGHT INTO SOUTH STREET, PROCEED STRAIGHT INTO KEI ROAD, TURN LEFT INTO HOSPITAL ROAD TAXI RANK DROP OFF AND LOAD AND RETURN BACK SAME ROUTE TO THWATHWA EAST LASVEGAS TAXI RANK.

- 7.1.1.2 BARCELONA TAXI RANK & ETWATWA WEST TAXI RANK (Origin), HOSPITAL ROAD TAXI RANK (FARAMEYER) (Destination) - GPEMMBTA0105A1(1000PD1000KP00051275)FROM BARCELONA TAXI RANK LOAD,PROCEED STRAIGHT INTO ETWATWA WEST TAXI RANK LOAD,PROCEED STRAIGHT INTO KOPIE MOTEBANG AVENUE,TURN RIGHT INTO HOLLFONTEIN ROAD,TURN RIGHT INTO N12,OFF RAMP INTO TOM JONES,TURN RIGHT INTO GREAT NORTH ROAD,TURN LEFT INTO MAIN STREET,TURN RIGHT INTO BAYLEY STREET,PROCEED STRAIGHT INTO SOUTHY STREET,PROCEED STRAIGHT INTO KEI ROAD,TURN LEFT INTO HOSPITAL ROAD TAXI RANK DROP OFF AND LOAD AND RETURN BACK SAME ROUTE TO THWATHWA EAST LASVEGAS TAXI RANK.
- 7.1.1.2 ETWATWA EAST LASVEGAS TAXI RANK (Origin), HOSPITAL ROAD TAXI RANK (NORTHMEAD) (Destination) -GPEMMBTA0106(1001JI1000KP00051276)FROM ETWATWA EAST LASVEGAS TAXI RANK LOAD,PROCEED STRAIGHT INTO EISELEN STREET, TURN RIGHT INTO MADIKIZELA STREET,TURN RIGHT INTO HOLLFONTEIN ROAD TURN RIGHT INTO N12,OFF RAMP INTO SNAKE ROAD,TURN RIGHT INTO PRETORIA ROAD,TURN LEFT INTO 11TH STREET,TURN RIGHT INTO O'LLERYMEIL STREET DROP- OFF AND LOAD,PROCEED STRAIGHT INTO STOCKROS STREET,DROP OFF AND LOAD,PROCEED STRAIGHT INTO HANNEKOM STREET DROP OFF AND LOAD ALONG THE ROUTE,PROCEED STRAIGHT INTO OAKS STREET DROP OFF AND LOAD ALONG THE ROUTE,PROCEED STRAIGHT INTO GREAT NORTH ROAD DROP OFF ALONG THE ROUTE,PROCEED STRAIGHT INTO HOSPITAL ROAD DROP OFF,PROCEED STRAIGHT INTO WEBB STREET DROP OFF,PROCEED STRAIGHT INTO HOSPITAL ROAD TAXI RANK DROP OFF AND LOAD AND RETURN BACK SAME ROUTE TO ETWATWA EAST LASVEGAS TAXI RANK.
- 7.1.1.2 ETWATWA WEST TAXI RANK (Origin), HOSPITAL ROAD TAXI RANK (NORTHMEAD) (Destination) -GPEMMBTA0106A1(1001JI1000KP00051277)FROM BARCELONA TAXI RANK LOAD,PROCEED STRAIGHT INTO ETWATWA WEST TAXI RANK LOAD,PROCEED STRAIGHT INTO KOPIE MOTEBANG AVENUE,TURN RIGHT INTO HOLLFONTEIN ROAD,TURN RIGHT INTO N12,OFF RAMP INTO SNAKE ROAD,TURN RIGHT INTO PRETORIA ROAD,TURN LEFT INTO 11TH STREET,TURN RIGHT INTO O'LLERYMEIL STREET DROP- OFF AND LOAD,PROCEED STRAIGHT INTO STOCKROS STREET,DROP OFF AND LOAD,PROCEED STRAIGHT INTO HANNEKOM STREET DROP OFF AND LOAD ALONG THE ROUTE,PROCEED STRAIGHT INTO OAKS STREET DROP OFF AND LOAD ALONG THE ROUTE,PROCEED STRAIGHT INTO OAKS STREET ALONG THE ROUTE,PROCEED STRAIGHT INTO HOSPITAL ROAD DROP OFF,PROCEED STRAIGHT INTO WEBB STREET DROP OFF,PROCEED STRAIGHT INTO HOSPITAL ROAD TAXI RANK DROP OFF AND LOAD AND RETURN BACK SAME ROUTE TO ETWATWA WEST TAXI RANK.
- 7.1.1.2 ETWATWA EAST LASVEGAS TAXI RANK (Origin), DUNSWART STATION TAXI RANK (Destination) -GPEMMBTA0107(1001JI1000J200051278)FROM ETWATWA EAST LASVEGAS TAXI RANK LOAD,PROCEED STRAIGHT INTO EISELEN STREET,TURN RIGHT INTO MADIKIZELA STREET,PROCEED STRAIGHT AND TURN RIGHT INTO HOLLFONTEIN ROAD,TURN RIGHT INTO N12,OFF RAMP INTO ATLAS ROAD,TURN RIGHT INTO COMMISIONER STREET,PROCEED STRAIGHT INTO DUNSWARD STATION TAXI RANK DROP OFF AND LOAD AND RETURN BACK SAME ROUTE TO THWATHWA EAST LASVEGAS TAXI RANK.
- 7.1.1.2 ETWATWA WEST TAXI RANK (Origin), DUNSWART STATION TAXI RANK (Destination) -GPEMMBTA0107A1(1001JI1000J300051279)FROM BARCELONA TAXI RANK LOAD,PROCEED STRAIGHT INTO TWATWA WEST TAXI RANK LOAD,PROCEED STRAIGHT INTO KOPIE MOTEBANG AVENUE,TURN RIGHT INTO HOLLFONTEIN ROAD,TURN RIGHT INTO N12,OFF RAMP INTO ATLAS ROAD, TURN RIGHT INTO COMMISIONER STREET,PROCEED STRAIGHT INTO DUNSWARD STATION TAXI RANK DROP OFF AND LOAD AND RETURN BACK SAME ROUTE TO TWATWA WEST TAXI RANK.
- 7.1.1.3 DAVEYTON CENTRAL TAXI RANK (Origin), FARAMEYER HOSPITAL ROAD TAXI RANK (Destination) -GPEMMBTA0108(1000P81000KP00051280)FROM DAVEYTON CENTRAL TAXI RANK LOAD, PROCEED STRAIGHT INTO TURTON STREET, PROCEED STRAIGHT AND JOIN LURRIE ROAD, TURN LEFT INTO KERK STREET, PROCEED STRAIGHT INTO KINGSWAY ROAD, TURN RIGHT INTO PUTFONTEIN, PROCEED STRAIGHT INTO N12, TURN LEFT INTO TOM JONES STREET, TURN RIGHT INTO GREAT NORTH ROAD, TURN LEFT INTO MAIN ROAD, TURN RIGHT INTO BAILEY ROAD, PROCEED STRAIGHT AND JOIN MERCURY STREET, TURN RIGHT INTO SOUTHY STREET, PROCEED STRAIGHT INTO KEI STREET, PROCEED STRAIGHT INTO HOSPITAL ROAD TURN LEFT INTO HOSPITAL TAXI RANK DROP OFF AND LOAD AND RETURN BACK SAME ROUTE TO DAVEYTON CENTRAL TAXI RANK.
- 7.1.1.3 LAKESIDE TAXI RANK (Lake Side Mall) (Origin), NORTHMEAD TAXI RANK (Destination) -GPEMMBTA0109(1000P21000J400051281)FROM BENONI LAKESIDE TAXI RANK LOAD, PROCEED STRAIGHT INTO KEMPSTON STREET,TURN RIGHT INTO VOORTREKKER STREET, PROCEED STRAIGHT AND JOIN SEVENTH STREET,TURN RIGHT INTO WEBB STREET,PROCEED STRAIGHT AND JOIN HANNEKOM STREET,TURN LEFT INTO OAK STREET,PROCEED STRAIGHT AND JOIN BENONI ROAD,TURN RIGHT INTO QUEENSBERRY STREET DROP OFF AND LOAD,TURN LEFT AND TURN RIGHT INTO HIGH ROAD ,PROCEED STRAIGHT INTO GREAT NORTH ROAD DROP OFF AND LOAD,TURN RIGHT INTO BAILEY STREET DROP OFF

AND LOAD, PROCEED STRAIGHT INTO STOCKROSS STREET, PROCEED STRAIGHT INTO SOUTHY STREET DROP OFF AND LOAD, PROCEED STRAIGHT INTO MAIN ROAD, PROCEED STRAIGHT INTO NORTHMEAD TAXI RANK DROP OFF AND LOAD AND RETURN BACK SAME ROUTE BACK TO BENONI LAKESIDE TAXI RANK.

- 7.1.1.3 LAKESIDE TAXI RANK (Lake Side Mall) (Origin), FOURWAY STOP BP GARAGE TEMPORARY ALLOCATED TAXI RANK (BAPSFONTEIN) (Destination) - GPEMMBTA0110(1000P21000P800051282)FROM BENONI LAKESIDE TAXI RANK LOAD, TURN RIGHT INTO VOORTREKKER STREET, PROCEED AND JOIN SEVENTH STREET, TURN RIGHT INTO FIFTH STREET, TURN LEFT INTO PRETORIA ROAD, PROCEED STRAIGHT INTO BAPSFONTEIN FOURWAY STOP BP GARAGE TEMPORARY ALLOCATED TAXI RANK DROP OFF AND LOAD AND RETURN BACK SAME ROUTE TO BENONI LAKESIDE TAXI RANK.
- 7.1.1.3 ETWATWA WEST TAXI RANK (Origin), BENONI TRAFFIC CIRCLE CORNER OF LIVERPOOL, BIRNMINGHAM & READING STREET (Destination) GPEMMBTA0116A1(1001JI1000XP00051288)FROM BARCELONA TAXI RANK LOAD,PROCEED STRAIGHT INTO ETWATWA WEST TAXI RANK LOAD,PROCEED STRAIGHT INTO KOPIE MOTEBANG AVENUE,TURN RIGHT INTO HOLLFONTEIN ROAD,TURN RIGHT INTO N12,OFF RAMP INTO TOM JONES,TURN RIGHT INTO HARPUR STREET DROP OFF AND LOAD,TURN LEFT INTO LIVERPOOL STREET DROP OFF AND LOAD ,TURN LEFT INTO BIRMINGHAM ROAD DROP OFF AND LOAD,PROCEED STRAIGHT INTO BIRMINGHAM ROAD DROP OFF AND LOAD,PROCEED STRAIGHT INTO TRAFFIC CIRCLE AT BIRMINGHAM,LIVERPOOL AND READING STREET DROP OFF AND LOAD AND RETURN BACK SAME ROUTE TO ETWATWA WEST TAXI RANK.
- 7.1.1.3 ETWATWA WEST TAXI RANK (Origin), BENONI TRAFFIC CIRCLE CORNER OF LIVERPOOL, BIRNMINGHAM & READING STREET (Destination) GPEMMBTA0116A2(1001JI1000XP00051289)FROM BARCELONA TAXI RANK LOAD,PROCEED STRAIGHT INTO ETWATWA WEST TAXI RANK LOAD,PROCEED STRAIGHT INTO KOPIE MOTEBANG AVENUE,TURN RIGHT INTO HOLLFONTEIN ROAD,TURN RIGHT INTO N12,OFF RAMP INTO SNAKE ROAD,TURN RIGHT INTO NEW MODDER ROAD,PROCEED STRAIGHT AND JOIN AMPHILL ROAD DROP OFF AND LOAD, TURN LEFT INTO KIMBOLTON ROAD DROP OFF AND LOAD,PROCEED STRAIGHT AND JOIN LIVERPOOL ROAD,TURN RIGHT INTO LURTON ROAD DROP OFF AND LOAD,TURN LEFT INTO BIRMINGHAM ROAD DROP OFF AND LOAD,PROCEED STRAIGHT INTO BIRMINGHAM ROAD DROP OFF AND LOAD,PROCEED STRAIGHT INTO TRAFFIC CIRCLE AT BIRMINGHAM,LIVERPOOL AND READING STREET DROP OFF AND LOAD AND RETURN BACK SAME ROUTE TO ETWATWA WEST TAXI RANK.
- 7.1.1.3 LAS VEGAS TAXI RANK (ETWATWA) (Origin), ATLAS TAXI RANK (Destination) -GPEMMBTA0135(1000PE1205LI00051298)FROM LASVEGAS TAXI RANK(ETWATWA) LOAD, TURN LEFT INTO EISELEN STREET, TURN RIGHT INTO MADIKIZELA STREET, TURN RIGHT INTO HOLLFONTEIN ROAD, TURN RIGHT INTO N12, OFF RAMP AND TURN RIGHT INTO ATLAS ROAD DROP OFF AND LOAD, TURN RIGHT INTO FINCH ROAD, TURN LEFT INTO FINCH ROADAT ATLAS TAXI RANK DROP OFF AND LOAD AND RETURN BACK SAME ROUTE TO LASVEGAS TAXI RANK(ETWATWA).
- 7.1.1.3 DAVEYTON MAIN TAXI RANK (Origin), MAMELODI DENNEBOOM TAXI RANK (Destination) -GPEMMBTA0136(1000P81000PM10051299)FROM DAVEYTON MAIN TAXI RANK LOAD, TURN LEFT INTO EISELEN STREET, TURN LEFT INTO TURTON STREET PROCEED STRAIGHT AND JOIN LURRIE ROAD, TURN RIGHT INTO KERK STREET, TURN LEFT INTO GELDENHUIS ROAD, TURN RIGHT INTO R25 BAPSFONTEIN ROAD, TURN LEFT INTO WAPADRAND LYNWOOD ROAD, PROCEED STRAIGHT INTO SIMON VERMOOD ROAD, TURN RIGHT INTO WATLOO ROAD TURN RIGHT INTO TSAMAYA ROAD, TURN RIGHT INTO MAMELODI DENNEBOOM TAXI RANK DROP 0FF AND LOAD AND RETURN BACK SAME TO DAVEYTON MAIN TAXI RANK.
- 7.1.1.3 NORTHMEAD MALL TAXI RANK (Origin), DAVEYTON MAIN TAXI RANK (Destination) -GPEMMBTA0139(1000J41000P800051300)FROM NORTHMEAD MALL TAXI RANK LOAD, PROCEED STRAIGHT INTO SECOND STREET, TURN LEFT INTO FIFTH STREET, TURN RIGHT INTO SNAKE ROAD, TURN LEFT INTO N12, OFF-RAMP AND TURN LEFT INTO R51 PAUL KRUGER ROAD, TURN RIGHT INTO KINGSWAY ROAD, TURN LEFT INTO HEALD ROAD DROP OFF AND LOAD, TURN LEFT INTO PASWANE STREET DROP OFF AND LOAD, TURN LEFT INTO NGOMANE STREET DROP OFF AND LOAD, TURN RIGHT INTO SEHOKO STREET DROP OFF AND LOAD, PROCEED STRAIGHT INTO SIGALO STREET DROP OFF AND LOAD ALONG THE ROUTE, PROCEED STRAIGHT INTO TONGA STREET DROP 0FF ALONG THE ROUTE , PROCEED STRAIGHT INTO RAMZA STREET DROP OFF AND LOAD ALONG THE ROUTE, PROCEED STRAIGHT INTO DUNGENI STREET DROP OFF AND LOAD ALONG THE ROUTE TURN RIGHT INTO GUMEDE STREETDROP OFF AND LOAD ALONG THE ROUTE PROCEED STRAIGHT INTO TURTON STREET DROP OFF AND LOAD, PROCEED STRAIGHT INTO MOCKE STREET DROP OFF AND LOAD ALONG THE ROUTE, PROCEED STRAIGHT INTO EISELEN STREET DROP OFF AND LOAD, TURN RIGHT INTO SEYISO STREET DROP OFF AND LOAD TURN RIGHT INTO MOLOKO STREET DROP OFF AND LOAD, TURN RIGHT INTO INAMA STREET DROP OFF AND LOAD, TURN LEFT INTO EISELEN STREET DROP OFF AND LOAD ALONG THE ROUTE, PROCEED STRAIGHT INTO DAVEYTON MAIN TAXI RANK DROP OFF AND LOAD AND RETURN BACK SAME ROUTE TO NORTHMEAD MALL TAXI RANK.
- 7.1.1.3 DAVEYTON MAIN TAXI RANK (Origin), SPRINGS STATION MAIN TAXI RANK (Destination) -GPEMMBTA0142(1000P81000OS00051301)FROM DAVEYTON STATION TAXI RANK LOAD, TURN RIGHT INTO EISELEN STREET, PROCEED STRAIGHT INTO HEALD ROAD, TURN RIGHT INTO KINGSWAY ROAD, TURN LEFT INTO R51 PAUL KRUGER ROAD, TURN LEFT INTO FOURTH AVENUE DROP OFF AND LOAD, TURN RIGHT INTO FIRST AVENUE DROP OFF AND LOAD, TURN LEFT INTO FIRST STREET DROP OFF AND LOAD, PROCEED

STRAIGHT INTO SPRINGS STATION TAXI RANK DROP OFF AND LOAD AND RETURN BACK SAME ROUTE TO DAVEYTON MAIN TAXI RANK.

- 7.1.1.3 DUNSWART STATION TAXI RANK (Origin), KINGSWAY TAXI RANK (Destination) -GPEMMBTA0151(1000J31000P500051302)FROM DUNSWART STATION TAXI RANK LOAD, TURN LEFT INTO LINCOLN STREET, TURN RIGHT INTO BENLEY STREET, TURN LEFT INTO READING ROAD, TURN LEFT INTO LANCASTER STREET, TURN LEFT INTO R23, TURN RIGHT INTO MAIN REEF ROAD, TURN LEFT INTO R29, TURN LEFT INTO R51, DROP OFF AND LOAD, TURN LEFT INTO KINGSWAY TAXI RANK DROP OFF LOAD AND RETURN BACK SAME ROUTE TO DUNSWART STATION TAXI RANK.
- 7.1.1.4 ACTONVILLE CIRCLE TAXI RANK (Origin), KINGSWAY TAXI RANK (Destination) -GPEMMBTA0153(1000BW1000P500051303)FROM ACTONVILLE CIRCLE TAXI RANK LOAD, PROCEED STRAIGHT INTO READING ROAD, TURN LEFT INTO LANCASTER ROAD, TURN LEFT INTO R23, TURN RTGHT INTO MAIN REEF ROAD, TURN LOEFT INTO R29, TURN LEFT INTO R51, DROP OFF AND LOAD, TURN LEFT INTO KINGSWAY TAXI RANK DROP OFF AND LOAD AND RETURN BACK SAME ROUTE TO ACTONVILLE CIRCLE TAXI RANK.
- 7.1.1.4 MAHAMBA TAXI RANK (Origin), KINGSWAY TAXI RANK (Destination) -GPEMMBTA0154(1000BX1000P500051304)FROM APEX INDUSTRIAL TEMPORARY ALLOCATED TAXI RANK LOAD, PROCEED STRAIGHT INTO APEX STREET, TURN RIGHT INTO DE TROIT ROAD, PROCEED STRAIGHT INTO APEX ROAD, TURN LEFT INTO MAIN REEF ROAD, TURN RIGHT INTO R29, TURN LEFT INTO R51 DROP OFF AND LOAD, TURN LEFT INTO KINGSWAY TAXI RANK DROP OFF AND LOAD AND RETURN BACK SAME ROUTE TO APEX INDUSTRIAL TEMPORARY ALLOCATED TAXI RANK.,
- 7.1.1.4 BARCELONA TAXI RANK (Origin), RYNFIELD TEMPORARY ALLOCATED TAXI RANK (Destination) -GPEMMBTA0155(1000PD1203E900051305)FROM BARCELONA TAXI RANK LOAD,PROCEED STRAIGHT INTO MORGAN MTEBATEBA ROAD,PROCEED STRAIGHT INTO DURANT ROAD, PROCEED STRAIGHT INTO SPRINGS ROAD DROP OFF AND LOAD,TURN LEFT INTO PRETORIA ROAD DROP OFF AND LOAD,PROCEED STRAIGHT INTO HASSIE PARK IN RYNFIELD DROP OFF AND LOAD AND RETURN BACK SAME ROUTE TO BARCELONA TAXI RANK.
- 7.1.1.4 BENONI STATION TAXI RANK (Origin), OAKMOOR A (OAKMOOR STATION) (Destination) -GPEMMBTA0121(1000P11000J000050997)FROM BENONI STATION TAXI RANK LOAD,TURN LEFT INTO LURTON ROAD,TURN LEFT INTO LIVERPOOL ROAD, TURN RIGHT INTO HARPUR AVENUE,TURN LEFT INTO BUNYAN STREET, PROCEED STRAIGHT INTO GREAT NORTH ROAD,TURN RIGHT INTO HIGH ROAD,PROCEED STRAIGHT INTO R23,TURN RIGHT INTO WORTHS STREET,TURN LEFT INTO OAKMORE STATION TAXI RANK DROP OFF AND LOAD AND RETURN BACK SAME ROUTE TO BENONI STATION TAXI RANK.
- 7.1.1.4 DUNSWART STATION TAXI RANK (Origin), ATLAS TAXI RANK (Destination) -GPEMMBTA0123(1000P81000J400050998)FROM DUNSWART STATION TAXI RANK LOAD, TURN LEFT INTO COMMISIONER STREET, TURN RIGHT INTO MAIN REEF ROAD, TURN LEFT INTO EDWARD STREET DROP OFF AND LOAD, TURN RIGHT INTO SUNNYSIDE STREET DROP OFF AND LOAD, TURN RIGHT INTO LAKEFIELD ROAD DROP OFF AND LOAD, PROCEED STRAIGHT INTO MAIN REEF ROAD DROP OFF AND LOAD , TURN LEFT INTO FUELED STREET DROP OFF AND LOAD, PROCEED STRAIGHT INTO MAIN REEF ROAD DROP OFF AND LOAD , TURN LEFT INTO FUELED STREET DROP OFF AND LOAD, PROCEED STRAIGHT INTO MERCURY STREET DROP OFF AND LOAD, PROCEED STRAIGHT INTO ATLAS TAXI RANK DROP OFF AND LOAD AND RETURN BACK SAME ROUTE TO DUNSWART STATION TAXI RANK.
- 7.1.1.4 DAVEYTON CENTRAL TAXI RANK (Origin), ATLASVILLE TAXI RANK (Destination) -GPEMMBTA0134(1000P81000P700050995)FROM DAVEYTON CENTRAL TAXI RANK LOAD, PROCEED STRAIGHT INTO TURTON STREET, PROCEED STRAIGHT AND JOIN LURRIE ROAD, TURN LEFT INTO KERK STREET, TURN LEFT INTO R51 PAUL KRUGER ROAD, DROP OFF AND LOAD, TURN RIGHT INTO BEDFONTEIN ROAD DROP OFF AND LOAD, TURN RIGHT INTO N12, OFF RAMP AND TURN RIGHT INTO ATLAS ROAD DROP OFF AND LOAD ALONG THE ROUTE, TURN RIGHT INTO FINCH ROAD, TURN LEFT INTO ATLAS TAXI RANK DROP OFF AND LOAD AND RETURN BACK SAME ROUTE TO DAVEYTON CENTRAL TAXI RANK.
- 7.1.1.4 LAKESIDE TAXI RANK (Lake Side Mall) (Origin), SEYISO & EISELEN STREET TEMPORARY ALLOCATED TAXI RANK (DAVEYTON) (Destination) - GPEMMBTA0103(1384361A2UYM00050996)FROM TEMPORARY ALLOCATED TAXI RANK NEXT TO LAKESIDE MALL IN BENONI LOAD TURN LEFT INTO VOORTREKKER STREET TURN LEFT INTO KEMPSTON STREET, TURN RIGHT INTO WILLSTEAD STREET, TURN LEFT INTO PRINCESS STREET, PROCEED STRAIGHT AND JOIN NEW MODDER ROAD, TURN LEFT INTO DAVEYTON ROAD, PROCEED STRAIGHT INTO HEALD STREET DROP OFF AND LOAD, PROCEED STRAIGHT INTO MATHEWSON STREET DROP OFF AND LOAD, PROCEED STRAIGHT INTO PHASWANA STREET DROP OFF AND LOAD, PROCEED STREET INTO NGOMANE STREET DROP OFF AND LOAD, PROCEED STRAIGHT INTO MPISANE STREET DROP OFF AND LOAD.PROCEED STRAIGHT INTO TRAFFIC CIRCLE DROP OFF AND LOAD.PROCEED STRAIGHT INTO EISELEN STREEET DROP OFF AND LOAD, PROCEED STRAIGHT INTO DAVEYTON MALL TAXI RANK DROP OFF AND LOAD, PROCEED STRAIGHT INTO EISELEN AND DUNGENI STREET DROP OFF AND LOAD, PROCEED STRAIGHT INTO WESLEY, PROCEED STRAIGHT INTO GUMEDE STREET, PROCEED STRAIGHT INTO THITHA THEATRE DROP OFF AND LOAD, PROCEED STRAIGHT INTO TUTON STREET DROP OFF AND LOAD, PROCEED STRAIGHT INTO CATHOLIC CHURCH DROP OFF AND LOAD, PROCEED STRAIGHT INTO GUMBI STREET DROP OFF AND LOAD.PROCEEED STRAIGHT INTO KWA KHUMALO SHOP DROP OFF AND LOAD.PROCEED STRAIGHT 54

INTO POLONY PASSAGE DROP OFF AND LOAD ,PROCEED STRAIGHT INTO NKABINDE STREET DROP OFF AND LOAD,PROCEED STRAIGHT INTO BHEKUZULU AND EISELEN STREET DROP OFF AND LOAD,PROCEED STRAIGHT INTO INAMA STREET DROP OFF AND LOAD,PROCEED STRAIGHT INTO SEYISO AND EISELEN TEMPORARY ALLOCATED TAXI RANK DROP- OFF AND LOAD AND RETURN BACK SAME ROUTE TO LAKESIDE TAXI RANK.

- 7.1.1.4 LAS VEGAS TAXI RANK (ETWATWA) (Origin), SPRINGS STATION MAIN TAXI RANK (Destination) -GPEMMBTA0132(1000BX1000P500050993)FROM LASVEGAS TAXI RANK (ETWATWA) LOAD,TURN LEFT INTO EISELEN STREET,TURN RIGHT INTO R555, PROCEED STRAIGHT INTO PANSY STREET,PROCEED STRAIGHT INTO MAIN WELGEDACHT DROP OFF AND LOAD,TURN LEFT INTO R29 SPRINGS ROAD DROP OFF AND LOAD,TURN RIGHT INTO SECOND STREET DROP OFF AND LOAD,PROCEED STRAIGHT INTO SPRINGS STATION TAXI RANK DROP OFF AND LOAD AND RETURN BACK SAME ROUTE TO LASVEGAS TAXI RANK(ETWATWA).
- 7.1.1.4 BARCELONA TAXI RANK (Origin), RYNFIELD TEMPORARY ALLOCATED TAXI RANK (Destination) -GPEMMBTA0133(1000PD1203E900050994)FROM BARCELONA TAXI RANK LOAD,PROCEED STRAIGHT INTO MORGAN MTEBATEBA ROAD,PROCEED STRAIGHT INTO DURANT ROAD, PROCEED STRAIGHT INTO SPRINGS ROAD DROP OFF AND LOAD,TURN LEFT INTO PRETORIA ROAD DROP OFF AND LOAD,PROCEED STRAIGHT INTO HASSIE PARK IN RYNFIELD DROP OFF AND LOAD AND RETURN BACK SAME ROUTE TO BARCELONA TAXI RANK.
- 7.1.1.4 DAVEYTON MAIN TAXI RANK (Origin), PRETORIA LONG DISTANCE TAX RANK (Destination) -GPEMMBTA0156(1000P81001FJ10051306)FROM DAVEYTON TAXI RANK LOAD,PROCEED STRAIGHT INTO EISELEN STREET,TURN LEFT INTO TURTON STREET,PROCEED STRAIGHT INTO LURRIE ROAD,TURN RIGHT INTO KERK STREET,TURN LEFT INTO GELDENHUIS STREET R32,PROCEED STRAIGHT INTO BIRCH ROAD,PROCEED STRAIGHT AND JOIN ELMA ROAD,PROCEED STRAIGHT AND JOIN THIRD STREET,TURN RIGHT INTO R23,TURN RIGHT INTO R21,PROCEED STRAIGHT INTO MANDELA DRIVE,TURN LEFT INTO BOSMAN STREET,PROCEED STRAIGHT INTO PRETORIA LONG DISTANCE TAXI RANK DROP OFF AND LOAD,AND RETURN BACK SAME ROUTE TO DAVEYTON TAXI RANK.
- 7.1.1.5 DAVEYTON CENTRAL TAXI RANK (Origin), ETWATWA EAST LASVEGAS TAXI RANK (Destination) -GPEMMBTA0158(1000P61001JI00051307)FROM DAVEYTON MAIN TAXI RANK LOAD, TURN LEFT INTO EISELEN STREET,TURN RIGHT INTO EISELEN STREET,TURN LEFT INTO KOPPIE MOTIBANG STREET DROP OFF AND LOAD,PROCEED STRAIGHT INTO LONDON CITY STREET DROP OFF AND LOAD,TURN LEFT INTO NGUNGUNYANE STREET DROP OFF AND LOD,TURN RIGHT ITO EMPILWENI STREET DROP OFF AND LOAD,PROCEED STRAIGHT INTO STATION STREET DROP OFF AND LOAD,TURN LEFT INTO EISELEN STREET DROP OFF AND LOAD,TURN LEFT INTO CHRIS HANI DRIVE DROP OFF AND LOAD, TURN RIGHT INTO MADIKIZELA ROAD DROP OFF AND LOAD,TURN RIGHT INTO GUINEA FOUL STREET DROP OFF AND LOAD,PROCEED STRAIGHT INTO MAIN STREET DROP OFF AND LOAD,TURN LEFT INTO EISELEN STREET DROP OFF AND LOAD TURN RIGHT INTO MAIN STREET DROP OFF AND LOAD,TURN LEFT INTO EISELEN STREET DROP OFF AND LOAD TURN RIGHT INTO ETWATWA EAST (LASVEGAS) TAXI RANK DROP OFF AND LOAD AND RETURN BACK SAME ROUTE TO DAVEYTON MAIN TAXI RANK.
- 7.1.1.5 DAVEYTON MAIN TAXI RANK (Origin), Graskop (Graskop) (Destination) -GPEMM(BTALD)0159(1001K08200XO10225148)FROM DAVEYTON TAXI RANK TO MATIBIDI TAXI RANK.

### FORWARD JOURNEY:

FROM DAVEYTON MAIN TAXI RANK, DAVEYTON, DISTRICT BENONI IN EKURHULENI METROPOLITAN MUNICIPALITY AT GAUTENG PROVINCE, PROCEED TO HEALD STREET, TURN LEFT INTO KINGSWAY AND CONTINUE WITH KINGSWAY TO THE R22 ON-RAMP. PROCEED ALONG THE R22 TO WITBANK WHERE THE R22 BECOMES THE N4. CONTINUE ON THE N4 VIA MIDDLEBURG TO BELFAST. AT BELFAST TURN ONTO THE R540 TO LYDENBURG AT LYDENBURG TURN ONTO THE R36 AND TRAVEL VIA OHRIGSTAD TO MOGABA WHERETHE VEHILCE WILL TURN ONTO R532 AND TRAVEL TO 96 MATIBIDI LOCATION, SITUATED ON ELANDSFONTEIN 435, DISTRUCT PLIGRIMS REST IN MPUMALANGA PROVINCE.

### **RETURN JOURNEY:**

FROM 96 MATIBIDI LOCATION, SITUATED ON ELANDSFONTEIN 435 DISTRICT PILGRIMS REST, THE VEHICLE WILL TRAVEL ALONG R532 TO MOGABA AND THEN TURN ONTO THE R36 AND TRAVEL VIA OHRIGSTAD TO LYDENBURG AT LYDENBURG THE VEHICLE WILL TURN ONTO THE R540 AND TRAVEL TO BELFAST AT BELFAST CONTINUE ON THE N4 VIA MIDDLEBURG PROCEED ALONG N4 TO WITBANK WHERE THE N4 BECOMES THE R22 TAKE THE R22 OFF-RAMP AND TRAVEL TO KINGSWAY AND CONTINUE WITH KINGSWAY TURNING RIGHT INTO HEALD STREET AND PROCEED TO DAVEYTON MAIN TAXI RANK, DAVEYTON DISTRICT BENONI AT EKURHULENI METROPOLITAN MUNICIPALITY IN GAUTENG PROVINCE.

## 7.1.1.5 BENONI STATION TAXI RANK (Origin), Groblersdal (Groblersdal) (Destination) -

GPEMM(BTALD)0169(1000P15201ŇM10198865)FRÓM BENONÍ ŠTATION TÁXI RANK LOAD, TURN LEFT INTO LUTON ROAD, TURN LEFT INTO LIVERPOOL ROAD, TURN RIGHT INTO HARPUR AVENUE, TURN RIGHT INTO VOORTREKKER STREET, TURN LEFT INTO R23, PROCEED STRAIGHT AND JOIN SNAKE ROAD, PROCEED

STRAIGHT AND JOIN PRETORIA ROAD R25 (BAPSFONTEIN), PROCEED STRAIGHT AND PASS BRONKHORSPRUIT, PAS VERENA, PROCEED STRAIGHT AND PAASS DENNILTON .TURNRIGHTITNO R25, PROCEED STRAIGHT AND JOIN VAN RIEBEECK STREET, TURN RIGHT INTO VOORTREKKER STREET, TURN LEFT INTO KLIP STREET INTO GROBLERSDAL TAXI RANK DROP OFF AND LOAD AND RETURN BACK SAME ROUTE TO BENONI STATION TAXI RANK.

7.1.1.5 DUNSWART STATION TAXI RANK (Origin), SIYABUSWA TAXI RANK (Destination) -GPEMM(BTALD)0166(1001JS10024O10198864)FROM DUNSWART STATION TAXI RANK LOAD, TURN LEFT COMMISSIONER STREET, TURN RIGHT INTO MAIN REEF ROAD PROCEED STRAIGHT AND JOIN PRINCESS AVENUE, PROCEED STRAIGHT AND JOIN NEW MODDER ROAD,TURN LEFT INTO SNAKE ROAD,PROCEED STRAIGHT AND JOIN PRETORIA ROAD, PROCEED STRAIGHT AND JOIN BAPSFONTAIN R25, TURN LEFT INTO EKANDUSTRIA R568,PROCEED STRAIGHT AND PASS KWA-MHLANGA, PROCEED STRAIGHT AND PASS VAALBANK TURN RIGHT INTO MAPHOHLA INTO SIYABUSWA TAXI RANK DROP OFF AND LOAD AND RETURN BACK SAME ROUTE TO DUNSWART STATION TAXI RANK.

3) 2631 MAYFIELD STREET, DAVEYTON, BENONI,

Gazette Number: EKU - New App 31 (10 Sep 2018)

1513 Benoni Taxi Association

5) 1 x 15 (Seating)

- 1) AOGPGP0125394 2) IB LANGA 7402190783085 9
- 4) not available New OL
- 6)
- 7.1.) Proposed List of Routes
- 7.1.1.) Minibus taxi-type service
- 7.1.1.1. BARCELONA TAXI RANK (Origin), DUNSWART STATION TAXI RANK (Destination) -GPEMMBTA0111(1000P81000J100050971)FROM BARCELONA TAXI RANK LOAD, PROCEED STRAIGHT INTO ETWATWA WEST TAXI RANK LOAD,PROCEED STRAIGHT INTO KOPIE MOTEBANG AVENUE,TURN RIGHT INTO HOLLFONTEIN ROAD,TURN RIGHT INTO N12,OFF RAMP INTO ATLAS ROAD, TURN RIGHT INTO COMMISIONER STREET,PROCEED STRAIGHT INTO DUNSWARD STATION TAXI RANK DROP OFF AND LOAD AND RETURN BACK SAME ROUTE TO BARCELONA TAXI RANK.
- 7.1.1.2. DAVEYTON MAIN TAXI RANK (Origin), DUNSWART STATION TAXI RANK (Destination) -GPEMMBTA0112(1000XP1000P800050972)FROM DAVEYTON MAIN TAXI RANK LOAD,PROCEED STRAIGHT INTO EISELEN STREET,PROCEED STRAIGHT AND JOIN HEALD STREET,PROCEED STRAIGHT INTO DAVEYTON ROAD,TURN RIGHT INTO NEW MODDER ROAD,PROCEED STRAIGHT AND JOIN AMPHILL AVENUE,PROCEED STRAIGHT AND JOIN MAIN REEF ROAD,TURN LEFT INTO COMMISSIONER STREET,TURN RIGHT INTO DUNSWART TAXI RANK DROP OFF AND LOAD AND RETURN BACK SAME ROUTE TO DAVEYTON MAIN TAXI RANK.
- 7.1.1.3. BENONI MARKET TAXI RANK (Origin), MAMKELI STREET TEMPORARY ALLOCATED TAXI RANK (WATTVILLE) (Destination) - GPEMMBTA0115(1000XP1000P100050973)FROM BENONI MARKET TAXI RANK LOAD, TURN RIGHT INTO LURTON ROAD, TURN LEFT INTO BIRMINGHAM ROAD, TURN RIGHT INTO READING ROAD, PROCEED STRAIGHT AND JOIN MABUYA STREET DROP OFF AND LOAD, TURN LEFT INTO DUBE STREET DROP OFF AND LOAD, PROCEED STRAIGHT AND TURN RIGHT INTO XABA STREET DROP OFF AND LOAD, PROCEED STRAIGHT INTO MAMKELI STREET DROP OFF AND LOAD AND RETURN BACK SAME ROUTE TO BENONI MARKET TAXI RANK.
- 7.1.1.4. BENONI STATION TAXI RANK (Origin), DAVEYTON MAIN TAXI RANK (Destination) -GPEMMBTA0113(1000XP1001FJ10050974)FROM BENONI STATION TAXI RANK LOAD, TURN LEFT INTO LIVERPOOL ROAD, TURN RIGHT INTO HARPER AVENUE, TURN RIGHT INTO VOORTREKKER STREET, TURN LEFT INTO SNAKE ROAD, TURN RIGHT INTO MAIN REEF ROAD, TURN LEFT INTO DAVEYTON ROAD, PROCEED STRAIGHT AND JOIN HEALD STREET, PROCEED STRAIGHT INTO PHASWANE STREET DROP OFF AND LOAD, PROCEED STRAIGHT INTO NGOMANE STREET DROP OFF AND LOAD, PROCEED STRAIGHT INTO NOOMANE STREET DROP OFF AND LOAD, PROCEED STRAIGHT INTO MOLOKE STREET DROP OFF AND LOAD, PROCEED STRAIGHT INTO MOCKE STREET DROP OFF AND LOAD, PROCEED STRAIGHT INTO RAMZA STREET DROP OFF AND LOAD, PROCEED STRAIGHT INTO SEHOKO STREET DROP OFF AND LOAD, PROCEED STRAIGHT INTO MOCKE STREET DROP OFF AND LOAD, PROCEED STRAIGHT INTO RAMZA STREET DROP OFF AND LOAD, PROCEED STRAIGHT INTO ITHONGA STREET DROP OFF AND LOAD, PROCEED STRAIGHT INTO ISIGALO STREET DROP OFF AND LOAD, PROCEED STRAIGHT INTO GUMEDE STREET DROP OFF AND LOAD, PROCEED STRAIGHT INTO TURTON STREET DROP OFF AND LOAD, PROCEED STRAIGHT INTO MOLOKO STREET DROP OFF AND LOAD, PROCEED STRAIGHT INTO GUMEDE STREET DROP OFF AND LOAD, PROCEED STRAIGHT INTO TURTON STREET DROP OFF AND LOAD, PROCEED STRAIGHT INTO MOLOKO STREET DROP OFF AND LOAD, PROCEED STRAIGHT INTO BUMEDE STREET DROP OFF AND LOAD, PROCEED STRAIGHT INTO TURTON STREET DROP OFF AND LOAD, PROCEED STRAIGHT INTO MOLOKO STREET DROP OFF AND LOAD, PROCEED STRAIGHT INTO BUD OFF AND LOAD, TURN LEFT INTO SEYISO STREET, TURN RIGHT INTO MOLOKO STREET, TURN RIGHT INTO INAMA STREET, TURN LEFT INTO EISELEN STREET, PROCEED STRAIGHT INTO DAVEYTON MAIN TAXI RANK DROP OFF AND LOAD AND RETURN BACK SAME ROUTE TO BENONI STATION TAXI RANK.
- 7.1.1.5. BENONI STATION TAXI RANK (Origin), PRETORIA BOSMAN STATION TAXI RANK (Destination) -GPEMMBTA0114(1000P71000L810050975)FROM BENONI STATION TAXI RANK LOAD,PROCEED STRAIGHT INTO LURTON ROAD, TURN LEFT INTO LIVERPOOL STREET,TURN RIGHT INTO HARPUR AVENUE,TURN LEFT INTO

BUNYAN STREET, PROCEED STRAIGHT AND JOIN GREAT NORTH ROAD, TURN RIGHT INTO HIGH ROAD, PROCEED STRAIGHT AND JOIN R25 (OLIFANTS ROAD) TURN RIGHT INTO FREEWAY R21, PROCEED STRAIGHT INTO MANDELA DRIVE, TURN LEFT INTO BOSMAN STREET, PROCEED STRAIGHT INTO BOSMAN STATION TAXI RANK DROP OFF AND LOAD AND RETURN BACK SAME ROUTE TO BENONI TAXI RANK.

- 7.1.1.6. ETWATWA EAST LASVEGAS TAXI RANK (Origin), BENONI TRAFFIC CIRCLE CORNER OF LIVERPOOL, BIRNMINGHAM & READING STREET (Destination) - GPEMMBTA0116(1000P81000XP00050977)FROM ETWATWA EAST LASVEGAS TAXI RANK LOAD,INTO EISELEN STREET,PROCEED STRAIGHT AND TURN RIGHT INTO MADIKIZELA STREET,TURN RIGHT INTO HOLLFONTEIN PROCEED STRAIGHT AND JOIN N12, OFF RAMP INTO SNAKE ROAD TURN RIGHT INTO NEW MODDER ROAD,PROCEED STRAIGHT AND JOIN AMPHILL ROAD DROP OFF AND LOAD, TURN LEFT INTO TOM JONES STREET DROP OFF AND LOAD,TURN RIGHT INTO HAPUR AVENUE DROP OFF AND LOAD, TURN LEFT INTO LIVERPOOL ROAD,TURN RIGHT INTO LURTON ROAD DROP OFF AND LOAD,TURN LEFT INTO BIRMINGHAM ROAD DROP OFF AND LOAD,PROCEED STRAIGHT INTO TRAFFIC CIRCLE AT BIRMINGHAM,LIVERPOOL AND READING DROP OFF AND LOAD AND RETURN BACK SAME ROUTE TO ETWATWA EAST LASVEGAS TAXI RANK.
- 7.1.1.7. DAVEYTON MAIN TAXI RANK (Origin), NORTHMEAD TAXI RANK (Destination) -GPEMMBTA0131(1205LB1000P500050976)FROM DAVEYTON TAXI RANK LOAD, PROCEED STRAIGHT INTO TURTON STREET, PROCEED STRAIGHT INTO LURRIE ROAD, TURN LEFT INTO KERK STREET, TURN LEFT INTO R51, TURN RIGHT INTO PUTFONTEIN ROAD, TURN RIGHT INTO N12, OFF RAMP INTO SNAKE ROAD, TURN RIGHT INTO PRETORIA ROAD, TURN LEFT INTO ELEVENTH STREET, TURN RIGHT INTO O'LERRYMEIL STREET, PROCEED STRAIGHT INTO STOCKROSS STREET, PROCEED STRAIGHT AND JOIN HANNEKOM STREET, PROCEED STRAIGHT INTO WEBB STREET DROP OFF AND LOAD, TURN RIGHT INTO GREAT NBORTH ROAD DROP OFF AND LOAD, TURN LEFT INTO HOSPITAL ROAD DROP OFF AND LOAD, TURN LEFT INTO NORTHMEAD TAXI RANK DROP OFF AND LOAD AND RETURN BACK SAME ROUTE TO DAVEYTON TAXI RANK.
- 7.1.1.8. DAVEYTON MAIN TAXI RANK (Origin), OAKMORE STATION TAXI RANK (Destination) -GPEMMBTA0118(1000J21000J300050980)FROM DAVEYTON MAIN TAXI RANK LOAD, TURN RIGHT INTO EISELEN STREET, PROCEED STRAIGHT INTO HEALD STREET, TURN RIGHT INTO KINGSWAY ROAD, TURN RIGHT INTO R51, TURN LEFT INTO SPRINGS ROAD, PROCEED STRAIGHT AND TURN RIGHT INTO PRETORIA ROAD, TURN LEFT INTO PUTFONTEIN ROAD, TURN RIGHT INTO R23, TURN RIGHT INTO OLD PRETORIA ROAD, TURN LEFT INTO OAKMOOR STATION TAXI RANK DROP OFF AND LOAD AND RETURN BACK SAME ROUTE TO DAVEYTON MAIN TAXI RANK.
- 7.1.1.9. BENONI STATION TAXI RANK (Origin), BARCELONA TAXI RANK (Destination) -GPEMMBTA0119(1000P11000PD00050981)FROM BENONI STATION TAXI RANK LOAD, TURN LEFT INTO LURTON ROAD, TURN LEFT INTO LIVERPOOL ROAD, TURN RIGHT INTO HAPUR AVENUE, TURN LEFT INTO BUNYAN STREET, TURN RIGHT INTO N12, OFF-RAMP AND TURN LEFT INTO PUTFONTEIN ROAD DROP OFF AND LOAD, TURN LEFT INTO R51 DROP OFF AND LOAD, PROCEED STRAIGHT INTO DURANT ROAD DROP OFF AND LOAD, PROCEED STRAIGHT INTO MORGAN TEBATABA ROAD DROP OFF AND LOAD, PROCEED STRAIGHT INTO BARCELONA TAXI RANK DROP OFF AND LOAD AND RETURN BACK SAME ROUTE TO BENONI STATION TAXI RANK,
- 7.1.1.1 LAKESIDE TAXI RANK (Lake Side Mall) (Origin), DUNGENI (Daveyton) (Destination) -GPEMMBTA0102(1000P21383T900050992)FROM LAKESIDE MALL TAXI RANK LOAD, TURN LEFT INTO VOORTREKKER STREET, TURN LEFT INTO KEMPSTON STREET, TURN RIGHT INTO WILLSTEAD STREET, TURN LEFT INTO PRINCESS STREET, PROCEED STRAIGHT AND JOIN NEW MODDE ROAD, TURN LEFT INTO DAVEYTON ROAD, PROCEED STRAIGHT INTO HEALD STREET DROP OFF AND LOAD , PROCEED STRAIGHT INTO MATHEWSON STREET DROP OFF AND LOAD, PROCEED STRAIGHT INTO BRITS STREET DROP OFF AND LOAD, U-TURN AT MATHEWSON STREET, TURN LEFT INTO SEHOKO STREET DROP OFF AND LOAD, PROCEED STRAIGHT INTO THONGA STREET DROP OFF AND LOAD, TURN LEFT INTO DUNGENI STREET DROP OFF AND LOAD, U-TURN AT DUNGENI STREET, INTO EISELEN STREET DROP OFF AND LOAD AND RETURN BACK SAME ROUTE TO LAKESIDE TAXI RANK.
- 7.1.1.1 LAS VEGAS TAXI RANK (ETWATWA) (Origin), SPRINGS STATION MAIN TAXI RANK (Destination) -GPEMMBTA0132(1000BX1000P500050993)FROM LASVEGAS TAXI RANK (ETWATWA) LOAD,TURN LEFT INTO EISELEN STREET,TURN RIGHT INTO R555, PROCEED STRAIGHT INTO PANSY STREET,PROCEED STRAIGHT INTO MAIN WELGEDACHT DROP OFF AND LOAD,TURN LEFT INTO R29 SPRINGS ROAD DROP OFF AND LOAD,TURN RIGHT INTO SECOND STREET DROP OFF AND LOAD,PROCEED STRAIGHT INTO SPRINGS STATION TAXI RANK DROP OFF AND LOAD AND RETURN BACK SAME ROUTE TO LASVEGAS TAXI RANK(ETWATWA).
- 7.1.1.1 BARCELONA TAXI RANK (Origin), RYNFIELD TEMPORARY ALLOCATED TAXI RANK (Destination) -GPEMMBTA0133(1000PD1203E900050994)FROM BARCELONA TAXI RANK LOAD, PROCEED STRAIGHT INTO MORGAN MTEBATEBA ROAD, PROCEED STRAIGHT INTO DURANT ROAD, PROCEED STRAIGHT INTO SPRINGS ROAD DROP OFF AND LOAD, TURN LEFT INTO PRETORIA ROAD DROP OFF AND LOAD, PROCEED STRAIGHT INTO HASSIE PARK IN RYNFIELD DROP OFF AND LOAD AND RETURN BACK SAME ROUTE TO BARCELONA TAXI RANK.

- 7.1.1.1 DAVEYTON CENTRAL TAXI RANK (Origin), ATLASVILLE TAXI RANK (Destination) -GPEMMBTA0134(1000P81000P700050995)FROM DAVEYTON CENTRAL TAXI RANK LOAD, PROCEED STRAIGHT INTO TURTON STREET, PROCEED STRAIGHT AND JOIN LURRIE ROAD, TURN LEFT INTO KERK STREET, TURN LEFT INTO R51 PAUL KRUGER ROAD, DROP OFF AND LOAD, TURN RIGHT INTO BEDFONTEIN ROAD DROP OFF AND LOAD, TURN RIGHT INTO N12, OFF RAMP AND TURN RIGHT INTO ATLAS ROAD DROP OFF AND LOAD ALONG THE ROUTE, TURN RIGHT INTO FINCH ROAD, TURN LEFT INTO ATLAS TAXI RANK DROP OFF AND LOAD AND RETURN BACK SAME ROUTE TO DAVEYTON CENTRAL TAXI RANK.
- 7.1.1.1 LAKESIDE TAXI RANK (Lake Side Mall) (Origin), SEYISO & EISELEN STREET TEMPORARY ALLOCATED TAXI RANK (DAVEYTON) (Destination) - GPEMMBTA0103(1384361A2UYM00050996)FROM TEMPORARY ALLOCATED TAXI RANK NEXT TO LAKESIDE MALL IN BENONI LOAD, TURN LEFT INTO VOORTREKKER STREET, TURN LEFT INTO KEMPSTON STREET, TURN RIGHT INTO WILLSTEAD STREET, TURN LEFT INTO PRINCESS STREET, PROCEED STRAIGHT AND JOIN NEW MODDER ROAD, TURN LEFT INTO DAVEYTON ROAD, PROCEED STRAIGHT INTO HEALD STREET DROP OFF AND LOAD, PROCEED STRAIGHT INTO MATHEWSON STREET DROP OFF AND LOAD, PROCEED STRAIGHT INTO PHASWANA STREET DROP OFF AND LOAD, PROCEED STREET INTO NGOMANE STREET DROP OFF AND LOAD, PROCEED STRAIGHT INTO MPISANE STREET DROP OFF AND LOAD, PROCEED STRAIGHT INTO TRAFFIC CIRCLE DROP OFF AND LOAD, PROCEED STRAIGHT INTO EISELEN STREEET DROP OFF AND LOAD PROCEED STRAIGHT INTO DAVEYTON MALL TAXI RANK DROP OFF AND LOAD, PROCEED STRAIGHT INTO EISELEN AND DUNGENI STREET DROP OFF AND LOAD, PROCEED STRAIGHT INTO WESLEY, PROCEED STRAIGHT INTO GUMEDE STREET, PROCEED STRAIGHT INTO THITHA THEATRE DROP OFF AND LOAD.PROCEED STRAIGHT INTO TUTON STREET DROP OFF AND LOAD.PROCEED STRAIGHT INTO CATHOLIC CHURCH DROP OFF AND LOAD, PROCEED STRAIGHT INTO GUMBI STREET DROP OFF AND LOAD, PROCEEED STRAIGHT INTO KWA KHUMALO SHOP DROP OFF AND LOAD, PROCEED STRAIGHT INTO POLONY PASSAGE DROP OFF AND LOAD , PROCEED STRAIGHT INTO NKABINDE STREET DROP OFF AND LOAD, PROCEED STRAIGHT INTO BHEKUZULU AND EISELEN STREET DROP OFF AND LOAD, PROCEED STRAIGHT INTO INAMA STREET DROP OFF AND LOAD, PROCEED STRAIGHT INTO SEYISO AND EISELEN TEMPORARY ALLOCATED TAXI RANK DROP- OFF AND LOAD AND RETURN BACK SAME ROUTE TO LAKESIDE TAXI RANK
- 7.1.1.1 BENONI STATION TAXI RANK (Origin), OAKMOOR A (OAKMOOR STATION) (Destination) -GPEMMBTA0121(1000P11000J00050997)FROM BENONI STATION TAXI RANK LOAD,TURN LEFT INTO LURTON ROAD,TURN LEFT INTO LIVERPOOL ROAD, TURN RIGHT INTO HARPUR AVENUE,TURN LEFT INTO BUNYAN STREET, PROCEED STRAIGHT INTO GREAT NORTH ROAD,TURN RIGHT INTO HIGH ROAD,PROCEED STRAIGHT INTO R23,TURN RIGHT INTO WORTHS STREET,TURN LEFT INTO OAKMORE STATION TAXI RANK DROP OFF AND LOAD AND RETURN BACK SAME ROUTE TO BENONI STATION TAXI RANK.
- 7.1.1.1 DUNSWART STATION TAXI RANK (Origin), ATLAS TAXI RANK (Destination) -GPEMMBTA0123(1000P81000J400050998)FROM DUNSWART STATION TAXI RANK LOAD, TURN LEFT INTO COMMISIONER STREET, TURN RIGHT INTO MAIN REEF ROAD, TURN LEFT INTO EDWARD STREET DROP OFF AND LOAD, TURN RIGHT INTO SUNNYSIDE STREET DROP OFF AND LOAD, TURN RIGHT INTO LAKEFIELD ROAD DROP OFF AND LOAD, PROCEED STRAIGHT INTO MAIN REEF ROAD DROP OFF AND LOAD , TURN LEFT INTO FUELED STREET DROP OFF AND LOAD, PROCEED STRAIGHT INTO MAIN REEF ROAD DROP OFF AND LOAD , TURN LEFT INTO FUELED STREET DROP OFF AND LOAD, PROCEED STRAIGHT INTO MERCURY STREET DROP OFF AND LOAD, PROCEED STRAIGHT INTO ATLAS TAXI RANK DROP OFF AND LOAD AND RETURN BACK SAME ROUTE TO DUNSWART STATION TAXI RANK.
- 7.1.1.1 LAS VEGAS TAXI RANK (ETWATWA) (Origin), SPRINGS STATION MAIN TAXI RANK (Destination) -GPEMMBTA0124(1000PE1000OS00051000)FROM LASVEGAS TAXI RANK (ETHWATHWA) LOAD,TURN LEFT INTO EISELEN STREET,TURN RIGHT INTO R555, PROCEED STRAIGHT INTO PANSY STREET,PROCEED STRAIGHT INTO MAIN WELGEDACHT DROP OFF AND LOAD,TURN LEFT INTO R29 SPRINGS ROAD DROP OFF AND LOAD,TURN RIGHT INTO SECOND STREET DROP OFF AND LOAD,PROCEED STRAIGHT INTO SPRINGS STATION TAXI RANK DROP OFF AND LOAD AND RETURN BACK SAME ROUTE TO LASVEGAS TAXI RANK(ETHWATHWA).
- 7.1.1.1 DAVEYTON CENTRAL TAXI RANK (Origin), ATLASVILLE TAXI RANK (Destination) -GPEMMBTA0125(1000P81205LI00051002)FROM DAVEYTON CENTRAL TAXI RANK LOAD,PROCEED STRAIGHT INTO TURTON STREET,PROCEED STRAIGHT AND JOIN LURRIE ROAD,TURN LEFT INTO KERK STREET,TURN LEFT INTO R51 PAUL KRUGER ROAD,DROP OFF AND LOAD,TURN RIGHT INTO BEDFONTEIN ROAD DROP OFF AND LOAD,TURN RIGHT INTO N12,OFF RAMP AND TURN RIGHT INTO ATLAS ROAD DROP OFF AND LOAD ALONG THE ROUTE,TURN RIGHT INTO FINCH ROAD,TURN LEFT INTO ATLAS TAXI RANK DROP OFF AND LOAD AND RETURN BACK SAME ROUTE TO DAVEYTON CENTRAL TAXI RANK.
- 7.1.1.1 LAS VEGAS TAXI RANK (ETWATWA) (Origin), ATLASVILLE TAXI RANK (Destination) -GPEMMBTA0126(1000PE1205LI00051004)FROM LASVEGAS TAXI RANK(ETWATWA) LOAD, TURN LEFT INTO EISELEN STREET, TURN RIGHT INTO MADIKIZELA STREET, TURN RIGHT INTO HOLLFONTEIN ROAD, TURN RIGHT INTO N12, OFF RAMP AND TURN RIGHT INTO ATLAS ROAD DROP OFF AND LOAD, TURN RIGHT INTO FINCH ROAD, TURN LEFT INTO FINCH ROAD DROP OFF AND LOAD AND RETURN BACK SAME ROUTE TO ETWATWA TAXI RANK (ETWATWA).

- 7.1.1.2 BENONI STATION TAXI RANK (Origin), BARCELONA TAXI RANK (Destination) -GPEMMBTA0127(1000P81000PM10051005)FROM BENONI STATION TAXI RANK LOAD, TURN LEFT INTO LURTON ROAD, TURN LEFT INTO LIVERPOOL ROAD, TURN RIGHT INTO HAPUR AVENUE, TURN LEFT INTO BUNYAN STREET, TURN RIGHT INTO N12, OFF-RAMP AND TURN LEFT INTO PUTFONTEIN ROAD DROP OFF AND LOAD, TURN LEFT INTO R51 DROP OFF AND LOAD, PROCEED STRAIGHT INTO DURANT ROAD DROP OFF AND LOAD, PROCEED STRAIGHT INTO MORGAN TEBATABA ROAD DROP OFF AND LOAD, PROCEED STRAIGHT INTO BARCELONA TAXI RANK DROP OFF AND LOAD AND RETURN BACK SAME ROUTE TO BENONI STATION TAXI RANK,
- 7.1.1.2 BENONI STATION TAXI RANK (Origin), KEMPTON PARK STATION TAXI RANK (Destination) -GPEMMBTA0128(1000J41000P800051006)FROM BENONI STATION TAXI RANK LOAD, TURN LEFT INTO LURTON ROAD, TURN LEFT INTO LIVERPOOL ROAD, TURN RIGHT INTO HAPUR AVENUE, TURN LEFT INTO BUNYAN STREET , PROCEED STRAIGHT INTO GREAT NORTH ROAD, POMONA M32, TURN LEFT INTO ALBERTROSS ROAD, TURN RIGHT INTO LANGHOVEN STREET, TURN LEFT INTO CENTRAL AVENUE, TURN LEFT INTO PRETORIA ROAD, TURN RIGHT INTO KEPMTON PARK STATION TAXI RANK DROP OFF AND LOAD AND RETURN BACK SAME ROUTE TO BENONI STATION TAXI RANK.
- 7.1.1.2 BENONI STATION TAXI RANK (Origin), OAKMORE STATION TAXI RANK (Destination) -GPEMMBTA0129(1000P81000OS00051007)FROM BENONI STATION TAXI RANK LOAD,TURN LEFT INTO LURTON ROAD,TURN LEFT INTO LIVERPOOL ROAD, TURN RIGHT INTO HARPUR AVENUE,TURN LEFT INTO BUNYAN STREET, PROCEED STRAIGHT INTO GREAT NORTH ROAD,TURN RIGHT INTO HIGH ROAD,PROCEED STRAIGHT INTO R23,TURN RIGHT INTO WORTHS STREET,TURN LEFT INTO OAKMORE STATION TAXI RANK DROP OFF AND LOAD AND RETURN BACK SAME ROUTE TO BENONI STATION TAXI RANK.
- 7.1.1.2 DAVEYTON MAIN TAXI RANK (Origin), APEX-INDUSTRIES TAXI RANK (Destination) -GPEMMBTA0130(1000J11000P500051009)FROM DAVEYTON TAXI RANK LOAD, TURN RIGHT INTO EISELEN STREET, PROCEED STRAIGHT INTO HEALD STREET, PROCEED STRAIGHT INTO DAVEYTON ROAD, TURN LEFT INTO MAIN REEF ROAD, TURN RIGHT INTO APEX ROAD DROP OFF AND LOAD, TURN LEFT INTO DE TROIT ROAD, TURN RIGHT INTO APEX STREET, IN APEX INDUSTRIES DROP OFF AND LOAD AND RETURN BACK SAME ROUTE TO DAVEYTON TAXI RANK.
- 7.1.1.2 LAKESIDE TAXI RANK (Lake Side Mall) (Origin), SEYISO & EISELEN STREET TEMPORARY ALLOCATED TAXI RANK (DAVEYTON) (Destination) - GPEMMBTA0103A1(1000P21000P800051265)FROM TEMPORARY ALLOCATED TAXI RANK NEXT TO LAKESIDE MALL IN BENONI LOAD,TURN LEFT INTO VOORTREKKER STREET,TURN LEFT INTO KEMPSTON STREET,TURN RIGHT INTO WILLSTEAD STREET,TURN LEFT INTO PRINCESS STREET,PROCEED STRAIGHT AND JOIN NEW MODDER ROAD,TURN LEFT INTO DAVEYTON ROAD,PROCEED STRAIGHT INTO HEALD STREET DROP OFF AND LOAD ,PROCEED STRAIGHT INTO MATHEWSON STREET DROP OFF AND LOAD,PROCEED STRAIGHT INTO BRITS STREET DROP OFF AND LOAD,U-TURN AT MATHEWSON STREET,TURN LEFT INTO SEHOKO STREET DROP OFF AND LOAD,PROCEED STRAIGHT INTO THONGA STREET DROP OFF AND LOAD, TURN LEFT INTO DUNGENI STREET DROP OFF AND LOAD,U-TURN AT DUNGENI STREET, INTO EISELEN STREET TEMPORARY ALLOCATED TAXI RANK DROP OFF AND LOAD,U-TURN AT DUNGENI STREET, INTO EISELEN STREET TEMPORARY ALLOCATED TAXI RANK DROP OFF AND LOAD AND RETURN BACK SAME ROUTE TO LAKESIDE TAXI RANK.
- 7.1.1.2 LAKESIDE TAXI RANK (Lake Side Mall) (Origin), SEYISO & EISELEN STREET TEMPORARY ALLOCATED TAXI RANK (DAVEYTON) (Destination) - GPEMMBTA0103A2(1000P21000P800051268)FROM TEMPORARY ALLOCATED TAXI RANK NEXT TO LAKESIDE MALL IN BENONI LOAD, TURN LEFT INTO VOORTREKKER STREET, TURN LEFT INTO KEMPSTON STREET, TURN RIGHT INTO WILLSTEAD STREET, TURN LEFT INTO PRINCESS STREET, PROCEED STRAIGHT AND JOIN NEW MODDER ROAD, TURN LEFT INTO DAVEYTON ROAD, PROCEED STRAIGHT INTO HEALD STREET DROP OFF AND LOAD, PROCEED STRAIGHT INTO MATHEWSON STREET DROP OFF AND LOAD, TURN LEFT INTO PHASWANA STREET DROP OFF AND LOAD, PROCEED STRAIGHT AND TURN RIGHT INTO SEHOKO STREET DROP OFF AND LOAD, PROCEED STRAIGHT INTO THONGA STREET, DROP OFF AND LOAD, PROCEED STRAIGHT INTO RHAMZA STREET DROP OFF AND LOAD, PROCEED STRAIGHT AND TURN RIGHT INTO GUMEDE STREET DROP- OFF AND LOAD, TURN LEFT INTO MOCKE STREET DROP OFF AND LOAD, TURN LEFT INTO FISELEN STREET DROP- OFF AND LOAD, PROCEED STRAIGHT AND TURN RIGHT INTO GUMEDE STREET DROP- OFF AND LOAD, TURN LEFT INTO MOCKE STREET DROP OFF AND LOAD, TURN LEFT INTO EISELEN STREET DROP-OFF AND LOAD, PROCEED STRAIGHT INTO EISELEN STREET TEMPORARY ALLOCATED TAXI RANK DROP OFF AND LOAD AND RETURN BACK SAME ROUTE TO LAKESIDE MALL TAXI RANK(BENONI).
- 7.1.1.2 LAKESIDE TAXI RANK (Lake Side Mall) (Origin), SEYISO & EISELEN STREET TEMPORARY ALLOCATED TAXI RANK (DAVEYTON) (Destination) - GPEMMBTA0103A3(1000P21000P800051269)FROM TEMPORARY ALLOCATED TAXI RANK NEXT TO LAKESIDE MALL IN BENONI LOAD,TURN LEFT INTO VOORTREKKER STREET,TURN LEFT INTO KEMPSTON STREET,TURN RIGHT INTO WILLSTEAD STREET,TURN LEFT INTO PRINCESS STREET,PROCEED STRAIGHT AND JOIN NEW MODDER ROAD,TURN LEFT INTO DAVEYTON ROAD,PROCEED STRAIGHT INTO HEALD STREET DROP OFF AND LOAD,TURN LEFT INTO NGOMANI STREET DROP OFF AND LOAD,TUN RIGHT INTO SIGALO STREET DROP OFF AND LOAD,TURN RIGHT INTI GIJA STREET DROP-OFF AND LOAD,PROCEED STRAIGHT INTO HLAKWANE STREET DROP OFF AND LOAD,PROCEED STRAIGHT INTO EISELEN DROP OFF AND LOAD,PROCEED STRAIGHT INTO SEYISO AND EISELEN STREET TEMPORARY ALLCATED TAXI RANK DROP OFF AND LOAD AND RETURN BACK SAME ROUTE TO LAKESIDE MALL TAXI RANK(BENONI).

- 7.1.1.2 LAKESIDE TAXI RANK (Lake Side Mall) (Origin), SEYISO & EISELEN STREET TEMPORARY ALLOCATED TAXI RANK (DAVEYTON) (Destination) - GPEMMBTA0103A4(1000P21000P800051271)FROM TEMPORARY ALLOCATED TAXI RANK NEXT TO LAKESIDE MALL LOAD, TURN LEFT INTO VOORTREKKER STREET, TURN LEFT INTO KEMPSTON STREET, TURN RIGHT INTO WILLSTEAD STREET, TURN LEFT INTO PRINCESS STREET, PROCEED STRAIGHT AND JOIN NEW MODDE ROAD, TURN LEFT INTO DAVEYTON ROAD, PROCEED STRAIGHT INTO HEALD STREET DROP OFF AND LOAD, PROCEED STRAIGHT AND JOIN EISELEN STREET, TURN LEFT INTO MOCKE STREET DROP OFF AND LOAD, PROCEED STRAIGHT AND TURN LEFT INTO EISELEN STREET, PROCEED STRAIGHT INTO SEYISO AND EISELEN TEMPORARY ALLOCATED TAXI RANK DROP OFF AND LOAD, AND RETURN BACK SAME ROUTE TO LAKESIDE TAXI RANK.
- 7.1.1.2 LAKESIDE TAXI RANK (Lake Side Mall) (Origin), SEYISO & EISELEN STREET TEMPORARY ALLOCATED TAXI RANK (DAVEYTON) (Destination) - GPEMMBTA0103A5(1000P21000P800051272)FROM TEMPORARY ALLOCATED TAXI RANK NEXT TO LAKESIDE MALL IN BENONI LOAD,TURN RIGHT INTO VOORTREKKER STREET,PROCEED STRAIGHT AND JOIN 7TH STREET,TURN RIGHT INTO 5TH STREET,TURN LEFT INTO 2ND STREET DROP OFF AND LOAD,TURN RIGHT INTO ELEVENTH STREET DROP OFF AND LOAD,TURN LEFT INTO PRETORIA ROAD DROP OFF AND LOAD,TURN RIGHT INTO SPRINGS ROAD R51 DROP OFF AND LOAD,TURN RIGHT INTO CONCOURT STREET/SENTRAST STREET DROP OFF AND LOAD,TURN LEFT INTO TOTIUS STREET DROP OFF AND LOAD,TURN RIGHT AND JOIN SPRINGS ROAD DROP OFFAND LOAD,TURN RIGHT INTO KOROURT STREET/SENTRAST STREET DROP OFF AND LOAD,TURN RIGHT INTO KINGSWAY ROAD DROP OFF AND LOAD,TURN LEFT INTO HEALD STREET, DROP OFF AND LOAD AND PROCEED STRAIGHT INTO VARIOUS ALTERNATIVES,DROP OFF AND LOAD AND RETURN BACK TO LAKESIDE TAXI RANK.
- 7.1.1.2 SEYISO & EISELEN STREET TEMPORARY ALLOCATED TAXI RANK (DAVEYTON) (Origin), BENONI TRAFFIC CIRCLE CORNER OF LIVERPOOL, BIRNMINGHAM & READING STREET (Destination) GPEMMBTA0104(1000P81000XP00051273)FROM SEYISO & EISELEN TEMPORARY ALLOCATED TAXI RANK LOAD, TURN RIGHT INTO MOCKE STREET, TURN RIGHT5 INTO EISELEN STREET, PROCEED STRAIGHT INTO HEALD STREET, PROCEED STRAIGHT INTO DAVEYTON ROAD, TURN RIGHT INTO NEW MODDER ROAD, TURN RIGHT INTO AMPHILL AVENUE DROP OFF AND LOAD ALONG THE ROUTE, PROCEED STRAIGHT INTO KIMBOLTON ROAD DROP OFF ANHD LOAD ALONG THE ROUTE, PROCEED STRAIGHT INTO LUVERPOOL ROAD, TURN RIGHT INTO LUTON ROAD DROP OFF AND LOAD ALONG THE ROUTE, PROCEED STRAIGHT AND TURN LEFT INTO BIRMINGHAM ROAD DROP OFF AND LOAD ALONG THE ROUTE , PROCEED STRAIGHT AND TURN LEFT INTO BIRMINGHAM ROAD DROP OFF AND LOAD ALONG THE ROUTE , PROCEED STRAIGHT AND TURN LEFT INTO BIRMINGHAM ROAD DROP OFF AND LOAD ALONG THE ROUTE , PROCEED STRAIGHT AND TURN LEFT INTO BIRMINGHAM ROAD DROP OFF AND LOAD ALONG THE ROUTE , PROCEED STRAIGHT AND TURN LEFT INTO BIRMINGHAM ROAD DROP OFF AND LOAD ALONG THE ROUTE , PROCEED STRAIGHT INTO TRAFRIC CIRCLE CORNER OF LIVERPOOL, BIRMINGHSAM AND READING STREET DROP OFF AND LOAD AND RETRUN BACK SAME ROUTE TO SEYISO & EISELEN TEMPORARY ALLOCATED TAXI RANK. ORIGIN & DESTINATION VISA VERSA???????
- 7.1.1.3 ETWATWA EAST LASVEGAS TAXI RANK (Origin), HOSPITAL ROAD TAXI RANK (FARAMEYER) (Destination) -GPEMMBTA0105(1001JI1000KP00051274)FROM ETWATWA EAST LASVEGAS TAXI RANK LOAD,PROCEED STRAIGHT EISELEN STREET,TURN RIGHT INTO MADIKIZELA STREET ,PROCEED STRAIGHT AND TURN RIGHT INTO HOLLFONTEIN ROAD,TURN RIGHT INTO N12,OFF RAMP INTO TOM JONES,TURN RIGHT INTO GREAT NORTH ROAD,TURN LEFT INTO MAIN STREET,TURN RIGHT INTO BAYLEY STREET,PROCEED STRAIGHT INTO SOUTH STREET,PROCEED STRAIGHT INTO KEI ROAD,TURN LEFT INTO HOSPITAL ROAD TAXI RANK DROP OFF AND LOAD AND RETURN BACK SAME ROUTE TO THWATHWA EAST LASVEGAS TAXI RANK.
- 7.1.1.3 BARCELONA TAXI RANK & ETWATWA WEST TAXI RANK (Origin), HOSPITAL ROAD TAXI RANK (FARAMEYER) (Destination) - GPEMMBTA0105A1(1000PD1000KP00051275)FROM BARCELONA TAXI RANK LOAD,PROCEED STRAIGHT INTO ETWATWA WEST TAXI RANK LOAD,PROCEED STRAIGHT INTO KOPIE MOTEBANG AVENUE,TURN RIGHT INTO HOLLFONTEIN ROAD,TURN RIGHT INTO N12,OFF RAMP INTO TOM JONES,TURN RIGHT INTO GREAT NORTH ROAD,TURN LEFT INTO MAIN STREET,TURN RIGHT INTO BAYLEY STREET,PROCEED STRAIGHT INTO SOUTHY STREET,PROCEED STRAIGHT INTO KEI ROAD,TURN LEFT INTO HOSPITAL ROAD TAXI RANK DROP OFF AND LOAD AND RETURN BACK SAME ROUTE TO THWATHWA EAST LASVEGAS TAXI RANK.
- 7.1.1.3 ETWATWA EAST LASVEGAS TAXI RANK (Origin), HOSPITAL ROAD TAXI RANK (NORTHMEAD) (Destination) -GPEMMBTA0106(1001JI1000KP00051276)FROM ETWATWA EAST LASVEGAS TAXI RANK LOAD,PROCEED STRAIGHT INTO EISELEN STREET, TURN RIGHT INTO MADIKIZELA STREET,TURN RIGHT INTO HOLLFONTEIN ROAD TURN RIGHT INTO N12,OFF RAMP INTO SNAKE ROAD ,TURN RIGHT INTO PRETORIA ROAD,TURN LEFT INTO 11TH STREET,TURN RIGHT INTO O'LLERYMEIL STREET DROP- OFF AND LOAD,PROCEED STRAIGHT INTO STOCKROS STREET,DROP OFF AND LOAD,PROCEED STRAIGHT INTO HANNEKOM STREET DROP OFF AND LOAD ALONG THE ROUTE,PROCEED STRAIGHT INTO OAKS STREET DROP OFF AND LOAD ALONG THE ROUTE,PROCEED STRAIGHT INTO GREAT NORTH ROAD DROP OFF ALONG THE ROUTE,PROCEED STRAIGHT INTO HOSPITAL ROAD DROP OFF,PROCEED STRAIGHT INTO WEBB STREET DROP OFF,PROCEED STRAIGHT INTO HOSPITAL ROAD TAXI RANK DROP OFF AND LOAD AND RETURN BACK SAME ROUTE TO ETWATWA EAST LASVEGAS TAXI RANK.
- 7.1.1.3 ETWATWA WEST TAXI RANK (Origin), HOSPITAL ROAD TAXI RANK (NORTHMEAD) (Destination) -GPEMMBTA0106A1(1001JI1000KP00051277)FROM BARCELONA TAXI RANK LOAD,PROCEED STRAIGHT INTO ETWATWA WEST TAXI RANK LOAD,PROCEED STRAIGHT INTO KOPIE MOTEBANG AVENUE,TURN RIGHT INTO HOLLFONTEIN ROAD,TURN RIGHT INTO N12,OFF RAMP INTO SNAKE ROAD,TURN RIGHT INTO PRETORIA ROAD,TURN LEFT INTO 11TH STREET,TURN RIGHT INTO O'LLERYMEIL STREET DROP- OFF AND LOAD,PROCEED STRAIGHT INTO STOCKROS STREET,DROP OFF AND LOAD,PROCEED STRAIGHT INTO HANNEKOM STREET DROP OFF AND LOAD ALONG THE ROUTE,PROCEED STRAIGHT INTO OAKS STREET

DROP OFF AND LOAD ALONG THE ROUTE, PROCEED STRAIGHT INTO GREAT NORTH ROAD DROP OFF ALONG THE ROUTE, PROCEED STRAIGHT INTO HOSPITAL ROAD DROP OFF, PROCEED STRAIGHT INTO WEBB STREET DROP OFF, PROCEED STRAIGHT INTO HOSPITAL ROAD TAXI RANK DROP OFF AND LOAD AND RETURN BACK SAME ROUTE TO ETWATWA WEST TAXI RANK.

- 7.1.1.3 ETWATWA EAST LASVEGAS TAXI RANK (Origin), DUNSWART STATION TAXI RANK (Destination) -GPEMMBTA0107(1001JI1000J200051278)FROM ETWATWA EAST LASVEGAS TAXI RANK LOAD,PROCEED STRAIGHT INTO EISELEN STREET,TURN RIGHT INTO MADIKIZELA STREET ,PROCEED STRAIGHT AND TURN RIGHT INTO HOLLFONTEIN ROAD,TURN RIGHT INTO N12,OFF RAMP INTO ATLAS ROAD,TURN RIGHT INTO COMMISIONER STREET,PROCEED STRAIGHT INTO DUNSWARD STATION TAXI RANK DROP OFF AND LOAD AND RETURN BACK SAME ROUTE TO THWATHWA EAST LASVEGAS TAXI RANK.
- 7.1.1.3 ETWATWA WEST TAXI RANK (Origin), DUNSWART STATION TAXI RANK (Destination) -GPEMMBTA0107A1(1001JI1000J300051279)FROM BARCELONA TAXI RANK LOAD,PROCEED STRAIGHT INTO TWATWA WEST TAXI RANK LOAD,PROCEED STRAIGHT INTO KOPIE MOTEBANG AVENUE,TURN RIGHT INTO HOLLFONTEIN ROAD,TURN RIGHT INTO N12,OFF RAMP INTO ATLAS ROAD, TURN RIGHT INTO COMMISIONER STREET,PROCEED STRAIGHT INTO DUNSWARD STATION TAXI RANK DROP OFF AND LOAD AND RETURN BACK SAME ROUTE TO TWATWA WEST TAXI RANK.
- 7.1.1.3 DAVEYTON CENTRAL TAXI RANK (Origin), FARAMEYER HOSPITAL ROAD TAXI RANK (Destination) -GPEMMBTA0108(1000P81000KP00051280)FROM DAVEYTON CENTRAL TAXI RANK LOAD, PROCEED STRAIGHT INTO TURTON STREET, PROCEED STRAIGHT AND JOIN LURRIE ROAD, TURN LEFT INTO KERK STREET, PROCEED STRAIGHT INTO KINGSWAY ROAD, TURN RIGHT INTO PUTFONTEIN, PROCEED STRAIGHT INTO N12, TURN LEFT INTO TOM JONES STREET, TURN RIGHT INTO GREAT NORTH ROAD, TURN LEFT INTO MAIN ROAD, TURN RIGHT INTO BAILEY ROAD, PROCEED STRAIGHT AND JOIN MERCURY STREET, TURN RIGHT INTO SOUTHY STREET, PROCEED STRAIGHT INTO KEI STREET, PROCEED STRAIGHT INTO HOSPITAL ROAD TURN LEFT INTO HOSPITAL TAXI RANK DROP OFF AND LOAD AND RETURN BACK SAME ROUTE TO DAVEYTON CENTRAL TAXI RANK.
- 7.1.1.3 LAKESIDE TAXI RANK (Lake Side Mall) (Origin), NORTHMEAD TAXI RANK (Destination) -GPEMMBTA0109(1000P21000J400051281)FROM BENONI LAKESIDE TAXI RANK LOAD, PROCEED STRAIGHT INTO KEMPSTON STREET, TURN RIGHT INTO VOORTREKKER STREET, PROCEED STRAIGHT AND JOIN SEVENTH STREET, TURN RIGHT INTO WEBB STREET, PROCEED STRAIGHT AND JOIN HANNEKOM STREET, TURN LEFT INTO OAK STREET, PROCEED STRAIGHT AND JOIN BENONI ROAD, TURN RIGHT INTO QUEENSBERRY STREET DROP OFF AND LOAD, TURN LEFT AND TURN RIGHT INTO HIGH ROAD , PROCEED STRAIGHT INTO GREAT NORTH ROAD DROP OFF AND LOAD, TURN RIGHT INTO BAILEY STREET DROP OFF AND LOAD, PROCEED STRAIGHT INTO STOCKROSS STREET, PROCEED STRAIGHT INTO SOUTHY STREET DROP OFF AND LOAD, PROCEED STRAIGHT INTO MAIN ROAD , PROCEED STRAIGHT INTO NORTHMEAD TAXI RANK DROP OFF AND LOAD AND RETURN BACK SAME ROUTE BACK TO BENONI LAKESIDE TAXI RANK.
- 7.1.1.3 LAKESIDE TAXI RANK (Lake Side Mall) (Origin), FOURWAY STOP BP GARAGE TEMPORARY ALLOCATED TAXI RANK (BAPSFONTEIN) (Destination) - GPEMMBTA0110(1000P21000P800051282)FROM BENONI LAKESIDE TAXI RANK LOAD, TURN RIGHT INTO VOORTREKKER STREET, PROCEED AND JOIN SEVENTH STREET, TURN RIGHT INTO FIFTH STREET, TURN LEFT INTO PRETORIA ROAD, PROCEED STRAIGHT INTO BAPSFONTEIN FOURWAY STOP BP GARAGE TEMPORARY ALLOCATED TAXI RANK DROP OFF AND LOAD AND RETURN BACK SAME ROUTE TO BENONI LAKESIDE TAXI RANK.
- 7.1.1.3 ETWATWA WEST TAXI RANK (Origin), BENONI TRAFFIC CIRCLE CORNER OF LIVERPOOL, BIRNMINGHAM & READING STREET (Destination) GPEMMBTA0116A1(1001JI1000XP00051288)FROM BARCELONA TAXI RANK LOAD,PROCEED STRAIGHT INTO ETWATWA WEST TAXI RANK LOAD,PROCEED STRAIGHT INTO KOPIE MOTEBANG AVENUE,TURN RIGHT INTO HOLLFONTEIN ROAD,TURN RIGHT INTO N12,OFF RAMP INTO TOM JONES,TURN RIGHT INTO HARPUR STREET DROP OFF AND LOAD,TURN LEFT INTO LIVERPOOL STREET DROP OFF AND LOAD,TURN LEFT INTO BIRMINGHAM ROAD DROP OFF AND LOAD,PROCEED STRAIGHT INTO BIRMINGHAM ROAD DROP OFF AND LOAD,PROCEED STRAIGHT INTO TRAFFIC CIRCLE AT BIRMINGHAM,LIVERPOOL AND READING STREET DROP OFF AND LOAD AND RETURN BACK SAME ROUTE TO ETWATWA WEST TAXI RANK.
- 7.1.1.4 ETWATWA WEST TAXI RANK (Origin), BENONI TRAFFIC CIRCLE CORNER OF LIVERPOOL, BIRNMINGHAM & READING STREET (Destination) GPEMMBTA0116A2(1001JI1000XP00051289)FROM BARCELONA TAXI RANK LOAD,PROCEED STRAIGHT INTO ETWATWA WEST TAXI RANK LOAD,PROCEED STRAIGHT INTO KOPIE MOTEBANG AVENUE,TURN RIGHT INTO HOLLFONTEIN ROAD,TURN RIGHT INTO N12,OFF RAMP INTO SNAKE ROAD,TURN RIGHT INTO NEW MODDER ROAD,PROCEED STRAIGHT AND JOIN AMPHILL ROAD DROP OFF AND LOAD, TURN LEFT INTO KIMBOLTON ROAD DROP OFF AND LOAD,PROCEED STRAIGHT AND JOIN LIVERPOOL ROAD,TURN RIGHT INTO LURTON ROAD DROP OFF AND LOAD,TURN LEFT INTO BIRMINGHAM ROAD DROP OFF AND LOAD,ROCEED STRAIGHT INTO BIRMINGHAM ROAD DROP OFF AND LOAD,ROCEED STRAIGHT INTO BIRMINGHAM ROAD DROP OFF AND LOAD,ROCEED STRAIGHT INTO TRAFFIC CIRCLE AT BIRMINGHAM,LIVERPOOL AND READING STREET DROP OFF AND LOAD AND RETURN BACK SAME ROUTE TO ETWATWA WEST TAXI RANK.
- 7.1.1.4 LAS VEGAS TAXI RANK (ETWATWA) (Origin), ATLAS TAXI RANK (Destination) -

GPEMMBTA0135(1000PE1205LI00051298)FROM LASVEGAS TAXI RANK(ETWATWA) LOAD, TURN LEFT INTO EISELEN STREET, TURN RIGHT INTO MADIKIZELA STREET, TURN RIGHT INTO HOLLFONTEIN ROAD, TURN RIGHT INTO N12, OFF RAMP AND TURN RIGHT INTO ATLAS ROAD DROP OFF AND LOAD, TURN RIGHT INTO FINCH ROAD, TURN LEFT INTO FINCH ROADAT ATLAS TAXI RANK DROP OFF AND LOAD AND RETURN BACK SAME ROUTE TO LASVEGAS TAXI RANK(ETWATWA).

- 7.1.1.4 DAVEYTON MAIN TAXI RANK (Origin), MAMELODI DENNEBOOM TAXI RANK (Destination) -GPEMMBTA0136(1000P81000PM10051299)FROM DAVEYTON MAIN TAXI RANK LOAD,TURN LEFT INTO EISELEN STREET,TURN LEFT INTO TURTON STREET PROCEED STRAIGHT AND JOIN LURRIE ROAD,TURN RIGHT INTO KERK STREET,TURN LEFT INTO GELDENHUIS ROAD,TURN RIGHT INTO R25 BAPSFONTEIN ROAD,TURN LEFT INTO WAPADRAND LYNWOOD ROAD,PROCEED STRAIGHT INTO SIMON VERMOOD ROAD,TURN RIGHT INTO WATLOO ROAD TURN RIGHT INTO TSAMAYA ROAD,TURN RIGHT INTO MAMELODI DENNEBOOM TAXI RANK DROP 0FF AND LOAD AND RETURN BACK SAME TO DAVEYTON MAIN TAXI RANK.
- 7.1.1.4 NORTHMEAD MALL TAXI RANK (Origin), DAVEYTON MAIN TAXI RANK (Destination) -GPEMMBTA0139(1000J41000P800051300)FROM NORTHMEAD MALL TAXI RANK LOAD, PROCEED STRAIGHT INTO SECOND STREET, TURN LEFT INTO FIFTH STREET, TURN RIGHT INTO SNAKE ROAD, TURN LEFT INTO N12, OFF-RAMP AND TURN LEFT INTO R51 PAUL KRUGER ROAD, TURN RIGHT INTO KINGSWAY ROAD, TURN LEFT INTO HEALD ROAD DROP OFF AND LOAD, TURN LEFT INTO PASWANE STREET DROP OFF AND LOAD, TURN LEFT INTO NGOMANE STREET DROP OFF AND LOAD, TURN RIGHT INTO SEHOKO STREET DROP OFF AND LOAD, PROCEED STRAIGHT INTO SIGALO STREET DROP OFF AND LOAD ALONG THE ROUTE, PROCEED STRAIGHT INTO TONGA STREET DROP OFF ALONG THE ROUTE. PROCEED STRAIGHT INTO RAMZA STREET DROP OFF AND LOAD ALONG THE ROUTE, PROCEED STRAIGHT INTO DUNGENI STREET DROP OFF AND LOAD ALONG THE ROUTE, TURN RIGHT INTO GUMEDE STREETDROP OFF AND LOAD ALONG THE ROUTE, PROCEED STRAIGHT INTO TURTON STREET DROP OFF AND LOAD, PROCEED STRAIGHT INTO MOCKE STREET DROP OFF AND LOAD ALONG THE ROUTE, PROCEED STRAIGHT INTO EISELEN STREET DROP OFF AND LOAD, TURN RIGHT INTO SEYISO STREET DROP OFF AND LOAD, TURN RIGHT INTO MOLOKO STREET DROP OFF AND LOAD, TURN RIGHT INTO INAMA STREET DROP OFF AND LOAD, TURN LEFT INTO EISELEN STREET DROP OFF AND LOAD ALONG THE ROUTE. PROCEED STRAIGHT INTO DAVEYTON MAIN TAXI RANK DROP OFF AND LOAD AND RETURN BACK SAME ROUTE TO NORTHMEAD MALL TAXI RANK.
- 7.1.1.4 DAVEYTON MAIN TAXI RANK (Origin), SPRINGS STATION MAIN TAXI RANK (Destination) -GPEMMBTA0142(1000P81000OS00051301)FROM DAVEYTON STATION TAXI RANK LOAD,TURN RIGHT INTO EISELEN STREET, PROCEED STRAIGHT INTO HEALD ROAD,TURN RIGHT INTO KINGSWAY ROAD,TURN LEFT INTO R51 PAUL KRUGER ROAD,TURN LEFT INTO FOURTH AVENUE DROP OFF AND LOAD,TURN RIGHT INTO FIRST AVENUE DROP OFF AND LOAD,TURN LEFT INTO FIRST STREET DROP OFF AND LOAD,PROCEED STRAIGHT INTO SPRINGS STATION TAXI RANK DROP OFF AND LOAD AND RETURN BACK SAME ROUTE TO DAVEYTON MAIN TAXI RANK.
- 7.1.1.4 DUNSWART STATION TAXI RANK (Origin), KINGSWAY TAXI RANK (Destination) -GPEMMBTA0151(1000J31000P500051302)FROM DUNSWART STATION TAXI RANK LOAD, TURN LEFT INTO LINCOLN STREET, TURN RIGHT INTO BENLEY STREET, TURN LEFT INTO READING ROAD, TURN LEFT INTO LANCASTER STREET, TURN LEFT INTO R23, TURN RIGHT INTO MAIN REEF ROAD, TURN LEFT INTO R29, TURN LEFT INTO R51, DROP OFF AND LOAD, TURN LEFT INTO KINGSWAY TAXI RANK DROP OFF LOAD AND RETURN BACK SAME ROUTE TO DUNSWART STATION TAXI RANK.
- 7.1.1.4 ACTONVILLE CIRCLE TAXI RANK (Origin), KINGSWAY TAXI RANK (Destination) -GPEMMBTA0153(1000BW1000P500051303)FROM ACTONVILLE CIRCLE TAXI RANK LOAD, PROCEED STRAIGHT INTO READING ROAD, TURN LEFT INTO LANCASTER ROAD, TURN LEFT INTO R23, TURN RTGHT INTO MAIN REEF ROAD, TURN LOEFT INTO R29, TURN LEFT INTO R51, DROP OFF AND LOAD, TURN LEFT INTO KINGSWAY TAXI RANK DROP OFF AND LOAD AND RETURN BACK SAME ROUTE TO ACTONVILLE CIRCLE TAXI RANK.
- 7.1.1.4 MAHAMBA TAXI RANK (Origin), KINGSWAY TAXI RANK (Destination) -GPEMMBTA0154(1000BX1000P500051304)FROM APEX INDUSTRIAL TEMPORARY ALLOCATED TAXI RANK LOAD, PROCEED STRAIGHT INTO APEX STREET, TURN RIGHT INTO DE TROIT ROAD, PROCEED STRAIGHT INTO APEX ROAD, TURN LEFT INTO MAIN REEF ROAD, TURN RIGHT INTO R29, TURN LEFT INTO R51 DROP OFF AND LOAD, TURN LEFT INTO KINGSWAY TAXI RANK DROP OFF AND LOAD AND RETURN BACK SAME ROUTE TO APEX INDUSTRIAL TEMPORARY ALLOCATED TAXI RANK.,
- 7.1.1.4 BARCELONA TAXI RANK (Origin), RYNFIELD TEMPORARY ALLOCATED TAXI RANK (Destination) -GPEMMBTA0155(1000PD1203E900051305)FROM BARCELONA TAXI RANK LOAD,PROCEED STRAIGHT INTO MORGAN MTEBATEBA ROAD,PROCEED STRAIGHT INTO DURANT ROAD, PROCEED STRAIGHT INTO SPRINGS ROAD DROP OFF AND LOAD,TURN LEFT INTO PRETORIA ROAD DROP OFF AND LOAD,PROCEED STRAIGHT INTO HASSIE PARK IN RYNFIELD DROP OFF AND LOAD AND RETURN BACK SAME ROUTE TO BARCELONA TAXI RANK.
- 7.1.1.4 DAVEYTON MAIN TAXI RANK (Origin), PRETORIA LONG DISTANCE TAX RANK (Destination) -GPEMMBTA0156(1000P81001FJ10051306)FROM DAVEYTON TAXI RANK LOAD,PROCEED STRAIGHT INTO EISELEN STREET,TURN LEFT INTO TURTON STREET,PROCEED STRAIGHT INTO LURRIE ROAD,TURN RIGHT

INTO KERK STREET, TURN LEFT INTO GELDENHUIS STREET R32, PROCEED STRAIGHT INTO BIRCH ROAD, PROCEED STRAIGHT AND JOIN ELMA ROAD, PROCEED STRAIGHT AND JOIN THIRD STREET, TURN RIGHT INTO R23, TURN RIGHT INTO R21, PROCEED STRAIGHT INTO MANDELA DRIVE, TURN LEFT INTO BOSMAN STREET, PROCEED STRAIGHT INTO PRETORIA LONG DISTANCE TAXI RANK DROP OFF AND LOAD, AND RETURN BACK SAME ROUTE TO DAVEYTON TAXI RANK.

- 7.1.1.5 DAVEYTON CENTRAL TAXI RANK (Origin), ETWATWA EAST LASVEGAS TAXI RANK (Destination) -GPEMMBTA0158(1000P61001JI00051307)FROM DAVEYTON MAIN TAXI RANK LOAD, TURN LEFT INTO EISELEN STREET,TURN RIGHT INTO EISELEN STREET,TURN LEFT INTO KOPPIE MOTIBANG STREET DROP OFF AND LOAD,PROCEED STRAIGHT INTO LONDON CITY STREET DROP OFF AND LOAD,TURN LEFT INTO NGUNGUNYANE STREET DROP OFF AND LOD,TURN RIGHT ITO EMPILWENI STREET DROP OFF AND LOAD,PROCEED STRAIGHT INTO STATION STREET DROP OFF AND LOAD,TURN LEFT INTO EISELEN STREET DROP OFF AND LOAD,TURN LEFT INTO CHRIS HANI DRIVE DROP OFF AND LOAD, TURN RIGHT INTO MADIKIZELA ROAD DROP OFF AND LOAD,TURN RIGHT INTO GUINEA FOUL STREET DROP OFF AND LOAD,PROCEED STRAIGHT INTO MAIN STREET DROP OFF AND LOAD,TURN LEFT INTO EISELEN STREET DROP OFF AND LOAD,TURN RIGHT INTO GUINEA FOUL STREET DROP OFF AND LOAD,PROCEED STRAIGHT INTO MAIN STREET DROP OFF AND LOAD,TURN LEFT INTO EISELEN STREET DROP OFF AND LOAD TURN RIGHT INTO ETWATWA EAST (LASVEGAS) TAXI RANK DROP OFF AND LOAD AND RETURN BACK SAME ROUTE TO DAVEYTON MAIN TAXI RANK.
- 7.1.1.5 DAVEYTON MAIN TAXI RANK (Origin), Graskop (Graskop) (Destination) -GPEMM(BTALD)0159(1001K08200XO10225148)FROM DAVEYTON TAXI RANK TO MATIBIDI TAXI RANK.

### FORWARD JOURNEY:

FROM DAVEYTON MAIN TAXI RANK, DAVEYTON, DISTRICT BENONI IN EKURHULENI METROPOLITAN MUNICIPALITY AT GAUTENG PROVINCE, PROCEED TO HEALD STREET, TURN LEFT INTO KINGSWAY AND CONTINUE WITH KINGSWAY TO THE R22 ON-RAMP. PROCEED ALONG THE R22 TO WITBANK WHERE THE R22 BECOMES THE N4. CONTINUE ON THE N4 VIA MIDDLEBURG TO BELFAST. AT BELFAST TURN ONTO THE R540 TO LYDENBURG AT LYDENBURG TURN ONTO THE R36 AND TRAVEL VIA OHRIGSTAD TO MOGABA WHERETHE VEHILCE WILL TURN ONTO R532 AND TRAVEL TO 96 MATIBIDI LOCATION, SITUATED ON ELANDSFONTEIN 435, DISTRUCT PLIGRIMS REST IN MPUMALANGA PROVINCE.

#### **RETURN JOURNEY:**

FROM 96 MATIBIDI LOCATION, SITUATED ON ELANDSFONTEIN 435 DISTRICT PILGRIMS REST, THE VEHICLE WILL TRAVEL ALONG R532 TO MOGABA AND THEN TURN ONTO THE R36 AND TRAVEL VIA OHRIGSTAD TO LYDENBURG AT LYDENBURG THE VEHICLE WILL TURN ONTO THE R540 AND TRAVEL TO BELFAST AT BELFAST CONTINUE ON THE N4 VIA MIDDLEBURG PROCEED ALONG N4 TO WITBANK WHERE THE N4 BECOMES THE R22 TAKE THE R22 OFF-RAMP AND TRAVEL TO KINGSWAY AND CONTINUE WITH KINGSWAY TURNING RIGHT INTO HEALD STREET AND PROCEED TO DAVEYTON MAIN TAXI RANK, DAVEYTON DISTRICT BENONI AT EKURHULENI METROPOLITAN MUNICIPALITY IN GAUTENG PROVINCE.

7.1.1.5 BENONI STATION TAXI RANK (Origin), Polokwane Indian Centre Taxi rank (Destination) -GPEMM(BTA-LD)0137(1000P150023G10198710)BENONI STATION TAXI RANK TO POLOKWANE TAXI RANK FROM BENONI STATION TAXI RANK LOAD,TURN RIGHT INTO LUTON ROAD,TURN LEFT INTO LIVERPOOL STREET,TURN RIGHT INTO HARPUR STREET,TURN LEFT INTO BUNYAN STREET,PROCEED STRAIGHT AND JOIN GREAT NORTH,TURN RIGHT INTO HIGH ROAD,PROCEED STRAIGHT AND JOIN R23,TURN RIGHT INTO R21,OFF RAMP INTO NI NORTH,TURN LEFT INTO R101,PROCEED STRAIGHT AND PASS NABOOMSPRUIT,POTGIETERRUS,PROCEED STRAIGHT WITH R101, PROCEED STRAIGHT INTO POLOKWANE TOWNLANDS,TURN RIGHT INTO POLOKWANE TAXI RANK DROP OFF AND LOAD AND RETURN BACK SAME ROUTE TO BENONI STATION TAXI RANK.

- 7.1.1.5 Benoni Taxi Rank (Origin), Leporogong(Lebowakgomo) (Lepelle-Nkumpi Rural) (Destination) -GPEMM(BTALD)0138B(1000XP520ALB10198777)FROM BENONI STATION TAXI RANK LOAD,ITURN LEFT INTO LUTON ROAD,TURN LEFT INTO LIVERPOOL ROAD, TURN RIGHT INTO HAPUR AVENUE,TURN LEFT INTO BUNYAN STREET,PROCEED STRAIGHT AND JOIN GREAT NORTH, TURN RIGHT INTO HIGH ROAD,TURN RIGHT INTO R21,OFF-RAMP AND TURN RIGHT INTO N1, OFF-RAMP AND TURN RIGHT INTO SETTLERS, PROCEED STRAIGHT AND PASS ROADTAN, ZEBEDIELA, GROOTHOEK, TURN RIGHT TO LEBOWA-KGOMO, HABAKUK CHIKOANE TAXI RANK DROP OFF AND LOAD AND RETURN BACK SAME ROUTE TO BENONI STATION TAXI RANK.
- 7.1.1.5 BENONI STATION TAXI RANK (Origin), Kwamhlanga (Kwamahlanga) (Destination) -GPEMM(BTALD)0101(1000P18201D610198778)FROM BENONI STATION TAXI RANK LOAD,PROCEED STRAIGHT INTO LUTON ROAD,TURN LEFT INTO LIVERPOOL ROAD,TURN RIGHT INTO HARPUR AVENUE,TURN RIGHT INTO VOORTREKKER STREET,TURN LEFT INTO RANGEVIEW ROAD,PROCEED STRAIGHT AND JOIN SNAKE ROAD,PROCEED STRAIGHT AND JOIN PRETORIA ROAD,PROCEED STRAIGHT AND JOIN R25,BAPSFONTEIN ROAD,TURN LEFT INTO R568,PROCEED STRAIGHT INTO EKANGALA DROP OFF ALONG THE ROUTE,PROCEED STRAIGHT INTO KWAMHLANGA DROP OFF ALONG THE ROUTE, PROCEED STRAIGHT AND TURN RIGHT INTO

KWA MHLANGA TAXI RANK DROP OFF AND LOAD AND RETURN BACK SAME ROUTE TO BENONI STATION TAXI RANK.

7.1.1.5 Daveyton Central (Daveyton Central) (Origin), Umtata Main Rank (Destination) -GPEMM(BTALD)0120(1000P830014B10198779)FROM DAVEYTON CBD TAXI RANK LOAD, TURN RIGHT INTO EISELEN STREET, PROCEED STRAIGHT INTO HEALD STREET, TURN RIGHT INTO KINGSWAY ROAD, TURN LEFT INTO PAUL KRUGER ROAD R51, TURN RIGHT INTO N12, TURN LEFT INTO N1, TURN RIGHT INTO 12, PROCEED STRAIGHT AND PASS THE FOLLOWING TOWNS SASOL, KROONSTAD, VENTERSBURG, WYNBURG, BLOEMFONTEIN, RIEDERSBURG, SMITHFIELD, ROUXVILLE, PROCEED STRAIGHT INTO ALIWAL NORTH, DROP OFF, PROCEED STRAIGHT INTO JAMESTOWN DROP OFF, PROCEED STRAIGHT INTO DODRECHT DROP OFF, PROCEED STRAIGHT INTO INDWE DROP OFF, PROCEED STRAIGHT INTO ELLIOT DROP OFF, PROCEED STRAIGHT INTO CALA DROP OFF, PROCEED STRAIGHT INTO ENGCOBO, DROP OFF, PROCEED STRAIGHT INTO UMTATA EAGLES TEMPORARY ALLOCATED TAXI RANK, DROP OFF AND LOD AND RETURN BACK SAME ROUTE TO DAVEYTON CBD TAXI RANK.

- 7.1.1.5 Daveyton Central (Daveyton Central) (Origin), Umtata Main Rank (Destination) -GPEMM(BTALD)0120A1(1000P830014B10198780)FROM DAVEYTON CBD TAXI RANK LOAD, TURN RIGHT INTO EISELEN STREET, PROCEED STRAIGHT INTO HEADLD STREET, TURN RIGHT INTO KINGSWAY ROAD, TURN LEFT INTO PAUL KRUGER ROAD R51, TURN RIGHT INTO N12, PROCEED STRAIGHT AND PASS HEIDELBURG, VILLIERS, WARDEN , HARRY SMITH, ESCOURT, MOOI RIVER , HOWICK, OFF RAMP INTO R99, TURN RIGHT INTO PIETERMARITZBURG, PROCEED STRAIGHT AMND PASS THE FOLLWING TOWNS RICHMOND, IXOPO, DROP OFF, PROCEED STRAIGHT AINOT UM, ZIMKHULU TAXI RANK DROP OFF, PROCEED STRAIGHT INTO KOKSTAD, DROP OFF, PROCEED STRAIGHT INTO MOUNT AYLIFF, DROP OFF, PROCEED STRAIGHT INTO MOUNT FRERE, DROP OFF, PROCEED STRAIGHT INTO QUMBU DROP OFF, PROCEED STRAIGHT INTO TSOLO DROP OFF, PROCEED STRAIGHT AND TURN RIGHT INTO MADEIRA STREET INTO EAGLES STREET TEMPORARY ALLOCATED TAXI RANK AND RETUIRN BACK SAME ROUTE TO DAVEYTTON CBD TAXI RANK.
- 7.1.1.5 Daveyton Central (Daveyton Central) (Origin), Bushbuckridge (Bushbuckridge Rural) (Destination) -GPEMM(BTALD)0144(1000P8820AMP10198781)FROM DAVEYTON CBD TAXI RANK LOAD ,TURN RIGHT INTO EISELEN STREET,PROCEED STRAIGHT AND JOIN HEALD STREET, TURN RIGHT INTO KINGSWAY STREET, TURN LEFT INTO PAUL KRUGER ROAD R51, TURN LEFT INTO N12 WITBANK, PROCEED STRAIGHT AND JOIN N4,TURN LEFT INTO R40 WHITE RIVER,DROP OFF ALONG THE ROUTE,PROCEED STRAIGHT WITH R40 TO HAZYVIEW DROP OFF,PROCEED STRAIGHT INTO PAULIAN DRO OFF,PROCEED STRAIGHT WITH R40 TO BUSHBUCKRIDGE TAXI RANK DROP OFF AND LOAD AND RETURN BACK SAME ROUTE TO DAVEYTON CBD TAXI RANK.
- 7.1.1.5 BENONI STATION TAXI RANK (Origin), Jane Furse Taxi rank(Ngwaritsi) (Destination) -GPEMM(BTALD)0143(1000P15000ZM10198782)FROM BENONI STATION RAXI RANK LOAD TURN LEFT INOT LUTON ROAD TURN RIGHT INTO LIVERPOOL ROAD TURN LEFT IOHARPUR STREET TURN RIGHT INO VOORTREEKEER TURN LEFT IO SNAKE ROAD PROCEED STRAIGHT ADNJOIN PRETORIA ROAD PROCEED STRAIGHT INO BAPSFONTEIN R25 PROCEED STRAIGHT INTO BRONKHORSTSPRUIT PROCEES INO DENNILTON PROCEED STRAIGHT INO GROBLESDAL PROCEED INTO STRAIGHT INO MOTETEMA PROCEED STRAIGHT INO TEFELKOP PROCEED STRAIGHT INTO MOSTERLOOS PROCEED STRAIGHT INO VLEISBOOM (MALAITA) PROCEED STRAIGHT INO NEBO PROCEED STRAIGHT INO GLENCOWIE PROCEED STRAIGHT INTO JANE FURSE TAXI RANK DROP OFF AND LOAD AND RETURN BACK SME ROUTE TO BENONI STATION TAXI RANK. KRUGER ROAD R51 TURN LEFT INTO N12 WITBANK PROCEED STRAIGHT AND JOIN N4 TURN LEFT INTO R40 WHIT RIVER DROP OFF ALONG THE ROUTE PROCEED STRAIGHT WITH R40 TO HAZYVIEW DROP OFF PROCEED STRAIGHT INO PAULIAN DROP OFF PROCEED STRAIGHT WITH R40 TO RETURN BACK SAME ROUTE TO DAVEYTON CBD TAXI RANK.
- 7.1.1.5 Daveyton Central (Daveyton Central) (Origin), Burgersfort Taxi Rank (Destination) -GPEMM(BTALD)0147(1000P85000ZA10198850)FROM DAVEYTON CBD TAXI RANK LOAD ,TURN RIGHT INTO EISELEN STREET,PROCEED STRAIGHT AND JOIN HEALD STREET, TURN RIGHT INTO KINGSWAY STREET, TURN LEFT INTO PAUL KRUGER ROAD R51, TURN LEFT INTO N12 WITBANK, PROCEED STRAIGHT AND JOIN N4,PROCEED STRAIGHT AND PASS TOLL GATE,TURN LEFT INTO VAN DYKSDRIFT,TURN RIGHT INTO HOSPITAL ROAD,PROCEED STRAIGHT INTO CHURCH STREET,TURN RIGHT INTO COWAN NTULI STREET,TURN LEFT INTO MEYER STREET,PROCEED STRAIGHT INTO R555,PROCEED STRAIGHT AND PASS STEELPOORT, TURN RIGHT INTO R555,TURN LEFT INTO BURGESFORT TAXI RANK DROP OFF AND LOAD AND RETURN BACK SAME ROUTE TO DAVEYTON CBD TAXI RANK.
- 7.1.1.6 BENONI STATION TAXI RANK (Origin), Piet Retief (Piet Retief) (Destination) -GPEMM(BTALD)0141(1000P18201I410198861)FROM BENONI STATION TAXI RANK LOAD, TURN LEFT INTO LUTON ROAD, TURN RIGHT INTO LIVERPOOL ROAD, TURN LEFT INTO LANCASTER ROAD,TURN LEFT INTO R23,TURN RIGHT INTO MAIN REEF ROAD, TURN RIGHT INTO R51,TURN LEFT INTO FOURTH STREET,TURN LEFT INTO R29,ERMELO ROAD,PROCEED STRAIGHT AND PASS BETHAL N17,PROCEED STRAIGHT INTO ERMELLO R29,PROCEED STRAIGHT AND TURN RIGHT INTO PIET RETIEF ,TURN RIGHT INTO VOORTREKKER

STREET INTO PIET RETIEF TAXI RANK DROP OFF AND LOAD AND RETURN BACK SAME ROUTE TO BENONI STATION TAXI RANK.

- 7.1.1.6 DUNSWART STATION TAXI RANK (Origin), Dennilton (Greater Groblersdal Rural) (Destination) -GPEMM(BTALD)0145(1001JS5200UX10198863)FROM DUNSWART STATION TAXI RANK LOAD, TURN LEFT INTO COMMISIONER STREET,TURN RIGHT INTO MAIN REEF,PROCEED STRAIGHT INTO PRINCESS, PROCEED STRAIGHT AND JOIN NEW MODDER ROAD,TURN LEFT INTO SNAKE ROAD,INTO PRETORIA ROAD, PROCEED STRAIGHT INTO R25 (BAPSFONTEIN),PROCEED STRAIGHT AND PASS BRONKHORSTPRUIT,PROCEED STRAIGHT AND PASS VERENA DROP OFF ALONG THE ROUTE,PROCEED STRAIGHT INTO DENNILTON, TURN RIGHT INTO DENNILTON TAXI RANK DROP OFF AND LOAD AND RETURN SAME ROUTE TO DUNSWART STATION AXI RANK.
- 7.1.1.6 DUNSWART STATION TAXI RANK (Origin), SIYABUSWA TAXI RANK (Destination) -GPEMM(BTALD)0166(1001JS10024O10198864)FROM DUNSWART STATION TAXI RANK LOAD, TURN LEFT COMMISSIONER STREET, TURN RIGHT INTO MAIN REEF ROAD PROCEED STRAIGHT AND JOIN PRINCESS AVENUE, PROCEED STRAIGHT AND JOIN NEW MODDER ROAD,TURN LEFT INTO SNAKE ROAD,PROCEED STRAIGHT AND JOIN PRETORIA ROAD, PROCEED STRAIGHT AND JOIN BAPSFONTAIN R25, TURN LEFT INTO EKANDUSTRIA R568,PROCEED STRAIGHT AND PASS KWA-MHLANGA, PROCEED STRAIGHT AND PASS VAALBANK TURN RIGHT INTO MAPHOHLA INTO SIYABUSWA TAXI RANK DROP OFF AND LOAD AND RETURN BACK SAME ROUTE TO DUNSWART STATION TAXI RANK.
- 7.1.1.6 BENONI STATION TAXI RANK (Origin), Groblersdal (Groblersdal) (Destination) -GPEMM(BTALD)0169(1000P15201NM10198865)FROM BENONI STATION TAXI RANK LOAD, TURN LEFT INTO LUTON ROAD, TURN LEFT INTO LIVERPOOL ROAD, TURN RIGHT INTO HARPUR AVENUE, TURN RIGHT INTO VOORTREKKER STREET, TURN LEFT INTO R23, PROCEED STRAIGHT AND JOIN SNAKE ROAD, PROCEED STRAIGHT AND JOIN PRETORIA ROAD R25 (BAPSFONTEIN), PROCEED STRAIGHT AND PASS BRONKHORSPRUIT, PAS VERENA, PROCEED STRAIGHT AND PASS DENNILTON . TURNRIGHTITNO R25, PROCEED STRAIGHT AND JOIN VAN RIEBEECK STREET, TURN RIGHT INTO VOORTREKKER STREET, TURN LEFT INTO KLIP STREET INTO GROBLERSDAL TAXI RANK DROP OFF AND LOAD AND RETURN BACK SAME ROUTE TO BENONI STATION TAXI RANK.
- 7.1.1.6 DAVEYTON CENTRAL TAXI RANK (Origin), Ermelo (Ermelo) (Destination) -GPEMM(BTALD)0140(1001JU82026010198869)FROM DAVEYTON CBD TAXI RANK LOAD,TURN RIGHT INTO EISELEN STREET,PROCEED STRAIGHT AND JOIN HEALD STREET, TURN RIGHT KINGSWAY ROAD, TURN LEFT INTO PAUL KRUGER ROAD R51,TURN LEFT INTO FOURTH STREET, TURN LEFT INTO ERMELO ROAD R29 ,PROCEED STRAIGHT AND PASS BETHAL N17 ,PROCEED STRAIGHT AND TURN RIGHT INTO ERMELO TAXI RANK DROP OFF AND LOAD AND RETURN BACK SAME ROUTE TO DAVEYTON CBD TAXI RANK.
- 7.1.1.6 DAVEYTON CENTRAL TAXI RANK (Origin), KING WILLIAMSTOWN TAXI RANK (Destination) -GPEMM(BTALD)1121(1001JU10024Q00198871)FROM DAVEYTON CBD TAXI RANK LOAD,TURN RIGHT INTO EISELEN STREET, PROCEED STRAIGHT INTO HEADLD STREET,TURN RIGHT INTO KINGSWAY ROAD,TURN LEFT INTO PAUL KRUGER ROAD R51, TURN LEFT INTO N1, TURN RIGHT INTO 12, PROCEED STRAIGHT AND PASS THE FOLLOWING TOWNS :SASOL, KROONSTAD, VENTERSBURG,WYNBURG,BLOEMFONTEIN, RIEDERSBURG,SMITHFIELD,ROUXVILLE,PROCEED STRAIGHT INTO ALIWAL NORTH, DROP OFF,PROCEED STRAIGHT INTO JAMESTOWN DROP OFF,PROCEED STRAIGHT INTO QUEENSTOWN DROP OFF, PROCEED STRAIGHT INTO CATHCART DROP OFF,PROCEED STRAIGHT INTO STUTTERHEIM DROP OFF,PROCEED STRAIGHT AND TURN RIGHT INTO R46,PROCEED STRAIGHT INTO KING WILLIAM STOWN, INTO KING WILLIAMSTOWN TAXI RANK DROP OFF AND LOAD AND RETURN BACK SAME ROUTE TO DAVEYTON CBD TAXI RANK.

1) AOGPGP012539 1	5 2) MP ZWANE 6612155650084	<ol> <li>58 CHRIS HAN Benoni Taxi As</li> </ol>	I EXT 1, DAVEYTON, BENONI, 1520 sociation
<ol> <li>4) not available</li> <li>6)</li> </ol>	New OL	5) 1 x 15 (Seating) Gazette Number: EKU - New App 31 (10 Sep 2018)	

7.1.) Proposed List of Routes

7.1.1.) Minibus taxi-type service

7.1.1.1. DAVEYTON CENTRAL TAXI RANK (Origin), FARAMEYER HOSPITAL ROAD TAXI RANK (Destination) -GPEMMBTA0108(1000P81000KP00051280)FROM DAVEYTON CENTRAL TAXI RANK LOAD,PROCEED STRAIGHT INTO TURTON STREET,PROCEED STRAIGHT AND JOIN LURRIE ROAD,TURN LEFT INTO KERK STREET,PROCEED STRAIGHT INTO KINGSWAY ROAD, TURN RIGHT INTO PUTFONTEIN, PROCEED STRAIGHT

INTO N12,TURN LEFT INTO TOM JONES STREET,TURN RIGHT INTO GREAT NORTH ROAD,TURN LEFT INTO MAIN ROAD,TURN RIGHT INTO BAILEY ROAD,PROCEED STRAIGHT AND JOIN MERCURY STREET,TURN RIGHT INTO SOUTHY STREET,PROCEED STRAIGHT INTO KEI STREET,PROCEED STRAIGHT INTO HOSPITAL ROAD TURN LEFT INTO HOSPITAL TAXI RANK DROP OFF AND LOAD AND RETURN BACK SAME ROUTE TO DAVEYTON CENTRAL TAXI RANK.

- 7.1.1.2. LAKESIDE TAXI RANK (Lake Side Mall) (Origin), FOURWAY STOP BP GARAGE TEMPORARY ALLOCATED TAXI RANK (BAPSFONTEIN) (Destination) - GPEMMBTA0110(1000P21000P800051282)FROM BENONI LAKESIDE TAXI RANK LOAD, TURN RIGHT INTO VOORTREKKER STREET, PROCEED AND JOIN SEVENTH STREET, TURN RIGHT INTO FIFTH STREET, TURN LEFT INTO PRETORIA ROAD, PROCEED STRAIGHT INTO BAPSFONTEIN FOURWAY STOP BP GARAGE TEMPORARY ALLOCATED TAXI RANK DROP OFF AND LOAD AND RETURN BACK SAME ROUTE TO BENONI LAKESIDE TAXI RANK.
- 7.1.1.3. LAKESIDE TAXI RANK (Lake Side Mall) (Origin), NORTHMEAD TAXI RANK (Destination) -GPEMMBTA0109(1000P21000J400051281)FROM BENONI LAKESIDE TAXI RANK LOAD, PROCEED STRAIGHT INTO KEMPSTON STREET, TURN RIGHT INTO VOORTREKKER STREET, PROCEED STRAIGHT AND JOIN SEVENTH STREET, TURN RIGHT INTO WEBB STREET, PROCEED STRAIGHT AND JOIN HANNEKOM STREET, TURN LEFT INTO OAK STREET, PROCEED STRAIGHT AND JOIN BENONI ROAD, TURN RIGHT INTO QUEENSBERRY STREET DROP OFF AND LOAD, TURN LEFT AND TURN RIGHT INTO HIGH ROAD ,PROCEED STRAIGHT INTO GREAT NORTH ROAD DROP OFF AND LOAD, TURN RIGHT INTO BAILEY STREET DROP OFF AND LOAD, PROCEED STRAIGHT INTO STOCKROSS STREET, PROCEED STRAIGHT INTO SOUTHY STREET DROP OFF AND LOAD,PROCEED STRAIGHT INTO MAIN ROAD ,PROCEED STRAIGHT INTO NORTHMEAD TAXI RANK DROP OFF AND LOAD AND RETURN BACK SAME ROUTE BACK TO BENONI LAKESIDE TAXI RANK.
- 7.1.1.4. ETWATWA WEST TAXI RANK (Origin), DUNSWART STATION TAXI RANK (Destination) -GPEMMBTA0107A1(1001JI1000J300051279)FROM BARCELONA TAXI RANK LOAD,PROCEED STRAIGHT INTO TWATWA WEST TAXI RANK LOAD,PROCEED STRAIGHT INTO KOPIE MOTEBANG AVENUE,TURN RIGHT INTO HOLLFONTEIN ROAD,TURN RIGHT INTO N12,OFF RAMP INTO ATLAS ROAD, TURN RIGHT INTO COMMISIONER STREET,PROCEED STRAIGHT INTO DUNSWARD STATION TAXI RANK DROP OFF AND LOAD AND RETURN BACK SAME ROUTE TO TWATWA WEST TAXI RANK.
- 7.1.1.5. ETWATWA EAST LASVEGAS TAXI RANK (Origin), HOSPITAL ROAD TAXI RANK (NORTHMEAD) (Destination) -GPEMMBTA0106(1001JI1000KP00051276)FROM ETWATWA EAST LASVEGAS TAXI RANK LOAD,PROCEED STRAIGHT INTO EISELEN STREET, TURN RIGHT INTO MADIKIZELA STREET,TURN RIGHT INTO HOLLFONTEIN ROAD TURN RIGHT INTO N12,OFF RAMP INTO SNAKE ROAD ,TURN RIGHT INTO PRETORIA ROAD,TURN LEFT INTO 11TH STREET,TURN RIGHT INTO O'LLERYMEIL STREET DROP- OFF AND LOAD,PROCEED STRAIGHT INTO STOCKROS STREET,DROP OFF AND LOAD,PROCEED STRAIGHT INTO HANNEKOM STREET DROP OFF AND LOAD ALONG THE ROUTE,PROCEED STRAIGHT INTO OAKS STREET DROP OFF AND LOAD ALONG THE ROUTE,PROCEED STRAIGHT INTO GREAT NORTH ROAD DROP OFF ALONG THE ROUTE,PROCEED STRAIGHT INTO HOSPITAL ROAD DROP OFF,PROCEED STRAIGHT INTO WEBB STREET DROP OFF,PROCEED STRAIGHT INTO HOSPITAL ROAD TAXI RANK DROP OFF AND LOAD AND RETURN BACK SAME ROUTE TO ETWATWA EAST LASVEGAS TAXI RANK.
- 7.1.1.6. ETWATWA EAST LASVEGAS TAXI RANK (Origin), DUNSWART STATION TAXI RANK (Destination) -GPEMMBTA0107(1001JI1000J200051278)FROM ETWATWA EAST LASVEGAS TAXI RANK LOAD,PROCEED STRAIGHT INTO EISELEN STREET,TURN RIGHT INTO MADIKIZELA STREET ,PROCEED STRAIGHT AND TURN RIGHT INTO HOLLFONTEIN ROAD,TURN RIGHT INTO N12,OFF RAMP INTO ATLAS ROAD,TURN RIGHT INTO COMMISIONER STREET,PROCEED STRAIGHT INTO DUNSWARD STATION TAXI RANK DROP OFF AND LOAD AND RETURN BACK SAME ROUTE TO THWATHWA EAST LASVEGAS TAXI RANK.
- 7.1.1.7. ETWATWA WEST TAXI RANK (Origin), HOSPITAL ROAD TAXI RANK (NORTHMEAD) (Destination) -GPEMMBTA0106A1(1001JI1000KP00051277)FROM BARCELONA TAXI RANK LOAD,PROCEED STRAIGHT INTO ETWATWA WEST TAXI RANK LOAD,PROCEED STRAIGHT INTO KOPIE MOTEBANG AVENUE,TURN RIGHT INTO HOLLFONTEIN ROAD,TURN RIGHT INTO N12,OFF RAMP INTO SNAKE ROAD,TURN RIGHT INTO PRETORIA ROAD,TURN LEFT INTO 11TH STREET,TURN RIGHT INTO O'LLERYMEIL STREET DROP- OFF AND LOAD,PROCEED STRAIGHT INTO STOCKROS STREET,DROP OFF AND LOAD,PROCEED STRAIGHT INTO HANNEKOM STREET DROP OFF AND LOAD ALONG THE ROUTE,PROCEED STRAIGHT INTO OAKS STREET DROP OFF AND LOAD ALONG THE ROUTE,PROCEED STRAIGHT INTO OAKS STREET ALONG THE ROUTE,PROCEED STRAIGHT INTO HOSPITAL ROAD DROP OFF,PROCEED STRAIGHT INTO WEBB STREET DROP OFF,PROCEED STRAIGHT INTO HOSPITAL ROAD TAXI RANK DROP OFF AND LOAD AND RETURN BACK SAME ROUTE TO ETWATWA WEST TAXI RANK.
- 7.1.1.8. BARCELONA TAXI RANK & ETWATWA WEST TAXI RANK (Origin), HOSPITAL ROAD TAXI RANK (FARAMEYER) (Destination) - GPEMMBTA0105A1(1000PD1000KP00051275)FROM BARCELONA TAXI RANK LOAD,PROCEED STRAIGHT INTO ETWATWA WEST TAXI RANK LOAD,PROCEED STRAIGHT INTO KOPIE MOTEBANG AVENUE,TURN RIGHT INTO HOLLFONTEIN ROAD,TURN RIGHT INTO N12,OFF RAMP INTO TOM JONES,TURN RIGHT INTO GREAT NORTH ROAD,TURN LEFT INTO MAIN STREET,TURN RIGHT INTO BAYLEY STREET,PROCEED STRAIGHT INTO SOUTHY STREET,PROCEED STRAIGHT INTO KEI ROAD,TURN LEFT INTO HOSPITAL ROAD TAXI RANK DROP OFF AND LOAD AND RETURN BACK SAME ROUTE TO THWATHWA EAST

LASVEGAS TAXI RANK.

- 7.1.1.9. LAKESIDE TAXI RANK (Lake Side Mall) (Origin), SEYISO & EISELEN STREET TEMPORARY ALLOCATED TAXI RANK (DAVEYTON) (Destination) - GPEMMBTA0103A5(1000P21000P800051272)FROM TEMPORARY ALLOCATED TAXI RANK NEXT TO LAKESIDE MALL IN BENONI LOAD,TURN RIGHT INTO VOORTREKKER STREET,PROCEED STRAIGHT AND JOIN 7TH STREET,TURN RIGHT INTO 5TH STREET,TURN LEFT INTO 2ND STREET DROP OFF AND LOAD,TURN RIGHT INTO ELEVENTH STREET DROP OFF AND LOAD,TURN LEFT INTO PRETORIA ROAD DROP OFF AND LOAD,TURN RIGHT INTO SPRINGS ROAD R51 DROP OFF AND LOAD,TURN RIGHT INTO CONCOURT STREET/SENTRAST STREET DROP OFF AND LOAD,TURN LEFT INTO TOTIUS STREET DROP OFF AND LOAD,TURN RIGHT AND JOIN SPRINGS ROAD DROP OFFAND LOAD,TURN RIGHT INTO KINGSWAY ROAD DROP OFF AND LOAD,TURN LEFT INTO HEALD STREET, DROP OFF AND LOAD AND PROCEED STRAIGHT INTO VARIOUS ALTERNATIVES,DROP OFF AND LOAD AND RETURN BACK TO LAKESIDE TAXI RANK.
- 7.1.1.1 ETWATWA EAST LASVEGAS TAXI RANK (Origin), HOSPITAL ROAD TAXI RANK (FARAMEYER) (Destination) -GPEMMBTA0105(1001JI1000KP00051274)FROM ETWATWA EAST LASVEGAS TAXI RANK LOAD,PROCEED STRAIGHT EISELEN STREET,TURN RIGHT INTO MADIKIZELA STREET ,PROCEED STRAIGHT AND TURN RIGHT INTO HOLLFONTEIN ROAD,TURN RIGHT INTO N12,OFF RAMP INTO TOM JONES,TURN RIGHT INTO GREAT NORTH ROAD,TURN LEFT INTO MAIN STREET,TURN RIGHT INTO BAYLEY STREET,PROCEED STRAIGHT INTO SOUTH STREET,PROCEED STRAIGHT INTO KEI ROAD,TURN LEFT INTO HOSPITAL ROAD TAXI RANK DROP OFF AND LOAD AND RETURN BACK SAME ROUTE TO THWATHWA EAST LASVEGAS TAXI RANK.
- 7.1.1.1 SEYISO & EISELEN STREET TEMPORARY ALLOCATED TAXI RANK (DAVEYTON) (Origin), BENONI TRAFFIC CIRCLE CORNER OF LIVERPOOL, BIRNMINGHAM & READING STREET (Destination) GPEMMBTA0104(1000P81000XP00051273)FROM SEYISO & EISELEN TEMPORARY ALLOCATED TAXI RANK LOAD, TURN RIGHT INTO MOCKE STREET, TURN RIGHT5 INTO EISELEN STREET, PROCEED STRAIGHT INTO HEALD STREET, PROCEED STRAIGHT INTO DAVEYTON ROAD, TURN RIGHT INTO NEW MODDER ROAD, TURN RIGHT INTO AMPHILL AVENUE DROP OFF AND LOAD ALONG THE ROUTE, PROCEED STRAIGHT INTO KIMBOLTON ROAD DROP OFF ANHD LOAD ALONG THE ROUTE, PROCEED STRAIGHT INTO LUVERPOOL ROAD, TURN RIGHT INTO LUTON ROAD DROP OFF AND LOAD ALONG THE ROUTE, PROCEED STRAIGHT INTO LIVERPOOL ROAD, TURN RIGHT INTO LUTON ROAD DROP OFF AND LOAD ALONG THE ROUTE, PROCEED STRAIGHT INTO TURN LEFT INTO BIRMINGHAM ROAD DROP OFF AND LOAD ALONG THE ROUTE PROCEED STRAIGHT INTO TURN LEFT INTO BIRMINGHAM AND READING STREET DROP OFF AND LOAD AND RETRUN BACK SAME ROUTE TO SEYISO & EISELEN TEMPORARY ALLOCATED TAXI RANK. ORIGIN & DESTINATION VISA VERSA??????
- 7.1.1.1 LAKESIDE TAXI RANK (Lake Side Mall) (Origin), SEYISO & EISELEN STREET TEMPORARY ALLOCATED TAXI RANK (DAVEYTON) (Destination) - GPEMMBTA0103A3(1000P21000P800051269)FROM TEMPORARY ALLOCATED TAXI RANK NEXT TO LAKESIDE MALL IN BENONI LOAD,TURN LEFT INTO VOORTREKKER STREET,TURN LEFT INTO KEMPSTON STREET,TURN RIGHT INTO WILLSTEAD STREET,TURN LEFT INTO PRINCESS STREET,PROCEED STRAIGHT AND JOIN NEW MODDER ROAD,TURN LEFT INTO DAVEYTON ROAD,PROCEED STRAIGHT INTO HEALD STREET DROP OFF AND LOAD,TURN LEFT INTO NGOMANI STREET DROP OFF AND LOAD,TUN RIGHT INTO SIGALO STREET DROP OFF AND LOAD,TURN RIGHT INTI GIJA STREET DROP-OFF AND LOAD,PROCEED STRAIGHT INTO HLAKWANE STREET DROP OFF AND LOAD,PROCEED STRAIGHT AND TURN LEFT INTO TUTON STREET DROP-OFF AND LOAD,PROCEED STRAIGHT AND TURN COFF AND LOAD,PROCEED STRAIGHT INTO SEYISO AND EISELEN STREET TEMPORARY ALLCATED TAXI RANK DROP OFF AND LOAD AND RETURN BACK SAME ROUTE TO LAKESIDE MALL TAXI RANK(BENONI).
- 7.1.1.1 LAKESIDE TAXI RANK (Lake Side Mall) (Origin), SEYISO & EISELEN STREET TEMPORARY ALLOCATED TAXI RANK (DAVEYTON) (Destination) - GPEMMBTA0103A4(1000P21000P800051271)FROM TEMPORARY ALLOCATED TAXI RANK NEXT TO LAKESIDE MALL LOAD, TURN LEFT INTO VOORTREKKER STREET, TURN LEFT INTO KEMPSTON STREET, TURN RIGHT INTO WILLSTEAD STREET, TURN LEFT INTO PRINCESS STREET, PROCEED STRAIGHT AND JOIN NEW MODDE ROAD, TURN LEFT INTO DAVEYTON ROAD, PROCEED STRAIGHT INTO HEALD STREET DROP OFF AND LOAD, PROCEED STRAIGHT AND JOIN EISELEN STREET, TURN LEFT INTO MOCKE STREET DROP OFF AND LOAD, PROCEED STRAIGHT AND TURN LEFT INTO EISELEN STREET, PROCEED STRAIGHT INTO SYNGLED STRAIGHT AND TURN LEFT INTO EISELEN STREET, PROCEED STRAIGHT INTO SYNGLED STRAIGHT AND TURN LEFT INTO EISELEN STREET, PROCEED STRAIGHT INTO SYNGLED STRAIGHT AND FIND EISELEN AND LOAD, AND RETURN BACK SAME ROUTE TO LAKESIDE TAXI RANK.
- 7.1.1.1 LAKESIDE TAXI RANK (Lake Side Mall) (Origin), SEYISO & EISELEN STREET TEMPORARY ALLOCATED TAXI RANK (DAVEYTON) (Destination) - GPEMMBTA0103A2(1000P21000P800051268)FROM TEMPORARY ALLOCATED TAXI RANK NEXT TO LAKESIDE MALL IN BENONI LOAD,TURN LEFT INTO VOORTREKKER STREET,TURN LEFT INTO KEMPSTON STREET,TURN RIGHT INTO WILLSTEAD STREET,TURN LEFT INTO PRINCESS STREET,PROCEED STRAIGHT AND JOIN NEW MODDER ROAD,TURN LEFT INTO DAVEYTON ROAD,PROCEED STRAIGHT INTO HEALD STREET DROP OFF AND LOAD,PROCEED STRAIGHT INTO MATHEWSON STREET DROP OFF AND LOAD,TURN LEFT INTO PHASWANA STREET DROP OFF AND LOAD,PROCEED STRAIGHT AND TURN RIGHT INTO SEHOKO STREET DROP OFF AND LOAD,PROCEED STRAIGHT INTO THONGA STREET,DROP OFF AND LOAD, PROCEED STRAIGHT INTO RHAMZA STREET DROP OFF AND LOAD,PROCEED STRAIGHT AND TURN RIGHT INTO GUMEDE STREET DROP- OFF AND LOAD,TURN LEFT INTO MOCKE STREET DROP OFF AND LOAD ,PROCEED STRAIGHT INTO RHAMZA STREET DROP OFF AND LOAD,PROCEED STRAIGHT AND TURN RIGHT INTO GUMEDE STREET DROP- OFF AND LOAD,TURN LEFT INTO MOCKE STREET DROP OFF AND LOAD ,TURN LEFT INTO EISELEN STREET DROP-OFF AND LOAD,PROCEED STRAIGHT INTO EISELEN STREET TEMPORARY ALLOCATED TAXI RANK DROP OFF AND LOAD AND RETURN BACK SAME ROUTE TO LAKESIDE MALL TAXI RANK(BENONI).

- 7.1.1.1 LAKESIDE TAXI RANK (Lake Side Mall) (Origin), SEYISO & EISELEN STREET TEMPORARY ALLOCATED TAXI RANK (DAVEYTON) (Destination) - GPEMMBTA0103A1(1000P21000P800051265)FROM TEMPORARY ALLOCATED TAXI RANK NEXT TO LAKESIDE MALL IN BENONI LOAD,TURN LEFT INTO VOORTREKKER STREET,TURN LEFT INTO KEMPSTON STREET,TURN RIGHT INTO WILLSTEAD STREET,TURN LEFT INTO PRINCESS STREET,PROCEED STRAIGHT AND JOIN NEW MODDER ROAD,TURN LEFT INTO DAVEYTON ROAD,PROCEED STRAIGHT INTO HEALD STREET DROP OFF AND LOAD ,PROCEED STRAIGHT INTO MATHEWSON STREET DROP OFF AND LOAD,PROCEED STRAIGHT INTO BRITS STREET DROP OFF AND LOAD,U-TURN AT MATHEWSON STREET,TURN LEFT INTO SEHOKO STREET DROP OFF AND LOAD,PROCEED STRAIGHT INTO THONGA STREET DROP OFF AND LOAD, TURN LEFT INTO DUNGENI STREET DROP OFF AND LOAD,U-TURN AT DUNGENI STREET, INTO EISELEN STREET TEMPORARY ALLOCATED TAXI RANK DROP OFF AND LOAD,U-TURN AT DUNGENI STREET, INTO EISELEN STREET TEMPORARY ALLOCATED TAXI RANK DROP OFF AND LOAD AND RETURN BACK SAME ROUTE TO LAKESIDE TAXI RANK.
- 7.1.1.1 BENONI STATION TAXI RANK (Origin), OAKMORE STATION TAXI RANK (Destination) -GPEMMBTA0129(1000P81000OS00051007)FROM BENONI STATION TAXI RANK LOAD, TURN LEFT INTO LURTON ROAD, TURN LEFT INTO LIVERPOOL ROAD, TURN RIGHT INTO HARPUR AVENUE, TURN LEFT INTO BUNYAN STREET, PROCEED STRAIGHT INTO GREAT NORTH ROAD, TURN RIGHT INTO HIGH ROAD, PROCEED STRAIGHT INTO R23, TURN RIGHT INTO WORTHS STREET, TURN LEFT INTO OAKMORE STATION TAXI RANK DROP OFF AND LOAD AND RETURN BACK SAME ROUTE TO BENONI STATION TAXI RANK.
- 7.1.1.1 DAVEYTON MAIN TAXI RANK (Origin), APEX-INDUSTRIES TAXI RANK (Destination) -GPEMMBTA0130(1000J11000P500051009)FROM DAVEYTON TAXI RANK LOAD, TURN RIGHT INTO EISELEN STREET, PROCEED STRAIGHT INTO HEALD STREET, PROCEED STRAIGHT INTO DAVEYTON ROAD, TURN LEFT INTO MAIN REEF ROAD, TURN RIGHT INTO APEX ROAD DROP OFF AND LOAD, TURN LEFT INTO DE TROIT ROAD, TURN RIGHT INTO APEX STREET, IN APEX INDUSTRIES DROP OFF AND LOAD AND RETURN BACK SAME ROUTE TO DAVEYTON TAXI RANK.
- 7.1.1.1 BENONI STATION TAXI RANK (Origin), KEMPTON PARK STATION TAXI RANK (Destination) -GPEMMBTA0128(1000J41000P800051006)FROM BENONI STATION TAXI RANK LOAD,TURN LEFT INTO LURTON ROAD,TURN LEFT INTO LIVERPOOL ROAD,TURN RIGHT INTO HAPUR AVENUE,TURN LEFT INTO BUNYAN STREET ,PROCEED STRAIGHT INTO GREAT NORTH ROAD, POMONA M32,TURN LEFT INTO ALBERTROSS ROAD,TURN RIGHT INTO LANGHOVEN STREET,TURN LEFT INTO CENTRAL AVENUE, TURN LEFT INTO PRETORIA ROAD,TURN RIGHT INTO KEPMTON PARK STATION TAXI RANK DROP OFF AND LOAD AND RETURN BACK SAME ROUTE TO BENONI STATION TAXI RANK.
- 7.1.1.1 BENONI STATION TAXI RANK (Origin), BARCELONA TAXI RANK (Destination) -GPEMMBTA0127(1000P81000PM10051005)FROM BENONI STATION TAXI RANK LOAD, TURN LEFT INTO LURTON ROAD, TURN LEFT INTO LIVERPOOL ROAD, TURN RIGHT INTO HAPUR AVENUE, TURN LEFT INTO BUNYAN STREET, TURN RIGHT INTO N12, OFF-RAMP AND TURN LEFT INTO PUTFONTEIN ROAD DROP OFF AND LOAD, TURN LEFT INTO R51 DROP OFF AND LOAD, PROCEED STRAIGHT INTO DURANT ROAD DROP OFF AND LOAD, PROCEED STRAIGHT INTO MORGAN TEBATABA ROAD DROP OFF AND LOAD, PROCEED STRAIGHT INTO BARCELONA TAXI RANK DROP OFF AND LOAD AND RETURN BACK SAME ROUTE TO BENONI STATION TAXI RANK,
- 7.1.1.2 DAVEYTON CENTRAL TAXI RANK (Origin), ATLASVILLE TAXI RANK (Destination) -GPEMMBTA0125(1000P81205LI00051002)FROM DAVEYTON CENTRAL TAXI RANK LOAD,PROCEED STRAIGHT INTO TURTON STREET,PROCEED STRAIGHT AND JOIN LURRIE ROAD,TURN LEFT INTO KERK STREET,TURN LEFT INTO R51 PAUL KRUGER ROAD,DROP OFF AND LOAD,TURN RIGHT INTO BEDFONTEIN ROAD DROP OFF AND LOAD,TURN RIGHT INTO N12,OFF RAMP AND TURN RIGHT INTO ATLAS ROAD DROP OFF AND LOAD ALONG THE ROUTE,TURN RIGHT INTO FINCH ROAD,TURN LEFT INTO ATLAS TAXI RANK DROP OFF AND LOAD AND RETURN BACK SAME ROUTE TO DAVEYTON CENTRAL TAXI RANK.
- 7.1.1.2 LAS VEGAS TAXI RANK (ETWATWA) (Origin), ATLASVILLE TAXI RANK (Destination) -GPEMMBTA0126(1000PE1205LI00051004)FROM LASVEGAS TAXI RANK(ETWATWA) LOAD,TURN LEFT INTO EISELEN STREET,TURN RIGHT INTO MADIKIZELA STREET,TURN RIGHT INTO HOLLFONTEIN ROAD,TURN RIGHT INTO N12,OFF RAMP AND TURN RIGHT INTO ATLAS ROAD DROP OFF AND LOAD,TURN RIGHT INTO FINCH ROAD,TURN LEFT INTO FINCH ROAD DROP OFF AND LOAD AND RETURN BACK SAME ROUTE TO ETWATWA TAXI RANK (ETWATWA).
- 7.1.1.2 LAS VEGAS TAXI RANK (ETWATWA) (Origin), SPRINGS STATION MAIN TAXI RANK (Destination) -GPEMMBTA0124(1000PE1000OS00051000)FROM LASVEGAS TAXI RANK (ETHWATHWA) LOAD, TURN LEFT INTO EISELEN STREET, TURN RIGHT INTO R555, PROCEED STRAIGHT INTO PANSY STREET, PROCEED STRAIGHT INTO MAIN WELGEDACHT DROP OFF AND LOAD, TURN LEFT INTO R29 SPRINGS ROAD DROP OFF AND LOAD, TURN RIGHT INTO SECOND STREET DROP OFF AND LOAD, PROCEED STRAIGHT INTO SPRINGS STATION TAXI RANK DROP OFF AND LOAD AND RETURN BACK SAME ROUTE TO LASVEGAS TAXI RANK(ETHWATHWA).
- 7.1.1.2 DUNSWART STATION TAXI RANK (Origin), ATLAS TAXI RANK (Destination) -GPEMMBTA0123(1000P81000J400050998)FROM DUNSWART STATION TAXI RANK LOAD, TURN LEFT INTO

COMMISIONER STREET, TURN RIGHT INTO MAIN REEF ROAD, TURN LEFT INTO EDWARD STREET DROP OFF AND LOAD, TURN RIGHT INTO SUNNYSIDE STREET DROP OFF AND LOAD, TURN RIGHT INTO LAKEFIELD ROAD DROP OFF AND LOAD, PROCEED STRAIGHT INTO MAIN REEF ROAD DROP OFF AND LOAD , TURN LEFT INTO FUELED STREET DROP OFF AND LOAD, PROCEED STRAIGHT INTO MERCURY STREET DROP OFF AND LOAD, PROCEED STRAIGHT INTO ATLAS TAXI RANK DROP OFF AND LOAD AND RETURN BACK SAME ROUTE TO DUNSWART STATION TAXI RANK.

- 7.1.1.2 LAKESIDE TAXI RANK (Lake Side Mall) (Origin), SEYISO & EISELEN STREET TEMPORARY ALLOCATED TAXI RANK (DAVEYTON) (Destination) - GPEMMBTA0103(1384361A2UYM00050996)FROM TEMPORARY ALLOCATED TAXI RANK NEXT TO LAKESIDE MALL IN BENONI LOAD, TURN LEFT INTO VOORTREKKER STREET, TURN LEFT INTO KEMPSTON STREET, TURN RIGHT INTO WILLSTEAD STREET, TURN LEFT INTO PRINCESS STREET, PROCEED STRAIGHT AND JOIN NEW MODDER ROAD, TURN LEFT INTO DAVEYTON ROAD, PROCEED STRAIGHT INTO HEALD STREET DROP OFF AND LOAD PROCEED STRAIGHT INTO MATHEWSON STREET DROP OFF AND LOAD, PROCEED STRAIGHT INTO PHASWANA STREET DROP OFF AND LOAD, PROCEED STREET INTO NGOMANE STREET DROP OFF AND LOAD, PROCEED STRAIGHT INTO MPISANE STREET DROP OFF AND LOAD, PROCEED STRAIGHT INTO TRAFFIC CIRCLE DROP OFF AND LOAD, PROCEED STRAIGHT INTO EISELEN STREEET DROP OFF AND LOAD, PROCEED STRAIGHT INTO DAVEYTON MALL TAXI RANK DROP OFF AND LOAD, PROCEED STRAIGHT INTO EISELEN AND DUNGENI STREET DROP OFF AND LOAD, PROCEED STRAIGHT INTO WESLEY, PROCEED STRAIGHT INTO GUMEDE STREET, PROCEED STRAIGHT INTO THITHA THEATRE DROP OFF AND LOAD, PROCEED STRAIGHT INTO TUTON STREET DROP OFF AND LOAD, PROCEED STRAIGHT INTO CATHOLIC CHURCH DROP OFF AND LOAD, PROCEED STRAIGHT INTO GUMBI STREET DROP OFF AND LOAD PROCEEED STRAIGHT INTO KWA KHUMALO SHOP DROP OFF AND LOAD PROCEED STRAIGHT INTO POLONY PASSAGE DROP OFF AND LOAD , PROCEED STRAIGHT INTO NKABINDE STREET DROP OFF AND LOAD, PROCEED STRAIGHT INTO BHEKUZULU AND EISELEN STREET DROP OFF AND LOAD, PROCEED STRAIGHT INTO INAMA STREET DROP OFF AND LOAD, PROCEED STRAIGHT INTO SEYISO AND EISELEN TEMPORARY ALLOCATED TAXI RANK DROP- OFF AND LOAD AND RETURN BACK SAME ROUTE TO LAKESIDE TAXI RANK.
- 7.1.1.2 BENONI STATION TAXI RANK (Origin), OAKMOOR A (OAKMOOR STATION) (Destination) -GPEMMBTA0121(1000P11000J00050997)FROM BENONI STATION TAXI RANK LOAD,TURN LEFT INTO LURTON ROAD,TURN LEFT INTO LIVERPOOL ROAD, TURN RIGHT INTO HARPUR AVENUE,TURN LEFT INTO BUNYAN STREET, PROCEED STRAIGHT INTO GREAT NORTH ROAD,TURN RIGHT INTO HIGH ROAD,PROCEED STRAIGHT INTO R23,TURN RIGHT INTO WORTHS STREET,TURN LEFT INTO OAKMORE STATION TAXI RANK DROP OFF AND LOAD AND RETURN BACK SAME ROUTE TO BENONI STATION TAXI RANK.
- 7.1.1.2 DAVEYTON CENTRAL TAXI RANK (Origin), ATLASVILLE TAXI RANK (Destination) -GPEMMBTA0134(1000P81000P700050995)FROM DAVEYTON CENTRAL TAXI RANK LOAD, PROCEED STRAIGHT INTO TURTON STREET, PROCEED STRAIGHT AND JOIN LURRIE ROAD, TURN LEFT INTO KERK STREET, TURN LEFT INTO R51 PAUL KRUGER ROAD, DROP OFF AND LOAD, TURN RIGHT INTO BEDFONTEIN ROAD DROP OFF AND LOAD, TURN RIGHT INTO N12, OFF RAMP AND TURN RIGHT INTO ATLAS ROAD DROP OFF AND LOAD ALONG THE ROUTE, TURN RIGHT INTO FINCH ROAD, TURN LEFT INTO ATLAS TAXI RANK DROP OFF AND LOAD AND RETURN BACK SAME ROUTE TO DAVEYTON CENTRAL TAXI RANK.
- 7.1.1.2 BARCELONA TAXI RANK (Origin), RYNFIELD TEMPORARY ALLOCATED TAXI RANK (Destination) -GPEMMBTA0133(1000PD1203E900050994)FROM BARCELONA TAXI RANK LOAD, PROCEED STRAIGHT INTO MORGAN MTEBATEBA ROAD, PROCEED STRAIGHT INTO DURANT ROAD, PROCEED STRAIGHT INTO SPRINGS ROAD DROP OFF AND LOAD, TURN LEFT INTO PRETORIA ROAD DROP OFF AND LOAD, PROCEED STRAIGHT INTO HASSIE PARK IN RYNFIELD DROP OFF AND LOAD AND RETURN BACK SAME ROUTE TO BARCELONA TAXI RANK.
- 7.1.1.2 LAKESIDE TAXI RANK (Lake Side Mall) (Origin), DUNGENI (Daveyton) (Destination) -GPEMMBTA0102(1000P21383T900050992)FROM LAKESIDE MALL TAXI RANK LOAD, TURN LEFT INTO VOORTREKKER STREET, TURN LEFT INTO KEMPSTON STREET, TURN RIGHT INTO WILLSTEAD STREET, TURN LEFT INTO PRINCESS STREET, PROCEED STRAIGHT AND JOIN NEW MODDE ROAD, TURN LEFT INTO DAVEYTON ROAD, PROCEED STRAIGHT INTO HEALD STREET DROP OFF AND LOAD, PROCEED STRAIGHT INTO MATHEWSON STREET DROP OFF AND LOAD, PROCEED STRAIGHT INTO BRITS STREET DROP OFF AND LOAD, U-TURN AT MATHEWSON STREET, TURN LEFT INTO SEHOKO STREET DROP OFF AND LOAD, PROCEED STRAIGHT INTO THONGA STREET DROP OFF AND LOAD, TURN LEFT INTO DUNGENI STREET DROP OFF AND LOAD, U-TURN AT DUNGENI STREET, INTO EISELEN STREET DROP OFF AND LOAD AND RETURN BACK SAME ROUTE TO LAKESIDE TAXI RANK.
- 7.1.1.2 LAS VEGAS TAXI RANK (ETWATWA) (Origin), SPRINGS STATION MAIN TAXI RANK (Destination) -GPEMMBTA0132(1000BX1000P500050993)FROM LASVEGAS TAXI RANK (ETWATWA) LOAD,TURN LEFT INTO EISELEN STREET,TURN RIGHT INTO R555, PROCEED STRAIGHT INTO PANSY STREET,PROCEED STRAIGHT INTO MAIN WELGEDACHT DROP OFF AND LOAD,TURN LEFT INTO R29 SPRINGS ROAD DROP OFF AND LOAD,TURN RIGHT INTO SECOND STREET DROP OFF AND LOAD,PROCEED STRAIGHT INTO SPRINGS STATION TAXI RANK DROP OFF AND LOAD AND RETURN BACK SAME ROUTE TO LASVEGAS TAXI RANK(ETWATWA).
- 7.1.1.3 BENONI STATION TAXI RANK (Origin), BARCELONA TAXI RANK (Destination) -

GPEMMBTA0119(1000P11000PD00050981)FROM BENONI STATION TAXI RANK LOAD, TURN LEFT INTO LURTON ROAD, TURN LEFT INTO LIVERPOOL ROAD, TURN RIGHT INTO HAPUR AVENUE, TURN LEFT INTO BUNYAN STREET, TURN RIGHT INTO N12, OFF-RAMP AND TURN LEFT INTO PUTFONTEIN ROAD DROP OFF AND LOAD, TURN LEFT INTO R51 DROP OFF AND LOAD, PROCEED STRAIGHT INTO DURANT ROAD DROP OFF AND LOAD, PROCEED STRAIGHT INTO MORGAN TEBATABA ROAD DROP OFF AND LOAD, PROCEED STRAIGHT INTO BARCELONA TAXI RANK DROP OFF AND LOAD AND RETURN BACK SAME ROUTE TO BENONI STATION TAXI RANK,

- 7.1.1.3 DAVEYTON MAIN TAXI RANK (Origin), OAKMORE STATION TAXI RANK (Destination) -GPEMMBTA0118(1000J21000J300050980)FROM DAVEYTON MAIN TAXI RANK LOAD, TURN RIGHT INTO EISELEN STREET, PROCEED STRAIGHT INTO HEALD STREET, TURN RIGHT INTO KINGSWAY ROAD, TURN RIGHT INTO R51, TURN LEFT INTO SPRINGS ROAD, PROCEED STRAIGHT AND TURN RIGHT INTO PRETORIA ROAD, TURN LEFT INTO PUTFONTEIN ROAD, TURN RIGHT INTO R23, TURN RIGHT INTO OLD PRETORIA ROAD, TURN LEFT INTO OAKMOOR STATION TAXI RANK DROP OFF AND LOAD AND RETURN BACK SAME ROUTE TO DAVEYTON MAIN TAXI RANK.
- 7.1.1.3 DAVEYTON MAIN TAXI RANK (Origin), NORTHMEAD TAXI RANK (Destination) -GPEMMBTA0131(1205LB1000P500050976)FROM DAVEYTON TAXI RANK LOAD, PROCEED STRAIGHT INTO TURTON STREET, PROCEED STRAIGHT INTO LURRIE ROAD, TURN LEFT INTO KERK STREET, TURN LEFT INTO R51, TURN RIGHT INTO PUTFONTEIN ROAD, TURN RIGHT INTO N12, OFF RAMP INTO SNAKE ROAD, TURN RIGHT INTO PRETORIA ROAD, TURN LEFT INTO ELEVENTH STREET, TURN RIGHT INTO O'LERRYMEIL STREET, PROCEED STRAIGHT INTO STOCKROSS STREET, PROCEED STRAIGHT AND JOIN HANNEKOM STREET, PROCEED STRAIGHT INTO WEBB STREET DROP OFF AND LOAD, TURN RIGHT INTO GREAT NBORTH ROAD DROP OFF AND LOAD, TURN LEFT INTO HOSPITAL ROAD DROP OFF AND LOAD, TURN LEFT INTO NORTHMEAD TAXI RANK DROP OFF AND LOAD AND RETURN BACK SAME ROUTE TO DAVEYTON TAXI RANK.
- 7.1.1.3 ETWATWA EAST LASVEGAS TAXI RANK (Origin), BENONI TRAFFIC CIRCLE CORNER OF LIVERPOOL, BIRNMINGHAM & READING STREET (Destination) - GPEMMBTA0116(1000P81000XP00050977)FROM ETWATWA EAST LASVEGAS TAXI RANK LOAD,INTO EISELEN STREET,PROCEED STRAIGHT AND TURN RIGHT INTO MADIKIZELA STREET,TURN RIGHT INTO HOLLFONTEIN PROCEED STRAIGHT AND JOIN N12, OFF RAMP INTO SNAKE ROAD TURN RIGHT INTO NEW MODDER ROAD,PROCEED STRAIGHT AND JOIN AMPHILL ROAD DROP OFF AND LOAD, TURN LEFT INTO TOM JONES STREET DROP OFF AND LOAD,TURN RIGHT INTO HAPUR AVENUE DROP OFF AND LOAD, TURN LEFT INTO LIVERPOOL ROAD,TURN RIGHT INTO LURTON ROAD DROP OFF AND LOAD,TURN LEFT INTO BIRMINGHAM ROAD DROP OFF AND LOAD,PROCEED STRAIGHT INTO TRAFFIC CIRCLE AT BIRMINGHAM,LIVERPOOL AND READING DROP OFF AND LOAD AND RETURN BACK SAME ROUTE TO ETWATWA EAST LASVEGAS TAXI RANK.
- 7.1.1.3 BENONI STATION TAXI RANK (Origin), PRETORIA BOSMAN STATION TAXI RANK (Destination) -GPEMMBTA0114(1000P71000L810050975)FROM BENONI STATION TAXI RANK LOAD,PROCEED STRAIGHT INTO LURTON ROAD, TURN LEFT INTO LIVERPOOL STREET,TURN RIGHT INTO HARPUR AVENUE,TURN LEFT INTO BUNYAN STREET,PROCEED STRAIGHT AND JOIN GREAT NORTH ROAD,TURN RIGHT INTO HIGH ROAD,PROCEED STRAIGHT AND JOIN R25 (OLIFANTS ROAD) TURN RIGHT INTO FREEWAY R21,PROCEED STRAIGHT INTO MANDELA DRIVE ,TURN LEFT INTO BOSMAN STREET, PROCEED STRAIGHT INTO BOSMAN STATION TAXI RANK DROP OFF AND LOAD AND RETURN BACK SAME ROUTE TO BENONI TAXI RANK.
- 7.1.1.3 BENONI STATION TAXI RANK (Origin), DAVEYTON MAIN TAXI RANK (Destination) -GPEMMBTA0113(1000XP1001FJ10050974)FROM BENONI STATION TAXI RANK LOAD, TURN LEFT INTO LIVERPOOL ROAD, TURN RIGHT INTO HARPER AVENUE, TURN RIGHT INTO VOORTREKKER STREET, TURN LEFT INTO SNAKE ROAD, TURN RIGHT INTO MAIN REEF ROAD, TURN LEFT INTO DAVEYTON ROAD, PROCEED STRAIGHT AND JOIN HEALD STREET, PROCEED STRAIGHT INTO PHASWANE STREET DROP OFF AND LOAD, PROCEED STRAIGHT INTO NGOMANE STREET DROP OFF AND LOAD, PROCEED STRAIGHT INTO DUNGENI STREET DROP OFF AND LOAD, PROCEED STRAIGHT INTO SEHOKO STREET DROP OFF AND LOAD, PROCEED STRAIGHT INTO MOCKE STREET DROP OFF AND LOAD, PROCEED STRAIGHT INTO RAMZA STREET DROP OFF AND LOAD, PROCEED STRAIGHT INTO SEHOKO STREET DROP OFF AND LOAD, PROCEED STRAIGHT INTO MOCKE STREET DROP OFF AND LOAD, PROCEED STRAIGHT INTO RAMZA STREET DROP OFF AND LOAD, PROCEED STRAIGHT INTO ITHONGA STREET DROP OFF AND LOAD, PROCEED STRAIGHT INTO ISIGALO STREET DROP OFF AND LOAD, PROCEED STRAIGHT INTO GUMEDE STREET DROP OFF AND LOAD, PROCEED STRAIGHT INTO TURTON STREET DROP OFF AND LOAD, PROCEED STRAIGHT INTO MOLOKO STREET DROP OFF AND LOAD, PROCEED STRAIGHT INTO EISELEN STREET DROP OFF AND LOAD, TURN LEFT INTO SEYISO STREET, TURN RIGHT INTO MOLOKO STREET, TURN RIGHT INTO INAMA STREET, TURN LEFT INTO EISELEN STREET, PROCEED STRAIGHT INTO DAVEYTON MAIN TAXI RANK DROP OFF AND LOAD AND RETURN BACK SAME ROUTE TO BENONI STATION TAXI RANK.
- 7.1.1.3 DAVEYTON MAIN TAXI RANK (Origin), DUNSWART STATION TAXI RANK (Destination) -GPEMMBTA0112(1000XP1000P800050972)FROM DAVEYTON MAIN TAXI RANK LOAD,PROCEED STRAIGHT INTO EISELEN STREET,PROCEED STRAIGHT AND JOIN HEALD STREET,PROCEED STRAIGHT INTO DAVEYTON ROAD,TURN RIGHT INTO NEW MODDER ROAD,PROCEED STRAIGHT AND JOIN AMPHILL AVENUE,PROCEED STRAIGHT AND JOIN MAIN REEF ROAD,TURN LEFT INTO COMMISSIONER STREET,TURN RIGHT INTO DUNSWART TAXI RANK DROP OFF AND LOAD AND RETURN BACK SAME ROUTE TO DAVEYTON MAIN TAXI RANK.

- 7.1.1.3 BENONI MARKET TAXI RANK (Origin), MAMKELI STREET TEMPORARY ALLOCATED TAXI RANK (WATTVILLE) (Destination) - GPEMMBTA0115(1000XP1000P100050973)FROM BENONI MARKET TAXI RANK LOAD, TURN RIGHT INTO LURTON ROAD, TURN LEFT INTO BIRMINGHAM ROAD, TURN RIGHT INTO READING ROAD, PROCEED STRAIGHT AND JOIN MABUYA STREET DROP OFF AND LOAD, TURN LEFT INTO DUBE STREET DROP OFF AND LOAD, PROCEED STRAIGHT AND TURN RIGHT INTO XABA STREET DROP OFF AND LOAD, PROCEED STRAIGHT INTO MAMKELI STREET DROP OFF AND LOAD AND RETURN BACK SAME ROUTE TO BENONI MARKET TAXI RANK.
- 7.1.1.3 BARCELONA TAXI RANK (Origin), DUNSWART STATION TAXI RANK (Destination) -GPEMMBTA0111(1000P81000J100050971)FROM BARCELONA TAXI RANK LOAD, PROCEED STRAIGHT INTO ETWATWA WEST TAXI RANK LOAD,PROCEED STRAIGHT INTO KOPIE MOTEBANG AVENUE,TURN RIGHT INTO HOLLFONTEIN ROAD,TURN RIGHT INTO N12,OFF RAMP INTO ATLAS ROAD, TURN RIGHT INTO COMMISIONER STREET,PROCEED STRAIGHT INTO DUNSWARD STATION TAXI RANK DROP OFF AND LOAD AND RETURN BACK SAME ROUTE TO BARCELONA TAXI RANK.
- 7.1.1.3 DAVEYTON CENTRAL TAXI RANK (Origin), KING WILLIAMSTOWN TAXI RANK (Destination) -GPEMM(BTALD)1121(1001JU10024Q00198871)FROM DAVEYTON CBD TAXI RANK LOAD,TURN RIGHT INTO EISELEN STREET, PROCEED STRAIGHT INTO HEADLD STREET,TURN RIGHT INTO KINGSWAY ROAD,TURN LEFT INTO PAUL KRUGER ROAD R51, TURN LEFT INTO N1, TURN RIGHT INTO 12, PROCEED STRAIGHT AND PASS THE FOLLOWING TOWNS :SASOL, KROONSTAD, VENTERSBURG,WYNBURG,BLOEMFONTEIN, RIEDERSBURG,SMITHFIELD,ROUXVILLE,PROCEED STRAIGHT INTO ALIWAL NORTH, DROP OFF,PROCEED STRAIGHT INTO JAMESTOWN DROP OFF,PROCEED STRAIGHT INTO QUEENSTOWN DROP OFF,PROCEED STRAIGHT INTO CATHCART DROP OFF,PROCEED STRAIGHT INTO STUTTERHEIM DROP OFF,PROCEED STRAIGHT AND TURN RIGHT INTO R46,PROCEED STRAIGHT INTO KING WILLIAM STOWN, INTO KING WILLIAMSTOWN TAXI RANK DROP OFF AND LOAD AND RETURN BACK SAME ROUTE TO DAVEYTON CBD TAXI RANK.
- 7.1.1.4 DAVEYTON CENTRAL TAXI RANK (Origin), Ermelo (Ermelo) (Destination) -GPEMM(BTALD)0140(1001JU82026010198869)FROM DAVEYTON CBD TAXI RANK LOAD,TURN RIGHT INTO EISELEN STREET,PROCEED STRAIGHT AND JOIN HEALD STREET, TURN RIGHT KINGSWAY ROAD, TURN LEFT INTO PAUL KRUGER ROAD R51,TURN LEFT INTO FOURTH STREET, TURN LEFT INTO ERMELO ROAD R29 ,PROCEED STRAIGHT AND PASS BETHAL N17 ,PROCEED STRAIGHT AND TURN RIGHT INTO ERMELO TAXI RANK DROP OFF AND LOAD AND RETURN BACK SAME ROUTE TO DAVEYTON CBD TAXI RANK.
- 7.1.1.4 BENONI STATION TAXI RANK (Origin), Groblersdal (Groblersdal) (Destination) -GPEMM(BTALD)0169(1000P15201NM10198865)FROM BENONI STATION TAXI RANK LOAD, TURN LEFT INTO LUTON ROAD, TURN LEFT INTO LIVERPOOL ROAD, TURN RIGHT INTO HARPUR AVENUE, TURN RIGHT INTO VOORTREKKER STREET, TURN LEFT INTO R23, PROCEED STRAIGHT AND JOIN SNAKE ROAD, PROCEED STRAIGHT AND JOIN PRETORIA ROAD R25 (BAPSFONTEIN), PROCEED STRAIGHT AND PASS BRONKHORSPRUIT, PAS VERENA, PROCEED STRAIGHT AND PASS DENNILTON .TURNRIGHTITNO R25, PROCEED STRAIGHT AND JOIN VAN RIEBEECK STREET, TURN RIGHT INTO VOORTREKKER STREET, TURN LEFT INTO KLIP STREET INTO GROBLERSDAL TAXI RANK DROP OFF AND LOAD AND RETURN BACK SAME ROUTE TO BENONI STATION TAXI RANK.
- 7.1.1.4 BENONI STATION TAXI RANK (Origin), Vryheid Taxi Rank (Destination) -GPEMM(BTALD)1133(1000P12001A410198868)BENONI STATION TAXI RANK VRYHEID TAXI RANK FROM BENONI STATION TAXI RANK LOAD, TURN RIGHT INTO LUTON ROAD, TURN RIGHT INTO LIVERPOOL STREET, TURN LEFT INTO LANCASTER ROAD, TURN RIGHT INTO R23 HEIDELBURG ROAD, TURN LEFT INTO N3, TURN LEFT ITNO R23, PROCEED STRAIGHT INTO BALFOUR ROAD, PROCEED STRAIGHT INTO STANDERTON, TURN RIGHT INTO WALTER SISULU DRIVE, TURN LEFT INTO DR. NELSON MANDELA DRIVE, RETURN BACK TO R23.PROCEED STRAIGHT INTO DAN PIENAAR STREET IN VOLKRUST TURN LEFT INTO JOUBERT STREET. TURN RIGHT INTO LAINGSNEK STREET, PROCEED STRAIGHT INTO N11, PROCEED STRAIGHT AND TURN RIGHT INTO ALLEN STREET IN NEW CASTLE, INTO NEWCASTLE TAXI RANK DROP OFF, TURN LEFT INTO ALLEN STREET, PROCEED STRAIGHT AND JOIN N11, PROCEED STRAIGHT AND TURN LEFT INTO R68, TURN LEFT INTO R621, PROCEED STRAIGHT INTO KARREL LANDMAN STREET, TURN LEFT INTO VICTORIA STREET, INTO DUNDEE TAXI RANK DROP OFF, PROCEED STRAIGHT INTO R34, PROCEED STRAIGHT AND PASS KNGSLEY, BLOODRIVER, PROCEED STRAIGHT INTO CHURH STREET, TURNLEFT INTO VRYHEID TAXI RANK DROP OFF AND LOAD AND RETURN BACK SAME ROUTE TO BENONI STATION TAXI RANK.
- 7.1.1.4 DUNSWART STATION TAXI RANK (Origin), SIYABUSWA TAXI RANK (Destination) -GPEMM(BTALD)0166(1001JS10024O10198864)FROM DUNSWART STATION TAXI RANK LOAD, TURN LEFT COMMISSIONER STREET, TURN RIGHT INTO MAIN REEF ROAD PROCEED STRAIGHT AND JOIN PRINCESS AVENUE, PROCEED STRAIGHT AND JOIN NEW MODDER ROAD,TURN LEFT INTO SNAKE ROAD,PROCEED STRAIGHT AND JOIN PRETORIA ROAD, PROCEED STRAIGHT AND JOIN BAPSFONTAIN R25, TURN LEFT INTO EKANDUSTRIA R568,PROCEED STRAIGHT AND PASS KWA-MHLANGA, PROCEED STRAIGHT AND PASS

VAALBANK TURN RIGHT INTO MAPHOHLA INTO SIYABUSWA TAXI RANK DROP OFF AND LOAD AND RETURN BACK SAME ROUTE TO DUNSWART STATION TAXI RANK.

- 7.1.1.4 DUNSWART STATION TAXI RANK (Origin), Dennilton (Greater Groblersdal Rural) (Destination) -GPEMM(BTALD)0145(1001JS5200UX10198863)FROM DUNSWART STATION TAXI RANK LOAD, TURN LEFT INTO COMMISIONER STREET, TURN RIGHT INTO MAIN REEF, PROCEED STRAIGHT INTO PRINCESS, PROCEED STRAIGHT AND JOIN NEW MODDER ROAD, TURN LEFT INTO SNAKE ROAD, INTO PRETORIA ROAD, PROCEED STRAIGHT INTO R25 (BAPSFONTEIN), PROCEED STRAIGHT AND PASS BRONKHORSTPRUIT, PROCEED STRAIGHT AND PASS VERENA DROP OFF ALONG THE ROUTE, PROCEED STRAIGHT INTO DENNILTON, TURN RIGHT INTO DENNILTON TAXI RANK DROP OFF AND LOAD AND RETURN SAME ROUTE TO DUNSWART STATION AXI RANK.
- 7.1.1.4 Daveyton Central (Daveyton Central) (Origin), Burgersfort Taxi Rank (Destination) -GPEMM(BTALD)0147(1000P85000ZA10198850)FROM DAVEYTON CBD TAXI RANK LOAD , TURN RIGHT INTO EISELEN STREET, PROCEED STRAIGHT AND JOIN HEALD STREET, TURN RIGHT INTO KINGSWAY STREET, TURN LEFT INTO PAUL KRUGER ROAD R51, TURN LEFT INTO N12 WITBANK, PROCEED STRAIGHT AND JOIN N4, PROCEED STRAIGHT AND PASS TOLL GATE, TURN LEFT INTO VAN DYKSDRIFT, TURN RIGHT INTO HOSPITAL ROAD, PROCEED STRAIGHT INTO CHURCH STREET, TURN RIGHT INTO COWAN NTULI STREET TURN LEFT INTO MEYER STREET PROCEED STRAIGHT INTO R555 PROCEED STRAIGHT AND PASS STEELPOORT, TURN RIGHT INTO R555, TURN LEFT INTO BURGESFORT TAXI RANK DROP OFF AND LOAD AND RETURN BACK SAME ROUTE TO DAVEYTON CBD TAXI RANK.
- 7.1.1.4 BENONI STATION TAXI RANK (Origin), Piet Retief (Piet Retief) (Destination) -GPEMM(BTALD)0141(1000P182011410198861)FROM BENONI STATION TAXI RANK LOAD. TURN LEFT INTO LUTON ROAD, TURN RIGHT INTO LIVERPOOL ROAD, TURN LEFT INTO LANCASTER ROAD, TURN LEFT INTO R23, TURN RIGHT INTO MAIN REEF ROAD, TURN RIGHT INTO R51, TURN LEFT INTO FOURTH STREET, TURN LEFT INTO R29, ERMELO ROAD, PROCEED STRAIGHT AND PASS BETHAL N17, PROCEED STRAIGHT INTO ERMELLO R29, PROCEED STRAIGHT AND TURN RIGHT INTO PIET RETIEF, TURN RIGHT INTO VOORTREKKER STREET INTO PIET RETIEF TAXI RANK DROP OFF AND LOAD AND RETURN BACK SAME ROUTE TO BENONI STATION TAXI RANK.
- 7.1.1.4 Daveyton Central (Daveyton Central) (Origin), Bushbuckridge (Bushbuckridge Rural) (Destination) -GPEMM(BTALD)0144(1000P8820AMP10198781)FROM DAVEYTON CBD TAXI RANK LOAD , TURN RIGHT INTO EISELEN STREET, PROCEED STRAIGHT AND JOIN HEALD STREET, TURN RIGHT INTO KINGSWAY STREET, TURN LEFT INTO PAUL KRUGER ROAD R51, TURN LEFT INTO N12 WITBANK, PROCEED STRAIGHT AND JOIN N4, TURN LEFT INTO R40 WHITE RIVER, DROP OFF ALONG THE ROUTE, PROCEED STRAIGHT WITH R40 TO HAZYVIEW DROP OFF, PROCEED STRAIGHT INTO PAULIAN DRO OFF, PROCEED STRAIGHT WITH R40 TO BUSHBUCKRIDGE TAXI RANK DROP OFF AND LOAD AND RETURN BACK SAME ROUTE TO DAVEYTON CBD TAXI RANK
- 7.1.1.4 BENONI STATION TAXI RANK (Origin), Jane Furse Taxi rank(Ngwaritsi) (Destination) -GPEMM(BTALD)0143(1000P15000ZM10198782)FROM BENONI STATION RAXI RANK LOAD TURN LEFT INOT LUTON ROAD TURN RIGHT INTO LIVERPOOL ROAD TURN LEFT IOHARPUR STREET TURN RIGHT INO VOORTREEKEER TURN LEFT IO SNAKE ROAD PROCEED STRAIGHT ADNJOIN PRETORIA ROAD PROCEED STRAIGHT INO BAPSFONTEIN R25 PROCEED STRAIGHT INTO BRONKHORSTSPRUIT PROCEES INO DENNILTON PROCEED STRAIGHT INO GROBLESDAL PROCEED INTO STRAIGHT INO MOTETEMA PROCEED STRAIGHT INO TEFELKOP PROCEED STRAIGHT INTO MOSTERLOOS PROCEED STRAIGHT INO VLEISBOOM (MALAITA) PROCEED STRAIGHT INO NEBO PROCEED STRAIGHT INO GLENCOWIE PROCEED STRAIGHT INTO JANE FURSE TAXI RANK DROP OFF AND LOAD AND RETURN BACK SME ROUTE TO BENONI STATION TAXI RANK. KRUGER ROAD R51 TURN LEFT INTO N12 WITBANK PROCEED STRAIGHT AND JOIN N4 TURN LEFT INTO R40 WHIT RIVER DROP OFF ALONG THE ROUTE PROCEED STRAIGHT WITH R40 TO HAZYVIEW DROP OFF PROCEED STRAIGHT INO PAULIAN DROP OFF PROCEED STRAIGHT WITH R40 TO RETURN BACK SAME ROUTE TO DAVEYTON CBD TAXI RANK.
- 7.1.1.4 Daveyton Central (Daveyton Central) (Origin), Umtata Main Rank (Destination) -GPEMM(BTALD)0120(1000P830014B10198779)FROM DAVEYTON CBD TAXI RANK LOAD TURN RIGHT INTO EISELEN STREET, PROCEED STRAIGHT INTO HEALD STREET, TURN RIGHT INTO KINGSWAY ROAD, TURN LEFT INTO PAUL KRUGER ROAD R51, TURN RIGHT INTO N12, TURN LEFT INTO N1, TURN RIGHT INTO 12, PROCEED STRAIGHT AND PASS THE FOLLOWING TOWNS SASOL, KROONSTAD, VENTERSBURG,WYNBURG,BLOEMFONTEIN, RIEDERSBURG,SMITHFIELD,ROUXVILLE,PROCEED STRAIGHT INTO ALIWAL NORTH, DROP OFF, PROCEED STRAIGHT INTO JAMESTOWN DROP OFF, PROCEED STRAIGHT INTO DODRECHT DROP OFF, PROCEED STRAIGHT INTO INDWE DROP OFF, PROCEED STRAIGHT INTO ELLIOT DROP OFF, PROCEED STRAIGHT INTO CALA DROP OFF, PROCEED STRIAGHT INTO ENGCOBO, DROP OFF, PROCEED STRAIGHT INTO UMTATA EAGLES TEMPORARY ALLOCATED TAXI RANK, DROP OFF AND LOD

## AND RETURN BACK SAME ROUTE TO DAVEYTON CBD TAXI RANK.

- 7.1.1.5 Daveyton Central (Daveyton Central) (Origin), Umtata Main Rank (Destination) -GPEMM(BTALD)0120A1(1000P830014B10198780)FROM DAVEYTON CBD TAXI RANK LOAD, TURN RIGHT INTO EISELEN STREET, PROCEED STRAIGHT INTO HEADLD STREET, TURN RIGHT INTO KINGSWAY ROAD, TURN LEFT INTO PAUL KRUGER ROAD R51, TURN RIGHT INTO N12, PROCEED STRAIGHT AND PASS HEIDELBURG, VILLIERS, WARDEN , HARRY SMITH, ESCOURT, MOOI RIVER , HOWICK, OFF RAMP INTO R99, TURN RIGHT INTO PIETERMARITZBURG, PROCEED STRAIGHT AMND PASS THE FOLLWING TOWNS RICHMOND, IXOPO, DROP OFF, PROCEED STRAIGHT AINOT UM, ZIMKHULU TAXI RANK DROP OFF, PROCEED STRAIGHT INTO KOKSTAD, DROP OFF, PROCEED STRAIGHT INTO MOUNT AYLIFF, DROP OFF, PROCEED STRAIGHT INTO MOUNT FRERE, DROP OFF, PROCEED STRAIGHT INTO QUMBU DROP OFF, PROCEED STRAIGHT INTO TSOLO DROP OFF, PROCEED STRAIGHT AND TURN RIGHT INTO MADEIRA STREET INTO EAGLES STREET TEMPORARY ALLOCATED TAXI RANK AND RETUIRN BACK SAME ROUTE TO DAVEYTTON CBD TAXI RANK.
- 7.1.1.5 Benoni Taxi Rank (Origin), Leporogong(Lebowakgomo) (Lepelle-Nkumpi Rural) (Destination) -GPEMM(BTALD)0138B(1000XP520ALB10198777)FROM BENONI STATION TAXI RANK LOAD,ITURN LEFT INTO LUTON ROAD,TURN LEFT INTO LIVERPOOL ROAD, TURN RIGHT INTO HAPUR AVENUE,TURN LEFT INTO BUNYAN STREET,PROCEED STRAIGHT AND JOIN GREAT NORTH, TURN RIGHT INTO HIGH ROAD,TURN RIGHT INTO R21,OFF-RAMP AND TURN RIGHT INTO N1, OFF-RAMP AND TURN RIGHT INTO SETTLERS, PROCEED STRAIGHT AND PASS ROADTAN, ZEBEDIELA, GROOTHOEK, TURN RIGHT TO LEBOWA-KGOMO, HABAKUK CHIKOANE TAXI RANK DROP OFF AND LOAD AND RETURN BACK SAME ROUTE TO BENONI STATION TAXI RANK.
- 7.1.1.5 BENONI STATION TAXI RANK (Origin), Kwamhlanga (Kwamahlanga) (Destination) -GPEMM(BTALD)0101(1000P18201D610198778)FROM BENONI STATION TAXI RANK LOAD,PROCEED STRAIGHT INTO LUTON ROAD,TURN LEFT INTO LIVERPOOL ROAD,TURN RIGHT INTO HARPUR AVENUE,TURN RIGHT INTO VOORTREKKER STREET,TURN LEFT INTO RANGEVIEW ROAD,PROCEED STRAIGHT AND JOIN SNAKE ROAD,PROCEED STRAIGHT AND JOIN PRETORIA ROAD,PROCEED STRAIGHT AND JOIN R25,BAPSFONTEIN ROAD,TURN LEFT INTO R568,PROCEED STRAIGHT INTO EKANGALA DROP OFF ALONG THE ROUTE,PROCEED STRAIGHT INTO KWAMHLANGA DROP OFF ALONG THE ROUTE, PROCEED STRAIGHT AND TURN RIGHT INTO KWA MHLANGA TAXI RANK DROP OFF AND LOAD AND RETURN BACK SAME ROUTE TO BENONI STATION TAXI RANK.
- 7.1.1.5 BENONI STATION TAXI RANK (Origin), Polokwane Indian Centre Taxi rank (Destination) -GPEMM(BTA-LD)0137(1000P150023G10198710)BENONI STATION TAXI RANK TO POLOKWANE TAXI RANK FROM BENONI STATION TAXI RANK LOAD,TURN RIGHT INTO LUTON ROAD,TURN LEFT INTO LIVERPOOL STREET,TURN RIGHT INTO HARPUR STREET,TURN LEFT INTO BUNYAN STREET,PROCEED STRAIGHT AND JOIN GREAT NORTH,TURN RIGHT INTO HIGH ROAD,PROCEED STRAIGHT AND JOIN R23,TURN RIGHT INTO R21,OFF RAMP INTO NI NORTH,TURN LEFT INTO R101,PROCEED STRAIGHT AND PASS NABOOMSPRUIT,POTGIETERRUS,PROCEED STRAIGHT WITH R101, PROCEED STRAIGHT INTO POLOKWANE TOWNLANDS,TURN RIGHT INTO POLOKWANE TAXI RANK DROP OFF AND LOAD AND RETURN BACK SAME ROUTE TO BENONI STATION TAXI RANK.
- 7.1.1.5 DAVEYTON MAIN TAXI RANK (Origin), Graskop (Graskop) (Destination) -GPEMM(BTALD)0159(1001K08200XO10225148)FROM DAVEYTON TAXI RANK TO MATIBIDI TAXI RANK.

### FORWARD JOURNEY:

FROM DAVEYTON MAIN TAXI RANK, DAVEYTON, DISTRICT BENONI IN EKURHULENI METROPOLITAN MUNICIPALITY AT GAUTENG PROVINCE, PROCEED TO HEALD STREET, TURN LEFT INTO KINGSWAY AND CONTINUE WITH KINGSWAY TO THE R22 ON-RAMP. PROCEED ALONG THE R22 TO WITBANK WHERE THE R22 BECOMES THE N4. CONTINUE ON THE N4 VIA MIDDLEBURG TO BELFAST. AT BELFAST TURN ONTO THE R540 TO LYDENBURG AT LYDENBURG TURN ONTO THE R36 AND TRAVEL VIA OHRIGSTAD TO MOGABA WHERETHE VEHILCE WILL TURN ONTO R532 AND TRAVEL TO 96 MATIBIDI LOCATION, SITUATED ON ELANDSFONTEIN 435, DISTRUCT PLIGRIMS REST IN MPUMALANGA PROVINCE.

#### **RETURN JOURNEY:**

FROM 96 MATIBIDI LOCATION, SITUATED ON ELANDSFONTEIN 435 DISTRICT PILGRIMS REST, THE VEHICLE WILL TRAVEL ALONG R532 TO MOGABA AND THEN TURN ONTO THE R36 AND TRAVEL VIA OHRIGSTAD TO LYDENBURG AT LYDENBURG THE VEHICLE WILL TURN ONTO THE R540 AND TRAVEL TO BELFAST AT BELFAST CONTINUE ON THE N4 VIA MIDDLEBURG PROCEED ALONG N4 TO WITBANK WHERE THE N4 BECOMES THE R22 TAKE THE R22 OFF-RAMP AND TRAVEL TO KINGSWAY AND CONTINUE WITH KINGSWAY TURNING RIGHT INTO HEALD STREET AND PROCEED TO DAVEYTON MAIN TAXI RANK, DAVEYTON DISTRICT BENONI AT EKURHULENI METROPOLITAN MUNICIPALITY IN GAUTENG PROVINCE.

- 7.1.1.5 DAVEYTON MAIN TAXI RANK (Origin), PRETORIA LONG DISTANCE TAX RANK (Destination) -GPEMMBTA0156(1000P81001FJ10051306)FROM DAVEYTON TAXI RANK LOAD,PROCEED STRAIGHT INTO EISELEN STREET,TURN LEFT INTO TURTON STREET,PROCEED STRAIGHT INTO LURRIE ROAD,TURN RIGHT INTO KERK STREET,TURN LEFT INTO GELDENHUIS STREET R32,PROCEED STRAIGHT INTO BIRCH ROAD,PROCEED STRAIGHT AND JOIN ELMA ROAD,PROCEED STRAIGHT AND JOIN THIRD STREET,TURN RIGHT INTO R23,TURN RIGHT INTO R21,PROCEED STRAIGHT INTO MANDELA DRIVE,TURN LEFT INTO BOSMAN STREET,PROCEED STRAIGHT INTO PRETORIA LONG DISTANCE TAXI RANK DROP OFF AND LOAD,AND RETURN BACK SAME ROUTE TO DAVEYTON TAXI RANK.
- 7.1.1.5 BARCELONA TAXI RANK (Origin), RYNFIELD TEMPORARY ALLOCATED TAXI RANK (Destination) -GPEMMBTA0155(1000PD1203E900051305)FROM BARCELONA TAXI RANK LOAD, PROCEED STRAIGHT INTO MORGAN MTEBATEBA ROAD, PROCEED STRAIGHT INTO DURANT ROAD, PROCEED STRAIGHT INTO SPRINGS ROAD DROP OFF AND LOAD, TURN LEFT INTO PRETORIA ROAD DROP OFF AND LOAD, PROCEED STRAIGHT INTO HASSIE PARK IN RYNFIELD DROP OFF AND LOAD AND RETURN BACK SAME ROUTE TO BARCELONA TAXI RANK.
- 7.1.1.5 DAVEYTON CENTRAL TAXI RANK (Origin), ETWATWA EAST LASVEGAS TAXI RANK (Destination) -GPEMMBTA0158(1000P61001JI00051307)FROM DAVEYTON MAIN TAXI RANK LOAD, TURN LEFT INTO EISELEN STREET,TURN RIGHT INTO EISELEN STREET,TURN LEFT INTO KOPPIE MOTIBANG STREET DROP OFF AND LOAD,PROCEED STRAIGHT INTO LONDON CITY STREET DROP OFF AND LOAD,TURN LEFT INTO NGUNGUNYANE STREET DROP OFF AND LOD,TURN RIGHT ITO EMPILWENI STREET DROP OFF AND LOAD,PROCEED STRAIGHT INTO STATION STREET DROP OFF AND LOAD,TURN LEFT INTO EISELEN STREET DROP OFF AND LOAD,TURN LEFT INTO CHRIS HANI DRIVE DROP OFF AND LOAD, TURN RIGHT INTO MADIKIZELA ROAD DROP OFF AND LOAD,TURN RIGHT INTO GUINEA FOUL STREET DROP OFF AND LOAD,PROCEED STRAIGHT INTO MAIN STREET DROP OFF AND LOAD,TURN LEFT INTO EISELEN STREET DROP OFF AND LOAD,TURN RIGHT INTO MAIN STREET DROP OFF AND LOAD,TURN LEFT INTO EISELEN STREET DROP OFF AND LOAD TURN RIGHT INTO ETWATWA EAST (LASVEGAS) TAXI RANK DROP OFF AND LOAD AND RETURN BACK SAME ROUTE TO DAVEYTON MAIN TAXI RANK.
- 7.1.1.5 MAHAMBA TAXI RANK (Origin), KINGSWAY TAXI RANK (Destination) -GPEMMBTA0154(1000BX1000P500051304)FROM APEX INDUSTRIAL TEMPORARY ALLOCATED TAXI RANK LOAD, PROCEED STRAIGHT INTO APEX STREET, TURN RIGHT INTO DE TROIT ROAD, PROCEED STRAIGHT INTO APEX ROAD, TURN LEFT INTO MAIN REEF ROAD, TURN RIGHT INTO R29, TURN LEFT INTO R51 DROP OFF AND LOAD, TURN LEFT INTO KINGSWAY TAXI RANK DROP OFF AND LOAD AND RETURN BACK SAME ROUTE TO APEX INDUSTRIAL TEMPORARY ALLOCATED TAXI RANK.,
- 7.1.1.5 DAVEYTON MAIN TAXI RANK (Origin), SPRINGS STATION MAIN TAXI RANK (Destination) -GPEMMBTA0142(1000P81000OS00051301)FROM DAVEYTON STATION TAXI RANK LOAD,TURN RIGHT INTO EISELEN STREET, PROCEED STRAIGHT INTO HEALD ROAD,TURN RIGHT INTO KINGSWAY ROAD,TURN LEFT INTO R51 PAUL KRUGER ROAD,TURN LEFT INTO FOURTH AVENUE DROP OFF AND LOAD,TURN RIGHT INTO FIRST AVENUE DROP OFF AND LOAD,TURN LEFT INTO FIRST STREET DROP OFF AND LOAD,PROCEED STRAIGHT INTO SPRINGS STATION TAXI RANK DROP OFF AND LOAD AND RETURN BACK SAME ROUTE TO DAVEYTON MAIN TAXI RANK.
- 7.1.1.6 ACTONVILLE CIRCLE TAXI RANK (Origin), KINGSWAY TAXI RANK (Destination) -GPEMMBTA0153(1000BW1000P500051303)FROM ACTONVILLE CIRCLE TAXI RANK LOAD,PROCEED STRAIGHT INTO READING ROAD,TURN LEFT INTO LANCASTER ROAD,TURN LEFT INTO R23,TURN RTGHT INTO MAIN REEF ROAD,TURN LOEFT INTO R29,TURN LEFT INTO R51, DROP OFF AND LOAD,TURN LEFT INTO KINGSWAY TAXI RANK DROP OFF AND LOAD AND RETURN BACK SAME ROUTE TO ACTONVILLE CIRCLE TAXI RANK.
- 7.1.1.6 DUNSWART STATION TAXI RANK (Origin), KINGSWAY TAXI RANK (Destination) -GPEMMBTA0151(1000J31000P500051302)FROM DUNSWART STATION TAXI RANK LOAD, TURN LEFT INTO LINCOLN STREET, TURN RIGHT INTO BENLEY STREET, TURN LEFT INTO READING ROAD, TURN LEFT INTO LANCASTER STREET, TURN LEFT INTO R23, TURN RIGHT INTO MAIN REEF ROAD, TURN LEFT INTO R29, TURN LEFT INTO R51, DROP OFF AND LOAD, TURN LEFT INTO KINGSWAY TAXI RANK DROP OFF LOAD AND RETURN BACK SAME ROUTE TO DUNSWART STATION TAXI RANK.
- 7.1.1.6 NORTHMEAD MALL TAXI RANK (Origin), DAVEYTON MAIN TAXI RANK (Destination) -GPEMMBTA0139(1000J41000P800051300)FROM NORTHMEAD MALL TAXI RANK LOAD, PROCEED STRAIGHT INTO SECOND STREET, TURN LEFT INTO FIFTH STREET, TURN RIGHT INTO SNAKE ROAD, TURN LEFT INTO N12, OFF-RAMP AND TURN LEFT INTO R51 PAUL KRUGER ROAD, TURN RIGHT INTO KINGSWAY ROAD, TURN LEFT INTO HEALD ROAD DROP OFF AND LOAD, TURN LEFT INTO PASWANE STREET DROP OFF AND LOAD, TURN LEFT INTO NGOMANE STREET DROP OFF AND LOAD, TURN RIGHT INTO SEHOKO STREET DROP OFF AND LOAD, PROCEED STRAIGHT INTO SIGALO STREET DROP OFF AND LOAD ALONG THE ROUTE, PROCEED STRAIGHT INTO TONGA STREET DROP OFF ALONG THE ROUTE , PROCEED STRAIGHT INTO RAMZA STREET DROP OFF AND LOAD ALONG THE ROUTE, PROCEED STRAIGHT INTO DUNGENI STREET DROP OFF AND LOAD ALONG THE ROUTE, TURN RIGHT INTO GUMEDE STREETDROP OFF AND LOAD ALONG THE ROUTE, PROCEED STRAIGHT INTO TURTON STREET DROP OFF AND LOAD, PROCEED STRAIGHT INTO MOCKE STREET DROP OFF AND LOAD ALONG THE ROUTE, PROCEED STRAIGHT INTO MOCKE STREET DROP OFF AND LOAD ALONG THE ROUTE, PROCEED STRAIGHT INTO MOCKE STREET DROP OFF AND LOAD ALONG THE ROUTE, PROCEED STRAIGHT INTO MOCKE STREET DROP

RIGHT INTO SEYISO STREET DROP OFF AND LOAD, TURN RIGHT INTO MOLOKO STREET DROP OFF AND LOAD, TURN RIGHT INTO INAMA STREET DROP OFF AND LOAD, TURN LEFT INTO EISELEN STREET DROP OFF AND LOAD ALONG THE ROUTE, PROCEED STRAIGHT INTO DAVEYTON MAIN TAXI RANK DROP OFF AND LOAD AND RETURN BACK SAME ROUTE TO NORTHMEAD MALL TAXI RANK.

- 7.1.1.6 ETWATWA WEST TAXI RANK (Origin), BENONI TRAFFIC CIRCLE CORNER OF LIVERPOOL, BIRNMINGHAM & READING STREET (Destination) GPEMMBTA0116A2(1001JI1000XP00051289)FROM BARCELONA TAXI RANK LOAD,PROCEED STRAIGHT INTO ETWATWA WEST TAXI RANK LOAD,PROCEED STRAIGHT INTO KOPIE MOTEBANG AVENUE,TURN RIGHT INTO HOLLFONTEIN ROAD,TURN RIGHT INTO N12,OFF RAMP INTO SNAKE ROAD,TURN RIGHT INTO NEW MODDER ROAD,PROCEED STRAIGHT AND JOIN AMPHILL ROAD DROP OFF AND LOAD, TURN LEFT INTO KIMBOLTON ROAD DROP OFF AND LOAD,PROCEED STRAIGHT AND JOIN LIVERPOOL ROAD,TURN RIGHT INTO LURTON ROAD DROP OFF AND LOAD,TURN LEFT INTO BIRMINGHAM ROAD DROP OFF AND LOAD,PROCEED STRAIGHT INTO BIRMINGHAM ROAD DROP OFF AND LOAD,PROCEED STRAIGHT INTO TRAFFIC CIRCLE AT BIRMINGHAM,LIVERPOOL AND READING STREET DROP OFF AND LOAD AND RETURN BACK SAME ROUTE TO ETWATWA WEST TAXI RANK.
- 7.1.1.6 DAVEYTON MAIN TAXI RANK (Origin), MAMELODI DENNEBOOM TAXI RANK (Destination) -GPEMMBTA0136(1000P81000PM10051299)FROM DAVEYTON MAIN TAXI RANK LOAD, TURN LEFT INTO EISELEN STREET, TURN LEFT INTO TURTON STREET PROCEED STRAIGHT AND JOIN LURRIE ROAD, TURN RIGHT INTO KERK STREET, TURN LEFT INTO GELDENHUIS ROAD, TURN RIGHT INTO R25 BAPSFONTEIN ROAD, TURN LEFT INTO WAPADRAND LYNWOOD ROAD, PROCEED STRAIGHT INTO SIMON VERMOOD ROAD, TURN RIGHT INTO WATLOO ROAD TURN RIGHT INTO TSAMAYA ROAD, TURN RIGHT INTO MAMELODI DENNEBOOM TAXI RANK DROP 0FF AND LOAD AND RETURN BACK SAME TO DAVEYTON MAIN TAXI RANK.
- 7.1.1.6 LAS VEGAS TAXI RANK (ETWATWA) (Origin), ATLAS TAXI RANK (Destination) -GPEMMBTA0135(1000PE1205LI00051298)FROM LASVEGAS TAXI RANK(ETWATWA) LOAD, TURN LEFT INTO EISELEN STREET, TURN RIGHT INTO MADIKIZELA STREET, TURN RIGHT INTO HOLLFONTEIN ROAD, TURN RIGHT INTO N12, OFF RAMP AND TURN RIGHT INTO ATLAS ROAD DROP OFF AND LOAD, TURN RIGHT INTO FINCH ROAD, TURN LEFT INTO FINCH ROADAT ATLAS TAXI RANK DROP OFF AND LOAD AND RETURN BACK SAME ROUTE TO LASVEGAS TAXI RANK(ETWATWA).
- 7.1.1.6 ETWATWA WEST TAXI RANK (Origin), BENONI TRAFFIC CIRCLE CORNER OF LIVERPOOL, BIRNMINGHAM & READING STREET (Destination) GPEMMBTA0116A1(1001JI1000XP00051288)FROM BARCELONA TAXI RANK LOAD,PROCEED STRAIGHT INTO ETWATWA WEST TAXI RANK LOAD,PROCEED STRAIGHT INTO KOPIE MOTEBANG AVENUE,TURN RIGHT INTO HOLLFONTEIN ROAD,TURN RIGHT INTO N12,OFF RAMP INTO TOM JONES,TURN RIGHT INTO HARPUR STREET DROP OFF AND LOAD,TURN LEFT INTO LIVERPOOL STREET DROP OFF AND LOAD ,TURN LEFT INTO BIRMINGHAM ROAD DROP OFF AND LOAD,PROCEED STRAIGHT INTO BIRMINGHAM ROAD DROP OFF AND LOAD,PROCEED STRAIGHT INTO AND READING STREET DROP OFF AND LOAD AND RETURN BACK SAME ROUTE TO ETWATWA WEST TAXI RANK.

1) AOGPGP0125397 2) VL MOGORU 7802026061087	3) 11 LUSAKA STREET, SLOVO PARK, SPRINGS, 1559
8	SPRINGS TAXI ASSOCIATION
<ul><li>4) not available New OL</li><li>6)</li></ul>	5) 1 x 15 (Seating) Gazette Number: EKU - New App 31 (10 Sep 2018)

7.1.) Proposed List of Routes

7.1.1.) Minibus taxi-type service

7.1.1.1. SPRINGS MAIN TAXI RANK (Origin), TUGELA -FERRY TAXI RANK (Destination) -

GPEMM(STA)2206(1001OG1001YG00056428)FROM SPRINGS MAIN TAXI RANK LOAD TURN LEFT INTO FIRST STREET, TURN RIGHT INTO FIRST AVENUE, TURN LEWFT INTO ERMELO ROAD R29, TURN RIGHT INTO WIT ROAD , PROCEED STRAIGHT INTO NIGEL ROAR R51, PROCEED STRAIGHT AND JOIN R42, TURN LEFT INTO HARRYSMITH N3. OFF RAMP INTO NELSON MANDELA DRIVE. PROCEED STRAIGHT AND JOIN VOLRUST ROAD R23, PROCEED STRAIGHT INTO DAN PIENAAR STREET, TURN LEFT INTO JOUBERT STREET, TURN RIGHT INTO LANGSNEK STREET, TURN, LEFT INTO VOLKRUST TAXI RANK DROP OFF, TURN LEFT INTO ALLEN STREET, TURN RIGHT INTO KERKLAND STREET, TURN RIGHT INTO VOORTREKKER STREET, PROCEED STRAIGHT INTO NEW CASTLE ROAD N11 / R34, PROCEED STRAIGHT WITH VOORTREKKER STREET INTO NEW CASTLE TAXI RANK DROP OFF, PROCEED STRAIGHT WITH VOORTREKKER STREET, INTO KERKLAND STREET, TURN RIGHT INTO ALLEN STREET, PROCEED STRAIGHT INTO LADYSMITH ROAD N11.TURN LEFT INTO R68 DUNDEE ROAD.PROCEED STRAIGHT INTO KARREL LANDMAN STREET, PROCEED STRAIGHT INTO VICTORIA STREET, PROCEED STRAIGHT INTO DUNDEE MAIN TAXI RANK DROP OFF, TURN RIGHT INTO WILSON STREET, PROCEED STRAIGHT INTO GREYTOWN ROAD R33, PROCEED STRAIGHT INTO POMEROY STREET, TURN LEFT INTO POMEROY TAXI RANK DROP OFF, RETURN BACK TO POMEROY ROAD R33, PROCEED STRAIGHT INTO CHIEFS SKRAAL DROP OFF ALONG THE ROUTE, PROCEED STRAIGHT INTO NGIDI STORE DROP OFF, PROCEED STRAIGHT INTO TUGELA FERRY MAIN STREET, TURN LEFT INTO INKANYEZI CASH & CARRY COMPLEX.INTO TUGELA FERRY TAXI RANK DROP OFF AND LOAD AND RETURN BACK SAME ROUTE TO SPRINGS TAXI RANK.

- 7.1.1.2. SPRINGS MAIN TAXI RANK (Origin), BENONI STATION TAXI RANK (Destination) -GPEMM(STA)2207(1001OG1000P100056013)FROM SPRINGS MAIN TAXI RANK LOAD, TURN LEFT INTO FIRST STREET, TURN RIGHT INTO FIRST AVENUE, TURN LEFT INTO FOURTH AVENUE, TURN RIGHT INTO PAUL KRUGER ROAD, TURN LEFT INTO MAIN REEF ROAD R29, TURN LEFT INTO RANGE VIEW ROAD, TURN RIGHT INTO VOORTREKKEER ROAD, TURN LEFT INTO UPPER AVENUE, TURN LEFT INTO LIVERPOOL ROAD, TURN RIGHT INTO LUTON ROAD, PROCEED STRAIGHT INTO BENONI STATION TAXI RANK DROP OFF AND LOAD AND RETURN BACK SAME ROUTE TO SPRINGS MAIN TAXI RANK.
- 7.1.1.3. SPRINGS MAIN TAXI RANK (Origin), DUDUZA NALA TAXI RANK (Destination) -GPEMM(STA)2225(10010G10010600056031)FROM SPRINGS MAIN TAXI RANK LOAD, TURN RIGHT INTO FIRST STREET, TURN LEFT INTO FIFTH AVENUE, TURN RIGHT INTO THIRD STREET PROCEED THEN JOIN NIGEL ROAD PROCEED, PASS DUNNOTAR TAXI RANK, DROP OFF, TURN RIGHT TO VLAKFONTEIN ROAD DROP OFF, TURN LEFT INTO SONNERKRAAL ROAD, TURN LEFT INTO NDUDULA STREET,TURN LEFT INTO NALA STREET, TURN LEFT INTO DUDUZA NALA TAXI RANK DROP OFF AND LOAD AND RETURN BACK SAME ROUTE TO SPRINGS MAIN TAXI RANK.
- 7.1.1.4. SPRINGS MAIN TAXI RANK (Origin), DUDUZA NALA TAXI RANK (Destination) -GPEMM(STA)2225.A1(1001OG1001O600056032)FROM SPRINGS MAIN TAXI RANK LOAD, TURN RIGHT AT FIRST STREET, TURN RIGHT AT SOUTH MAIN REEF ROAD DROP OFF AND LOAD, TURN LEFT INTO PLANTATION ROAD DROP OFF AND LOAD, TURN RIGHT INTO SPRINGS WEST ROAD DROP OFF AND LOAD, TURN LEFT INTO TONKMETER ROAD DROP OFF AND LOAD, PROCEED STRAIGHT INTO SONNEKRAAL STREET DROP OFF, TURN LEFT INTO NDUDULA STREET DROP OFF, TURN LEFT INTO NALA STREET DROP OFF, TURN LEFT INTO DUDUZA NALA TAXI RANK DROP OFF AND LOAD AND RETURN BACK SAME ROUTE TO SPRINGS MAIN TAXI RANK.
- 7.1.1.5. SPRINGS MAIN TAXI RANK (Origin), KGASOANE STREET (KWA THEMA) (Destination) -GPEMM(STA)2222.A1(1001OG1001VC00056022)FROM SPRINGS MAIN TAXI RANK LOAD,TURN RIGHT AT FIRST STREET,TURN RIGHT AT MAIN REEF ROAD DROP OFF AND LOAD,PROCEED STRAIGHT AND TURN LEFT INTO PLANTATION ROAD DROP OFF AND LOAD,TURN RIGHT INTO WEST ROAD DROP OFF AND LOAD,TURN LEFT INTO THEMA ROAD DROP OFF AND LOAD,TURN RIGHT INTO JOB MASEKO DROP OFF AND LOAD, TURN LEFT INTO NKOSI STREET, DROP OFF AND LOAD,TURN RIGHT INTO SHABANGU STREET DROP OFF AND LOAD,TURN RIGHT INTO HLABANE STREET, DROP OFF AND LOAD .TURN LEFT INTO KGASOANE STREET DROP OFF AND LOA D,PROCEED STRAIGHT INTO RHOKANA STREET DROP OFF AND LOAD,TURN LEFT INTO NIGEL ROAD DROP OF AND LOAD, TURN RIGHT INTO 2ND STREET DROP OFF AND LOAD, TURN LEFT INTO 2ND AVENUE DROP OFF AND LOAD,TURN RIGHT INTO 1ST STREET DROP OFF, TURN LEFT INTO SPRINGS MAIN TAXI RANK DROP OFF AND LOAD.
- 7.1.1.6. SPRINGS MAIN TAXI RANK (Origin), REST IN PEACE SECTION (KWA THEMA) (Destination) -GPEMM(STA)2222.A2(1001OG1001VD00056023)FROM SPRINGS MAIN TAXI RANK LOAD,TURN RIGHT AT FIRST STREET,TURN RIGHT AT SOUTH MAIN REEF ROAD DROP OFF AND LOAD,TURN LEFT INTO PLANTATION ROAD DROP OFF AND LOAD,TURN RIGHT INTO SPRINGS WEST ROAD DROP OFF AND LOAD, TURN LEFT INTO VLAKFONTEIN ROAD DROP OFF AND LOAD, PROCEED STRAIGHT AND JOIN JOE MZAMANE DRIVE DROP OFF AND LOAD.TURN RIGHT INTO KGASOANE STREET DROP OFF AND LOAD,TURN LEFT INTO MOTLAPING STREET DROP OFF AND LOAD,TURN RIGHT INTO HUMA STREET DROP OFF AND LOAD,TURN LEFT INTO MARULE STREET DROP OFF AND LOAD,TURN RIGHT INTO BLOSSE STREET DROP OFF AND LOAD,TURN LEFT INTO RAMPELE STREET DROP OFF AND LOAD,TURN RIGHT INTO BLOSSE STREET DROP OFF AND LOAD,PROCEED STRAIGHT AND TURN RIGHT INTO NKOSI STREET DROP OFF AND LOAD,TURN LEFT INTO JOB MASEKO STREET DROP OFF AND LOAD,TURN RIGHT INTO THEMA ROAD DROP OFF AND LOAD,TURN RIGHT INTO SPRINGS WEST ROAD R554(WITPOORT) DROP OFF AND LOAD,PROCEED STRAIGHT AND TURN RIGHT INTO 2ND STREET DROP OFF AND LOAD,TURN LEFT INTO 2ND AVENUE DROP OFF AND LOAD,TURN RIGHT INTO 1ST STREET,TURN LEFT INTO SPRINGS MAIN TAXI RANK DROP OFF AND LOAD.
- 7.1.1.7. SPRINGS MAIN TAXI RANK (Origin), HLALA -BADUZA STREET (KWA THEMA) (Destination) -GPEMM(STA)2222.A3(1001OG1001VE00056024)FROM SPRINGS MAIN TAXI RANK LOAD, TURN RIGHT AT FIRST STREET, TURN RIGHT AT SOUTH MAIN REEF ROAD DROP OFF AND LOAD, PROCEED STRAIGHT AND TURN LEFT INTO INDUSTRY ROAD DROP OFF AND LOAD, PROCEED STRAIGHT AND TURN RIGHT INTO WEST ROAD DROP OFF AND LOAD, TURN RIGHT INTO EPSTEIN ROAD DROP OFF AND LOAD, TURN LEFT INTO MEYER DRIVE DROP OFF AND LOAD, TURN RIGHT INTO PRINCE GEORGE STREET DROP OFF AND LOAD, TURN LEFT INTO FALCRUM ROAD DROP OFF AND LOAD TURN RIGHT INTO SAN SALVADOR AVENUE. DROP OFF AND LOAD, PROCEED STRAIGHT AND TURN RIGHT INTO FALKRUM ROAD DROP OFF AND LOAD, PROCEED STRAIGHT INTO THEMA ROAD DROP OFF AND LOAD, TURN LEFT INTO HABEDI STREET DROP OFF AND LOAD, TURN RIGHT INTO MOHLALA STREET DROP OFF AND LOAD, TURN LEFT INTO BADUZA STREET, TURN LEFT INTO SAM NGEMA DRIVE DROP OFF AND LOAD, TURN RIGHT INTO MONARENG STREET DROP OFF AND LOAD, TURN RIGHT INTO SHABANGU STREET, DROP OFFN AND LOAD, TURN LEFT INTO NYAWENI STREET DROP OFF AND LOAD.TURN LEFT INTO PHOSWAYO STREET DROP OFF AND LOAD.TURN LEFT INTO RAMOTHIBE STREET DROP OFF AND LOAD TURN LEFT INTO KGASOANE STREET DROP OFF AND LOAD TURN RIGHT INTO NCWADI STREET DROP OFF AND LOAD, TURN RIGHT INTO THEMA ROAD DROP OFF AND LOAD, PROCEED STRAIGHT INTO FALCRUM STREET DROP OFF AND LOAD, TURN RIGHT INTO PRINCE

GEORGE STREET DROP OFF AND LOAD, TURN LEFT INTO MEYER DRIVE DROP OFF AND LOAD, TURN RIGHT INTO OFF ROAD DROP OF AND LOAD, TURN LEFT INTO SPRINGS WEST ROAD DROP OFF AND LOAD, TURN LEFT INTO INDUSTRIA ROAD DROP OFF AND LOAD, TURN LEFT INTO GOLD ROAD DROP OFF AND LOAD, PROCEED STRAIGHT INTO MAIN AVENUE DROP OFF AND LOAD, TURN RIGHT INTO SOUTH MAIN REEF ROAD DROP OFF AND LOAD, T URN LEFT INTO 1ST STREET DROP OFF AND LOAD, TURN LEFT INTO SPRINGS MAIN TAXI RANK.

- 7.1.1.8. SPRINGS MAIN TAXI RANK (Origin), EXTENSION 2 (KWA THEMA) (Destination) -GPEMM(STA)2222.A4(1001OG1001VF00056025)FROM SPRINGS MAIN TAXI RANK LOAD, TURN RIGHT AT FIRST STREET, TURN RIGHT AT SOUTH MAIN REEF ROAD DROP OFF AND LOAD, TURN LEFT INTO PLANTATION ROAD DROP OFF AND LOAD, TURN RIGHT INTO SPRINGS WEST ROAD DROP OFF AND LOAD, TURN LEFT INTO VLAKFONTEIN ROAD DROP OFF AND LOAD, PROCEED STRAIGHT AND JOIN JOE MZAMANE DRIVE DROP OFF AND LOAD, TURN LEFT INTO SAM NGEMA DRIVE DROP OFF AND LOAD, TURN RIGHT INTO KGASOANE STREET DROP OFF AND LOAD, TURN LEFT INTO SAM NGEMA DRIVE DROP OFF AND LOAD, TURN RIGHT INTO MARULE STREET DROP OFF AND LOAD,TURN LEFT INTO SEPTEMBER STREET DROP OFF AND LOAD, TURN LEFT INTO MASEBENI STREET DROP OFF AND LOAD,TURN RIGHT INTO KGASOANE STREET DROP OFF AND LOAD,TURN LEFT INTO TONKMETER ROAD DROP OFF AND LOAD,TURN RIGHT INTO SPRINGS WEST ROAD DROP OFF AND LOAD,TURN LEFT INTO PLANTATION ROAD DROP OFF AND LOAD,TURN RIGHT INTO SOUTH MAIN REEF ROAD,TURN LEFT INTO 1ST STREET,TURN LEFT INTO SPRINGS MAIN TAXI RANK.
- 7.1.1.9. SPRINGS MAIN TAXI RANK (Origin), EXTENSION 2 &4 (KWA THEMA) (Destination) -GPEMM(STA)2222.A5(1001OG1001VG00056026)FROM SPRINGS MAIN TAXI RANK LOAD,TURN RIGHT AT FIRST STREET,TURN RIGHT AT SOUTH MAIN REEF ROAD DROP OFF AND LOAD,TURN LEFT INTO PLANTATION ROAD DROP OFF AND LOAD,TURN RIGHT INTO SPRINGS WEST ROAD DROP OFF AND LOAD, TURN LEFT INTO TONKMETER ROAD DROP OFF AND LOAD,TURN RIGHT INTO RIETFONTEIN ROAD DROP OFF AND LOAD,TURN LEFT INTO JOE MZAMANE STREET DROP OFF AND LOAD ,TURN LEFT INTO SAM NGEMA DRIVE DROP OFF AND LOAD,TURN LEFT INTO KGASOANE STREET, DROP OFF AND LOAD ,TURN RIGHT INTO MASEBENI STREET DROP OFF AND LOAD,TURN LEFT INTO MOJELA STREET DROP OFF AND LOAD AND RETURN BACK SAME ROUTE TO SPRINGS MAIN TAXI RANK DROP OFF AND LOAD.
- 7.1.1.1 SPRINGS MAIN TAXI RANK (Origin), EXTENSION 3(KWA THEMA) (Destination) -GPEMM(STA)2222.A6(1001OG1001VH00056027)FROM SPRINGS MAIN TAXI RANK LOAD, TURN RIGHT AT FIRST STREET, TURN RIGHT AT SOUTH MAIN REEF ROAD DROP OFF AND LOAD, TURN LEFT INTO PLANTATION ROAD DROP OFF AND LOAD, TURN RIGHT INTO SPRINGS WEST ROAD DROP OFF AND LOAD, TURN LEFT INTO TONKMETER ROAD DROP OFF AND LOAD, TURN RIGHT INTO KGASOANE STREET DROP OFF AND LOAD, TURN LEFT INTO MASEBENI STREET DROP OFF AND LOAD, TURN RIGHT INTO SEPTEMBER STREET DROP OFF AND LOAD, TURN LEFT INTO MARULE STREET DROP OFF AND LOAD, TURN RIGHT INTO KGASOANE STREET DROP OFF AND LOAD, TURN LEFT INTO JOE MZAMANE STREET DROP OFF AND LOAD AND RETURN BACK SAME ROUTE TO SPRINGS MAIN TAXI RANK.
- 7.1.1.1 SPRINGS MAIN TAXI RANK (Origin), SELCOURT TAXI RANK (Destination) -GPEMM(STA)2223(1001OG1001VI00056028)FROM SPRINGS MAIN TAXI RANK LOAD, TURN RIGHT AT FIRST STREET, TURN LEFT INTO 5TH AVENUE, TURN RIGHT AT THIRD STREET PROCEED STRAIGHT AND JOIN NIGEL ROAD, DROP OFF AND LOAD, TURN LEFT INTO CHARTERLAND AVENUE, TURN RIGHT INTO SELCOURT TAXI RANK DROP OFF AND LOAD.
- 7.1.1.1 SPRINGS MAIN TAXI RANK (Origin), SELCOURT TAXI RANK (Destination) -GPEMM(STA)2223.A1(1001OG1001VI00056029)FROM SPRINGS MAIN TAXI RANK LOAD,TURN RIGHT INTO FIRST STREET,TURN LEFT INTO 5TH AVENUE,TURN RIGHT AT THIRD STREET PROCEED STRAIGHT AND JOIN NIGEL ROAD, DROP OFF AND LOAD,TURN LEFT INTO DAVIS DRIVE DROP OFF AND LOAD,TURN LEFT INTO JAN SMUTS STREET DROP OFF AND LOAD,TURN RIGHT INTO WIT ROAD DROP OFF AND LOAD, TURN LEFT INTO JANSEN ROAD DROP OFF AND LOAD,TURN RIGHT INTO HASSETT ROAD DROP OFF AND LOAD,TURN RIGHT INTO COWAN ROAD DROP OFF AND LOAD,TURN RIGHT INTO BUTLER STREET, DROP OFF AND LOAD,TURN LEFT INTO WIT STREET DROP OFF AND LOAD,TURN RIGHT INTO BUTLER STREET, DROP OFF AND LOAD,TURN LEFT INTO WIT STREET DROP OFF AND LOAD,TURN RIGHT INTO CHARTERLAND AVENUE, DROP OFF AND LOAD,TURN LEFT INTO SELCOURT TAXI RANK DROP OFF AND LOAD.
- 7.1.1.1 SPRINGS MAIN TAXI RANK (Origin), ENSTRA TEMPORARY ALLOCATED TAXI RANK NEXT TO CARLETON PAPER AT 3RD STREET (Destination) - GPEMM(STA)2224(1001OG1001VJ00056030)FROM SPRINGS MAIN TAXI RANK LOAD, TURN LEFT INTO FIRST STREET, TURN LEFT INTO 1ST AVENUE, TURN LEFT INTO 4TH AVENUE, PROCEED STRAIGHT AND TURNN RIGHT INTO 3RD STREET, PROCEED STRAIGHT AND TURN RIGHT INTO ENSTRA TEMPORARAY ALLOCATED TAXI RANK INTO AT 3RD STREET DROP OFF AND LOAD AND RETURN BACK SAME ROUTE TO SPRINGS MAIN TAXI RANK.
- 7.1.1.1 SPRINGS MAIN TAXI RANK (Origin), BENONI STATION TAXI RANK (Destination) -GPEMM(STA)2207.A1(1001OG1000P100056014)FROM SPRINGS MAIN TAXI RANK LOAD,TURN LEFT INTO FIRST STREET, TURN RIGHT INTO FIRST AVENUE, TURN LEFT INTO FOURTH AVENUE, TURN RIGHT INTO PAUL KRUGER ROAD, TURN LEFT INTO MAIN REEF ROAD R29, TURN LEFT INTO RANGE VIEW ROAD, TURN RIGHT INTO VOORTREKKER ROAD, TURN RIGHT INTO LAKESIDE MALL TAXI RANK DROP OFF, TURN LEFT INTO

VOORTREKKER STREET, PROCEED STRAIGHT INTO AMPTHILL STREET, TURN RIGHT INTO HARPUR STREET, TURN LEFT INTO LIVERPOOL STREET, TURN RIGHT INTO LUTON STREET, INTO BENONI STATION TAXI RANK DROP OFF.

RETURN ROUTE: FROM TAXI RANK TURN LEFT INTO LUTON STREET, TURNLEFT INTO LIVERPOOL STREET, TURN RIGHT INTO HARPUR STREET, TURN RIGHT INTO RANGE VIEW ROAD, TURN LEFT INTO RANGE VIEW ROAD, TURN RIGHT INTO MAIN REEF ROAD AND RETURN BACK SAME ROUTE TO SPRINGS MAIN TAXI RANK.

- 7.1.1.1 SPRINGS MAIN TAXI RANK (Origin), JOHANNESBURG PARK CITY MAIN TAXI RANK (Destination) -GPEMM(STA)2211(1001OG1001S010056015)FROM SPRINGS MAIN TAXI RANK LOAD, TURN RIGHT INTO FIRST STREET RIGHT, TURN RIGHT INTO MAIN REEF ROAD, TURN LEFT INTO PLANTATION ROAD, TURN RIGHT INTO WEST ROAD R554, TURN LEFT INTO TONK METER ROAD, TURN RIGHT INTO N17, PROCEED STRAIGHT AND OFF RAMP INTO WEMMER PAN ROAD, TURN LEFT INTO FRINNEL ROAD, TURN RIGHT INTO ROSSETTENVILLE ROAD, PROCEED STRAIGHT AND JOIN VON WILLIEGH, TURN RIGHT INTO KLEIN STREET, TURN LEFT INTO PLEIN STREET, TURN LEFT INTO PLEIN STREET, TURN RIGHT INTO KISSIK STREET, TURN RIGHT INTO DE VILLERS STREET, TURN LEFT INTO WANDERERS STREET, TURN LEFT INTO JOHANNEBURG PARK CITY TAXI RANK DROP OFF AND LOAD AND RETURN BACK SAME ROUTE TO SPRINGS MAIN TAXI RANK.
- 7.1.1.1 SPRINGS MAIN TAXI RANK (Origin), LAS VEGAS TAXI RANK (ETWATWA) (Destination) -GPEMM(STA)2215(1001OG1001K800056016)FROM SPRINGS MAIN TAXI RANK LOAD, TURN LEFT INTO FIRST STREET, TURN RIGHT TO FIRST AVENUE, TURN LEFT INTO SECOND STREET, TURN RIGHT WELGEDAGT ROAD (R555,) TURN RIGHT INTO N12 WITBANK ROAD, PROCEED STRAIGHT AND JOIN HOLLFONTEIN ROAD, TURN LEFT INTO EISELEN STREET, PROCEED STRAIGHT UNTIL LASVEGAS TEMPORARY ALLOCATED TAXI RANK DROP OFF AND LOAD AND RETURN BACK SAME ROUTE TO SPRINGS MAIN TAXI RANK.
- 7.1.1.1 SPRINGS MAIN TAXI RANK (Origin), BRAKPAN TAXI RANK (Destination) -GPEMM(STA)2216(1001OG10010700056017)FROM SPRINGS MAIN TAXI RANK LOAD, TURN RIGHT AT FIRST STREET, TURN RIGHT AT MAIN REEF ROAD DROP OFF AND LOAD, PROCEED STRAIGHT INTO TRAFFIC CIRCLE AND JOIN OLYMPIA, TURN RIGHT INTO PRICE GEORGE STREET M46, TURN LEFT INTO THOMAS STREET, TURN RIGHT INTO TWEEDY STREET, PROCEED STRAIGHT AND JOIN STATION ROAD INTO BRAKPAN STATION TAXI RANK DROP OFF AND LOAD AND RETURN BACK SAME ROUTE TO SPRINGS MAIN TAXI RANK.
- 7.1.1.1 MAJOLA TAXI RANK(KWA THEMA) (Origin), NATALSPRUIT HOSPITAL TAXI RANK IN KATLEHONG (Destination) -GPEMM(STA)2218(10000L1001L500056018)FROM MAJOLA TAXI RANK LOAD,TURN LEFT INTO MAJOLA STREET,TURN LEFT INTO THEMA ROAD,TURN LEFT INTO WEST ROAD,PROCEED STRAIGHT AND JOIN ALBERTON ROAD,TURN LEFT INTO TSWELOPELE,TURN RIGHT INTO KGOTSO PROCEED STRAIGHT AND TURN LEFT INTO NATALSPRUIT HOSPITAL TAXI RANK DROP OFF AND LOAD AND RETURN BACK SAME ROUTE TO SPRINGS MAIN TAXI RANK.
- 7.1.1.1 SPRINGS MAIN TAXI RANK (Origin), DAVEYTON MAIN TAXI RANK (Destination) -GPEMM(STA)2219(1001OG1001K000056019)FROM SPRINGS MAIN TAXI RANK LOAD, TURN LEFT INTO FIRST STREET, TURN RIGHT TO FIRST AVENUE, TURN LEFT INTO FOURTH AVENUE, TURN RIGHT INTO PAUL KRUGER ROAD, TURN RIGHT INTO HEILD STREET, TURN LEFT INTO EISELEN STREET, DROP OFF, PROCEED STRAIGHT INTO DAVEYTON TAXI RANK DROP OFF AND LOAD AND RETURN BACK SAME ROUTE TO SPRINGS MAIN TAXI RANK.
- 7.1.1.2 SPRINGS MAIN TAXI RANK (Origin), IMPUMELELO ROAD TEMPORARY ALLOCATED TAXI RANK(DEVON) (Destination) - GPEMM(STA)2221(1001OG1001VA00056020)FROM SPRINGS MAIN TAXI RANK LOAD, TURN LEFT INTO FIRST STREET, TURN RIGHT INTO FIRST AVENUE, PROCEED AND JOIN 3RD STREET, TUTRN LEFT ITNO ERMELO ROAD R29, PROCEED STRAIGHT AND PASS ENDICOTT DROP OFF AND LOAD, PROCEED STRAIGHT AND PASS DEVON DROP OFF AND LOAD AND RETURN BACK SAME ROUTE TO SPRINGS MAIN TAXI RANK.
- 7.1.1.2 SPRINGS MAIN TAXI RANK (Origin), NKOSI MAJOLA STREET (KWA THEMA) (Destination) -GPEMM(STA)2222(1001OG1001VB00056021)FROM SPRINGS MAIN TAXI RANK LOAD, TURN RIGHT AT FIRST STREET, TURN RIGHT AT MAIN REEF ROAD DROP OFF AND LOAD, PROCEED STRAIGHT AND TURN LEFT INTO PLANTATION ROAD DROP OFF AND LOAD, TURN RIGHT INTO WEST ROAD DROP OFF AND LOAD, TURN LEFT INTO THEMA ROAD DROP OFF AND LOAD, TURN LEFT INTO JOB MASEKO DROP OFF AND LOAD, TURN RIGHT INTO NKOSI STREET DROP OFF AND LOAD, TURN LEFT INTO THEMA ROAD DROP OFF AND LOAD, TURN LEFT INTO MAJOLA STREET DROP OFF AND LOAD, TURN LEFT INTO THEMA ROAD DROP OFF AND LOAD, TURN LEFT INTO MAJOLA STREET DROP OFF AND LOAD, TURN LEFT INTO KGASOANE STREET, DROP OFF AND LOAD, TURN RIGHT AT HLABANE DROP OFF AND LOAD, TURN LEFT INTO SHABANGU STREET DROP OFF AND LOAD, TURN LEFT INTO NKOSI STREET DROP OFF AND LOAD, TURN RIGHT INTO JOB MASEKO DROP OFF AND LOAD, TURN LEFT INTO THEMA ROAD DROP OFF AND LOAD, TURN RIGHT INTO JOB MASEKO DROP OFF AND LOAD, TURN LEFT INTO THEMA ROAD DROP OFF AND LOAD, TURN RIGHT INTO SPRINGS WEST ROAD DROP OFF AND LOAD, TURN LEFT INTO INDUSTRY ROAD DROP OFF AND LOAD, TURN RIGHT INTO SOUTH MAIN REEF ROAD DROP OFF AND LOAD, TURN LEFT INTO FIRST STREET DROP OFF AND LOAD, TURN LEFT INTO SPRINGS MAIN TAXI RANK DROP OFF AND LOAD.

5) 1 x 15 (Seating)

- 1) AOGPGP0125398 2) MOISEIS ALBERTO MBALATE 2 6410235254187
- 3) 7437 TSHEDZA STREET, IVORY PARK EXT 7, MIDRAND, 1685 KEMPTON PARK TAXI ASSOCIATION

Gazette Number: EKU - New App 31 (10 Sep 2018)

- 6)
- 7.1.) Proposed List of Routes
- 7.1.1.) Minibus taxi-type service
- 7.1.1.1. KEMPTON PARK HOLDING AREA TEMPORARY ALLOCATED TAXI RANK (Origin), JOHANNESBURG CORNER DE VILLIERS STREET AND CLAIM STREET TEMPORARY ALLOCATED TAXI RANK (Destination) GPEMMKPTA1404A1(1001TJ1001TS10054656)FROM KEMPTON PARK HOLDING AREA TEMPORARY ALLOCATED TAXI RANK LOAD, TURN LEFT INTO PRETORIA ROAD, PROCEED AND TURN RIGHT CENTRAL AVENUE, PROCEED AND JOIN VOORTREKKER ROAD, PROCEED AND TURN RIGHT INTO R21, PROCEED STRAIGHT AND JOIN R24, PROCEED AND JOIN N12, PROCEED AND JOIN BROADWAY ROAD DROP OFF, PROCEED AND JOIN KITCHENER AVENUE DROP OFF, PROCEED AND JOIN BEZEDUINHOUT ROAD DROP OFF, PROCEED AND JOIN COMMISSIONER STREET DROP OFF, AND TURN RIGHT INTO TROYE STREET DROP OFF, PROCEED AND JOIN TWIST STREET DROP OFF, TURN RIGHT INTO NOORD STREET DROP OFF, TURN RIGHT INTO JOHANNESBURG CORNER DE VILLIERS STREET AND CLAIM STREET TEMPORARY ALLOCATED TAXI RANK DROP OFF AND LOAD.

RETURN: FROM JOHANNESBURG CORNER DE VILLIERS STREET AND CLAIM STREET TEMPORARY ALLOCATED TAXI RANK, PROCEED AND INTO CLAIM STREET AND TURN LEFT INTO MARKET STREET, RETURN BACK THE SAME ROUTE UNTIL R24, TURN LEFT INTO BARBARA ROAD, TURN BARBARA ZONE ROAD DROP OFF AND LOAD, PROCEED AND JOIN ANDRE GREYVENSTEIN STREET DROP OFF AND LOAD, TURN LEFT INTO YORK STREET DROP OFF AND LOAD PROCEED AND JOIN PRETORIA ROAD DROP OFF AND LOAD, TURN LEFT INTO KEMPTON PARK HOLDING AREA TEMPORARY ALLOCATED TAXI RANK.

- 7.1.1.2. KEMPTON PARK HOLDING AREA TEMPORARY ALLOCATED TAXI RANK (Origin), IMPALA TEMPORARY ALLOCATED TAXI RANK (Destination) - GPEMMKPTA1405(1001TJ1001TK00054657)FROM KEMPTON PARK HOLDING AREA TEMPORARY ALLOCATED TAXI RANK LOAD, TURN LEFT INTO PRETORIA ROAD, PROCEED AND TURN RIGHT CENTRAL AVENUE, PROCEED AND JOIN VOORTREKKER ROAD, PROCEED AND TURN LEFT TO JOIN R21, PROCEED STRAIGHT AND TURN LEFT AND TURN RIGHT INTO ATLAS ROAD DROP OFF AND LOAD,TURN RIGHT AND PROCEED STRAIGHT AND TURN RIGHT INTO BONAERO DRIVE, TURN RIGHT AND MAKE A U- TURN , DROP OFF AND LOAD AT SAFAIR FACTORY TURN RIGHT AT JMB HERTZOG PROCEED STRAIGHT AND JOIN TEMPEL HOF SOUTH AND TURN RIGHT INTO ALTLAS TURN RIGHT INTO DENEL AVIATION ,TURN RIGHT INTO ATLAS ROAD ,TURN LEFT INTO FINCH ROAD DROP OFF AND LOAD ,TURN RIGHT INTO REIER ROAD DROP OFF AND LOAD, PROCEED TO JOIN MERCURY STREET, TURN RIGHT INTO ATLAS DROP OFF AND LOAD AT IMPALA TEMPORARY ALLOCATED TAXI RANK RETURN BACK TO JOIN ATLAS ROAD,TURN RIGHT AND TURN LEFT INTO GREAT NORTH PROCEED STRAIGHT AND TURN LEFT TO JOIN POMONA ROAD PROCEED AND JOIN ALBATROS TURN RIGHT CIPRESS STREET AND TURN RIGHT AT PRETORUIS STREET OR TURN RIGHT INTO GLADIATOR AND TURN LEFT TO JOIN PARK STREET OR TURN RIGHT INTO GLADIATOR AND TURN LEFT TO JOIN PARK STREET OR TURN RIGHT INTO GLADIATOR AND TURN LEFT TO JOIN PARK STREET AND LEFT TO JOIN PARK STREET OR
- 7.1.1.3. ISANDO CROWN CORK TAXI RANK (Origin), KEMPTON PARK HOLDING AREA TEMPORARY ALLOCATED TAXI RANK (Destination) - GPEMMKPTA1417(1001TM1001TJ00054658)FROM KEMPTON PARK HOLDING AREA TEMPORARY ALLOCATED TAXI RANK LOAD, TURN LEFT INTO PRETORIA ROAD, PROCEED AND TURN RIGHT CENTRAL AVENUE, PROCEED AND JOIN VOORTREKKER ROAD, PROCEED AND TURN RIGHT INTO R21, PROCEED STRAIGHT AND JOIN R24, PROCEED AND JOIN N12, PROCEED AND JOIN BROADWAY ROAD DROP OFF, PROCEED AND JOIN KITCHENER AVENUE DROP OFF, PROCEED AND JOIN BEZEDUINHOUT ROAD DROP OFF, PROCEED AND JOIN COMMISSIONER STREET DROP OFF, AND TURN RIGHT INTO TROYE STREET DROP OFF, PROCEED AND JOIN TWIST STREET DROP OFF, TURN RIGHT INTO NOORD STREET DROP OFF, TURN RIGHT INTO JOHANNESBURG CORNER DE VILLIERS STREET AND CLAIM STREET TEMPORARY ALLOCATED TAXI RANK DROP OFF AND LOAD.

RETURN: FROM JOHANNESBURG CORNER DE VILLIERS STREET AND CLAIM STREET TEMPORARY ALLOCATED TAXI RANK, PROCEED AND INTO CLAIM STREET AND TURN LEFT INTO MARKET STREET,

RETURN BACK THE SAME ROUTE UNTIL R24, TURN LEFT INTO BARBARA ROAD, TURN BARBARA ZONE ROAD DROP OFF AND LOAD, PROCEED AND JOIN ANDRE GREYVENSTEIN STREET DROP OFF AND LOAD, TURN LEFT INTO YORK STREET DROP OFF AND LOAD PROCEED AND JOIN PRETORIA ROAD DROP OFF AND LOAD, TURN LEFT INTO KEMPTON PARK HOLDING AREA TEMPORARY ALLOCATED TAXI RANK.

7.1.1.4. KEMPTON PARK HOLDING AREA TEMPORARY ALLOCATED TAXI RANK (Origin), JOHANNESBURG CORNER DE VILLIERS STREET AND CLAIM STREET TEMPORARY ALLOCATED TAXI RANK (Destination) -GPEMMKPTA1404(1001TJ1001TS10054659)FROM KEMPTON PARK HOLDING AREA TEMPORARY ALLOCATED TAXI RANK LOAD, TURN LEFT INTO PRETORIA ROAD, PROCEED AND TURN RIGHT CENTRAL ROAD, PROCEED AND JOIN VOORTREKKER ROAD, PROCEED AND TURN RIGHT INTO R21, PROCEED STRAIGHT AND JOIN R24, PROCEED AND JOIN N12, PROCEED AND JOIN BROADWAY ROAD DROP OFF, PROCEED AND JOIN KITCHENER AVENUE DROP OFF, PROCEED AND JOIN BEZEDUINHOUT ROAD DROP OFF, PROCEED AND JOIN COMMISSIONER STREET DROP OFF, AND TURN RIGHT INTO TROYE STREET DROP OFF, PROCEED AND JOIN

<sup>4)</sup> not available New OL

TWIST STREET DROP OFF, TURN RIGHT INTO NOORD STREET DROP OFF, TURN RIGHT INTO JOHANNESBURG CORNER DE VILLIERS STREET AND CLAIM STREET TEMPORARY ALLOCATED TAXI RANK DROP OFF AND LOAD.

IN RETURN: FROM JOHANNESBURG CORNER DE VILLIERS STREET AND CLAIM STREET TEMPORARY ALLOCATED TAXI RANK, PROCEED AND INTO CLAIM STREET AND TURN LEFT INTO MARKET STREET, RETURN BACK THE SAME ROUTE TO KEMPTON PARK HOLDING AREA TEMPORARY ALLOCATED TAXI RANK.

7.1.1.5. KEMPTON PARK MAIN TAXI RANK (Origin), TEMBISA HOSPITAL TAXI RANK(MAIN LINE) (Destination) -GPEMMKPTA1402A1(1001N71001SE00054660)FROM KEMPTON PARK MAIN TAXI RANK LOAD, INTO KRAAYENBRINK STREET, TURN LEFT INTO PRETORIA ROAD, PROCEED ALONG THE ROUTE DROP OFF AND LOAD, PROCEED STRAIGHT AND TURN LEFT INTO TEMBISA NEW ROAD ALONG THE ROUTE DROP OFF AND LOAD, PROCEED AND JOIN RUTH FIRST DROP OFF AND LOAD, TURN RIGHT INTO ZEPH MOTHOPENG ALONG THE ROUTE DROP OFF AND LOAD, PROCEED AND JOIN GRIFFITHS MXENGE STREET DROP OFF AND LOAD, PROCEED AND JOIN GRIFFITHS MXENGE STREET DROP OFF AND LOAD, PROCEED AND TURN RIGHT INTO FLINT MAZIBUKO STREET DROP OFF AND LOAD, PROCEED INTO TEMBISA HOSPITAL TAXI RANK AT CORNER FLINT MAZIBUKO STREET DROP OFF AND LOAD.

RETURN ROUTE : FROM TEMBISA HOSPITAL TAXI RANK AT CORNER FLINT MAZIBUKO AND SAMORA MACHEL STREET, JOIN SAMORA MACHEL, TURN RIGHT INTO REV RTJ NAMANE STREET ALONG THE ROUTE DROP OFF AND LOAD, RETURN BACK THE SAME ROUTE TO KEMPTON PARK MAIN TAXI RANK.

- 7.1.1.6. KEMPTON PARK MAIN TAXI RANK (Origin), RABIE RIDGE TAXI RANK (Destination) -GPEMMKPTA1401(1001N71001TI00054669)FROM KEMPTON PARK MAIN TAXI RANK LOAD, TURN LEFT INTO PRETORIA ROAD PROCEED AND TURN LEFT INTO C.R SWART, PROCEED STRAIGHT AND JOIN ZUURFONTEIN ROAD ALONG THE ROUTE DROP OFF AND LOAD, PROCEED STRAIGHT AND TURN LEFT INTO MODDERFONTEIN ROAD DROP OFF, PROCEED AND TURN RIGHT INTO RIETDUIKER ROAD DROP OFF, TURN LEFT KRAAI STREET DROP OFF, TURN LEFT INTO RABIE RIDGE TAXI RANK, DROP OFF AND LOAD RETURN BACK THE SAME ROUTE TO KEMPTON PARK MAIN TAXI RANK.
- 7.1.1.7. KEMPTON PARK MAIN TAXI RANK (Origin), TEMBISA HOSPITAL TAXI RANK(MAIN LINE) (Destination) -GPEMMKPTA1402(1001N71001SE00054670)FROM KEMPTON PARK MAIN TAXI RANK LOAD, TURN LEFT INTO PRETORIA ROAD PROCEED AND TURN LEFT INTO C.R. SWART, PROCEED STRAIGHT AND JOIN ZUURFONTEIN ROAD ALONG THE ROUTE DROP OFF AND LOAD, PROCEED STRAIGHT AND JOIN ANDREW MAPHETHU DRIVE DROP OFF AND LOAD. PROCEED ON ANDREW MAPHETHU ALONG THE ROUTE PASS THE FOLLOWING PLACES: MTHAMBEKA, SANGWENI, THITENG, LEKANENG, MPHO, ISIVANA, ISIZIBA, ENDULWENI ALONG THE ROUTE DROP OFF AND LOAD, PROCEED AND TURN RIGHT INTO HLAHLANDLELA STREET DROP OFF. PROCEED AND TURN RIGHT INTO SAM MOLELE STREET DROP OFF, PROCEED AND TURN RIGHT INTO BRIAN MAZIBUKO DRIVE DROP OFF, PROCEED STRAIGHT UNTIL T-JUNCTION TURN RIGHT INTO REV RTJ NAMANE DRIVE DROP OFF AND LOAD, PROCEED TURN LEFT INTO RUTH FIRST STREET DROP OFF AND LOAD. PROCEED TURN RIGHT INTO ZEPH MOTHOPENG STREET DROP OFF AND LOAD, PROCEED AND JOIN GRIFFITHS MXENGE STREET DROP OFF AND LOAD, PROCEED AND TURN RIGHT INTO FLINT MAZIBUKO STREET DROP OFF AND LOAD, PROCEED INTO TEMBISA HOSPITAL TAXI RANK AT CORNER FLINT MAZIBUKO STREET AND SAMORA MACHEL STREET DROP OFF AND LOAD. IN RETURN: FROM TEMBISA HOSPITAL TAXI RANK AT CORNER FLINT MAZIBUKO AND SAMORA MACHEL STREET. TURN RIGHT INTO REV RTJ NAMANE AND RETURN BACK THE SAME ROUTE TO KEMPTON PARK. MAIN TAXI RANK.
- 7.1.1.8. KEMPTON PARK MAIN TAXI RANK (Origin), MIDRAND MAIN TAXI RANK (Destination) -GPEMMKPTA1411(1001N71001KO10054671)FROM KEMPTON PARK MAIN TAXI RANK LOAWD TURN RIGHT INTO KRAAYENBRINK TURN LEFT INTO PRETORIA OLD TURN LEFT INTO C.R.SWART PROCEED STRAIGHT IN TO ZUURFONTEIN TURN LEFT INTO ALLANDALE ROAD TURN RIGHT INTO R101 TURN LEFT INTO SUTTIE ROAD PROCEED STRAGHT TO JOIN JAMES STREET TURN RIGHT INTO OLD PRETORIA ROAD DROP OFF AND LOAQD PROCEED STRAIGHT AND TURN RIGHT INTO SOUTH STREET AND TURN LEFT INTO MARKET STREET TO MIDRAND TAXI RANK RETURN BACK SAME ROUTE.
- 7.1.1.9. TEMBISA HOSPITAL TAXI RANK(MAIN LINE) (Origin), SPARTAN INDUSTRIAL AREA CORNER FITTER AND GREEN ROAD (Destination) - GPEMMKPTA1408(1001SE1001TL00054672)FROM TEMBISA HOSPITAL LOAD TURN RIGHT INTO SAMORA MARCHEL TURN RIGHT INTO REVEREND NAMANI (3 OPTIONS) MAINLINE, STRAGHT LINE & RABASOTHO LINE TURN LEFT AND RIGHT INTO ANDREW MAPHETHO DRIVE PROCEED AND JOIN ZUURFONTEIN ROAD TURN RIGHT INTO PLEIN STREET DROP OF AND LOAD TURN LEFT INTO LOVATO STREET TURN RIGHT INTO FOREMAN DROP OFF AND LOAD TURN LEFT INTO VUURSLAG STREET DROP OFF AND LOAD BACK INTO FOREMAN PROCEED UNTIL JOIN PLEIN ROAD DROP OFF AND LOAD TURN RIGHT INTO CHESTNUT STREET DROP OFF AND LOAD OR PROCEED TO NEWTON STREET DROP OFF AND LOAD OR TURN INTO KELVIN ROAD DROP OFF AND LOADS TO JOIN CORNER FITTER ROAD AND CHESTNUT DROP OFF AND LOAD.
- 7.1.1.1 TEMBISA HOSPITAL TAXI RANK(MAIN LINE) (Origin), ELANDSFONTEIN TEMPORARY ALLOCATED TAXI RANK

(Destination) - GPEMMKPTA1415(1001SE1001TO00054673)FROM TEMBISA HOSPITAL LOAD TURN RIGHT INTO SAMORA MARCHEL TURN RIGHT INTO REVEREND NAMANI (3 OPTIONS) MAINLINE, STRAGHT LINE & RABASOTHO LINE TURN LEFT, OR RIGHT OR STRAIGHT INTO ANDREW MAPHETHO DRIVE PROCEED AND JOIN ZUURFONTEIN ROAD TO JOIN ISANDO ROAD PROCEED STRAIGHT DROP OFF AND LOAD TURN LEFT INTO DIESEL STREET TURN RIGHT INTO HATTINGH STREET PROCEED STRAIGHT INTO PROCEED STRAIGHT INTO CORNER KRAFT AND AMBER STREET ALONG THE ROUTE DROP OFF AND LOAD AND RETURN SAME ROUTE.

- 7.1.1.1 TEMBISA HOSPITAL TAXI RANK(MAIN LINE) (Origin), CROYDON TAXI RANK (Destination) -GPEMMKPTA1418A1(1001SE1001TQ00054674)FROM TEMBISA HOSPITAL LOAD TURN RIGHT INTO SAMORA MARCHEL TURN RIGHT INTO REVEREND NAMANI (3 OPTIONS) MAINLINE, STRAGHT LINE & RABASOTHO LINE TURN LEFT,OR TURN RIGHT OR PROCEED STRAIGHT INTO ANDREW MAPHETHO DRIVE PROCEED AND JOIN ZUURFONTEIN ROAD TO JOIN ISANDO ROAD TURN RIGHT INTO SERENA STREET DROP OFF AND LOAD ALONG THE ROUTE,TURN RIGHT INTO JACOB LOOTS PROCEED STRAIGHT INTO MAJOR MILLER, MAKE A U-TURN RETURN SAME ROUTE TILL TURN RIGHT INTO ISANDO ROAD TURN RIGHT INTO BRABAZON TO JOIN CROYDON TAXI RANK DROP OFF AND LOAD AND RETURN BACK SAME ROUTE TO TEMBISA HOSPITAL TAXI RANK.
- 7.1.1.1 TEMBISA HOSPITAL TAXI RANK(MAIN LINE) (Origin), ISANDO CROWN CORK TAXI RANK (Destination) -GPEMMKPTA1409(1001SE1001TM00054675)FROM TEMBISA HOSPITAL LOAD TURN RIGHT INTO SAMORA MARCHEL TURN RIGHT INTO REVEREND NAMANI (3 OPTIONS) MAINLINE, STRAIGHT LINE & RABASOTHO LINE TURN LEFT, OR RIGHT OR STRAIGHT INTO ANDREW MAPHETHO DRIVE PROCEED AND JOIN ZUURFONTEIN ROAD TO JOIN ISANDO ROAD TURN LEFT INTO BREWERY STREET TURN RIGHT INTO MONTEER STREET DROP OFF AND LOAD TURN RIGHT INTO FONDARY ROAD DROP OFF AND LOAD TO CROWNCORK ISANDO TAXI RANK AND RETURN BACK SAME ROUTE.
- 7.1.1.1 TEMBISA HOSPITAL TAXI RANK(MAIN LINE) (Origin), CROYDON TAXI RANK (Destination) -GPEMMKPTA1418(1001SE1001TQ00054676)FROM TEMBISA HOSPITAL LOAD TURN RIGHT INTO SAMORA MARCHEL TURN RIGHT INTO REVEREND NAMANI (3 OPTIONS) MAINLINE, STRAIGHT LINE & RABASOTHO LINE TURN LEFT, OR RIGHT OR STRAIGHT INTO ANDREW MAPHETHO DRIVE PROCEED AND JOIN ZUURFONTEIN ROAD TO JOIN ISANDO ROAD TURN RIGHT INTO BRABAZON INTO CROYDON TAXI RANK DDROP OFF AND LOAD AND RETURN SAME ROUTE TO TEMBISA HOSPITAL TAXI RANK.
- 7.1.1.1 KEMPTON PARK HOLDING AREA TEMPORARY ALLOCATED TAXI RANK (Origin), GERMISTON MAIN TAXI RANK (Destination) GPEMMKPTA1407(1001TJ1001MM00054677)kempKEMPTON PARK HOLDING AREA TEMPORARY ALLOCATED TAXI RANK LOAD TURN RIGHT INTO PRETOTRIA ROAD PROCEED STRAIGHT TO JOIN YORK STREET PROCEED STRAIGHT TO JET PARK ROAD DROP OFF AND LOAD ALONG THE ROUTE TURN RIGHT INTO NORTH REEF, TURN LEFT INTO KRAFT STREET PROCEED STRAIGHT TO ACACIA STREET PROCEED STRAIGHT TO HOMESTEAD STREET TURN RIGHT INTO MAIN REEF ROAD DROP OFF AND LOAD ALONG THE ROUTE TURN LEFT INTO STANLEY STREET DROP OFF AND LOAD ALONG THE ROUTE TURN LEFT INTO STANLEY STREET DROP OFF AND LOAD ALONG THE ROUTE TURN RIGHT INTO KESWICK ROAD PROCEED STRAIGHT TO JOIN VICTORIA ROAD TURN LEFT INTO JACK STREET PROCEED STRAIGHT TO PARK, TURN RIGHT INTO RAILWAY STREET TURN LEFT INTO PLANTATION ROAD TURN RIGHT INTO THE GERMISTON MAIN TAXI RANK.
- 7.1.1.1 KEMPTON PARK MAIN TAXI RANK (Origin), PHOMOLONG TAXI RANK (Destination) -GPEMMKPTA1406(1001N71001MS00054678)KEMPTON PARK MAIN TAXI RANK LOAD TURN LEFT INTO PRETORIA ROAD PROCEED STRAIGHT AND TURN RIGHT INTO C.R. SWART DRIVE, TO JOIN ZUURFONTEIN ROAD ALONG THE ROUTE DROP OFF AND LOAD PROCEED STRAIGHT TO ANDREW MAPHETO ALONG THE ROUTE DROP OFF AND LOAD ,TURN LEFT INTO S.M. SONGO ROAD DROP OFF AND LOAD ALONG THE ROUTE , TURN LEFT INTO MADUNA DRIVE , TURN RIGHT INTO EDWARD AVENUE TURN LEFT TO PHOMOLONG TAXI RANK RETURN BACK TURN RIGHT INOT EDWARD ROAD TURN RIGHT INTO MADUNA, TURN LEFT INTO S.M.SONGO ,TURN RIGHT INTO ANDREW MAPHETHO TO KEMPTON PARK MAIN TAXI RANK.
- 7.1.1.1 KEMPTON PARK HOLDING AREA TEMPORARY ALLOCATED TAXI RANK (Origin), POMONA CORNER HIGH STREET AND THOMAS STREET TEMPORARY ALLOCATED TAXI RANK (Destination) -GPEMMKPTA1410(1001TJ1001TR00054650)FROM KEMPTON PARK HOLDING TEMPORARY ALLOCATED TAXI RANK LOAD TURN RIGHT INTO PRETORIA ROAD TURN LEFT INTO PARK STREET TURN RUGHT LANGENHOVEN STREET TURN LEFT INTO ALBATROS PROCEED STRAIGHT TO POMONA ROAD DROP OFF AND LOAD PROCEED STRAIGHT TO 3RD AVENUE PROCEED STRAIGHT TO ELM ROAD TURN RIGHT INTO GLEN GORIE STREET PROCEED TO BENONI TURN RIGHT INTO QUEENSBERY STREET DROP OFF AND LOAD, PROCEED AND TURN LEFT AT THOMAS DROP OFF AND LOAD TURN RIGHT OR LEFT INTO HIGH ROAD DROP OFF AND LOAD PROCEED ON LEFT ON HIGH ROAD TURN RIGHT INTO GREAT NORTH TURN LEFT INTO POMONA ROAD TO JOIN ALBATROS TURN RIGHT CIPRESS STREET AND TURN LEFT TO JOIN PARK STREET OR TURN RIGHT INTO GLADIATOR AND TURN LEFT TO JOIN PARK TURN RIGHT AT PRETORUIS STREET AND LEFT INTO KEMPTON PARK HOLDING AREA.
- 7.1.1.1 KEMPTON PARK HOLDING AREA TEMPORARY ALLOCATED TAXI RANK (Origin), DAVEYTON SQUARE TAXI RANK (Destination) GPEMMKPTA1416(1001TJ1001TP00054651)FROM KEMPTON PARK HOLDING AREA

TEMPORARY ALLOCATED TAXI RANK LOAD TURN RIGHT INTO PRETORIA ROAD TURN LEFT INTO PARKS ROAD (3 OPTIONS) GLADIATOR, CYPRESS AND LANGENHOVEN TURN RIGHT INTO ALBATROS PROCEED STRAIGHT INTO POMONA ROAD PROCEED TO 3RD AVENUE PROCEED STRAIGHT INTO ELM ROAD PROCEED STRAIGHT INTO BIRCH ROAD TURN LEFT INTO ZESFONTEIN ROAD TURN RIGHT INTO GELDENHUIS ROAD TURN RIGHT INTO KERK STREET TURN LEFT INTO LURIE STREET PROCEED STRAIGHT TO JOIN TURTON PROCEED STRAIGHT TO ESSELEN TURN RIGHT INTO EMBUSWENI TO JOIN DAVEYTON SQUARE TAXI RANK DROP OFF AND LOAD, AND RETURN BACK SAME ROUTE TO ISANDO/CROWN CORK TAXI RANK AT FOUNDARY ROAD.

7.1.1.1 KEMPTON PARK HOLDING AREA TEMPORARY ALLOCATED TAXI RANK (Origin), ALEXANDRA (WYNBERG) CORNER 4TH STREET AND NORTH STREET (Destination) - GPEMMKPTA1414(1001TJ1001TT10054652)FROM KEMPTON PARK HOLDING AREA TEMPORARY ALLOCATED TAXI RANK LOAD TURN RIGHT INTO PRETORIA TURN RIGHT INTO PLEIN ST6REET TURN RIGHT INTO ZUURFONTEIN ROAD LEFT INTO PARKLAND ROAD LEFT INTO MODDERFONTEIN PROCEED STRAIGHTDROP OFF AND LOAD RIGHT INTO WORDS WORTH PROCEED TO MAIN ROAD PROCEED STRAIGHT INTO CUNNING ROAD DROP OFF AND LOAD PROCEDE STRAIGHT TURN LEFT INTO WYNBERG/ LONDON ROAD PROCEED STRAIGHT TO ARKWRIGHT TURN RIGHT INTO 3RD STREET TURN L EFT DROP OFF AND LOAD AND TURN RIGHT INTO 4TH STREET PROCEED TO ALEXANDRA (WYNBERG) CORNER 4TH STREET AND NORTH STREET.

ALTERNATIVE ROUTE:

FROM CUNNING ROAD PROCEED STRAIGHT TO 13TH AVENUE DROP OFFR AND LOAD TURN LEFT INTO ROOSEVELDT DROP OFF ALONG THE ROUTE, TURN RIGHT INTO 1ST AVENUE TURN LEFT INTO 2ND STREET TURN LEFT AND TURN RIGHT INTO 4TH STREET AT THE TAXI RANK DROP OFF AND LOAD RETURN SAME ROUTE.

- 7.1.1.1 KEMPTON PARK HOLDING AREA TEMPORARY ALLOCATED TAXI RANK (Origin), BRAKPAN TAXI RANK (Destination) GPEMMKPTA1413(1001TJ10010700054653)FROM KEMPTON PARK HOLDING AREA TEMPORARY ALLOCATED TAXI RANK LOAD TURN LEFT INTO PRETORIA ROAD ,TURN RIGHT INTO CENTRAL AVENUE JOIN VOORTREKKER STREET JOIN R21 PROCEED STRAIGHT TO JOIN N2 TURN LEFT INTO N12 PROCEED STRAIGHT TURN RIGHT INTO SNAKE ROAD,TURN LEFT INTO M46 ROAD PROCEED STRAIGHT DROP OFF AND LOAD ALONG THE ROUTE TURN LEFT INTO BRAKPAN ROAD PROCEED STRAIGHT TO STATION ROAD DROP OFF AND LOAD AT BRAKPAN TAXI RANK AND RETURN BACK SAME ROUTE.
- 7.1.1.2 KEMPTON PARK HOLDING AREA TEMPORARY ALLOCATED TAXI RANK (Origin), BOKSBURG DUNSWART TAXI RANK (Destination) - GPEMMKPTA1412(1001TJ1001TN00054654)FROM KEMPTON PARK HOLDING AREA TEMPORARY ALLOCATED TAXI RANK LOAD TURN LEFT INTO PRETORIA ROAD TURN RIGHT INTO CENTRAL AVENUE TO JOIN VOORTREKKER ROAD, JOIN R21 PROCEED STRAIGHT TO JOIN RIETFONTEIN DROP OFF AND LOAD AT EAST RAND MALL PROCEED STRAIGHT AND DROP OFF ALONG THE ROAD TURN LEFT INTO CARSON STREET TO JOIN MAIN REEF ROAD INTO THE DUNSWART TAXI RANK , RETURN ON R21 TURN LEFT INTO GRIFFITHS STREET DROP OFF TURN RIGHT INTO PRETORIA ROAD DROP OFF PROCEED TO YORK STREET PROCEED STRAIGHT TO PRETORIA ROAD TURN LEFT INTO A HOLDING AREA.
- 7.1.1.2 KEMPTON PARK HOLDING AREA TEMPORARY ALLOCATED TAXI RANK (Origin), BOKSBURG DUNSWART TAXI RANK (Destination) - GPEMMKPTA1412A1(1001TJ1001TN00054655)FROM KEMPTON PARK HOLDING AREA TEMPORARY ALLOCATED TAXI RANK LOAD TURN RIGHT INTO PRETORIA ROAD TURN LEFT INTO PARK STREET, TURN RIGHT INTO GLADIATOR STREET/ CYPRESS/ LANGENHOVEN STREET TURN RIGHT INTO ALBATROS STREET DROP OFF AND LOAD ALONG THE ROUTE PROCEED STRAIGHT AND TURN AND RIGHT INTO GREAT NORTH TURN RIGHT INTO ATLAS ROAD DROP OFF AND LOAD PROCEED STRAIGHT AND TURN LEFT AND RIGHT INTO MAIN REEF ROAD INTO DUNSWART DROP OFF AND LOAD.
- 7.1.1.2 KEMPTON PARK MAIN TAXI RANK (Origin), Thohoyandou (Thohayandou) (Destination) -GPEMMKPTA1426-IV(1001N75209HL10186308)/VENDA TAXI RANK (MVUSULUDZO) DESCRIPTION: FROM KEMPTON PARK TAXI RANK JOIN PRETORIA ROAD TURN LEFT JOIN R21, TURN RIGHT INTO N1 PROCEED STRAIGHT INTO KRANSKOP TOLL GATE PROCEED STRAIGHT INTO GROBLER STREET TURN LEFT INTO MARKS STREET PROCEED STRAIGHT AND JOIN LANDROS MARE TURN RIGHT INTO N1 PASS BOTLOKWA TAXI RANK DROP OFF AND PROCEED STRAIGHT ON N1 TO MAKHADO TAXI RANK DOP OFF TURN RIGHT AND JOIN R524 TO THOHOYANDOU TURN LEFT INTO MAIN ROAD TURN RIGHT INTO THE DEPARTMENT OF LABOUR TURN LEFT INTO MVUSULUDZO TAXI RANK DROP OFF AND LOAD RETURN BACK THE SAME ROUTE TO OAKMOOR WEST TAXI
- 7.1.1.2 KEMPTON PARK MAIN TAXI RANK (Origin), Schoemansdal (Nkomazi Rural) (Destination) -GPEMMKPTA1426-INP(1001N78207AA10186168)FROM KEMPTON PARK MAIN TAXI RANK, PRETORIA ROAD TO SCHOEMANSDAL JUNCTION SHOPPING PLAZA TAXI RANK IN MPUMALANGA PROVINCE.

FROM KEMPTON PARK MAIN TAXI RANK PRETORIA ROAD, TURN RIGHT CENTRAL AVE AND JOIN R21 FREE WAY OFF RAMP INTO ATLAS ROAD, PROCEED STRAIGHT AND TURN LEFT INTO N12 WITBANK FREE WAY, PROCEED STRAIGHT INTO N4 MIDDLEBURG TOLL ROUTE PROCEED STRAIGHT AND PASS MACHADO TOLL

GATE INTO N4 ROUTE AND PASS NELSPRUIT CBD, CROSS OVER R40 INTO SAMORA MICHEL DRIVE, PROCEED INTO N4 PASS KANYAMAZANE AND MATSULA OFF RAMP INTO KHOMAZI TOLL PLAZA GATE STRAIGHT WITH N4 PASS MALELANA AIR STREET AND DROP OFF PROCEED AND TURN LEFT INTO JEPPES REEF R570, PROCEED STRAIGHT TO SCHOEMANSDAL JUNCTION SHOPPING PLAZA TAXI RANK, DROP OFF AND LOAD AS PER ARRANGEMENT AND RETURN WITH THE SAME ROUTE TO KEMPTON PARK TAXI RANK.

7.1.1.2 KEMPTON PARK MAIN TAXI RANK (Origin), Schoemansdal (Nkomazi Rural) (Destination) -GPEMMKPTA1426INP(1001N78207AA10186167)FROM KEMPTON PARK MAIN TAXI RANK, PRETORIA ROAD TO SCHOEMANSDAL JUNCTION SHOPPING PLAZA TAXI RANK IN MPUMALANGA PROVINCE.

FROM KEMPTON PARK MAIN TAXI RANK PRETORIA ROAD, TURN RIGHT CENTRAL AVE AND JOIN R21 FREE WAY OFF RAMP INTO ATLAS ROAD, PROCEED STRAIGHT AND TURN LEFT INTO N12 WITBANK FREE WAY, PROCEED STRAIGHT INTO N4 MIDDLEBURG TOLL ROUTE PROCEED STRAIGHT AND PASS MACHADO TOLL GATE INTO N4 ROUTE AND PASS NELSPRUIT CBD, CROSS OVER R40 INTO SAMORA MICHEL DRIVE, PROCEED INTO N4 PASS KANYAMAZANE AND MATSULA OFF RAMP INTO KHOMAZI TOLL PLAZA GATE STRAIGHT WITH N4 PASS MALELANA AIR STREET AND DROP OFF PROCEED AND TURN LEFT INTO JEPPES REEF R570, PROCEED STRAIGHT TO SCHOEMANSDAL JUNCTION SHOPPING PLAZA TAXI RANK, DROP OFF AND LOAD AS PER ARRANGEMENT AND RETURN WITH THE SAME ROUTE TO KEMPTON PARK TAXI RANK.

- 7.1.1.2 KEMPTON PARK HOLDING AREA TEMPORARY ALLOCATED TAXI RANK (Origin), PIETERSBURG RSA TAXI RANK (Destination) - GPEMMKPTA1424INP(1001TJ50022Y10184576)FROM KEMPTON PARK HOLDING AREA TURN RIGHT TO CENTRAL AVENUE STRAIGHT TO JOIN R21, PROCEED STRAIGHT TO MOKOPANE, PROCEED STRAIGHT TO NABOOM SPRUIT AND PROCEED STRAIGHT TO POTGIETERSRUS PROCEED STRAIGHT TO PIETERSBURG PICK N PAY TAXI RANK AND RETURN THE THE SAME ROUTE.
- 7.1.1.2 KEMPTON PARK HOLDING AREA TEMPORARY ALLOCATED TAXI RANK (Origin), Acomhoek (Bushbuckridge Rural) (Destination) - GPEMMKPTA1423INP(1001TJ8209C110184575)FROM KEMPTON PARK HOLDING AREA TURN RIGHT TO CENTRAL AVENUE STRAIGHT TO JOIN R21 TURN RIGHT ATLAS ROAD AND TURN LEFT TO JOIN N12 HIGHWAY STRAIGHT TO WITBANK AND STRAIGHT TO BELFAST AND TURN LEFT TO R33 AND TURN RIGHT TO R540 DULLSTROOM AND TURN LEFT TO MASHISHI VOORTREKKER STREET TURN RIGHT TO DECLERO STREET AND PROCEED STRAIGHT TO LYDENBURG AND PROCEED STRAIGHT TO R36 OHRIGSTAD TURN RIGHT TO R53 STRAIGHT TO ACORNHOEK TAXI RANK AND RETURN THE SAME ROUTE.
- 7.1.1.2 KEMPTON PARK HOLDING AREA TEMPORARY ALLOCATED TAXI RANK (Origin), Bushbuckridge (Bushbuckridge Rural) (Destination) - GPEMMKPTA1422INP(1001TJ820AMP10184574)FROM KEMPTON PARK HOLDING AREA TURN RIGHT TO CENTRAL AVENUE STRAIGHT TO JOIN R21 PROCEED STRAIGHT TURN RIGHT TO M87 PROCEED STRAIGHT AND TURN RIGHT TO R50 BAPSFONTEIN TURN LEFT R25 PROCEED STRAIGHT TO BRONKHORSPRUIT TURN RIGHT TO JOIN N4 HIGH WAY PROCEED STRAIGHT TO WITBANK AND PROCEED STRAIGHT TO BELFAST PROCEED STRAIGHT TO NELSPRUIT AND TURN LEFT TO R40 STRAIGHT TO HAZEYVIEW AND STRAIGHT TO BUSHBUCKRIDGE PROCEED STRAIGHT TO ACORNHOEK TAXI RANK AND RETURN THE SAME ROUTE.
- 7.1.1.2 KEMPTON PARK HOLDING AREA TEMPORARY ALLOCATED TAXI RANK (Origin), Lebowakgomo (Lepelle-Nkumpi Rural) (Destination) - GPEMMKPTA1421INP(1001TJ52097V10184573)FROM KEMPTON PARK HOLDING AREA TURN RIGHT TO CENTRAL AVENUE STRAIGHT TO JOIN R21 PROCEED STRAIGHT TURN RIGHT TO M87 PROCEED STRAIGHT AND TURN RIGHT TO R50 BAPSFONTEIN TURN LEFT R25 PROCEED STRAIGHT TURN LEFT TO R568 ENKANDUSTRIA PROCEED STRAIGHT TO KWA-MHLANGA TURN RIGHT TO JOIN MOLOTO ROAD PROCEED STRAIGHT TO MARBLE HULL TURN LEFT YO R518 PROCEED STRAIGHT TO MOLETLANE VILLAGE DISCO RANK, PROCEED STRAIGHT TURN RIGHT TO LEBOWAKGOMO AND STRAIGHT TO PODINGWANE 1&2 AND RETURN TO THE SAME ROUTE.
- 7.1.1.2 KEMPTON PARK HOLDING AREA TEMPORARY ALLOCATED TAXI RANK (Origin), Kwamhlanga NU (Kwamahlanga) (Destination) - GPEMMNKPTA1420INP(1001TJ8201D510184572)FROM KEMPTON PARK HOLDING AREA TURN RIGHT TO CENTRAL AVENUE STRAIGHT TO JOIN R21 PROCEED STRAIGHT TURN RIGHT TO JOIN N1 HIGHWAY PROCEED STRAIGHT TURN RIGHT TO ZAMBESI DRIVE AND TURN LEFT TO JOIN MOLOTO ROAD AND PROCEED STRAIGHT TO KWA-MHLANGA TAXI RANK AND RETURN THE SAME ROUTE.
- 7.1.1.3 KEMPTON PARK HOLDING AREA TEMPORARY ALLOCATED TAXI RANK (Origin), Kwamhlanga (Kwamahlanga) (Destination) GPEMMKPTA1419INP(1001TJ8201D610184571)

FROM KEMPTON PARK HOLDING AREA TURN RIGHT TO CENTRAL AVENUE

STRAIGHT TO JOIN R21 PROCEED STRAIGHT TURN RIGHT TO M87 PROCEED STRAIGHT TURN RIGHT R50 BAPSFONTEIN TURN LEFT TO R568 TURN RIGHT TO JOIN ATLAS ROAD TURN LEFT TO JOIN N25 PROCEED STRAIGHT TURN LEFT TO R568 EKANDUSTRIA PROCEED STRAIGHT TO KWA-MHLANGA TURN RIGHT TO JOIN MOLOTO ROAD PROCEED STRAIGHT TO SIYABUSWA TAXI RANK RETURN THE SAME ROUTE.

- 7.1.1.3 KEMPTON PARK HOLDING AREA TEMPORARY ALLOCATED TAXI RANK (Origin), Witbank (Witbank) (Destination) -GPEMMKPTA1410A1INP(1001TJ8203FF10184570) FROM KEMPTON PARK HOLDING AREA TURN RIGHT TO CENTRAL AVENUE STRAIGHT TO JOIN R21 TURN RIGHT TO JOIN ATLAS ROAD TURN LEFT TO JOIN N12, PROCEED AND OFFRAMP INTO R555, TURN RIGHT INTO MAIN STREET AND PROCEED STRAIGHT TO WITBANK TAXI RANK AND RETURN TO THE SAME.
- 7.1.1.3 KEMPTON PARK MAIN TAXI RANK (Origin), Moletlane Village (Lepelle-Nkumpi Rural) (Destination) -GPEMMKPTA1412A(1001N7520AKX10184123)FROM KEMPTON PARK HOLDING AREA TURN RIGHT TO CENTRAL AVENUE

STRAIGHT TO JOIN R21PROCEED STRAIGHT TURN OFF TO JOIN N1 HIGHWAY PROCEED STRAIGHT TURN RIGHT TO SETLERS ROAD TURN LEFT TO CRECY R516 TURN LEFT TO RPEDTAN R516 PROCEED STRAIGHT TO MOLETLANE VILLAGE DISCO RANK AND PROCEED

7.1.1.3 KEMPTON PARK HOLDING AREA TEMPORARY ALLOCATED TAXI RANK (Origin), Witbank (Witbank) (Destination) -GPEMMKPTA1410INP(1001TJ8203FF10178431)FROM KEMPTON PARK HOLDING AREA TURN RIGHT TO CENTRAL AVENUE TRAIGHT TO JOIN R21 AND PROCEED STRAIGHT TURN RIGHT TO JOIN M87 PROCEED STRAIGHT TO TURN RIGHT TO R50 TURN LEFT TO BAPSFONTEIN R25 PROCEED TO BRONKHORSPRUIT TURN RIGHT TO JOIN N4 HIGHWAY, PROCEED AND JOIN MAIN STREET, PROCEED STRAIGHT TO WITBANK TAXI RANK AND RETURN TO THE SAME ROUTE. B.FROM KEMPTON PARK HOLDING AREA TURN RIGHT TO CENTRAL AVENUE STRAIGHT TO JOIN R21 TURN RIGHT TO JOIN ATLAS ROAD TURN LEFT TO JOIN N12 TURN HIGH WAY PROCEED STRAIGHT TO WITBANK RIGHT TO JOIN ATLAS ROAD TURN LEFT TO JOIN N12 TURN HIGH WAY PROCEED STRAIGHT TO WITBANK RETURN TO THE SAME.

- 1) AOGPGP0125398 2) BP MASEKO 7706106176089 7
- 4) not available New OL

6)

3) 13572 MANGANESE STREET, TSAKANE EXT 9, BRAKPAN, 1550 SPRINGS TAXI ASSOCIATION
5) 1 x 15 (Seating)
Gazette Number: EKU - New App 31 (10 Sep 2018)

- 7.1.) Proposed List of Routes
- 7.1.1.) Minibus taxi-type service
- 7.1.1.1. SPRINGS MAIN TAXI RANK (Origin), ENSTRA TEMPORARY ALLOCATED TAXI RANK NEXT TO CARLETON PAPER AT 3RD STREET (Destination) - GPEMM(STA)2224(1001OG1001VJ00056030)FROM SPRINGS MAIN TAXI RANK LOAD,TURN LEFT INTO FIRST STREET,TURN LEFT INTO 1ST AVENUE,TURN LEFT INTO 4TH AVENUE,PROCEED STRAIGHT AND TURNN RIGHT INTO 3RD STREET, PROCEED STRAIGHT AND TURN RIGHT INTO ENSTRA TEMPORARAY ALLOCATED TAXI RANK INTO AT 3RD STREET DROP OFF AND LOAD AND RETURN BACK SAME ROUTE TO SPRINGS MAIN TAXI RANK.
- 7.1.1.2. SPRINGS MAIN TAXI RANK (Origin), DUDUZA NALA TAXI RANK (Destination) -GPEMM(STA)2225(1001OG10010600056031)FROM SPRINGS MAIN TAXI RANK LOAD, TURN RIGHT INTO FIRST STREET, TURN LEFT INTO FIFTH AVENUE, TURN RIGHT INTO THIRD STREET PROCEED THEN JOIN NIGEL ROAD PROCEED, PASS DUNNOTAR TAXI RANK, DROP OFF, TURN RIGHT TO VLAKFONTEIN ROAD DROP OFF, TURN LEFT INTO SONNERKRAAL ROAD, TURN LEFT INTO NDUDULA STREET,TURN LEFT INTO NALA STREET, TURN LEFT INTO DUDUZA NALA TAXI RANK DROP OFF AND LOAD AND RETURN BACK SAME ROUTE TO SPRINGS MAIN TAXI RANK.
- 7.1.1.3. SPRINGS MAIN TAXI RANK (Origin), SELCOURT TAXI RANK (Destination) -GPEMM(STA)2223(1001OG1001VI00056028)FROM SPRINGS MAIN TAXI RANK LOAD, TURN RIGHT AT FIRST STREET, TURN LEFT INTO 5TH AVENUE, TURN RIGHT AT THIRD STREET PROCEED STRAIGHT AND JOIN NIGEL ROAD, DROP OFF AND LOAD, TURN LEFT INTO CHARTERLAND AVENUE, TURN RIGHT INTO SELCOURT TAXI RANK DROP OFF AND LOAD.
- 7.1.1.4. SPRINGS MAIN TAXI RANK (Origin), SELCOURT TAXI RANK (Destination) -GPEMM(STA)2223.A1(1001OG1001VI00056029)FROM SPRINGS MAIN TAXI RANK LOAD,TURN RIGHT INTO FIRST STREET,TURN LEFT INTO 5TH AVENUE,TURN RIGHT AT THIRD STREET PROCEED STRAIGHT AND JOIN NIGEL ROAD, DROP OFF AND LOAD,TURN LEFT INTO DAVIS DRIVE DROP OFF AND LOAD,TURN LEFT INTO JAN

SMUTS STREET DROP OFF AND LOAD, TURN RIGHT INTO WIT ROAD DROP OFF AND LOAD, TURN LEFT INTO JANSEN ROAD DROP OFF AND LOAD, TURN RIGHT INTO HASSETT ROAD DROP OFF AND LOAD, TURN RIGHT INTO COWAN ROAD DROP OFF AND LOAD, TURN RIGHT INTO BUTLER STREET, DROP OFF AND LOAD, TURN LEFT INTO WIT STREET DROP OFF AND LOAD, TURN RIGHT INTO CHARTERLAND AVENUE, DROP OFF AND LOAD, TURN RIGHT INTO CHARTERLAND AVENUE, DROP OFF AND LOAD, TURN RIGHT INTO CHARTERLAND AVENUE, DROP OFF AND LOAD, TURN RIGHT INTO CHARTERLAND AVENUE, DROP OFF AND LOAD, TURN RIGHT INTO CHARTERLAND AVENUE, DROP OFF AND LOAD, TURN RIGHT INTO CHARTERLAND AVENUE, DROP OFF AND LOAD, TURN RIGHT INTO CHARTERLAND AVENUE, DROP OFF AND LOAD, TURN RIGHT INTO CHARTERLAND AVENUE, DROP OFF AND LOAD, TURN RIGHT INTO CHARTERLAND AVENUE, DROP OFF AND LOAD, TURN RIGHT INTO CHARTERLAND AVENUE, DROP OFF AND LOAD, TURN LEFT INTO SELCOURT TAXI RANK DROP OFF AND LOAD.

- 7.1.1.5. SPRINGS MAIN TAXI RANK (Origin), EXTENSION 2 (KWA THEMA) (Destination) -
  - GPEMM(STA)2222.A4(1001OG1001VF00056025)FROM SPRINGS MAIN TAXI RANK LOAD, TURN RIGHT AT FIRST STREET, TURN RIGHT AT SOUTH MAIN REEF ROAD DROP OFF AND LOAD, TURN LEFT INTO PLANTATION ROAD DROP OFF AND LOAD, TURN RIGHT INTO SPRINGS WEST ROAD DROP OFF AND LOAD, TURN LEFT INTO VLAKFONTEIN ROAD DROP OFF AND LOAD, PROCEED STRAIGHT AND JOIN JOE MZAMANE DRIVE DROP OFF AND LOAD, TURN LEFT INTO SAM NGEMA DRIVE DROP OFF AND LOAD, TURN RIGHT INTO KGASOANE STREET DROP OFF AND LOAD, TURN LEFT INTO SAM NGEMA DRIVE DROP OFF AND LOAD, TURN RIGHT INTO KGASOANE STREET STREET DROP OFF AND LOAD, TURN LEFT INTO SAM NGEMA DRIVE DROP OFF AND LOAD, TURN RIGHT INTO MARULE STREET DROP OFF AND LOAD, TURN LEFT INTO SEPTEMBER STREET DROP OFF AND LOAD, TURN LEFT INTO MASEBENI STREET DROP OFF AND LOAD, TURN RIGHT INTO KGASOANE STREET DROP OFF AND LOAD, TURN LEFT INTO LEFT INTO TONKMETER ROAD DROP OFF AND LOAD, TURN RIGHT INTO SPRINGS WEST ROAD DROP OFF AND LOAD, TURN LEFT INTO PLANTATION ROAD DROP OFF AND LOAD, TURN RIGHT INTO SOUTH MAIN REEF ROAD, TURN LEFT INTO 1ST STREET, TURN LEFT INTO SPRINGS MAIN TAXI RANK.
- 7.1.1.6. SPRINGS MAIN TAXI RANK (Origin), EXTENSION 2 &4 (KWA THEMA) (Destination) -GPEMM(STA)2222.A5(1001OG1001VG00056026)FROM SPRINGS MAIN TAXI RANK LOAD,TURN RIGHT AT FIRST STREET,TURN RIGHT AT SOUTH MAIN REEF ROAD DROP OFF AND LOAD,TURN LEFT INTO PLANTATION ROAD DROP OFF AND LOAD,TURN RIGHT INTO SPRINGS WEST ROAD DROP OFF AND LOAD, TURN LEFT INTO TONKMETER ROAD DROP OFF AND LOAD,TURN RIGHT INTO RIETFONTEIN ROAD DROP OFF AND LOAD,TURN LEFT INTO JOE MZAMANE STREET DROP OFF AND LOAD,TURN LEFT INTO SAM NGEMA DRIVE DROP OFF AND LOAD,TURN LEFT INTO KGASOANE STREET, DROP OFF AND LOAD ,TURN RIGHT INTO MASEBENI STREET DROP OFF AND LOAD,TURN LEFT INTO MOJELA STREET DROP OFF AND LOAD AND RETURN BACK SAME ROUTE TO SPRINGS MAIN TAXI RANK DROP OFF AND LOAD.
- 7.1.1.7. SPRINGS MAIN TAXI RANK (Origin), REST IN PEACE SECTION (KWA THEMA) (Destination) -GPEMM(STA)2222.A2(1001OG1001VD00056023)FROM SPRINGS MAIN TAXI RANK LOAD, TURN RIGHT AT FIRST STREET, TURN RIGHT AT SOUTH MAIN REEF ROAD DROP OFF AND LOAD, TURN LEFT INTO PLANTATION ROAD DROP OFF AND LOAD, TURN RIGHT INTO SPRINGS WEST ROAD DROP OFF AND LOAD, TURN LEFT INTO VLAKFONTEIN ROAD DROP OFF AND LOAD, PROCEED STRAIGHT AND JOIN JOE MZAMANE DRIVE DROP OFF AND LOAD. TURN RIGHT INTO KGASOANE STREET DROP OFF AND LOAD, TURN LEFT INTO MOTLAPING STREET DROP OFF AND LOAD, TURN RIGHT INTO HUMA STREET DROP OFF AND LOAD, TURN LEFT INTO MARULE STREET DROP OFF AND LOAD, TURN RIGHT INTO BLOSSE STREET DROP OFF AND LOAD, TURN LEFT INTO RAMPELE STREET DROP OFF AND LOAD, TURN RIGHT INTO BLOSSE STREET DROP OFF AND LOAD, PROCEED STRAIGHT AND TURN RIGHT INTO NKOSI STREET DROP OFF AND LOAD, TURN LEFT INTO JOB MASEKO STREET DROP OFF AND LOAD, TURN RIGHT INTO THEMA ROAD DROP OFF AND LOAD, TURN RIGHT INTO SPRINGS WEST ROAD R554(WITPOORT) DROP OFF AND LOAD, PROCEED STRAIGHT AND TURN LEFT INTO 2ND STREET DROP OFF AND LOAD, TURN LEFT INTO 2ND AVENUE DROP OFF AND LOAD, TURN RIGHT INTO 1ST STREET, TURN LEFT INTO SPRINGS MAIN TAXI RANK DROP OFF AND LOAD.
- 7.1.1.8. SPRINGS MAIN TAXI RANK (Origin), HLALA -BADUZA STREET (KWA THEMA) (Destination) -GPEMM(STA)2222.A3(1001OG1001VE00056024)FROM SPRINGS MAIN TAXI RANK LOAD, TURN RIGHT AT FIRST STREET, TURN RIGHT AT SOUTH MAIN REEF ROAD DROP OFF AND LOAD, PROCEED STRAIGHT AND TURN LEFT INTO INDUSTRY ROAD DROP OFF AND LOAD PROCEED STRAIGHT AND TURN RIGHT INTO WEST ROAD DROP OFF AND LOAD, TURN RIGHT INTO EPSTEIN ROAD DROP OFF AND LOAD, TURN LEFT INTO MEYER DRIVE DROP OFF AND LOAD, TURN RIGHT INTO PRINCE GEORGE STREET DROP OFF AND LOAD, TURN LEFT INTO FALCRUM ROAD DROP OFF AND LOAD, TURN RIGHT INTO SAN SALVADOR AVENUE. DROP OFF AND LOAD, PROCEED STRAIGHT AND TURN RIGHT INTO FALKRUM ROAD DROP OFF AND LOAD, PROCEED STRAIGHT INTO THEMA ROAD DROP OFF AND LOAD, TURN LEFT INTO HABEDI STREET DROP OFF AND LOAD, TURN RIGHT INTO MOHLALA STREET DROP OFF AND LOAD, TURN LEFT INTO BADUZA STREET, TURN LEFT INTO SAM NGEMA DRIVE DROP OFF AND LOAD TURN RIGHT INTO MONARENG STREET DROP OFF AND LOAD, TURN RIGHT INTO SHABANGU STREET, DROP OFFN AND LOAD, TURN LEFT INTO NYAWENI STREET DROP OFF AND LOAD, TURN LEFT INTO PHOSWAYO STREET DROP OFF AND LOAD, TURN LEFT INTO RAMOTHIBE STREET DROP OFF AND LOAD.TURN LEFT INTO KGASOANE STREET.DROP OFF AND LOAD.TURN RIGHT INTO NCWADI STREET DROP OFF AND LOAD, TURN RIGHT INTO THEMA ROAD DROP OFF AND LOAD, PROCEED STRAIGHT INTO FALCRUM STREET DROP OFF AND LOAD, TURN RIGHT INTO PRINCE GEORGE STREET DROP OFF AND LOAD. TURN LEFT INTO MEYER DRIVE DROP OFF AND LOAD. TURN RIGHT INTO OFF ROAD DROP OF AND LOAD, TURN LEFT INTO SPRINGS WEST ROAD DROP OFF AND LOAD, TURN LEFT INTO INDUSTRIA ROAD DROP OFF AND LOAD, TURN LEFT INTO GOLD ROAD DROP OFF AND LOAD, PROCEED STRAIGHT INTO MAIN AVENUE DROP OFF AND LOAD, TURN RIGHT INTO SOUTH MAIN REEF ROAD DROP OFF AND LOAD, T URN LEFT INTO 1ST STREET DROP OFF AND LOAD, TURN LEFT INTO SPRINGS MAIN TAXI RANK.
- 7.1.1.9. SPRINGS MAIN TAXI RANK (Origin), DUDUZA NALA TAXI RANK (Destination) -GPEMM(STA)2225.A1(1001OG1001O600056032)FROM SPRINGS MAIN TAXI RANK LOAD, TURN RIGHT AT FIRST

STREET, TURN RIGHT AT SOUTH MAIN REEF ROAD DROP OFF AND LOAD, TURN LEFT INTO PLANTATION ROAD DROP OFF AND LOAD, TURN RIGHT INTO SPRINGS WEST ROAD DROP OFF AND LOAD, TURN LEFT INTO TONKMETER ROAD DROP OFF AND LOAD, PROCEED STRAIGHT INTO SONNEKRAAL STREET DROP OFF, TURN LEFT INTO NDUDULA STREET DROP OFF, TURN LEFT INTO NALA STREET DROP OFF, TURN LEFT INTO DUDUZA NALA TAXI RANK DROP OFF AND LOAD AND RETURN BACK SAME ROUTE TO SPRINGS MAIN TAXI RANK.

- 7.1.1.1 SPRINGS MAIN TAXI RANK (Origin), TUGELA -FERRY TAXI RANK (Destination) -GPEMM(STA)2206(1001OG1001YG00056428)FROM SPRINGS MAIN TAXI RANK LOAD, TURN LEFT INTO FIRST STREET, TURN RIGHT INTO FIRST AVENUE, TURN LEWFT INTO ERMELO ROAD R29, TURN RIGHT INTO WIT ROAD , PROCEED STRAIGHT INTO NIGEL ROAR R51, PROCEED STRAIGHT AND JOIN R42, TURN LEFT INTO HARRYSMITH N3, OFF RAMP INTO NELSON MANDELA DRIVE , PROCEED STRAIGHT AND JOIN VOLRUST ROAD R23.PROCEED STRAIGHT INTO DAN PIENAAR STREET.TURN LEFT INTO JOUBERT STREET.TURN RIGHT INTO LANGSNEK STREET, TURN, LEFT INTO VOLKRUST TAXI RANK DROP OFF, TURN LEFT INTO ALLEN STREET, TURN RIGHT INTO KERKLAND STREET, TURN RIGHT INTO VOORTREKKER STREET, PROCEED STRAIGHT INTO NEW CASTLE ROAD N11./ R34, PROCEED STRAIGHT WITH VOORTREKKER STREET INTO NEW CASTLE TAXI RANK DROP OFF, PROCEED STRAIGHT WITH VOORTREKKER STREET, INTO KERKLAND STREET, TURN RIGHT INTO ALLEN STREET, PROCEED STRAIGHT INTO LADYSMITH ROAD N11,TURN LEFT INTO R68 DUNDEE ROAD, PROCEED STRAIGHT INTO KARREL LANDMAN STREET, PROCEED STRAIGHT INTO VICTORIA STREET, PROCEED STRAIGHT INTO DUNDEE MAIN TAXI RANK DROP OFF, TURN RIGHT INTO WILSON STREET, PROCEED STRAIGHT INTO GREYTOWN ROAD R33, PROCEED STRAIGHT INTO POMEROY STREET, TURN LEFT INTO POMEROY TAXI RANK DROP OFF RETURN BACK TO POMEROY ROAD R33, PROCEED STRAIGHT INTO CHIEFS SKRAAL DROP OFF ALONG THE ROUTE, PROCEED STRAIGHT INTO NGIDI STORE DROP OFF, PROCEED STRAIGHT INTO TUGELA FERRY MAIN STREET, TURN LEFT INTO INKANYEZI CASH & CARRY COMPLEX, INTO TUGELA FERRY TAXI RANK DROP OFF AND LOAD AND RETURN BACK SAME ROUTE TO SPRINGS TAXI RANK.
- 7.1.1.1 SPRINGS MAIN TAXI RANK (Origin), BENONI STATION TAXI RANK (Destination) -GPEMM(STA)2207(1001OG1000P100056013)FROM SPRINGS MAIN TAXI RANK LOAD, TURN LEFT INTO FIRST STREET, TURN RIGHT INTO FIRST AVENUE, TURN LEFT INTO FOURTH AVENUE, TURN RIGHT INTO PAUL KRUGER ROAD, TURN LEFT INTO MAIN REEF ROAD R29, TURN LEFT INTO RANGE VIEW ROAD, TURN RIGHT INTO VOORTREKKEER ROAD, TURN LEFT INTO UPPER AVENUE, TURN LEFT INTO LIVERPOOL ROAD, TURN RIGHT INTO LUTON ROAD, PROCEED STRAIGHT INTO BENONI STATION TAXI RANK DROP OFF AND LOAD AND RETURN BACK SAME ROUTE TO SPRINGS MAIN TAXI RANK.
- 7.1.1.1 SPRINGS MAIN TAXI RANK (Origin), BENONI STATION TAXI RANK (Destination) -GPEMM(STA)2207.A1(1001OG1000P100056014)FROM SPRINGS MAIN TAXI RANK LOAD, TURN LEFT INTO FIRST STREET, TURN RIGHT INTO FIRST AVENUE, TURN LEFT INTO FOURTH AVENUE, TURN RIGHT INTO PAUL KRUGER ROAD, TURN LEFT INTO MAIN REEF ROAD R29, TURN LEFT INTO RANGE VIEW ROAD, TURN RIGHT INTO VOORTREKKER ROAD, TURN RIGHT INTO LAKESIDE MALL TAXI RANK DROP OFF, TURN LEFT INTO VOORTREKKER STREET, PROCEED STRAIGHT INTO AMPTHILL STREET, TURN RIGHT INTO HARPUR STREET, TURN LEFT INTO LIVERPOOL STREET, TURN RIGHT INTO LUTON STREET, INTO BENONI STATION TAXI RANK DROP OFF. RETURN ROUTE: FROM TAXI RANK TURN LEFT INTO LUTON STREET, TURNLEFT INTO LIVERPOOL STREET,

RETURN ROUTE: FROM TAXI RANK TURN LEFT INTO LUTON STREET, TURNLEFT INTO LIVERPOOL STREET, TURN RIGHT INTO HARPUR STREET, TURN RIGHT INTO RANGE VIEW ROAD, TURN LEFT INTO RANGE VIEW ROAD, TURN RIGHT INTO MAIN REEF ROAD AND RETURN BACK SAME ROUTE TO SPRINGS MAIN TAXI RANK.

- 7.1.1.1 SPRINGS MAIN TAXI RANK (Origin), NKOSI MAJOLA STREET (KWA THEMA) (Destination) -GPEMM(STA)2222(1001OG1001VB00056021)FROM SPRINGS MAIN TAXI RANK LOAD, TURN RIGHT AT FIRST STREET, TURN RIGHT AT MAIN REEF ROAD DROP OFF AND LOAD, PROCEED STRAIGHT AND TURN LEFT INTO PLANTATION ROAD DROP OFF AND LOAD, TURN RIGHT INTO WEST ROAD DROP OFF AND LOAD, TURN LEFT INTO THEMA ROAD DROP OFF AND LOAD, TURN LEFT INTO JOB MASEKO DROP OFF AND LOAD, TURN RIGHT INTO NKOSI STREET DROP OFF AND LOAD, TURN LEFT INTO THEMA ROAD DROP OFF AND LOAD, TURN LEFT INTO MAJOLA STREET DROP OFF AND LOAD, TURN LEFT INTO THEMA ROAD DROP OFF AND LOAD, TURN LEFT INTO MAJOLA STREET DROP OFF AND LOAD, TURN LEFT INTO KGASOANE STREET, DROP OFF AND LOAD, TURN RIGHT AT HLABANE DROP OFF AND LOAD, TURN LEFT INTO SHABANGU STREET DROP OFF AND LOAD, TURN LEFT INTO NKOSI STREET DROP OFF AND LOAD, TURN RIGHT INTO JOB MASEKO DROP OFF AND LOAD, TURN LEFT INTO THEMA ROAD DROP OFF AND LOAD, TURN RIGHT INTO JOB MASEKO DROP OFF AND LOAD, TURN LEFT INTO THEMA ROAD DROP OFF AND LOAD, TURN RIGHT INTO SPRINGS WEST ROAD DROP OFF AND LOAD, TURN LEFT INTO INDUSTRY ROAD DROP OFF AND LOAD, TURN RIGHT INTO SOUTH MAIN REEF ROAD DROP OFF AND LOAD, TURN LEFT INTO FIRST STREET DROP OFF AND LOAD, TURN LEFT INTO VLAKFONTEIN ROAD, TURN LEFT INTO FIRST STREET DROP OFF AND LOAD, TURN LEFT INTO VLAKFONTEIN ROAD, DROP OFF AND LOAD, TURN RIGHT INTO SOUTH MAIN REEF ROAD DROP OFF AND LOAD, TURN LEFT INTO FIRST STREET DROP OFF AND LOAD, TURN LEFT INTO VLAKFONTEIN ROAD.
- 7.1.1.1 SPRINGS MAIN TAXI RANK (Origin), KGASOANE STREET (KWA THEMA) (Destination) -GPEMM(STA)2222.A1(1001OG1001VC00056022)FROM SPRINGS MAIN TAXI RANK LOAD, TURN RIGHT AT FIRST STREET, TURN RIGHT AT MAIN REEF ROAD DROP OFF AND LOAD, PROCEED STRAIGHT AND TURN LEFT INTO PLANTATION ROAD DROP OFF AND LOAD, TURN RIGHT INTO WEST ROAD DROP OFF AND LOAD, TURN LEFT INTO THEMA ROAD DROP OFF AND LOAD, TURN LEFT INTO JOB MASEKO DROP OFF AND LOAD, TURN LEFT INTO NKOSI STREET, DROP OFF AND LOAD, TURN RIGHT INTO SHABANGU STREET DROP OFF AND LOAD, TURN RIGHT INTO HLABANE STREET, DROP OFF AND LOAD .TURN LEFT INTO KGASOANE STREET 86

This gazette is also available free online at www.gpwonline.co.za

DROP OFF AND LOA D,PROCEED STRAIGHT INTO RHOKANA STREET DROP OFF AND LOAD,TURN LEFT INTO NIGEL ROAD DROP OF AND LOAD, PROCEED STRAIGHT INTO 2ND STREET DROP OFF AND LOAD, TURN LEFT INTO 2ND AVENUE DROP OFF AND LOAD,TURN RIGHT INTO 1ST STREET DROP OFF, TURN LEFT INTO SPRINGS MAIN TAXI RANK DROP OFF AND LOAD.

- 7.1.1.1 SPRINGS MAIN TAXI RANK (Origin), DAVEYTON MAIN TAXI RANK (Destination) -GPEMM(STA)2219(1001OG1001K000056019)FROM SPRINGS MAIN TAXI RANK LOAD, TURN LEFT INTO FIRST STREET, TURN RIGHT TO FIRST AVENUE, TURN LEFT INTO FOURTH AVENUE, TURN RIGHT INTO PAUL KRUGER ROAD, TURN RIGHT INTO HEILD STREET, TURN LEFT INTO EISELEN STREET, DROP OFF, PROCEED STRAIGHT INTO DAVEYTON TAXI RANK DROP OFF AND LOAD AND RETURN BACK SAME ROUTE TO SPRINGS MAIN TAXI RANK.
- 7.1.1.1 SPRINGS MAIN TAXI RANK (Origin), IMPUMELELO ROAD TEMPORARY ALLOCATED TAXI RANK(DEVON) (Destination) - GPEMM(STA)2221(1001OG1001VA00056020)FROM SPRINGS MAIN TAXI RANK LOAD, TURN LEFT INTO FIRST STREET, TURN RIGHT INTO FIRST AVENUE, PROCEED AND JOIN 3RD STREET, TUTRN LEFT ITNO ERMELO ROAD R29, PROCEED STRAIGHT AND PASS ENDICOTT DROP OFF AND LOAD, PROCEED STRAIGHT AND PASS DEVON DROP OFF AND LOAD AND RETURN BACK SAME ROUTE TO SPRINGS MAIN TAXI RANK.
- 7.1.1.1 SPRINGS MAIN TAXI RANK (Origin), BRAKPAN TAXI RANK (Destination) -GPEMM(STA)2216(1001OG10010700056017)FROM SPRINGS MAIN TAXI RANK LOAD, TURN RIGHT AT FIRST STREET, TURN RIGHT AT MAIN REEF ROAD DROP OFF AND LOAD, PROCEED STRAIGHT INTO TRAFFIC CIRCLE AND JOIN OLYMPIA, TURN RIGHT INTO PRICE GEORGE STREET M46, TURN LEFT INTO THOMAS STREET, TURN RIGHT INTO TWEEDY STREET, PROCEED STRAIGHT AND JOIN STATION ROAD INTO BRAKPAN STATION TAXI RANK DROP OFF AND LOAD AND RETURN BACK SAME ROUTE TO SPRINGS MAIN TAXI RANK.
- 7.1.1.1 MAJOLA TAXI RANK(KWA THEMA) (Origin), NATALSPRUIT HOSPITAL TAXI RANK IN KATLEHONG (Destination) -GPEMM(STA)2218(10000L1001L500056018)FROM MAJOLA TAXI RANK LOAD, TURN LEFT INTO MAJOLA STREET, TURN LEFT INTO THEMA ROAD, TURN LEFT INTO WEST ROAD, PROCEED STRAIGHT AND JOIN ALBERTON ROAD, TURN LEFT INTO TSWELOPELE, TURN RIGHT INTO KGOTSO PROCEED STRAIGHT AND TURN LEFT INTO NATALSPRUIT HOSPITAL TAXI RANK DROP OFF AND LOAD AND RETURN BACK SAME ROUTE TO SPRINGS MAIN TAXI RANK.
- 7.1.1.1 SPRINGS MAIN TAXI RANK (Origin), JOHANNESBURG PARK CITY MAIN TAXI RANK (Destination) -GPEMM(STA)2211(1001OG1001S010056015)FROM SPRINGS MAIN TAXI RANK LOAD, TURN RIGHT INTO FIRST STREET RIGHT, TURN RIGHT INTO MAIN REEF ROAD, TURN LEFT INTO PLANTATION ROAD, TURN RIGHT INTO WEST ROAD R554, TURN LEFT INTO TONK METER ROAD, TURN RIGHT INTO N17, PROCEED STRAIGHT AND OFF RAMP INTO WEMMER PAN ROAD, TURN LEFT INTO FRINNEL ROAD, TURN RIGHT INTO ROSSETTENVILLE ROAD, PROCEED STRAIGHT AND JOIN VON WILLIEGH, TURN RIGHT INTO KLEIN STREET, TURN LEFT INTO PLEIN STREET, TURN LEFT INTO PLEIN STREET, TURN RIGHT INTO RISSIK STREET, TURN RIGHT INTO DE VILLERS STREET, TURN LEFT INTO WANDERERS STREET, TURN LEFT INTO JOHANNEBURG PARK CITY TAXI RANK DROP OFF AND LOAD AND RETURN BACK SAME ROUTE TO SPRINGS MAIN TAXI RANK.
- 7.1.1.2 SPRINGS MAIN TAXI RANK (Origin), LAS VEGAS TAXI RANK (ETWATWA) (Destination) -GPEMM(STA)2215(1001OG1001K800056016)FROM SPRINGS MAIN TAXI RANK LOAD, TURN LEFT INTO FIRST STREET, TURN RIGHT TO FIRST AVENUE, TURN LEFT INTO SECOND STREET, TURN RIGHT WELGEDAGT ROAD (R555,) TURN RIGHT INTO N12 WITBANK ROAD, PROCEED STRAIGHT AND JOIN HOLLFONTEIN ROAD, TURN LEFT INTO EISELEN STREET, PROCEED STRAIGHT UNTIL LASVEGAS TEMPORARY ALLOCATED TAXI RANK DROP OFF AND LOAD AND RETURN BACK SAME ROUTE TO SPRINGS MAIN TAXI RANK.

1) AOGPGP0125400 2) JM MOLALA 8603225676082	<ol> <li>PO BOX 826, BENONI, EKURHULENI, 1500 Benoni</li></ol>
4	Taxi Association
<ul><li>4) not available New OL</li><li>6)</li></ul>	5) 1 x 15 (Seating) Gazette Number: EKU - New App 31 (10 Sep 2018)

7.1.) Proposed List of Routes

7.1.1.) Minibus taxi-type service

7.1.1.1. DAVEYTON MAIN TAXI RANK (Origin), DUNSWART STATION TAXI RANK (Destination) -GPEMMBTA0112(1000XP1000P800050972)FROM DAVEYTON MAIN TAXI RANK LOAD,PROCEED STRAIGHT INTO EISELEN STREET,PROCEED STRAIGHT AND JOIN HEALD STREET,PROCEED STRAIGHT INTO DAVEYTON ROAD,TURN RIGHT INTO NEW MODDER ROAD,PROCEED STRAIGHT AND JOIN AMPHILL AVENUE,PROCEED STRAIGHT AND JOIN MAIN REEF ROAD,TURN LEFT INTO COMMISSIONER STREET,TURN RIGHT INTO DUNSWART TAXI RANK DROP OFF AND LOAD AND RETURN BACK SAME ROUTE TO DAVEYTON MAIN TAXI RANK.

7.1.1.2. BENONI MARKET TAXI RANK (Origin), MAMKELI STREET TEMPORARY ALLOCATED TAXI RANK (WATTVILLE)

(Destination) - GPEMMBTA0115(1000XP1000P100050973)FROM BENONI MARKET TAXI RANK LOAD, TURN RIGHT INTO LURTON ROAD, TURN LEFT INTO BIRMINGHAM ROAD, TURN RIGHT INTO READING ROAD, PROCEED STRAIGHT AND JOIN MABUYA STREET DROP OFF AND LOAD, TURN LEFT INTO DUBE STREET DROP OFF AND LOAD, PROCEED STRAIGHT AND TURN RIGHT INTO XABA STREET DROP OFF AND LOAD, PROCEED STRAIGHT INTO MAMKELI STREET DROP OFF AND LOAD AND RETURN BACK SAME ROUTE TO BENONI MARKET TAXI RANK.

- 7.1.1.3. BARCELONA TAXI RANK (Origin), DUNSWART STATION TAXI RANK (Destination) -GPEMMBTA0111(1000P81000J100050971)FROM BARCELONA TAXI RANK LOAD, PROCEED STRAIGHT INTO ETWATWA WEST TAXI RANK LOAD,PROCEED STRAIGHT INTO KOPIE MOTEBANG AVENUE,TURN RIGHT INTO HOLLFONTEIN ROAD,TURN RIGHT INTO N12,OFF RAMP INTO ATLAS ROAD, TURN RIGHT INTO COMMISIONER STREET,PROCEED STRAIGHT INTO DUNSWARD STATION TAXI RANK DROP OFF AND LOAD AND RETURN BACK SAME ROUTE TO BARCELONA TAXI RANK.
- 7.1.1.4. DAVEYTON MAIN TAXI RANK (Origin), NORTHMEAD TAXI RANK (Destination) -GPEMMBTA0131(1205LB1000P500050976)FROM DAVEYTON TAXI RANK LOAD, PROCEED STRAIGHT INTO TURTON STREET, PROCEED STRAIGHT INTO LURRIE ROAD, TURN LEFT INTO KERK STREET, TURN LEFT INTO R51, TURN RIGHT INTO PUTFONTEIN ROAD, TURN RIGHT INTO N12, OFF RAMP INTO SNAKE ROAD, TURN RIGHT INTO PRETORIA ROAD, TURN LEFT INTO ELEVENTH STREET, TURN RIGHT INTO O'LERRYMEIL STREET, PROCEED STRAIGHT INTO STOCKROSS STREET, PROCEED STRAIGHT AND JOIN HANNEKOM STREET, PROCEED STRAIGHT INTO WEBB STREET DROP OFF AND LOAD, TURN RIGHT INTO GREAT NBORTH ROAD DROP OFF AND LOAD, TURN LEFT INTO HOSPITAL ROAD DROP OFF AND LOAD, TURN LEFT INTO NORTHMEAD TAXI RANK DROP OFF AND LOAD AND RETURN BACK SAME ROUTE TO DAVEYTON TAXI RANK.
- 7.1.1.5. ETWATWA EAST LASVEGAS TAXI RANK (Origin), BENONI TRAFFIC CIRCLE CORNER OF LIVERPOOL, BIRNMINGHAM & READING STREET (Destination) - GPEMMBTA0116(1000P81000XP00050977)FROM ETWATWA EAST LASVEGAS TAXI RANK LOAD,INTO EISELEN STREET,PROCEED STRAIGHT AND TURN RIGHT INTO MADIKIZELA STREET,TURN RIGHT INTO HOLLFONTEIN PROCEED STRAIGHT AND JOIN N12, OFF RAMP INTO SNAKE ROAD TURN RIGHT INTO NEW MODDER ROAD,PROCEED STRAIGHT AND JOIN AMPHILL ROAD DROP OFF AND LOAD, TURN LEFT INTO TOM JONES STREET DROP OFF AND LOAD,TURN RIGHT INTO HAPUR AVENUE DROP OFF AND LOAD, TURN LEFT INTO LIVERPOOL ROAD,TURN RIGHT INTO LURTON ROAD DROP OFF AND LOAD,TURN LEFT INTO BIRMINGHAM ROAD DROP OFF AND LOAD,PROCEED STRAIGHT INTO TRAFFIC CIRCLE AT BIRMINGHAM,LIVERPOOL AND READING DROP OFF AND LOAD AND RETURN BACK SAME ROUTE TO ETWATWA EAST LASVEGAS TAXI RANK.
- 7.1.1.6. DAVEYTON MAIN TAXI RANK (Origin), OAKMORE STATION TAXI RANK (Destination) -GPEMMBTA0118(1000J21000J300050980)FROM DAVEYTON MAIN TAXI RANK LOAD, TURN RIGHT INTO EISELEN STREET, PROCEED STRAIGHT INTO HEALD STREET, TURN RIGHT INTO KINGSWAY ROAD, TURN RIGHT INTO R51, TURN LEFT INTO SPRINGS ROAD, PROCEED STRAIGHT AND TURN RIGHT INTO PRETORIA ROAD, TURN LEFT INTO PUTFONTEIN ROAD, TURN RIGHT INTO R23, TURN RIGHT INTO OLD PRETORIA ROAD, TURN LEFT INTO OAKMOOR STATION TAXI RANK DROP OFF AND LOAD AND RETURN BACK SAME ROUTE TO DAVEYTON MAIN TAXI RANK.
- 7.1.1.7. BENONI STATION TAXI RANK (Origin), BARCELONA TAXI RANK (Destination) -GPEMMBTA0119(1000P11000PD00050981)FROM BENONI STATION TAXI RANK LOAD, TURN LEFT INTO LURTON ROAD, TURN LEFT INTO LIVERPOOL ROAD, TURN RIGHT INTO HAPUR AVENUE, TURN LEFT INTO BUNYAN STREET, TURN RIGHT INTO N12, OFF-RAMP AND TURN LEFT INTO PUTFONTEIN ROAD DROP OFF AND LOAD, TURN LEFT INTO R51 DROP OFF AND LOAD, PROCEED STRAIGHT INTO DURANT ROAD DROP OFF AND LOAD, PROCEED STRAIGHT INTO MORGAN TEBATABA ROAD DROP OFF AND LOAD, PROCEED STRAIGHT INTO BARCELONA TAXI RANK DROP OFF AND LOAD AND RETURN BACK SAME ROUTE TO BENONI STATION TAXI RANK,
- 7.1.1.8. BENONI STATION TAXI RANK (Origin), DAVEYTON MAIN TAXI RANK (Destination) -GPEMMBTA0113(1000XP1001FJ10050974)FROM BENONI STATION TAXI RANK LOAD, TURN LEFT INTO LIVERPOOL ROAD, TURN RIGHT INTO HARPER AVENUE, TURN RIGHT INTO VOORTREKKER STREET, TURN LEFT INTO SNAKE ROAD, TURN RIGHT INTO MAIN REEF ROAD, TURN LEFT INTO DAVEYTON ROAD, PROCEED STRAIGHT AND JOIN HEALD STREET, PROCEED STRAIGHT INTO PHASWANE STREET DROP OFF AND LOAD, PROCEED STRAIGHT INTO NGOMANE STREET DROP OFF AND LOAD, PROCEED STRAIGHT INTO DUNGENI STREET DROP OFF AND LOAD, PROCEED STRAIGHT INTO MOCKE STREET DROP OFF AND LOAD, PROCEED STRAIGHT INTO AMZA STREET DROP OFF AND LOAD, PROCEED STRAIGHT INTO SEHOKO STREET DROP OFF AND LOAD, PROCEED STRAIGHT INTO MOCKE STREET DROP OFF AND LOAD, PROCEED STRAIGHT INTO RAMZA STREET DROP OFF AND LOAD, PROCEED STRAIGHT INTO ITHONGA STREET DROP OFF AND LOAD, PROCEED STRAIGHT INTO ISIGALO STREET DROP OFF AND LOAD, PROCEED STRAIGHT INTO GUMEDE STREET DROP OFF AND LOAD, PROCEED STRAIGHT INTO TURTON STREET DROP OFF AND LOAD, PROCEED STRAIGHT INTO MOLOKO STREET DROP OFF AND LOAD,PROCEED STRAIGHT INTO EISELEN STREET DROP OFF AND LOAD,TURN LEFT INTO SEYISO STREET,TURN RIGHT INTO MOLOKO STREET, TURN RIGHT INTO INAMA STREET,TURN LEFT INTO EISELEN STREET,PROCEED STRAIGHT INTO DAVEYTON MAIN TAXI RANK DROP OFF AND LOAD AND RETURN BACK SAME ROUTE TO BENONI STATION TAXI RANK.

- 7.1.1.9. BENONI STATION TAXI RANK (Origin), PRETORIA BOSMAN STATION TAXI RANK (Destination) -GPEMMBTA0114(1000P71000L810050975)FROM BENONI STATION TAXI RANK LOAD,PROCEED STRAIGHT INTO LURTON ROAD, TURN LEFT INTO LIVERPOOL STREET,TURN RIGHT INTO HARPUR AVENUE,TURN LEFT INTO BUNYAN STREET,PROCEED STRAIGHT AND JOIN GREAT NORTH ROAD,TURN RIGHT INTO HIGH ROAD,PROCEED STRAIGHT AND JOIN R25 (OLIFANTS ROAD) TURN RIGHT INTO FREEWAY R21,PROCEED STRAIGHT INTO MANDELA DRIVE ,TURN LEFT INTO BOSMAN STREET, PROCEED STRAIGHT INTO BOSMAN STATION TAXI RANK DROP OFF AND LOAD AND RETURN BACK SAME ROUTE TO BENONI TAXI RANK.
- 7.1.1.1 LAKESIDE TAXI RANK (Lake Side Mall) (Origin), DUNGENI (Daveyton) (Destination) -GPEMMBTA0102(1000P21383T900050992)FROM LAKESIDE MALL TAXI RANK LOAD, TURN LEFT INTO VOORTREKKER STREET, TURN LEFT INTO KEMPSTON STREET, TURN RIGHT INTO WILLSTEAD STREET, TURN LEFT INTO PRINCESS STREET, PROCEED STRAIGHT AND JOIN NEW MODDE ROAD, TURN LEFT INTO DAVEYTON ROAD, PROCEED STRAIGHT INTO HEALD STREET DROP OFF AND LOAD , PROCEED STRAIGHT INTO MATHEWSON STREET DROP OFF AND LOAD, PROCEED STRAIGHT INTO BRITS STREET DROP OFF AND LOAD, U-TURN AT MATHEWSON STREET, TURN LEFT INTO SEHOKO STREET DROP OFF AND LOAD, PROCEED STRAIGHT INTO THONGA STREET DROP OFF AND LOAD, TURN LEFT INTO DUNGENI STREET DROP OFF AND LOAD, U-TURN AT DUNGENI STREET, INTO EISELEN STREET DROP OFF AND LOAD AND RETURN BACK SAME ROUTE TO LAKESIDE TAXI RANK.
- 7.1.1.1 LAS VEGAS TAXI RANK (ETWATWA) (Origin), SPRINGS STATION MAIN TAXI RANK (Destination) -GPEMMBTA0132(1000BX1000P500050993)FROM LASVEGAS TAXI RANK (ETWATWA) LOAD,TURN LEFT INTO EISELEN STREET,TURN RIGHT INTO R555, PROCEED STRAIGHT INTO PANSY STREET,PROCEED STRAIGHT INTO MAIN WELGEDACHT DROP OFF AND LOAD,TURN LEFT INTO R29 SPRINGS ROAD DROP OFF AND LOAD,TURN RIGHT INTO SECOND STREET DROP OFF AND LOAD,PROCEED STRAIGHT INTO SPRINGS STATION TAXI RANK DROP OFF AND LOAD AND RETURN BACK SAME ROUTE TO LASVEGAS TAXI RANK(ETWATWA).
- 7.1.1.1 BARCELONA TAXI RANK (Origin), RYNFIELD TEMPORARY ALLOCATED TAXI RANK (Destination) -GPEMMBTA0133(1000PD1203E900050994)FROM BARCELONA TAXI RANK LOAD, PROCEED STRAIGHT INTO MORGAN MTEBATEBA ROAD, PROCEED STRAIGHT INTO DURANT ROAD, PROCEED STRAIGHT INTO SPRINGS ROAD DROP OFF AND LOAD, TURN LEFT INTO PRETORIA ROAD DROP OFF AND LOAD, PROCEED STRAIGHT INTO HASSIE PARK IN RYNFIELD DROP OFF AND LOAD AND RETURN BACK SAME ROUTE TO BARCELONA TAXI RANK.
- 7.1.1.1 DAVEYTON CENTRAL TAXI RANK (Origin), ATLASVILLE TAXI RANK (Destination) -GPEMMBTA0134(1000P81000P700050995)FROM DAVEYTON CENTRAL TAXI RANK LOAD, PROCEED STRAIGHT INTO TURTON STREET, PROCEED STRAIGHT AND JOIN LURRIE ROAD, TURN LEFT INTO KERK STREET, TURN LEFT INTO R51 PAUL KRUGER ROAD, DROP OFF AND LOAD, TURN RIGHT INTO BEDFONTEIN ROAD DROP OFF AND LOAD, TURN RIGHT INTO N12, OFF RAMP AND TURN RIGHT INTO ATLAS ROAD DROP OFF AND LOAD ALONG THE ROUTE, TURN RIGHT INTO FINCH ROAD, TURN LEFT INTO ATLAS TAXI RANK DROP OFF AND LOAD AND RETURN BACK SAME ROUTE TO DAVEYTON CENTRAL TAXI RANK.
- 7.1.1.1 LAKESIDE TAXI RANK (Lake Side Mall) (Origin), SEYISO & EISELEN STREET TEMPORARY ALLOCATED TAXI RANK (DAVEYTON) (Destination) - GPEMMBTA0103(1384361A2UYM00050996)FROM TEMPORARY ALLOCATED TAXI RANK NEXT TO LAKESIDE MALL IN BENONI LOAD, TURN LEFT INTO VOORTREKKER STREET, TURN LEFT INTO KEMPSTON STREET, TURN RIGHT INTO WILLSTEAD STREET, TURN LEFT INTO PRINCESS STREET, PROCEED STRAIGHT AND JOIN NEW MODDER ROAD, TURN LEFT INTO DAVEYTON ROAD, PROCEED STRAIGHT INTO HEALD STREET DROP OFF AND LOAD, PROCEED STRAIGHT INTO MATHEWSON STREET DROP OFF AND LOAD, PROCEED STRAIGHT INTO PHASWANA STREET DROP OFF AND LOAD, PROCEED STREET INTO NGOMANE STREET DROP OFF AND LOAD, PROCEED STRAIGHT INTO MPISANE STREET DROP OFF AND LOAD, PROCEED STRAIGHT INTO TRAFFIC CIRCLE DROP OFF AND LOAD, PROCEED STRAIGHT INTO EISELEN STREEET DROP OFF AND LOAD, PROCEED STRAIGHT INTO DAVEYTON MALL TAXI RANK DROP OFF AND LOAD, PROCEED STRAIGHT INTO EISELEN AND DUNGENI STREET DROP OFF AND LOAD, PROCEED STRAIGHT INTO WESLEY, PROCEED STRAIGHT INTO GUMEDE STREET, PROCEED STRAIGHT INTO THITHA THEATRE DROP OFF AND LOAD, PROCEED STRAIGHT INTO TUTON STREET DROP OFF AND LOAD, PROCEED STRAIGHT INTO CATHOLIC CHURCH DROP OFF AND LOAD, PROCEED STRAIGHT INTO GUMBI STREET DROP OFF AND LOAD, PROCEEED STRAIGHT INTO KWA KHUMALO SHOP DROP OFF AND LOAD, PROCEED STRAIGHT INTO POLONY PASSAGE DROP OFF AND LOAD , PROCEED STRAIGHT INTO NKABINDE STREET DROP OFF AND LOAD, PROCEED STRAIGHT INTO BHEKUZULU AND EISELEN STREET DROP OFF AND LOAD, PROCEED STRAIGHT INTO INAMA STREET DROP OFF AND LOAD, PROCEED STRAIGHT INTO SEVISO AND EISELEN TEMPORARY ALLOCATED TAXI RANK DROP- OFF AND LOAD AND RETURN BACK SAME ROUTE TO LAKESIDE TAXI RANK.
- 7.1.1.1 BENONI STATION TAXI RANK (Origin), OAKMOOR A (OAKMOOR STATION) (Destination) -GPEMMBTA0121(1000P11000J000050997)FROM BENONI STATION TAXI RANK LOAD,TURN LEFT INTO LURTON ROAD,TURN LEFT INTO LIVERPOOL ROAD, TURN RIGHT INTO HARPUR AVENUE,TURN LEFT INTO BUNYAN STREET, PROCEED STRAIGHT INTO GREAT NORTH ROAD,TURN RIGHT INTO HIGH ROAD,PROCEED STRAIGHT INTO R23,TURN RIGHT INTO WORTHS STREET,TURN LEFT INTO OAKMORE STATION TAXI RANK DROP OFF AND LOAD AND RETURN BACK SAME ROUTE TO BENONI STATION TAXI RANK.

- 7.1.1.1 DUNSWART STATION TAXI RANK (Origin), ATLAS TAXI RANK (Destination) -GPEMMBTA0123(1000P81000J400050998)FROM DUNSWART STATION TAXI RANK LOAD, TURN LEFT INTO COMMISIONER STREET, TURN RIGHT INTO MAIN REEF ROAD, TURN LEFT INTO EDWARD STREET DROP OFF AND LOAD, TURN RIGHT INTO SUNNYSIDE STREET DROP OFF AND LOAD, TURN RIGHT INTO LAKEFIELD ROAD DROP OFF AND LOAD, PROCEED STRAIGHT INTO MAIN REEF ROAD DROP OFF AND LOAD , TURN LEFT INTO FUELED STREET DROP OFF AND LOAD, PROCEED STRAIGHT INTO MAIN REEF ROAD DROP OFF AND LOAD , TURN LEFT INTO FUELED STREET DROP OFF AND LOAD, PROCEED STRAIGHT INTO MERCURY STREET DROP OFF AND LOAD, PROCEED STRAIGHT INTO ATLAS TAXI RANK DROP OFF AND LOAD AND RETURN BACK SAME ROUTE TO DUNSWART STATION TAXI RANK.
- 7.1.1.1 LAS VEGAS TAXI RANK (ETWATWA) (Origin), SPRINGS STATION MAIN TAXI RANK (Destination) -GPEMMBTA0124(1000PE1000OS00051000)FROM LASVEGAS TAXI RANK (ETHWATHWA) LOAD, TURN LEFT INTO EISELEN STREET, TURN RIGHT INTO R555, PROCEED STRAIGHT INTO PANSY STREET, PROCEED STRAIGHT INTO MAIN WELGEDACHT DROP OFF AND LOAD, TURN LEFT INTO R29 SPRINGS ROAD DROP OFF AND LOAD, TURN RIGHT INTO SECOND STREET DROP OFF AND LOAD, PROCEED STRAIGHT INTO SPRINGS STATION TAXI RANK DROP OFF AND LOAD AND RETURN BACK SAME ROUTE TO LASVEGAS TAXI RANK(ETHWATHWA).
- 7.1.1.1 DAVEYTON CENTRAL TAXI RANK (Origin), ATLASVILLE TAXI RANK (Destination) -GPEMMBTA0125(1000P81205LI00051002)FROM DAVEYTON CENTRAL TAXI RANK LOAD, PROCEED STRAIGHT INTO TURTON STREET, PROCEED STRAIGHT AND JOIN LURRIE ROAD, TURN LEFT INTO KERK STREET, TURN LEFT INTO R51 PAUL KRUGER ROAD, DROP OFF AND LOAD, TURN RIGHT INTO BEDFONTEIN ROAD DROP OFF AND LOAD, TURN RIGHT INTO N12, OFF RAMP AND TURN RIGHT INTO ATLAS ROAD DROP OFF AND LOAD ALONG THE ROUTE, TURN RIGHT INTO FINCH ROAD, TURN LEFT INTO ATLAS TAXI RANK DROP OFF AND LOAD AND RETURN BACK SAME ROUTE TO DAVEYTON CENTRAL TAXI RANK.
- 7.1.1.1 LAS VEGAS TAXI RANK (ETWATWA) (Origin), ATLASVILLE TAXI RANK (Destination) -GPEMMBTA0126(1000PE1205LI00051004)FROM LASVEGAS TAXI RANK(ETWATWA) LOAD, TURN LEFT INTO EISELEN STREET, TURN RIGHT INTO MADIKIZELA STREET, TURN RIGHT INTO HOLLFONTEIN ROAD, TURN RIGHT INTO N12, OFF RAMP AND TURN RIGHT INTO ATLAS ROAD DROP OFF AND LOAD, TURN RIGHT INTO FINCH ROAD, TURN LEFT INTO FINCH ROAD DROP OFF AND LOAD AND RETURN BACK SAME ROUTE TO ETWATWA TAXI RANK (ETWATWA).
- 7.1.1.2 BENONI STATION TAXI RANK (Origin), BARCELONA TAXI RANK (Destination) -GPEMMBTA0127(1000P81000PM10051005)FROM BENONI STATION TAXI RANK LOAD, TURN LEFT INTO LURTON ROAD, TURN LEFT INTO LIVERPOOL ROAD, TURN RIGHT INTO HAPUR AVENUE, TURN LEFT INTO BUNYAN STREET, TURN RIGHT INTO N12, OFF-RAMP AND TURN LEFT INTO PUTFONTEIN ROAD DROP OFF AND LOAD, TURN LEFT INTO R51 DROP OFF AND LOAD, PROCEED STRAIGHT INTO DURANT ROAD DROP OFF AND LOAD, PROCEED STRAIGHT INTO MORGAN TEBATABA ROAD DROP OFF AND LOAD, PROCEED STRAIGHT INTO BARCELONA TAXI RANK DROP OFF AND LOAD AND RETURN BACK SAME ROUTE TO BENONI STATION TAXI RANK,
- 7.1.1.2 BENONI STATION TAXI RANK (Origin), KEMPTON PARK STATION TAXI RANK (Destination) -GPEMMBTA0128(1000J41000P800051006)FROM BENONI STATION TAXI RANK LOAD,TURN LEFT INTO LURTON ROAD,TURN LEFT INTO LIVERPOOL ROAD,TURN RIGHT INTO HAPUR AVENUE,TURN LEFT INTO BUNYAN STREET ,PROCEED STRAIGHT INTO GREAT NORTH ROAD, POMONA M32,TURN LEFT INTO ALBERTROSS ROAD,TURN RIGHT INTO LANGHOVEN STREET,TURN LEFT INTO CENTRAL AVENUE, TURN LEFT INTO PRETORIA ROAD,TURN RIGHT INTO KEPMTON PARK STATION TAXI RANK DROP OFF AND LOAD AND RETURN BACK SAME ROUTE TO BENONI STATION TAXI RANK.
- 7.1.1.2 BENONI STATION TAXI RANK (Origin), OAKMORE STATION TAXI RANK (Destination) -GPEMMBTA0129(1000P81000OS00051007)FROM BENONI STATION TAXI RANK LOAD, TURN LEFT INTO LURTON ROAD, TURN LEFT INTO LIVERPOOL ROAD, TURN RIGHT INTO HARPUR AVENUE, TURN LEFT INTO BUNYAN STREET, PROCEED STRAIGHT INTO GREAT NORTH ROAD, TURN RIGHT INTO HIGH ROAD, PROCEED STRAIGHT INTO R23, TURN RIGHT INTO WORTHS STREET, TURN LEFT INTO OAKMORE STATION TAXI RANK DROP OFF AND LOAD AND RETURN BACK SAME ROUTE TO BENONI STATION TAXI RANK.
- 7.1.1.2 DAVEYTON MAIN TAXI RANK (Origin), APEX-INDUSTRIES TAXI RANK (Destination) -GPEMMBTA0130(1000J11000P500051009)FROM DAVEYTON TAXI RANK LOAD, TURN RIGHT INTO EISELEN STREET, PROCEED STRAIGHT INTO HEALD STREET, PROCEED STRAIGHT INTO DAVEYTON ROAD, TURN LEFT INTO MAIN REEF ROAD, TURN RIGHT INTO APEX ROAD DROP OFF AND LOAD, TURN LEFT INTO DE TROIT ROAD, TURN RIGHT INTO APEX STREET, IN APEX INDUSTRIES DROP OFF AND LOAD AND RETURN BACK SAME ROUTE TO DAVEYTON TAXI RANK.
- 7.1.1.2 LAKESIDE TAXI RANK (Lake Side Mall) (Origin), SEYISO & EISELEN STREET TEMPORARY ALLOCATED TAXI RANK (DAVEYTON) (Destination) - GPEMMBTA0103A1(1000P21000P800051265)FROM TEMPORARY ALLOCATED TAXI RANK NEXT TO LAKESIDE MALL IN BENONI LOAD,TURN LEFT INTO VOORTREKKER STREET,TURN LEFT INTO KEMPSTON STREET,TURN RIGHT INTO WILLSTEAD STREET,TURN LEFT INTO PRINCESS STREET,PROCEED STRAIGHT AND JOIN NEW MODDER ROAD,TURN LEFT INTO DAVEYTON ROAD,PROCEED

STRAIGHT INTO HEALD STREET DROP OFF AND LOAD ,PROCEED STRAIGHT INTO MATHEWSON STREET DROP OFF AND LOAD,PROCEED STRAIGHT INTO BRITS STREET DROP OFF AND LOAD,U-TURN AT MATHEWSON STREET,TURN LEFT INTO SEHOKO STREET DROP OFF AND LOAD,PROCEED STRAIGHT INTO THONGA STREET DROP OFF AND LOAD, TURN LEFT INTO DUNGENI STREET DROP OFF AND LOAD,U-TURN AT DUNGENI STREET, INTO EISELEN STREET TEMPORARY ALLOCATED TAXI RANK DROP OFF AND LOAD AND RETURN BACK SAME ROUTE TO LAKESIDE TAXI RANK.

- 7.1.1.2 LAKESIDE TAXI RANK (Lake Side Mall) (Origin), SEYISO & EISELEN STREET TEMPORARY ALLOCATED TAXI RANK (DAVEYTON) (Destination) - GPEMMBTA0103A2(1000P21000P800051268)FROM TEMPORARY ALLOCATED TAXI RANK NEXT TO LAKESIDE MALL IN BENONI LOAD, TURN LEFT INTO VOORTREKKER STREET, TURN LEFT INTO KEMPSTON STREET, TURN RIGHT INTO WILLSTEAD STREET, TURN LEFT INTO PRINCESS STREET, PROCEED STRAIGHT AND JOIN NEW MODDER ROAD, TURN LEFT INTO DAVEYTON ROAD, PROCEED STRAIGHT INTO HEALD STREET DROP OFF AND LOAD, PROCEED STRAIGHT INTO MATHEWSON STREET DROP OFF AND LOAD, TURN LEFT INTO PHASWANA STREET DROP OFF AND LOAD, PROCEED STRAIGHT AND TURN RIGHT INTO SEHOKO STREET DROP OFF AND LOAD, PROCEED STRAIGHT AND TURN RIGHT INTO SEHOKO STREET DROP OFF AND LOAD, PROCEED STRAIGHT AND TURN RIGHT INTO GUMEDE STREET DROP OFF AND LOAD, TURN LEFT INTO THONGA STREET, DROP OFF AND LOAD , PROCEED STRAIGHT INTO RHAMZA STREET DROP OFF AND LOAD, PROCEED STRAIGHT AND TURN RIGHT INTO GUMEDE STREET DROP- OFF AND LOAD, TURN LEFT INTO MOCKE STREET DROP OFF AND LOAD , TURN LEFT INTO EISELEN STREET DROP- OFF AND LOAD, PROCEED STRAIGHT AND TURN RIGHT INTO EISELEN STREET DROP-OFF AND LOAD, PROCEED STRAIGHT INTO EISELEN STREET TEMPORARY ALLOCATED TAXI RANK DROP OFF AND LOAD AND RETURN BACK SAME ROUTE TO LAKESIDE MALL TAXI RANK(BENONI).
- 7.1.1.2 LAKESIDE TAXI RANK (Lake Side Mall) (Origin), SEYISO & EISELEN STREET TEMPORARY ALLOCATED TAXI RANK (DAVEYTON) (Destination) - GPEMMBTA0103A3(1000P21000P800051269)FROM TEMPORARY ALLOCATED TAXI RANK NEXT TO LAKESIDE MALL IN BENONI LOAD,TURN LEFT INTO VOORTREKKER STREET,TURN LEFT INTO KEMPSTON STREET,TURN RIGHT INTO WILLSTEAD STREET,TURN LEFT INTO PRINCESS STREET,PROCEED STRAIGHT AND JOIN NEW MODDER ROAD,TURN LEFT INTO DAVEYTON ROAD,PROCEED STRAIGHT INTO HEALD STREET DROP OFF AND LOAD,TURN LEFT INTO NGOMANI STREET DROP OFF AND LOAD,TUN RIGHT INTO SIGALO STREET DROP OFF AND LOAD,TURN RIGHT INTI GIJA STREET DROP-OFF AND LOAD,PROCEED STRAIGHT INTO HLAKWANE STREET DROP OFF AND LOAD,PROCEED STRAIGHT INTO EISELEN DROP OFF AND LOAD,PROCEED STRAIGHT INTO HLAKWANE STREET DROP OFF AND LOAD,PROCEED STRAIGHT INTO EISELEN DROP OFF AND LOAD,PROCEED STRAIGHT INTO SEYISO AND EISELEN STREET TEMPORARY ALLCATED TAXI RANK DROP OFF AND LOAD AND RETURN BACK SAME ROUTE TO LAKESIDE MALL TAXI RANK(BENONI).
- 7.1.1.2 LAKESIDE TAXI RANK (Lake Side Mall) (Origin), SEYISO & EISELEN STREET TEMPORARY ALLOCATED TAXI RANK (DAVEYTON) (Destination) - GPEMMBTA0103A4(1000P21000P800051271)FROM TEMPORARY ALLOCATED TAXI RANK NEXT TO LAKESIDE MALL LOAD, TURN LEFT INTO VOORTREKKER STREET, TURN LEFT INTO KEMPSTON STREET, TURN RIGHT INTO WILLSTEAD STREET, TURN LEFT INTO PRINCESS STREET, PROCEED STRAIGHT AND JOIN NEW MODDE ROAD, TURN LEFT INTO DAVEYTON ROAD, PROCEED STRAIGHT INTO HEALD STREET DROP OFF AND LOAD, PROCEED STRAIGHT AND JOIN EISELEN STREET, TURN LEFT INTO MOCKE STREET DROP OFF AND LOAD, PROCEED STRAIGHT AND TURN LEFT INTO EISELEN STREET, PROCEED STRAIGHT INTO SEYISO AND EISELEN TEMPORARY ALLOCATED TAXI RANK DROP OFF AND LOAD, AND RETURN BACK SAME ROUTE TO LAKESIDE TAXI RANK.
- 7.1.1.2 LAKESIDE TAXI RANK (Lake Side Mall) (Origin), SEYISO & EISELEN STREET TEMPORARY ALLOCATED TAXI RANK (DAVEYTON) (Destination) - GPEMMBTA0103A5(1000P21000P800051272)FROM TEMPORARY ALLOCATED TAXI RANK NEXT TO LAKESIDE MALL IN BENONI LOAD,TURN RIGHT INTO VOORTREKKER STREET,PROCEED STRAIGHT AND JOIN 7TH STREET,TURN RIGHT INTO 5TH STREET,TURN LEFT INTO 2ND STREET DROP OFF AND LOAD,TURN RIGHT INTO ELEVENTH STREET DROP OFF AND LOAD,TURN LEFT INTO PRETORIA ROAD DROP OFF AND LOAD,TURN RIGHT INTO SPRINGS ROAD R51 DROP OFF AND LOAD,TURN RIGHT INTO CONCOURT STREET/SENTRAST STREET DROP OFF AND LOAD,TURN LEFT INTO TOTIUS STREET DROP OFF AND LOAD,TURN RIGHT AND JOIN SPRINGS ROAD DROP OFFAND LOAD,TURN RIGHT INTO KINGSWAY ROAD DROP OFF AND LOAD,TURN LEFT INTO HEALD STREET, DROP OFF AND LOAD AND PROCEED STRAIGHT INTO VARIOUS ALTERNATIVES,DROP OFF AND LOAD AND RETURN BACK TO LAKESIDE TAXI RANK.
- 7.1.1.2 SEYISO & EISELEN STREET TEMPORARY ALLOCATED TAXI RANK (DAVEYTON) (Origin), BENONI TRAFFIC CIRCLE CORNER OF LIVERPOOL, BIRNMINGHAM & READING STREET (Destination) GPEMMBTA0104(1000P81000XP00051273)FROM SEYISO & EISELEN TEMPORARY ALLOCATED TAXI RANK LOAD, TURN RIGHT INTO MOCKE STREET, TURN RIGHT5 INTO EISELEN STREET, PROCEED STRAIGHT INTO HEALD STREET, PROCEED STRAIGHT INTO DAVEYTON ROAD, TURN RIGHT INTO NEW MODDER ROAD, TURN RIGHT INTO AMPHILL AVENUE DROP OFF AND LOAD ALONG THE ROUTE, PROCEED STRAIGHT INTO KIMBOLTON ROAD DROP OFF ANHD LOAD ALONG THE ROUTE, PROCEED STRAIGHT INTO LUTON ROAD DROP OFF AND LOAD ALONG THE ROUTE, PROCEED STRAIGHT INTO LIVERPOOL ROAD, TURN RIGHT INTO LUTON ROAD DROP OFF AND LOAD ALONG THE ROUTE, PROCEED STRAIGHT AND TURN LEFT INTO BIRMINGHAM ROAD DROP OFF AND LOAD ALONG THE ROUTE, PROCEED STRAIGHT INTO TURN LEFT INTO BIRMINGHAM ROAD DROP OFF AND LOAD ALONG THE ROUTE OR STRAIGHT INTO TRAFRIC CIRCLE CORNER OF LIVERPOOL, BIRMINGHSAM AND READING STREET DROP OFF AND LOAD AND RETRUN BACK SAME ROUTE TO SEYISO & EISELEN TEMPORARY ALLOCATED TAXI RANK. ORIGIN & DESTINATION VISA VERSA???????
- 7.1.1.3 ETWATWA EAST LASVEGAS TAXI RANK (Origin), HOSPITAL ROAD TAXI RANK (FARAMEYER) (Destination) -GPEMMBTA0105(1001JI1000KP00051274)FROM ETWATWA EAST LASVEGAS TAXI RANK LOAD, PROCEED STRAIGHT EISELEN STREET, TURN RIGHT INTO MADIKIZELA STREET , PROCEED STRAIGHT AND TURN RIGHT

INTO HOLLFONTEIN ROAD, TURN RIGHT INTO N12, OFF RAMP INTO TOM JONES, TURN RIGHT INTO GREAT NORTH ROAD, TURN LEFT INTO MAIN STREET, TURN RIGHT INTO BAYLEY STREET, PROCEED STRAIGHT INTO SOUTH STREET, PROCEED STRAIGHT INTO KEI ROAD, TURN LEFT INTO HOSPITAL ROAD TAXI RANK DROP OFF AND LOAD AND RETURN BACK SAME ROUTE TO THWATHWA EAST LASVEGAS TAXI RANK.

- 7.1.1.3 BARCELONA TAXI RANK & ETWATWA WEST TAXI RANK (Origin), HOSPITAL ROAD TAXI RANK (FARAMEYER) (Destination) - GPEMMBTA0105A1(1000PD1000KP00051275)FROM BARCELONA TAXI RANK LOAD,PROCEED STRAIGHT INTO ETWATWA WEST TAXI RANK LOAD,PROCEED STRAIGHT INTO KOPIE MOTEBANG AVENUE,TURN RIGHT INTO HOLLFONTEIN ROAD,TURN RIGHT INTO N12,OFF RAMP INTO TOM JONES,TURN RIGHT INTO GREAT NORTH ROAD,TURN LEFT INTO MAIN STREET,TURN RIGHT INTO BAYLEY STREET,PROCEED STRAIGHT INTO SOUTHY STREET,PROCEED STRAIGHT INTO KEI ROAD,TURN LEFT INTO HOSPITAL ROAD TAXI RANK DROP OFF AND LOAD AND RETURN BACK SAME ROUTE TO THWATHWA EAST LASVEGAS TAXI RANK.
- 7.1.1.3 ETWATWA EAST LASVEGAS TAXI RANK (Origin), HOSPITAL ROAD TAXI RANK (NORTHMEAD) (Destination) -GPEMMBTA0106(1001JI1000KP00051276)FROM ETWATWA EAST LASVEGAS TAXI RANK LOAD,PROCEED STRAIGHT INTO EISELEN STREET, TURN RIGHT INTO MADIKIZELA STREET,TURN RIGHT INTO HOLLFONTEIN ROAD TURN RIGHT INTO N12,OFF RAMP INTO SNAKE ROAD,TURN RIGHT INTO PRETORIA ROAD,TURN LEFT INTO 11TH STREET,TURN RIGHT INTO O'LLERYMEIL STREET DROP- OFF AND LOAD,PROCEED STRAIGHT INTO STOCKROS STREET,DROP OFF AND LOAD,PROCEED STRAIGHT INTO HANNEKOM STREET DROP OFF AND LOAD ALONG THE ROUTE,PROCEED STRAIGHT INTO OAKS STREET DROP OFF AND LOAD ALONG THE ROUTE,PROCEED STRAIGHT INTO GREAT NORTH ROAD DROP OFF ALONG THE ROUTE,PROCEED STRAIGHT INTO HOSPITAL ROAD DROP OFF,PROCEED STRAIGHT INTO WEBB STREET DROP OFF,PROCEED STRAIGHT INTO HOSPITAL ROAD TAXI RANK DROP OFF AND LOAD AND RETURN BACK SAME ROUTE TO ETWATWA EAST LASVEGAS TAXI RANK.
- 7.1.1.3 ETWATWA WEST TAXI RANK (Origin), HOSPITAL ROAD TAXI RANK (NORTHMEAD) (Destination) -GPEMMBTA0106A1(1001JI1000KP00051277)FROM BARCELONA TAXI RANK LOAD,PROCEED STRAIGHT INTO ETWATWA WEST TAXI RANK LOAD,PROCEED STRAIGHT INTO KOPIE MOTEBANG AVENUE,TURN RIGHT INTO HOLLFONTEIN ROAD,TURN RIGHT INTO N12,OFF RAMP INTO SNAKE ROAD,TURN RIGHT INTO PRETORIA ROAD,TURN LEFT INTO 11TH STREET,TURN RIGHT INTO O'LLERYMEIL STREET DROP- OFF AND LOAD,PROCEED STRAIGHT INTO STOCKROS STREET,DROP OFF AND LOAD,PROCEED STRAIGHT INTO HANNEKOM STREET DROP OFF AND LOAD ALONG THE ROUTE,PROCEED STRAIGHT INTO OAKS STREET DROP OFF AND LOAD ALONG THE ROUTE,PROCEED STRAIGHT INTO OAKS STREET ALONG THE ROUTE,PROCEED STRAIGHT INTO HOSPITAL ROAD DROP OFF,PROCEED STRAIGHT INTO WEBB STREET DROP OFF,PROCEED STRAIGHT INTO HOSPITAL ROAD TAXI RANK DROP OFF AND LOAD AND RETURN BACK SAME ROUTE TO ETWATWA WEST TAXI RANK.
- 7.1.1.3 ETWATWA EAST LASVEGAS TAXI RANK (Origin), DUNSWART STATION TAXI RANK (Destination) -GPEMMBTA0107(1001JI1000J200051278)FROM ETWATWA EAST LASVEGAS TAXI RANK LOAD,PROCEED STRAIGHT INTO EISELEN STREET,TURN RIGHT INTO MADIKIZELA STREET ,PROCEED STRAIGHT AND TURN RIGHT INTO HOLLFONTEIN ROAD,TURN RIGHT INTO N12,OFF RAMP INTO ATLAS ROAD,TURN RIGHT INTO COMMISIONER STREET,PROCEED STRAIGHT INTO DUNSWARD STATION TAXI RANK DROP OFF AND LOAD AND RETURN BACK SAME ROUTE TO THWATHWA EAST LASVEGAS TAXI RANK.
- 7.1.1.3 ETWATWA WEST TAXI RANK (Origin), DUNSWART STATION TAXI RANK (Destination) -GPEMMBTA0107A1(1001JI1000J300051279)FROM BARCELONA TAXI RANK LOAD,PROCEED STRAIGHT INTO TWATWA WEST TAXI RANK LOAD,PROCEED STRAIGHT INTO KOPIE MOTEBANG AVENUE,TURN RIGHT INTO HOLLFONTEIN ROAD,TURN RIGHT INTO N12,OFF RAMP INTO ATLAS ROAD, TURN RIGHT INTO COMMISIONER STREET,PROCEED STRAIGHT INTO DUNSWARD STATION TAXI RANK DROP OFF AND LOAD AND RETURN BACK SAME ROUTE TO TWATWA WEST TAXI RANK.
- 7.1.1.3 DAVEYTON CENTRAL TAXI RANK (Origin), FARAMEYER HOSPITAL ROAD TAXI RANK (Destination) -GPEMMBTA0108(1000P81000KP00051280)FROM DAVEYTON CENTRAL TAXI RANK LOAD, PROCEED STRAIGHT INTO TURTON STREET, PROCEED STRAIGHT AND JOIN LURRIE ROAD, TURN LEFT INTO KERK STREET, PROCEED STRAIGHT INTO KINGSWAY ROAD, TURN RIGHT INTO PUTFONTEIN, PROCEED STRAIGHT INTO N12, TURN LEFT INTO TOM JONES STREET, TURN RIGHT INTO GREAT NORTH ROAD, TURN LEFT INTO MAIN ROAD, TURN RIGHT INTO BAILEY ROAD, PROCEED STRAIGHT AND JOIN MERCURY STREET, TURN RIGHT INTO SOUTHY STREET, PROCEED STRAIGHT INTO KEI STREET, PROCEED STRAIGHT INTO HOSPITAL ROAD TURN LEFT INTO HOSPITAL TAXI RANK DROP OFF AND LOAD AND RETURN BACK SAME ROUTE TO DAVEYTON CENTRAL TAXI RANK.
- 7.1.1.3 LAKESIDE TAXI RANK (Lake Side Mall) (Origin), NORTHMEAD TAXI RANK (Destination) -GPEMMBTA0109(1000P21000J400051281)FROM BENONI LAKESIDE TAXI RANK LOAD, PROCEED STRAIGHT INTO KEMPSTON STREET,TURN RIGHT INTO VOORTREKKER STREET, PROCEED STRAIGHT AND JOIN SEVENTH STREET,TURN RIGHT INTO WEBB STREET,PROCEED STRAIGHT AND JOIN HANNEKOM STREET,TURN LEFT INTO OAK STREET,PROCEED STRAIGHT AND JOIN BENONI ROAD,TURN RIGHT INTO QUEENSBERRY STREET DROP OFF AND LOAD,TURN LEFT AND TURN RIGHT INTO HIGH ROAD ,PROCEED STRAIGHT INTO GREAT NORTH ROAD DROP OFF AND LOAD,TURN RIGHT INTO BAILEY STREET DROP OFF AND LOAD,PROCEED STRAIGHT INTO STOCKROSS STREET,PROCEED STRAIGHT INTO SOUTHY STREET

DROP OFF AND LOAD, PROCEED STRAIGHT INTO MAIN ROAD, PROCEED STRAIGHT INTO NORTHMEAD TAXI RANK DROP OFF AND LOAD AND RETURN BACK SAME ROUTE BACK TO BENONI LAKESIDE TAXI RANK.

- 7.1.1.3 LAKESIDE TAXI RANK (Lake Side Mall) (Origin), FOURWAY STOP BP GARAGE TEMPORARY ALLOCATED TAXI RANK (BAPSFONTEIN) (Destination) - GPEMMBTA0110(1000P21000P800051282)FROM BENONI LAKESIDE TAXI RANK LOAD, TURN RIGHT INTO VOORTREKKER STREET, PROCEED AND JOIN SEVENTH STREET, TURN RIGHT INTO FIFTH STREET, TURN LEFT INTO PRETORIA ROAD, PROCEED STRAIGHT INTO BAPSFONTEIN FOURWAY STOP BP GARAGE TEMPORARY ALLOCATED TAXI RANK DROP OFF AND LOAD AND RETURN BACK SAME ROUTE TO BENONI LAKESIDE TAXI RANK.
- 7.1.1.3 ETWATWA WEST TAXI RANK (Origin), BENONI TRAFFIC CIRCLE CORNER OF LIVERPOOL, BIRNMINGHAM & READING STREET (Destination) GPEMMBTA0116A1(1001JI1000XP00051288)FROM BARCELONA TAXI RANK LOAD,PROCEED STRAIGHT INTO ETWATWA WEST TAXI RANK LOAD,PROCEED STRAIGHT INTO KOPIE MOTEBANG AVENUE,TURN RIGHT INTO HOLLFONTEIN ROAD,TURN RIGHT INTO N12,OFF RAMP INTO TOM JONES,TURN RIGHT INTO HARPUR STREET DROP OFF AND LOAD,TURN LEFT INTO LIVERPOOL STREET DROP OFF AND LOAD ,TURN LEFT INTO BIRMINGHAM ROAD DROP OFF AND LOAD,PROCEED STRAIGHT INTO BIRMINGHAM ROAD DROP OFF AND LOAD,PROCEED STRAIGHT INTO TRAFFIC CIRCLE AT BIRMINGHAM,LIVERPOOL AND READING STREET DROP OFF AND LOAD AND RETURN BACK SAME ROUTE TO ETWATWA WEST TAXI RANK.
- 7.1.1.4 ETWATWA WEST TAXI RANK (Origin), BENONI TRAFFIC CIRCLE CORNER OF LIVERPOOL, BIRNMINGHAM & READING STREET (Destination) GPEMMBTA0116A2(1001JI1000XP00051289)FROM BARCELONA TAXI RANK LOAD,PROCEED STRAIGHT INTO ETWATWA WEST TAXI RANK LOAD,PROCEED STRAIGHT INTO KOPIE MOTEBANG AVENUE,TURN RIGHT INTO HOLLFONTEIN ROAD,TURN RIGHT INTO N12,OFF RAMP INTO SNAKE ROAD,TURN RIGHT INTO NEW MODDER ROAD,PROCEED STRAIGHT AND JOIN AMPHILL ROAD DROP OFF AND LOAD, TURN LEFT INTO KIMBOLTON ROAD DROP OFF AND LOAD,PROCEED STRAIGHT AND JOIN LIVERPOOL ROAD,TURN RIGHT INTO LURTON ROAD DROP OFF AND LOAD,TURN LEFT INTO BIRMINGHAM ROAD DROP OFF AND LOAD,PROCEED STRAIGHT INTO BIRMINGHAM ROAD DROP OFF AND LOAD,PROCEED STRAIGHT INTO TRAFFIC CIRCLE AT BIRMINGHAM,LIVERPOOL AND READING STREET DROP OFF AND LOAD AND RETURN BACK SAME ROUTE TO ETWATWA WEST TAXI RANK.
- 7.1.1.4 LAS VEGAS TAXI RANK (ETWATWA) (Origin), ATLAS TAXI RANK (Destination) -GPEMMBTA0135(1000PE1205LI00051298)FROM LASVEGAS TAXI RANK(ETWATWA) LOAD, TURN LEFT INTO EISELEN STREET, TURN RIGHT INTO MADIKIZELA STREET, TURN RIGHT INTO HOLLFONTEIN ROAD, TURN RIGHT INTO N12, OFF RAMP AND TURN RIGHT INTO ATLAS ROAD DROP OFF AND LOAD, TURN RIGHT INTO FINCH ROAD, TURN LEFT INTO FINCH ROADAT ATLAS TAXI RANK DROP OFF AND LOAD AND RETURN BACK SAME ROUTE TO LASVEGAS TAXI RANK(ETWATWA).
- 7.1.1.4 DAVEYTON MAIN TAXI RANK (Origin), MAMELODI DENNEBOOM TAXI RANK (Destination) -GPEMMBTA0136(1000P81000PM10051299)FROM DAVEYTON MAIN TAXI RANK LOAD,TURN LEFT INTO EISELEN STREET,TURN LEFT INTO TURTON STREET PROCEED STRAIGHT AND JOIN LURRIE ROAD,TURN RIGHT INTO KERK STREET,TURN LEFT INTO GELDENHUIS ROAD,TURN RIGHT INTO R25 BAPSFONTEIN ROAD,TURN LEFT INTO WAPADRAND LYNWOOD ROAD,PROCEED STRAIGHT INTO SIMON VERMOOD ROAD,TURN RIGHT INTO WATLOO ROAD TURN RIGHT INTO TSAMAYA ROAD,TURN RIGHT INTO MAMELODI DENNEBOOM TAXI RANK DROP 0FF AND LOAD AND RETURN BACK SAME TO DAVEYTON MAIN TAXI RANK.
- 7.1.1.4 NORTHMEAD MALL TAXI RANK (Origin), DAVEYTON MAIN TAXI RANK (Destination) -GPEMMBTA0139(1000J41000P800051300)FROM NORTHMEAD MALL TAXI RANK LOAD. PROCEED STRAIGHT INTO SECOND STREET, TURN LEFT INTO FIFTH STREET, TURN RIGHT INTO SNAKE ROAD, TURN LEFT INTO N12, OFF-RAMP AND TURN LEFT INTO R51 PAUL KRUGER ROAD, TURN RIGHT INTO KINGSWAY ROAD, TURN LEFT INTO HEALD ROAD DROP OFF AND LOAD, TURN LEFT INTO PASWANE STREET DROP OFF AND LOAD, TURN LEFT INTO NGOMANE STREET DROP OFF AND LOAD, TURN RIGHT INTO SEHOKO STREET DROP OFF AND LOAD, PROCEED STRAIGHT INTO SIGALO STREET DROP OFF AND LOAD ALONG THE ROUTE, PROCEED STRAIGHT INTO TONGA STREET DROP 0FF ALONG THE ROUTE. PROCEED STRAIGHT INTO RAMZA STREET DROP OFF AND LOAD ALONG THE ROUTE, PROCEED STRAIGHT INTO DUNGENI STREET DROP OFF AND LOAD ALONG THE ROUTE, TURN RIGHT INTO GUMEDE STREETDROP OFF AND LOAD ALONG THE ROUTE, PROCEED STRAIGHT INTO TURTON STREET DROP OFF AND LOAD, PROCEED STRAIGHT INTO MOCKE STREET DROP OFF AND LOAD ALONG THE ROUTE, PROCEED STRAIGHT INTO EISELEN STREET DROP OFF AND LOAD, TURN RIGHT INTO SEYISO STREET DROP OFF AND LOAD, TURN RIGHT INTO MOLOKO STREET DROP OFF AND LOAD TURN RIGHT INTO INAMA STREET DROP OFF AND LOAD TURN LEFT INTO EISELEN STREET DROP OFF AND LOAD ALONG THE ROUTE, PROCEED STRAIGHT INTO DAVEYTON MAIN TAXI RANK DROP OFF AND LOAD AND RETURN BACK SAME ROUTE TO NORTHMEAD MALL TAXI RANK.
- 7.1.1.4 DAVEYTON MAIN TAXI RANK (Origin), SPRINGS STATION MAIN TAXI RANK (Destination) -GPEMMBTA0142(1000P81000OS00051301)FROM DAVEYTON STATION TAXI RANK LOAD,TURN RIGHT INTO EISELEN STREET, PROCEED STRAIGHT INTO HEALD ROAD,TURN RIGHT INTO KINGSWAY ROAD,TURN LEFT INTO R51 PAUL KRUGER ROAD,TURN LEFT INTO FOURTH AVENUE DROP OFF AND LOAD,TURN RIGHT INTO FIRST AVENUE DROP OFF AND LOAD,TURN LEFT INTO FIRST STREET DROP OFF AND LOAD,PROCEED STRAIGHT INTO SPRINGS STATION TAXI RANK DROP OFF AND LOAD AND RETURN BACK SAME ROUTE TO

DAVEYTON MAIN TAXI RANK.

- 7.1.1.4 DUNSWART STATION TAXI RANK (Origin), KINGSWAY TAXI RANK (Destination) -GPEMMBTA0151(1000J31000P500051302)FROM DUNSWART STATION TAXI RANK LOAD, TURN LEFT INTO LINCOLN STREET, TURN RIGHT INTO BENLEY STREET, TURN LEFT INTO READING ROAD, TURN LEFT INTO LANCASTER STREET, TURN LEFT INTO R23, TURN RIGHT INTO MAIN REEF ROAD, TURN LEFT INTO R29, TURN LEFT INTO R51, DROP OFF AND LOAD, TURN LEFT INTO KINGSWAY TAXI RANK DROP OFF LOAD AND RETURN BACK SAME ROUTE TO DUNSWART STATION TAXI RANK.
- 7.1.1.4 ACTONVILLE CIRCLE TAXI RANK (Origin), KINGSWAY TAXI RANK (Destination) -GPEMMBTA0153(1000BW1000P500051303)FROM ACTONVILLE CIRCLE TAXI RANK LOAD,PROCEED STRAIGHT INTO READING ROAD,TURN LEFT INTO LANCASTER ROAD,TURN LEFT INTO R23,TURN RTGHT INTO MAIN REEF ROAD,TURN LOEFT INTO R29,TURN LEFT INTO R51, DROP OFF AND LOAD,TURN LEFT INTO KINGSWAY TAXI RANK DROP OFF AND LOAD AND RETURN BACK SAME ROUTE TO ACTONVILLE CIRCLE TAXI RANK.
- 7.1.1.4 MAHAMBA TAXI RANK (Origin), KINGSWAY TAXI RANK (Destination) -GPEMMBTA0154(1000BX1000P500051304)FROM APEX INDUSTRIAL TEMPORARY ALLOCATED TAXI RANK LOAD, PROCEED STRAIGHT INTO APEX STREET, TURN RIGHT INTO DE TROIT ROAD, PROCEED STRAIGHT INTO APEX ROAD, TURN LEFT INTO MAIN REEF ROAD, TURN RIGHT INTO R29, TURN LEFT INTO R51 DROP OFF AND LOAD, TURN LEFT INTO KINGSWAY TAXI RANK DROP OFF AND LOAD AND RETURN BACK SAME ROUTE TO APEX INDUSTRIAL TEMPORARY ALLOCATED TAXI RANK.,
- 7.1.1.4 BARCELONA TAXI RANK (Origin), RYNFIELD TEMPORARY ALLOCATED TAXI RANK (Destination) -GPEMMBTA0155(1000PD1203E900051305)FROM BARCELONA TAXI RANK LOAD,PROCEED STRAIGHT INTO MORGAN MTEBATEBA ROAD,PROCEED STRAIGHT INTO DURANT ROAD, PROCEED STRAIGHT INTO SPRINGS ROAD DROP OFF AND LOAD,TURN LEFT INTO PRETORIA ROAD DROP OFF AND LOAD,PROCEED STRAIGHT INTO HASSIE PARK IN RYNFIELD DROP OFF AND LOAD AND RETURN BACK SAME ROUTE TO BARCELONA TAXI RANK.
- 7.1.1.4 DAVEYTON MAIN TAXI RANK (Origin), PRETORIA LONG DISTANCE TAX RANK (Destination) -GPEMMBTA0156(1000P81001FJ10051306)FROM DAVEYTON TAXI RANK LOAD,PROCEED STRAIGHT INTO EISELEN STREET,TURN LEFT INTO TURTON STREET,PROCEED STRAIGHT INTO LURRIE ROAD,TURN RIGHT INTO KERK STREET,TURN LEFT INTO GELDENHUIS STREET R32,PROCEED STRAIGHT INTO BIRCH ROAD,PROCEED STRAIGHT AND JOIN ELMA ROAD,PROCEED STRAIGHT AND JOIN THIRD STREET,TURN RIGHT INTO R23,TURN RIGHT INTO R21,PROCEED STRAIGHT INTO MANDELA DRIVE,TURN LEFT INTO BOSMAN STREET,PROCEED STRAIGHT INTO PRETORIA LONG DISTANCE TAXI RANK DROP OFF AND LOAD,AND RETURN BACK SAME ROUTE TO DAVEYTON TAXI RANK.
- 7.1.1.5 DAVEYTON CENTRAL TAXI RANK (Origin), ETWATWA EAST LASVEGAS TAXI RANK (Destination) -GPEMMBTA0158(1000P61001JI00051307)FROM DAVEYTON MAIN TAXI RANK LOAD, TURN LEFT INTO EISELEN STREET, TURN RIGHT INTO EISELEN STREET, TURN LEFT INTO KOPPIE MOTIBANG STREET DROP OFF AND LOAD,PROCEED STRAIGHT INTO LONDON CITY STREET DROP OFF AND LOAD,TURN LEFT INTO NGUNGUNYANE STREET DROP OFF AND LOD,TURN RIGHT ITO EMPILWENI STREET DROP OFF AND LOAD,PROCEED STRAIGHT INTO STATION STREET DROP OFF AND LOAD,TURN LEFT INTO EISELEN STREET DROP OFF AND LOAD,TURN LEFT INTO CHRIS HANI DRIVE DROP OFF AND LOAD, TURN RIGHT INTO MADIKIZELA ROAD DROP OFF AND LOAD,TURN RIGHT INTO GUINEA FOUL STREET DROP OFF AND LOAD,PROCEED STRAIGHT INTO MAIN STREET DROP OFF AND LOAD,TURN LEFT INTO EISELEN STREET DROP OFF AND LOAD TURN RIGHT INTO MAIN STREET DROP OFF AND LOAD,TURN LEFT INTO EISELEN STREET DROP OFF AND LOAD TURN RIGHT INTO ETWATWA EAST (LASVEGAS) TAXI RANK DROP OFF AND LOAD AND RETURN BACK SAME ROUTE TO DAVEYTON MAIN TAXI RANK.
- 7.1.1.5 DAVEYTON MAIN TAXI RANK (Origin), Graskop (Graskop) (Destination) -GPEMM(BTALD)0159(1001K08200XO10225148)FROM DAVEYTON TAXI RANK TO MATIBIDI TAXI RANK.

#### FORWARD JOURNEY:

FROM DAVEYTON MAIN TAXI RANK, DAVEYTON, DISTRICT BENONI IN EKURHULENI METROPOLITAN MUNICIPALITY AT GAUTENG PROVINCE, PROCEED TO HEALD STREET, TURN LEFT INTO KINGSWAY AND CONTINUE WITH KINGSWAY TO THE R22 ON-RAMP. PROCEED ALONG THE R22 TO WITBANK WHERE THE R22 BECOMES THE N4. CONTINUE ON THE N4 VIA MIDDLEBURG TO BELFAST. AT BELFAST TURN ONTO THE R540 TO LYDENBURG AT LYDENBURG TURN ONTO THE R36 AND TRAVEL VIA OHRIGSTAD TO MOGABA WHERETHE VEHILCE WILL TURN ONTO R532 AND TRAVEL TO 96 MATIBIDI LOCATION, SITUATED ON ELANDSFONTEIN 435, DISTRUCT PLIGRIMS REST IN MPUMALANGA PROVINCE.

## **RETURN JOURNEY:**

FROM 96 MATIBIDI LOCATION, SITUATED ON ELANDSFONTEIN 435 DISTRICT PILGRIMS REST, THE VEHICLE WILL TRAVEL ALONG R532 TO MOGABA AND THEN TURN ONTO THE R36 AND TRAVEL VIA OHRIGSTAD TO LYDENBURG AT LYDENBURG THE VEHICLE WILL TURN ONTO THE R540 AND TRAVEL TO BELFAST AT

BELFAST CONTINUE ON THE N4 VIA MIDDLEBURG PROCEED ALONG N4 TO WITBANK WHERE THE N4 BECOMES THE R22 TAKE THE R22 OFF-RAMP AND TRAVEL TO KINGSWAY AND CONTINUE WITH KINGSWAY TURNING RIGHT INTO HEALD STREET AND PROCEED TO DAVEYTON MAIN TAXI RANK, DAVEYTON DISTRICT BENONI AT EKURHULENI METROPOLITAN MUNICIPALITY IN GAUTENG PROVINCE.

7.1.1.5 BENONI STATION TAXI RANK (Origin), Polokwane Indian Centre Taxi rank (Destination) -

GPEMM(BTA-LD)0137(1000P150023G10198710)BENONI STATION TAXI RANK TO POLOKWANE TAXI RANK FROM BENONI STATION TAXI RANK LOAD, TURN RIGHT INTO LUTON ROAD, TURN LEFT INTO LIVERPOOL STREET, TURN RIGHT INTO HARPUR STREET, TURN LEFT INTO BUNYAN STREET, PROCEED STRAIGHT AND JOIN GREAT NORTH, TURN RIGHT INTO HIGH ROAD, PROCEED STRAIGHT AND JOIN R23, TURN RIGHT INTO R21, OFF RAMP INTO NI NORTH, TURN LEFT INTO R101, PROCEED STRAIGHT AND PASS NABOOMSPRUIT, POTGIETERRUS, PROCEED STRAIGHT WITH R101, PROCEED STRAIGHT INTO POLOKWANE TOWNLANDS, TURN RIGHT INTO POLOKWANE TAXI RANK DROP OFF AND LOAD AND RETURN BACK SAME ROUTE TO BENONI STATION TAXI RANK.

- 7.1.1.5 BENONI STATION TAXI RANK (Origin), Kwamhlanga (Kwamahlanga) (Destination) -GPEMM(BTALD)0101(1000P18201D610198778)FROM BENONI STATION TAXI RANK LOAD, PROCEED STRAIGHT INTO LUTON ROAD, TURN LEFT INTO LIVERPOOL ROAD, TURN RIGHT INTO HARPUR AVENUE, TURN RIGHT INTO VOORTREKKER STREET, TURN LEFT INTO RANGEVIEW ROAD, PROCEED STRAIGHT AND JOIN SNAKE ROAD, PROCEED STRAIGHT AND JOIN PRETORIA ROAD, PROCEED STRAIGHT AND JOIN R25, BAPSFONTEIN ROAD, TURN LEFT INTO R568, PROCEED STRAIGHT INTO EKANGALA DROP OFF ALONG THE ROUTE, PROCEED STRAIGHT INTO KWAMHLANGA DROP OFF ALONG THE ROUTE, PROCEED STRAIGHT AND TURN RIGHT INTO KWA MHLANGA TAXI RANK DROP OFF AND LOAD AND RETURN BACK SAME ROUTE TO BENONI STATION TAXI RANK.
- 7.1.1.5 Benoni Taxi Rank (Origin), Leporogong(Lebowakgomo) (Lepelle-Nkumpi Rural) (Destination) -GPEMM(BTALD)0138B(1000XP520ALB10198777)FROM BENONI STATION TAXI RANK LOAD,ITURN LEFT INTO LUTON ROAD,TURN LEFT INTO LIVERPOOL ROAD, TURN RIGHT INTO HAPUR AVENUE,TURN LEFT INTO BUNYAN STREET,PROCEED STRAIGHT AND JOIN GREAT NORTH, TURN RIGHT INTO HIGH ROAD,TURN RIGHT INTO R21,OFF-RAMP AND TURN RIGHT INTO N1, OFF-RAMP AND TURN RIGHT INTO SETTLERS, PROCEED STRAIGHT AND PASS ROADTAN, ZEBEDIELA, GROOTHOEK, TURN RIGHT TO LEBOWA-KGOMO, HABAKUK CHIKOANE TAXI RANK DROP OFF AND LOAD AND RETURN BACK SAME ROUTE TO BENONI STATION TAXI RANK.
- 7.1.1.5 Daveyton Central (Daveyton Central) (Origin), Umtata Main Rank (Destination) -GPEMM(BTALD)0120A1(1000P830014B10198780)FROM DAVEYTON CBD TAXI RANK LOAD, TURN RIGHT INTO EISELEN STREET, PROCEED STRAIGHT INTO HEADLD STREET, TURN RIGHT INTO KINGSWAY ROAD, TURN LEFT INTO PAUL KRUGER ROAD R51, TURN RIGHT INTO N12, PROCEED STRAIGHT AND PASS HEIDELBURG, VILLIERS, WARDEN, HARRY SMITH, ESCOURT, MOOI RIVER, HOWICK, OFF RAMP INTO R99, TURN RIGHT INTO PIETERMARITZBURG, PROCEED STRAIGHT AMND PASS THE FOLLWING TOWNS RICHMOND, IXOPO, DROP OFF, PROCEED STRAIGHT AINOT UM, ZIMKHULU TAXI RANK DROP OFF, PROCEED STRAIGHT INTO KOKSTAD, DROP OFF, PROCEED STRAIGHT INTO MOUNT AYLIFF, DROP OFF, PROCEED STRAIGHT INTO MOUNT FRERE, DROP OFF, PROCEED STRAIGHT INTO QUMBU DROP OFF, PROCEED STRAIGHT INTO TSOLO DROP OFF, PROCEED STRAIGHT AND TURN RIGHT INTO MADEIRA STREET INTO EAGLES STREET TEMPORARY ALLOCATED TAXI RANK AND RETUIRN BACK SAME ROUTE TO DAVEYTTON CBD TAXI RANK.

7.1.1.5 Daveyton Central (Daveyton Central) (Origin), Umtata Main Rank (Destination) -GPEMM(BTALD)0120(1000P830014B10198779)FROM DAVEYTON CBD TAXI RANK LOAD, TURN RIGHT INTO EISELEN STREET, PROCEED STRAIGHT INTO HEALD STREET, TURN RIGHT INTO KINGSWAY ROAD, TURN LEFT INTO PAUL KRUGER ROAD R51, TURN RIGHT INTO N12, TURN LEFT INTO N1, TURN RIGHT INTO 12, PROCEED STRAIGHT AND PASS THE FOLLOWING TOWNS SASOL, KROONSTAD, VENTERSBURG, WYNBURG, BLOEMFONTEIN, RIEDERSBURG, SMITHFIELD, ROUXVILLE, PROCEED STRAIGHT INTO ALIWAL NORTH, DROP OFF, PROCEED STRAIGHT INTO JAMESTOWN DROP OFF, PROCEED STRAIGHT INTO DODRECHT DROP OFF, PROCEED STRAIGHT INTO INDWE DROP OFF, PROCEED STRAIGHT INTO ELLIOT DROP OFF, PROCEED STRAIGHT INTO CALA DROP OFF, PROCEED STRAIGHT INTO ENGCOBO, DROP OFF, PROCEED STRAIGHT INTO UMTATA EAGLES TEMPORARY ALLOCATED TAXI RANK, DROP OFF AND LOD AND RETURN BACK SAME ROUTE TO DAVEYTON CBD TAXI RANK.

7.1.1.5 BENONI STATION TAXI RANK (Origin), Jane Furse Taxi rank(Ngwaritsi) (Destination) -GPEMM(BTALD)0143(1000P15000ZM10198782)FROM BENONI STATION RAXI RANK LOAD TURN LEFT INOT LUTON ROAD TURN RIGHT INTO LIVERPOOL ROAD TURN LEFT IOHARPUR STREET TURN RIGHT INO VOORTREEKEER TURN LEFT IO SNAKE ROAD PROCEED STRAIGHT ADNJOIN PRETORIA ROAD PROCEED STRAIGHT INO BAPSFONTEIN R25 PROCEED STRAIGHT INTO BRONKHORSTSPRUIT PROCEES INO DENNILTON PROCEED STRAIGHT INO GROBLESDAL PROCEED INTO STRAIGHT INO MOTETEMA PROCEED STRAIGHT INO TEFELKOP PROCEED STRAIGHT INTO MOSTERLOOS PROCEED STRAIGHT INO VLEISBOOM (MALAITA) PROCEED STRAIGHT INO NEBO PROCEED STRAIGHT INO GLENCOWIE PROCEED STRAIGHT INTO JANE FURSE TAXI RANK DROP OFF AND LOAD AND RETURN BACK SME ROUTE TO BENONI STATION TAXI RANK. KRUGER ROAD R51 TURN LEFT INTO N12 WITBANK PROCEED STRAIGHT AND JOIN N4 TURN LEFT INTO R40 WHIT RIVER DROP OFF ALONG THE ROUTE PROCEED STRAIGHT WITH R40 TO HAZYVIEW DROP OFF PROCEED STRAIGHT INO PAULIAN DROP OFF PROCEED STRAIGHT WITH R40 TO RETURN BACK SAME ROUTE TO DAVEYTON CBD TAXI RANK.

- 7.1.1.5 Daveyton Central (Daveyton Central) (Origin), Bushbuckridge (Bushbuckridge Rural) (Destination) -GPEMM(BTALD)0144(1000P8820AMP10198781)FROM DAVEYTON CBD TAXI RANK LOAD ,TURN RIGHT INTO EISELEN STREET,PROCEED STRAIGHT AND JOIN HEALD STREET, TURN RIGHT INTO KINGSWAY STREET, TURN LEFT INTO PAUL KRUGER ROAD R51, TURN LEFT INTO N12 WITBANK, PROCEED STRAIGHT AND JOIN N4,TURN LEFT INTO R40 WHITE RIVER,DROP OFF ALONG THE ROUTE,PROCEED STRAIGHT WITH R40 TO HAZYVIEW DROP OFF,PROCEED STRAIGHT INTO PAULIAN DRO OFF,PROCEED STRAIGHT WITH R40 TO BUSHBUCKRIDGE TAXI RANK DROP OFF AND LOAD AND RETURN BACK SAME ROUTE TO DAVEYTON CBD TAXI RANK.
- 7.1.1.5 BENONI STATION TAXI RANK (Origin), Piet Retief (Piet Retief) (Destination) -GPEMM(BTALD)0141(1000P18201I410198861)FROM BENONI STATION TAXI RANK LOAD, TURN LEFT INTO LUTON ROAD, TURN RIGHT INTO LIVERPOOL ROAD, TURN LEFT INTO LANCASTER ROAD,TURN LEFT INTO R23,TURN RIGHT INTO MAIN REEF ROAD, TURN RIGHT INTO R51,TURN LEFT INTO FOURTH STREET,TURN LEFT INTO R29,ERMELO ROAD,PROCEED STRAIGHT AND PASS BETHAL N17,PROCEED STRAIGHT INTO ERMELLO R29,PROCEED STRAIGHT AND TURN RIGHT INTO PIET RETIEF ,TURN RIGHT INTO VOORTREKKER STREET INTO PIET RETIEF TAXI RANK DROP OFF AND LOAD AND RETURN BACK SAME ROUTE TO BENONI STATION TAXI RANK.
- 7.1.1.6 Daveyton Central (Daveyton Central) (Origin), Burgersfort Taxi Rank (Destination) -GPEMM(BTALD)0147(1000P85000ZA10198850)FROM DAVEYTON CBD TAXI RANK LOAD ,TURN RIGHT INTO EISELEN STREET,PROCEED STRAIGHT AND JOIN HEALD STREET, TURN RIGHT INTO KINGSWAY STREET, TURN LEFT INTO PAUL KRUGER ROAD R51, TURN LEFT INTO N12 WITBANK, PROCEED STRAIGHT AND JOIN N4,PROCEED STRAIGHT AND PASS TOLL GATE,TURN LEFT INTO VAN DYKSDRIFT,TURN RIGHT INTO HOSPITAL ROAD,PROCEED STRAIGHT INTO CHURCH STREET,TURN RIGHT INTO COWAN NTULI STREET,TURN LEFT INTO MEYER STREET,PROCEED STRAIGHT INTO R555,PROCEED STRAIGHT AND PASS STEELPOORT, TURN RIGHT INTO R555,TURN LEFT INTO BURGESFORT TAXI RANK DROP OFF AND LOAD AND RETURN BACK SAME ROUTE TO DAVEYTON CBD TAXI RANK.
- 7.1.1.6 DUNSWART STATION TAXI RANK (Origin), Dennilton (Greater Groblersdal Rural) (Destination) -GPEMM(BTALD)0145(1001JS5200UX10198863)FROM DUNSWART STATION TAXI RANK LOAD, TURN LEFT INTO COMMISIONER STREET,TURN RIGHT INTO MAIN REEF,PROCEED STRAIGHT INTO PRINCESS, PROCEED STRAIGHT AND JOIN NEW MODDER ROAD,TURN LEFT INTO SNAKE ROAD,INTO PRETORIA ROAD, PROCEED STRAIGHT INTO R25 (BAPSFONTEIN),PROCEED STRAIGHT AND PASS BRONKHORSTPRUIT,PROCEED STRAIGHT AND PASS VERENA DROP OFF ALONG THE ROUTE,PROCEED STRAIGHT INTO DENNILTON, TURN RIGHT INTO DENNILTON TAXI RANK DROP OFF AND LOAD AND RETURN SAME ROUTE TO DUNSWART STATION AXI RANK.
- 7.1.1.6 DUNSWART STATION TAXI RANK (Origin), SIYABUSWA TAXI RANK (Destination) -GPEMM(BTALD)0166(1001JS10024O10198864)FROM DUNSWART STATION TAXI RANK LOAD, TURN LEFT COMMISSIONER STREET, TURN RIGHT INTO MAIN REEF ROAD PROCEED STRAIGHT AND JOIN PRINCESS AVENUE, PROCEED STRAIGHT AND JOIN NEW MODDER ROAD,TURN LEFT INTO SNAKE ROAD,PROCEED STRAIGHT AND JOIN PRETORIA ROAD, PROCEED STRAIGHT AND JOIN BAPSFONTAIN R25, TURN LEFT INTO EKANDUSTRIA R568,PROCEED STRAIGHT AND PASS KWA-MHLANGA, PROCEED STRAIGHT AND PASS VAALBANK TURN RIGHT INTO MAPHOHLA INTO SIYABUSWA TAXI RANK DROP OFF AND LOAD AND RETURN BACK SAME ROUTE TO DUNSWART STATION TAXI RANK.
- 7.1.1.6 BENONI STATION TAXI RANK (Origin), Groblersdal (Groblersdal) (Destination) -GPEMM(BTALD)0169(1000P15201NM10198865)FROM BENONI STATION TAXI RANK LOAD,TURN LEFT INTO LUTON ROAD,TURN LEFT INTO LIVERPOOL ROAD, TURN RIGHT INTO HARPUR AVENUE, TURN RIGHT INTO VOORTREKKER STREET,TURN LEFT INTO R23, PROCEED STRAIGHT AND JOIN SNAKE ROAD,PROCEED STRAIGHT AND JOIN PRETORIA ROAD R25 (BAPSFONTEIN),PROCEED STRAIGHT AND PASS BRONKHORSPRUIT,PAS VERENA,PROCEED STRAIGHT AND PAASS DENNILTON .TURNRIGHTITNO R25,PROCEED STRAIGHT AND JOIN VAN RIEBEECK STREET,TURN RIGHT INTO VOORTREKKER STREET,TURN LEFT INTO KLIP STREET INTO GROBLERSDAL TAXI RANK DROP OFF AND LOAD AND RETURN BACK SAME ROUTE TO BENONI STATION TAXI RANK.
- 7.1.1.6 BENONI STATION TAXI RANK (Origin), Vryheid Taxi Rank (Destination) -

GPEMM(BTALD)1133(1000P12001A410198868)BENONI STATION TAXI RANK VRYHEID TAXI RANK FROM BENONI STATION TAXI RANK LOAD, TURN RIGHT INTO LUTON ROAD, TURN RIGHT INTO LIVERPOOL STREET, TURN LEFT INTO LANCASTER ROAD, TURN RIGHT INTO R23 HEIDELBURG ROAD, TURN LEFT INTO N3, TURN LEFT INTO R23,PROCEED STRAIGHT INTO BALFOUR ROAD,PROCEED STRAIGHT INTO STANDERTON,TURN RIGHT INTO WALTER SISULU DRIVE,TURN LEFT INTO DR. NELSON MANDELA DRIVE,RETURN BACK TO R23,PROCEED STRAIGHT INTO DAN PIENAAR STREET IN VOLKRUST,TURN LEFT INTO JOUBERT STREET, TURN RIGHT INTO LAINGSNEK STREET,PROCEED STRAIGHT INTO N11,PROCEED STRAIGHT AND TURN RIGHT INTO ALLEN STREET IN NEW CASTLE,INTO NEWCASTLE TAXI RANK DROP OFF,TURN LEFT INTO ALLEN STREET, PROCEED STRAIGHT AND JOIN N11, PROCEED STRAIGHT AND TURN LEFT INTO R68,TURN LEFT INTO R621,PROCEED STRAIGHT INTO KARREL LANDMAN STREET,TURN LEFT INTO VICTORIA STREET,INTO DUNDEE TAXI RANK DROP OFF, PROCEED STRAIGHT INTO R34,PROCEED STRAIGHT AND PASS KNGSLEY,BLOODRIVER,PROCEED STRAIGHT INTO CHURH STREET,TURNLEFT INTO VRYHEID TAXI RANK DROP OFF AND LOAD AND RETURN BACK SAME ROUTE TO BENONI STATION TAXI RANK.

- 7.1.1.6 DAVEYTON CENTRAL TAXI RANK (Origin), Ermelo (Ermelo) (Destination) -GPEMM(BTALD)0140(1001JU82026010198869)FROM DAVEYTON CBD TAXI RANK LOAD,TURN RIGHT INTO EISELEN STREET,PROCEED STRAIGHT AND JOIN HEALD STREET, TURN RIGHT KINGSWAY ROAD, TURN LEFT INTO PAUL KRUGER ROAD R51,TURN LEFT INTO FOURTH STREET, TURN LEFT INTO ERMELO ROAD R29 ,PROCEED STRAIGHT AND PASS BETHAL N17 ,PROCEED STRAIGHT AND TURN RIGHT INTO ERMELO TAXI RANK DROP OFF AND LOAD AND RETURN BACK SAME ROUTE TO DAVEYTON CBD TAXI RANK.
- 7.1.1.6 DAVEYTON CENTRAL TAXI RANK (Origin), KING WILLIAMSTOWN TAXI RANK (Destination) -GPEMM(BTALD)1121(1001JU10024Q00198871)FROM DAVEYTON CBD TAXI RANK LOAD,TURN RIGHT INTO EISELEN STREET, PROCEED STRAIGHT INTO HEADLD STREET,TURN RIGHT INTO KINGSWAY ROAD,TURN LEFT INTO PAUL KRUGER ROAD R51, TURN LEFT INTO N1, TURN RIGHT INTO 12, PROCEED STRAIGHT AND PASS THE FOLLOWING TOWNS :SASOL, KROONSTAD, VENTERSBURG,WYNBURG,BLOEMFONTEIN, RIEDERSBURG,SMITHFIELD,ROUXVILLE,PROCEED STRAIGHT INTO ALIWAL NORTH, DROP OFF,PROCEED STRAIGHT INTO JAMESTOWN DROP OFF,PROCEED STRAIGHT INTO QUEENSTOWN DROP OFF, PROCEED STRAIGHT INTO CATHCART DROP OFF,PROCEED STRAIGHT INTO STUTTERHEIM DROP OFF,PROCEED STRAIGHT AND TURN RIGHT INTO R46,PROCEED STRAIGHT INTO KING WILLIAM STOWN ,INTO KING WILLIAMSTOWN TAXI RANK DROP OFF AND LOAD AND RETURN BACK SAME ROUTE TO DAVEYTON CBD TAXI RANK .

1) AOGPGP0125402 2) SN MUDAU 5606055854086 7	3) 1013 BALOYI STREET, PHOMOLONG X 157 CHLOORKOP, KEMPTON PARK, 1609 BIRCHLEIGH OAKMOOR TAXI ASSOCIATION
<ul><li>4) not available New OL</li><li>6)</li></ul>	5) 1 x 15 (Seating) Gazette Number: EKU - New App 31 (10 Sep 2018)

- 7.1.) Proposed List of Routes
- 7.1.1.) Minibus taxi-type service
- 7.1.1.1. ZUURFONTEIN (M18) (Kempton Park Other) (Origin), KAALFONTEIN STATION MAIN TAXI RANK (Destination) -GPEMM(MATA(1606(1368XJ1001QS00173329)VILLAGE CORNER ZUURFONTEIN ROAD AND ORANGE RIVER ROAD TEMPORARY ALLOCATED TAXI RANK KAALFONTEIN RAILWAY STATION TEMPORARY ALLOCATED TAX RANK FROM VILLAGE CORNER ZUURFONTEIN ROAD AND ORANGE RIVER ROAD TEMPORARY ALLOCATED TAX RANK LOAD, TURN RIGHT INTO ORANGE RIVIER TURN RIGHT INTO KWARTEL STREET TURN LEFT TO P91, PROCEED STRAIGHT INTO PRETORIA ROAD TURN LEFT INTO SAM MULELE PROCEED INTO ESSELLEN PARK DROP OFF AND LOAD RETURN SAME ROUTE TO VILLAGE, JOIN PRETORIA ROAD TURN RIGHT INTO KAALFONTEIN RAILWAY STATION TEMPORARY ALLOCATED TAXI RANK DROP OFF AND LOAD RETURN BACK THE SAME ROUTE TO VILLAGE, CORNER ZUURFONTEIN ROAD AND ORANGE RIVER ROAD TEMPORARY ALLOCATED TAXI RANK.
- 7.1.1.2. ZUURFONTEIN (M18) (Kempton Park Other) (Origin), ESSELEN PARK TEMPORARY ALLOCATED TAXI RANK (Destination) - GPEMM(MATA)1607A1(1368XJ1001TH00173331)FROM VILLAGE CORNER ZUURFONTEIN ROAD AND ORANGE RIVER ROAD TEMPORARY ALLOCATED TAXI RANK LOAD, TURN RIGHT INTO ORANGE RIVER TURN RIGHT INTO BERG RIVER TURN LEFT INTO KWARTEL DROP OFF AND LOAD TURN RIGHT INTO PONGOLA STREET DROP OFF AND LOAD, TURN LEFT INTO KROMBERG DROP OFF AND LOAD AND JOIN TORTEL DUIF DRIVE TURN LEFT AND JOIN PONGOLA STREET, TURN LEFT INTO EMBEREN STREET, TURN LEFT INTO DE WALD STREET DROP OFF AND LOAD PROCEED TO LYDIA STREET, PROCEED STRAIGHT TO ESSELEN PARK TEMPORARY ALLOCATED TAXI RANK, DROP OFF AND LOAD RETURN BACK THE SAME ROUTE TO VILLAGE, CORNER ZUURFONTEIN ROAD AND ORANGE RIVER ROAD TEMPORARY ALLOCATED TAXI RANK.
- 7.1.1.3. KAALFONTEIN STATION MAIN TAXI RANK (Origin), Bochum (Blouberg Rural) (Destination) -GPEMM(MATA)1608(1001QS52085Z10173338)KAALFONTEIN STATION TURN LEFT INTO P91 RD, LEFT INTO

PRETORIA RD/M57 RD, AT THE ROBOT TURN RIGHT INTO R25, TURN LEFT INTO R21, PROCEED STRAIGHT INTO N1 HIGHWAY, PROCEED STRAIGHT AND TURN LEFT INTO MOOKGOPHONG ON R101 RD, PROCEED STRAIGHT ON R101, TURN LEFT INTO STERKRIVIER RD, PROCEED INTO R518 (MARKEN) TURN RIGHT AND TURN LEFT INTO MAPELA, MOSESETSANE, BAKENBERG, PHAFOLA, RAOWELE, TURN LEFT INTO N11 PROCEED STRAIGHT ON N11 UNTIL TURN RIGHT TO SALTLAKE OFFRAMP TO MOHLOPING, MANGKGODI, DIEPLOOT, LETSWATA, ACHIBALD, GIDEON, WEGDRAAI, ELDORADO. DROP OFF AND LOAD.

RETURN ROUTE: SAME UNTIL KAALFONTEIN STATION.

7.1.1.4. KAALFONTEIN STATION MAIN TAXI RANK (Origin), Bochum (Blouberg Rural) (Destination) -GPEMM(MATA)1608A1(1001QS52085Z10173341)KAALFONTEIN STATION TURN LEFT INTO P91 RD, LEFT INTO PRETORIA RD/M57 RD, AT THE ROBOT TURN RIGHT INTO R25, TURN LEFT INTO R21, PROCEED STRAIGHT INTO N1 HIGHWAY, PROCEED STRAIGHT AND TURN LEFT INTO MOOKGOPHONG ON R101 RD, PROCEED STRAIGHT ON R101 INTO THABO MBEKI DRIVE, TURN LEFT INTO NELSON MANDELA DRIVE/N11. DRIVE ON N11 UNTIL GROBLER'S BRIDGE. DROP OFF AND LOAD

RETURN ROUTE: SAME UNTIL KAALFONTEIN STATION

7.1.1.5. KAALFONTEIN STATION MAIN TAXI RANK (Origin), Bochum (Blouberg Rural) (Destination) -GPEMM(MATA)1608A2(1001QS52085Z10173342)KAALFONTEIN STATION TURN LEFT INTO P91 RD, LEFT INTO PRETORIA RD/M57 RD, AT THE ROBOT TURN RIGHT INTO R25, TURN LEFT INTO R21, PROCEED STRAIGHT INTO N1 HIGHWAY, NYL PLAZA TURN LEFT INTO MODIMOLLE, VAALWATER, TURN RIGHT INTO MELKRIVIER, TURN LEFT INTO R518(MARKEN) TO BALTIMORE AND TURN LEFT INTO N11, TURN RIGHT TO TOLWE, MOTADI, GIDEON TAXI RANK. DROP OFF AND LOAD

RETURN ROUTE: SAME UNTIL KAALFONTEIN STATION

7.1.1.6. KAALFONTEIN STATION MAIN TAXI RANK (Origin), Bochum (Blouberg Rural) (Destination) -GPEMM(MATA)1608A3(1001QS52085Z10173345)KAALFONTEIN STATION TURN LEFT INTO P91 RD, LEFT INTO PRETORIA RD/M57 RD, AT THE ROBOT TURN RIGHT INTO R25, TURN LEFT INTO R21, PROCEED STRAIGHT INTO N1 HIGHWAY, PROCEED STRAIGHT AND TURN LEFT INTO MOOKGOPHONG ON R101 RD, PROCEED STRAIGHT ON R101 INTO THABO MBEKI DRIVE (MOKOPANE), PROCEED STRAIGHT INTO GROBLER STREET (POLOKWANE) TURN LEFT INTO MARKET STREET, PROCEED UNTIL THE SPLIT INTO R527, PROCEED TO DENDRON, BOCHUM, ALLDAYS AND RETURN. DROP OFF AND LOAD

RETURN ROUTE: SAME UNTIL KAALFONTEIN STATION

7.1.1.7. KAALFONTEIN STATION MAIN TAXI RANK (Origin), Giyani Taxi Rank (Destination) -GPEMM(MATA)1610(1001QS5001EP10171938)KAALFONTEIN STATION TURN LEFT INTO P91 RD, LEFT INTO PRETORIA RD/M57 RD, AT THE ROBOT TURN RIGHT INTO R25, TURN LEFT INTO R21, PROCEED STRAIGHT INTO N1 HIGHWAY, PROCEED STRAIGHT AND TURN LEFT INTO MOOKGOPHONG ON R101 RD, PROCEED STRAIGHT ON R101 INTO THABO MBEKI DRIVE (MOKOPANE), PROCEED STRAIGHT INTO GROBLER STREET (POLOKWANE), TURN LEFT INTO N1 AND PROCEED STRAIGHT TO GIYANI, MALAMULELE. LOAD AND OFFLOAD. RETURN BACK THE SAME ROUTE

- 7.1.1.8. KAALFONTEIN STATION MAIN TAXI RANK (Origin), Polokwane Indian Centre Taxi rank (Destination) -GPEMM(MATA)1611(1001QS50023G10171935)KAALFONTEIN STATION TURN LEFT INTO P91 RD, LEFT INTO PRETORIA RD/M57 RD, AT THE ROBOT TURN RIGHT INTO R25, TURN LEFT INTO R21, PROCEED STRAIGHT INTO N1 HIGHWAY, PROCEED STRAIGHT AND TURN LEFT INTO MOOKGOPHONG ON R101 RD, PROCEED STRAIGHT ON R101 INTO THABO MBEKI DRIVE (MOKOPANE), PROCEED STRAIGHT INTO GROBLER STREET (POLOKWANE) TURN LEFT INTO MARKET STREET, PRROCEED TO INDIAN CENTER TAXI RANK. B. KAALFONTEIN STATION TURN LEFT INTO P91 RD, LEFT INTO PRETORIA RD/M57 RD, AT THE ROBOT TURN RIGHT INTO R25, TURN LEFT INTO R21, PROCEED STRAIGHT INTO N1 HIGHWAY, TURN RIGHT INTO R37, TURN LEFT INTO TO GA- MAJA/ GA-CHUENE, PROCEED STRAIGHT TO BOYNE TAXI RANK. RETURN BACK THE ROUTE
- 7.1.1.9. VILLAGE CORNER ZUURFONTEIN ROAD AND ORANGE RIVER ROAD TEMPORARY ALLOCATED TAXI RANK (Origin), KEMPTON CITY TEMPORARY ALLOCATED TAXI RANK (Destination) -GPEMM(MATA)1605(1001TB1001TE00054997)FROM VILLAGE ZUURFONTEIN ROAD AND ORANGE RIVER ROAD TEMPORARY ALLOCATED TAXI RANK LOAD, JOIN ORANGE RIVER TURN RIGHT INTO BERG RIVIER TURN RIGHT INTO KWARTEL STREET TURN LEFT INTO P91, TURN RIGHT INTO SOUT PANS BERG PROCEED STRAIGHT AND JOIN KELVIN ROAD PROCEED STRAIGHT INTO FESTIVAL MALL DROP OFF AND LOAD, TURN RIGHT INTO C.R. SWART TURN RIGHT INTO OLD PRETORIA ROAD PROCEED STRAIGHT TO KEMPTON CITY TEMPORARY ALLOCATED TAXI RANK DROP OFF AND LOAD, RETURN BACK THE SAME ROUTE TO VILLAGE,

# CORNER ZUURFONTEIN ROAD AND ORANGE RIVER ROAD TEMPORARY ALLOCATED TAXI RANK

- 7.1.1.1 OAKMOOR EAST TAXI RANK (Origin), ACCONHOEK TAXI RANK (MPUMALANGA) (Destination) -GPEMMOCTS1806(1000J01000PZ10051792)FROM OAKMOOR EAST TAXI RANK LOAD, TURN RIGHT INTO PRETORIA ROAD, PROCEED AND TURN LEFT INTO R25 PROCEED UNTIL T-JUNCTION TURN RIGHT INTO R50 ALONG THE ROUTE DROP OFF AND LOAD, PROCEED UNTIL BAPSFONTEIN CORNER R25 AND R50, TURN LEFT INTO R25 PROCEED STRAIGHT ALONG THE ROUTE DROP OFF AND LOAD, PROCEED UNTIL FOURWAYS STOP AND TURN LEFT CHURCH STREET TURN RIGHT INTO LANHAM PROCEED AND TURN LEFT INTO KORT STREET INTO BRONKHOURSPRUIT TAXI RANK DROP OFF AND LOAD AND RETURN BACK THE SAME ROUTE TO OAKMOOR EAST TAXI RANK.
- 7.1.1.1 OAKMOOR EAST TAXI RANK (Origin), DAVEYTON MAIN TAXI RANK (Destination) -GPEMMOCTS1804(1000J01001K000051793)FROM OAKMOOR EAST TAXI RANK LOAD, TURN RIGHT INTO PRETORIA ROAD, PROCEED STRAIGHT AND JOIN R23 PROCEED AND CROSS R21, TURN LEFT AND JOIN 3RD AVENUE, PROCEED AND JOIN ELM STREET, PROCEED AND JOIN BIRCH STREET, PROCEED STRAIGHT UNTIL T-JUNCTION, TURN RIGHT INTO ZESFONTEIN ROAD, PROCEED AND JOIN PRETORIA ROAD, TURN LEFT INTO SPRINGS ROAD PROCEED AND TURN RIGHT INTO R51, TURN LEFT INTO KERK STREET DROP OFF, PROCEED INTO LURIE STREET DROP OFF, PROCEED AND JOIN TURTON STREET,TURN RIGHT INTO EISELEN STREET ,PROCEED STRAIGHT AND TURN RIGHT INTO MBUSWENI STREET INTO DAVEYTON MAIN TAXI RANK DROP OFF AND LOAD AND RETURN BACK THE SAME ROUTE TO OAKMOOR EAST TAXI RANK.
- 7.1.1.1 OAKMOOR EAST TAXI RANK (Origin), BENONI STATION TAXI RANK (Destination) -GPEMMOCTS1803A1(1001K41000P100051794)FROM OAKMOOR EAST TAXI RANK LOAD, TURN RIGHT INTO PRETORIA ROAD, PROCEED AND TURN RIGHT INTO R23 PASS WILLOWPARK DROP OFF AND LOAD, PROCEED STRAIGHT AND JOIN HIGH ROAD,AND TURN LEFT INTO GREAT NORTH ROAD DROP OFF AND LOAD, PROCEED STRAIGHT UNTIL TOM JONES STREET ALONG THE ROUTE DROP OFF AND LOAD, PROCEED AND TURN RIGHT INTO HARPUR STREET DROP OFF AND LOAD, TURN LEFT INTO LIVERPOOL STREET DROP OFF AND LOAD, TURN RIGHT INTO LUTOL STREET DROP OFF AND LOAD, TURN RIGHT INTO BENONI TAXI RANK DROP OFF AND LOAD.

IN RETURN: FROM BENONI TAXI RANK, TURN LEFT INTO LUTOL STREET, TURN LEFT INTO LIVERPOOL STREET, TURN RIGHT INTO HARPUR AVENUE, TURN LEFT INTO BUNYAN STREET, PROCEED AND JOIN GREAT NORTH ALONG THE ROUTE LOAD PROCEED STRAIGHT AND JOIN DANN ROAD DROP OFF AND LOAD, PROCEED AND TURN LEFT INTO VELD STREET,TURN RIGHT INTO VLEI STREET ALONG THE ROUTE DROP OFF AND LOAD, TURN RIGHT INTO PRETORIA ROAD DROP OFF AND LOAD, PROCEED STRAIGHT INTO OAKMOOR EAST TAXI RANK.

7.1.1.1 OAKMOOR EAST TAXI RANK (Origin), BENONI STATION TAXI RANK (Destination) -GPEMMOCTS1803(1000J01000P100051795)FROM OAKMOOR EAST TAXI RANK LOAD, TURN RIGHT INTO PRETORIA ROAD, PROCEED AND TURN RIGHT INTO R23 PASS WILLOWPARK DROP OFF AND LOAD, PROCEED STRAIGHT AND JOIN HIGH ROAD, PROCEED STRAIGHT AND TURN LEFT INTO GREAT NORTH ROAD DROP OFF AND LOAD, PROCEED STRAIGHT UNTIL TOM JONES STREET ALONG THE ROUTE DROP OFF AND LOAD, PROCEED AND TURN RIGHT INTO HARPUR STREET DROP OFF AND LOAD, TURN LEFT INTO LIVERPOOL STREET DROP OFF AND LOAD, TURN RIGHT INTO LUTOL STREET DROP OFF AND LOAD, TURN RIGHT INTO BENONI TAXI RANK DROP OFF AND LOAD.

IN RETURN: FROM BENONI TAXI RANK, TURN LEFT INTO LUTOL STREET, TURN LEFT INTO LIVERPOOL STREET, TURN RIGHT INTO HARPUR AVENUE, TURN LEFT INTO BUNYAN STREET, PROCEED AND JOIN GREAT NORTH ALONG THE ROUTE LOAD, RETURN BACK THE SAME ROUTE TO OAKMOOR EAST TAXI RANK.

- 7.1.1.1 OAKMOOR EAST TAXI RANK (Origin), DAVEYTON MAIN TAXI RANK (Destination) -GPEMMOCTS1804A2(1000J01001K000051796)FROM OAKMOOR EAST TAXI RANK LOAD, TURN RIGHT INTO PRETORIA ROAD, PROCEED AND TURN LEFT INTO R25, PROCEED UNTIL T-JUNCTION TURN RIGHT INTO R50, TURN RIGHT INTO R555, PROCEED AND TURN RIGHT INTO EISELEN STREET DROP OFF, PROCEED AND TURN RIGHT INTO EMBUSWENI STREET INTO DAVEYTON TAXI RANK DROP OFF AND LOAD AND RETURN BACK THE SAME ROUTE TO OAKMOOR EAST TAXI RANK.
- 7.1.1.1 OAKMOOR EAST TAXI RANK (Origin), Witbank (Witbank) (Destination) -GPEMMOCTS1807(1000J08203FF10051797)FROM OAKMOOR EAST TAXI RANK LOAD, TURN RIGHT INTO PRETORIA ROAD, PROCEED AND TURN LEFT INTO R25 PROCEED UNTIL T-JUNCTION TURN RIGHT INTO R50 ALONG THE ROUTE DROP OFF AND LOAD, PROCEED UNTIL BAPSFONTEIN CORNER R25 AND R50, TURN LEFT INTO R25 PROCEED STRAIGHT ALONG THE ROUTE DROP OFF AND LOAD, PROCEED AND TURN RIGHT INTO N4, PROCEED AND OFF RAMP LEFT AT WITBANK, TURN LEFT INTO EADIE STREET, TURN RIGHT INTO TALJAARD STREET PROCEED TO JOIN WITBANK MAIN TAXI RANK DROP OFF AND LOAD AND RETURN BACK SAME ROUTE TO OAKMOOR EAST TAXI RANK.

- 7.1.1.1 OAKMOOR EAST TAXI RANK (Origin), BAPSFONTEIN CORNER M44 AND R50 NEXT TO BP GARAGE (Destination) -GPEMMOCTS1805(1000J01000P100051798)FROM OAKMOOR EAST TAXI RANK LOAD, TURN RIGHT INTO PRETORIA ROAD, PROCEED AND TURN LEFT INTO R25 PROCEED UNTIL T-JUNCTION TURN RIGHT INTO R50 ALONG THE ROUTE DROP OFF AND LOAD, PROCEED UNTIL BAPSFONTEIN CORNER M44 AND R50 NEXT TO BP GARAGE DROP OFF AND LOAD AND RETURN BACK THE SAME ROUTE TO OAKMOOR EAST TAXI RANK.
- 7.1.1.1 OAKMOOR EAST TAXI RANK (Origin), DAVEYTON MAIN TAXI RANK (Destination) -GPEMMOCTS1804A1(1000J01001K000051799)FROM OAKMOOR EAST TAXI RANK LOAD, TURN RIGHT INTO PRETORIA ROAD, PROCEED AND JOIN R23 PROCEED AND CROSS R21, TURN LEFT AND JOIN 3RD AVENUE, PROCEED AND JOIN ELM STREET, PROCEED AND JOIN BIRCH STREET, PROCEED STRAIGHT UNTIL T-JUNCTION TURN LEFT INTO ZESTFONTEIN STREET AND PROCEED TO PRETORIA ROAD DROP OFF ANDTURN RIGHT INTO R51 GELDENHUIS STREET, PROCEED UNTIL FOURWAY STOP AND TURN RIGHT INTO DURANDT STREET DROP OFF, PROCEED INTO KINGSWAY STREET TURN LEFT INTO HEALD STREET, DROP OFF, PROCEED AND JOIN EISELEN STREET,TURN LEFT INTO MBUSWENI STREET INTO DAVEYTON TAXI RANK DROP OFF AND LOAD AND RETURN BACK THE SAME ROUTE TO OAKMOOR EAST TAXI RANK.
- 7.1.1.1 OAKMOOR EAST TAXI RANK (Origin), KEMPTON PARK MAIN TAXI RANK (Destination) -GPEMMOCTS1801(1000J01001K600051800)FROM OAKMOOR EAST TAXI RANK LOAD, TURN RIGHT INTO PRETORIA ROAD, ALONG THE ROUTE DROP OFF AND LOAD, PROCEED STRAIGHT AND TURN LEFT INTO KRAAYENBRINK INTO KEMPTON PARK MAIN TAXI RANK DROP OFF AND LOAD AND RETURN BACK THE SAME ROUTE TO OAKMOOR EAST TAXI RANK.
- 7.1.1.1 OAKMOOR EAST TAXI RANK (Origin), KEMPTON PARK MAIN TAXI RANK (Destination) -GPEMMOCTS1801A1(1000J01001K600051801)FROM OAKMOOR EAST TAXI RANK LOAD, TURN RIGHT INTO PRETORIA ROAD DROP OFF AND LOAD, TURN LEFT INTO VLEI STREET DROP OFF AND LOAD, PROCEED INTO VELD STREET DROP OFF AND LOAD, TURN RIGHT INTO DANN ROAD DROP OFF AND LOAD, PROCEED AND TURN RIGHT INTO MONUMENT ROAD DROP OFF AND LOAD, TURN RIGHT INTO CENTRAL ROAD, TURN RIGHT INTO PRETORIA ROAD ALONG THE ROUTE DROP OFF AND LOAD, TURN LEFT INTO KRAAYENBRINK INTO KEMPTON PARK TAXI RANK, DROP OFF AND LOAD AND RETURN BACK THE SAME ROUTE TO OAKMOOR EAST TAXI RANK.
- 7.1.1.2 BIRCHLEIGH STATION(LAY-BEY) (Origin), CORNER QUININE STREET & MONUMENT STREET (KEMPTON PARK) (Destination) - GPEMMOCTS1802A1(1000JD1000JD00051802)FROM BIRCHEIGH STATION (LAY-BEY) LOAD, TURN LEFT INTO PRETORIA ROAD, PROCEED AND TURN RIGHT INTO VLEI STREET DROP OFF AND LOAD, TURN LEFT INTO VELD STREET DROP OFF AND LOAD, PROCEED INTO QUININE STREET OR BRAAMBOS STREET DROP OFF AND LOAD, TURN RIGHT INTO MONUMENT STREET DROP OFF AND LOAD PROCEED TO CORNER QUININE STREET & MONUMENT STREET DROP OFF AND LOAD, U-TURN, PROCEED ON MONUMENT STREET DROP OFF AND LOAD PROCEED AND TURN RIGHT INTO RIETFONTEIN ROAD, PROCEED STRAIGHT AND TURN LEFT BEUKES STREET DROP OFF AND LOAD, TURN RIGHT INTO PRETORIA ROAD DROP OFF AND LOAD, TURN LEFT INTO BIRCHLEIGH STATION (LAY-BEY).
- 7.1.1.2 BIRCHLEIGH STATION(LAY-BEY) (Origin), CORNER QUININE STREET & MONUMENT STREET (KEMPTON PARK) (Destination) GPEMMOCTS1802(1000JD1000JD00051803)FROM BIRCHLEIGH STATION (LAY-BEY) LOAD, TURN LEFT INTO PRETORIA ROAD, PROCEED AND TURN RIGHT INTO VLEI STREET DROP OFF AND LOAD, TURN LEFT INTO VELD STREET DROP OFF AND LOAD, PROCEED INTO QUININE STREET OR BRAAMBOS STREET DROP OFF AND LOAD, TURN RIGHT INTO MONUMENT STREET DROP OFF AND LOAD, TURN RIGHT INTO MONUMENT STREET DROP OFF AND LOAD, PROCEED TO CORNER QUININE STREET & MONUMENT STREET DROP OFF AND LOAD, PROCEED AND TURN RIGHT INTO RIETFONTEIN ROAD/ TURN LEFT INTO VLEI STREET DROP OFF AND LOAD PROCEED AND TURN RIGHT INTO RIETFONTEIN ROAD/ TURN LEFT INTO VLEI STREET DROP OFF AND LOAD, PROCEED AND TURN RIGHT INTO RIETFONTEIN ROAD/ TURN LEFT INTO VLEI STREET DROP OFF AND LOAD, PROCEED AND TURN RIGHT INTO POORT STREET DROP OFF AND LOAD, PROCEED AND TURN RIGHT INTO POORT STREET DROP OFF AND LOAD, PROCEED AND JOIN VELD STREET DROP OFF AND LOAD, TURN LEFT INTO VLEI STREET DROP OFF AND LOAD, TURN LEFT INTO PRETORIA ROAD DROP OFF AND LOAD, TURN LEFT INTO VLEI STREET DROP OFF AND LOAD, TURN LEFT INTO PRETORIA ROAD DROP OFF AND LOAD, TURN RIGHT INTO BIRCHLEIGH STATION (LAY-BEY).
- 7.1.1.2 BIRCHLEIGH TAXI RANK (Origin), VILLAGE CORNER ZUURFONTEIN ROAD AND ORANGE RIVER ROAD TEMPORARY ALLOCATED TAXI RANK (Destination) - GPEMM(MATA)1602A1(1001TC1001TB00054563)FROM BIRCHLEIGH TAXI RANK LOAD, TURN LEFT INTO MATUMI STREET, TURN RIGHT INTO VOSLOO STREET DROP OFF AND LOAD, PROCEED TURN LEFT OLIENHOUT STREET DROP OFF AND LOAD, TURN RIGHT INTO ELGIN ROAD DROP OFF AND LOAD, PROCEED STRAIGHT AND TURN RIGHT AT DE WIEKUS STREET DROP OFF AND LOAD, PROCEED AND JOIN KWARTEL STREET DROP OFF AND LOAD, TURN RIGHT MEEU STREET DROP OFF AND LOAD, TURN RIGHT INTO MARABU STREET DROP OFF AND LOAD, TURN RIGHT MEEU STREET DROP OFF AND LOAD, TURN RIGHT INTO MARABU STREET DROP OFF AND LOAD PROCEED AND TURN LEFT INTO MOOI RIVER ROAD DROP OFF AND LOAD, TURN LEFT INTO PONGOLA STREET DROP OFF AND LOAD, TURN LEFT INTO KWARTEL STREET DROP OFF AND LOAD, TURN LEFT INTO ORANGE RIVER ROAD DROP OFF AND LOAD, TURN LEFT INTO VILLAGE CORNER ZUURFONTEIN ROAD AND ORANJE RIVER ROAD TEMPORARY ALLOCATED TAXI RANK DROP OFF AND LOAD, RETURN BACK THE SAME ROUTE TO BIRCHLEIGH TAXI RANK.

- 7.1.1.2 BIRCHLEIGH TAXI RANK (Origin), VILLAGE CORNER ZUURFONTEIN ROAD AND ORANGE RIVER ROAD TEMPORARY ALLOCATED TAXI RANK (Destination) - GPEMM(MATA)1602(1001TC1001TB00054565)FROM BIRCHLEIGH TAXI RANK LOAD, TURN RIGHT INTO MATUMI STREET, TURN LEFT INTO UITSTERHOUT STREET, PROCEED STRAIGHT AND TURN LEFT INTO P91 DROP OFF AND LOAD, TURN RIGHT INTO MOOIRIVER STREET DROP OFF AND LOAD, PROCEED STRAIGHT AND TURN LEFT INTO PONGOLA DRIVE DROP OFF AND LOAD, TURN RIGHT INTO NAMAKWADUIF STREET DROP OFF AND LOAD, TURN LEFT INTO KROMBERG STREET DROP OFF AND LOAD, TURN RIGHT INTO WATERTRAPER STREET DROP OFF AND LOAD, TURN RIGHT INTO PIET MEVROU STREET DROP OFF AND LOAD, PROCEED AND TURN RIGHT INTO STREET DROP OFF AND LOAD, TURN RIGHT INTO EBONY STREET DROP OFF AND LOAD, PROCEED AND TURN LEFT BAXWOOD STREET DROP OFF AND LOAD, TURN RIGHT INTO ISIMOK STREET DROP OFF AND LOAD, RETURN BACK THE SAME ROUTE UNTIL PIET MEVROU STREET, PROCEED AND TURN RIGHT INTO GERANUIM STREET DROP OFF AND LOAD, TURN LEFT INTO KWARTEL STREET DROP OFF AND LOAD, PROCEED AND TURN RIGHT INTO BERGRIVIER STREET DROP OFF AND LOAD, TURN LEFT INTO WATERT, PROCEED AND TURN RIGHT INTO GERANUIM STREET DROP OFF AND LOAD, TURN LEFT INTO KWARTEL STREET DROP OFF AND LOAD, PROCEED AND TURN RIGHT INTO BERGRIVIER STREET DROP OFF AND LOAD, TURN LEFT INTO ORANGE RIVER ROAD PROCEED TO VILLAGE CORNER ZUURFONTEIN ROAD AND ORANGE ROAD TEMPORARY ALLOCATED TAXI RANK.
- 7.1.1.2 NORKEM PARK SHOPPING CENTRE TEMPORARY ALLOCATD TAXI RANK (Origin), KEMPTON PARK TEMPORARY ALLOCATED TAXI RANK (Destination) - GPEMM(MATA)1603(1001TD1001NH00054566)FROM NORKEM PARK SHOPPING CENTRE TEMPORARY ALLOCATED TAXI RANK LOAD, PROCEED INTO JAMES STREET, TURN RIGHT INTO QUINTUS VAN DER WALT STREET, TURN RIGHT INTO TENKWA STREET TURN LEFT MOOI FONTEIN ROAD DROP OFF AND LOAD, TURN RIGHT INTO STRYDOM ROAD, JOIN EMBREN STREET, TURN RIGHT INTO GETRUDE STREET, TURN LEFT INTO HERNOU STREET, TURN RIGHT INTO EMBEREN STREET TURN RIGHT INTO PONGOLA ROAD, TURN RIGHT INTO TOTAL DAVE, PROCEED STRAIGHT TO KROMBERG STREET, TURN RIGHT INTO WATER TRAPPEL STREET DROP OFF AND LOAD TURN RIGHT INTO PIET MY VROU TURN RIGHT INTO BAXWOOD STREET LEFT INTO EBONY STREET TURN LEFT INTO ISKHALI TURN RIGHT INTO ISIMUKU STREET AND RETURN BACK THE SAME ROUTE TO PIET MY VROU TURN RIGHT INTO GERANIUM STREET TURN LEFT INTO KWARTEL STREET, PROCEED TO JOIN DE WIEKUS ROAD PROCEED TO JOIN DUVENHUGE TURN LEFT INTO CR. SWART DRIVE TURN RIGHT TO OLD PRETORIA ROAD RETURN BACK THE SAME ROUTE TO KEMPTON CITY TEMPORARY ALLOCATED TAXI RANK.
- 7.1.1.2 BIRCHLEIGH TAXI RANK (Origin), VILLAGE CORNER ZUURFONTEIN ROAD AND ORANGE RIVER ROAD TEMPORARY ALLOCATED TAXI RANK (Destination) - GPEMM(MATA)1602A2(1001TC1001TB00054569)FROM BIRCHLEIGH TAXI RANK LOAD, TURN RIGHT INTO MATUMI STREET, TURN LEFT INTO UITSTERHOUT STREET, PROCEED STRAIGHT AND TURN LEFT INTO P91 DROP OFF AND LOAD, TURN RIGHT INTO MOOIRIVER STREET DROP OFF AND LOAD TURN RIGHT INTO JAMESWRIGHT STREET DROP OFF AND LOAD, TURN RIGHT INTO QUEENTAS VAN DER WALT STREET DROP OFF AND LOAD, PROCEED AND TURN RIGHT INTO TENKWA STREET DROP OFF AND LOAD, TURN LEFT INTO MOOIFONTEIN STREET DROP OFF AND LOAD, TURN RIGHT INTO STRYDOM STREET DROP OFF AND LOAD, TURN RIGHT INTO GETRUDE STREET DROP OFF AND LOAD, TURN LEFT INTO LYDIA STREET DROP OFF AND LOAD, TURN LEFT INTO HERMO STREET DROP OFF AND LOAD, TURN RIGHT INTO EMBRAN STREET DROP OFF AND LOAD, TURN RIGHT INTO PONGOLA RIVER STREET DROP OFF AND LOAD, TURN RIGHT INTO TOTALDAUIF STREET DROP OFF AND LOAD, PROCEED AND JOIN KROMBERG STREET DROP OFF AND LOAD, TURN RIGHT INTO PONGOLA STREET DROP OFF AND LOAD, TURN LEFT INTO KWARTEL STREET DROP OFF AND LOAD TURN RIGHT INTO BERGRIVER STREET DROP OFF AND LOAD, TURN LEFT INTO ORANGE RIVER ROAD DROP OFF AND LOAD, TURN LEFT INTO VILLAGE CORNER ZUURFONTEIN ROAD AND ORANGER RIVER ROAD TEMPORARY ALLOCATED TAXI RANK DROP OFF AND LOAD, RETURN BACK THE SAME ROUTE TO BIRCHLEIGH TAXI RANK.
- 7.1.1.2 VAN RIEBEECK(STATION ) TEMPORARY ALLOCATED TAXI RANK (Origin), VILLAGE CORNER ZUURFONTEIN ROAD AND ORANGE RIVER ROAD TEMPORARY ALLOCATED TAXI RANK (Destination) -GPEMM(MATA)1604(1001TF1001TB00054570)FROM VAN RIEBEECK PARK STATION TEMPORARY ALLOCATED TAXI RANK LOAD, TURN RIGHT INTO PANORAMA ROAD PROCEED AND JOIN SOUT PANS BERG TURN LEFT INTO DRAKENSBERG STREET ,TURN RIGHT INTO DE WIEKUS STREET TURN LEFT INTO BONTEBOK ROAD TURN RIGHT INTO STERGMAN STREET TURN LEFT INTO ORANGE RIVIER PROCEED STRAIGHT TO VILLAGE TAXI RANK RETURN SAME ROUTE
- 7.1.1.2 VAN RIEBEECK(STATION ) TEMPORARY ALLOCATED TAXI RANK (Origin), VILLAGE CORNER ZUURFONTEIN ROAD AND ORANGE RIVER ROAD TEMPORARY ALLOCATED TAXI RANK (Destination) -GPEMM(MATA)1604A1(1001TF1001TB00054571)FROM VAN RIEBEECK PARK STATION TEMPORARY ALLOCATED TAXI RANK LOAD, TURN RIGHT INTO PANORAMA ROAD TURN LEFT TO JOIN GREEN AVENUE DROP OFF AND LOAD TURN RIGHT OKKERNETT STREET DROP OFF AND LOAD TURN LEFT TO RIENET DROP OFF AND LOAD STREET PROCEED STRAIGHT TO FAMILY PICK N PAY DROP OFF AND LOAD RETURN BACK TO RIENET STREET PROCEED STRAIGHT TURN RIGHT TO P91 TURN LEFT TO BONTEBOK TURN RIGHT TO STEGMAN STREET TURN LEFT TO ORANGE RIVIER DROP OFF AND LOAD AND PROCEED STRAIGHT TO VILLAGE TAXI RANK RETURN SAME ROUTE .
- 7.1.1.2 VILLAGE CORNER ZUURFONTEIN ROAD AND ORANGE RIVER ROAD TEMPORARY ALLOCATED TAXI RANK (Origin), KAALFONTEIN RAILWAY STATION TEMPORARY ALLOCATED TAXI RANK (Destination) -GPEMM(MATA)1606(1001TB1001TG00054572)FROM VILLAGE CORNER ZUURFONTEIN ROAD AND ORANGE

RIVER ROAD TEMPORARY ALLOCATED TAXI RANK LOAD, TURN RIGHT INTO ORANGE RIVIER TURN RIGHT INTO KWARTEL STREET TURN LEFT TO P91, PROCEED STRAIGHT INTO PRETORIA ROAD TURN LEFT INTO SAM MULELE PROCEED INTO ESSELLEN PARK DROP OFF AND LOAD RETURN SAME ROUTE TO VILLAGE, JOIN PRETORIA ROAD TURN RIGHT INTO KAALFONTEIN RAILWAY STATION TEMPORARY ALLOCATED TAXI RANK DROP OFF AND LOAD RETURN BACK THE SAME ROUTE TO VILLAGE, CORNER ZUURFONTEIN ROAD AND ORANGE RIVER ROAD TEMPORARY ALLOCATED TAXI RANK.

- 7.1.1.2 VILLAGE CORNER ZUURFONTEIN ROAD AND ORANGE RIVER ROAD TEMPORARY ALLOCATED TAXI RANK (Origin), BIRCHLEIGH TAXI RANK (Destination) - GPEMM(MATA)1601(1001TB1001TC00054573)FROM VILLAGE CORNER ZUURFONTEIN ROAD AND ORANGE RIVER ROAD TEMPORARY ALLOCATED TAXI RANK LOAD, JOIN ORANGE RIVER ROAD DROP OFF AND LOAD PROCEED STRAIGHT AND TURN RIGHT INTO BERGRIVER ROAD DROP OFF AND LOAD, PROCEED AND JOIN KWARTEL STREET DROP OFF AND LOAD, PROCEED STRAIGHT AND TURN RIGHT INTO PONGOLA STREET DROP OFF AND LOAD, PROCEED TURN LEFT INTO KROMBEK STREET DROP OFF AND LOAD, PROCEED AND TURN RIGHT INTO NAMAKWADUIF STREET DROP OFF AND LOAD, PROCEED AND TURN LEFT INTO KAKETOE STREET DROP OFF AND LOAD, TURN LEFT INTO STORM STREET DROP OFF AND LOAD TURN RIGHT CALEDON STREET DROP OFF AND LOAD, TURN LEFT INTO CROCODILE STREET DROP OFF AND LOAD, PROCEED AND TURN RIGHT INTO TOTALDAVE STREET DROP OFF AND LOAD PROCEED AND JOIN PONGOLA RIVER DROP OFF AND LOAD, PROCEED AND TURN LEFT INTO EMBRAN STREET DROP OFF AND LOAD, PROCEED AND JOIN STRYDOM STREET DROP OFF AND LOAD TURN RIGHT AND JOIN PONGOLA RIVER DROP OFF AND LOAD, TURN LEFT MOOIFONTEIN STREET DROP OFF AND LOAD TURN RIGHT INTO P91, TURN LEFT UITSTER ROAD DROP OFF AND LOAD TURN RIGHT INTO MATUMI STREET DROP OFF AND LOAD TURN LEFT INTO BIRCHLEIGH TAXI RANK DROP OFF AND LOAD. RETURN BACK THE SAME ROUTE TO VILLAGE CORNER ZUURFONTEIN ROAD AND ORANGE RIVER ROAD TEMPORARY ALLOCATED TAXI RANK.
- 7.1.1.3 VILLAGE CORNER ZUURFONTEIN ROAD AND ORANGE RIVER ROAD TEMPORARY ALLOCATED TAXI RANK (Origin), ESSELEN PARK TEMPORARY ALLOCATED TAXI RANK (Destination) -GPEMM(MATA)1607(1001TB1001TH00054575)FROM VILLAGE CORNER ZUURFONTEIN ROAD AND ORANGE RIVER ROAD TEMPORARY ALLOCATED TAXI RANK LOAD, TURN RIGHT INTO ORANGE RIVER TURN RIGHT INTO BERG RIVER TURN LEFT INTO KWARTEL DROP OFF AND LOAD TURN RIGHT INTO PONGOLA STREET DROP OFF AND LOAD, TURN LEFT INTO KWARTEL DROP OFF AND LOAD AND JOIN TORTEL DUIF DRIVE TURN LEFT AND JOIN PONGOLA STREET, TURN LEFT INTO EMBEREN STREET, TURN LEFT INTO DE WALD STREET DROP OFF AND LOAD PROCEED TO LYDIA STREET, PROCEED STRAIGHT TO ESSELEN PARK TEMPORARY ALLOCATED TAXI RANK, DROP OFF AND LOAD RETURN BACK THE SAME ROUTE TO VILLAGE, CORNER ZUURFONTEIN ROAD AND ORANGE RIVER ROAD TEMPORARY ALLOCATED TAXI RANK.
- 7.1.1.3 Birch Acres (Kempton Park/Tembisa) (Origin), Bochum (Blouberg Rural) (Destination) -GPEMM(MATA)1608A4(1205LR52085Z10173347)BIRCH ACRES MALL TAXI RANK TURN RIGHT INTO ISIMUKU STR, TURN RIGHT INTO RESTSTINKWOOD STR, TURN LEFT INTO MUNII STR, PROCEED STRAIGHT ON MUNII STR, TURN LEFT INTO KROMBEK STR, JOIN TORTELDUIF STR, AND PROCEED STRAIGHT WITH TORTELDUIF STR, STOP STREET TURN LEFT INTO PONGOLA RIVIER DRIVE, TURN RIGHT INTO MOOIFONTEIN RD, AT ROBOT TURN LEFT INTO P91 RD, TURN LEFT INTO PRETORIA RD/M57 RD, TURN RIGHT INTO R25, TURN LEFT INTO R21, PROCEED INTO N1 HIGHWAY, DRIVE PAST MOOKGOPHONG ON R101, JOIN THABO MBEKI INTO N1 UNTIL INTO GROBLER STR, TURN LEFT INTO MARKET STR UNTIL INTO R527 THROUGH TO DENDRON, BOCHUM, ENDERMARK, KGOBOKANANG, VIVO, ALLDAYS AND RETUN. DROP OFF AND LOAD

RETURN ROUTE: SAME TO KAALFONTEIN STATION / BIRCH ACRES MALL

- 7.1.1.3 Birch Acres (Kempton Park/Tembisa) (Origin), NOORD (Johannesburg CBD) (Destination) -GPEMM(MATA)1607B(1205LR135KF810173337)BIRCH ACRES MALL TAXI RANK TURN RIGHT INTO ISIMUKU STR, TURN LEFT INTO ISIKALI STREET, TURN RIGHT INTO EBONY STREET, TURN RIGHT INTO TAMBOKIE STREET, TURN LEFT INTO PIET-MY-VROU AVENUE, PROCEED TO KWARTEL ROAD, TURN RIGHT INTO R25 TOWARDS JOHANNESBURG, TURN LEFT INTO N3, PROCEED AND JOIN R24 WEST TO JOHANNESBURG, PROCEED AND JOIN COMMISSIONER STREET, TURN RIGHT INTO TROYE STREET TO NOORD TAXI RANK AND TURN BACK THE SAME ROUTE.
- 7.1.1.3 Birch Acres (Kempton Park/Tembisa) (Origin), BOSMAN (Daspoort) (Destination) -GPEMM(MATA)1607A(1205LR136USR10173335)BIRCH ACRES MALL TAXI RANK, TURN RIGHT INTO ISIMUKU STR, TURN RIGHT INTO RESTSTINKWOOD STR, TURN LEFT INTO MUNII STR, PROCEED STRAIGHT ON MUNII STR, TURN LEFT INTO KROMBEK STR, JOIN TORTELDUIF STR, AND PROCEED STRAIGHT WITH TORTELDUIF STR, STOP STREET TURN LEFT INTO PONGOLA RIVIER DRIVE, TURN RIGHT INTO MOOIFONTEIN RD, AT ROBOT TURN LEFT INTO P91 RD, TURN LEFT INTO PRETORIA RD/M57 RD, TURN RIGHT INTO R25, TURN LEFT INTO R21, PROCEED AND JOIN VADERWALDT STREET, PROCEED AND JOIT PRISLOO STREET OFFLOAD AND LOAD AT ANDRIES AND BOSMAN STRRET.

1) AOGPGP0125404 2) VP MTHEMBU 70012056400803) 394 LEKANENG SECTION, TEMBISA, EKURHULENI,

6 4) not available New OL

6)

1632 KEMPTON PARK TAXI ASSOCIATION 5) 1 x 15 (Seating) Gazette Number: EKU - New App 31 (10 Sep 2018)

7.1.) Proposed List of Routes

7.1.1.) Minibus taxi-type service

- 7.1.1.1. KEMPTON PARK HOLDING AREA TEMPORARY ALLOCATED TAXI RANK (Origin), POMONA CORNER HIGH STREET AND THOMAS STREET TEMPORARY ALLOCATED TAXI RANK (Destination) -GPEMMKPTA1410(1001TJ1001TR00054650)FROM KEMPTON PARK HOLDING TEMPORARY ALLOCATED TAXI RANK LOAD TURN RIGHT INTO PRETORIA ROAD TURN LEFT INTO PARK STREET TURN RUGHT LANGENHOVEN STREET TURN LEFT INTO ALBATROS PROCEED STRAIGHT TO POMONA ROAD DROP OFF AND LOAD PROCEED STRAIGHT TO 3RD AVENUE PROCEED STRAIGHT TO ELM ROAD TURN RIGHT INTO GLEN GORIE STREET PROCEED TO BENONI TURN RIGHT INTO QUEENSBERY STREET DROP OFF AND LOAD, PROCEED AND TURN LEFT AT THOMAS DROP OFF AND LOAD TURN RIGHT OR LEFT INTO HIGH ROAD DROP OFF AND LOAD PROCEED ON LEFT ON HIGH ROAD TURN RIGHT INTO GREAT NORTH TURN LEFT INTO POMONA ROAD TO JOIN ALBATROS TURN RIGHT CIPRESS STREET AND TURN LEFT TO JOIN PARK STREET OR TURN RIGHT INTO GLADIATOR AND TURN LEFT TO JOIN PARK TURN RIGHT AT PRETORUIS STREET AND LEFT INTO KEMPTON PARK HOLDING AREA.
- 7.1.1.2. KEMPTON PARK HOLDING AREA TEMPORARY ALLOCATED TAXI RANK (Origin), BOKSBURG DUNSWART TAXI RANK (Destination) - GPEMMKPTA1412A1(1001TJ1001TN00054655)FROM KEMPTON PARK HOLDING AREA TEMPORARY ALLOCATED TAXI RANK LOAD TURN RIGHT INTO PRETORIA ROAD TURN LEFT INTO PARK STREET, TURN RIGHT INTO GLADIATOR STREET/ CYPRESS/ LANGENHOVEN STREET TURN RIGHT INTO ALBATROS STREET DROP OFF AND LOAD ALONG THE ROUTE PROCEED STRAIGHT AND TURN AND RIGHT INTO GREAT NORTH TURN RIGHT INTO ATLAS ROAD DROP OFF AND LOAD PROCEED STRAIGHT AND TURN LEFT AND RIGHT INTO MAIN REEF ROAD INTO DUNSWART DROP OFF AND LOAD.
- 7.1.1.3. KEMPTON PARK HOLDING AREA TEMPORARY ALLOCATED TAXI RANK (Origin), JOHANNESBURG CORNER DE VILLIERS STREET AND CLAIM STREET TEMPORARY ALLOCATED TAXI RANK (Destination) -GPEMMKPTA1404A1(1001TJ1001TS10054656)FROM KEMPTON PARK HOLDING AREA TEMPORARY ALLOCATED TAXI RANK LOAD, TURN LEFT INTO PRETORIA ROAD, PROCEED AND TURN RIGHT CENTRAL AVENUE, PROCEED AND JOIN VOORTREKKER ROAD, PROCEED AND TURN RIGHT INTO R21, PROCEED STRAIGHT AND JOIN R24, PROCEED AND JOIN N12, PROCEED AND JOIN BROADWAY ROAD DROP OFF, PROCEED AND JOIN KITCHENER AVENUE DROP OFF, PROCEED AND JOIN BEZEDUINHOUT ROAD DROP OFF, PROCEED AND JOIN COMMISSIONER STREET DROP OFF, AND TURN RIGHT INTO TROYE STREET DROP OFF, PROCEED AND JOIN TWIST STREET DROP OFF, TURN RIGHT INTO NOORD STREET DROP OFF, TURN RIGHT INTO JOHANNESBURG CORNER DE VILLIERS STREET AND CLAIM STREET TEMPORARY ALLOCATED TAXI RANK DROP OFF AND LOAD.

RETURN: FROM JOHANNESBURG CORNER DE VILLIERS STREET AND CLAIM STREET TEMPORARY ALLOCATED TAXI RANK, PROCEED AND INTO CLAIM STREET AND TURN LEFT INTO MARKET STREET, RETURN BACK THE SAME ROUTE UNTIL R24, TURN LEFT INTO BARBARA ROAD, TURN BARBARA ZONE ROAD DROP OFF AND LOAD, PROCEED AND JOIN ANDRE GREYVENSTEIN STREET DROP OFF AND LOAD, TURN LEFT INTO YORK STREET DROP OFF AND LOAD PROCEED AND JOIN PRETORIA ROAD DROP OFF AND LOAD, TURN LEFT INTO KEMPTON PARK HOLDING AREA TEMPORARY ALLOCATED TAXI RANK.

- 7.1.1.4. KEMPTON PARK HOLDING AREA TEMPORARY ALLOCATED TAXI RANK (Origin), BRAKPAN TAXI RANK (Destination) - GPEMMKPTA1413(1001TJ1001O700054653)FROM KEMPTON PARK HOLDING AREA TEMPORARY ALLOCATED TAXI RANK LOAD TURN LEFT INTO PRETORIA ROAD ,TURN RIGHT INTO CENTRAL AVENUE JOIN VOORTREKKER STREET JOIN R21 PROCEED STRAIGHT TO JOIN N2 TURN LEFT INTO N12 PROCEED STRAIGHT TURN RIGHT INTO SNAKE ROAD,TURN LEFT INTO M46 ROAD PROCEED STRAIGHT DROP OFF AND LOAD ALONG THE ROUTE TURN LEFT INTO BRAKPAN ROAD PROCEED STRAIGHT TO STATION ROAD DROP OFF AND LOAD AT BRAKPAN TAXI RANK AND RETURN BACK SAME ROUTE.
- 7.1.1.5. KEMPTON PARK HOLDING AREA TEMPORARY ALLOCATED TAXI RANK (Origin), BOKSBURG DUNSWART TAXI RANK (Destination) - GPEMMKPTA1412(1001TJ1001TN00054654)FROM KEMPTON PARK HOLDING AREA TEMPORARY ALLOCATED TAXI RANK LOAD TURN LEFT INTO PRETORIA ROAD TURN RIGHT INTO CENTRAL AVENUE TO JOIN VOORTREKKER ROAD, JOIN R21 PROCEED STRAIGHT TO JOIN RIETFONTEIN DROP OFF AND LOAD AT EAST RAND MALL PROCEED STRAIGHT AND DROP OFF ALONG THE ROAD TURN LEFT INTO CARSON STREET TO JOIN MAIN REEF ROAD INTO THE DUNSWART TAXI RANK, RETURN ON R21 TURN LEFT INTO GRIFFITHS STREET DROP OFF TURN RIGHT INTO PRETORIA ROAD DROP OFF PROCEED TO YORK STREET PROCEED STRAIGHT TO PRETORIA ROAD TURN LEFT INTO A HOLDING AREA.
- 7.1.1.6. KEMPTON PARK HOLDING AREA TEMPORARY ALLOCATED TAXI RANK (Origin), DAVEYTON SQUARE TAXI RANK (Destination) - GPEMMKPTA1416(1001TJ1001TP00054651)FROM KEMPTON PARK HOLDING AREA TEMPORARY ALLOCATED TAXI RANK LOAD TURN RIGHT INTO PRETORIA ROAD TURN LEFT INTO PARKS ROAD (3 OPTIONS) GLADIATOR, CYPRESS AND LANGENHOVEN TURN RIGHT INTO ALBATROS PROCEED 103

STRAIGHT INTO POMONA ROAD PROCEED TO 3RD AVENUE PROCEED STRAIGHT INTO ELM ROAD PROCEED STRAIGHT INTO BIRCH ROAD TURN LEFT INTO ZESFONTEIN ROAD TURN RIGHT INTO GELDENHUIS ROAD TURN RIGHT INTO KERK STREET TURN LEFT INTO LURIE STREET PROCEED STRAIGHT TO JOIN TURTON PROCEED STRAIGHT TO ESSELEN TURN RIGHT INTO EMBUSWENI TO JOIN DAVEYTON SQUARE TAXI RANK DROP OFF AND LOAD, AND RETURN BACK SAME ROUTE TO ISANDO/CROWN CORK TAXI RANK AT FOUNDARY ROAD.

7.1.1.7. KEMPTON PARK HOLDING AREA TEMPORARY ALLOCATED TAXI RANK (Origin), ALEXANDRA (WYNBERG) CORNER 4TH STREET AND NORTH STREET (Destination) - GPEMMKPTA1414(1001TJ1001TT10054652)FROM KEMPTON PARK HOLDING AREA TEMPORARY ALLOCATED TAXI RANK LOAD TURN RIGHT INTO PRETORIA TURN RIGHT INTO PLEIN ST6REET TURN RIGHT INTO ZUURFONTEIN ROAD LEFT INTO PARKLAND ROAD LEFT INTO MODDERFONTEIN PROCEED STRAIGHTDROP OFF AND LOAD RIGHT INTO WORDS WORTH PROCEED TO MAIN ROAD PROCEED STRAIGHT INTO CUNNING ROAD DROP OFF AND LOAD PROCEDE STRAIGHT TURN LEFT INTO WYNBERG/ LONDON ROAD PROCEED STRAIGHT TO ARKWRIGHT TURN RIGHT INTO 3RD STREET TURN L EFT DROP OFF AND LOAD AND TURN RIGHT INTO 4TH STREET PROCEED TO ALEXANDRA (WYNBERG) CORNER 4TH STREET AND NORTH STREET.

#### ALTERNATIVE ROUTE:

FROM CUNNING ROAD PROCEED STRAIGHT TO 13TH AVENUE DROP OFFR AND LOAD TURN LEFT INTO ROOSEVELDT DROP OFF ALONG THE ROUTE, TURN RIGHT INTO 1ST AVENUE TURN LEFT INTO 2ND STREET TURN LEFT AND TURN RIGHT INTO 4TH STREET AT THE TAXI RANK DROP OFF AND LOAD RETURN SAME ROUTE.

7.1.1.8. KEMPTON PARK HOLDING AREA TEMPORARY ALLOCATED TAXI RANK (Origin), JOHANNESBURG CORNER DE VILLIERS STREET AND CLAIM STREET TEMPORARY ALLOCATED TAXI RANK (Destination) - GPEMMKPTA1404(1001TJ1001TS10054659)FROM KEMPTON PARK HOLDING AREA TEMPORARY ALLOCATED TAXI RANK LOAD, TURN LEFT INTO PRETORIA ROAD, PROCEED AND TURN RIGHT CENTRAL ROAD, PROCEED AND JOIN VOORTREKKER ROAD, PROCEED AND TURN RIGHT INTO R21, PROCEED STRAIGHT AND JOIN R24, PROCEED AND JOIN N12, PROCEED AND JOIN BROADWAY ROAD DROP OFF, PROCEED AND JOIN KITCHENER AVENUE DROP OFF, PROCEED AND JOIN BEZEDUINHOUT ROAD DROP OFF, PROCEED AND JOIN KITCHENER AVENUE DROP OFF, PROCEED AND TURN RIGHT INTO TROYE STREET DROP OFF, PROCEED AND JOIN TWIST STREET DROP OFF, AUTURN RIGHT INTO TROYE STREET DROP OFF, PROCEED AND JOIN TWIST STREET DROP OFF, TURN RIGHT INTO NOORD STREET DROP OFF, TURN RIGHT INTO JOHANNESBURG CORNER DE VILLIERS STREET AND CLAIM STREET TEMPORARY ALLOCATED TAXI RANK DROP OFF AND LOAD.

IN RETURN: FROM JOHANNESBURG CORNER DE VILLIERS STREET AND CLAIM STREET TEMPORARY ALLOCATED TAXI RANK, PROCEED AND INTO CLAIM STREET AND TURN LEFT INTO MARKET STREET, RETURN BACK THE SAME ROUTE TO KEMPTON PARK HOLDING AREA TEMPORARY ALLOCATED TAXI RANK.

7.1.1.9. KEMPTON PARK MAIN TAXI RANK (Origin), TEMBISA HOSPITAL TAXI RANK(MAIN LINE) (Destination) -GPEMMKPTA1402A1(1001N71001SE00054660)FROM KEMPTON PARK MAIN TAXI RANK LOAD, INTO KRAAYENBRINK STREET, TURN LEFT INTO PRETORIA ROAD, PROCEED ALONG THE ROUTE DROP OFF AND LOAD, PROCEED STRAIGHT AND TURN LEFT INTO TEMBISA NEW ROAD ALONG THE ROUTE DROP OFF AND LOAD, PROCEED AND JOIN RUTH FIRST DROP OFF AND LOAD, TURN RIGHT INTO ZEPH MOTHOPENG ALONG THE ROUTE DROP OFF AND LOAD, PROCEED AND JOIN GRIFFITHS MXENGE STREET DROP OFF AND LOAD, PROCEED AND JOIN GRIFFITHS MXENGE STREET DROP OFF AND LOAD, PROCEED AND TURN RIGHT INTO FLINT MAZIBUKO STREET DROP OFF AND LOAD, PROCEED INTO TEMBISA HOSPITAL TAXI RANK AT CORNER FLINT MAZIBUKO STREET DROP OFF AND LOAD.

RETURN ROUTE : FROM TEMBISA HOSPITAL TAXI RANK AT CORNER FLINT MAZIBUKO AND SAMORA MACHEL STREET, JOIN SAMORA MACHEL, TURN RIGHT INTO REV RTJ NAMANE STREET ALONG THE ROUTE DROP OFF AND LOAD, RETURN BACK THE SAME ROUTE TO KEMPTON PARK MAIN TAXI RANK.

- 7.1.1.1 KEMPTON PARK HOLDING AREA TEMPORARY ALLOCATED TAXI RANK (Origin), IMPALA TEMPORARY ALLOCATED TAXI RANK (Destination) - GPEMMKPTA1405(1001TJ1001TK00054657)FROM KEMPTON PARK HOLDING AREA TEMPORARY ALLOCATED TAXI RANK LOAD, TURN LEFT INTO PRETORIA ROAD, PROCEED AND TURN RIGHT CENTRAL AVENUE, PROCEED AND JOIN VOORTREKKER ROAD, PROCEED AND TURN LEFT TO JOIN R21, PROCEED STRAIGHT AND TURN LEFT AND TURN RIGHT INTO ATLAS ROAD DROP OFF AND LOAD,TURN RIGHT AND PROCEED STRAIGHT AND TURN RIGHT INTO BONAERO DRIVE, TURN RIGHT AND MAKE A U- TURN , DROP OFF AND LOAD AT SAFAIR FACTORY TURN RIGHT AT JMB HERTZOG PROCEED STRAIGHT AND JOIN TEMPEL HOF SOUTH AND TURN RIGHT INTO ALTLAS TURN RIGHT INTO DENEL AVIATION ,TURN RIGHT INTO ATLAS ROAD ,TURN LEFT INTO FINCH ROAD DROP OFF AND LOAD ,TURN RIGHT INTO REIER ROAD DROP OFF AND LOAD, PROCEED TO JOIN MERCURY STREET, TURN RIGHT INTO ATLAS DROP OFF AND LOAD AT IMPALA TEMPORARY ALLOCATED TAXI RANK RETURN BACK TO JOIN ATLAS ROAD,TURN RIGHT AND TURN LEFT INTO GREAT NORTH PROCEED STRAIGHT AND TURN LEFT TO JOIN POMONA ROAD PROCEED AND JOIN ALBATROS TURN RIGHT CIPRESS STREET AND TURN LEFT TO JOIN PARK STREET OR TURN RIGHT INTO GLADIATOR AND TURN LEFT TO JOIN PARK STREET OR TURN RIGHT INTO GLADIATOR AND TURN LEFT TO JOIN PARK STREET OR TURN RIGHT INTO GLADIATOR AND TURN LEFT TO JOIN PARK STREET OR TURN RIGHT INTO GLADIATOR AND TURN LEFT TO JOIN PARK STREET OR TURN RIGHT INTO GLADIATOR AND TURN LEFT TO JOIN PARK STREET OR
- 7.1.1.1 ISANDO CROWN CORK TAXI RANK (Origin), KEMPTON PARK HOLDING AREA TEMPORARY ALLOCATED TAXI 104

RANK (Destination) - GPEMMKPTA1417(1001TM1001TJ00054658)FROM KEMPTON PARK HOLDING AREA TEMPORARY ALLOCATED TAXI RANK LOAD, TURN LEFT INTO PRETORIA ROAD, PROCEED AND TURN RIGHT CENTRAL AVENUE, PROCEED AND JOIN VOORTREKKER ROAD, PROCEED AND TURN RIGHT INTO R21, PROCEED STRAIGHT AND JOIN R24, PROCEED AND JOIN N12, PROCEED AND JOIN BROADWAY ROAD DROP OFF, PROCEED AND JOIN KITCHENER AVENUE DROP OFF, PROCEED AND JOIN BEZEDUINHOUT ROADD DROP OFF, PROCEED AND JOIN COMMISSIONER STREET DROP OFF, AND TURN RIGHT INTO TROYE STREET DROP OFF, PROCEED AND JOIN TWIST STREET DROP OFF, TURN RIGHT INTO NOORD STREET DROP OFF, TURN RIGHT INTO JOHANNESBURG CORNER DE VILLIERS STREET AND CLAIM STREET TEMPORARY ALLOCATED TAXI RANK DROP OFF AND LOAD.

RETURN: FROM JOHANNESBURG CORNER DE VILLIERS STREET AND CLAIM STREET TEMPORARY ALLOCATED TAXI RANK, PROCEED AND INTO CLAIM STREET AND TURN LEFT INTO MARKET STREET,

RETURN BACK THE SAME ROUTE UNTIL R24, TURN LEFT INTO BARBARA ROAD, TURN BARBARA ZONE ROAD DROP OFF AND LOAD, PROCEED AND JOIN ANDRE GREYVENSTEIN STREET DROP OFF AND LOAD, TURN LEFT INTO YORK STREET DROP OFF AND LOAD PROCEED AND JOIN PRETORIA ROAD DROP OFF AND LOAD, TURN LEFT INTO KEMPTON PARK HOLDING AREA TEMPORARY ALLOCATED TAXI RANK.

7.1.1.1 KEMPTON PARK MAIN TAXI RANK (Origin), Thohoyandou (Thohayandou) (Destination) -GPEMMKPTA1426-IV(1001N75209HL10186308)VENDA TAXI RANK (MVUSULUDZO) DESCRIPTION: FROM KEMPTON PARK TAXI RANK JOIN PRETORIA ROAD TURN LEFT JOIN R21, TURN RIGHT INTO N1 PROCEED STRAIGHT INTO KRANSKOP TOLL GATE PROCEED STRAIGHT INTO GROBLER STREET TURN LEFT INTO MARKS STREET PROCEED STRAIGHT AND JOIN LANDROS MARE TURN RIGHT INTO N1 PASS BOTLOKWA TAXI RANK DROP OFF AND PROCEED STRAIGHT ON N1 TO MAKHADO TAXI RANK DOP OFF TURN RIGHT AND JOIN R524 TO THOHOYANDOU TURN LEFT INTO MAIN ROAD TURN RIGHT INTO THE DEPARTMENT OF LABOUR TURN LEFT INTO MVUSULUDZO TAXI RANK DROP

OFF AND LOAD RETURN BACK THE SAME ROUTE TO OAKMOOR WEST TAXI

7.1.1.1 KEMPTON PARK HOLDING AREA TEMPORARY ALLOCATED TAXI RANK (Origin), Acornhoek (Bushbuckridge Rural) (Destination) - GPEMMKPTA1423INP(1001TJ8209C110184575)FROM KEMPTON PARK HOLDING AREA TURN RIGHT TO CENTRAL AVENUE STRAIGHT TO JOIN R21 TURN RIGHT ATLAS ROAD AND TURN LEFT TO JOIN N12 HIGHWAY STRAIGHT TO WITBANK AND STRAIGHT TO BELFAST AND TURN LEFT TO R33 AND TURN RIGHT TO R540 DULLSTROOM AND TURN LEFT TO MASHISHI VOORTREKKER STREET TURN RIGHT TO DECLERO STREET AND PROCEED STRAIGHT TO LYDENBURG AND PROCEED STRAIGHT TO R36 OHRIGSTAD TURN RIGHT TO R53 STRAIGHT TO ACORNHOEK TAXI RANK AND RETURN THE SAME ROUTE.

7.1.1.1 KEMPTON PARK HOLDING AREA TEMPORARY ALLOCATED TAXI RANK (Origin), Witbank (Witbank) (Destination) -GPEMMKPTA1410A1INP(1001TJ8203FF10184570) FROM KEMPTON PARK HOLDING AREA TURN RIGHT TO CENTRAL AVENUE STRAIGHT TO JOIN R21 TURN RIGHT TO JOIN ATLAS ROAD TURN LEFT TO JOIN N12, PROCEED AND OFFRAMP INTO R555, TURN RIGHT INTO MAIN STREET AND PROCEED STRAIGHT TO WITBANK TAXI RANK AND RETURN TO THE SAME.

- 7.1.1.1 KEMPTON PARK HOLDING AREA TEMPORARY ALLOCATED TAXI RANK (Origin), Lebowakgomo (Lepelle-Nkumpi Rural) (Destination) - GPEMMKPTA1421INP(1001TJ52097V10184573)FROM KEMPTON PARK HOLDING AREA TURN RIGHT TO CENTRAL AVENUE STRAIGHT TO JOIN R21 PROCEED STRAIGHT TURN RIGHT TO M87 PROCEED STRAIGHT AND TURN RIGHT TO R50 BAPSFONTEIN TURN LEFT R25 PROCEED STRAIGHT TURN LEFT TO R568 ENKANDUSTRIA PROCEED STRAIGHT TO KWA-MHLANGA TURN RIGHT TO JOIN MOLOTO ROAD PROCEED STRAIGHT TO MARBLE HULL TURN LEFT YO R518 PROCEED STRAIGHT TO MOLETLANE VILLAGE DISCO RANK, PROCEED STRAIGHT TURN RIGHT TO LEBOWAKGOMO AND STRAIGHT TO PODINGWANE 1&2 AND RETURN TO THE SAME ROUTE.
- 7.1.1.1 KEMPTON PARK HOLDING AREA TEMPORARY ALLOCATED TAXI RANK (Origin), Kwamhlanga NU (Kwamahlanga) (Destination) - GPEMMNKPTA1420INP(1001TJ8201D510184572)FROM KEMPTON PARK HOLDING AREA TURN RIGHT TO CENTRAL AVENUE STRAIGHT TO JOIN R21 PROCEED STRAIGHT TURN RIGHT TO JOIN N1 HIGHWAY PROCEED STRAIGHT TURN RIGHT TO ZAMBESI DRIVE AND TURN LEFT TO JOIN MOLOTO ROAD AND PROCEED STRAIGHT TO KWA-MHLANGA TAXI RANK AND RETURN THE SAME ROUTE.
- 7.1.1.1 KEMPTON PARK HOLDING AREA TEMPORARY ALLOCATED TAXI RANK (Origin), Bushbuckridge (Bushbuckridge Rural) (Destination) - GPEMMKPTA1422INP(1001TJ820AMP10184574)FROM KEMPTON PARK HOLDING AREA TURN RIGHT TO CENTRAL AVENUE STRAIGHT TO JOIN R21 PROCEED STRAIGHT TURN RIGHT TO M87 PROCEED

STRAIGHT AND TURN RIGHT TO R50 BAPSFONTEIN TURN LEFT R25 PROCEED STRAIGHT TO BRONKHORSPRUIT TURN RIGHT TO JOIN N4 HIGH WAY PROCEED STRAIGHT TO WITBANK AND PROCEED STRAIGHT TO BELFAST PROCEED STRAIGHT TO NELSPRUIT AND TURN LEFT TO R40 STRAIGHT TO HAZEYVIEW AND STRAIGHT TO BUSHBUCKRIDGE PROCEED STRAIGHT TO ACORNHOEK TAXI RANK AND RETURN THE SAME ROUTE.

- 7.1.1.1 KEMPTON PARK HOLDING AREA TEMPORARY ALLOCATED TAXI RANK (Origin), PIETERSBURG RSA TAXI RANK (Destination) - GPEMMKPTA1424INP(1001TJ50022Y10184576)FROM KEMPTON PARK HOLDING AREA TURN RIGHT TO CENTRAL AVENUE STRAIGHT TO JOIN R21, PROCEED STRAIGHT TO MOKOPANE, PROCEED STRAIGHT TO NABOOM SPRUIT AND PROCEED STRAIGHT TO POTGIETERSRUS PROCEED STRAIGHT TO PIETERSBURG PICK N PAY TAXI RANK AND RETURN THE THE SAME ROUTE.
- 7.1.1.1 KEMPTON PARK MAIN TAXI RANK (Origin), Schoemansdal (Nkomazi Rural) (Destination) -GPEMMKPTA1426INP(1001N78207AA10186167)FROM KEMPTON PARK MAIN TAXI RANK, PRETORIA ROAD TO SCHOEMANSDAL JUNCTION SHOPPING PLAZA TAXI RANK IN MPUMALANGA PROVINCE.

FROM KEMPTON PARK MAIN TAXI RANK PRETORIA ROAD, TURN RIGHT CENTRAL AVE AND JOIN R21 FREE WAY OFF RAMP INTO ATLAS ROAD, PROCEED STRAIGHT AND TURN LEFT INTO N12 WITBANK FREE WAY, PROCEED STRAIGHT INTO N4 MIDDLEBURG TOLL ROUTE PROCEED STRAIGHT AND PASS MACHADO TOLL GATE INTO N4 ROUTE AND PASS NELSPRUIT CBD, CROSS OVER R40 INTO SAMORA MICHEL DRIVE, PROCEED INTO N4 PASS KANYAMAZANE AND MATSULA OFF RAMP INTO KHOMAZI TOLL PLAZA GATE STRAIGHT WITH N4 PASS MALELANA AIR STREET AND DROP OFF PROCEED AND TURN LEFT INTO JEPPES REEF R570, PROCEED STRAIGHT TO SCHOEMANSDAL JUNCTION SHOPPING PLAZA TAXI RANK, DROP OFF AND LOAD AS PER ARRANGEMENT AND RETURN WITH THE SAME ROUTE TO KEMPTON PARK TAXI RANK.

7.1.1.2 KEMPTON PARK MAIN TAXI RANK (Origin), Schoemansdal (Nkomazi Rural) (Destination) -GPEMMKPTA1426-INP(1001N78207AA10186168)FROM KEMPTON PARK MAIN TAXI RANK, PRETORIA ROAD TO SCHOEMANSDAL JUNCTION SHOPPING PLAZA TAXI RANK IN MPUMALANGA PROVINCE.

FROM KEMPTON PARK MAIN TAXI RANK PRETORIA ROAD, TURN RIGHT CENTRAL AVE AND JOIN R21 FREE WAY OFF RAMP INTO ATLAS ROAD, PROCEED STRAIGHT AND TURN LEFT INTO N12 WITBANK FREE WAY, PROCEED STRAIGHT INTO N4 MIDDLEBURG TOLL ROUTE PROCEED STRAIGHT AND PASS MACHADO TOLL GATE INTO N4 ROUTE AND PASS NELSPRUIT CBD, CROSS OVER R40 INTO SAMORA MICHEL DRIVE, PROCEED INTO N4 PASS KANYAMAZANE AND MATSULA OFF RAMP INTO KHOMAZI TOLL PLAZA GATE STRAIGHT WITH N4 PASS MALELANA AIR STREET AND DROP OFF PROCEED AND TURN LEFT INTO JEPPES REEF R570, PROCEED STRAIGHT TO SCHOEMANSDAL JUNCTION SHOPPING PLAZA TAXI RANK, DROP OFF AND LOAD AS PER ARRANGEMENT AND RETURN WITH THE SAME ROUTE TO KEMPTON PARK TAXI RANK.

- 7.1.1.2 KEMPTON PARK MAIN TAXI RANK (Origin), RABIE RIDGE TAXI RANK (Destination) -GPEMMKPTA1401(1001N71001TI00054669)FROM KEMPTON PARK MAIN TAXI RANK LOAD, TURN LEFT INTO PRETORIA ROAD PROCEED AND TURN LEFT INTO C.R SWART, PROCEED STRAIGHT AND JOIN ZUURFONTEIN ROAD ALONG THE ROUTE DROP OFF AND LOAD, PROCEED STRAIGHT AND TURN LEFT INTO MODDERFONTEIN ROAD DROP OFF, PROCEED AND TURN RIGHT INTO RIETDUIKER ROAD DROP OFF, TURN LEFT KRAAI STREET DROP OFF, TURN LEFT INTO RABIE RIDGE TAXI RANK, DROP OFF AND LOAD RETURN BACK THE SAME ROUTE TO KEMPTON PARK MAIN TAXI RANK.
- 7.1.1.2 KEMPTON PARK MAIN TAXI RANK (Origin), TEMBISA HOSPITAL TAXI RANK(MAIN LINE) (Destination) -GPEMMKPTA1402(1001N71001SE00054670)FROM KEMPTON PARK MAIN TÀXI RANK LOAD, TURN LEFT INTO PRETORIA ROAD PROCEED AND TURN LEFT INTO C.R SWART, PROCEED STRAIGHT AND JOIN ZUURFONTEIN ROAD ALONG THE ROUTE DROP OFF AND LOAD, PROCEED STRAIGHT AND JOIN ANDREW MAPHETHU DRIVE DROP OFF AND LOAD, PROCEED ON ANDREW MAPHETHU ALONG THE ROUTE PASS THE FOLLOWING PLACES: MTHAMBEKA, SANGWENI, THITENG, LEKANENG, MPHO, ISIVANA, ISIZIBA, ENDULWENI ALONG THE ROUTE DROP OFF AND LOAD, PROCEED AND TURN RIGHT INTO HLAHLANDLELA STREET DROP OFF PROCEED AND TURN RIGHT INTO SAM MOLELE STREET DROP OFF. PROCEED AND TURN RIGHT INTO BRIAN MAZIBUKO DRIVE DROP OFF, PROCEED STRAIGHT UNTIL T-JUNCTION TURN RIGHT INTO REV RTJ NAMANE DRIVE DROP OFF AND LOAD, PROCEED TURN LEFT INTO RUTH FIRST STREET DROP OFF AND LOAD, PROCEED TURN RIGHT INTO ZEPH MOTHOPENG STREET DROP OFF AND LOAD, PROCEED AND JOIN GRIFFITHS MXENGE STREET DROP OFF AND LOAD, PROCEED AND TURN RIGHT INTO FLINT MAZIBUKO STREET DROP OFF AND LOAD, PROCEED INTO TEMBISA HOSPITAL TAXI RANK AT CORNER FLINT MAZIBUKO STREET AND SAMORA MACHEL STREET DROP OFF AND LOAD. IN RETURN: FROM TEMBISA HOSPITAL TAXI RANK AT CORNER FLINT MAZIBUKO AND SAMORA MACHEL STREET, TURN RIGHT INTO REV RTJ NAMANE AND RETURN BACK THE SAME ROUTE TO KEMPTON PARK MAIN TAXI RANK.
- 7.1.1.2 KEMPTON PARK MAIN TAXI RANK (Origin), MIDRAND MAIN TAXI RANK (Destination) -GPEMMKPTA1411(1001N71001KO10054671)FROM KEMPTON PARK MAIN TAXI RANK LOAWD TURN RIGHT INTO KRAAYENBRINK TURN LEFT INTO PRETORIA OLD TURN LEFT INTO C.R.SWART PROCEED STRAIGHT IN TO

ZUURFONTEIN TURN LEFT INTO ALLANDALE ROAD TURN RIGHT INTO R101 TURN LEFT INTO SUTTIE ROAD PROCEED STRAGHT TO JOIN JAMES STREET TURN RIGHT INTO OLD PRETORIA ROAD DROP OFF AND LOAQD PROCEED STRAIGHT AND TURN RIGHT INTO SOUTH STREET AND TURN LEFT INTO MARKET STREET TO MIDRAND TAXI RANK RETURN BACK SAME ROUTE.

- 7.1.1.2 TEMBISA HOSPITAL TAXI RANK(MAIN LINE) (Origin), SPARTAN INDUSTRIAL AREA CORNER FITTER AND GREEN ROAD (Destination) - GPEMMKPTA1408(1001SE1001TL00054672)FROM TEMBISA HOSPITAL LOAD TURN RIGHT INTO SAMORA MARCHEL TURN RIGHT INTO REVEREND NAMANI (3 OPTIONS) MAINLINE, STRAGHT LINE & RABASOTHO LINE TURN LEFT AND RIGHT INTO ANDREW MAPHETHO DRIVE PROCEED AND JOIN ZUURFONTEIN ROAD TURN RIGHT INTO PLEIN STREET DROP OF AND LOAD TURN LEFT INTO LOVATO STREET TURN RIGHT INTO FOREMAN DROP OFF AND LOAD TURN LEFT INTO VUURSLAG STREET DROP OFF AND LOAD BACK INTO FOREMAN PROCEED UNTIL JOIN PLEIN ROAD DROP OFF AND LOAD TURN RIGHT INTO CHESTNUT STREET DROP OFF AND LOAD OR PROCEED TO NEWTON STREET DROP OFF AND LOAD OR TURN INTO KELVIN ROAD DROP OFF AND LOADS TO JOIN CORNER FITTER ROAD AND CHESTNUT DROP OFF AND LOAD.
- 7.1.1.2 TEMBISA HOSPITAL TAXI RANK(MAIN LINE) (Origin), ELANDSFONTEIN TEMPORARY ALLOCATED TAXI RANK (Destination) - GPEMMKPTA1415(1001SE1001TO00054673)FROM TEMBISA HOSPITAL LOAD TURN RIGHT INTO SAMORA MARCHEL TURN RIGHT INTO REVEREND NAMANI (3 OPTIONS) MAINLINE, STRAGHT LINE & RABASOTHO LINE TURN LEFT, OR RIGHT OR STRAIGHT INTO ANDREW MAPHETHO DRIVE PROCEED AND JOIN ZUURFONTEIN ROAD TO JOIN ISANDO ROAD PROCEED STRAIGHT DROP OFF AND LOAD TURN LEFT INTO DIESEL STREET TURN RIGHT INTO HATTINGH STREET PROCEED STRAIGHT INTO PROCEED STRAIGHT INTO CORNER KRAFT AND AMBER STREET ALONG THE ROUTE DROP OFF AND LOAD AND RETURN SAME ROUTE.
- 7.1.1.2 TEMBISA HOSPITAL TAXI RANK(MAIN LINE) (Origin), CROYDON TAXI RANK (Destination) -GPEMMKPTA1418A1(1001SE1001TQ00054674)FROM TEMBISA HOSPITAL LOAD TURN RIGHT INTO SAMORA MARCHEL TURN RIGHT INTO REVEREND NAMANI (3 OPTIONS) MAINLINE, STRAGHT LINE & RABASOTHO LINE TURN LEFT,OR TURN RIGHT OR PROCEED STRAIGHT INTO ANDREW MAPHETHO DRIVE PROCEED AND JOIN ZUURFONTEIN ROAD TO JOIN ISANDO ROAD TURN RIGHT INTO SERENA STREET DROP OFF AND LOAD ALONG THE ROUTE,TURN RIGHT INTO JACOB LOOTS PROCEED STRAIGHT INTO MAJOR MILLER, MAKE A U-TURN RETURN SAME ROUTE TILL TURN RIGHT INTO ISANDO ROAD TURN RIGHT INTO BRABAZON TO JOIN CROYDON TAXI RANK DROP OFF AND LOAD AND RETURN BACK SAME ROUTE TO TEMBISA HOSPITAL TAXI RANK.
- 7.1.1.2 TEMBISA HOSPITAL TAXI RANK(MAIN LINE) (Origin), ISANDO CROWN CORK TAXI RANK (Destination) -GPEMMKPTA1409(1001SE1001TM00054675)FROM TEMBISA HOSPITAL LOAD TURN RIGHT INTO SAMORA MARCHEL TURN RIGHT INTO REVEREND NAMANI (3 OPTIONS) MAINLINE, STRAIGHT LINE & RABASOTHO LINE TURN LEFT, OR RIGHT OR STRAIGHT INTO ANDREW MAPHETHO DRIVE PROCEED AND JOIN ZUURFONTEIN ROAD TO JOIN ISANDO ROAD TURN LEFT INTO BREWERY STREET TURN RIGHT INTO MONTEER STREET DROP OFF AND LOAD TURN RIGHT INTO FONDARY ROAD DROP OFF AND LOAD TO CROWNCORK ISANDO TAXI RANK AND RETURN BACK SAME ROUTE.
- 7.1.1.2 TEMBISA HOSPITAL TAXI RANK(MAIN LINE) (Origin), CROYDON TAXI RANK (Destination) -GPEMMKPTA1418(1001SE1001TQ00054676)FROM TEMBISA HOSPITAL LOAD TURN RIGHT INTO SAMORA MARCHEL TURN RIGHT INTO REVEREND NAMANI (3 OPTIONS) MAINLINE, STRAIGHT LINE & RABASOTHO LINE TURN LEFT, OR RIGHT OR STRAIGHT INTO ANDREW MAPHETHO DRIVE PROCEED AND JOIN ZUURFONTEIN ROAD TO JOIN ISANDO ROAD TURN RIGHT INTO BRABAZON INTO CROYDON TAXI RANK DDROP OFF AND LOAD AND RETURN SAME ROUTE TO TEMBISA HOSPITAL TAXI RANK.
- 7.1.1.2 KEMPTON PARK HOLDING AREA TEMPORARY ALLOCATED TAXI RANK (Origin), GERMISTON MAIN TAXI RANK (Destination) GPEMMKPTA1407(1001TJ1001MM00054677)kempKEMPTON PARK HOLDING AREA TEMPORARY ALLOCATED TAXI RANK LOAD TURN RIGHT INTO PRETOTRIA ROAD PROCEED STRAIGHT TO JOIN YORK STREET PROCEED STRAIGHT TO JET PARK ROAD DROP OFF AND LOAD ALONG THE ROUTE TURN RIGHT INTO NORTH REEF, TURN LEFT INTO KRAFT STREET PROCEED STRAIGHT TURN LEFT TO ACACIA STREET PROCEED STRAIGHT TO HOMESTEAD STREET TURN RIGHT INTO MAIN REEF ROAD DROP OFF AND LOAD ALONG THE ROUTE TURN LEFT INTO STANLEY STREET DROP OFF AND LOAD ALONG THE ROUTE TURN LEFT INTO STANLEY STREET DROP OFF AND LOAD ALONG THE ROUTE TURN RIGHT INTO KESWICK ROAD PROCEED STRAIGHT TO JOIN VICTORIA ROAD TURN LEFT INTO JACK STREET PROCEED STRAIGHT TO PARK, TURN RIGHT INTO RAILWAY STREET TURN LEFT INTO PLANTATION ROAD TURN RIGHT INTO THE GERMISTON MAIN TAXI RANK.
- 7.1.1.3 KEMPTON PARK MAIN TAXI RANK (Origin), PHOMOLONG TAXI RANK (Destination) -GPEMMKPTA1406(1001N71001MS00054678)KEMPTON PARK MAIN TAXI RANK LOAD TURN LEFT INTO PRETORIA ROAD PROCEED STRAIGHT AND TURN RIGHT INTO C.R. SWART DRIVE, TO JOIN ZUURFONTEIN ROAD ALONG THE ROUTE DROP OFF AND LOAD PROCEED STRAIGHT TO ANDREW MAPHETO ALONG THE ROUTE DROP OFF AND LOAD ,TURN LEFT INTO S.M. SONGO ROAD DROP OFF AND LOAD ALONG THE ROUTE , TURN LEFT INTO MADUNA DRIVE , TURN RIGHT INTO EDWARD AVENUE TURN LEFT TO PHOMOLONG TAXI RANK RETURN BACK TURN RIGHT INOT EDWARD ROAD TURN RIGHT INTO MADUNA, TURN LEFT INTO S.M.SONGO ,TURN RIGHT INTO ANDREW MAPHETHO TO KEMPTON PARK MAIN TAXI RANK.

7.1.1.3 KEMPTON PARK HOLDING AREA TEMPORARY ALLOCATED TAXI RANK (Origin), Witbank (Witbank) (Destination) -GPEMMKPTA1410INP(1001TJ8203FF10178431)FROM KEMPTON PARK HOLDING AREA TURN RIGHT TO CENTRAL AVENUE TRAIGHT TO JOIN R21 AND PROCEED STRAIGHT TURN RIGHT TO JOIN M87 PROCEED STRAIGHT TO TURN RIGHT TO R50 TURN LEFT TO BAPSFONTEIN R25 PROCEED TO BRONKHORSPRUIT TURN RIGHT TO JOIN N4 HIGHWAY, PROCEED AND JOIN MAIN STREET, PROCEED STRAIGHT TO WITBANK TAXI RANK AND RETURN TO THE SAME ROUTE. B.FROM KEMPTON PARK HOLDING AREA TURN RIGHT TO CENTRAL AVENUE STRAIGHT TO JOIN R21 TURN RIGHT TO JOIN ATLAS ROAD TURN LEFT TO JOIN N12 TURN HIGH WAY PROCEED STRAIGHT TO WITBANK RIGHT TO JOIN ATLAS ROAD TURN LEFT TO JOIN N12 TURN HIGH WAY PROCEED STRAIGHT TO WITBANK RANK AND RETURN TO THE SAME.

7.1.1.3 KEMPTON PARK MAIN TAXI RANK (Origin), Moletlane Village (Lepelle-Nkumpi Rural) (Destination) -GPEMMKPTA1412A(1001N7520AKX10184123)FROM KEMPTON PARK HOLDING AREA TURN RIGHT TO CENTRAL AVENUE

STRAIGHT TO JOIN R21PROCEED STRAIGHT TURN OFF TO JOIN N1 HIGHWAY PROCEED STRAIGHT TURN RIGHT TO SETLERS ROAD TURN LEFT TO CRECY R516 TURN LEFT TO RPEDTAN R516 PROCEED STRAIGHT TO MOLETLANE VILLAGE DISCO RANK AND PROCEED

7.1.1.3 KEMPTON PARK HOLDING AREA TEMPORARY ALLOCATED TAXI RANK (Origin), Kwamhlanga (Kwamahlanga) (Destination) - GPEMMKPTA1419INP(1001TJ8201D610184571)

FROM KEMPTON PARK HOLDING AREA TURN RIGHT TO CENTRAL AVENUE STRAIGHT TO JOIN R21 PROCEED STRAIGHT TURN RIGHT TO M87 PROCEED STRAIGHT TURN RIGHT R50 BAPSFONTEIN TURN LEFT TO R568 TURN RIGHT TO JOIN ATLAS ROAD TURN LEFT TO JOIN N25 PROCEED STRAIGHT TURN LEFT TO R568 EKANDUSTRIA PROCEED STRAIGHT TO KWA-MHLANGA TURN RIGHT TO JOIN MOLOTO ROAD PROCEED STRAIGHT TO SIYABUSWA TAXI RANK RETURN THE SAME ROUTE.

1) AOGPGP0125404 2) TA NTULI 6701125499084 9	3) 18 JH SELANDERY DRIVE, GERMISTON SOUTH, GERMISTON, 1401 THUTHUKANI LONG DISTANCE TAXI ASSOCIATION
<ol> <li>4) not available New OL</li> <li>6)</li> </ol>	5) 1 x 15 (Seating) Gazette Number: EKU - New App 31 (10 Sep 2018)

- 7.1.) Proposed List of Routes
- 7.1.1.) Minibus taxi-type service
- 7.1.1.1. GERMISTON MAIN TAXI RANK (Origin), Nqutu Taxi Rank (Destination) -

GPEMM(THULTDA)3001(1001MM1001X010056195)FROM GERMISTON STATION TAXI RANK LOAD, TURN RIGHT INTO PLANTATION ROAD, TURN RIGHT INTO RAND ROAD, TURN LEFT INTO PARK ROAD, PROCEED STRAIGHT AND JOIN JACK STREET, PROCEED STRAIGHT AND JOIN M2 WEST, TURN LEFT INTO N3, PROCEED STRAIGHT AND PASS HEIDELBURG AND OFF RAMP INTO R23, PROCEED STRAIGHT INTO GREYLINGSTAD, PROCEED STRAIGHT INTO STANDERTON, TURN RIGHT INTO WALTER SISULU DRIVE, PROCEED STRAIGHT AND TURN LEFT INTO DR.NELSON MANDELA DRIVE, PROCEED STRAIGHT AND JOIN R23 TO PERDEKOP, PROCEED STRAIGHT INTO VOLKRAST, TURN LEFT INTO JOUBERT STREET, PROCEED STRAIGHT AND TURN RIGHT INTO ELAINGSNEK STREET, PROCEED STRAIGHT AND JOIN N11, TURN LEFT INTO R34, PROCEED STRAIGHT AND PASS UTRECHT DROP OFF, PROCEED STRAIGHT INTO BLOOD RIVER DROP OFF, PROCEED STRAIGHT INTO NQUTHU, TURN LEFT INTO R68, PROCEED STRAIGHT INTO NQUTHU TAXI RANK DROP OFF AND LOAD.

RETURN ROUTE:RETURN BACK SAME ROUTE UNTIL N3, TURN LEFT INTO BARRY MARAIS STREET, PROCEED STRAIGHT INTO VOSLLOORUS TRANSFER TAXI RANK DROP OFF, TURN LEFT INTO BARRY MARAIS STREET, PROCEED STRAIGHT INTO N3, PROCEED STRAIGHT AND OFF RAMP INTO M2 WEST, TURN LEFT JOE SLOVO DRIVE, TURN LEFT INTO ANDERSON STREET, TURN RIGHT INTO VON WILLIEGH STREET DROP OFF, PROCEED STRAIGHT AND TURN RIGHT INTO BREE STREET DROP OFF, TURN LEFT INTO END STREET, TURN RIGHT INTO ROCKEY STREET, PROCEED STRAIGHT AND TUBRN RIGHT INTO JOE SLOVO DRIVE, TURN LEFT INTO ROCKEY STREET, PROCEED STRAIGHT AND TUBRN RIGHT INTO JOE SLOVO DRIVE, TURN LEFT INTO M2 EAST, TURN RIGHT INTO REFINERY ROAD, TURN LEFT INTO JACK STREET, PROCEED STRAIGHT AND JOIN PARK ROAD, TURN RIGHT INTO RAILWAY ROAD, TURN LEFT INTO GERMISTON STATION TAXI RANK DROP OFF AND LOAD.

7.1.1.2. GERMISTON STATION MAIN TAXI RANK (Origin), Nqutu Taxi Rank (Destination) -

GPEMM(THULDTA)3001.A1(1001N32001A010124849)3001.A1 FROM GERMISTON STATION TAXI RANK LOAD,TURN RIGHT INTO PLANTATION ROAD,TURN RIGHT5 INTO RAND ROAD,TURN LEFT INTO PARK ROAD,PROCEED STRAIGHT AND JOIN JBACK STREET,PROCEED STRAIGHT AND JOIN M2 WEST,TURN LEFT 108 INTO N3,PROCEED STRAIGHT AND PASS HEIDELBURG AND OFF RAMP INTO R23,PROCEED STRAIGHT INTO GREYLINGSTAD,PROCEED STRAIGHT INTO STANDERTON,TURN RIGHT INTO WAL6TER SISULU DRIVE,PROCEED STRAIGHT AND TURN LEFT INTO DR.NELSON MANDELA DRIVE,PROCE4ED STRAIGHT AND JOIN R23 TO PERDEKOP,PROCEED STRAIGHT INTO VOLKRAST,TURN LEFT INTO JOUBERT STREET,PROCEED STRAIGHT AND TURN RIGHT INTO ELAINGSNEK STREET,PROCEED STRAIGHT AND JOIN N11, PROCEED STRAIGHT AND PASS NEW CASTLE ,TURN LEFT INTO R621,PROCEED STRAIGHT AND PASS DANHAUSER,PROCEED STRAIGHT INTO HATTINGH SPRUIT,PROCEED STRAIGHT AND TURN LEFT INTO R68 DUNDEE,PROCEED STRAIGHT INTO KARREL LANDMAN STREET, PROCEED STRAIGHT AND TURN LEFT INTO KARREL LANDMAN STREET ,PROCEED STRAIGHT AND JOIN R68/R33, P-ROCEED STRAIGHT AND JOIN R68/R33, P-ROCEED STRAIGHT AND TURN RIGHT INTO NQUTHU,PROCEED STRAIGHT INTO NQUTHU TAXI RANK DROP OFF AND LOAD.

RETURN ROUTE:RETURN BACK SAME ROUTE UNTIL N3,TURN LEFT INTO BARRY MARAIS STREET,PROCEED STRAIGHT INTO VOSLLOORUS TRANSFER TAXI RANK DROP OFF,TURN LEFT INTO BARRY MARAIS STREET,PROCEED STRAIGHT INTO N3,PROCEED STRAIGHT AND OFF RAMP INTO M2 WEST ,TURN LEFT JOE SLOVO DRIVE, TURN LEFT INTO ANDERSON STREET,TURN RIGHT INTO VON WILLIEGH STREET DROP OFF,PROCEED STRAIGHT AND TURN RIGHT INTO BREE STREET DROP OFF,TURN LEFT INTO END STREET,TURN RIGHT INTO ROCKEY STREET,PROCEED STRAIGHT AND TURN RIGHT INTO BREE STREET DROP OFF,TURN LEFT INTO JOE SLOVO DRIVE,TURN LEFT INTO M2 EAST, TURN RIGHT INTO REFINERY ROAD,TURN LEFT INTO JACK STREET,PROCEED STRAIGHT AND JOIN PARK ROAD,TURN RIGHT INTO RAILWAY ROAD,TURN LEFT INTO GERMISTON STATION TAXI RANK DROP OFF AND LOAD.

1) AOGPGP0125405 2) RM SIBANYONI 7008165313087 1	3) 52 MORUDI STREET, KWA-THEMA, SPRINGS, 1575 SPRINGS TAXI ASSOCIATION
<ul><li>4) not available New OL</li><li>6)</li></ul>	5) 1 x 22 (Seating) Gazette Number: EKU - New App 31 (10 Sep 2018)

7.1.) Proposed List of Routes

7.1.1.) Minibus taxi-type service

- 7.1.1.1. SPRINGS MAIN TAXI RANK (Origin), TUGELA -FERRY TAXI RANK (Destination) -GPEMM(STA)2206(1001OG1001YG00056428)FROM SPRINGS MAIN TAXI RANK LOAD, TURN LEFT INTO FIRST STREET, TURN RIGHT INTO FIRST AVENUE, TURN LEWFT INTO ERMELO ROAD R29, TURN RIGHT INTO WIT ROAD , PROCEED STRAIGHT INTO NIGEL ROAR R51, PROCEED STRAIGHT AND JOIN R42, TURN LEFT INTO HARRYSMITH N3, OFF RAMP INTO NELSON MANDELA DRIVE , PROCEED STRAIGHT AND JOIN VOLRUST ROAD R23.PROCEED STRAIGHT INTO DAN PIENAAR STREET.TURN LEFT INTO JOUBERT STREET.TURN RIGHT INTO LANGSNEK STREET, TURN, LEFT INTO VOLKRUST TAXI RANK DROP OFF, TURN LEFT INTO ALLEN STREET, TURN RIGHT INTO KERKLAND STREET, TURN RIGHT INTO VOORTREKKER STREET, PROCEED STRAIGHT INTO NEW CASTLE ROAD N11./ R34, PROCEED STRAIGHT WITH VOORTREKKER STREET INTO NEW CASTLE TAXI RANK DROP OFF, PROCEED STRAIGHT WITH VOORTREKKER STREET, INTO KERKLAND STREET, TURN RIGHT INTO ALLEN STREET, PROCEED STRAIGHT INTO LADYSMITH ROAD N11, TURN LEFT INTO R68 DUNDEE ROAD, PROCEED STRAIGHT INTO KARREL LANDMAN STREET, PROCEED STRAIGHT INTO VICTORIA STREET, PROCEED STRAIGHT INTO DUNDEE MAIN TAXI RANK DROP OFF, TURN RIGHT INTO WILSON STREET, PROCEED STRAIGHT INTO GREYTOWN ROAD R33, PROCEED STRAIGHT INTO POMEROY STREET, TURN LEFT INTO POMEROY TAXI RANK DROP OFF RETURN BACK TO POMEROY ROAD R33, PROCEED STRAIGHT INTO CHIEFS SKRAAL DROP OFF ALONG THE ROUTE, PROCEED STRAIGHT INTO NGIDI STORE DROP OFF, PROCEED STRAIGHT INTO TUGELA FERRY MAIN STREET, TURN LEFT INTO INKANYEZI CASH & CARRY COMPLEX, INTO TUGELA FERRY TAXI RANK DROP OFF AND LOAD AND RETURN BACK SAME ROUTE TO SPRINGS TAXI RANK.
- 7.1.1.2. SPRINGS MAIN TAXI RANK (Origin), BENONI STATION TAXI RANK (Destination) -GPEMM(STA)2207(1001OG1000P100056013)FROM SPRINGS MAIN TAXI RANK LOAD, TURN LEFT INTO FIRST STREET, TURN RIGHT INTO FIRST AVENUE, TURN LEFT INTO FOURTH AVENUE, TURN RIGHT INTO PAUL KRUGER ROAD, TURN LEFT INTO MAIN REEF ROAD R29, TURN LEFT INTO RANGE VIEW ROAD, TURN RIGHT INTO VOORTREKKEER ROAD, TURN LEFT INTO UPPER AVENUE, TURN LEFT INTO LIVERPOOL ROAD, TURN RIGHT INTO LUTON ROAD, PROCEED STRAIGHT INTO BENONI STATION TAXI RANK DROP OFF AND LOAD AND RETURN BACK SAME ROUTE TO SPRINGS MAIN TAXI RANK.

7.1.1.3. SPRINGS MAIN TAXI RANK (Origin), BENONI STATION TAXI RANK (Destination) -GPEMM(STA)2207.A1(1001OG1000P100056014)FROM SPRINGS MAIN TAXI RANK LOAD, TURN LEFT INTO FIRST STREET, TURN RIGHT INTO FIRST AVENUE, TURN LEFT INTO FOURTH AVENUE, TURN RIGHT INTO PAUL KRUGER ROAD, TURN LEFT INTO MAIN REEF ROAD R29, TURN LEFT INTO RANGE VIEW ROAD, TURN RIGHT INTO VOORTREKKER ROAD, TURN RIGHT INTO LAKESIDE MALL TAXI RANK DROP OFF, TURN LEFT INTO VOORTREKKER STREET, PROCEED STRAIGHT INTO AMPTHILL STREET, TURN RIGHT INTO HARPUR STREET, TURN LEFT INTO LIVERPOOL STREET, TURN RIGHT INTO LUTON STREET, INTO BENONI STATION TAXI RANK DROP OFF.

RETURN ROUTE: FROM TAXI RANK TURN LEFT INTO LUTON STREET, TURNLEFT INTO LIVERPOOL STREET,

TURN RIGHT INTO HARPUR STREET, TURN RIGHT INTO RANGE VIEW ROAD, TURN LEFT INTO RANGE VIEW ROAD, TURN RIGHT INTO MAIN REEF ROAD AND RETURN BACK SAME ROUTE TO SPRINGS MAIN TAXI RANK.

- 7.1.1.4. SPRINGS MAIN TAXI RANK (Origin), JOHANNESBURG PARK CITY MAIN TAXI RANK (Destination) -GPEMM(STA)2211(1001OG1001S010056015)FROM SPRINGS MAIN TAXI RANK LOAD,TURN RIGHT INTO FIRST STREET RIGHT,TURN RIGHT INTO MAIN REEF ROAD,TURN LEFT INTO PLANTATION ROAD,TURN RIGHT INTO WEST ROAD R554,TURN LEFT INTO TONK METER ROAD, TURN RIGHT INTO N17, PROCEED STRAIGHT AND OFF RAMP INTO WEMMER PAN ROAD,TURN LEFT INTO FRINNEL ROAD,TURN RIGHT INTO ROSSETTENVILLE ROAD, PROCEED STRAIGHT AND JOIN VON WILLIEGH,TURN RIGHT INTO KLEIN STREET,TURN LEFT INTO PLEIN STREET,TURN LEFT INTO PLEIN STREET,TURN RIGHT INTO RISSIK STREET,TURN RIGHT INTO DE VILLERS STREET,TURN LEFT INTO WANDERERS STREET,TURN LEFT INTO JOHANNEBURG PARK CITY TAXI RANK DROP OFF AND LOAD AND RETURN BACK SAME ROUTE TO SPRINGS MAIN TAXI RANK.
- 7.1.1.5. SPRINGS MAIN TAXI RANK (Origin), LAS VEGAS TAXI RANK (ETWATWA) (Destination) -GPEMM(STA)2215(1001OG1001K800056016)FROM SPRINGS MAIN TAXI RANK LOAD, TURN LEFT INTO FIRST STREET, TURN RIGHT TO FIRST AVENUE, TURN LEFT INTO SECOND STREET, TURN RIGHT WELGEDAGT ROAD (R555,) TURN RIGHT INTO N12 WITBANK ROAD, PROCEED STRAIGHT AND JOIN HOLLFONTEIN ROAD, TURN LEFT INTO EISELEN STREET, PROCEED STRAIGHT UNTIL LASVEGAS TEMPORARY ALLOCATED TAXI RANK DROP OFF AND LOAD AND RETURN BACK SAME ROUTE TO SPRINGS MAIN TAXI RANK.
- 7.1.1.6. SPRINGS MAIN TAXI RANK (Origin), BRAKPAN TAXI RANK (Destination) -GPEMM(STA)2216(1001OG10010700056017)FROM SPRINGS MAIN TAXI RANK LOAD, TURN RIGHT AT FIRST STREET, TURN RIGHT AT MAIN REEF ROAD DROP OFF AND LOAD, PROCEED STRAIGHT INTO TRAFFIC CIRCLE AND JOIN OLYMPIA, TURN RIGHT INTO PRICE GEORGE STREET M46, TURN LEFT INTO THOMAS STREET, TURN RIGHT INTO TWEEDY STREET, PROCEED STRAIGHT AND JOIN STATION ROAD INTO BRAKPAN STATION TAXI RANK DROP OFF AND LOAD AND RETURN BACK SAME ROUTE TO SPRINGS MAIN TAXI RANK.
- 7.1.1.7. MAJOLA TAXI RANK(KWA THEMA) (Origin), NATALSPRUIT HOSPITAL TAXI RANK IN KATLEHONG (Destination) -GPEMM(STA)2218(10000L1001L500056018)FROM MAJOLA TAXI RANK LOAD, TURN LEFT INTO MAJOLA STREET, TURN LEFT INTO THEMA ROAD, TURN LEFT INTO WEST ROAD, PROCEED STRAIGHT AND JOIN ALBERTON ROAD, TURN LEFT INTO TSWELOPELE, TURN RIGHT INTO KGOTSO PROCEED STRAIGHT AND TURN LEFT INTO NATALSPRUIT HOSPITAL TAXI RANK DROP OFF AND LOAD AND RETURN BACK SAME ROUTE TO SPRINGS MAIN TAXI RANK.
- 7.1.1.8. SPRINGS MAIN TAXI RANK (Origin), DAVEYTON MAIN TAXI RANK (Destination) -GPEMM(STA)2219(1001OG1001K000056019)FROM SPRINGS MAIN TAXI RANK LOAD, TURN LEFT INTO FIRST STREET, TURN RIGHT TO FIRST AVENUE, TURN LEFT INTO FOURTH AVENUE, TURN RIGHT INTO PAUL KRUGER ROAD, TURN RIGHT INTO HEILD STREET, TURN LEFT INTO EISELEN STREET, DROP OFF, PROCEED STRAIGHT INTO DAVEYTON TAXI RANK DROP OFF AND LOAD AND RETURN BACK SAME ROUTE TO SPRINGS MAIN TAXI RANK.
- 7.1.1.9. SPRINGS MAIN TAXI RANK (Origin), IMPUMELELO ROAD TEMPORARY ALLOCATED TAXI RANK(DEVON) (Destination) - GPEMM(STA)2221(1001OG1001VA00056020)FROM SPRINGS MAIN TAXI RANK LOAD, TURN LEFT INTO FIRST STREET, TURN RIGHT INTO FIRST AVENUE, PROCEED AND JOIN 3RD STREET, TUTRN LEFT ITNO ERMELO ROAD R29, PROCEED STRAIGHT AND PASS ENDICOTT DROP OFF AND LOAD, PROCEED STRAIGHT AND PASS DEVON DROP OFF AND LOAD AND RETURN BACK SAME ROUTE TO SPRINGS MAIN TAXI RANK.
- 7.1.1.1 SPRINGS MAIN TAXI RANK (Origin), NKOSI MAJOLA STREET (KWA THEMA) (Destination) -GPEMM(STA)2222(1001OG1001VB00056021)FROM SPRINGS MAIN TAXI RANK LOAD, TURN RIGHT AT FIRST STREET, TURN RIGHT AT MAIN REEF ROAD DROP OFF AND LOAD, PROCEED STRAIGHT AND TURN LEFT INTO PLANTATION ROAD DROP OFF AND LOAD, TURN RIGHT INTO WEST ROAD DROP OFF AND LOAD, TURN LEFT INTO THEMA ROAD DROP OFF AND LOAD, TURN LEFT INTO JOB MASEKO DROP OFF AND LOAD, TURN RIGHT INTO NKOSI STREET DROP OFF AND LOAD, TURN LEFT INTO THEMA ROAD DROP OFF AND LOAD, TURN RIGHT INTO MAJOLA STREET DROP OFF AND LOAD, TURN LEFT INTO THEMA ROAD DROP OFF AND LOAD, TURN LEFT INTO MAJOLA STREET DROP OFF AND LOAD, TURN LEFT INTO KGASOANE STREET, DROP OFF AND LOAD, TURN RIGHT AT HLABANE DROP OFF AND LOAD, TURN LEFT INTO SHABANGU STREET DROP OFF AND LOAD, TURN LEFT INTO NKOSI STREET DROP OFF AND LOAD, TURN RIGHT INTO JOB MASEKO DROP OFF AND LOAD, TURN LEFT INTO THEMA ROAD DROP OFF AND LOAD, TURN RIGHT INTO JOB MASEKO DROP OFF AND LOAD, TURN LEFT INTO VLAKFONTEIN ROAD, DROP OFF AND LOAD, TURN RIGHT INTO SPRINGS WEST ROAD DROP OFF AND LOAD, TURN LEFT INTO INDUSTRY ROAD DROP OFF AND LOAD, TURN RIGHT INTO SOUTH MAIN REEF ROAD DROP OFF AND LOAD, TURN LEFT INTO FIRST STREET DROP OFF AND LOAD, TURN LEFT INTO SPRINGS MAIN TAXI RANK DROP OFF AND LOAD.
- 7.1.1.1 SPRINGS MAIN TAXI RANK (Origin), KGASOANE STREET (KWA THEMA) (Destination) -GPEMM(STA)2222.A1(1001OG1001VC00056022)FROM SPRINGS MAIN TAXI RANK LOAD, TURN RIGHT AT FIRST STREET, TURN RIGHT AT MAIN REEF ROAD DROP OFF AND LOAD, PROCEED STRAIGHT AND TURN LEFT INTO PLANTATION ROAD DROP OFF AND LOAD, TURN RIGHT INTO WEST ROAD DROP OFF AND LOAD, TURN LEFT INTO THEMA ROAD DROP OFF AND LOAD, TURN LEFT INTO JOB MASEKO DROP OFF AND LOAD, TURN LEFT INTO NKOSI STREET, DROP OFF AND LOAD, TURN RIGHT INTO SHABANGU STREET DROP OFF AND

LOAD, TURN RIGHT INTO HLABANE STREET, DROP OFF AND LOAD .TURN LEFT INTO KGASOANE STREET DROP OFF AND LOA D, PROCEED STRAIGHT INTO RHOKANA STREET DROP OFF AND LOAD, TURN LEFT INTO NIGEL ROAD DROP OF AND LOAD, PROCEED STRAIGHT INTO 2ND STREET DROP OFF AND LOAD, TURN LEFT INTO 2ND AVENUE DROP OFF AND LOAD, TURN RIGHT INTO 1ST STREET DROP OFF, TURN LEFT INTO SPRINGS MAIN TAXI RANK DROP OFF AND LOAD.

- 7.1.1.1 SPRINGS MAIN TAXI RANK (Origin), REST IN PEACE SECTION (KWA THEMA) (Destination) -GPEMM(STA)2222.A2(1001OG1001VD00056023)FROM SPRINGS MAIN TAXI RANK LOAD, TURN RIGHT AT FIRST STREET, TURN RIGHT AT SOUTH MAIN REEF ROAD DROP OFF AND LOAD, TURN LEFT INTO PLANTATION ROAD DROP OFF AND LOAD, TURN RIGHT INTO SPRINGS WEST ROAD DROP OFF AND LOAD, TURN LEFT INTO VLAKFONTEIN ROAD DROP OFF AND LOAD, PROCEED STRAIGHT AND JOIN JOE MZAMANE DRIVE DROP OFF AND LOAD. TURN RIGHT INTO KGASOANE STREET DROP OFF AND LOAD, TURN LEFT INTO MOTLAPING STREET DROP OFF AND LOAD, TURN RIGHT INTO HUMA STREET DROP OFF AND LOAD, TURN LEFT INTO MARULE STREET DROP OFF AND LOAD, TURN RIGHT INTO BLOSSE STREET DROP OFF AND LOAD, TURN LEFT INTO RAMPELE STREET DROP OFF AND LOAD, TURN RIGHT INTO BLOSSE STREET DROP OFF AND LOAD, PROCEED STRAIGHT AND TURN RIGHT INTO NKOSI STREET DROP OFF AND LOAD, TURN LEFT INTO JOB MASEKO STREET DROP OFF AND LOAD, TURN RIGHT INTO THEMA ROAD DROP OFF AND LOAD, TURN RIGHT INTO SPRINGS WEST ROAD R554(WITPOORT) DROP OFF AND LOAD, PROCEED STRAIGHT AND TURN LEFT INTO 2ND STREET DROP OFF AND LOAD, TURN LEFT INTO 2ND AVENUE DROP OFF AND LOAD, TURN RIGHT INTO 1ST STREET, TURN LEFT INTO SPRINGS MAIN TAXI RANK DROP OFF AND LOAD.
- 7.1.1.1 SPRINGS MAIN TAXI RANK (Origin), HLALA -BADUZA STREET (KWA THEMA) (Destination) -GPEMM(STA)2222.A3(1001OG1001VE00056024)FROM SPRINGS MAIN TAXI RANK LOAD, TURN RIGHT AT FIRST STREET, TURN RIGHT AT SOUTH MAIN REEF ROAD DROP OFF AND LOAD, PROCEED STRAIGHT AND TURN LEFT INTO INDUSTRY ROAD DROP OFF AND LOAD, PROCEED STRAIGHT AND TURN RIGHT INTO WEST ROAD DROP OFF AND LOAD, TURN RIGHT INTO EPSTEIN ROAD DROP OFF AND LOAD, TURN LEFT INTO MEYER DRIVE DROP OFF AND LOAD, TURN RIGHT INTO PRINCE GEORGE STREET DROP OFF AND LOAD, TURN LEFT INTO FALCRUM ROAD DROP OFF AND LOAD TURN RIGHT INTO SAN SALVADOR AVENUE. DROP OFF AND LOAD. PROCEED STRAIGHT AND TURN RIGHT INTO FALKRUM ROAD DROP OFF AND LOAD. PROCEED STRAIGHT INTO THEMA ROAD DROP OFF AND LOAD, TURN LEFT INTO HABEDI STREET DROP OFF AND LOAD, TURN RIGHT INTO MOHLALA STREET DROP OFF AND LOAD, TURN LEFT INTO BADUZA STREET, TURN LEFT INTO SAM NGEMA DRIVE DROP OFF AND LOAD, TURN RIGHT INTO MONARENG STREET DROP OFF AND LOAD, TURN RIGHT INTO SHABANGU STREET, DROP OFFN AND LOAD, TURN LEFT INTO NYAWENI STREET DROP OFF AND LOAD, TURN LEFT INTO PHOSWAYO STREET DROP OFF AND LOAD, TURN LEFT INTO RAMOTHIBE STREET DROP OFF AND LOAD TURN LEFT INTO KGASOANE STREET DROP OFF AND LOAD TURN RIGHT INTO NCWADI STREET DROP OFF AND LOAD, TURN RIGHT INTO THEMA ROAD DROP OFF AND LOAD, PROCEED STRAIGHT INTO FALCRUM STREET DROP OFF AND LOAD, TURN RIGHT INTO PRINCE GEORGE STREET DROP OFF AND LOAD, TURN LEFT INTO MEYER DRIVE DROP OFF AND LOAD, TURN RIGHT INTO OFF ROAD DROP OF AND LOAD, TURN LEFT INTO SPRINGS WEST ROAD DROP OFF AND LOAD, TURN LEFT INTO INDUSTRIA ROAD DROP OFF AND LOAD, TURN LEFT INTO GOLD ROAD DROP OFF AND LOAD PROCEED STRAIGHT INTO MAIN AVENUE DROP OFF AND LOAD TURN RIGHT INTO SOUTH MAIN REEF ROAD DROP OFF AND LOAD, T URN LEFT INTO 1ST STREET DROP OFF AND LOAD, TURN LEFT INTO SPRINGS MAIN TAXI RANK.
- 7.1.1.1 SPRINGS MAIN TAXI RANK (Origin), EXTENSION 2 (KWA THEMA) (Destination) -GPEMM(STA)2222.A4(1001OG1001VF00056025)FROM SPRINGS MAIN TAXI RANK LOAD, TURN RIGHT AT FIRST STREET, TURN RIGHT AT SOUTH MAIN REEF ROAD DROP OFF AND LOAD, TURN LEFT INTO PLANTATION ROAD DROP OFF AND LOAD, TURN RIGHT INTO SPRINGS WEST ROAD DROP OFF AND LOAD, TURN LEFT INTO VLAKFONTEIN ROAD DROP OFF AND LOAD, PROCEED STRAIGHT AND JOIN JOE MZAMANE DRIVE DROP OFF AND LOAD, TURN LEFT INTO SAM NGEMA DRIVE DROP OFF AND LOAD, TURN RIGHT INTO KGASOANE STREET DROP OFF AND LOAD, TURN LEFT INTO SAM NGEMA DRIVE DROP OFF AND LOAD, TURN RIGHT INTO MARULE STREET DROP OFF AND LOAD, TURN LEFT INTO SEPTEMBER STREET DROP OFF AND LOAD, TURN LEFT INTO MASEBENI STREET DROP OFF AND LOAD, TURN RIGHT INTO KGASOANE STREET DROP OFF AND LOAD, TURN LEFT INTO MASEBENI STREET DROP OFF AND LOAD, TURN RIGHT INTO KGASOANE STREET DROP OFF AND LOAD, TURN LEFT INTO PLANTATION ROAD DROP OFF AND LOAD, TURN RIGHT INTO SOUTH MAIN REEF ROAD, TURN LEFT INTO PLANTATION ROAD DROP OFF AND LOAD, TURN RIGHT INTO SOUTH MAIN REEF ROAD, TURN LEFT INTO 1ST STREET, TURN LEFT INTO SPRINGS MAIN TAXI RANK.
- 7.1.1.1 SPRINGS MAIN TAXI RANK (Origin), EXTENSION 2 &4 (KWA THEMA) (Destination) -GPEMM(STA)2222.A5(1001OG1001VG00056026)FROM SPRINGS MAIN TAXI RANK LOAD, TURN RIGHT AT FIRST STREET, TURN RIGHT AT SOUTH MAIN REEF ROAD DROP OFF AND LOAD, TURN LEFT INTO PLANTATION ROAD DROP OFF AND LOAD, TURN RIGHT INTO SPRINGS WEST ROAD DROP OFF AND LOAD, TURN LEFT INTO TONKMETER ROAD DROP OFF AND LOAD, TURN RIGHT INTO RIETFONTEIN ROAD DROP OFF AND LOAD, TURN LEFT INTO JOE MZAMANE STREET DROP OFF AND LOAD, TURN LEFT INTO SAM NGEMA DRIVE DROP OFF AND LOAD, TURN LEFT INTO KGASOANE STREET, DROP OFF AND LOAD , TURN RIGHT INTO MASEBENI STREET DROP OFF AND LOAD, TURN LEFT INTO MOJELA STREET DROP OFF AND LOAD AND RETURN BACK SAME ROUTE TO SPRINGS MAIN TAXI RANK DROP OFF AND LOAD.
- 7.1.1.1 SPRINGS MAIN TAXI RANK (Origin), EXTENSION 3(KWA THEMA) (Destination) -GPEMM(STA)2222.A6(1001OG1001VH00056027)FROM SPRINGS MAIN TAXI RANK LOAD, TURN RIGHT AT FIRST STREET, TURN RIGHT AT SOUTH MAIN REEF ROAD DROP OFF AND LOAD, TURN LEFT INTO PLANTATION ROAD

DROP OFF AND LOAD, TURN RIGHT INTO SPRINGS WEST ROAD DROP OFF AND LOAD, TURN LEFT INTO TONKMETER ROAD DROP OFF AND LOAD, TURN RIGHT INTO KGASOANE STREET DROP OFF AND LOAD, TURN LEFT INTO MASEBENI STREET DROP OFF AND LOAD, TURN RIGHT INTO SEPTEMBER STREET DROP OFF AND LOAD, TURN LEFT INTO MARULE STREET DROP OFF AND LOAD, TURN RIGHT INTO KGASOANE STREET DROP OFF AND LOAD, TURN LEFT INTO JOE MZAMANE STREET DROP OFF AND LOAD AND RETURN BACK SAME ROUTE TO SPRINGS MAIN TAXI RANK.

- 7.1.1.1 SPRINGS MAIN TAXI RANK (Origin), SELCOURT TAXI RANK (Destination) -GPEMM(STA)2223(1001OG1001VI00056028)FROM SPRINGS MAIN TAXI RANK LOAD, TURN RIGHT AT FIRST STREET, TURN LEFT INTO 5TH AVENUE, TURN RIGHT AT THIRD STREET PROCEED STRAIGHT AND JOIN NIGEL ROAD, DROP OFF AND LOAD, TURN LEFT INTO CHARTERLAND AVENUE, TURN RIGHT INTO SELCOURT TAXI RANK DROP OFF AND LOAD.
- 7.1.1.1 SPRINGS MAIN TAXI RANK (Origin), SELCOURT TAXI RANK (Destination) -GPEMM(STA)2223.A1(1001OG1001VI00056029)FROM SPRINGS MAIN TAXI RANK LOAD, TURN RIGHT INTO FIRST STREET, TURN LEFT INTO 5TH AVENUE, TURN RIGHT AT THIRD STREET PROCEED STRAIGHT AND JOIN NIGEL ROAD, DROP OFF AND LOAD, TURN LEFT INTO DAVIS DRIVE DROP OFF AND LOAD, TURN LEFT INTO JAN SMUTS STREET DROP OFF AND LOAD, TURN RIGHT INTO WIT ROAD DROP OFF AND LOAD, TURN LEFT INTO JANSEN ROAD DROP OFF AND LOAD, TURN RIGHT INTO HASSETT ROAD DROP OFF AND LOAD, TURN RIGHT INTO COWAN ROAD DROP OFF AND LOAD, TURN RIGHT INTO BUTLER STREET, DROP OFF AND LOAD, TURN LEFT INTO WIT STREET DROP OFF AND LOAD, TURN RIGHT INTO CHARTERLAND AVENUE, DROP OFF AND LOAD, TURN LEFT INTO SELCOURT TAXI RANK DROP OFF AND LOAD.
- 7.1.1.1 SPRINGS MAIN TAXI RANK (Origin), ENSTRA TEMPORARY ALLOCATED TAXI RANK NEXT TO CARLETON PAPER AT 3RD STREET (Destination) - GPEMM(STA)2224(1001OG1001VJ00056030)FROM SPRINGS MAIN TAXI RANK LOAD,TURN LEFT INTO FIRST STREET,TURN LEFT INTO 1ST AVENUE,TURN LEFT INTO 4TH AVENUE,PROCEED STRAIGHT AND TURNN RIGHT INTO 3RD STREET, PROCEED STRAIGHT AND TURN RIGHT INTO ENSTRA TEMPORARAY ALLOCATED TAXI RANK INTO AT 3RD STREET DROP OFF AND LOAD AND RETURN BACK SAME ROUTE TO SPRINGS MAIN TAXI RANK.
- 7.1.1.2 SPRINGS MAIN TAXI RANK (Origin), DUDUZA NALA TAXI RANK (Destination) -GPEMM(STA)2225(1001OG10010600056031)FROM SPRINGS MAIN TAXI RANK LOAD, TURN RIGHT INTO FIRST STREET, TURN LEFT INTO FIFTH AVENUE, TURN RIGHT INTO THIRD STREET PROCEED THEN JOIN NIGEL ROAD PROCEED, PASS DUNNOTAR TAXI RANK, DROP OFF, TURN RIGHT TO VLAKFONTEIN ROAD DROP OFF, TURN LEFT INTO SONNERKRAAL ROAD, TURN LEFT INTO NDUDULA STREET,TURN LEFT INTO NALA STREET, TURN LEFT INTO DUDUZA NALA TAXI RANK DROP OFF AND LOAD AND RETURN BACK SAME ROUTE TO SPRINGS MAIN TAXI RANK.
- 7.1.1.2 SPRINGS MAIN TAXI RANK (Origin), DUDUZA NALA TAXI RANK (Destination) -GPEMM(STA)2225.A1(1001OG1001O600056032)FROM SPRINGS MAIN TAXI RANK LOAD, TURN RIGHT AT FIRST STREET, TURN RIGHT AT SOUTH MAIN REEF ROAD DROP OFF AND LOAD, TURN LEFT INTO PLANTATION ROAD DROP OFF AND LOAD, TURN RIGHT INTO SPRINGS WEST ROAD DROP OFF AND LOAD, TURN LEFT INTO TONKMETER ROAD DROP OFF AND LOAD, PROCEED STRAIGHT INTO SONNEKRAAL STREET DROP OFF, TURN LEFT INTO NDUDULA STREET DROP OFF, TURN LEFT INTO NALA STREET DROP OFF, TURN LEFT INTO DUDUZA NALA TAXI RANK DROP OFF AND LOAD AND RETURN BACK SAME ROUTE TO SPRINGS MAIN TAXI RANK.

1) AOGPGP0125406 2) MS Nkumane 6612205366087 0	3) 26011 EMAPHUPHENI SECTION, DAVEYTON, BENONI, 1520 DAVEYTON KEMPTON PARK TAXI ASSOCIATION
<ul><li>4) not available New OL</li><li>6)</li></ul>	5) 1 x 22 (Seating) Gazette Number: EKU - New App 31 (10 Sep 2018)

7.1.) Proposed List of Routes

7.1.1.) Minibus taxi-type service

- 7.1.1.1. Daveyton Central (Daveyton Central) (Origin), KEMPTON PARK MAIN TAXI RANK (Destination) -GPEKU(DKTA)0003(1000P81001N700270041)FROM DAVEYTON CENTRAL TAXI PROCEED TROUGH TURTON STREET, GO STRAIT TO LURIS ROAD AND TURN LEFT TO KERK STREET, PROCEED STRAIGHT INTO AND JOIN N12, PROCEED AND JOIN R21, PROCEED INTO GRIFFITS RD, TL AND JOIN JONES RD, PROCEED PASS EMPERORS PALACE, DROP OFF AND PROCEED TO ORT AIRPORT, DROP OFF AND PROCEED INTO CENTRAL AVENUE, PROCEED AND TL INTO PRETORIA RD, PROCEED AND TR INTO KEMPTON PARK TAXI RANK, DROP OFF AND PICK UP, RETURN SAME ROUTE.
- 7.1.1.2. ETWATWA WEST TAXI RANK (Origin), KEMPTON PARK MAIN TAXI RANK (Destination) -

GPEKU(DKTA)0001(1001JT1001N700209043)FROM TEMPORARY ALLOCATED TAXI RANK AT ETWATWA NEXT TO CALTEX GARAGE.

FROM THE TAXI RANK TURN RIGHT TO JOIN KOPPIE MOTEBANG STREET, PROCEED STRAIGHT TOWARDS THE T-JUNCTION, TURN RIGHT TO LURIE ROAD AND PROCEED STRAIGHT TO JOIN N12 FREEWAY, TURN RIGHT AND PROCEED STRAIGHT UNTIL BOKSBURG OFF-RAMP AND JOIN R21 FREEWAY. AFTER 5KM OFFRAMP TO GRIFFITHS ROAD, TURN LEFT AT THE ROBOT TO JOIN JONES STREET. PROCEED STRAIGHT PASS CEASARS PALACE CASINO AND KEEP STRAIGHT AND PASS HOLIDAY INN AND PROCEED STRAIGHT TO JOIN CENTRAL AVENUE AND PROCEED INTO PRETORIA ROAD, TURN LEFT AND PROCEED FOR 500M AND TURN RIGHT INTO KEMPTON PARK TAXI RANK AND RETURN THE SAME ROUTE

- 7.1.1.3. ETWATWA WEST TAXI RANK (Origin), KEMPTON PARK MAIN TAXI RANK (Destination) -GPEKU(DKTA)0001A(1001JT1001N700209044)FROM TEMPORARY ALLOCATED TAXI RANK AT ETWATWA NEXT TO CALTEX GARAGE.
  FROM THE TAXI RANK, TURN RIGHT INTO KOPPIE MOTEBANG STREET. PROCEED STRAIGHT TO THE T-JUNCTION, TURN RIGHT TO LURIE ROAD INTO N12 FREEWAY, TURN RIGHT AND PROCEED STRAIGHT INTO R24 OFF-RAMP. PROCEED STRAIGHT TOWARDS OFF-RAMP TO ALBATROSS ROAD.
  AFTER 500M, TURN RIGHT INTO LANGHOVEN STREET. PROCEED STRAIGHT AND TURN LEFT INTO CENTRAL AVENUE AT THE T-JUNCTION. TURN LEFT INTO PRETORIA ROAD AT THE ROBOT, TURN RIGHT INTO KEMPTON PARK TAXI RANK AND RETURN THE SAME ROUTE.
- 7.1.1.4. Daveyton (Benoni) (Origin), KEMPTON PARK MAIN TAXI RANK (Destination) -GPEKU(DKTA)0002(1203EH1001N700209046)FROM TEMPORARY ALLOCATED TAXI RANK AT MOKGOBA. JOIN DU-RANDT ROAD AND PROCEED STRAIGHT AND TURN RIGHT TO VERMEULEN STREET, PROCEED STRAIGHT INTO RUDY ROAD AND TURN LEFT INTO PRETORIA ROAD. TURN RIGHT TO BIRCH ROAD AND PROCEED STRAIGHT ELM ROAD AND STRAIGHT TO THIRD AVENUE. PROCEED STRAIGHT TO POMONA ROAD, THEN PROCEED STRAIGHT TO ALBATROS ROAD AND TURN RIGHT TO LANGHOVEN STREET. TURN RIGHT INTO CENTRAL AVENUE AND PROCEED STRAIGHT TO PRETORIA ROAD. TURN LEFT INTO KEMPTON PARK TAXI RANK. AND RETURN THE SAME ROUTE

1) AOGPGP0125406 2) MS Nkumane 6612205366087 3	3) 26011 EMAPHUPHENI SECTION, DAVEYTON, BENONI, 1520 DAVEYTON KEMPTON PARK TAXI ASSOCIATION
4) not available New OL	5) 1 x 15 (Seating)
6)	Gazette Number: EKU - New App 31 (10 Sep 2018)

7.1.) Proposed List of Routes

- 7.1.1.) Minibus taxi-type service
- 7.1.1.1. ETWATWA WEST TAXI RANK (Origin), KEMPTON PARK MAIN TAXI RANK (Destination) -
  - GPEKU(DKTA)0001(1001JT1001N700209043)FROM TEMPORARY ALLOCATED TAXI RANK AT ETWATWA NEXT TO CALTEX GARAGE.

FROM THE TAXI RANK TURN RIGHT TO JOIN KOPPIE MOTEBANG STREET, PROCEED STRAIGHT TOWARDS THE T-JUNCTION, TURN RIGHT TO LURIE ROAD AND PROCEED STRAIGHT TO JOIN N12 FREEWAY, TURN RIGHT AND PROCEED STRAIGHT UNTIL BOKSBURG OFF-RAMP AND JOIN R21 FREEWAY. AFTER 5KM OFFRAMP TO GRIFFITHS ROAD, TURN LEFT AT THE ROBOT TO JOIN JONES STREET. PROCEED STRAIGHT PASS CEASARS PALACE CASINO AND KEEP STRAIGHT AND PASS HOLIDAY INN AND PROCEED STRAIGHT TO JOIN CENTRAL AVENUE AND PROCEED INTO PRETORIA ROAD, TURN LEFT AND PROCEED FOR 500M AND TURN RIGHT INTO KEMPTON PARK TAXI RANK AND RETURN THE SAME ROUTE

- 7.1.1.2. ETWATWA WEST TAXI RANK (Origin), KEMPTON PARK MAIN TAXI RANK (Destination) -GPEKU(DKTA)0001A(1001JT1001N700209044)FROM TEMPORARY ALLOCATED TAXI RANK AT ETWATWA NEXT TO CALTEX GARAGE.
  FROM THE TAXI RANK, TURN RIGHT INTO KOPPIE MOTEBANG STREET. PROCEED STRAIGHT TO THE T-JUNCTION, TURN RIGHT TO LURIE ROAD INTO N12 FREEWAY, TURN RIGHT AND PROCEED STRAIGHT INTO R24 OFF-RAMP. PROCEED STRAIGHT TOWARDS OFF-RAMP TO ALBATROSS ROAD.
  AFTER 500M, TURN RIGHT INTO LANGHOVEN STREET. PROCEED STRAIGHT AND TURN LEFT INTO CENTRAL AVENUE AT THE T-JUNCTION. TURN LEFT INTO PRETORIA ROAD AT THE ROBOT, TURN RIGHT INTO KEMPTON PARK TAXI RANK AND RETURN THE SAME ROUTE.
- 7.1.1.3. Daveyton Central (Daveyton Central) (Origin), KEMPTON PARK MAIN TAXI RANK (Destination) -GPEKU(DKTA)0003(1000P81001N700270041)FROM DAVEYTON CENTRAL TAXI PROCEED TROUGH TURTON STREET, GO STRAIT TO LURIS ROAD AND TURN LEFT TO KERK STREET, PROCEED STRAIGHT INTO AND JOIN N12, PROCEED AND JOIN R21, PROCEED INTO GRIFFITS RD, TL AND JOIN JONES RD, PROCEED PASS EMPERORS PALACE, DROP OFF AND PROCEED TO ORT AIRPORT, DROP OFF AND PROCEED INTO CENTRAL AVENUE, PROCEED AND TL INTO PRETORIA RD, PROCEED AND TR INTO KEMPTON PARK TAXI RANK, DROP OFF AND PICK UP, RETURN SAME ROUTE.
- 7.1.1.4. Daveyton (Benoni) (Origin), KEMPTON PARK MAIN TAXI RANK (Destination) -

GPEKU(DKTA)0002(1203EH1001N700209046)FROM TEMPORARY ALLOCATED TAXI RANK AT MOKGOBA. JOIN DU-RANDT ROAD AND PROCEED STRAIGHT AND TURN RIGHT TO VERMEULEN STREET, PROCEED STRAIGHT INTO RUDY ROAD AND TURN LEFT INTO PRETORIA ROAD. TURN RIGHT TO BIRCH ROAD AND PROCEED STRAIGHT ELM ROAD AND STRAIGHT TO THIRD AVENUE. PROCEED STRAIGHT TO POMONA ROAD, THEN PROCEED STRAIGHT TO ALBATROS ROAD AND TURN RIGHT TO LANGHOVEN STREET. TURN RIGHT INTO CENTRAL AVENUE AND PROCEED STRAIGHT TO PRETORIA ROAD. TURN LEFT INTO KEMPTON PARK TAXI RANK. AND RETURN THE SAME ROUTE

1) AOGPGP0125412 2) NKOKO JOSEPH MOFOKEN0 6 5511025390080	G 3) 13 MOLLO STREET, THOKOZA, KATLEHONG, 1431 THAHAMESO NTSWANATSATSI THUSANANG TAXI SERVICES
<ul><li>4) not available New OL</li><li>6)</li></ul>	5) 1 x 15 (Seating) Gazette Number: EKU - New App 31 (10 Sep 2018)

7.1.) Proposed List of Routes

7.1.1.) Minibus taxi-type service

7.1.1.1. GERMISTON MAIN TAXI RANK (Origin), Mashaeng (Mashae Fourie) (Destination) - GPEMM (TNTTS) 2601 INP(1001MM7204V910170007)FROM GERMISTON TAXI RANK LOAD, PROCEED INTO PLANTATION STREET, TURN RIGHT INTO RAND STREET, TURN LEFT INTO PARK ROAD, PROCEED AND JOIN JACK STREET, PROCEED AND JOIN M2 WEST PROCEED AND OFF RAMP INTO N3 SOUTH PROCEED STRAIGHT AND PASS HEIDELBERG, PROCEED AND OFF RAMP AND TURN RIGHT INTO R26 TO FRANKFORD PROCEED STRAIGHT AND TURN LEFT INTO R26 TO TWEELING, PROCEED TO REITS, PROCEED TO BETHLEHEM, PROCEED STRAIGHT TO FOURIESBURG, PROCEED STRAIGHT CALEDONSPOORT BORDER POST TAXI RANK (MASHAENG) DROP OFF AND LOAD.

## RETURN BACK THE SAME ROUTE TO GERMISTON TAXI RANK

7.1.1.2. KATLEHONG POST OFFICE TEMP. ALLOCATED (Origin), Setsing Taxi Rank cnr. Mampoi and Motebang Streets(Phuthaditjhaba) (Destination) - GPMM(TNTTS)2604INP(10024A7000RE10167430)FROM KATLEHONG POST OFFICE TEMPORARILY ALLOCATED TAXI RANK LOAD, TURN LEFT INTO KGOTSO STREET, PROCEED INTO MASAKHANE STREET, PROCEED AND JOIN M37, TURN LEFT INTO R554,AND TURN RIGHT JOIN N3 TOLL ROUTE SOUTH, PASS VOSLOORUS, OFFRAMP INTO HEIDELBERG

(ALTERNATIVE PROCEED STRAIGHT N3 TOLL ROUTE PROCEED R23, LOAD AT HEIDELBERG TAXI RANK, BACK INTO R23, TURN RIGHT AND JOIN N3 TOLL ROUTE SOUTH, PASS DE HOEK TOLL PLAZA PROCEED, N3 TOLL ROUTE, OFFRAMP VILLIERS, TURN RIGHT INTO R26, PROCEED INTO FRANKFORT OFFLOAD BACK INTO R26, PROCEED INTO TWEELING OFFLOAD AND BACK TO R26, PROCEED REITZ OFFLOAD.)

(ALTERNATIVE PROCEED TO R57, PROCEED TO (KESTEL)OFFLOAD, TURN BACK TO R26 TO BETHLHEM, KERK STREET, TURN RIGHT COMMISSIONER STREET, OFFLOAD BETHLEHEM TAXI RANK. AND BACK INTO N5, TURN RIGHT R57 PROCEED TO KESTEL AND DROP OFF AND BACK TO R57, PROCEED TO QWA-QWA, SETSING TAXI RANK OFFLOAD AND LOAD RETURN BACK THE SAME ROUTE UNTIL VILLIERS OFF LOAD, PROCEED N3 TOLL ROUTE, OFF RAMP INTO HEIDELBERG TURN LEFT INTO R23, OFF LOAD HEIDELBERG TAXI RANK, BACK INTO R23, JOIN N3 TOL ROUTE OFF RAMP AT BARRY MARAIS, INTO VOSLOORUS TAXI RANK OFFLOAD AND TURN LEFT INTO MC BOTHA DRIVE, JOIN BIERMAN STREET, THUTONG STREET, TURN RIGHT SONTONGA STREET, TURN LEFT HOSPITAL TURN RIGHT KHOTSO STREET, OFF LOAD AND PROCEED KHOTSO STREET AND TURN LEFT MOTHEO, AND OFFLOAD / LOAD KATLEHONG OLD POST OFFICE TEMPORARILY ALLOCAED TAXI RANK.)

- 7.1.1.3. TEMBISA THITENG TAXI RANK (Origin), Setsing Taxi Rank cnr. Mampoi and Motebang Streets(Phuthaditjhaba) (Destination) - GPEMM(TNTTS)2605INP(1001MK7000RE10167427)FROM TEMBISA TITENG TAXI RANK, TURN RIGHT TO BENJI STREET, TURN LEFT INTO M18, PROCEED AND JOIN M39, TURN RIGHT INTO R25, PROCEED TO MODDERFONTEIN ROAD AND OFF RAMP INTO N3, PROCEED AND PASS BEDFORDVIEW, PROCEED TO N3 TO DURBAN PASS VOSLOORUS, PROCEED AND PASS HEIDELBERG, OFF RAMP INTO VILLIERS, TURN RIGHT INTO R26 PROCEED STRAIGHT TO FRANKFORTAND PASS TWEELING, REITZ AND DROP OFF, PROCEED TO BETHLEHEM AND TURN INTO KERK STREET TURN RIGHT INTO COMMISSIONER STREET, PROCEED INTO SETSING TAXI RANK, TURN RIGHT INTO N5, PROCEED TO KESTEL, TURN RIGHT INTO R57, PROCEED TO PHUTHADITJHABA, TURN RIGHT INTO MAMPOI STREET, PROCEED SETSING TAXI RANK AND OFF LOAD, TURN LEFT INTO MOHALE STREET, PROCEED TO MOKODUMELA TAXI RANK QWAQWA, OFF LOAD AND LOAD AND RETURN BACK THE SAME ROUTE TO TEMBISA TITENG TAXI RANK.
- 7.1.1.4. GERMISTON MAIN TAXI RANK (Origin), Setsing Taxi Rank cnr. Mampoi and Motebang Streets(Phuthaditjhaba) (Destination) - GPEMM(TNTTS)2603INP(1001MM7000RE10167423)FROM GERMISTON TAXI RANK LOAD, PROCEED INTO PLANTATION ROAD, TURN RIGHT RAND ROAD, TURN LEFT INTO PARK ROAD, PROCEED JOIN JACK STREET, PROCEED JOIN M2 WEST, PROCEED AND ONRAMP INTO N3 TOLL ROUTE SOUTH, PASS VOSLOORUS, PROCEED PASS HEIDELBERG, PROCEED DE HOEK TOLL GATE, (ALTERNATIVE1 PROCEED N3 TOLL ROUTE PASS ROADSIDE PROCEED TO WARDEN)PROCEED AND OFF

RAMP INTO VILLIERS AND OFF LOAD AT VILLIERS TAXI RANK, JOIN R103 TO CORNELIA, PROCEED INTO CORNELIA AND OFF LOAD AND PROCEED BACK TO R103, PASS VREDE, PROCEED TO WARDEN, JOIN N3 TOLL ROUTE, AND OFF RAMP INTO WARDEN

(ALTERNATIVE2 OFFRAMP AT OOSTHUYSE STREET TURN RIGHT INTO R714, TURN LEFT INTO R57 TO KESTEL)

AND OFFLOAD AND BACK TO N3 TOLL ROUTE TO HARRISMITH, OFFRAMP WARDEN STREET AND OFF LOAD AT HARRISMITH TAXI RANK, AND PROCEED TO N5, TURN LEFT INTO R712, PROCEED TO PHUTHADITJHABA TURN LEFT INTO MAMPOI STREET (BLUE GUM BUSH) PROCEED TO SETSING TAXI RANK, AND OFF LOAD AND LOAD. RETURN BACK SAME ROUTE UNTIL CORNELIA AND OFF LOAD IN CORNELIA, PROCEED R103 TO VILLIERS AND OFF LOAD IN VILLIERS, BACK AT N3 TOLL ROUTE NORTH, PROCEED TO HEIDELBERG, OFFRAMP AND TURN LEFT INTO R23, PROCEED TO HEIDELBERG TAXI RANK, AND OFFLOAD, AND PROCEED AT R23, AND JOIN N3 TOLL ROUTE NORTH, OFFRAMP AT VOSLOORUS, BARRY MARAIS OFFRAMP, PROCEED VOSLOORUS TAXI RANK, OFFLOAD AND TURN LEFT INTO MC BOTHA DRIVE, BIERMAN STREET, THUTONG STREET TURN RIGHT SONTONGA STREET, TURN LEFT HOSPITAL, TURN RIGHT KHOTSO STREETAND OFFLOAD / LOAD AT NATALSPRUIT HOSPITAL TAXI RANK, BACK TO KHOTSO STREET, TURN LEFT MOTHEO STREET, AND OFFLOAD AT KATLEHONG POST OFFICE TEMPORARILY ALOOCATED TAXI RANK. AND BACK TO KHOTSO STREET, MASAKHANE STREET, PROCEED TO M37, PASS DINWIDDIE, PROCEED M37, TURN RIGHT OOSTHUYSEN STREET, TURN LEFT RAILWAY STREET, INTO GERMISTON TAXI RANK OFFLOAD AND LOAD

7.1.1.5. JOHANNESBURG PARK CITY MAIN TAXI RANK (Origin), Setsing Taxi Rank cnr. Mampoi and Motebang Streets(Phuthaditjhaba) (Destination) - GPEMM (TNTTS) 2606 INP(1001S07000RE10186773)FROM JOHANNESBURG PARK CITY MAIN TAXI RANK TURN INTO WANDERERS STREET TEMPORARILY ALLOCATED TAXI RANK, TURN LEFT INTO VOLMARAANS STREET AND JOIN SMIT STREET, TURN LEFT INTO M1 WEST, PROCEED AND JOIN M2 EAST, ON RAMP INTO N3, OFF RAMP INTO VILLIERS, TURN RIGHT R26 PROCEED STRAIGHT TO FRANKFORT AND PASS TWEELING, REITZ AND DROP OFF, PROCEED TO BETHLEHEM AND TURN INTO KERK STREET TURN RIGHT INTO COMMISSIONER STREET, PROCEED INTO SETSING TAXI RANK, TURN RIGHT INTO N5, PROCEED TO KESTEL, TURN RIGHT INTO R57, PROCEED TO PHUTHADITJHABA, TURN INTO MAMPOI STREET, PROCEED TO SETSING TAXI RANK AND OFF LOAD, TURN LEFT INTO MOHALE STREET, PROCEED TO MOKODUMELA TAXI RANK QWAQWA OFF LOAD AND LOAD AND RETURN BACK THE SAME ROUTE TO WANDERERS TEMPORARILY ALLOCATED TAXI RANK.

1) AOGPGP0125413 2) SESI SHONISANI MOKOMA 5 6203230349080 4) not available New OL 6)	<ol> <li>595 ISITHAMA SECTION, TEMBISA, KEMPTON PARK, 1632 KEMPTON PARK TAXI ASSOCIATION</li> <li>5) 1 x 15 (Seating)</li> <li>Gazette Number: EKU - New App 31 (10 Sep 2018)</li> </ol>
<ul><li>7.1.) Proposed List of Routes</li><li>7.1.1.) Minibus taxi-type service</li></ul>	
7 1 1 1 KEMPTON PARK HOLDING AREA TEMPORARY	ALLOCATED TAXI RANK (Origin) Bushbuckridge (Bushbuckridge

1.1.	KEMPTON PARK HOLDING AREA TEMPORARY ALLOCATED TAXI RANK (Origin), Bushbuckridge (Bushbuckridge
	Rural) (Destination) - GPEMMKPTA1422INP(1001TJ820AMP10184574)FROM KEMPTON PARK HOLDING AREA
	TURN RIGHT TO CENTRAL AVENUE
	STRAIGHT TO JOIN R21 PROCEED STRAIGHT TURN RIGHT TO M87 PROCEED
	STRAIGHT AND TURN RIGHT TO R50 BAPSFONTEIN TURN LEFT R25 PROCEED
	STRAIGHT TO BRONKHORSPRUIT TURN RIGHT TO JOIN N4 HIGH WAY PROCEED STRAIGHT TO WITBANK AND
	PROCEED STRAIGHT TO BELFAST PROCEED STRAIGHT TO NELSPRUIT AND TURN LEFT TO R40 STRAIGHT TO
	HAZEYVIEW AND STRAIGHT TO BUSHBUCKRIDGE PROCEED STRAIGHT TO ACORNHOEK TAXI RANK AND
	RETURN THE SAME ROUTE.

- 7.1.1.2. KEMPTON PARK HOLDING AREA TEMPORARY ALLOCATED TAXI RANK (Origin), Acornhoek (Bushbuckridge Rural) (Destination) - GPEMMKPTA1423INP(1001TJ8209C110184575)FROM KEMPTON PARK HOLDING AREA TURN RIGHT TO CENTRAL AVENUE
  STRAIGHT TO JOIN R21 TURN RIGHT ATLAS ROAD AND TURN LEFT TO JOIN N12 HIGHWAY STRAIGHT TO WITBANK AND STRAIGHT TO BELFAST AND TURN LEFT TO R33 AND TURN RIGHT TO R540 DULLSTROOM AND TURN LEFT TO MASHISHI VOORTREKKER STREET TURN RIGHT TO DECLERO STREET AND PROCEED STRAIGHT TO LYDENBURG AND PROCEED STRAIGHT TO R36 OHRIGSTAD TURN RIGHT TO R53 STRAIGHT TO ACORNHOEK TAXI RANK AND RETURN THE SAME ROUTE.
- 7.1.1.3. KEMPTON PARK HOLDING AREA TEMPORARY ALLOCATED TAXI RANK (Origin), Kwamhlanga NU (Kwamahlanga) (Destination) - GPEMMNKPTA1420INP(1001TJ8201D510184572)FROM KEMPTON PARK HOLDING AREA TURN RIGHT TO CENTRAL AVENUE STRAIGHT TO JOIN R21 PROCEED STRAIGHT TURN RIGHT TO JOIN N1

HIGHWAY PROCEED STRAIGHT TURN RIGHT TO ZAMBESI DRIVE AND TURN LEFT TO JOIN MOLOTO ROAD AND PROCEED STRAIGHT TO KWA-MHLANGA TAXI RANK AND RETURN THE SAME ROUTE.

- 7.1.1.4. KEMPTON PARK HOLDING AREA TEMPORARY ALLOCATED TAXI RANK (Origin), Lebowakgomo (Lepelle-Nkumpi Rural) (Destination) GPEMMKPTA1421INP(1001TJ52097V10184573)FROM KEMPTON PARK HOLDING AREA TURN RIGHT TO CENTRAL AVENUE STRAIGHT TO JOIN R21 PROCEED STRAIGHT TURN RIGHT TO M87 PROCEED STRAIGHT AND TURN RIGHT TO R50 BAPSFONTEIN TURN LEFT R25 PROCEED STRAIGHT TURN LEFT TO R568 ENKANDUSTRIA PROCEED STRAIGHT TO KWA-MHLANGA TURN RIGHT TO JOIN MOLOTO ROAD PROCEED STRAIGHT TO MARLE HULL TURN LEFT YO R518 PROCEED STRAIGHT TO MOLETLANE VILLAGE DISCO RANK, PROCEED STRAIGHT TURN RIGHT TO LEBOWAKGOMO AND STRAIGHT TO PODINGWANE 1&2 AND RETURN TO THE SAME ROUTE.
- 7.1.1.5. KEMPTON PARK HOLDING AREA TEMPORARY ALLOCATED TAXI RANK (Origin), Witbank (Witbank) (Destination) -GPEMMKPTA1410A1INP(1001TJ8203FF10184570) FROM KEMPTON PARK HOLDING AREA TURN RIGHT TO CENTRAL AVENUE STRAIGHT TO JOIN R21 TURN RIGHT TO JOIN ATLAS ROAD TURN LEFT TO JOIN N12, PROCEED AND OFFRAMP INTO R555, TURN RIGHT INTO MAIN STREET AND PROCEED STRAIGHT TO WITBANK TAXI RANK AND RETURN TO THE SAME.
- 7.1.1.6. KEMPTON PARK HOLDING AREA TEMPORARY ALLOCATED TAXI RANK (Origin), Kwamhlanga (Kwamahlanga) (Destination) GPEMMKPTA1419INP(1001TJ8201D610184571)

FROM KEMPTON PARK HOLDING AREA TURN RIGHT TO CENTRAL AVENUE STRAIGHT TO JOIN R21 PROCEED STRAIGHT TURN RIGHT TO M87 PROCEED STRAIGHT TURN RIGHT R50 BAPSFONTEIN TURN LEFT TO R568 TURN RIGHT TO JOIN ATLAS ROAD TURN LEFT TO JOIN N25 PROCEED STRAIGHT TURN LEFT TO R568 EKANDUSTRIA PROCEED STRAIGHT TO KWA-MHLANGA TURN RIGHT TO JOIN MOLOTO ROAD PROCEED STRAIGHT TO SIYABUSWA TAXI RANK RETURN THE SAME ROUTE.

- 7.1.1.7. KEMPTON PARK HOLDING AREA TEMPORARY ALLOCATED TAXI RANK (Origin), PIETERSBURG RSA TAXI RANK (Destination) - GPEMMKPTA1424INP(1001TJ50022Y10184576)FROM KEMPTON PARK HOLDING AREA TURN RIGHT TO CENTRAL AVENUE STRAIGHT TO JOIN R21, PROCEED STRAIGHT TO MOKOPANE, PROCEED STRAIGHT TO NABOOM SPRUIT AND PROCEED STRAIGHT TO POTGIETERSRUS PROCEED STRAIGHT TO PIETERSBURG PICK N PAY TAXI RANK AND RETURN THE THE SAME ROUTE.
- 7.1.1.8. KEMPTON PARK MAIN TAXI RANK (Origin), Schoemansdal (Nkomazi Rural) (Destination) -GPEMMKPTA1426INP(1001N78207AA10186167)FROM KEMPTON PARK MAIN TAXI RANK, PRETORIA ROAD TO SCHOEMANSDAL JUNCTION SHOPPING PLAZA TAXI RANK IN MPUMALANGA PROVINCE.

FROM KEMPTON PARK MAIN TAXI RANK PRETORIA ROAD, TURN RIGHT CENTRAL AVE AND JOIN R21 FREE WAY OFF RAMP INTO ATLAS ROAD, PROCEED STRAIGHT AND TURN LEFT INTO N12 WITBANK FREE WAY, PROCEED STRAIGHT INTO N4 MIDDLEBURG TOLL ROUTE PROCEED STRAIGHT AND PASS MACHADO TOLL GATE INTO N4 ROUTE AND PASS NELSPRUIT CBD, CROSS OVER R40 INTO SAMORA MICHEL DRIVE, PROCEED INTO N4 PASS KANYAMAZANE AND MATSULA OFF RAMP INTO KHOMAZI TOLL PLAZA GATE STRAIGHT WITH N4 PASS MALELANA AIR STREET AND DROP OFF PROCEED AND TURN LEFT INTO JEPPES REEF R570, PROCEED STRAIGHT TO SCHOEMANSDAL JUNCTION SHOPPING PLAZA TAXI RANK, DROP OFF AND LOAD AS PER ARRANGEMENT AND RETURN WITH THE SAME ROUTE TO KEMPTON PARK TAXI RANK.

7.1.1.9. KEMPTON PARK MAIN TAXI RANK (Origin), Schoemansdal (Nkomazi Rural) (Destination) -GPEMMKPTA1426-INP(1001N78207AA10186168)FROM KEMPTON PARK MAIN TAXI RANK, PRETORIA ROAD TO SCHOEMANSDAL JUNCTION SHOPPING PLAZA TAXI RANK IN MPUMALANGA PROVINCE.

FROM KEMPTON PARK MAIN TAXI RANK PRETORIA ROAD, TURN RIGHT CENTRAL AVE AND JOIN R21 FREE WAY OFF RAMP INTO ATLAS ROAD, PROCEED STRAIGHT AND TURN LEFT INTO N12 WITBANK FREE WAY, PROCEED STRAIGHT INTO N4 MIDDLEBURG TOLL ROUTE PROCEED STRAIGHT AND PASS MACHADO TOLL GATE INTO N4 ROUTE AND PASS NELSPRUIT CBD, CROSS OVER R40 INTO SAMORA MICHEL DRIVE, PROCEED INTO N4 PASS KANYAMAZANE AND MATSULA OFF RAMP INTO KHOMAZI TOLL PLAZA GATE STRAIGHT WITH N4 PASS MALELANA AIR STREET AND DROP OFF PROCEED AND TURN LEFT INTO JEPPES REEF R570, PROCEED STRAIGHT TO SCHOEMANSDAL JUNCTION SHOPPING PLAZA TAXI RANK, DROP OFF AND LOAD AS PER ARRANGEMENT AND RETURN WITH THE SAME ROUTE TO KEMPTON PARK TAXI RANK.

7.1.1.1 KEMPTON PARK MAIN TAXI RANK (Origin), Thohoyandou (Thohayandou) (Destination) -GPEMMKPTA1426-IV(1001N75209HL10186308)VENDA TAXI RANK (MVUSULUDZO) DESCRIPTION: FROM KEMPTON PARK TAXI RANK JOIN PRETORIA ROAD TURN LEFT JOIN R21, TURN RIGHT INTO N1 PROCEED STRAIGHT INTO KRANSKOP TOLL GATE

PROCEED STRAIGHT INTO GROBLER STREET TURN LEFT INTO MARKS STREET PROCEED STRAIGHT AND JOIN LANDROS MARE TURN RIGHT INTO N1 PASS BOTLOKWA TAXI RANK DROP OFF AND PROCEED STRAIGHT ON N1 TO MAKHADO TAXI RANK DOP OFF TURN RIGHT AND JOIN R524 TO THOHOYANDOU TURN LEFT INTO MAIN ROAD TURN RIGHT INTO THE DEPARTMENT OF LABOUR TURN LEFT INTO MVUSULUDZO TAXI RANK DROP OFF AND LOAD RETURN BACK THE SAME ROUTE TO OAKMOOR WEST TAXI

- 7.1.1.1 TEMBISA HOSPITAL TAXI RANK(MAIN LINE) (Origin), ISANDO CROWN CORK TAXI RANK (Destination) -GPEMMKPTA1409(1001SE1001TM00054675)FROM TEMBISA HOSPITAL LOAD TURN RIGHT INTO SAMORA MARCHEL TURN RIGHT INTO REVEREND NAMANI (3 OPTIONS) MAINLINE, STRAIGHT LINE & RABASOTHO LINE TURN LEFT, OR RIGHT OR STRAIGHT INTO ANDREW MAPHETHO DRIVE PROCEED AND JOIN ZUURFONTEIN ROAD TO JOIN ISANDO ROAD TURN LEFT INTO BREWERY STREET TURN RIGHT INTO MONTEER STREET DROP OFF AND LOAD TURN RIGHT INTO FONDARY ROAD DROP OFF AND LOAD TO CROWNCORK ISANDO TAXI RANK AND RETURN BACK SAME ROUTE.
- 7.1.1.1 KEMPTON PARK HOLDING AREA TEMPORARY ALLOCATED TAXI RANK (Origin), Witbank (Witbank) (Destination) -GPEMMKPTA1410INP(1001TJ8203FF10178431)FROM KEMPTON PARK HOLDING AREA TURN RIGHT TO CENTRAL AVENUE TRAIGHT TO JOIN R21 AND PROCEED STRAIGHT TURN RIGHT TO JOIN M87 PROCEED STRAIGHT TO TURN RIGHT TO R50 TURN LEFT TO BAPSFONTEIN R25 PROCEED TO BRONKHORSPRUIT TURN RIGHT TO JOIN N4 HIGHWAY, PROCEED AND JOIN MAIN STREET, PROCEED STRAIGHT TO WITBANK TAXI RANK AND RETURN TO THE SAME ROUTE.
  B.FROM KEMPTON PARK HOLDING AREA TURN RIGHT TO CENTRAL AVENUE STRAIGHT TO JOIN R21 TURN RIGHT TO JOIN ATLAS ROAD TURN LEFT TO JOIN N12 TURN HIGH WAY PROCEED STRAIGHT TO WITBANK TAXI RANK AND RETURN TO THE SAME.
- 7.1.1.1 KEMPTON PARK MAIN TAXI RANK (Origin), Moletlane Village (Lepelle-Nkumpi Rural) (Destination) -GPEMMKPTA1412A(1001N7520AKX10184123)FROM KEMPTON PARK HOLDING AREA TURN RIGHT TO CENTRAL AVENUE

STRAIGHT TO JOIN R21PROCEED STRAIGHT TURN OFF TO JOIN N1 HIGHWAY PROCEED STRAIGHT TURN RIGHT TO SETLERS ROAD TURN LEFT TO CRECY R516 TURN LEFT TO RPEDTAN R516 PROCEED STRAIGHT TO MOLETLANE VILLAGE DISCO RANK AND PROCEED

- 7.1.1.1 KEMPTON PARK HOLDING AREA TEMPORARY ALLOCATED TAXI RANK (Origin), GERMISTON MAIN TAXI RANK (Destination) GPEMMKPTA1407(1001TJ1001MM00054677)kempKEMPTON PARK HOLDING AREA TEMPORARY ALLOCATED TAXI RANK LOAD TURN RIGHT INTO PRETOTRIA ROAD PROCEED STRAIGHT TO JOIN YORK STREET PROCEED STRAIGHT TO JET PARK ROAD DROP OFF AND LOAD ALONG THE ROUTE TURN RIGHT INTO NORTH REEF, TURN LEFT INTO KRAFT STREET PROCEED STRAIGHT TO ACACIA STREET PROCEED STRAIGHT TO HOMESTEAD STREET TURN RIGHT INTO MAIN REEF ROAD DROP OFF AND LOAD ALONG THE ROUTE TURN LEFT INTO STANLEY STREET DROP OFF AND LOAD ALONG THE ROUTE TURN LEFT INTO STANLEY STREET DROP OFF AND LOAD ALONG THE ROUTE TURN RIGHT INTO KESWICK ROAD PROCEED STRAIGHT TO JOIN VICTORIA ROAD TURN LEFT INTO JACK STREET PROCEED STRAIGHT TO PARK, TURN RIGHT INTO RAILWAY STREET TURN LEFT INTO PLANTATION ROAD TURN RIGHT INTO THE GERMISTON MAIN TAXI RANK.
- 7.1.1.1 KEMPTON PARK MAIN TAXI RANK (Origin), PHOMOLONG TAXI RANK (Destination) -GPEMMKPTA1406(1001N71001MS00054678)KEMPTON PARK MAIN TAXI RANK LOAD TURN LEFT INTO PRETORIA ROAD PROCEED STRAIGHT AND TURN RIGHT INTO C.R. SWART DRIVE, TO JOIN ZUURFONTEIN ROAD ALONG THE ROUTE DROP OFF AND LOAD PROCEED STRAIGHT TO ANDREW MAPHETO ALONG THE ROUTE DROP OFF AND LOAD ,TURN LEFT INTO S.M. SONGO ROAD DROP OFF AND LOAD ALONG THE ROUTE , TURN LEFT INTO MADUNA DRIVE , TURN RIGHT INTO EDWARD AVENUE TURN LEFT TO PHOMOLONG TAXI RANK RETURN BACK TURN RIGHT INOT EDWARD ROAD TURN RIGHT INTO MADUNA, TURN LEFT INTO S.M.SONGO ,TURN RIGHT INTO ANDREW MAPHETHO TO KEMPTON PARK MAIN TAXI RANK.
- 7.1.1.1 TEMBISA HOSPITAL TAXI RANK(MAIN LINE) (Origin), CROYDON TAXI RANK (Destination) -GPEMMKPTA1418(1001SE1001TQ00054676)FROM TEMBISA HOSPITAL LOAD TURN RIGHT INTO SAMORA MARCHEL TURN RIGHT INTO REVEREND NAMANI (3 OPTIONS) MAINLINE, STRAIGHT LINE & RABASOTHO LINE TURN LEFT, OR RIGHT OR STRAIGHT INTO ANDREW MAPHETHO DRIVE PROCEED AND JOIN ZUURFONTEIN ROAD TO JOIN ISANDO ROAD TURN RIGHT INTO BRABAZON INTO CROYDON TAXI RANK DDROP OFF AND LOAD AND RETURN SAME ROUTE TO TEMBISA HOSPITAL TAXI RANK.
- 7.1.1.1 TEMBISA HOSPITAL TAXI RANK(MAIN LINE) (Origin), CROYDON TAXI RANK (Destination) -GPEMMKPTA1418A1(1001SE1001TQ00054674)FROM TEMBISA HOSPITAL LOAD TURN RIGHT INTO SAMORA MARCHEL TURN RIGHT INTO REVEREND NAMANI (3 OPTIONS) MAINLINE, STRAGHT LINE & RABASOTHO LINE TURN LEFT,OR TURN RIGHT OR PROCEED STRAIGHT INTO ANDREW MAPHETHO DRIVE PROCEED AND JOIN ZUURFONTEIN ROAD TO JOIN ISANDO ROAD TURN RIGHT INTO SERENA STREET DROP OFF AND LOAD ALONG THE ROUTE,TURN RIGHT INTO JACOB LOOTS PROCEED STRAIGHT INTO MAJOR MILLER, MAKE A U-

TURN RETURN SAME ROUTE TILL TURN RIGHT INTO ISANDO ROAD TURN RIGHT INTO BRABAZON TO JOIN CROYDON TAXI RANK DROP OFF AND LOAD AND RETURN BACK SAME ROUTE TO TEMBISA HOSPITAL TAXI RANK.

- 7.1.1.1 KEMPTON PARK MAIN TAXI RANK (Origin), MIDRAND MAIN TAXI RANK (Destination) -GPEMMKPTA1411(1001N71001KO10054671)FROM KEMPTON PARK MAIN TAXI RANK LOAWD TURN RIGHT INTO KRAAYENBRINK TURN LEFT INTO PRETORIA OLD TURN LEFT INTO C.R.SWART PROCEED STRAIGHT IN TO ZUURFONTEIN TURN LEFT INTO ALLANDALE ROAD TURN RIGHT INTO R101 TURN LEFT INTO SUTTIE ROAD PROCEED STRAGHT TO JOIN JAMES STREET TURN RIGHT INTO OLD PRETORIA ROAD DROP OFF AND LOAQD PROCEED STRAIGHT AND TURN RIGHT INTO SOUTH STREET AND TURN LEFT INTO MARKET STREET TO MIDRAND TAXI RANK RETURN BACK SAME ROUTE.
- 7.1.1.1 TEMBISA HOSPITAL TAXI RANK(MAIN LINE) (Origin), ELANDSFONTEIN TEMPORARY ALLOCATED TAXI RANK (Destination) - GPEMMKPTA1415(1001SE1001TO00054673)FROM TEMBISA HOSPITAL LOAD TURN RIGHT INTO SAMORA MARCHEL TURN RIGHT INTO REVEREND NAMANI (3 OPTIONS) MAINLINE, STRAGHT LINE & RABASOTHO LINE TURN LEFT, OR RIGHT OR STRAIGHT INTO ANDREW MAPHETHO DRIVE PROCEED AND JOIN ZUURFONTEIN ROAD TO JOIN ISANDO ROAD PROCEED STRAIGHT DROP OFF AND LOAD TURN LEFT INTO DIESEL STREET TURN RIGHT INTO HATTINGH STREET PROCEED STRAIGHT INTO PROCEED STRAIGHT INTO CORNER KRAFT AND AMBER STREET ALONG THE ROUTE DROP OFF AND LOAD AND RETURN SAME ROUTE.
- 7.1.1.2 TEMBISA HOSPITAL TAXI RANK(MAIN LINE) (Origin), SPARTAN INDUSTRIAL AREA CORNER FITTER AND GREEN ROAD (Destination) - GPEMMKPTA1408(1001SE1001TL00054672)FROM TEMBISA HOSPITAL LOAD TURN RIGHT INTO SAMORA MARCHEL TURN RIGHT INTO REVEREND NAMANI (3 OPTIONS) MAINLINE, STRAGHT LINE & RABASOTHO LINE TURN LEFT AND RIGHT INTO ANDREW MAPHETHO DRIVE PROCEED AND JOIN ZUURFONTEIN ROAD TURN RIGHT INTO PLEIN STREET DROP OF AND LOAD TURN LEFT INTO LOVATO STREET TURN RIGHT INTO FOREMAN DROP OFF AND LOAD TURN LEFT INTO VUURSLAG STREET DROP OFF AND LOAD BACK INTO FOREMAN PROCEED UNTIL JOIN PLEIN ROAD DROP OFF AND LOAD TURN RIGHT INTO CHESTNUT STREET DROP OFF AND LOAD OR PROCEED TO NEWTON STREET DROP OFF AND LOAD OR TURN INTO KELVIN ROAD DROP OFF AND LOADS TO JOIN CORNER FITTER ROAD AND CHESTNUT DROP OFF AND LOAD.
- 7.1.1.2 KEMPTON PARK MAIN TAXI RANK (Origin), RABIE RIDGE TAXI RANK (Destination) -GPEMMKPTA1401(1001N71001TI00054669)FROM KEMPTON PARK MAIN TAXI RANK LOAD, TURN LEFT INTO PRETORIA ROAD PROCEED AND TURN LEFT INTO C.R SWART, PROCEED STRAIGHT AND JOIN ZUURFONTEIN ROAD ALONG THE ROUTE DROP OFF AND LOAD, PROCEED STRAIGHT AND TURN LEFT INTO MODDERFONTEIN ROAD DROP OFF, PROCEED AND TURN RIGHT INTO RIETDUIKER ROAD DROP OFF, TURN LEFT KRAAI STREET DROP OFF, TURN LEFT INTO RABIE RIDGE TAXI RANK, DROP OFF AND LOAD RETURN BACK THE SAME ROUTE TO KEMPTON PARK MAIN TAXI RANK.
- 7.1.1.2 KEMPTON PARK MAIN TAXI RANK (Origin), TEMBISA HOSPITAL TAXI RANK(MAIN LINE) (Destination) GPEMMKPTA1402(1001N71001SE00054670)FROM KEMPTON PARK MAIN TAXI RANK LOAD. TURN LEFT INTO PRETORIA ROAD PROCEED AND TURN LEFT INTO C.R SWART, PROCEED STRAIGHT AND JOIN ZUURFONTEIN ROAD ALONG THE ROUTE DROP OFF AND LOAD, PROCEED STRAIGHT AND JOIN ANDREW MAPHETHU DRIVE DROP OFF AND LOAD, PROCEED ON ANDREW MAPHETHU ALONG THE ROUTE PASS THE FOLLOWING PLACES: MTHAMBEKA, SANGWENI, THITENG, LEKANENG, MPHO, ISIVANA, ISIZIBA, ENDULWENI ALONG THE ROUTE DROP OFF AND LOAD, PROCEED AND TURN RIGHT INTO HLAHLANDLELA STREET DROP OFF PROCEED AND TURN RIGHT INTO SAM MOLELE STREET DROP OFF. PROCEED AND TURN RIGHT INTO BRIAN MAZIBUKO DRIVE DROP OFF, PROCEED STRAIGHT UNTIL T-JUNCTION TURN RIGHT INTO REV RTJ NAMANE DRIVE DROP OFF AND LOAD, PROCEED TURN LEFT INTO RUTH FIRST STREET DROP OFF AND LOAD, PROCEED TURN RIGHT INTO ZEPH MOTHOPENG STREET DROP OFF AND LOAD, PROCEED AND JOIN GRIFFITHS MXENGE STREET DROP OFF AND LOAD, PROCEED AND TURN RIGHT INTO FLINT MAZIBUKO STREET DROP OFF AND LOAD, PROCEED INTO TEMBISA HOSPITAL TAXI RANK AT CORNER FLINT MAZIBUKO STREET AND SAMORA MACHEL STREET DROP OFF AND LOAD. IN RETURN: FROM TEMBISA HOSPITAL TAXI RANK AT CORNER FLINT MAZIBUKO AND SAMORA MACHEL STREET, TURN RIGHT INTO REV RTJ NAMANE AND RETURN BACK THE SAME ROUTE TO KEMPTON PARK MAIN TAXI RANK.
- 7.1.1.2 KEMPTON PARK HOLDING AREA TEMPORARY ALLOCATED TAXI RANK (Origin), JOHANNESBURG CORNER DE VILLIERS STREET AND CLAIM STREET TEMPORARY ALLOCATED TAXI RANK (Destination) -GPEMMKPTA1404(1001TJ1001TS10054659)FROM KEMPTON PARK HOLDING AREA TEMPORARY ALLOCATED TAXI RANK LOAD, TURN LEFT INTO PRETORIA ROAD, PROCEED AND TURN RIGHT CENTRAL ROAD, PROCEED AND JOIN VOORTREKKER ROAD, PROCEED AND TURN RIGHT INTO R21, PROCEED STRAIGHT AND JOIN R24, PROCEED AND JOIN N12, PROCEED AND JOIN BROADWAY ROAD DROP OFF, PROCEED AND JOIN KITCHENER AVENUE DROP OFF, PROCEED AND JOIN BEZEDUINHOUT ROAD DROP OFF, PROCEED AND JOIN COMMISSIONER STREET DROP OFF, AND TURN RIGHT INTO TROYE STREET DROP OFF, PROCEED AND JOIN TWIST STREET DROP OFF, TURN RIGHT INTO NOORD STREET DROP OFF, TURN RIGHT INTO JOHANNESBURG CORNER DE VILLIERS STREET AND CLAIM STREET TEMPORARY ALLOCATED TAXI RANK

DROP OFF AND LOAD.

IN RETURN: FROM JOHANNESBURG CORNER DE VILLIERS STREET AND CLAIM STREET TEMPORARY ALLOCATED TAXI RANK, PROCEED AND INTO CLAIM STREET AND TURN LEFT INTO MARKET STREET, RETURN BACK THE SAME ROUTE TO KEMPTON PARK HOLDING AREA TEMPORARY ALLOCATED TAXI RANK.

7.1.1.2 KEMPTON PARK MAIN TAXI RANK (Origin), TEMBISA HOSPITAL TAXI RANK(MAIN LINE) (Destination) -GPEMMKPTA1402A1(1001N71001SE00054660)FROM KEMPTON PARK MAIN TAXI RANK LOAD, INTO KRAAYENBRINK STREET, TURN LEFT INTO PRETORIA ROAD, PROCEED ALONG THE ROUTE DROP OFF AND LOAD, PROCEED STRAIGHT AND TURN LEFT INTO TEMBISA NEW ROAD ALONG THE ROUTE DROP OFF AND LOAD, PROCEED AND JOIN RUTH FIRST DROP OFF AND LOAD, TURN RIGHT INTO ZEPH MOTHOPENG ALONG THE ROUTE DROP OFF AND LOAD, PROCEED AND JOIN GRIFFITHS MXENGE STREET DROP OFF AND LOAD, PROCEED AND JOIN GRIFFITHS MXENGE STREET DROP OFF AND LOAD, PROCEED AND TURN RIGHT INTO FLINT MAZIBUKO STREET DROP OFF AND LOAD, PROCEED INTO TEMBISA HOSPITAL TAXI RANK AT CORNER FLINT MAZIBUKO STREET DROP OFF AND LOAD.

RETURN ROUTE : FROM TEMBISA HOSPITAL TAXI RANK AT CORNER FLINT MAZIBUKO AND SAMORA MACHEL STREET, JOIN SAMORA MACHEL, TURN RIGHT INTO REV RTJ NAMANE STREET ALONG THE ROUTE DROP OFF AND LOAD, RETURN BACK THE SAME ROUTE TO KEMPTON PARK MAIN TAXI RANK.

- 7.1.1.2 KEMPTON PARK HOLDING AREA TEMPORARY ALLOCATED TAXI RANK (Origin), POMONA CORNER HIGH STREET AND THOMAS STREET TEMPORARY ALLOCATED TAXI RANK (Destination) -GPEMMKPTA1410(1001TJ1001TR00054650)FROM KEMPTON PARK HOLDING TEMPORARY ALLOCATED TAXI RANK LOAD TURN RIGHT INTO PRETORIA ROAD TURN LEFT INTO PARK STREET TURN RUGHT LANGENHOVEN STREET TURN LEFT INTO ALBATROS PROCEED STRAIGHT TO POMONA ROAD DROP OFF AND LOAD PROCEED STRAIGHT TO 3RD AVENUE PROCEED STRAIGHT TO ELM ROAD TURN RIGHT INTO GLEN GORIE STREET PROCEED TO BENONI TURN RIGHT INTO QUEENSBERY STREET DROP OFF AND LOAD, PROCEED AND TURN LEFT AT THOMAS DROP OFF AND LOAD TURN RIGHT OR LEFT INTO HIGH ROAD DROP OFF AND LOAD PROCEED ON LEFT ON HIGH ROAD TURN RIGHT INTO GREAT NORTH TURN LEFT INTO POMONA ROAD TO JOIN ALBATROS TURN RIGHT CIPRESS STREET AND TURN LEFT TO JOIN PARK STREET OR TURN RIGHT INTO GLADIATOR AND TURN LEFT TO JOIN PARK TURN RIGHT AT PRETORUIS STREET AND LEFT INTO KEMPTON PARK HOLDING AREA.
- 7.1.1.2 KEMPTON PARK HOLDING AREA TEMPORARY ALLOCATED TAXI RANK (Origin), DAVEYTON SQUARE TAXI RANK (Destination) - GPEMMKPTA1416(1001TJ1001TP00054651)FROM KEMPTON PARK HOLDING AREA TEMPORARY ALLOCATED TAXI RANK LOAD TURN RIGHT INTO PRETORIA ROAD TURN LEFT INTO PARKS ROAD (3 OPTIONS) GLADIATOR, CYPRESS AND LANGENHOVEN TURN RIGHT INTO ALBATROS PROCEED STRAIGHT INTO POMONA ROAD PROCEED TO 3RD AVENUE PROCEED STRAIGHT INTO ELM ROAD PROCEED STRAIGHT INTO BIRCH ROAD TURN LEFT INTO ZESFONTEIN ROAD TURN RIGHT INTO GELDENHUIS ROAD TURN RIGHT INTO KERK STREET TURN LEFT INTO LURIE STREET PROCEED STRAIGHT TO JOIN TURTON PROCEED STRAIGHT TO ESSELEN TURN RIGHT INTO EMBUSWENI TO JOIN DAVEYTON SQUARE TAXI RANK DROP OFF AND LOAD, AND RETURN BACK SAME ROUTE TO ISANDO/CROWN CORK TAXI RANK AT FOUNDARY ROAD.
- 7.1.1.2 KEMPTON PARK HOLDING AREA TEMPORARY ALLOCATED TAXI RANK (Origin), ALEXANDRA (WYNBERG) CORNER 4TH STREET AND NORTH STREET (Destination) - GPEMMKPTA1414(1001TJ1001TT10054652)FROM KEMPTON PARK HOLDING AREA TEMPORARY ALLOCATED TAXI RANK LOAD TURN RIGHT INTO PRETORIA TURN RIGHT INTO PLEIN ST6REET TURN RIGHT INTO ZUURFONTEIN ROAD LEFT INTO PARKLAND ROAD LEFT INTO MODDERFONTEIN PROCEED STRAIGHTDROP OFF AND LOAD RIGHT INTO WORDS WORTH PROCEED TO MAIN ROAD PROCEED STRAIGHT INTO CUNNING ROAD DROP OFF AND LOAD PROCEDE STRAIGHT TURN LEFT INTO WYNBERG/ LONDON ROAD PROCEED STRAIGHT TO ARKWRIGHT TURN RIGHT INTO 3RD STREET TURN L EFT DROP OFF AND LOAD AND TURN RIGHT INTO 4TH STREET PROCEED TO ALEXANDRA (WYNBERG) CORNER 4TH STREET AND NORTH STREET.

## ALTERNATIVE ROUTE:

FROM CUNNING ROAD PROCEED STRAIGHT TO 13TH AVENUE DROP OFFR AND LOAD TURN LEFT INTO ROOSEVELDT DROP OFF ALONG THE ROUTE, TURN RIGHT INTO 1ST AVENUE TURN LEFT INTO 2ND STREET TURN LEFT AND TURN RIGHT INTO 4TH STREET AT THE TAXI RANK DROP OFF AND LOAD RETURN SAME ROUTE.

- 7.1.1.2 KEMPTON PARK HOLDING AREA TEMPORARY ALLOCATED TAXI RANK (Origin), BRAKPAN TAXI RANK (Destination) GPEMMKPTA1413(1001TJ10010700054653)FROM KEMPTON PARK HOLDING AREA TEMPORARY ALLOCATED TAXI RANK LOAD TURN LEFT INTO PRETORIA ROAD ,TURN RIGHT INTO CENTRAL AVENUE JOIN VOORTREKKER STREET JOIN R21 PROCEED STRAIGHT TO JOIN N2 TURN LEFT INTO N12 PROCEED STRAIGHT TURN RIGHT INTO SNAKE ROAD,TURN LEFT INTO M46 ROAD PROCEED STRAIGHT DROP OFF AND LOAD ALONG THE ROUTE TURN LEFT INTO BRAKPAN ROAD PROCEED STRAIGHT TO STATION ROAD DROP OFF AND LOAD AT BRAKPAN TAXI RANK AND RETURN BACK SAME ROUTE.
- 7.1.1.2 KEMPTON PARK HOLDING AREA TEMPORARY ALLOCATED TAXI RANK (Origin), BOKSBURG DUNSWART TAXI 119

RANK (Destination) - GPEMMKPTA1412(1001TJ1001TN00054654)FROM KEMPTON PARK HOLDING AREA TEMPORARY ALLOCATED TAXI RANK LOAD TURN LEFT INTO PRETORIA ROAD TURN RIGHT INTO CENTRAL AVENUE TO JOIN VOORTREKKER ROAD, JOIN R21 PROCEED STRAIGHT TO JOIN RIETFONTEIN DROP OFF AND LOAD AT EAST RAND MALL PROCEED STRAIGHT AND DROP OFF ALONG THE ROAD TURN LEFT INTO CARSON STREET TO JOIN MAIN REEF ROAD INTO THE DUNSWART TAXI RANK, RETURN ON R21 TURN LEFT INTO GRIFFITHS STREET DROP OFF TURN RIGHT INTO PRETORIA ROAD DROP OFF PROCEED TO YORK STREET PROCEED STRAIGHT TO PRETORIA ROAD TURN LEFT INTO A HOLDING AREA.

- 7.1.1.3 KEMPTON PARK HOLDING AREA TEMPORARY ALLOCATED TAXI RANK (Origin), BOKSBURG DUNSWART TAXI RANK (Destination) - GPEMMKPTA1412A1(1001TJ1001TN00054655)FROM KEMPTON PARK HOLDING AREA TEMPORARY ALLOCATED TAXI RANK LOAD TURN RIGHT INTO PRETORIA ROAD TURN LEFT INTO PARK STREET, TURN RIGHT INTO GLADIATOR STREET/ CYPRESS/ LANGENHOVEN STREET TURN RIGHT INTO ALBATROS STREET DROP OFF AND LOAD ALONG THE ROUTE PROCEED STRAIGHT AND TURN AND RIGHT INTO GREAT NORTH TURN RIGHT INTO ATLAS ROAD DROP OFF AND LOAD PROCEED STRAIGHT AND TURN LEFT AND RIGHT INTO MAIN REEF ROAD INTO DUNSWART DROP OFF AND LOAD.
- 7.1.1.3 KEMPTON PARK HOLDING AREA TEMPORARY ALLOCATED TAXI RANK (Origin), JOHANNESBURG CORNER DE VILLIERS STREET AND CLAIM STREET TEMPORARY ALLOCATED TAXI RANK (Destination) -GPEMMKPTA1404A1(1001TJ1001TS10054656)FROM KEMPTON PARK HOLDING AREA TEMPORARY ALLOCATED TAXI RANK LOAD, TURN LEFT INTO PRETORIA ROAD, PROCEED AND TURN RIGHT CENTRAL AVENUE, PROCEED AND JOIN VOORTREKKER ROAD, PROCEED AND TURN RIGHT INTO R21, PROCEED STRAIGHT AND JOIN R24, PROCEED AND JOIN N12, PROCEED AND JOIN BROADWAY ROAD DROP OFF, PROCEED AND JOIN KITCHENER AVENUE DROP OFF, PROCEED AND JOIN BEZEDUINHOUT ROAD DROP OFF, PROCEED AND JOIN COMMISSIONER STREET DROP OFF, AND TURN RIGHT INTO TROYE STREET DROP OFF, PROCEED AND JOIN TWIST STREET DROP OFF, TURN RIGHT INTO NOORD STREET DROP OFF, TURN RIGHT INTO JOHANNESBURG CORNER DE VILLIERS STREET AND CLAIM STREET TEMPORARY ALLOCATED TAXI RANK DROP OFF AND LOAD.

RETURN: FROM JOHANNESBURG CORNER DE VILLIERS STREET AND CLAIM STREET TEMPORARY ALLOCATED TAXI RANK, PROCEED AND INTO CLAIM STREET AND TURN LEFT INTO MARKET STREET, RETURN BACK THE SAME ROUTE UNTIL R24, TURN LEFT INTO BARBARA ROAD, TURN BARBARA ZONE ROAD DROP OFF AND LOAD, PROCEED AND JOIN ANDRE GREYVENSTEIN STREET DROP OFF AND LOAD, TURN LEFT INTO YORK STREET DROP OFF AND LOAD PROCEED AND JOIN PRETORIA ROAD DROP OFF AND LOAD, TURN LEFT INTO KEMPTON PARK HOLDING AREA TEMPORARY ALLOCATED TAXI RANK.

- 7.1.1.3 KEMPTON PARK HOLDING AREA TEMPORARY ALLOCATED TAXI RANK (Origin), IMPALA TEMPORARY ALLOCATED TAXI RANK (Destination) - GPEMMKPTA1405(1001TJ1001TK00054657)FROM KEMPTON PARK HOLDING AREA TEMPORARY ALLOCATED TAXI RANK LOAD, TURN LEFT INTO PRETORIA ROAD, PROCEED AND TURN RIGHT CENTRAL AVENUE, PROCEED AND JOIN VOORTREKKER ROAD, PROCEED AND TURN LEFT TO JOIN R21, PROCEED STRAIGHT AND TURN LEFT AND TURN RIGHT INTO ATLAS ROAD DROP OFF AND LOAD,TURN RIGHT AND PROCEED STRAIGHT AND TURN RIGHT INTO BONAERO DRIVE, TURN RIGHT AND MAKE A U- TURN , DROP OFF AND LOAD AT SAFAIR FACTORY TURN RIGHT AT JMB HERTZOG PROCEED STRAIGHT AND JOIN TEMPEL HOF SOUTH AND TURN RIGHT INTO ALTLAS TURN RIGHT INTO DENEL AVIATION ,TURN RIGHT INTO ATLAS ROAD ,TURN LEFT INTO FINCH ROAD DROP OFF AND LOAD, TURN RIGHT INTO REIER ROAD DROP OFF AND LOAD, PROCEED TO JOIN MERCURY STREET, TURN RIGHT INTO ATLAS DROP OFF AND LOAD AT IMPALA TEMPORARY ALLOCATED TAXI RANK RETURN BACK TO JOIN ATLAS ROAD,TURN RIGHT AND TURN LEFT INTO GREAT NORTH PROCEED STRAIGHT AND TURN LEFT TO JOIN POMONA ROAD PROCEED AND JOIN ALBATROS TURN RIGHT CIPRESS STREET AND TURN LEFT TO JOIN PARK STREET OR TURN RIGHT INTO GLADIATOR AND TURN LEFT TO JOIN PARK TURN RIGHT AT PRETORUIS STREET AND LEFT INTO KEMPTON PARK HOLDING AREA TEMPORARY ALLOCATED.
- 7.1.1.3 ISANDO CROWN CORK TAXI RANK (Origin), KEMPTON PARK HOLDING AREA TEMPORARY ALLOCATED TAXI RANK (Destination) - GPEMMKPTA1417(1001TM1001TJ00054658)FROM KEMPTON PARK HOLDING AREA TEMPORARY ALLOCATED TAXI RANK LOAD, TURN LEFT INTO PRETORIA ROAD, PROCEED AND TURN RIGHT CENTRAL AVENUE, PROCEED AND JOIN VOORTREKKER ROAD, PROCEED AND TURN RIGHT INTO R21, PROCEED STRAIGHT AND JOIN R24, PROCEED AND JOIN N12, PROCEED AND JOIN BROADWAY ROAD DROP OFF, PROCEED AND JOIN KITCHENER AVENUE DROP OFF, PROCEED AND JOIN BEZEDUINHOUT ROAD DROP OFF, PROCEED AND JOIN COMMISSIONER STREET DROP OFF, AND TURN RIGHT INTO TROYE STREET DROP OFF, PROCEED AND JOIN TWIST STREET DROP OFF, TURN RIGHT INTO NOORD STREET DROP OFF, TURN RIGHT INTO JOHANNESBURG CORNER DE VILLIERS STREET AND CLAIM STREET TEMPORARY ALLOCATED TAXI RANK DROP OFF AND LOAD.

RETURN: FROM JOHANNESBURG CORNER DE VILLIERS STREET AND CLAIM STREET TEMPORARY ALLOCATED TAXI RANK, PROCEED AND INTO CLAIM STREET AND TURN LEFT INTO MARKET STREET,

RETURN BACK THE SAME ROUTE UNTIL R24, TURN LEFT INTO BARBARA ROAD, TURN BARBARA ZONE ROAD DROP OFF AND LOAD, PROCEED AND JOIN ANDRE GREYVENSTEIN STREET DROP OFF AND LOAD, TURN LEFT INTO YORK STREET DROP OFF AND LOAD PROCEED AND JOIN PRETORIA ROAD DROP OFF AND LOAD, TURN LEFT INTO KEMPTON PARK HOLDING AREA TEMPORARY ALLOCATED TAXI RANK.

1) AOGPGP0125413 2) SESI SHONISANI MOK	OMA 3) 595 ISITHAMA SECTION, TEMBISA, KEMPTON
6 6203230349080	PARK, 1632 KEMPTON PARK TAXI ASSOCIATION
4) not available New OL	5) 1 x 15 (Seating)
6)	Gazette Number: EKU - New App 31 (10 Sep 2018)

7.1.) Proposed List of Routes

7.1.1.) Minibus taxi-type service

7.1.1.1 ISANDO CROWN CORK TAXI RANK (Origin), KEMPTON PARK HOLDING AREA TEMPORARY ALLOCATED TAXI RANK (Destination) - GPEMMKPTA1417(1001TM1001TJ00054658)FROM KEMPTON PARK HOLDING AREA TEMPORARY ALLOCATED TAXI RANK LOAD, TURN LEFT INTO PRETORIA ROAD, PROCEED AND TURN RIGHT CENTRAL AVENUE, PROCEED AND JOIN VOORTREKKER ROAD, PROCEED AND TURN RIGHT INTO R21, PROCEED STRAIGHT AND JOIN R24, PROCEED AND JOIN N12, PROCEED AND JOIN BROADWAY ROAD DROP OFF, PROCEED AND JOIN KITCHENER AVENUE DROP OFF, PROCEED AND JOIN BEZEDUINHOUT ROAD DROP OFF, PROCEED AND JOIN COMMISSIONER STREET DROP OFF, AND TURN RIGHT INTO TROYE STREET DROP OFF, PROCEED AND JOIN TWIST STREET DROP OFF, TURN RIGHT INTO NOORD STREET DROP OFF, TURN RIGHT INTO JOHANNESBURG CORNER DE VILLIERS STREET AND CLAIM STREET TEMPORARY ALLOCATED TAXI RANK DROP OFF AND LOAD.

RETURN: FROM JOHANNESBURG CORNER DE VILLIERS STREET AND CLAIM STREET TEMPORARY ALLOCATED TAXI RANK, PROCEED AND INTO CLAIM STREET AND TURN LEFT INTO MARKET STREET,

RETURN BACK THE SAME ROUTE UNTIL R24, TURN LEFT INTO BARBARA ROAD, TURN BARBARA ZONE ROAD DROP OFF AND LOAD, PROCEED AND JOIN ANDRE GREYVENSTEIN STREET DROP OFF AND LOAD, TURN LEFT INTO YORK STREET DROP OFF AND LOAD PROCEED AND JOIN PRETORIA ROAD DROP OFF AND LOAD, TURN LEFT INTO KEMPTON PARK HOLDING AREA TEMPORARY ALLOCATED TAXI RANK.

- 7.1.1.2. KEMPTON PARK HOLDING AREA TEMPORARY ALLOCATED TAXI RANK (Origin), DAVEYTON SQUARE TAXI RANK (Destination) - GPEMMKPTA1416(1001TJ1001TP00054651)FROM KEMPTON PARK HOLDING AREA TEMPORARY ALLOCATED TAXI RANK LOAD TURN RIGHT INTO PRETORIA ROAD TURN LEFT INTO PARKS ROAD (3 OPTIONS) GLADIATOR, CYPRESS AND LANGENHOVEN TURN RIGHT INTO ALBATROS PROCEED STRAIGHT INTO POMONA ROAD PROCEED TO 3RD AVENUE PROCEED STRAIGHT INTO ELM ROAD PROCEED STRAIGHT INTO BIRCH ROAD TURN LEFT INTO ZESFONTEIN ROAD TURN RIGHT INTO GELDENHUIS ROAD TURN RIGHT INTO KERK STREET TURN LEFT INTO LURIE STREET PROCEED STRAIGHT TO JOIN TURTON PROCEED STRAIGHT TO ESSELEN TURN RIGHT INTO EMBUSWENI TO JOIN DAVEYTON SQUARE TAXI RANK DROP OFF AND LOAD, AND RETURN BACK SAME ROUTE TO ISANDO/CROWN CORK TAXI RANK AT FOUNDARY ROAD.
- 7.1.1.3. KEMPTON PARK HOLDING AREA TEMPORARY ALLOCATED TAXI RANK (Origin), BRAKPAN TAXI RANK (Destination) GPEMMKPTA1413(1001TJ10010700054653)FROM KEMPTON PARK HOLDING AREA TEMPORARY ALLOCATED TAXI RANK LOAD TURN LEFT INTO PRETORIA ROAD ,TURN RIGHT INTO CENTRAL AVENUE JOIN VOORTREKKER STREET JOIN R21 PROCEED STRAIGHT TO JOIN N2 TURN LEFT INTO N12 PROCEED STRAIGHT TURN RIGHT INTO SNAKE ROAD,TURN LEFT INTO M46 ROAD PROCEED STRAIGHT DROP OFF AND LOAD ALONG THE ROUTE TURN LEFT INTO BRAKPAN ROAD PROCEED STRAIGHT TO STATION ROAD DROP OFF AND LOAD AT BRAKPAN TAXI RANK AND RETURN BACK SAME ROUTE.
- 7.1.1.4. KEMPTON PARK HOLDING AREA TEMPORARY ALLOCATED TAXI RANK (Origin), BOKSBURG DUNSWART TAXI RANK (Destination) - GPEMMKPTA1412A1(1001TJ1001TN00054655)FROM KEMPTON PARK HOLDING AREA TEMPORARY ALLOCATED TAXI RANK LOAD TURN RIGHT INTO PRETORIA ROAD TURN LEFT INTO PARK STREET, TURN RIGHT INTO GLADIATOR STREET/ CYPRESS/ LANGENHOVEN STREET TURN RIGHT INTO ALBATROS STREET DROP OFF AND LOAD ALONG THE ROUTE PROCEED STRAIGHT AND TURN AND RIGHT INTO GREAT NORTH TURN RIGHT INTO ATLAS ROAD DROP OFF AND LOAD PROCEED STRAIGHT AND TURN LEFT AND RIGHT INTO MAIN REEF ROAD INTO DUNSWART DROP OFF AND LOAD.
- 7.1.1.5. KEMPTON PARK HOLDING AREA TEMPORARY ALLOCATED TAXI RANK (Origin), IMPALA TEMPORARY ALLOCATED TAXI RANK (Destination) - GPEMMKPTA1405(1001TJ1001TK00054657)FROM KEMPTON PARK HOLDING AREA TEMPORARY ALLOCATED TAXI RANK LOAD, TURN LEFT INTO PRETORIA ROAD, PROCEED AND TURN RIGHT CENTRAL AVENUE, PROCEED AND JOIN VOORTREKKER ROAD, PROCEED AND TURN LEFT TO JOIN R21, PROCEED STRAIGHT AND TURN LEFT AND TURN RIGHT INTO ATLAS ROAD DROP OFF AND LOAD,TURN RIGHT AND PROCEED STRAIGHT AND TURN RIGHT INTO BONAERO DRIVE, TURN RIGHT AND MAKE A U- TURN , DROP OFF AND LOAD AT SAFAIR FACTORY TURN RIGHT AT JMB HERTZOG PROCEED STRAIGHT AND JOIN TEMPEL HOF SOUTH AND TURN RIGHT INTO ALTLAS TURN RIGHT INTO DENEL AVIATION ,TURN RIGHT INTO ATLAS ROAD ,TURN LEFT INTO FINCH ROAD DROP OFF AND LOAD ,TURN RIGHT INTO REIER ROAD DROP OFF AND LOAD, PROCEED TO JOIN MERCURY STREET, TURN RIGHT INTO ATLAS DROP OFF AND LOAD AT IMPALA TEMPORARY ALLOCATED TAXI RANK RETURN BACK TO JOIN ATLAS ROAD,TURN RIGHT AND TURN LEFT INTO GREAT NORTH PROCEED STRAIGHT ANRD TURN LEFT TO JOIN POMONA ROAD PROCEED AND JOIN ALBATROS TURN RIGHT CIPRESS STREET AND TURN RIGHT AT PRETORUIS STREET AND LEFT INTO KEMPTON PARK HOLDING AREA TEMPORARY ALLOCATED.

7.1.1.6. KEMPTON PARK HOLDING AREA TEMPORARY ALLOCATED TAXI RANK (Origin), JOHANNESBURG CORNER DE VILLIERS STREET AND CLAIM STREET TEMPORARY ALLOCATED TAXI RANK (Destination) -GPEMMKPTA1404A1(1001TJ1001TS10054656)FROM KEMPTON PARK HOLDING AREA TEMPORARY ALLOCATED TAXI RANK LOAD, TURN LEFT INTO PRETORIA ROAD, PROCEED AND TURN RIGHT CENTRAL AVENUE, PROCEED AND JOIN VOORTREKKER ROAD, PROCEED AND TURN RIGHT INTO R21, PROCEED STRAIGHT AND JOIN R24, PROCEED AND JOIN N12, PROCEED AND JOIN BROADWAY ROAD DROP OFF, PROCEED AND JOIN KITCHENER AVENUE DROP OFF, PROCEED AND JOIN BEZEDUINHOUT ROAD DROP OFF, PROCEED AND JOIN COMMISSIONER STREET DROP OFF, AND TURN RIGHT INTO TROYE STREET DROP OFF, PROCEED AND JOIN TWIST STREET DROP OFF, TURN RIGHT INTO NOORD STREET DROP OFF, TURN RIGHT INTO JOHANNESBURG CORNER DE VILLIERS STREET AND CLAIM STREET TEMPORARY ALLOCATED TAXI RANK DROP OFF AND LOAD.

RETURN: FROM JOHANNESBURG CORNER DE VILLIERS STREET AND CLAIM STREET TEMPORARY ALLOCATED TAXI RANK, PROCEED AND INTO CLAIM STREET AND TURN LEFT INTO MARKET STREET, RETURN BACK THE SAME ROUTE UNTIL R24, TURN LEFT INTO BARBARA ROAD, TURN BARBARA ZONE ROAD DROP OFF AND LOAD, PROCEED AND JOIN ANDRE GREYVENSTEIN STREET DROP OFF AND LOAD, TURN LEFT INTO YORK STREET DROP OFF AND LOAD PROCEED AND JOIN PRETORIA ROAD DROP OFF AND LOAD, TURN LEFT INTO KEMPTON PARK HOLDING AREA TEMPORARY ALLOCATED TAXI RANK.

- 7.1.1.7. KEMPTON PARK HOLDING AREA TEMPORARY ALLOCATED TAXI RANK (Origin), BOKSBURG DUNSWART TAXI RANK (Destination) - GPEMMKPTA1412(1001TJ1001TN00054654)FROM KEMPTON PARK HOLDING AREA TEMPORARY ALLOCATED TAXI RANK LOAD TURN LEFT INTO PRETORIA ROAD TURN RIGHT INTO CENTRAL AVENUE TO JOIN VOORTREKKER ROAD, JOIN R21 PROCEED STRAIGHT TO JOIN RIETFONTEIN DROP OFF AND LOAD AT EAST RAND MALL PROCEED STRAIGHT AND DROP OFF ALONG THE ROAD TURN LEFT INTO CARSON STREET TO JOIN MAIN REEF ROAD INTO THE DUNSWART TAXI RANK , RETURN ON R21 TURN LEFT INTO GRIFFITHS STREET DROP OFF TURN RIGHT INTO PRETORIA ROAD DROP OFF PROCEED TO YORK STREET PROCEED STRAIGHT TO PRETORIA ROAD TURN LEFT INTO A HOLDING AREA.
- 7.1.1.8. KEMPTON PARK HOLDING AREA TEMPORARY ALLOCATED TAXI RANK (Origin), ALEXANDRA (WYNBERG) CORNER 4TH STREET AND NORTH STREET (Destination) - GPEMMKPTA1414(1001TJ1001TT10054652)FROM KEMPTON PARK HOLDING AREA TEMPORARY ALLOCATED TAXI RANK LOAD TURN RIGHT INTO PRETORIA TURN RIGHT INTO PLEIN STGREET TURN RIGHT INTO ZUURFONTEIN ROAD LEFT INTO PARKLAND ROAD LEFT INTO MODDERFONTEIN PROCEED STRAIGHTDROP OFF AND LOAD RIGHT INTO WORDS WORTH PROCEED TO MAIN ROAD PROCEED STRAIGHT INTO CUNNING ROAD DROP OFF AND LOAD PROCEDE STRAIGHT TURN LEFT INTO WYNBERG/ LONDON ROAD PROCEED STRAIGHT TO ARKWRIGHT TURN RIGHT INTO 3RD STREET TURN L EFT DROP OFF AND LOAD AND TURN RIGHT INTO 4TH STREET PROCEED TO ALEXANDRA (WYNBERG) CORNER 4TH STREET AND NORTH STREET.

## ALTERNATIVE ROUTE:

FROM CUNNING ROAD PROCEED STRAIGHT TO 13TH AVENUE DROP OFFR AND LOAD TURN LEFT INTO ROOSEVELDT DROP OFF ALONG THE ROUTE, TURN RIGHT INTO 1ST AVENUE TURN LEFT INTO 2ND STREET TURN LEFT AND TURN RIGHT INTO 4TH STREET AT THE TAXI RANK DROP OFF AND LOAD RETURN SAME ROUTE.

- 7.1.1.9. KEMPTON PARK HOLDING AREA TEMPORARY ALLOCATED TAXI RANK (Origin), POMONA CORNER HIGH STREET AND THOMAS STREET TEMPORARY ALLOCATED TAXI RANK (Destination) -GPEMMKPTA1410(1001TJ1001TR00054650)FROM KEMPTON PARK HOLDING TEMPORARY ALLOCATED TAXI RANK LOAD TURN RIGHT INTO PRETORIA ROAD TURN LEFT INTO PARK STREET TURN RUGHT LANGENHOVEN STREET TURN LEFT INTO ALBATROS PROCEED STRAIGHT TO POMONA ROAD DROP OFF AND LOAD PROCEED STRAIGHT TO 3RD AVENUE PROCEED STRAIGHT TO ELM ROAD TURN RIGHT INTO GLEN GORIE STREET PROCEED TO BENONI TURN RIGHT INTO QUEENSBERY STREET DROP OFF AND LOAD, PROCEED AND TURN LEFT AT THOMAS DROP OFF AND LOAD TURN RIGHT OR LEFT INTO HIGH ROAD DROP OFF AND LOAD PROCEED ON LEFT ON HIGH ROAD TURN RIGHT INTO GREAT NORTH TURN LEFT INTO POMONA ROAD TO JOIN ALBATROS TURN RIGHT CIPRESS STREET AND TURN LEFT TO JOIN PARK STREET OR TURN RIGHT INTO GLADIATOR AND TURN LEFT TO JOIN PARK TURN RIGHT AT PRETORUIS STREET AND LEFT INTO KEMPTON PARK HOLDING AREA.
- 7.1.1.1 KEMPTON PARK MAIN TAXI RANK (Origin), TEMBISA HOSPITAL TAXI RANK(MAIN LINE) (Destination) -GPEMMKPTA1402A1(1001N71001SE00054660)FROM KEMPTON PARK MAIN TAXI RANK LOAD, INTO KRAAYENBRINK STREET, TURN LEFT INTO PRETORIA ROAD, PROCEED ALONG THE ROUTE DROP OFF AND LOAD, PROCEED STRAIGHT AND TURN LEFT INTO TEMBISA NEW ROAD ALONG THE ROUTE DROP OFF AND LOAD, PROCEED AND JOIN RUTH FIRST DROP OFF AND LOAD, TURN RIGHT INTO ZEPH MOTHOPENG ALONG THE ROUTE DROP OFF AND LOAD, PROCEED AND JOIN GRIFFITHS MXENGE STREET DROP OFF AND LOAD, PROCEED AND JOIN GRIFFITHS MXENGE STREET DROP OFF AND LOAD, PROCEED AND TURN RIGHT INTO FLINT MAZIBUKO STREET DROP OFF AND LOAD, PROCEED INTO TEMBISA HOSPITAL TAXI RANK AT CORNER FLINT MAZIBUKO STREET DROP OFF AND LOAD.

RETURN ROUTE : FROM TEMBISA HOSPITAL TAXI RANK AT CORNER FLINT MAZIBUKO AND SAMORA MACHEL STREET, JOIN SAMORA MACHEL, TURN RIGHT INTO REV RTJ NAMANE STREET ALONG THE ROUTE DROP OFF AND LOAD, RETURN BACK THE SAME ROUTE TO KEMPTON PARK MAIN TAXI RANK.

- 7.1.1.1 KEMPTON PARK MAIN TAXI RANK (Origin), TEMBISA HOSPITAL TAXI RANK(MAIN LINE) (Destination) -GPEMMKPTA1402(1001N71001SE00054670)FROM KEMPTON PARK MAIN TAXI RANK LOAD, TURN LEFT INTO PRETORIA ROAD PROCEED AND TURN LEFT INTO C.R SWART, PROCEED STRAIGHT AND JOIN ZUURFONTEIN ROAD ALONG THE ROUTE DROP OFF AND LOAD, PROCEED STRAIGHT AND JOIN ANDREW MAPHETHU DRIVE DROP OFF AND LOAD, PROCEED ON ANDREW MAPHETHU ALONG THE ROUTE PASS THE FOLLOWING PLACES: MTHAMBEKA, SANGWENI, THITENG, LEKANENG, MPHO, ISIVANA, ISIZIBA, ENDULWENI ALONG THE ROUTE DROP OFF AND LOAD, PROCEED AND TURN RIGHT INTO HLAHLANDLELA STREET DROP OFF, PROCEED AND TURN RIGHT INTO SAM MOLELE STREET DROP OFF, PROCEED AND TURN RIGHT INTO BRIAN MAZIBUKO DRIVE DROP OFF, PROCEED STRAIGHT UNTIL T-JUNCTION TURN RIGHT INTO REV RTJ NAMANE DRIVE DROP OFF AND LOAD, PROCEED TURN LEFT INTO RUTH FIRST STREET DROP OFF AND LOAD, PROCEED TURN RIGHT INTO ZEPH MOTHOPENG STREET DROP OFF AND LOAD, PROCEED AND JOIN GRIFFITHS MXENGE STREET DROP OFF AND LOAD, PROCEED AND TURN RIGHT INTO FLINT MAZIBUKO STREET DROP OFF AND LOAD, PROCEED INTO TEMBISA HOSPITAL TAXI RANK AT CORNER FLINT MAZIBUKO STREET AND SAMORA MACHEL STREET DROP OFF AND LOAD. IN RETURN: FROM TEMBISA HOSPITAL TAXI RANK AT CORNER FLINT MAZIBUKO AND SAMORA MACHEL STREET, TURN RIGHT INTO REV RTJ NAMANE AND RETURN BACK THE SAME ROUTE TO KEMPTON PARK.
- 7.1.1.1 KEMPTON PARK MAIN TAXI RANK (Origin), MIDRAND MAIN TAXI RANK (Destination) -GPEMMKPTA1411(1001N71001KO10054671)FROM KEMPTON PARK MAIN TAXI RANK LOAWD TURN RIGHT INTO KRAAYENBRINK TURN LEFT INTO PRETORIA OLD TURN LEFT INTO C.R.SWART PROCEED STRAIGHT IN TO ZUURFONTEIN TURN LEFT INTO ALLANDALE ROAD TURN RIGHT INTO R101 TURN LEFT INTO SUTTIE ROAD PROCEED STRAGHT TO JOIN JAMES STREET TURN RIGHT INTO OLD PRETORIA ROAD DROP OFF AND LOAQD PROCEED STRAIGHT AND TURN RIGHT INTO SOUTH STREET AND TURN LEFT INTO MARKET STREET TO MIDRAND TAXI RANK RETURN BACK SAME ROUTE.

MAIN TAXI RANK

- 7.1.1.1 KEMPTON PARK HOLDING AREA TEMPORARY ALLOCATED TAXI RANK (Origin), JOHANNESBURG CORNER DE VILLIERS STREET AND CLAIM STREET TEMPORARY ALLOCATED TAXI RANK (Destination) GPEMMKPTA1404(1001TJ1001TS10054659)FROM KEMPTON PARK HOLDING AREA TEMPORARY ALLOCATED TAXI RANK LOAD, TURN LEFT INTO PRETORIA ROAD, PROCEED AND TURN RIGHT CENTRAL ROAD, PROCEED AND JOIN VOORTREKKER ROAD, PROCEED AND TURN RIGHT INTO R21, PROCEED STRAIGHT AND JOIN R24, PROCEED AND JOIN N12, PROCEED AND JOIN BROADWAY ROAD DROP OFF, PROCEED AND JOIN KITCHENER AVENUE DROP OFF, PROCEED AND JOIN BEZEDUINHOUT ROAD DROP OFF, PROCEED AND JOIN KITCHENER AVENUE DROP OFF, PROCEED AND JOIN BEZEDUINHOUT ROAD DROP OFF, PROCEED AND JOIN KITCHENER AVENUE DROP OFF, TURN RIGHT INTO TROYE STREET DROP OFF, PROCEED AND JOIN TWIST STREET DROP OFF, AND TURN RIGHT INTO TROYE STREET DROP OFF, PROCEED AND JOIN TWIST STREET DROP OFF, TURN RIGHT INTO NOORD STREET DROP OFF, TURN RIGHT INTO JOHANNESBURG CORNER DE VILLIERS STREET AND CLAIM STREET TEMPORARY ALLOCATED TAXI RANK DROP OFF AND LOAD.
  IN RETURN: FROM JOHANNESBURG CORNER DE VILLIERS STREET AND CLAIM STREET TEMPORARY ALLOCATED TAXI RANK, PROCEED AND INTO CLAIM STREET AND TURN LEFT INTO MARKET STREET, RETURN BACK THE SAME ROUTE TO KEMPTON PARK HOLDING AREA TEMPORARY ALLOCATED TAXI RANK.
- 7.1.1.1 KEMPTON PARK MAIN TAXI RANK (Origin), RABIE RIDGE TAXI RANK (Destination) -GPEMMKPTA1401(1001N71001TI00054669)FROM KEMPTON PARK MAIN TAXI RANK LOAD, TURN LEFT INTO PRETORIA ROAD PROCEED AND TURN LEFT INTO C.R SWART, PROCEED STRAIGHT AND JOIN ZUURFONTEIN ROAD ALONG THE ROUTE DROP OFF AND LOAD, PROCEED STRAIGHT AND TURN LEFT INTO MODDERFONTEIN ROAD DROP OFF, PROCEED AND TURN RIGHT INTO RIETDUIKER ROAD DROP OFF, TURN LEFT KRAAI STREET DROP OFF, TURN LEFT INTO RABIE RIDGE TAXI RANK, DROP OFF AND LOAD RETURN BACK THE SAME ROUTE TO KEMPTON PARK MAIN TAXI RANK.
- 7.1.1.1 TEMBISA HOSPITAL TAXI RANK(MAIN LINE) (Origin), SPARTAN INDUSTRIAL AREA CORNER FITTER AND GREEN ROAD (Destination) - GPEMMKPTA1408(1001SE1001TL00054672)FROM TEMBISA HOSPITAL LOAD TURN RIGHT INTO SAMORA MARCHEL TURN RIGHT INTO REVEREND NAMANI (3 OPTIONS) MAINLINE, STRAGHT LINE & RABASOTHO LINE TURN LEFT AND RIGHT INTO ANDREW MAPHETHO DRIVE PROCEED AND JOIN ZUURFONTEIN ROAD TURN RIGHT INTO PLEIN STREET DROP OF AND LOAD TURN LEFT INTO LOVATO STREET TURN RIGHT INTO FOREMAN DROP OFF AND LOAD TURN LEFT INTO VUURSLAG STREET DROP OFF AND LOAD BACK INTO FOREMAN PROCEED UNTIL JOIN PLEIN ROAD DROP OFF AND LOAD TURN RIGHT INTO CHESTNUT STREET DROP OFF AND LOAD OR PROCEED TO NEWTON STREET DROP OFF AND LOAD OR TURN INTO KELVIN ROAD DROP OFF AND LOADS TO JOIN CORNER FITTER ROAD AND CHESTNUT DROP OFF AND LOAD.
- 7.1.1.1 TEMBISA HOSPITAL TAXI RANK(MAIN LINE) (Origin), ISANDO CROWN CORK TAXI RANK (Destination) -GPEMMKPTA1409(1001SE1001TM00054675)FROM TEMBISA HOSPITAL LOAD TURN RIGHT INTO SAMORA MARCHEL TURN RIGHT INTO REVEREND NAMANI (3 OPTIONS) MAINLINE, STRAIGHT LINE & RABASOTHO LINE

TURN LEFT, OR RIGHT OR STRAIGHT INTO ANDREW MAPHETHO DRIVE PROCEED AND JOIN ZUURFONTEIN ROAD TO JOIN ISANDO ROAD TURN LEFT INTO BREWERY STREET TURN RIGHT INTO MONTEER STREET DROP OFF AND LOAD TURN RIGHT INTO FONDARY ROAD DROP OFF AND LOAD TO CROWNCORK ISANDO TAXI RANK AND RETURN BACK SAME ROUTE.

- 7.1.1.1 TEMBISA HOSPITAL TAXI RANK(MAIN LINE) (Origin), ELANDSFONTEIN TEMPORARY ALLOCATED TAXI RANK (Destination) - GPEMMKPTA1415(1001SE1001TO00054673)FROM TEMBISA HOSPITAL LOAD TURN RIGHT INTO SAMORA MARCHEL TURN RIGHT INTO REVEREND NAMANI (3 OPTIONS) MAINLINE, STRAGHT LINE & RABASOTHO LINE TURN LEFT, OR RIGHT OR STRAIGHT INTO ANDREW MAPHETHO DRIVE PROCEED AND JOIN ZUURFONTEIN ROAD TO JOIN ISANDO ROAD PROCEED STRAIGHT DROP OFF AND LOAD TURN LEFT INTO DIESEL STREET TURN RIGHT INTO HATTINGH STREET PROCEED STRAIGHT INTO PROCEED STRAIGHT INTO CORNER KRAFT AND AMBER STREET ALONG THE ROUTE DROP OFF AND LOAD AND RETURN SAME ROUTE.
- 7.1.1.1 TEMBISA HOSPITAL TAXI RANK(MAIN LINE) (Origin), CROYDON TAXI RANK (Destination) -GPEMMKPTA1418A1(1001SE1001TQ00054674)FROM TEMBISA HOSPITAL LOAD TURN RIGHT INTO SAMORA MARCHEL TURN RIGHT INTO REVEREND NAMANI (3 OPTIONS) MAINLINE, STRAGHT LINE & RABASOTHO LINE TURN LEFT,OR TURN RIGHT OR PROCEED STRAIGHT INTO ANDREW MAPHETHO DRIVE PROCEED AND JOIN ZUURFONTEIN ROAD TO JOIN ISANDO ROAD TURN RIGHT INTO SERENA STREET DROP OFF AND LOAD ALONG THE ROUTE,TURN RIGHT INTO JACOB LOOTS PROCEED STRAIGHT INTO MAJOR MILLER, MAKE A U-TURN RETURN SAME ROUTE TILL TURN RIGHT INTO ISANDO ROAD TURN RIGHT INTO BRABAZON TO JOIN CROYDON TAXI RANK DROP OFF AND LOAD AND RETURN BACK SAME ROUTE TO TEMBISA HOSPITAL TAXI RANK.
- 7.1.1.1 TEMBISA HOSPITAL TAXI RANK(MAIN LINE) (Origin), CROYDON TAXI RANK (Destination) -GPEMMKPTA1418(1001SE1001TQ00054676)FROM TEMBISA HOSPITAL LOAD TURN RIGHT INTO SAMORA MARCHEL TURN RIGHT INTO REVEREND NAMANI (3 OPTIONS) MAINLINE, STRAIGHT LINE & RABASOTHO LINE TURN LEFT, OR RIGHT OR STRAIGHT INTO ANDREW MAPHETHO DRIVE PROCEED AND JOIN ZUURFONTEIN ROAD TO JOIN ISANDO ROAD TURN RIGHT INTO BRABAZON INTO CROYDON TAXI RANK DDROP OFF AND LOAD AND RETURN SAME ROUTE TO TEMBISA HOSPITAL TAXI RANK.
- 7.1.1.2 KEMPTON PARK MAIN TAXI RANK (Origin), PHOMOLONG TAXI RANK (Destination) -GPEMMKPTA1406(1001N71001MS00054678)KEMPTON PARK MAIN TAXI RANK LOAD TURN LEFT INTO PRETORIA ROAD PROCEED STRAIGHT AND TURN RIGHT INTO C.R. SWART DRIVE, TO JOIN ZUURFONTEIN ROAD ALONG THE ROUTE DROP OFF AND LOAD PROCEED STRAIGHT TO ANDREW MAPHETO ALONG THE ROUTE DROP OFF AND LOAD ,TURN LEFT INTO S.M. SONGO ROAD DROP OFF AND LOAD ALONG THE ROUTE , TURN LEFT INTO MADUNA DRIVE , TURN RIGHT INTO EDWARD AVENUE TURN LEFT TO PHOMOLONG TAXI RANK RETURN BACK TURN RIGHT INOT EDWARD ROAD TURN RIGHT INTO MADUNA, TURN LEFT INTO S.M.SONGO ,TURN RIGHT INTO ANDREW MAPHETHO TO KEMPTON PARK MAIN TAXI RANK.
- 7.1.1.2 KEMPTON PARK HOLDING AREA TEMPORARY ALLOCATED TAXI RANK (Origin), Witbank (Witbank) (Destination) -GPEMMKPTA1410INP(1001TJ8203FF10178431)FROM KEMPTON PARK HOLDING AREA TURN RIGHT TO CENTRAL AVENUE TRAIGHT TO JOIN R21 AND PROCEED STRAIGHT TURN RIGHT TO JOIN M87 PROCEED STRAIGHT TO TURN RIGHT TO R50 TURN LEFT TO BAPSFONTEIN R25 PROCEED TO BRONKHORSPRUIT TURN RIGHT TO JOIN N4 HIGHWAY, PROCEED AND JOIN MAIN STREET, PROCEED STRAIGHT TO WITBANK TAXI RANK AND RETURN TO THE SAME ROUTE. B.FROM KEMPTON PARK HOLDING AREA TURN RIGHT TO CENTRAL AVENUE STRAIGHT TO JOIN R21 TURN RIGHT TO JOIN ATLAS ROAD TURN LEFT TO JOIN N12 TURN HIGH WAY PROCEED STRAIGHT TO WITBANK TAXI RANK AND RETURN TO THE SAME.
- 7.1.1.2 KEMPTON PARK HOLDING AREA TEMPORARY ALLOCATED TAXI RANK (Origin), GERMISTON MAIN TAXI RANK (Destination) GPEMMKPTA1407(1001TJ1001MM00054677)kempKEMPTON PARK HOLDING AREA TEMPORARY ALLOCATED TAXI RANK LOAD TURN RIGHT INTO PRETOTRIA ROAD PROCEED STRAIGHT TO JOIN YORK STREET PROCEED STRAIGHT TO JET PARK ROAD DROP OFF AND LOAD ALONG THE ROUTE TURN RIGHT INTO NORTH REEF, TURN LEFT INTO KRAFT STREET PROCEED STRAIGHT TO HOMESTEAD STREET TURN RIGHT INTO MAIN REEF ROAD DROP OFF AND LOAD ALONG THE ROUTE TURN LEFT INTO HOMESTEAD STREET TURN RIGHT INTO MAIN REEF ROAD DROP OFF AND LOAD ALONG THE ROUTE TURN LEFT INTO STANLEY STREET DROP OFF AND LOAD ALONG THE ROUTE TURN RIGHT INTO KESWICK ROAD PROCEED STRAIGHT TO JOIN VICTORIA ROAD TURN LEFT INTO JACK STREET PROCEED STRAIGHT TO PARK, TURN RIGHT INTO RAILWAY STREET TURN LEFT INTO PLANTATION ROAD TURN RIGHT INTO THE GERMISTON MAIN TAXI RANK.
- 7.1.1.2 KEMPTON PARK HOLDING AREA TEMPORARY ALLOCATED TAXI RANK (Origin), Kwamhlanga (Kwamahlanga) (Destination) GPEMMKPTA1419INP(1001TJ8201D610184571)

FROM KEMPTON PARK HOLDING AREA TURN RIGHT TO CENTRAL AVENUE STRAIGHT TO JOIN R21 PROCEED STRAIGHT TURN RIGHT TO M87 PROCEED STRAIGHT TURN RIGHT R50 BAPSFONTEIN TURN LEFT TO R568

TURN RIGHT TO JOIN ATLAS ROAD TURN LEFT TO JOIN N25 PROCEED STRAIGHT TURN LEFT TO R568 EKANDUSTRIA PROCEED STRAIGHT TO KWA-MHLANGA TURN RIGHT TO JOIN MOLOTO ROAD PROCEED STRAIGHT TO SIYABUSWA TAXI RANK RETURN THE SAME ROUTE.

7.1.1.2 KEMPTON PARK MAIN TAXI RANK (Origin), Moletlane Village (Lepelle-Nkumpi Rural) (Destination) -GPEMMKPTA1412A(1001N7520AKX10184123)FROM KEMPTON PARK HOLDING AREA TURN RIGHT TO CENTRAL AVENUE

> STRAIGHT TO JOIN R21PROCEED STRAIGHT TURN OFF TO JOIN N1 HIGHWAY PROCEED STRAIGHT TURN RIGHT TO SETLERS ROAD TURN LEFT TO CRECY R516 TURN LEFT TO RPEDTAN R516 PROCEED STRAIGHT TO MOLETLANE VILLAGE DISCO RANK AND PROCEED

- 7.1.1.2 KEMPTON PARK HOLDING AREA TEMPORARY ALLOCATED TAXI RANK (Origin), PIETERSBURG RSA TAXI RANK (Destination) - GPEMMKPTA1424INP(1001TJ50022Y10184576)FROM KEMPTON PARK HOLDING AREA TURN RIGHT TO CENTRAL AVENUE STRAIGHT TO JOIN R21, PROCEED STRAIGHT TO MOKOPANE, PROCEED STRAIGHT TO NABOOM SPRUIT AND PROCEED STRAIGHT TO POTGIETERSRUS PROCEED STRAIGHT TO PIETERSBURG PICK N PAY TAXI RANK AND RETURN THE THE SAME ROUTE.
- 7.1.1.2 KEMPTON PARK MAIN TAXI RANK (Origin), Schoemansdal (Nkomazi Rural) (Destination) -GPEMMKPTA1426-INP(1001N78207AA10186168)FROM KEMPTON PARK MAIN TAXI RANK, PRETORIA ROAD TO SCHOEMANSDAL JUNCTION SHOPPING PLAZA TAXI RANK IN MPUMALANGA PROVINCE.

FROM KEMPTON PARK MAIN TAXI RANK PRETORIA ROAD, TURN RIGHT CENTRAL AVE AND JOIN R21 FREE WAY OFF RAMP INTO ATLAS ROAD, PROCEED STRAIGHT AND TURN LEFT INTO N12 WITBANK FREE WAY, PROCEED STRAIGHT INTO N4 MIDDLEBURG TOLL ROUTE PROCEED STRAIGHT AND PASS MACHADO TOLL GATE INTO N4 ROUTE AND PASS NELSPRUIT CBD, CROSS OVER R40 INTO SAMORA MICHEL DRIVE, PROCEED INTO N4 PASS KANYAMAZANE AND MATSULA OFF RAMP INTO KHOMAZI TOLL PLAZA GATE STRAIGHT WITH N4 PASS MALELANA AIR STREET AND DROP OFF PROCEED AND TURN LEFT INTO JEPPES REEF R570, PROCEED STRAIGHT TO SCHOEMANSDAL JUNCTION SHOPPING PLAZA TAXI RANK, DROP OFF AND LOAD AS PER ARRANGEMENT AND RETURN WITH THE SAME ROUTE TO KEMPTON PARK TAXI RANK.

7.1.1.2 KEMPTON PARK MAIN TAXI RANK (Origin), Schoemansdal (Nkomazi Rural) (Destination) -GPEMMKPTA1426INP(1001N78207AA10186167)FROM KEMPTON PARK MAIN TAXI RANK, PRETORIA ROAD TO SCHOEMANSDAL JUNCTION SHOPPING PLAZA TAXI RANK IN MPUMALANGA PROVINCE.

FROM KEMPTON PARK MAIN TAXI RANK PRETORIA ROAD, TURN RIGHT CENTRAL AVE AND JOIN R21 FREE WAY OFF RAMP INTO ATLAS ROAD, PROCEED STRAIGHT AND TURN LEFT INTO N12 WITBANK FREE WAY, PROCEED STRAIGHT INTO N4 MIDDLEBURG TOLL ROUTE PROCEED STRAIGHT AND PASS MACHADO TOLL GATE INTO N4 ROUTE AND PASS NELSPRUIT CBD, CROSS OVER R40 INTO SAMORA MICHEL DRIVE, PROCEED INTO N4 PASS KANYAMAZANE AND MATSULA OFF RAMP INTO KHOMAZI TOLL PLAZA GATE STRAIGHT WITH N4 PASS MALELANA AIR STREET AND DROP OFF PROCEED AND TURN LEFT INTO JEPPES REEF R570, PROCEED STRAIGHT TO SCHOEMANSDAL JUNCTION SHOPPING PLAZA TAXI RANK, DROP OFF AND LOAD AS PER ARRANGEMENT AND RETURN WITH THE SAME ROUTE TO KEMPTON PARK TAXI RANK.

- 7.1.1.2 KEMPTON PARK HOLDING AREA TEMPORARY ALLOCATED TAXI RANK (Origin), Bushbuckridge (Bushbuckridge Rural) (Destination) - GPEMMKPTA1422INP(1001TJ820AMP10184574)FROM KEMPTON PARK HOLDING AREA TURN RIGHT TO CENTRAL AVENUE STRAIGHT TO JOIN R21 PROCEED STRAIGHT TURN RIGHT TO M87 PROCEED STRAIGHT AND TURN RIGHT TO R50 BAPSFONTEIN TURN LEFT R25 PROCEED STRAIGHT AND TURN RIGHT TO R50 BAPSFONTEIN TURN LEFT R25 PROCEED STRAIGHT TO BRONKHORSPRUIT TURN RIGHT TO JOIN N4 HIGH WAY PROCEED STRAIGHT TO WITBANK AND PROCEED STRAIGHT TO BELFAST PROCEED STRAIGHT TO NELSPRUIT AND TURN LEFT TO R40 STRAIGHT TO HAZEYVIEW AND STRAIGHT TO BUSHBUCKRIDGE PROCEED STRAIGHT TO ACORNHOEK TAXI RANK AND RETURN THE SAME ROUTE.
- 7.1.1.2 KEMPTON PARK HOLDING AREA TEMPORARY ALLOCATED TAXI RANK (Origin), Witbank (Witbank) (Destination) -GPEMMKPTA1410A1INP(1001TJ8203FF10184570) FROM KEMPTON PARK HOLDING AREA TURN RIGHT TO CENTRAL AVENUE STRAIGHT TO JOIN R21 TURN RIGHT TO JOIN ATLAS ROAD TURN LEFT TO JOIN N12, PROCEED AND OFFRAMP INTO R555, TURN RIGHT INTO MAIN STREET AND PROCEED STRAIGHT TO WITBANK TAXI RANK AND RETURN TO THE SAME.
- 7.1.1.3 KEMPTON PARK HOLDING AREA TEMPORARY ALLOCATED TAXI RANK (Origin), Kwamhlanga NU (Kwamahlanga) (Destination) - GPEMMNKPTA1420INP(1001TJ8201D510184572)FROM KEMPTON PARK HOLDING AREA TURN RIGHT TO CENTRAL AVENUE STRAIGHT TO JOIN R21 PROCEED STRAIGHT TURN RIGHT TO JOIN N1 HIGHWAY PROCEED STRAIGHT TURN RIGHT TO ZAMBESI DRIVE AND TURN LEFT TO JOIN MOLOTO ROAD AND PROCEED STRAIGHT TO KWA-MHLANGA TAXI RANK AND RETURN THE SAME ROUTE.

7.1.1.3 KEMPTON PARK HOLDING AREA TEMPORARY ALLOCATED TAXI RANK (Origin), Lebowakgomo (Lepelle-Nkumpi Rural) (Destination) - GPEMMKPTA1421INP(1001TJ52097V10184573)FROM KEMPTON PARK HOLDING AREA TURN RIGHT TO CENTRAL AVENUE STRAIGHT TO JOIN R21 PROCEED STRAIGHT TURN RIGHT TO M87 PROCEED STRAIGHT AND TURN RIGHT TO R50 BAPSFONTEIN TURN LEFT R25 PROCEED STRAIGHT TURN LEFT TO R568 ENKANDUSTRIA PROCEED STRAIGHT TO KWA-MHLANGA TURN RIGHT TO JOIN MOLOTO ROAD PROCEED STRAIGHT TO MARBLE HULL TURN LEFT YO R518 PROCEED STRAIGHT TO MOLETLANE VILLAGE DISCO RANK, PROCEED STRAIGHT TURN RIGHT TO LEBOWAKGOMO AND STRAIGHT TO PODINGWANE 1&2 AND RETURN TO THE SAME ROUTE. 7.1.1.3 KEMPTON PARK HOLDING AREA TEMPORARY ALLOCATED TAXI RANK (Origin), Acornhoek (Bushbuckridge Rural) (Destination) - GPEMMKPTA1423INP(1001TJ8209C110184575)FROM KEMPTON PARK HOLDING AREA TURN **RIGHT TO CENTRAL AVENUE** STRAIGHT TO JOIN R21 TURN RIGHT ATLAS ROAD AND TURN LEFT TO JOIN N12 HIGHWAY STRAIGHT TO WITBANK AND STRAIGHT TO BELFAST AND TURN LEFT TO R33 AND TURN RIGHT TO R540 DULLSTROOM AND TURN LEFT TO MASHISHI VOORTREKKER STREET TURN RIGHT TO DECLERO STREET AND PROCEED STRAIGHT TO LYDENBURG AND PROCEED STRAIGHT TO R36 OHRIGSTAD TURN RIGHT TO R53 STRAIGHT TO ACORNHOEK TAXI RANK AND RETURN THE SAME ROUTE. 7.1.1.3 KEMPTON PARK MAIN TAXI RANK (Origin), Thohoyandou (Thohayandou) (Destination) -

GPEMMKPTA1426-IV(1001N75209HL10186308)VENDA TAXI RANK (MVUSULUDZO) DESCRIPTION: FROM KEMPTON PARK TAXI RANK JOIN PRETORIA ROAD TURN LEFT JOIN R21, TURN RIGHT INTO N1 PROCEED STRAIGHT INTO KRANSKOP TOLL GATE PROCEED STRAIGHT INTO GROBLER STREET TURN LEFT INTO MARKS STREET PROCEED STRAIGHT AND JOIN LANDROS MARE TURN RIGHT INTO N1 PASS BOTLOKWA TAXI RANK DROP OFF AND PROCEED STRAIGHT ON N1 TO MAKHADO TAXI RANK DOP OFF TURN RIGHT AND JOIN R524 TO THOHOYANDOU TURN LEFT INTO MAIN ROAD TURN RIGHT INTO THE DEPARTMENT OF LABOUR TURN LEFT INTO MVUSULUDZO TAXI RANK DROP OFF AND LOAD RETURN BACK THE SAME ROUTE TO OAKMOOR WEST TAXI

1) AOGPGP0125414 2) MN BUTHELEZI 7004135777089	<ol> <li>13433 IVORY PARK, MIDRAND, JOHANNESBURG,</li></ol>
0	1685 KEMPTON PARK TAXI ASSOCIATION
<ul><li>4) not available New OL</li><li>6)</li></ul>	5) 1 x 15 (Seating) Gazette Number: EKU - New App 31 (10 Sep 2018)

7.1.) Proposed List of Routes

7.1.1.) Minibus taxi-type service

7.1.1.1. KEMPTON PARK MAIN TAXI RANK (Origin), Thohoyandou (Thohayandou) (Destination) -GPEMMKPTA1426-IV(1001N75209HL10186308)VENDA TAXI RANK (MVUSULUDZO) DESCRIPTION: FROM KEMPTON PARK TAXI RANK JOIN PRETORIA ROAD TURN LEFT JOIN R21, TURN RIGHT INTO N1 PROCEED STRAIGHT INTO KRANSKOP TOLL GATE PROCEED STRAIGHT INTO GROBLER STREET TURN LEFT INTO MARKS STREET PROCEED STRAIGHT AND JOIN LANDROS MARE TURN RIGHT INTO N1 PASS BOTLOKWA TAXI RANK DROP OFF AND PROCEED STRAIGHT ON N1 TO MAKHADO TAXI RANK DOP OFF TURN RIGHT AND JOIN R524 TO THOHOYANDOU TURN LEFT INTO MAIN ROAD TURN RIGHT INTO THE DEPARTMENT OF LABOUR TURN LEFT INTO MVUSULUDZO TAXI RANK DROP OFF AND LOAD RETURN BACK THE SAME ROUTE TO OAKMOOR WEST TAXI

7.1.1.2. KEMPTON PARK HOLDING AREA TEMPORARY ALLOCATED TAXI RANK (Origin), Acomhoek (Bushbuckridge Rural) (Destination) - GPEMMKPTA1423INP(1001TJ8209C110184575)FROM KEMPTON PARK HOLDING AREA TURN RIGHT TO CENTRAL AVENUE STRAIGHT TO JOIN R21 TURN RIGHT ATLAS ROAD AND TURN LEFT TO JOIN N12 HIGHWAY STRAIGHT TO WITBANK AND STRAIGHT TO BELFAST AND TURN LEFT TO R33 AND TURN RIGHT TO R540 DULLSTROOM AND TURN LEFT TO MASHISHI VOORTREKKER STREET TURN RIGHT TO DECLERO STREET AND PROCEED STRAIGHT TO LYDENBURG AND PROCEED STRAIGHT TO R36 OHRIGSTAD TURN RIGHT TO R53 STRAIGHT TO ACORNHOEK TAXI RANK AND RETURN THE SAME ROUTE.

7.1.1.3. KEMPTON PARK HOLDING AREA TEMPORARY ALLOCATED TAXI RANK (Origin), Lebowakgomo (Lepelle-Nkumpi Rural) (Destination) - GPEMMKPTA1421INP(1001TJ52097V10184573)FROM KEMPTON PARK HOLDING AREA TURN

RIGHT TO CENTRAL AVENUE STRAIGHT TO JOIN R21 PROCEED STRAIGHT TURN RIGHT TO M87 PROCEED STRAIGHT AND TURN RIGHT TO R50 BAPSFONTEIN TURN LEFT R25 PROCEED STRAIGHT TURN LEFT TO R568 ENKANDUSTRIA PROCEED STRAIGHT TO KWA-MHLANGA TURN RIGHT TO JOIN MOLOTO ROAD PROCEED STRAIGHT TO MARBLE HULL TURN LEFT YO R518 PROCEED STRAIGHT TO MOLETLANE VILLAGE DISCO RANK, PROCEED STRAIGHT TURN RIGHT TO LEBOWAKGOMO AND STRAIGHT TO PODINGWANE 1&2 AND RETURN TO THE SAME ROUTE.

7.1.1.4. KEMPTON PARK HOLDING AREA TEMPORARY ALLOCATED TAXI RANK (Origin), Bushbuckridge (Bushbuckridge Rural) (Destination) - GPEMMKPTA1422INP(1001TJ820AMP10184574)FROM KEMPTON PARK HOLDING AREA TURN RIGHT TO CENTRAL AVENUE STRAIGHT TO JOIN R21 PROCEED STRAIGHT TURN RIGHT TO M87 PROCEED STRAIGHT AND TURN RIGHT TO R50 BAPSFONTEIN TURN LEFT R25 PROCEED STRAIGHT TO BRONKHORSPRUIT TURN RIGHT TO JOIN N4 HIGH WAY PROCEED STRAIGHT TO WITBANK AND PROCEED STRAIGHT TO BELFAST PROCEED STRAIGHT TO NELSPRUIT AND TURN LEFT TO R40 STRAIGHT TO HAZEYVIEW AND STRAIGHT TO BUSHBUCKRIDGE PROCEED STRAIGHT TO ACORNHOEK TAXI RANK AND RETURN THE SAME ROUTE.

- 7.1.1.5. KEMPTON PARK HOLDING AREA TEMPORARY ALLOCATED TAXI RANK (Origin), PIETERSBURG RSA TAXI RANK (Destination) - GPEMMKPTA1424INP(1001TJ50022Y10184576)FROM KEMPTON PARK HOLDING AREA TURN RIGHT TO CENTRAL AVENUE STRAIGHT TO JOIN R21, PROCEED STRAIGHT TO MOKOPANE, PROCEED STRAIGHT TO NABOOM SPRUIT AND PROCEED STRAIGHT TO POTGIETERSRUS PROCEED STRAIGHT TO PIETERSBURG PICK N PAY TAXI RANK AND RETURN THE THE SAME ROUTE.
- 7.1.1.6. KEMPTON PARK MAIN TAXI RANK (Origin), Schoemansdal (Nkomazi Rural) (Destination) -GPEMMKPTA1426INP(1001N78207AA10186167)FROM KEMPTON PARK MAIN TAXI RANK, PRETORIA ROAD TO SCHOEMANSDAL JUNCTION SHOPPING PLAZA TAXI RANK IN MPUMALANGA PROVINCE.

FROM KEMPTON PARK MAIN TAXI RANK PRETORIA ROAD, TURN RIGHT CENTRAL AVE AND JOIN R21 FREE WAY OFF RAMP INTO ATLAS ROAD, PROCEED STRAIGHT AND TURN LEFT INTO N12 WITBANK FREE WAY, PROCEED STRAIGHT INTO N4 MIDDLEBURG TOLL ROUTE PROCEED STRAIGHT AND PASS MACHADO TOLL GATE INTO N4 ROUTE AND PASS NELSPRUIT CBD, CROSS OVER R40 INTO SAMORA MICHEL DRIVE, PROCEED INTO N4 PASS KANYAMAZANE AND MATSULA OFF RAMP INTO KHOMAZI TOLL PLAZA GATE STRAIGHT WITH N4 PASS MALELANA AIR STREET AND DROP OFF PROCEED AND TURN LEFT INTO JEPPES REEF R570, PROCEED STRAIGHT TO SCHOEMANSDAL JUNCTION SHOPPING PLAZA TAXI RANK, DROP OFF AND LOAD AS PER ARRANGEMENT AND RETURN WITH THE SAME ROUTE TO KEMPTON PARK TAXI RANK.

7.1.1.7. KEMPTON PARK MAIN TAXI RANK (Origin), Schoemansdal (Nkomazi Rural) (Destination) -GPEMMKPTA1426-INP(1001N78207AA10186168)FROM KEMPTON PARK MAIN TAXI RANK, PRETORIA ROAD TO SCHOEMANSDAL JUNCTION SHOPPING PLAZA TAXI RANK IN MPUMALANGA PROVINCE.

FROM KEMPTON PARK MAIN TAXI RANK PRETORIA ROAD, TURN RIGHT CENTRAL AVE AND JOIN R21 FREE WAY OFF RAMP INTO ATLAS ROAD, PROCEED STRAIGHT AND TURN LEFT INTO N12 WITBANK FREE WAY, PROCEED STRAIGHT INTO N4 MIDDLEBURG TOLL ROUTE PROCEED STRAIGHT AND PASS MACHADO TOLL GATE INTO N4 ROUTE AND PASS NELSPRUIT CBD, CROSS OVER R40 INTO SAMORA MICHEL DRIVE, PROCEED INTO N4 PASS KANYAMAZANE AND MATSULA OFF RAMP INTO KHOMAZI TOLL PLAZA GATE STRAIGHT WITH N4 PASS MALELANA AIR STREET AND DROP OFF PROCEED AND TURN LEFT INTO JEPPES REEF R570, PROCEED STRAIGHT TO SCHOEMANSDAL JUNCTION SHOPPING PLAZA TAXI RANK, DROP OFF AND LOAD AS PER ARRANGEMENT AND RETURN WITH THE SAME ROUTE TO KEMPTON PARK TAXI RANK.

7.1.1.8. KEMPTON PARK MAIN TAXI RANK (Origin), Moletlane Village (Lepelle-Nkumpi Rural) (Destination) -GPEMMKPTA1412A(1001N7520AKX10184123)FROM KEMPTON PARK HOLDING AREA TURN RIGHT TO CENTRAL AVENUE

STRAIGHT TO JOIN R21PROCEED STRAIGHT TURN OFF TO JOIN N1 HIGHWAY PROCEED STRAIGHT TURN RIGHT TO SETLERS ROAD TURN LEFT TO CRECY R516 TURN LEFT TO RPEDTAN R516 PROCEED STRAIGHT TO MOLETLANE VILLAGE DISCO RANK AND PROCEED

- 7.1.1.9. KEMPTON PARK HOLDING AREA TEMPORARY ALLOCATED TAXI RANK (Origin), Witbank (Witbank) (Destination) -GPEMMKPTA1410A1INP(1001TJ8203FF10184570) FROM KEMPTON PARK HOLDING AREA TURN RIGHT TO CENTRAL AVENUE STRAIGHT TO JOIN R21 TURN RIGHT TO JOIN ATLAS ROAD TURN LEFT TO JOIN N12, PROCEED AND OFFRAMP INTO R555, TURN RIGHT INTO MAIN STREET AND PROCEED STRAIGHT TO WITBANK TAXI RANK AND RETURN TO THE SAME.
- 7.1.1.1 KEMPTON PARK HOLDING AREA TEMPORARY ALLOCATED TAXI RANK (Origin), Kwamhlanga (Kwamahlanga) (Destination) GPEMMKPTA1419INP(1001TJ8201D610184571)

FROM KEMPTON PARK HOLDING AREA TURN RIGHT TO CENTRAL AVENUE STRAIGHT TO JOIN R21 PROCEED STRAIGHT TURN RIGHT TO M87 PROCEED STRAIGHT TURN RIGHT R50 BAPSFONTEIN TURN LEFT TO R568 TURN RIGHT TO JOIN ATLAS ROAD TURN LEFT TO JOIN N25 PROCEED STRAIGHT TURN LEFT TO R568 EKANDUSTRIA PROCEED STRAIGHT TO KWA-MHLANGA TURN RIGHT TO JOIN MOLOTO ROAD PROCEED STRAIGHT TO SIYABUSWA TAXI RANK RETURN THE SAME ROUTE.

- 7.1.1.1 KEMPTON PARK HOLDING AREA TEMPORARY ALLOCATED TAXI RANK (Origin), Kwamhlanga NU (Kwamahlanga) (Destination) - GPEMMNKPTA1420INP(1001TJ8201D510184572)FROM KEMPTON PARK HOLDING AREA TURN **RIGHT TO CENTRAL AVENUE** STRAIGHT TO JOIN R21 PROCEED STRAIGHT TURN RIGHT TO JOIN N1 HIGHWAY PROCEED STRAIGHT TURN RIGHT TO ZAMBESI DRIVE AND TURN LEFT TO JOIN MOLOTO ROAD AND PROCEED STRAIGHT TO KWA-MHLANGA TAXI RANK AND RETURN THE SAME ROUTE.
- 7.1.1.1 KEMPTON PARK HOLDING AREA TEMPORARY ALLOCATED TAXI RANK (Origin), Witbank (Witbank) (Destination) -GPEMMKPTA1410INP(1001TJ8203FF10178431)FROM KEMPTON PARK HOLDING AREA TURN RIGHT TO CENTRAL AVENUE TRAIGHT TO JOIN R21 AND PROCEED STRAIGHT TURN RIGHT TO JOIN M87 PROCEED STRAIGHT TO TURN RIGHT TO R50 TURN LEFT TO BAPSFONTEIN R25 PROCEED TO BRONKHORSPRUIT TURN RIGHT TO JOIN N4 HIGHWAY, PROCEED AND JOIN MAIN STREET, PROCEED STRAIGHT TO WITBANK TAXI RANK AND RETURN TO THE SAME ROUTE. B.FROM KEMPTON PARK HOLDING AREA TURN RIGHT TO CENTRAL AVENUE STRAIGHT TO JOIN R21 TURN RIGHT TO JOIN ATLAS ROAD TURN LEFT TO JOIN N12 TURN HIGH WAY PROCEED STRAIGHT TO WITBANK TAXI RANK AND RETURN TO THE SAME.
- 7.1.1.1 KEMPTON PARK MAIN TAXI RANK (Origin), PHOMOLONG TAXI RANK (Destination) -GPEMMKPTA1406(1001N71001MS00054678)KEMPTON PARK MAIN TAXI RANK LOAD TURN LEFT INTO PRETORIA ROAD PROCEED STRAIGHT AND TURN RIGHT INTO C.R. SWART DRIVE, TO JOIN ZUURFONTEIN ROAD ALONG THE ROUTE DROP OFF AND LOAD PROCEED STRAIGHT TO ANDREW MAPHETO ALONG THE ROUTE DROP OFF AND LOAD , TURN LEFT INTO S.M. SONGO ROAD DROP OFF AND LOAD ALONG THE ROUTE , TURN LEFT INTO MADUNA DRIVE , TURN RIGHT INTO EDWARD AVENUE TURN LEFT TO PHOMOLONG TAXI RANK RETURN BACK TURN RIGHT INOT EDWARD ROAD TURN RIGHT INTO MADUNA, TURN LEFT INTO S.M.SONGO , TURN RIGHT INTO ANDREW MAPHETHO TO KEMPTON PARK MAIN TAXI RANK.
- 7.1.1.1 TEMBISA HOSPITAL TAXI RANK(MAIN LINE) (Origin), CROYDON TAXI RANK (Destination) -GPEMMKPTA1418(1001SE1001TQ00054676) FROM TEMBISA HOSPITAL LOAD TURN RIGHT INTO SAMORA MARCHEL TURN RIGHT INTO REVEREND NAMANI (3 OPTIONS) MAINLINE, STRAIGHT LINE & RABASOTHO LINE TURN LEFT, OR RIGHT OR STRAIGHT INTO ANDREW MAPHETHO DRIVE PROCEED AND JOIN ZUURFONTEIN ROAD TO JOIN ISANDO ROAD TURN RIGHT INTO BRABAZON INTO CROYDON TAXI RANK DDROP OFF AND LOAD AND RETURN SAME ROUTE TO TEMBISA HOSPITAL TAXI RANK.
- 7.1.1.1 KEMPTON PARK HOLDING AREA TEMPORARY ALLOCATED TAXI RANK (Origin), GERMISTON MAIN TAXI RANK (Destination) - GPEMMKPTA1407(1001TJ1001MM00054677)kempKEMPTON PARK HOLDING AREA TEMPORARY ALLOCATED TAXI RANK LOAD TURN RIGHT INTO PRETOTRIA ROAD PROCEED STRAIGHT TO JOIN YORK STREET PROCEED STRAIGHT TO JET PARK ROAD DROP OFF AND LOAD ALONG THE ROUTE TURN RIGHT INTO NORTH REEF, TURN LEFT INTO KRAFT STREET PROCEED STRAIGHT TURN LEFT TO ACACIA STREET PROCEED STRAIGHT TO HOMESTEAD STREET TURN RIGHT INTO MAIN REEF ROAD DROP OFF AND LOAD ALONG THE ROUTE TURN LEFT INTO STANLEY STREET DROP OFF AND LOAD ALONG THE ROUTE TURN RIGHT INTO KESWICK ROAD PROCEED STRAIGHT TO JOIN VICTORIA ROAD TURN LEFT INTO JACK STREET PROCEED STRAIGHT TO PARK, TURN RIGHT INTO RAILWAY STREET TURN LEFT INTO PLANTATION ROAD TURN RIGHT INTO THE GERMISTON MAIN TAXI RANK.
- 7.1.1.1 TEMBISA HOSPITAL TAXI RANK(MAIN LINE) (Origin), CROYDON TAXI RANK (Destination) -GPEMMKPTA1418A1(1001SE1001TQ00054674)FROM TEMBISA HOSPITAL LOAD TURN RIGHT INTO SAMORA MARCHEL TURN RIGHT INTO REVEREND NAMANI (3 OPTIONS) MAINLINE, STRAGHT LINE & RABASOTHO LINE TURN LEFT, OR TURN RIGHT OR PROCEED STRAIGHT INTO ANDREW MAPHETHO DRIVE PROCEED AND JOIN ZUURFONTEIN ROAD TO JOIN ISANDO ROAD TURN RIGHT INTO SERENA STREET DROP OFF AND LOAD ALONG THE ROUTE, TURN RIGHT INTO JACOB LOOTS PROCEED STRAIGHT INTO MAJOR MILLER, MAKE A U-TURN RETURN SAME ROUTE TILL TURN RIGHT INTO ISANDO ROAD TURN RIGHT INTO BRABAZON TO JOIN CROYDON TAXI RANK DROP OFF AND LOAD AND RETURN BACK SAME ROUTE TO TEMBISA HOSPITAL TAXI RANK
- 7.1.1.1 TEMBISA HOSPITAL TAXI RANK(MAIN LINE) (Origin), ISANDO CROWN CORK TAXI RANK (Destination) -GPEMMKPTA1409(1001SE1001TM00054675)FROM TEMBISA HOSPITAL LOAD TURN RIGHT INTO SAMORA MARCHEL TURN RIGHT INTO REVEREND NAMANI (3 OPTIONS) MAINLINE, STRAIGHT LINE & RABASOTHO LINE TURN LEFT. OR RIGHT OR STRAIGHT INTO ANDREW MAPHETHO DRIVE PROCEED AND JOIN ZUURFONTEIN

ROAD TO JOIN ISANDO ROAD TURN LEFT INTO BREWERY STREET TURN RIGHT INTO MONTEER STREET DROP OFF AND LOAD TURN RIGHT INTO FONDARY ROAD DROP OFF AND LOAD TO CROWNCORK ISANDO TAXI RANK AND RETURN BACK SAME ROUTE.

- 7.1.1.1 TEMBISA HOSPITAL TAXI RANK(MAIN LINE) (Origin), SPARTAN INDUSTRIAL AREA CORNER FITTER AND GREEN ROAD (Destination) - GPEMMKPTA1408(1001SE1001TL00054672)FROM TEMBISA HOSPITAL LOAD TURN RIGHT INTO SAMORA MARCHEL TURN RIGHT INTO REVEREND NAMANI (3 OPTIONS) MAINLINE, STRAGHT LINE & RABASOTHO LINE TURN LEFT AND RIGHT INTO ANDREW MAPHETHO DRIVE PROCEED AND JOIN ZUURFONTEIN ROAD TURN RIGHT INTO PLEIN STREET DROP OF AND LOAD TURN LEFT INTO LOVATO STREET TURN RIGHT INTO FOREMAN DROP OFF AND LOAD TURN LEFT INTO VUURSLAG STREET DROP OFF AND LOAD BACK INTO FOREMAN PROCEED UNTIL JOIN PLEIN ROAD DROP OFF AND LOAD TURN RIGHT INTO CHESTNUT STREET DROP OFF AND LOAD OR PROCEED TO NEWTON STREET DROP OFF AND LOAD OR TURN INTO KELVIN ROAD DROP OFF AND LOADS TO JOIN CORNER FITTER ROAD AND CHESTNUT DROP OFF AND LOAD.
- 7.1.1.1 TEMBISA HOSPITAL TAXI RANK(MAIN LINE) (Origin), ELANDSFONTEIN TEMPORARY ALLOCATED TAXI RANK (Destination) - GPEMMKPTA1415(1001SE1001TO00054673)FROM TEMBISA HOSPITAL LOAD TURN RIGHT INTO SAMORA MARCHEL TURN RIGHT INTO REVEREND NAMANI (3 OPTIONS) MAINLINE, STRAGHT LINE & RABASOTHO LINE TURN LEFT, OR RIGHT OR STRAIGHT INTO ANDREW MAPHETHO DRIVE PROCEED AND JOIN ZUURFONTEIN ROAD TO JOIN ISANDO ROAD PROCEED STRAIGHT DROP OFF AND LOAD TURN LEFT INTO DIESEL STREET TURN RIGHT INTO HATTINGH STREET PROCEED STRAIGHT INTO PROCEED STRAIGHT INTO CORNER KRAFT AND AMBER STREET ALONG THE ROUTE DROP OFF AND LOAD AND RETURN SAME ROUTE.
- 7.1.1.2 KEMPTON PARK MAIN TAXI RANK (Origin), TEMBISA HOSPITAL TAXI RANK(MAIN LINE) (Destination) -GPEMMKPTA1402(1001N71001SE00054670)FROM KEMPTON PARK MAIN TAXI RANK LOAD, TURN LEFT INTO PRETORIA ROAD PROCEED AND TURN LEFT INTO C.R SWART, PROCEED STRAIGHT AND JOIN ZUURFONTEIN ROAD ALONG THE ROUTE DROP OFF AND LOAD. PROCEED STRAIGHT AND JOIN ANDREW MAPHETHU DRIVE DROP OFF AND LOAD, PROCEED ON ANDREW MAPHETHU ALONG THE ROUTE PASS THE FOLLOWING PLACES: MTHAMBEKA, SANGWENI, THITENG, LEKANENG, MPHO, ISIVANA, ISIZIBA, ENDULWENI ALONG THE ROUTE DROP OFF AND LOAD, PROCEED AND TURN RIGHT INTO HLAHLANDLELA STREET DROP OFF PROCEED AND TURN RIGHT INTO SAM MOLELE STREET DROP OFF, PROCEED AND TURN RIGHT INTO BRIAN MAZIBUKO DRIVE DROP OFF, PROCEED STRAIGHT UNTIL T-JUNCTION TURN RIGHT INTO REV RTJ NAMANE DRIVE DROP OFF AND LOAD, PROCEED TURN LEFT INTO RUTH FIRST STREET DROP OFF AND LOAD. PROCEED TURN RIGHT INTO ZEPH MOTHOPENG STREET DROP OFF AND LOAD. PROCEED AND JOIN GRIFFITHS MXENGE STREET DROP OFF AND LOAD, PROCEED AND TURN RIGHT INTO FLINT MAZIBUKO STREET DROP OFF AND LOAD, PROCEED INTO TEMBISA HOSPITAL TAXI RANK AT CORNER FLINT MAZIBUKO STREET AND SAMORA MACHEL STREET DROP OFF AND LOAD. IN RETURN: FROM TEMBISA HOSPITAL TAXI RANK AT CORNER FLINT MAZIBUKO AND SAMORA MACHEL STREET, TURN RIGHT INTO REV RTJ NAMANE AND RETURN BACK THE SAME ROUTE TO KEMPTON PARK MAIN TAXI RANK.
- 7.1.1.2 KEMPTON PARK MAIN TAXI RANK (Origin), MIDRAND MAIN TAXI RANK (Destination) -GPEMMKPTA1411(1001N71001KO10054671)FROM KEMPTON PARK MAIN TAXI RANK LOAWD TURN RIGHT INTO KRAAYENBRINK TURN LEFT INTO PRETORIA OLD TURN LEFT INTO C.R.SWART PROCEED STRAIGHT IN TO ZUURFONTEIN TURN LEFT INTO ALLANDALE ROAD TURN RIGHT INTO R101 TURN LEFT INTO SUTTIE ROAD PROCEED STRAGHT TO JOIN JAMES STREET TURN RIGHT INTO OLD PRETORIA ROAD DROP OFF AND LOAQD PROCEED STRAIGHT AND TURN RIGHT INTO SOUTH STREET AND TURN LEFT INTO MARKET STREET TO MIDRAND TAXI RANK RETURN BACK SAME ROUTE.
- 7.1.1.2 KEMPTON PARK MAIN TAXI RANK (Origin), TEMBISA HOSPITAL TAXI RANK(MAIN LINE) (Destination) -GPEMMKPTA1402A1(1001N71001SE00054660)FROM KEMPTON PARK MAIN TAXI RANK LOAD, INTO KRAAYENBRINK STREET, TURN LEFT INTO PRETORIA ROAD, PROCEED ALONG THE ROUTE DROP OFF AND LOAD, PROCEED STRAIGHT AND TURN LEFT INTO TEMBISA NEW ROAD ALONG THE ROUTE DROP OFF AND LOAD, PROCEED AND JOIN RUTH FIRST DROP OFF AND LOAD, TURN RIGHT INTO ZEPH MOTHOPENG ALONG THE ROUTE DROP OFF AND LOAD, PROCEED AND JOIN GRIFFITHS MXENGE STREET DROP OFF AND LOAD, PROCEED AND JOIN GRIFFITHS MXENGE STREET DROP OFF AND LOAD, PROCEED AND TURN RIGHT INTO FLINT MAZIBUKO STREET DROP OFF AND LOAD, PROCEED INTO TEMBISA HOSPITAL TAXI RANK AT CORNER FLINT MAZIBUKO STREET DROP OFF AND LOAD.

RETURN ROUTE : FROM TEMBISA HOSPITAL TAXI RANK AT CORNER FLINT MAZIBUKO AND SAMORA MACHEL STREET, JOIN SAMORA MACHEL, TURN RIGHT INTO REV RTJ NAMANE STREET ALONG THE ROUTE DROP OFF AND LOAD, RETURN BACK THE SAME ROUTE TO KEMPTON PARK MAIN TAXI RANK.

7.1.1.2 KEMPTON PARK MAIN TAXI RANK (Origin), RABIE RIDGE TAXI RANK (Destination) -GPEMMKPTA1401(1001N71001TI00054669)FROM KEMPTON PARK MAIN TAXI RANK LOAD, TURN LEFT INTO PRETORIA ROAD PROCEED AND TURN LEFT INTO C.R SWART, PROCEED STRAIGHT AND JOIN ZUURFONTEIN ROAD ALONG THE ROUTE DROP OFF AND LOAD, PROCEED STRAIGHT AND TURN LEFT INTO MODDERFONTEIN ROAD DROP OFF, PROCEED AND TURN RIGHT INTO RIETDUIKER ROAD DROP OFF, TURN

LEFT KRAAI STREET DROP OFF, TURN LEFT INTO RABIE RIDGE TAXI RANK, DROP OFF AND LOAD RETURN BACK THE SAME ROUTE TO KEMPTON PARK MAIN TAXI RANK.

- 7.1.1.2 KEMPTON PARK HOLDING AREA TEMPORARY ALLOCATED TAXI RANK (Origin), POMONA CORNER HIGH STREET AND THOMAS STREET TEMPORARY ALLOCATED TAXI RANK (Destination) -GPEMMKPTA1410(1001TJ1001TR00054650)FROM KEMPTON PARK HOLDING TEMPORARY ALLOCATED TAXI RANK LOAD TURN RIGHT INTO PRETORIA ROAD TURN LEFT INTO PARK STREET TURN RUGHT LANGENHOVEN STREET TURN LEFT INTO ALBATROS PROCEED STRAIGHT TO POMONA ROAD DROP OFF AND LOAD PROCEED STRAIGHT TO 3RD AVENUE PROCEED STRAIGHT TO ELM ROAD TURN RIGHT INTO GLEN GORIE STREET PROCEED TO BENONI TURN RIGHT INTO QUEENSBERY STREET DROP OFF AND LOAD, PROCEED AND TURN LEFT AT THOMAS DROP OFF AND LOAD TURN RIGHT OR LEFT INTO HIGH ROAD DROP OFF AND LOAD PROCEED ON LEFT ON HIGH ROAD TURN RIGHT INTO GREAT NORTH TURN LEFT INTO POMONA ROAD TO JOIN ALBATROS TURN RIGHT CIPRESS STREET AND TURN LEFT TO JOIN PARK STREET OR TURN RIGHT INTO GLADIATOR AND TURN LEFT TO JOIN PARK TURN RIGHT AT PRETORUIS STREET AND LEFT INTO KEMPTON PARK HOLDING AREA.
- 7.1.1.2 KEMPTON PARK HOLDING AREA TEMPORARY ALLOCATED TAXI RANK (Origin), DAVEYTON SQUARE TAXI RANK (Destination) - GPEMMKPTA1416(1001TJ1001TP00054651)FROM KEMPTON PARK HOLDING AREA TEMPORARY ALLOCATED TAXI RANK LOAD TURN RIGHT INTO PRETORIA ROAD TURN LEFT INTO PARKS ROAD (3 OPTIONS) GLADIATOR, CYPRESS AND LANGENHOVEN TURN RIGHT INTO ALBATROS PROCEED STRAIGHT INTO POMONA ROAD PROCEED TO 3RD AVENUE PROCEED STRAIGHT INTO ELM ROAD PROCEED STRAIGHT INTO BIRCH ROAD TURN LEFT INTO ZESFONTEIN ROAD TURN RIGHT INTO GELDENHUIS ROAD TURN RIGHT INTO KERK STREET TURN LEFT INTO LURIE STREET PROCEED STRAIGHT TO JOIN TURTON PROCEED STRAIGHT TO ESSELEN TURN RIGHT INTO EMBUSWENI TO JOIN DAVEYTON SQUARE TAXI RANK DROP OFF AND LOAD, AND RETURN BACK SAME ROUTE TO ISANDO/CROWN CORK TAXI RANK AT FOUNDARY ROAD.
- 7.1.1.2 KEMPTON PARK HOLDING AREA TEMPORARY ALLOCATED TAXI RANK (Origin), ALEXANDRA (WYNBERG) CORNER 4TH STREET AND NORTH STREET (Destination) - GPEMMKPTA1414(1001TJ1001TT10054652)FROM KEMPTON PARK HOLDING AREA TEMPORARY ALLOCATED TAXI RANK LOAD TURN RIGHT INTO PRETORIA TURN RIGHT INTO PLEIN ST6REET TURN RIGHT INTO ZUURFONTEIN ROAD LEFT INTO PARKLAND ROAD LEFT INTO MODDERFONTEIN PROCEED STRAIGHTDROP OFF AND LOAD RIGHT INTO WORDS WORTH PROCEED TO MAIN ROAD PROCEED STRAIGHT INTO CUNNING ROAD DROP OFF AND LOAD PROCEDE STRAIGHT TURN LEFT INTO WYNBERG/ LONDON ROAD PROCEED STRAIGHT TO ARKWRIGHT TURN RIGHT INTO 3RD STREET TURN L EFT DROP OFF AND LOAD AND TURN RIGHT INTO 4TH STREET PROCEED TO ALEXANDRA (WYNBERG) CORNER 4TH STREET AND NORTH STREET.

## ALTERNATIVE ROUTE:

FROM CUNNING ROAD PROCEED STRAIGHT TO 13TH AVENUE DROP OFFR AND LOAD TURN LEFT INTO ROOSEVELDT DROP OFF ALONG THE ROUTE, TURN RIGHT INTO 1ST AVENUE TURN LEFT INTO 2ND STREET TURN LEFT AND TURN RIGHT INTO 4TH STREET AT THE TAXI RANK DROP OFF AND LOAD RETURN SAME ROUTE.

- 7.1.1.2 KEMPTON PARK HOLDING AREA TEMPORARY ALLOCATED TAXI RANK (Origin), BRAKPAN TAXI RANK (Destination) GPEMMKPTA1413(1001TJ10010700054653)FROM KEMPTON PARK HOLDING AREA TEMPORARY ALLOCATED TAXI RANK LOAD TURN LEFT INTO PRETORIA ROAD ,TURN RIGHT INTO CENTRAL AVENUE JOIN VOORTREKKER STREET JOIN R21 PROCEED STRAIGHT TO JOIN N2 TURN LEFT INTO N12 PROCEED STRAIGHT TURN RIGHT INTO SNAKE ROAD,TURN LEFT INTO M46 ROAD PROCEED STRAIGHT DROP OFF AND LOAD ALONG THE ROUTE TURN LEFT INTO BRAKPAN ROAD PROCEED STRAIGHT TO STATION ROAD DROP OFF AND LOAD AT BRAKPAN TAXI RANK AND RETURN BACK SAME ROUTE.
- 7.1.1.2 KEMPTON PARK HOLDING AREA TEMPORARY ALLOCATED TAXI RANK (Origin), BOKSBURG DUNSWART TAXI RANK (Destination) - GPEMMKPTA1412(1001TJ1001TN00054654)FROM KEMPTON PARK HOLDING AREA TEMPORARY ALLOCATED TAXI RANK LOAD TURN LEFT INTO PRETORIA ROAD TURN RIGHT INTO CENTRAL AVENUE TO JOIN VOORTREKKER ROAD, JOIN R21 PROCEED STRAIGHT TO JOIN RIETFONTEIN DROP OFF AND LOAD AT EAST RAND MALL PROCEED STRAIGHT AND DROP OFF ALONG THE ROAD TURN LEFT INTO CARSON STREET TO JOIN MAIN REEF ROAD INTO THE DUNSWART TAXI RANK , RETURN ON R21 TURN LEFT INTO GRIFFITHS STREET DROP OFF TURN RIGHT INTO PRETORIA ROAD DROP OFF PROCEED TO YORK STREET PROCEED STRAIGHT TO PRETORIA ROAD TURN LEFT INTO A HOLDING AREA.
- 7.1.1.2 KEMPTON PARK HOLDING AREA TEMPORARY ALLOCATED TAXI RANK (Origin), BOKSBURG DUNSWART TAXI RANK (Destination) - GPEMMKPTA1412A1(1001TJ1001TN00054655)FROM KEMPTON PARK HOLDING AREA TEMPORARY ALLOCATED TAXI RANK LOAD TURN RIGHT INTO PRETORIA ROAD TURN LEFT INTO PARK STREET, TURN RIGHT INTO GLADIATOR STREET/ CYPRESS/ LANGENHOVEN STREET TURN RIGHT INTO ALBATROS STREET DROP OFF AND LOAD ALONG THE ROUTE PROCEED STRAIGHT AND TURN AND RIGHT INTO GREAT NORTH TURN RIGHT INTO ATLAS ROAD DROP OFF AND LOAD PROCEED STRAIGHT AND TURN LEFT AND RIGHT INTO MAIN REEF ROAD INTO DUNSWART DROP OFF AND LOAD.

7.1.1.3 KEMPTON PARK HOLDING AREA TEMPORARY ALLOCATED TAXI RANK (Origin), JOHANNESBURG CORNER DE VILLIERS STREET AND CLAIM STREET TEMPORARY ALLOCATED TAXI RANK (Destination) - GPEMMKPTA1404A1(1001TJ1001TS10054656)FROM KEMPTON PARK HOLDING AREA TEMPORARY ALLOCATED TAXI RANK LOAD, TURN LEFT INTO PRETORIA ROAD, PROCEED AND TURN RIGHT CENTRAL AVENUE, PROCEED AND JOIN VOORTREKKER ROAD, PROCEED AND TURN RIGHT INTO R21, PROCEED STRAIGHT AND JOIN R24, PROCEED AND JOIN N12, PROCEED AND JOIN BROADWAY ROAD DROP OFF, PROCEED AND JOIN KITCHENER AVENUE DROP OFF, PROCEED AND JOIN BEZEDUINHOUT ROAD DROP OFF, PROCEED AND JOIN COMMISSIONER STREET DROP OFF, AND TURN RIGHT INTO TROYE STREET DROP OFF, PROCEED AND JOIN TWIST STREET DROP OFF, TURN RIGHT INTO NOORD STREET DROP OFF, TURN RIGHT INTO JOHANNESBURG CORNER DE VILLIERS STREET AND CLAIM STREET TEMPORARY ALLOCATED TAXI RANK DROP OFF AND LOAD.

RETURN: FROM JOHANNESBURG CORNER DE VILLIERS STREET AND CLAIM STREET TEMPORARY ALLOCATED TAXI RANK, PROCEED AND INTO CLAIM STREET AND TURN LEFT INTO MARKET STREET, RETURN BACK THE SAME ROUTE UNTIL R24, TURN LEFT INTO BARBARA ROAD, TURN BARBARA ZONE ROAD DROP OFF AND LOAD, PROCEED AND JOIN ANDRE GREYVENSTEIN STREET DROP OFF AND LOAD, TURN LEFT INTO YORK STREET DROP OFF AND LOAD PROCEED AND JOIN PRETORIA ROAD DROP OFF AND LOAD, TURN LEFT INTO KEMPTON PARK HOLDING AREA TEMPORARY ALLOCATED TAXI RANK.

- 7.1.1.3 KEMPTON PARK HOLDING AREA TEMPORARY ALLOCATED TAXI RANK (Origin), IMPALA TEMPORARY ALLOCATED TAXI RANK (Destination) - GPEMMKPTA1405(1001TJ1001TK00054657)FROM KEMPTON PARK HOLDING AREA TEMPORARY ALLOCATED TAXI RANK LOAD, TURN LEFT INTO PRETORIA ROAD, PROCEED AND TURN RIGHT CENTRAL AVENUE, PROCEED AND JOIN VOORTREKKER ROAD, PROCEED AND TURN LEFT TO JOIN R21, PROCEED STRAIGHT AND TURN LEFT AND TURN RIGHT INTO ATLAS ROAD DROP OFF AND LOAD,TURN RIGHT AND PROCEED STRAIGHT AND TURN RIGHT INTO BONAERO DRIVE, TURN RIGHT AND MAKE A U- TURN , DROP OFF AND LOAD AT SAFAIR FACTORY TURN RIGHT AT JMB HERTZOG PROCEED STRAIGHT AND JOIN TEMPEL HOF SOUTH AND TURN RIGHT INTO ALTLAS TURN RIGHT INTO DENEL AVIATION ,TURN RIGHT INTO ATLAS ROAD ,TURN LEFT INTO FINCH ROAD DROP OFF AND LOAD ,TURN RIGHT INTO REIER ROAD DROP OFF AND LOAD, PROCEED TO JOIN MERCURY STREET, TURN RIGHT INTO ATLAS DROP OFF AND LOAD AT IMPALA TEMPORARY ALLOCATED TAXI RANK RETURN BACK TO JOIN ATLAS ROAD,TURN RIGHT AND TURN LEFT INTO GREAT NORTH PROCEED STRAIGHT AND TURN LEFT TO JOIN PARK STREET OR TURN RIGHT INTO GLADIATOR AND TURN RIGHT CIPRESS STREET AND TURN LEFT TO JOIN PARK STREET OR TURN RIGHT INTO GLADIATOR AND TURN LEFT TO JOIN PARK TURN RIGHT AT PRETORUIS STREET AND LEFT INTO KEMPTON PARK HOLDING AREA TEMPORARY ALLOCATED.
- 7.1.1.3 ISANDO CROWN CORK TAXI RANK (Origin), KEMPTON PARK HOLDING AREA TEMPORARY ALLOCATED TAXI RANK (Destination) - GPEMMKPTA1417(1001TM1001TJ00054658)FROM KEMPTON PARK HOLDING AREA TEMPORARY ALLOCATED TAXI RANK LOAD, TURN LEFT INTO PRETORIA ROAD, PROCEED AND TURN RIGHT CENTRAL AVENUE, PROCEED AND JOIN VOORTREKKER ROAD, PROCEED AND TURN RIGHT INTO R21, PROCEED STRAIGHT AND JOIN R24, PROCEED AND JOIN N12, PROCEED AND JOIN BROADWAY ROAD DROP OFF, PROCEED AND JOIN KITCHENER AVENUE DROP OFF, PROCEED AND JOIN BEZEDUINHOUT ROAD DROP OFF, PROCEED AND JOIN COMMISSIONER STREET DROP OFF, AND TURN RIGHT INTO TROYE STREET DROP OFF, PROCEED AND JOIN TWIST STREET DROP OFF, TURN RIGHT INTO NOORD STREET DROP OFF, TURN RIGHT INTO JOHANNESBURG CORNER DE VILLIERS STREET AND CLAIM STREET TEMPORARY ALLOCATED TAXI RANK DROP OFF AND LOAD.

RETURN: FROM JOHANNESBURG CORNER DE VILLIERS STREET AND CLAIM STREET TEMPORARY ALLOCATED TAXI RANK, PROCEED AND INTO CLAIM STREET AND TURN LEFT INTO MARKET STREET,

RETURN BACK THE SAME ROUTE UNTIL R24, TURN LEFT INTO BARBARA ROAD, TURN BARBARA ZONE ROAD DROP OFF AND LOAD, PROCEED AND JOIN ANDRE GREYVENSTEIN STREET DROP OFF AND LOAD, TURN LEFT INTO YORK STREET DROP OFF AND LOAD PROCEED AND JOIN PRETORIA ROAD DROP OFF AND LOAD, TURN LEFT INTO KEMPTON PARK HOLDING AREA TEMPORARY ALLOCATED TAXI RANK.

7.1.1.3 KEMPTON PARK HOLDING AREA TEMPORARY ALLOCATED TAXI RANK (Origin), JOHANNESBURG CORNER DE VILLIERS STREET AND CLAIM STREET TEMPORARY ALLOCATED TAXI RANK (Destination) -GPEMMKPTA1404(1001TJ1001TS10054659)FROM KEMPTON PARK HOLDING AREA TEMPORARY ALLOCATED TAXI RANK LOAD, TURN LEFT INTO PRETORIA ROAD, PROCEED AND TURN RIGHT CENTRAL ROAD, PROCEED AND JOIN VOORTREKKER ROAD, PROCEED AND TURN RIGHT INTO R21, PROCEED STRAIGHT AND JOIN R24, PROCEED AND JOIN N12, PROCEED AND JOIN BROADWAY ROAD DROP OFF, PROCEED AND JOIN KITCHENER AVENUE DROP OFF, PROCEED AND JOIN BEZEDUINHOUT ROAD DROP OFF, PROCEED AND JOIN COMMISSIONER STREET DROP OFF, AND TURN RIGHT INTO TROYE STREET DROP OFF, PROCEED AND JOIN TWIST STREET DROP OFF, TURN RIGHT INTO NOORD STREET DROP OFF, TURN RIGHT INTO JOHANNESBURG CORNER DE VILLIERS STREET AND CLAIM STREET TEMPORARY ALLOCATED TAXI RANK DROP OFF AND LOAD.

IN RETURN: FROM JOHANNESBURG CORNER DE VILLIERS STREET AND CLAIM STREET TEMPORARY ALLOCATED TAXI RANK, PROCEED AND INTO CLAIM STREET AND TURN LEFT INTO MARKET STREET, RETURN BACK THE SAME ROUTE TO KEMPTON PARK HOLDING AREA TEMPORARY ALLOCATED TAXI RANK.

1) AOGPGP0125418 2) DN MDLALOSE 8311155275087	3) 3702 GUBHELA STREET, TSAKANE, EKURHULENI,
8	1550 GREATER BRAKPAN TAXI ASSOCIATION
<ul><li>4) not available New OL</li><li>6)</li></ul>	5) 1 x 15 (Seating) Gazette Number: EKU - New App 31 (10 Sep 2018)

7.1.) Proposed List of Routes

7.1.1.) Minibus taxi-type service

- 7.1.1.1. CARNIVAL CITY TAXI RANK (Origin), ALBERTON PADSTOW TAXI RANK (Destination) -GPEMM(GBTA)0837(1001ZX1001OP00056551)FROM CARNIVAL CITY CASINO TAXI RANK,TURN RIGHT INTO R554,TURN LEFT INTO HEIDELBURG ROAD,TURN RIGHT INTO PADSTONE STREET, TU RN LEFT INTO PADSTON TAXI RANK DROP OFF AND LOAD AND RETURN BACK SAME ROUTE TO TSAKANE TOWNSHIP.
- 7.1.1.2. TSAKANE MAIN TAXI RANK (Origin), ALBERTON PADSTOW TAXI RANK (Destination) -GPEMM(GBTA)0836(1001ZZ1001OP00056550)FROM TSAKANE TOWNSHIP LOAD,TURN LEFT INTO ZULU STREET,PROCEED STRAIGHT AND JOIN 12TH ROAD,TURN LEFT INTO GELUKSDAL ROAD,TURN RIGHT INTO HEIDELBURG ROAD,TURN LEFT INTO ELSBURG ROAD R554,TURN LEFT INTO HEIDELBURG ROAD,TURN RIGHT INTO PADSTON STREET, TURN LEFT INTO PADSTONE TAXI RANK DROP OFF AND LOAD AND RETURN BACK SAME ROUTE TO TSAKANE TOWNSHIP.
- 7.1.1.3. TSAKANE MAIN TAXI RANK (Origin), BRAKPAN STATION TAXI RANK (Destination) -GPEMM(GBTA)0835(1001ZZ1001ZV00056549)FROM TSAKANE TOWNSHIP LOAD,PROCEED STRAIGHT AND JOIN GELUKSDAL ROAD DROP OFF AND LOAD,TURN RIGHT INTO HEIDELBURG ROAD DROP OFF AND LOAD,PROCEED STRAIGHT INTO DALPARK EXTENSION 1 DROP OFF AND LOAD,PROCEED STRAIGHT INTO MINNERBRON, PROCEED STRAIGHT INTO DALPARK EXTENSION 6 DROP OFF AND LOAD, PROCEED STRAIGHT INTO LACHVILLE DROP OFF AND LOAD, PROCEED STRAIGHT INTO BRENDHEST DROP OFF AND LOAD, PROCEED STRAIGHT INTO STATE MINES DROP OFF AND LOAD, AND RETURN BACK SAME ROUTE TO TSAKANE TOWNSHIP.
- 7.1.1.4. Geluksdal (Geluksdal Rank) (Origin), SPRINGS STATION MAIN TAXI RANK (Destination) -GPEMM(GBTA)0834(1000OE1001K900056548)FROM GELUKSDAL TEMPORARY ALLOCATED TAXI RANK LOAD, TURN LEFT INTO GELUKSDAL ROAD, TURN LEFT INTO 12TH ROAD, TURN RIGHT INTO KWA-THEMA ROAD, TURN RIGHT INTO SPRINGS WEST ROAD, TURN LEFT INTO 2ND STREET, TURN LEFT INTO 2ND AVENUE, TURN RIGHT INTO 1ST STREET, TURN LEFT INTO SPRING STATION TAXI RANK DROP OFF AND LOAD AND RETURN BACK SAME ROUTE TO GELUKSDAL TEMPORARY ALLOCATED TAXI RANK.
- 7.1.1.5. TSAKANE MAIN TAXI RANK (Origin), KEMPTON PARK STATION TAXI RANK (Destination) -GPEMM(GBTA)0833(1001ZZ1001K600056547)FROM TSAKANE MAIN TAXI RANK LOAD,TURN LEFT INTO VLAKFONTEIN ROAD,TURN RIGHT INTO 12TH ROAD,TURN LEFT INTO ERGO ROAD,TURN LEFT INTO SPRINGS ROAD, TURN RIGHT INTO M45,TURN RIGHT INTO R23,PROCEED STRAIGHT INTO O.RELLY MERRY STREET,TURN RIGHT INTO GREAT NORTH STREET, PROCEED STRAIGHT INTO NORTH ROAD, PROCEED STRAIGHT AND JOIN PRETORIA ROAD,PROCEED STRAIGHT INTO V.R SWART DROP OFF,PROCEED STRAIGHT AND JOIN ZUURFONTEIN ROAD,PROCEED STRAIGHT INTO KEMPTON PARK STATION TAXI RANK DROP OFF AND LOAD AND RETURN BACK SAME ROUTE TO TSAKANE MAIN TAXI RANK.
- 7.1.1.6. BRAKPAN STATION TAXI RANK (Origin), DAVEYTON CENTRAL TAXI RANK (Destination) -GPEMM(GBTA)0832(1001ZV1001JU00056546)FROM BRAKPAN STATION TAXI RANK LOAD, TURN LEFT INTO STATION ROAD, TURN RIGHT INTO VOORTREKKER STREET, TURN RIGHT INTO HOSPITAL STREET, TURN RIGHT INTO MAINREEF ROAD, TURN LEFT INTO KINGSWAY STREET, TURN RIGHT INTO HERALD STREET, PROCEED STRAIGGHT AND TURN LEFT INTO ESSELEN TURN LEFT INTO DAVEYTON CIVIC TAXI RANK DROP OFF AND LOAD AND RETURN BACK SAME ROUTE TO BRAKPAN STATION TAXI RANK.
- 7.1.1.7. BRAKPAN STATION TAXI RANK (Origin), BENONI MARKET TAXI RANK (Destination) -GPEMM(GBTA)0831(1001ZV1001K200056545)FROMB RAKPAN STATION TAXI RANK LOAD, TURN LEFT INTO STATION ROAD, TURN RIGHT INTO VOORTREKKER STREET, PROCEED STRAIGHT AND TURN LEFT PRINCE GEORGE, PROCEED STRAIGHT AND JOIN MAIN REEF ROAD, PROCEED STRAIGHT INOT NEW MODDER ROAD, TURN LEFT INTO AMPTHILL AVENUE, TURN LEFT INTO KIMBLETON AVENUE, PROCEED STRAIGHT AND JOIN LIVERPOOL ROAD, TURN RIGHT INTO LUTON, INTO BENONI MARKET TAXI RANK DROP OFF AND LOAD AND RETURN BACK SAME ROUTE TO BRAKPAN STATION TAXI RANK.
- 7.1.1.8. BRAKPAN STATION TAXI RANK (Origin), Duduza (Duduza) (Destination) -GPEMM(GBTA)0830(1001ZV1000OA00056543)FROM BRAKPAN STATION TAXI RANK LOAD,TURN RIGHT INTO STATION ROAD,TURN RIGHT INTO STOFFBERG ROAD,PROCEED STRAIGHTAND TURTN LEFT INTO GOODS ROAD,TURN LEFT INTO LEMMER ROAD, TURN RIGHT ERGO ROAD, TURN RIGHT INTO 12TH ROAD, TURN LEFT INTO VLAKFONTEIN ROAD,TURN RIGHT INTO SONNERSTRAL ROAD,TURN LEFT INTO NDUDULA STREET

DROP OFF, TURN LEFT INTO NALA STREET DROP OFF, TURN RIGHT INTO LEKOPE STREET DROP OFF, PROCEED STRAIGHT INTO JACOBS STREET DROP OFF AND RETURN BACK SAME ROUTE TO BRAKPAN STATION TAXI RANK.

- 7.1.1.9. TSAKANE MAIN TAXI RANK (Origin), DAVEYTON CENTRAL TAXI RANK (Destination) -GPEMM(GBTA)0829(1001ZZ1001JU00056542)FROM TSAKANE PHOLOSONG TAXI RANK LOAD, TURN RIGHT INTO NDABA STREET, TURN RIGHT INTO 12TH ROAD, TURN LEFT INTO GELUKSDAL ROAD, TURN LETF INTO RHEUMANELLA CRESENT, PROCEED STRAIGHT INTO UITTOG AVENUE, TURN LEFTINTO GELUKSDAL ROAD, TURN RIGHT INTO HEIDELBURG ROAD, TURN RIGHT INTO MODDER ROAD, TURN LEFT INTO MAIN REEF ROAD, PROCEED STRAIGHT INTO EISELLEN STREET, PROCEED STRAIGHT INTO DAVEYTON CIVIC RANK DROP OFF AND LOAD AND RETURN BACK SAME ROUTE TO TSAKANE PHOLOSONG TAXI RANK.
- 7.1.1.1 TSAKANE MAIN TAXI RANK (Origin), DAVEYTON MAIN TAXI RANK (Destination) -GPEMM(GBTA)0828(1001ZZ1001K000056541)FROM TSAKANE MAIN TAXI RANK LOAD, TURN LEFT INTO VLAKFONTEIN ROAD, TURN RIGHT INTO 12TH ROAD, TURN RIGHT INTO KWATHEMA ROAD, TURN RIGHT INTO SPRINGS WEST ROAD, TURN LEFT INTO PRINCE GEORGE, TURN LEFT INTO PRINCE GEORGE AVENUE, PROCEED STRAIGHT INTO M545, TURN RIGHT INTO HERALD STREET, TURN LEFT INTO ESSELEN STREET, TURN LEFT INTO DAVEYTON CIVIC TAXI RANK DROP OFF AND LOAD AND RETURN BACK SAME ROUTE TO TSAKANE MAIN TAXI RANK.
- 7.1.1.1 BRAKPAN STATION TAXI RANK (Origin), BENONI STATION TAXI RANK (Destination) -GPEMM(GBTA)0827A1(1001ZV1000P100056540)FROM BRAKPAN STATION TAXI RANK LOAD, TURN LEFT INTO STATION ROAD, TURN RIGHT INTO VOORTREKKER STREET, TURN LEFT INTO PRINCE GEORGE AVENUE, PROCEED STRAIGHT AND JOIN MAIN REEF ROAD, TURN LEFT INTO AMPHILL ROAD DROP OFF, TURN LEFT INTO LIVERPOOL STREET, TURN RIGHT INTO LUTON ROAD, INTO BENONI TAXI RANK DROP OFF AND LOAD AND RETURN BACK SAME ROUTE TO BRAKPAN STATION TAXI RANK.
- 7.1.1.1 BRAKPAN STATION TAXI RANK (Origin), BENONI STATION TAXI RANK (Destination) -GPEMM(GBTA)0827(1001ZV1000P100056539)FROM BRAKPAN STATION TAXI RANK LOAD,TURN LEFT INTO STATION ROAD,TURN LEFT INTO M56,TURN RIGHT INTO R23,TURN LEFT INTO LANCASTER ROAD,TURN RIGHT INTO DAGENHAM STREET,TURN RIGHT INTO BOLTON, TURN RIGHT INTO LUTON STREET,PROCEED STRAIGHT INTO BENONI STATION TAXI RANK DROP OFF AND LOAD AND RETURN BACK SAME ROUTE TO BRAKPAN STATION TAXI RANK.
- 7.1.1.1 CARNIVAL CITY TAXI RANK (Origin), BENONI STATION TAXI RANK (Destination) -GPEMM(GBTA)0826(1001ZX1000P100056538)FROM CARNIVAL CITY TAXI RANK LOAD, TURN LEFT INTO R554, TURN LEFT INTO R23,(RANGE VIEW ROAD), TURN LEFT INTO LANCASTER STREET, TURN RIGHT INTO DAGENHAM STREET, TURN RIGHT INTO LUTON ROAD INTO BENONI STATION TAXI RANK DROP OFF AND LOAD AND RETURN BACK SAME ROUTE TO CARNIVAL CITY TAXI RANK.
- 7.1.1.1 BRAKPAN STATION TAXI RANK (Origin), SPRINGS STATION MAIN TAXI RANK (Destination) -GPEMM(GBTA)0824(1001ZV1001K900056537)FROM BRAKPAN STATION TAXI RANK LOAD TURN LEFT INTO STATION ROAD,TURN LEFT INTO STOFFBERG AVENUE,TURN RIGHT INTO PRINCE GEORGE AVENUE,TURN LEFT INTO MAIN REEF ROAD, TURN LEFT INTO 1ST STREET DROP OFF, TURN LEFT INTO SPRINGS STATION TAXI RANK DROP OFF AN DLOAD AND RETURN BACK SAME ROUTE TO BRAKPAN STATION TAXI RANK .
- 7.1.1.1 TSAKANE MAIN TAXI RANK (Origin), EDENVALE TAXI RANK (Destination) -GPEMM(GBTA)0823(1001ZZ1001NK00056536)FROM TSAKANE MAIN TAXI RANK LOAD, TURN LEFT INTO VLAKFONTEIN ROAD, TURN RIGHT INTO 12TH ROAD, TURN LEFT INTO ERGO ROAD, TURN LEFT INTO SPRINGS ROAD, TURN RIGHT INTO R23 HEIDELBERG, TURN LEFT INTO N12, OFF RAMP INTO EDENVALE, ROAD, TURN RIGHT INTO VAN HENDRICK STREET, TURN RIGHT INTO 2ND AVENUE, TURN LEFT INTO VOORTREKKER ROAD, TURN RIGHT INTO HENDRICK POTGIETER STREET, PROCEED STRAIGHT TO EDENVALE WEST ROAD, TURN RIGHT INTO EDENVALE MAIN TAXI RANK DROP OFF AND LOAD AND RETURN BACK SAME ROUTE TO TSAKANE MAIN TAXI RANK.
- 7.1.1.1 TSAKANE MAIN TAXI RANK (Origin), GERMISTON STATION MAIN TAXI RANK (Destination) -GPEMM(GBTA)0822A1(1001ZZ1001N300056535)FROM TSAKANE MAIN TAXI RANK LOAD,TURN LEFT INTO VLAKFONTEIN ROAD,TURN RIGHT INTO 12TH ROAD,TURN LEFT INTO ERGO ROAD,TURN LEFT INTO SPRINGS ROAD,TURN RIGHT INTO HEIDELBERG ROAD,TURN LEFT INTO AIRPORT ROAD, PROCEED STRAIGHT AND JOIN JUBILEE ROAD,TURN LEFT INTO LEEWPOORT ROAD DROP OFF, PROCEED STRAIGHT AND TURN LEFT INTO M46 WEST,TURN RIGHT INTO RAILWAY STREET DROP OFF,TURN RIGHT INTO PLANTATION STREET PROCEED STRAIGHT INTO GERMISTON STATION TAXI RANK AND RETURN BACK SAME ROUTE TO TSAKANE MAIN TAXI RANK.,
- 7.1.1.1 TSAKANE MAIN TAXI RANK (Origin), GERMISTON STATION MAIN TAXI RANK (Destination) -GPEMM(GBTA)0822(1001ZZ1001N300056534)FROM TSAKANE MAIN TAXOI RANK LOAD,TURN LEFT INTO VLAKFONTEIN ROAD,TURN RIGHT INTO 12TH ROAD,TURN LEFT INTO ERGO ROAD,TURN LEFT INTO N17, OFF

RAMP AND TURN RIGHT INTO OSBORN ROAD, TURN RIGHT OINTO ELSBURG ROAD, TURN RIGHT INTO DUNKIRK ROAD, TURN LEFT INTO RAILWAY STREET DROP OFF, TURN LEFT INTO PLANTATION ROAD, PROCEED STRAIGHT INTO GERMISTON STATION TAXI RANK AND RETURN BACK SAME ROUTE TO TSAKANE MAIN TAXI RANK.

- 7.1.1.1 BRAKPAN STATION TAXI RANK (Origin), JOHANNESBURG WANDERES MAIN RANK (Destination) -GPEMM(GBTA)0821(1001ZV1001M410056533)FROM BRAKPAN STATION TAXI RANK LOAD,TURN LEFT INTO STATION, TURN LEFT INTO VOORTREKKER ROAD, TURN LEFT INTO VAN DER WALT STREET, TURN RIGHT INTO HENDRICK PORGIETER,PROCEED STRAIGHT AND JOIN ATHLONE ROAD,PROCEED STRAIGHT AND TURN LEFT INTO HEIDELBURG ROAD, ON RAMP INTO N17,TURN RIGHT INTO WEMMER PAN ROAD,PROCEED STRAIGHT INTO ROSETTEN ROAD DROP OFF ALONG THE ROUTE ,PROCED STRAIGHT AND JOIN VON WEILLEIGH DROP OFF,PROCED STRAIGHT AND JOIN KLEIN STREET DROP OFF,PROCEED STRAIGHT INTO WANDERERS STREET TAXI RANK DROP OFF AND LOAD AND RETURN BACK SAME ROUTE TO BRAKPAN STATION TAXI RANK.
- 7.1.1.1 TSAKANE MAIN TAXI RANK (Origin), DUNSWART STATION TAXI RANK (Destination) -GPEMM(GBTA)0820(1001ZZ1001JS00056532)FROM TAXI TSAKANE MAIN RANK LOAD,TURN LEFT INTO VLAKFONTEIN ROAD,TURN RIGHT INTO 12TH ROAD,TURN LEFT INTO ERGO ROAD, TURN LEFT INTO N17, TURN RIGHT INTO HEIDELBURG ROAD,TURN LEFT INTO AIRPORT ROAD,TURN RIGHT INTO BARRY MARAIS ROAD DROP OFF,PROCEED STRAIGHT AND TURN RIGHT INTO COMMISSIONER STREET,TURN LEFT INTO MAIN REEF ROAD, TURN LEFT INTO DUNSWART TAXI RANK DROP OFF AND LOAD AND RETURN BACK SAME ROUTE TO TSAKANE MAIN TAXI RANK.
- 7.1.1.2 TSAKANE MAIN TAXI RANK (Origin), VOSLOORUS TRANSFER TAXI RANK (Destination) -GPEMM(GBTA)0819A1(1001ZZ1001OV00056531)FROM TSAKANE MAIN TAXI RANK LOAD, TURN LEFT INTO VLAKFONTEIN ROAD, TURN RIGHT INTO 12TH ROAD, TURN LEFT INTO ERGO ROAD, TURN LEFT INTO SPRINGS ROAD, PROCEED STRAIGHT AND JOIN R554, TURN LEFT INTO BARRY MARAIS ROAD, TURN LEFT INTO VOSLOORUS TRANSFER TAXI RANK DROP OFF AND LOAD AND RETURN BACK SAME ROUTE TO TSAKANE MAIN TAXI RANK.
- 7.1.1.2 TSAKANE MAIN TAXI RANK (Origin), VOSLOORUS TRANSFER TAXI RANK (Destination) -GPEMM(GBTA)0819(1001ZZ10010V00056530)FROM TSAKANE MAIN TAXI RANK LOAD, TURN LEFT INTO VLAKFONTEIN ROAD, TURN LEFT INTO 12TH ROAD, TURN RIGHT INTO GELUKSDAL ROAD, TURN LEFT INTO HEIDELBERG ROAD, TURN RIGHT INTO R550, TURN RIGHT INTO DIANA ROAD, TURN RIGHT INTO R103, TUR N LEFT INTO BARRY MARAIS ROAD, TURN LET INTO VOSLOORUS TRANSFER TAXI RANLK DROP OFF AND LOAD AND RETURN BACK SAME ROUTE TO TSAKANE MAIN TAXI RANK.
- 7.1.1.2 MALANDELA TAXI RANK (Origin), DUNSWART STATION TAXI RANK (Destination) -GPEMM(GBTA)0817A1(1002061001JS00056529)FROM MALANDELA TAXI RANK LOAD, TURN LEFT INTO ZULU, PROCEED STRAIGHT INTO 12TH ROAD, TURN LEFT INTO GELUKSDAL ROAD, TURN RIGHT INTO HEIDELBURG ROAD, TURN LEFT INTO ELSBURG ROAD, PROCEED STRAIGHT INTO CARNIVAL CITY DROP OFF, TURN RIGHT INTO VAN DYK ROAD, TURN LEFT INTO AIRPORT ROAD, TURN RIGHT INTO BARRY MARAIS ROAD, PROCEED STRAIGHT AND JOIN COMMISSIONER DROP OFF AND LOAD, TURN LEFT INTO MAIN REEF ROAD, TURN LEFT INTO DUNSWART TAXI RANK DROP OFF AN DLOAD AND RETURN BACK SAME ROUTE TO MALANDELA TAXI RANK.
- 7.1.1.2 MALANDELA TAXI RANK (Origin), DUNSWART STATION TAXI RANK (Destination) -GPEMM(GBTA)0817(1002061001JS00056528)FROM MALANDELA TAXI RANK LOAD, TURN LEFT INTO ZULU, PROCEED STRAIGHT INTO 12TH ROAD, TURN LEFT INTO GELUKSDAL ROAD, TURN RIGHT INTO HEIDELBURG ROAD, TURN LEFT INTO AIRPORT ROAD, TURN RIGHT INTO BARRY MARAIS ROAD, PROCEED STRAIGHT AND JOIN COMMISSIONER DROP OFF AND LOAD, TURN LEFT INTO MAIN REEF ROAD, TURN LEFT INTO DUNSWART TAXI RANK DROP OFF AN DLOAD AND RETURN BACK SAME ROUTE TO MALANDELA TAXI RANK.
- 7.1.1.2 CARNIVAL CITY TAXI RANK (Origin), JOHANNERSBURG CNR.WANDERERS STREET & NOORD STREET TEMPORARY ALLOCATED TAXI RANK (Destination) - GPEMM(GBTA)0816(1001ZX10020510056527)FROM CARNIVAL CASINO TAXI RANK LOAD,TURN LEFT INTO R554,TURN LEFT INTO R23,TURN LEFT N17, OFF RAMP,TURN LEFT INTO PRETORIA ROAD,TURN LEFT INTO M2,TURN LEFT JOE SLOVO DRIVE,TURN LEFT INTO ANDERSON STREET,TURN RIGHT INTO TROYE STREET DROP OFF,TURN LEFT INTO COMMISSIONER STREET DROP OFF, TURN RIGHT INTO VON WEILLEIGH STREET DROP OFF, KLEIN STREET DROP OFF,TURN LEFT PLEIN DROP OFF, TURN RIGHT INTO WANDERERS STREET DROP OFF AND LOAD IN CORNER WANDERERS AND NOORD STREET AND RETURN BACK SAME ROUTE TO CARNIVAL CITY CASINO TAXI RANK.
- 7.1.1.2 BRAKPAN STATION TAXI RANK (Origin), GERMISTON MAIN TAXI RANK (Destination) -GPEMM(GBTA)0815(1001ZV1001MM00056526)FROM GREATER BRAKPAN STATION TAXI RANK LOAD,TURN LEFT INTO STATION ROAD,TURN LEFT INTO VOORTREKKER, TURN LEFT INTO VAN DER WALT STREET,TURN RIGHT INTO HENDRICK POTGIETER,PROCEED STRAIGHT INTO ATHLONE SDTREET,PROCEED STRAIGHT

INTO AIRPORT ROAD DROP OFF AND LOAD, PROCEED STRAIGHT INTO JUBILEE STREET, TURN LEFT INTO LEEUWKOP ROAD, TURN ROIGHT INTO M46 WEST, TURN RIGHT INTO RAILWAY STREET, TURN RIGHT INTO GERMISTON STATION TAXI RANK DROP OFF AND LOAD AND RETURN BACK SAME ROUTE TO GREATER BRAKPAN STATION TAXI RANK.

- 7.1.1.2 TSAKANE MAIN TAXI RANK (Origin), BRAKPAN STATION TAXI RANK (Destination) -GPEMM(GBTA)0812A1(1001ZZ1001ZV00056525)FROM TSAKANE TOWNSHIP PROCEED STRAIGHT INTO BLACK ROAD,TURN LEFT INTO VLAKFONTEIN DROP OFF AND LOAD, ,TURN RIGHT INTO 12TH ROAD DROP OFF AND LOAD,TURN RIGHT INTO KWA THEMA ROAD,PROCEED STRAIGHT AND JOIN RIETVILLE ,TURNN LEFT INTO PRINCE GEORGE STREET DROP OFF AND LOAD,TURN LEFT INTO STOFFBERG STREET,TURN RIGHT INTO STATION ROAD,PROCEED STRAIGHT INTO BRAKPAN STATION TAXI RANK DROP OFF AND LOAD AND RETURN BACK SAME ROUTE TO TSAKANE TOWNSHIP..
- 7.1.1.2 TSAKANE MAIN TAXI RANK (Origin), BRAKPAN STATION TAXI RANK (Destination) -GPEMM(GBTA)0812(1001ZZ1001ZV00056524)FROM TSAKANE TOWNSHIP PROCEED STRAIGHT INTO BLACK ROAD,TURN LEFT INTO VLAKFONTEIN DROP OFF AND LOAD, ,TURN RIGHT INTO 12TH ROAD DROP OFF AND LOAD,TURN LEFT INTO ERGO ROAD DROP OFF AND LOAD ,TURN LEFT INTO LEMMER ROAD DROP OFF AND LOAD,TURN RIGHT INTO GOODS ROAD DROP OFF AND LOAD,TURN RIGHT INTO STOFBERG ROAD,TURN LEFT INTO CAVENDISH ROAD DROP OFF AND LOAD,TURN LEFT INTO VOORTREKKER DROP OFF,TURN LEFT INTOO STATION ROAD DROP OFF,PROCEED STRAIGHT INTO BRAKPAN STATION TAXI RANK DROP OFF AND LOD AND RETURN BACK SAME ROUTE TO TSAKANE TOWNSHIP.
- 7.1.1.2 TSAKANE MAIN TAXI RANK (Origin), MEYERTON TAXI RANK (MEYERTON) (Destination) -GPEMM(GBTA)0811(1001ZZ10002J10056523)FROM TSAKANE MAIN TAXI RANK TURN RIGHT INTO BLACK ROAD,TURN RIGHT INTO NDABA STREET,PROCEED STRAIGHT INTO 12TH ROAD,TURN LEFT INTO GELUKSDAL ROAD,TURN LEFT INTO HEIDELBURG ROAD,PROCEED STRAIGHT AND TURN RIGHT INTO R550,TURN LEFT INTO M6,PROCEED STRAIGHT INTO DALESIDE DROP OFF,PROCEED STRAIGHT INTO MEYERTON TAXI RANK DROP OFF AND LOAD AND RETURN BACK SAME ROUTE TO TSAKANE MAIN TAXI RANK.
- 7.1.1.2 BRAKPAN STATION TAXI RANK (Origin), PRETORIA PUTLA TAXI RANK (Destination) -GPEMM(GBTA)0810A1(1001ZV10020410056522)FROM BRAKPAN STATION TAXI RANK LOAD,TURN LEFT STATION ROAD,PROCEED STRAIGHT INTO MAIN REEF ROAD,TURN RIGHT INTO SNAKE ROAD,TURN LEFT INTO PRETORIA ROAD,TURN RIGHT INTO GREAT NORTH ROAD,PROCEED STRAIGHT AND TURN RIGHT INTO BRAND WOOD PARK,TURN RIGHT INTO R23,PROCEED STRAIGHT AND TURN RIGHT INTO PRETORIA ROAD,DROP OFF AT OAKMOOR EAST TAXI RANK,PROCEED STRAIGHT AND TURN RIGHT INTO OLIFANTSFONTEIN ROAD,ON RAMP INTO R21,PROCEED STRAIGHT AND JOIN VAN DER WALT STREET, TURN RIGHT INTO BOOM STREET,TURN LEFT INTO H.F. VERWOERD ROAD,TURN RIGHT INTO PUTLA TAXI RANK DROP OFF AND LOAD AND RETURN BACK SAME ROUTE TO BRAKPAN STATION TAXI RANK.
- 7.1.1.3 BRAKPAN STATION TAXI RANK (Origin), PRETORIA PUTLA TAXI RANK (Destination) -GPEMM(GBTA)0810(1001ZV10020410056521)FROM BRAKPAN STATION TAXI RANK LOAD, TURN LEFT STATION ROAD, PROCEED STRAIGHT INTO MAIN REEF ROAD, TURN RIGHT INTO SNAKE ROAD, TURN LEFT INTO PRETORIA ROAD, TURN RIGHT INTO GREAT NORTH ROAD, PROCEED STRAIGHT AND TURN RIGHT INTO BRAND WOOD PARK, TURN RIGHT INTO R21, PROCEED STRAIGHT AND JOIN VAN DER WALT STREET, TURN RIGHT INTO BOOM STREET, TURN LEFT INTO H.F. VERWOERD ROAD, TURN RIGHT INTO PUTLA TAXI RANK DROP OFF AND LOAD AND RETURN BACK SAME ROUTE TO BRAKPAN STATION TAXI RANK
- 7.1.1.3 BRAKPAN STATION TAXI RANK (Origin), BOSMAN STATION MAIN TAXI RANK (Destination) -GPEMM(GBTA)0809(1001ZV1001RS10056520)FROM BRAKPAN STATION TAXI RANK LOAD, TURN LEFT INTO STATION ROAD, PROCEED STRAIGHT INTO MAIN REEF ROAD, TURN RIGHT INTO SNAKE ROAD, TURN LEFT INTO PRETORIA ROAD, TURN RIGHT INTO GREAT NORTH ROAD ,PROCEED STRAIGHT AND TURN RIGHT INTO BRAND WOOD PARK, TURN RIGHT INTO R21, PROCEED STRAIGHT AND JOIN VAN DER WALT STREET, TURN LEFT INTO RAILWAY STREET, TURN RIGHT INTO BOSMAN STREET, PROCEED STRAIGHT INTO PRETORIA STATION BOSMAN TAXI RANK DROP OFF AND LOAD AND RETURN BACK SAME ROUTE TO BRAKPAN STATION TAXI RANK.
- 7.1.1.3 TSAKANE MAIN TAXI RANK (Origin), HEIDELBERG TAXI RANK\* (Destination) -GPEMM(GBTA)0808(1001ZZ1001WM10056519)FROM TSAKANE TAXI RANK LOAD,PROCEED STRAIGHT AND JOIN GELUKSDAL ROAD,TURN LEFT INTO R23,TURN LEFT INTO LOUW STREET,TURN RIGHT INTO JACOBS STREET,TURN LEFT INTO VOORTREKKER STREET,PROCEED STRAIGHT INTO HEIDELBERG TAXI RANK DROP OFF AND LOAD AND RETURN BACK SAME ROUTE TO TSAKANE TAXI RANK.
- 7.1.1.3 GELUKSDAL BLUE TAXI RANK (Origin), DUNSWART STATION TAXI RANK (Destination) -GPEMM(GBTA)0806(1001ZW1001JS00056518)FROM GELUKSDAL BLUE TAXI RANK TAXI LOAD,PROCEED STRAIGHT INTO UITTOG AVENUE,TURN LEFT INTO GELUKSDAL ROAD,TURN RIGHT INTO HEILDELBURG ROAD PROCEED STRAIGHT AND TURN LEFT INTO AIRPORT ROAD DROP OFF AND LOAD,TURN RIGHT INTO 135

VAN DYK ROAD, PROCEED STRAIGHT INTO BARRY MARAIS DRIVE, TURN RIGHT COMMISSIONER STREET DROP OFF, TURN LEFT INTO MAIN REEF ROAD TURN LEFT INTO DUNSWART STATION TAXI RANK DROP OFF AND LOAD AND RETURN BACK SAME ROUTE TO GELUKSDAL BLUE TAXI RANK .

- 7.1.1.3 GELUKSDAL BLUE TAXI RANK (Origin), CARNIVAL CITY TAXI RANK (Destination) -GPEMM(GBTA)0805(1001ZW1001ZX00056517)FROM GELUKSDAL BLUE TAXI RANK TAXI LOAD,PROCEED STRAIGHT INTO UITTOG AVENUE,TURN LEFT INTO GELUKSDAL ROAD,PROCEED STRAIGHT AND TURN RIGHT INTO HEIDELBURG ROAD,TURN LEFT INTO AIRPORT ROAD DROP OFF,PROCEED STRAIGHT AND TURN LEFT INTO ELSBURG ROAD,TURN RIGHT INTO CARNIVAL CITY TAXI RANK DROP OFF AND LOAD AND RETURN BACK SAME ROUTE TO GELUKSDAL BLUE TAXI RANK.
- 7.1.1.3 GELUKSDAL BLUE TAXI RANK (Origin), BRAKPAN STATION TAXI RANK (Destination) -GPEMM(GBTA)0804A2(1001ZW1001ZV00056516)FROM GELUKSDAL BLUE TAXI RANK TAXI LOAD, PROCEED STRAIGHT INTO UITTOG AVENUE, TURN RIGHT INTO RUTH FIRST STREET,TURN RIGHT INTI KENNETH WILLIAMS DRIVE,TUTRN LEFT INTO RHEUMANELLA DRIVE,TURN LEFT INTO GELUKSDAL ROAD,TURN RIGHT INTO HEIDELBERG ROAD,TURN RIGHT INTO KOOT STREET DROP OFF AND LOAD,PROCEED STRAIGHT AND JOIN DENNER ROAD,DROP OFF AND LOAD,PROCED STRAIGHT AND JOIN GOODS ROAD, TURN RIGHT INTO STOFFBERG AVENUE DROP OFF AND LOAD ALONG THE ROUTE,PROCEED STRAIGHT AND TURN LEFT INTO CAVENDISH AVENUE ROP OFF AND LOAD,TURN LEFT INTO VOORTREKKER STREET DROP OFF AND LOAD,PROCEED STRAIGHT AND TURN LEFT INTO STATION ROAD DROP OFF AND LOAD,PROCEED STRAIGHT INTO BRAKPAN STATION TAXI RANK DROP OFF AND LOAD AND RETURN BACK SAME ROUTE TO GELUKSDAL BLUE TAXI RANK.
- 7.1.1.3 GELUKSDAL BLUE TAXI RANK (Origin), BRAKPAN STATION TAXI RANK (Destination) -GPEMM(GBTA)0804A1(1001ZW1001ZV00056515)FROM GELUKSDAL BLUE TAXI RANK TAXI LOAD, PROCEED STRAIGHT INTO UITTOG AVENUE, TURN RIGHT INTO RHEUMANELLA DRIVE, TURN LEFT INTO GELUKSDAL ROAD, TURN RIGHT INTO HEIDELBERG ROAD, TURN RIGHT INTO KOOT STREET DROP OFF AND LOAD,PROCEED STRAIGHT AND JOIN DENNER ROAD,DROP OFF AND LOAD,PROCED STRAIGHT AND JOIN GOODS ROAD, TURN RIGHT INTO STOFFBERG AVENUE DROP OFF AND LOAD ALONG THE ROUTE ,PROCEED STRAIGHT AND TURN LEFT INTO CAVENDISH AVENUE ROP OFF AND LOAD ,TURN LEFT INTO VOORTREKKER STREET DROP OFF AND LOAD,PROCEED STRAIGHT AND TURN LEFT INTO STATION ROAD DROP OFF AND LOAD,PROCEED STRAIGHT INTO BRAKPAN STATION TAXI RANK DROP OFF AND LOAD AND RETURN BACK SAME ROUTE TO GELUKSDAL BLUE TAXI RANK.

В

7.1.1.3 GELUKSDAL BLUE TAXI RANK (Origin), BRAKPAN STATION TAXI RANK (Destination) -GPEMM(GBTA)0804(1001ZW1001ZV00056514)FROM GELUKSDAL BLUE TAXI RANK LOAD, PROCEED STRAIGHT INTO UITTOG AVENUE, TURN RIGHT GELUKSDAL ROAD, TURN LEFT INTO 12TH ROAD DROP OFF AND LOAD ALONG THE ROUTE, TURN LEFT INTO ERGO ROAD DROP OFF AND LOAD ALONG THE ROUTE, PROCEED STRAIGHT AND JOIN LEMMER ROAD DROP OFF AND LOAD ALONG THE ROUTE, TURN RIGHT INTO GOODS ROAD DROP OFF AND LOAD ALONG THE ROUTE , TURN RIGHT INTO STOFFBERG AVENUE DROP OFF AND LOAD ALONG THE ROUTE , PROCEED STRAIGHT AND TURN LEFT INTO CAVENDISH AVENUE ROP OFF AND LOAD ALONG THE ROUTE , STREET DROP OFF AND LOAD, PROCEED STRAIGHT AND TURN LEFT INTO STATION ROAD DROP OFF AND LOAD, PROCEED STRAIGHT INTO BRAKPAN STATION TAXI RANK DROP OFF AND LOAD AND RETURN BACK SAME ROUTE TO GELUKSDAL BLUE TAXI RANK.

1) AOGPGP0125419 2) D M MNTAMBO 6209275669084 7	<ol> <li>1246 PADI, WATTVILLE, BENONI, 1516 Benoni Taxi Association</li> </ol>
4) not available New OL	5) 1 x 15 (Seating)
6)	Gazette Number: EKU - New App 31 (10 Sep 2018)
7.1.) Proposed List of Routes	
7.1.1.) Minibus taxi-type service	
7.1.1.1. BARCELONA TAXI RANK (Origin), DUNSWART STATION TAXI RANK (Destination) - GPEMMBTA0111(1000P81000J100050971)FROM BARCELONA TAXI RANK LOAD, PROCEED STRAIGHT INTO	

GPEMMBTA0111(1000P81000J1000509/1)FROM BARCELONA TAXI RANK LOAD, PROCEED STRAIGHT INTO ETWATWA WEST TAXI RANK LOAD,PROCEED STRAIGHT INTO KOPIE MOTEBANG AVENUE,TURN RIGHT INTO HOLLFONTEIN ROAD,TURN RIGHT INTO N12,OFF RAMP INTO ATLAS ROAD, TURN RIGHT INTO COMMISIONER STREET,PROCEED STRAIGHT INTO DUNSWARD STATION TAXI RANK DROP OFF AND LOAD AND RETURN BACK SAME ROUTE TO BARCELONA TAXI RANK.

7.1.1.2. DAVEYTON MAIN TAXI RANK (Origin), DUNSWART STATION TAXI RANK (Destination) -GPEMMBTA0112(1000XP1000P800050972)FROM DAVEYTON MAIN TAXI RANK LOAD,PROCEED STRAIGHT INTO

EISELEN STREET, PROCEED STRAIGHT AND JOIN HEALD STREET, PROCEED STRAIGHT INTO DAVEYTON ROAD, TURN RIGHT INTO NEW MODDER ROAD, PROCEED STRAIGHT AND JOIN AMPHILL AVENUE, PROCEED STRAIGHT AND JOIN MAIN REEF ROAD, TURN LEFT INTO COMMISSIONER STREET, TURN RIGHT INTO DUNSWART TAXI RANK DROP OFF AND LOAD AND RETURN BACK SAME ROUTE TO DAVEYTON MAIN TAXI RANK.

- 7.1.1.3. ETWATWA EAST LASVEGAS TAXI RANK (Origin), BENONI TRAFFIC CIRCLE CORNER OF LIVERPOOL, BIRNMINGHAM & READING STREET (Destination) - GPEMMBTA0116(1000P81000XP00050977)FROM ETWATWA EAST LASVEGAS TAXI RANK LOAD,INTO EISELEN STREET,PROCEED STRAIGHT AND TURN RIGHT INTO MADIKIZELA STREET,TURN RIGHT INTO HOLLFONTEIN PROCEED STRAIGHT AND JOIN N12, OFF RAMP INTO SNAKE ROAD TURN RIGHT INTO NEW MODDER ROAD,PROCEED STRAIGHT AND JOIN AMPHILL ROAD DROP OFF AND LOAD, TURN LEFT INTO TOM JONES STREET DROP OFF AND LOAD,TURN RIGHT INTO HAPUR AVENUE DROP OFF AND LOAD, TURN LEFT INTO LIVERPOOL ROAD,TURN RIGHT INTO LURTON ROAD DROP OFF AND LOAD,TURN LEFT INTO BIRMINGHAM ROAD DROP OFF AND LOAD,PROCEED STRAIGHT INTO TRAFFIC CIRCLE AT BIRMINGHAM,LIVERPOOL AND READING DROP OFF AND LOAD AND RETURN BACK SAME ROUTE TO ETWATWA EAST LASVEGAS TAXI RANK.
- 7.1.1.4. DAVEYTON MAIN TAXI RANK (Origin), OAKMORE STATION TAXI RANK (Destination) -GPEMMBTA0118(1000J21000J300050980)FROM DAVEYTON MAIN TAXI RANK LOAD, TURN RIGHT INTO EISELEN STREET, PROCEED STRAIGHT INTO HEALD STREET, TURN RIGHT INTO KINGSWAY ROAD, TURN RIGHT INTO R51, TURN LEFT INTO SPRINGS ROAD, PROCEED STRAIGHT AND TURN RIGHT INTO PRETORIA ROAD, TURN LEFT INTO PUTFONTEIN ROAD, TURN RIGHT INTO R23, TURN RIGHT INTO OLD PRETORIA ROAD, TURN LEFT INTO OAKMOOR STATION TAXI RANK DROP OFF AND LOAD AND RETURN BACK SAME ROUTE TO DAVEYTON MAIN TAXI RANK.
- 7.1.1.5. BENONI MARKET TAXI RANK (Origin), MAMKELI STREET TEMPORARY ALLOCATED TAXI RANK (WATTVILLE) (Destination) - GPEMMBTA0115(1000XP1000P100050973)FROM BENONI MARKET TAXI RANK LOAD, TURN RIGHT INTO LURTON ROAD, TURN LEFT INTO BIRMINGHAM ROAD, TURN RIGHT INTO READING ROAD, PROCEED STRAIGHT AND JOIN MABUYA STREET DROP OFF AND LOAD, TURN LEFT INTO DUBE STREET DROP OFF AND LOAD, PROCEED STRAIGHT AND TURN RIGHT INTO XABA STREET DROP OFF AND LOAD, PROCEED STRAIGHT INTO MAMKELI STREET DROP OFF AND LOAD AND RETURN BACK SAME ROUTE TO BENONI MARKET TAXI RANK.
- 7.1.1.6. BENONI STATION TAXI RANK (Origin), DAVEYTON MAIN TAXI RANK (Destination) -GPEMMBTA0113(1000XP1001FJ10050974)FROM BENONI STATION TAXI RANK LOAD, TURN LEFT INTO LIVERPOOL ROAD, TURN RIGHT INTO HARPER AVENUE, TURN RIGHT INTO VOORTREKKER STREET, TURN LEFT INTO SNAKE ROAD, TURN RIGHT INTO MAIN REEF ROAD, TURN LEFT INTO DAVEYTON ROAD, PROCEED STRAIGHT AND JOIN HEALD STREET, PROCEED STRAIGHT INTO PHASWANE STREET DROP OFF AND LOAD, PROCEED STRAIGHT INTO NGOMANE STREET DROP OFF AND LOAD, PROCEED STRAIGHT INTO DUNGENI STREET DROP OFF AND LOAD, PROCEED STRAIGHT INTO SEHOKO STREET DROP OFF AND LOAD, PROCEED STRAIGHT INTO MOCKE STREET DROP OFF AND LOAD, PROCEED STRAIGHT INTO RAMZA STREET DROP OFF AND LOAD, PROCEED STRAIGHT INTO SEHOKO STREET DROP OFF AND LOAD, PROCEED STRAIGHT INTO MOCKE STREET DROP OFF AND LOAD, PROCEED STRAIGHT INTO RAMZA STREET DROP OFF AND LOAD, PROCEED STRAIGHT INTO INTO GUMEDE STREET DROP OFF AND LOAD, PROCEED STRAIGHT INTO TURTON STREET DROP OFF AND LOAD, PROCEED STRAIGHT INTO MOLOKO STREET DROP OFF AND LOAD, PROCEED STRAIGHT INTO GUMEDE STREET DROP OFF AND LOAD, PROCEED STRAIGHT INTO TURTON STREET DROP OFF AND LOAD, PROCEED STRAIGHT INTO MOLOKO STREET DROP OFF AND LOAD, PROCEED STRAIGHT INTO EISELEN STREET DROP OFF AND LOAD, TURN LEFT INTO SEYISO STREET, TURN RIGHT INTO MOLOKO STREET JROP OFF AND LOAD, TURN LEFT INTO SEYISO STREET, TURN RIGHT INTO MOLOKO STREET, TURN RIGHT INTO INAMA STREET, TURN LEFT INTO EISELEN STREET, PROCEED STRAIGHT INTO DAVEYTON MAIN TAXI RANK DROP OFF AND LOAD AND RETURN BACK SAME ROUTE TO BENONI STATION TAXI RANK.
- 7.1.1.7. BENONI STATION TAXI RANK (Origin), PRETORIA BOSMAN STATION TAXI RANK (Destination) -GPEMMBTA0114(1000P71000L810050975)FROM BENONI STATION TAXI RANK LOAD,PROCEED STRAIGHT INTO LURTON ROAD, TURN LEFT INTO LIVERPOOL STREET,TURN RIGHT INTO HARPUR AVENUE,TURN LEFT INTO BUNYAN STREET,PROCEED STRAIGHT AND JOIN GREAT NORTH ROAD,TURN RIGHT INTO HIGH ROAD,PROCEED STRAIGHT AND JOIN R25 (OLIFANTS ROAD) TURN RIGHT INTO FREEWAY R21,PROCEED STRAIGHT INTO MANDELA DRIVE ,TURN LEFT INTO BOSMAN STREET, PROCEED STRAIGHT INTO BOSMAN STATION TAXI RANK DROP OFF AND LOAD AND RETURN BACK SAME ROUTE TO BENONI TAXI RANK.
- 7.1.1.8. DAVEYTON MAIN TAXI RANK (Origin), NORTHMEAD TAXI RANK (Destination) -GPEMMBTA0131(1205LB1000P500050976)FROM DAVEYTON TAXI RANK LOAD, PROCEED STRAIGHT INTO TURTON STREET, PROCEED STRAIGHT INTO LURRIE ROAD, TURN LEFT INTO KERK STREET, TURN LEFT INTO R51, TURN RIGHT INTO PUTFONTEIN ROAD, TURN RIGHT INTO N12, OFF RAMP INTO SNAKE ROAD, TURN RIGHT INTO PRETORIA ROAD, TURN LEFT INTO ELEVENTH STREET, TURN RIGHT INTO O'LERRYMEIL STREET, PROCEED STRAIGHT INTO STOCKROSS STREET, PROCEED STRAIGHT AND JOIN HANNEKOM STREET, PROCEED STRAIGHT INTO WEBB STREET DROP OFF AND LOAD, TURN RIGHT INTO GREAT NBORTH ROAD DROP OFF AND LOAD, TURN LEFT INTO HOSPITAL ROAD DROP OFF AND LOAD, TURN LEFT INTO NORTHMEAD TAXI RANK DROP OFF AND LOAD AND RETURN BACK SAME ROUTE TO DAVEYTON TAXI RANK.
- 7.1.1.9. DAVEYTON CENTRAL TAXI RANK (Origin), ATLASVILLE TAXI RANK (Destination) -

GPEMMBTA0134(1000P81000P700050995)FROM DAVEYTON CENTRAL TAXI RANK LOAD, PROCEED STRAIGHT INTO TURTON STREET, PROCEED STRAIGHT AND JOIN LURRIE ROAD, TURN LEFT INTO KERK STREET, TURN LEFT INTO R51 PAUL KRUGER ROAD, DROP OFF AND LOAD, TURN RIGHT INTO BEDFONTEIN ROAD DROP OFF AND LOAD, TURN RIGHT INTO N12, OFF RAMP AND TURN RIGHT INTO ATLAS ROAD DROP OFF AND LOAD ALONG THE ROUTE, TURN RIGHT INTO FINCH ROAD, TURN LEFT INTO ATLAS TAXI RANK DROP OFF AND LOAD AND RETURN BACK SAME ROUTE TO DAVEYTON CENTRAL TAXI RANK.

- 7.1.1.1 LAKESIDE TAXI RANK (Lake Side Mall) (Origin), SEYISO & EISELEN STREET TEMPORARY ALLOCATED TAXI RANK (DAVEYTON) (Destination) - GPEMMBTA0103(1384361A2UYM00050996)FROM TEMPORARY ALLOCATED TAXI RANK NEXT TO LAKESIDE MALL IN BENONI LOAD, TURN LEFT INTO VOORTREKKER STREET, TURN LEFT INTO KEMPSTON STREET, TURN RIGHT INTO WILLSTEAD STREET, TURN LEFT INTO PRINCESS STREET, PROCEED STRAIGHT AND JOIN NEW MODDER ROAD, TURN LEFT INTO DAVEYTON ROAD, PROCEED STRAIGHT INTO HEALD STREET DROP OFF AND LOAD, PROCEED STRAIGHT INTO MATHEWSON STREET DROP OFF AND LOAD, PROCEED STRAIGHT INTO PHASWANA STREET DROP OFF AND LOAD, PROCEED STREET INTO NGOMANE STREET DROP OFF AND LOAD, PROCEED STRAIGHT INTO MPISANE STREET DROP OFF AND LOAD, PROCEED STRAIGHT INTO TRAFFIC CIRCLE DROP OFF AND LOAD, PROCEED STRAIGHT INTO EISELEN STREEET DROP OFF AND LOAD, PROCEED STRAIGHT INTO DAVEYTON MALL TAXI RANK DROP OFF AND LOAD, PROCEED STRAIGHT INTO EISELEN AND DUNGENI STREET DROP OFF AND LOAD, PROCEED STRAIGHT INTO WESLEY, PROCEED STRAIGHT INTO GUMEDE STREET, PROCEED STRAIGHT INTO THITHA THEATRE DROP OFF AND LOAD PROCEED STRAIGHT INTO TUTON STREET DROP OFF AND LOAD PROCEED STRAIGHT INTO CATHOLIC CHURCH DROP OFF AND LOAD, PROCEED STRAIGHT INTO GUMBI STREET DROP OFF AND LOAD PROCEEED STRAIGHT INTO KWA KHUMALO SHOP DROP OFF AND LOAD PROCEED STRAIGHT INTO POLONY PASSAGE DROP OFF AND LOAD , PROCEED STRAIGHT INTO NKABINDE STREET DROP OFF AND LOAD, PROCEED STRAIGHT INTO BHEKUZULU AND EISELEN STREET DROP OFF AND LOAD, PROCEED STRAIGHT INTO INAMA STREET DROP OFF AND LOAD, PROCEED STRAIGHT INTO SEYISO AND EISELEN TEMPORARY ALLOCATED TAXI RANK DROP- OFF AND LOAD AND RETURN BACK SAME ROUTE TO LAKESIDE TAXI RANK.
- 7.1.1.1 LAS VEGAS TAXI RANK (ETWATWA) (Origin), SPRINGS STATION MAIN TAXI RANK (Destination) -GPEMMBTA0132(1000BX1000P500050993)FROM LASVEGAS TAXI RANK (ETWATWA) LOAD, TURN LEFT INTO EISELEN STREET, TURN RIGHT INTO R555, PROCEED STRAIGHT INTO PANSY STREET, PROCEED STRAIGHT INTO MAIN WELGEDACHT DROP OFF AND LOAD, TURN LEFT INTO R29 SPRINGS ROAD DROP OFF AND LOAD, TURN RIGHT INTO SECOND STREET DROP OFF AND LOAD, PROCEED STRAIGHT INTO SPRINGS STATION TAXI RANK DROP OFF AND LOAD AND RETURN BACK SAME ROUTE TO LASVEGAS TAXI RANK(ETWATWA).
- 7.1.1.1 BARCELONA TAXI RANK (Origin), RYNFIELD TEMPORARY ALLOCATED TAXI RANK (Destination) -GPEMMBTA0133(1000PD1203E900050994)FROM BARCELONA TAXI RANK LOAD, PROCEED STRAIGHT INTO MORGAN MTEBATEBA ROAD, PROCEED STRAIGHT INTO DURANT ROAD, PROCEED STRAIGHT INTO SPRINGS ROAD DROP OFF AND LOAD, TURN LEFT INTO PRETORIA ROAD DROP OFF AND LOAD, PROCEED STRAIGHT INTO HASSIE PARK IN RYNFIELD DROP OFF AND LOAD AND RETURN BACK SAME ROUTE TO BARCELONA TAXI RANK.
- 7.1.1.1 BENONI STATION TAXI RANK (Origin), BARCELONA TAXI RANK (Destination) -GPEMMBTA0119(1000P11000PD00050981)FROM BENONI STATION TAXI RANK LOAD, TURN LEFT INTO LURTON ROAD, TURN LEFT INTO LIVERPOOL ROAD, TURN RIGHT INTO HAPUR AVENUE, TURN LEFT INTO BUNYAN STREET, TURN RIGHT INTO N12, OFF-RAMP AND TURN LEFT INTO PUTFONTEIN ROAD DROP OFF AND LOAD, TURN LEFT INTO R51 DROP OFF AND LOAD, PROCEED STRAIGHT INTO DURANT ROAD DROP OFF AND LOAD, PROCEED STRAIGHT INTO MORGAN TEBATABA ROAD DROP OFF AND LOAD, PROCEED STRAIGHT INTO BARCELONA TAXI RANK DROP OFF AND LOAD AND RETURN BACK SAME ROUTE TO BENONI STATION TAXI RANK,
- 7.1.1.1 LAKESIDE TAXI RANK (Lake Side Mall) (Origin), DUNGENI (Daveyton) (Destination) -GPEMMBTA0102(1000P21383T900050992)FROM LAKESIDE MALL TAXI RANK LOAD, TURN LEFT INTO VOORTREKKER STREET, TURN LEFT INTO KEMPSTON STREET, TURN RIGHT INTO WILLSTEAD STREET, TURN LEFT INTO PRINCESS STREET, PROCEED STRAIGHT AND JOIN NEW MODDE ROAD, TURN LEFT INTO DAVEYTON ROAD, PROCEED STRAIGHT INTO HEALD STREET DROP OFF AND LOAD , PROCEED STRAIGHT INTO MATHEWSON STREET DROP OFF AND LOAD, PROCEED STRAIGHT INTO BRITS STREET DROP OFF AND LOAD, U-TURN AT MATHEWSON STREET, TURN LEFT INTO SEHOKO STREET DROP OFF AND LOAD, PROCEED STRAIGHT INTO THONGA STREET DROP OFF AND LOAD, TURN LEFT INTO DUNGENI STREET DROP OFF AND LOAD, U-TURN AT DUNGENI STREET, INTO EISELEN STREET DROP OFF AND LOAD AND RETURN BACK SAME ROUTE TO LAKESIDE TAXI RANK.
- 7.1.1.1 LAKESIDE TAXI RANK (Lake Side Mall) (Origin), SEYISO & EISELEN STREET TEMPORARY ALLOCATED TAXI RANK (DAVEYTON) (Destination) - GPEMMBTA0103A4(1000P21000P800051271)FROM TEMPORARY ALLOCATED TAXI RANK NEXT TO LAKESIDE MALL LOAD, TURN LEFT INTO VOORTREKKER STREET, TURN LEFT INTO KEMPSTON STREET, TURN RIGHT INTO WILLSTEAD STREET, TURN LEFT INTO PRINCESS STREET, PROCEED STRAIGHT AND JOIN NEW MODDE ROAD, TURN LEFT INTO DAVEYTON ROAD, PROCEED STRAIGHT INTO HEALD STREET DROP OFF AND LOAD, PROCEED STRAIGHT AND JOIN EISELEN STREET, TURN LEFT INTO 138

MOCKE STREET DROP OFF AND LOAD, PROCEED STRAIGHT AND TURN LEFT INTO EISELEN STREET, PROCEED STRAIGHT INTO SEYISO AND EISELEN TEMPORARY ALLOCATED TAXI RANK DROP OFF AND LOAD, AND RETURN BACK SAME ROUTE TO LAKESIDE TAXI RANK.

- 7.1.1.1 LAKESIDE TAXI RANK (Lake Side Mall) (Origin), SEYISO & EISELEN STREET TEMPORARY ALLOCATED TAXI RANK (DAVEYTON) (Destination) - GPEMMBTA0103A5(1000P21000P800051272)FROM TEMPORARY ALLOCATED TAXI RANK NEXT TO LAKESIDE MALL IN BENONI LOAD,TURN RIGHT INTO VOORTREKKER STREET,PROCEED STRAIGHT AND JOIN 7TH STREET,TURN RIGHT INTO 5TH STREET,TURN LEFT INTO 2ND STREET DROP OFF AND LOAD,TURN RIGHT INTO ELEVENTH STREET DROP OFF AND LOAD,TURN LEFT INTO PRETORIA ROAD DROP OFF AND LOAD,TURN RIGHT INTO SPRINGS ROAD R51 DROP OFF AND LOAD,TURN RIGHT INTO CONCOURT STREET/SENTRAST STREET DROP OFF AND LOAD,TURN LEFT INTO TOTIUS STREET DROP OFF AND LOAD,TURN RIGHT AND JOIN SPRINGS ROAD DROP OFFAND LOAD,TURN RIGHT INTO KINGSWAY ROAD DROP OFF AND LOAD,TURN LEFT INTO HEALD STREET, DROP OFF AND LOAD AND PROCEED STRAIGHT INTO VARIOUS ALTERNATIVES,DROP OFF AND LOAD AND RETURN BACK TO LAKESIDE TAXI RANK.
- 7.1.1.1 LAKESIDE TAXI RANK (Lake Side Mall) (Origin), SEYISO & EISELEN STREET TEMPORARY ALLOCATED TAXI RANK (DAVEYTON) (Destination) - GPEMMBTA0103A2(1000P21000P800051268)FROM TEMPORARY ALLOCATED TAXI RANK NEXT TO LAKESIDE MALL IN BENONI LOAD, TURN LEFT INTO VOORTREKKER STREET, TURN LEFT INTO KEMPSTON STREET, TURN RIGHT INTO WILLSTEAD STREET, TURN LEFT INTO PRINCESS STREET, PROCEED STRAIGHT AND JOIN NEW MODDER ROAD, TURN LEFT INTO DAVEYTON ROAD, PROCEED STRAIGHT INTO HEALD STREET DROP OFF AND LOAD, PROCEED STRAIGHT INTO MATHEWSON STREET DROP OFF AND LOAD, TURN LEFT INTO PHASWANA STREET DROP OFF AND LOAD, PROCEED STRAIGHT AND TURN RIGHT INTO SEHOKO STREET DROP OFF AND LOAD, PROCEED STRAIGHT INTO THONGA STREET, DROP OFF AND LOAD, PROCEED STRAIGHT INTO RHAMZA STREET DROP OFF AND LOAD, PROCEED STRAIGHT AND TURN RIGHT INTO GUMEDE STREET DROP- OFF AND LOAD, TURN LEFT INTO MOCKE STREET DROP OFF AND LOAD, PROCEED STRAIGHT INTO RHAMZA STREET DROP OFF AND LOAD, PROCEED STRAIGHT AND TURN RIGHT INTO GUMEDE STREET DROP- OFF AND LOAD, TURN LEFT INTO MOCKE STREET DROP OFF AND LOAD, TURN LEFT INTO EISELEN STREET DROP-OFF AND LOAD, PROCEED STRAIGHT INTO EISELEN STREET TEMPORARY ALLOCATED TAXI RANK DROP OFF AND LOAD AND RETURN BACK SAME ROUTE TO LAKESIDE MALL TAXI RANK(BENONI).
- 7.1.1.1 LAKESIDE TAXI RANK (Lake Side Mall) (Origin), SEYISO & EISELEN STREET TEMPORARY ALLOCATED TAXI RANK (DAVEYTON) (Destination) - GPEMMBTA0103A3(1000P21000P800051269)FROM TEMPORARY ALLOCATED TAXI RANK NEXT TO LAKESIDE MALL IN BENONI LOAD,TURN LEFT INTO VOORTREKKER STREET,TURN LEFT INTO KEMPSTON STREET,TURN RIGHT INTO WILLSTEAD STREET,TURN LEFT INTO PRINCESS STREET,PROCEED STRAIGHT AND JOIN NEW MODDER ROAD,TURN LEFT INTO DAVEYTON ROAD,PROCEED STRAIGHT INTO HEALD STREET DROP OFF AND LOAD,TURN LEFT INTO NGOMANI STREET DROP OFF AND LOAD,TUN RIGHT INTO SIGALO STREET DROP OFF AND LOAD,TURN RIGHT INTI GIJA STREET DROP-OFF AND LOAD,PROCEED STRAIGHT INTO HLAKWANE STREET DROP OFF AND LOAD,PROCEED STRAIGHT INTO EISELEN DROP OFF AND LOAD,PROCEED STRAIGHT INTO SEYISO AND EISELEN STREET TEMPORARY ALLCATED TAXI NC UTON STREET DROP-OFF AND LOAD,PROCEED STRAIGHT INTO EISELEN DROP OFF AND LOAD,PROCEED STRAIGHT INTO SEYISO AND EISELEN STREET TEMPORARY ALLCATED TAXI RANK (DROP OFF AND LOAD AND RETURN BACK SAME ROUTE TO LAKESIDE MALL TAXI RANK(BENONI).
- 7.1.1.1 DAVEYTON MAIN TAXI RANK (Origin), APEX-INDUSTRIES TAXI RANK (Destination) -GPEMMBTA0130(1000J11000P500051009)FROM DAVEYTON TAXI RANK LOAD, TURN RIGHT INTO EISELEN STREET, PROCEED STRAIGHT INTO HEALD STREET, PROCEED STRAIGHT INTO DAVEYTON ROAD, TURN LEFT INTO MAIN REEF ROAD, TURN RIGHT INTO APEX ROAD DROP OFF AND LOAD, TURN LEFT INTO DE TROIT ROAD, TURN RIGHT INTO APEX STREET, IN APEX INDUSTRIES DROP OFF AND LOAD AND RETURN BACK SAME ROUTE TO DAVEYTON TAXI RANK.
- 7.1.1.2 LAKESIDE TAXI RANK (Lake Side Mall) (Origin), SEYISO & EISELEN STREET TEMPORARY ALLOCATED TAXI RANK (DAVEYTON) (Destination) - GPEMMBTA0103A1(1000P21000P800051265)FROM TEMPORARY ALLOCATED TAXI RANK NEXT TO LAKESIDE MALL IN BENONI LOAD,TURN LEFT INTO VOORTREKKER STREET,TURN LEFT INTO KEMPSTON STREET,TURN RIGHT INTO WILLSTEAD STREET,TURN LEFT INTO PRINCESS STREET,PROCEED STRAIGHT AND JOIN NEW MODDER ROAD,TURN LEFT INTO DAVEYTON ROAD,PROCEED STRAIGHT INTO HEALD STREET DROP OFF AND LOAD ,PROCEED STRAIGHT INTO MATHEWSON STREET DROP OFF AND LOAD,PROCEED STRAIGHT INTO BRITS STREET DROP OFF AND LOAD,U-TURN AT MATHEWSON STREET,TURN LEFT INTO SEHOKO STREET DROP OFF AND LOAD,PROCEED STRAIGHT INTO THONGA STREET DROP OFF AND LOAD, TURN LEFT INTO DUNGENI STREET DROP OFF AND LOAD,U-TURN AT DUNGENI STREET, INTO EISELEN STREET TEMPORARY ALLOCATED TAXI RANK DROP OFF AND LOAD,U-TURN AT DUNGENI STREET, INTO EISELEN STREET TEMPORARY ALLOCATED TAXI RANK DROP OFF AND LOAD AND RETURN BACK SAME ROUTE TO LAKESIDE TAXI RANK.
- 7.1.1.2 BENONI STATION TAXI RANK (Origin), KEMPTON PARK STATION TAXI RANK (Destination) -GPEMMBTA0128(1000J41000P800051006)FROM BENONI STATION TAXI RANK LOAD,TURN LEFT INTO LURTON ROAD,TURN LEFT INTO LIVERPOOL ROAD,TURN RIGHT INTO HAPUR AVENUE,TURN LEFT INTO BUNYAN STREET ,PROCEED STRAIGHT INTO GREAT NORTH ROAD, POMONA M32,TURN LEFT INTO ALBERTROSS ROAD,TURN RIGHT INTO LANGHOVEN STREET,TURN LEFT INTO CENTRAL AVENUE, TURN LEFT INTO PRETORIA ROAD,TURN RIGHT INTO KEPMTON PARK STATION TAXI RANK DROP OFF AND LOAD AND RETURN BACK SAME ROUTE TO BENONI STATION TAXI RANK.
- 7.1.1.2 BENONI STATION TAXI RANK (Origin), OAKMORE STATION TAXI RANK (Destination) -GPEMMBTA0129(1000P81000OS00051007)FROM BENONI STATION TAXI RANK LOAD, TURN LEFT INTO LURTON

ROAD, TURN LEFT INTO LIVERPOOL ROAD, TURN RIGHT INTO HARPUR AVENUE, TURN LEFT INTO BUNYAN STREET, PROCEED STRAIGHT INTO GREAT NORTH ROAD, TURN RIGHT INTO HIGH ROAD, PROCEED STRAIGHT INTO R23, TURN RIGHT INTO WORTHS STREET, TURN LEFT INTO OAKMORE STATION TAXI RANK DROP OFF AND LOAD AND RETURN BACK SAME R0UTE TO BENONI STATION TAXI RANK.

- 7.1.1.2 LAS VEGAS TAXI RANK (ETWATWA) (Origin), ATLASVILLE TAXI RANK (Destination) -GPEMMBTA0126(1000PE1205LI00051004)FROM LASVEGAS TAXI RANK(ETWATWA) LOAD,TURN LEFT INTO EISELEN STREET,TURN RIGHT INTO MADIKIZELA STREET,TURN RIGHT INTO HOLLFONTEIN ROAD,TURN RIGHT INTO N12,OFF RAMP AND TURN RIGHT INTO ATLAS ROAD DROP OFF AND LOAD,TURN RIGHT INTO FINCH ROAD,TURN LEFT INTO FINCH ROAD DROP OFF AND LOAD AND RETURN BACK SAME ROUTE TO ETWATWA TAXI RANK (ETWATWA).
- 7.1.1.2 BENONI STATION TAXI RANK (Origin), BARCELONA TAXI RANK (Destination) -GPEMMBTA0127(1000P81000PM10051005)FROM BENONI STATION TAXI RANK LOAD, TURN LEFT INTO LURTON ROAD, TURN LEFT INTO LIVERPOOL ROAD, TURN RIGHT INTO HAPUR AVENUE, TURN LEFT INTO BUNYAN STREET, TURN RIGHT INTO N12, OFF-RAMP AND TURN LEFT INTO PUTFONTEIN ROAD DROP OFF AND LOAD, TURN LEFT INTO R51 DROP OFF AND LOAD, PROCEED STRAIGHT INTO DURANT ROAD DROP OFF AND LOAD, PROCEED STRAIGHT INTO MORGAN TEBATABA ROAD DROP OFF AND LOAD, PROCEED STRAIGHT INTO BARCELONA TAXI RANK DROP OFF AND LOAD AND RETURN BACK SAME ROUTE TO BENONI STATION TAXI RANK,
- 7.1.1.2 BENONI STATION TAXI RANK (Origin), OAKMOOR A (OAKMOOR STATION) (Destination) -GPEMMBTA0121(1000P11000J000050997)FROM BENONI STATION TAXI RANK LOAD,TURN LEFT INTO LURTON ROAD,TURN LEFT INTO LIVERPOOL ROAD, TURN RIGHT INTO HARPUR AVENUE,TURN LEFT INTO BUNYAN STREET, PROCEED STRAIGHT INTO GREAT NORTH ROAD,TURN RIGHT INTO HIGH ROAD,PROCEED STRAIGHT INTO R23,TURN RIGHT INTO WORTHS STREET,TURN LEFT INTO OAKMORE STATION TAXI RANK DROP OFF AND LOAD AND RETURN BACK SAME ROUTE TO BENONI STATION TAXI RANK.
- 7.1.1.2 DUNSWART STATION TAXI RANK (Origin), ATLAS TAXI RANK (Destination) -GPEMMBTA0123(1000P81000J400050998)FROM DUNSWART STATION TAXI RANK LOAD, TURN LEFT INTO COMMISIONER STREET, TURN RIGHT INTO MAIN REEF ROAD, TURN LEFT INTO EDWARD STREET DROP OFF AND LOAD, TURN RIGHT INTO SUNNYSIDE STREET DROP OFF AND LOAD, TURN RIGHT INTO LAKEFIELD ROAD DROP OFF AND LOAD, PROCEED STRAIGHT INTO MAIN REEF ROAD DROP OFF AND LOAD , TURN LEFT INTO FUELED STREET DROP OFF AND LOAD, PROCEED STRAIGHT INTO MAIN REEF ROAD DROP OFF AND LOAD , TURN LEFT INTO FUELED STREET DROP OFF AND LOAD, PROCEED STRAIGHT INTO MERCURY STREET DROP OFF AND LOAD, PROCEED STRAIGHT INTO ATLAS TAXI RANK DROP OFF AND LOAD AND RETURN BACK SAME ROUTE TO DUNSWART STATION TAXI RANK.
- 7.1.1.2 LAS VEGAS TAXI RANK (ETWATWA) (Origin), SPRINGS STATION MAIN TAXI RANK (Destination) -GPEMMBTA0124(1000PE1000OS00051000)FROM LASVEGAS TAXI RANK (ETHWATHWA) LOAD,TURN LEFT INTO EISELEN STREET,TURN RIGHT INTO R555, PROCEED STRAIGHT INTO PANSY STREET,PROCEED STRAIGHT INTO MAIN WELGEDACHT DROP OFF AND LOAD,TURN LEFT INTO R29 SPRINGS ROAD DROP OFF AND LOAD,TURN RIGHT INTO SECOND STREET DROP OFF AND LOAD,PROCEED STRAIGHT INTO SPRINGS STATION TAXI RANK DROP OFF AND LOAD AND RETURN BACK SAME ROUTE TO LASVEGAS TAXI RANK(ETHWATHWA).
- 7.1.1.2 DAVEYTON CENTRAL TAXI RANK (Origin), ATLASVILLE TAXI RANK (Destination) -GPEMMBTA0125(1000P81205LI00051002)FROM DAVEYTON CENTRAL TAXI RANK LOAD, PROCEED STRAIGHT INTO TURTON STREET, PROCEED STRAIGHT AND JOIN LURRIE ROAD, TURN LEFT INTO KERK STREET, TURN LEFT INTO R51 PAUL KRUGER ROAD, DROP OFF AND LOAD, TURN RIGHT INTO BEDFONTEIN ROAD DROP OFF AND LOAD, TURN RIGHT INTO N12, OFF RAMP AND TURN RIGHT INTO ATLAS ROAD DROP OFF AND LOAD ALONG THE ROUTE, TURN RIGHT INTO FINCH ROAD, TURN LEFT INTO ATLAS TAXI RANK DROP OFF AND LOAD AND RETURN BACK SAME ROUTE TO DAVEYTON CENTRAL TAXI RANK.
- 7.1.1.2 SEYISO & EISELEN STREET TEMPORARY ALLOCATED TAXI RANK (DAVEYTON) (Origin), BENONI TRAFFIC CIRCLE CORNER OF LIVERPOOL, BIRNMINGHAM & READING STREET (Destination) GPEMMBTA0104(1000P81000XP00051273)FROM SEYISO & EISELEN TEMPORARY ALLOCATED TAXI RANK LOAD, TURN RIGHT INTO MOCKE STREET, TURN RIGHT5 INTO EISELEN STREET, PROCEED STRAIGHT INTO HEALD STREET, PROCEED STRAIGHT INTO DAVEYTON ROAD, TURN RIGHT INTO NEW MODDER ROAD, TURN RIGHT INTO AMPHILL AVENUE DROP OFF AND LOAD ALONG THE ROUTE, PROCEED STRAIGHT INTO KIMBOLTON ROAD DROP OFF ANHD LOAD ALONG THE ROUTE, PROCEED STRAIGHT INTO LUTON ROAD DROP OFF AND LOAD ALONG THE ROUTE, PROCEED STRAIGHT INTO LIVERPOOL ROAD, TURN RIGHT INTO LUTON ROAD DROP OFF AND LOAD ALONG THE ROUTE, PROCEED STRAIGHT AND TURN LEFT INTO BIRMINGHAM ROAD DROP OFF AND LOAD ALONG THE ROUTE, PROCEED STRAIGHT AND TURN LEFT INTO BIRMINGHAM ROAD DROP OFF AND LOAD ALONG THE ROUTE OR STRAIGHT INTO TRAFRIC CIRCLE CORNER OF LIVERPOOL, BIRMINGHSAM AND READING STREET DROP OFF AND LOAD AND RETRUN BACK SAME ROUTE TO SEYISO & EISELEN TEMPORARY ALLOCATED TAXI RANK. ORIGIN & DESTINATION VISA VERSA???????
- 7.1.1.3 BARCELONA TAXI RANK & ETWATWA WEST TAXI RANK (Origin), HOSPITAL ROAD TAXI RANK (FARAMEYER) (Destination) - GPEMMBTA0105A1(1000PD1000KP00051275)FROM BARCELONA TAXI RANK LOAD,PROCEED 140

This gazette is also available free online at www.gpwonline.co.za

STRAIGHT INTO ETWATWA WEST TAXI RANK LOAD.PROCEED STRAIGHT INTO KOPIE MOTEBANG AVENUE, TURN RIGHT INTO HOLLFONTEIN ROAD, TURN RIGHT INTO N12, OFF RAMP INTO TOM JONES, TURN RIGHT INTO GREAT NORTH ROAD, TURN LEFT INTO MAIN STREET, TURN RIGHT INTO BAYLEY STREET, PROCEED STRAIGHT INTO SOUTHY STREET, PROCEED STRAIGHT INTO KEI ROAD, TURN LEFT INTO HOSPITAL ROAD TAXI RANK DROP OFF AND LOAD AND RETURN BACK SAME ROUTE TO THWATHWA EAST LASVEGAS TAXI RANK.

- 7.1.1.3 ETWATWA EAST LASVEGAS TAXI RANK (Origin), HOSPITAL ROAD TAXI RANK (FARAMEYER) (Destination) -GPEMMBTA0105(1001JI1000KP00051274)FROM ETWATWA EAST LASVEGAS TAXI RANK LOAD PROCEED STRAIGHT EISELEN STREET, TURN RIGHT INTO MADIKIZELA STREET, PROCEED STRAIGHT AND TURN RIGHT INTO HOLLFONTEIN ROAD, TURN RIGHT INTO N12, OFF RAMP INTO TOM JONES, TURN RIGHT INTO GREAT NORTH ROAD, TURN LEFT INTO MAIN STREET, TURN RIGHT INTO BAYLEY STREET, PROCEED STRAIGHT INTO SOUTH STREET, PROCEED STRAIGHT INTO KEI ROAD, TURN LEFT INTO HOSPITAL ROAD TAXI RANK DROP OFF AND LOAD AND RETURN BACK SAME ROUTE TO THWATHWA EAST LASVEGAS TAXI RANK.
- 7.1.1.3 ETWATWA WEST TAXI RANK (Origin), HOSPITAL ROAD TAXI RANK (NORTHMEAD) (Destination) -GPEMMBTA0106A1(1001JI1000KP00051277)FROM BARCELONA TAXI RANK LOAD, PROCEED STRAIGHT INTO ETWATWA WEST TAXI RANK LOAD, PROCEED STRAIGHT INTO KOPIE MOTEBANG AVENUE, TURN RIGHT INTO HOLLFONTEIN ROAD, TURN RIGHT INTO N12, OFF RAMP INTO SNAKE ROAD, TURN RIGHT INTO PRETORIA ROAD, TURN LEFT INTO 11TH STREET, TURN RIGHT INTO O'LLERYMEIL STREET DROP- OFF AND LOAD, PROCEED STRAIGHT INTO STOCKROS STREET, DROP OFF AND LOAD, PROCEED STRAIGHT INTO HANNEKOM STREET DROP OFF AND LOAD ALONG THE ROUTE PROCEED STRAIGHT INTO OAKS STREET DROP OFF AND LOAD ALONG THE ROUTE, PROCEED STRAIGHT INTO GREAT NORTH ROAD DROP OFF ALONG THE ROUTE, PROCEED STRAIGHT INTO HOSPITAL ROAD DROP OFF, PROCEED STRAIGHT INTO WEBB STREET DROP OFF, PROCEED STRAIGHT INTO HOSPITAL ROAD TAXI RANK DROP OFF AND LOAD AND RETURN BACK SAME ROUTE TO ETWATWA WEST TAXI RANK.
- 7.1.1.3 ETWATWA EAST LASVEGAS TAXI RANK (Origin), HOSPITAL ROAD TAXI RANK (NORTHMEAD) (Destination) -GPEMMBTA0106(1001JI1000KP00051276)FROM ETWATWA EAST LASVEGAS TAXI RANK LOAD, PROCEED STRAIGHT INTO EISELEN STREET, TURN RIGHT INTO MADIKIZELA STREET, TURN RIGHT INTO HOLLFONTEIN ROAD TURN RIGHT INTO N12,OFF RAMP INTO SNAKE ROAD, TURN RIGHT INTO PRETORIA ROAD, TURN LEFT INTO 11TH STREET, TURN RIGHT INTO O'LLERYMEIL STREET DROP- OFF AND LOAD, PROCEED STRAIGHT INTO STOCKROS STREET, DROP OFF AND LOAD, PROCEED STRAIGHT INTO HANNEKOM STREET DROP OFF AND LOAD ALONG THE ROUTE PROCEED STRAIGHT INTO OAKS STREET DROP OFF AND LOAD ALONG THE ROUTE.PROCEED STRAIGHT INTO GREAT NORTH ROAD DROP OFF ALONG THE ROUTE,PROCEED STRAIGHT INTO HOSPITAL ROAD DROP OFF, PROCEED STRAIGHT INTO WEBB STREET DROP OFF, PROCEED STRAIGHT INTO HOSPITAL ROAD TAXI RANK DROP OFF AND LOAD AND RETURN BACK SAME ROUTE TO ETWATWA EAST LASVEGAS TAXI RANK.
- 7.1.1.3 ETWATWA WEST TAXI RANK (Origin), DUNSWART STATION TAXI RANK (Destination) -GPEMMBTA0107A1(1001JI1000J300051279)FROM BARCELONA TAXI RANK LOAD, PROCEED STRAIGHT INTO TWATWA WEST TAXI RANK LOAD, PROCEED STRAIGHT INTO KOPIE MOTEBANG AVENUE, TURN RIGHT INTO HOLLFONTEIN ROAD, TURN RIGHT INTO N12.0FF RAMP INTO ATLAS ROAD, TURN RIGHT INTO COMMISIONER. STREET, PROCEED STRAIGHT INTO DUNSWARD STATION TAXI RANK DROP OFF AND LOAD AND RETURN BACK SAME ROUTE TO TWATWA WEST TAXI RANK.
- 7.1.1.3 ETWATWA EAST LASVEGAS TAXI RANK (Origin), DUNSWART STATION TAXI RANK (Destination) -GPEMMBTA0107(1001JI1000J200051278)FROM ETWATWA EAST LASVEGAS TAXI RANK LOAD, PROCEED STRAIGHT INTO EISELEN STREET TURN RIGHT INTO MADIKIZELA STREET. PROCEED STRAIGHT AND TURN RIGHT INTO HOLLFONTEIN ROAD, TURN RIGHT INTO N12, OFF RAMP INTO ATLAS ROAD, TURN RIGHT INTO COMMISIONER STREET, PROCEED STRAIGHT INTO DUNSWARD STATION TAXI RANK DROP OFF AND LOAD AND RETURN BACK SAME ROUTE TO THWATHWA EAST LASVEGAS TAXI RANK.
- 7.1.1.3 LAKESIDE TAXI RANK (Lake Side Mall) (Origin), NORTHMEAD TAXI RANK (Destination) -GPEMMBTA0109(1000P21000J400051281) FROM BENONI LAKESIDE TAXI RANK LOAD, PROCEED STRAIGHT INTO KEMPSTON STREET TURN RIGHT INTO VOORTREKKER STREET. PROCEED STRAIGHT AND JOIN SEVENTH STREET, TURN RIGHT INTO WEBB STREET, PROCEED STRAIGHT AND JOIN HANNEKOM STREET, TURN LEFT INTO OAK STREET, PROCEED STRAIGHT AND JOIN BENONI ROAD, TURN RIGHT INTO QUEENSBERRY STREET DROP OFF AND LOAD, TURN LEFT AND TURN RIGHT INTO HIGH ROAD , PROCEED STRAIGHT INTO GREAT NORTH ROAD DROP OFF AND LOAD, TURN RIGHT INTO BAILEY STREET DROP OFF AND LOAD, PROCEED STRAIGHT INTO STOCKROSS STREET, PROCEED STRAIGHT INTO SOUTHY STREET DROP OFF AND LOAD, PROCEED STRAIGHT INTO MAIN ROAD, PROCEED STRAIGHT INTO NORTHMEAD TAXI RANK DROP OFF AND LOAD AND RETURN BACK SAME ROUTE BACK TO BENONI LAKESIDE TAXI RANK.
- 7.1.1.3 DAVEYTON CENTRAL TAXI RANK (Origin), FARAMEYER HOSPITAL ROAD TAXI RANK (Destination) -GPEMMBTA0108(1000P81000KP00051280)FROM DAVEYTON CENTRAL TAXI RANK LOAD, PROCEED STRAIGHT INTO TURTON STREET PROCEED STRAIGHT AND JOIN LURRIE ROAD TURN LEFT INTO KERK STREET, PROCEED STRAIGHT INTO KINGSWAY ROAD, TURN RIGHT INTO PUTFONTEIN, PROCEED STRAIGHT INTO N12 TURN LEFT INTO TOM JONES STREET TURN RIGHT INTO GREAT NORTH ROAD TURN LEFT INTO

MAIN ROAD, TURN RIGHT INTO BAILEY ROAD, PROCEED STRAIGHT AND JOIN MERCURY STREET, TURN RIGHT INTO SOUTHY STREET, PROCEED STRAIGHT INTO KEI STREET, PROCEED STRAIGHT INTO HOSPITAL ROAD TURN LEFT INTO HOSPITAL TAXI RANK DROP OFF AND LOAD AND RETURN BACK SAME ROUTE TO DAVEYTON CENTRAL TAXI RANK.

- 7.1.1.3 ETWATWA WEST TAXI RANK (Origin), BENONI TRAFFIC CIRCLE CORNER OF LIVERPOOL, BIRNMINGHAM & READING STREET (Destination) GPEMMBTA0116A1(1001JI1000XP00051288)FROM BARCELONA TAXI RANK LOAD,PROCEED STRAIGHT INTO ETWATWA WEST TAXI RANK LOAD,PROCEED STRAIGHT INTO KOPIE MOTEBANG AVENUE,TURN RIGHT INTO HOLLFONTEIN ROAD,TURN RIGHT INTO N12,OFF RAMP INTO TOM JONES,TURN RIGHT INTO HARPUR STREET DROP OFF AND LOAD,TURN LEFT INTO LIVERPOOL STREET DROP OFF AND LOAD ,TURN LEFT INTO BIRMINGHAM ROAD DROP OFF AND LOAD,PROCEED STRAIGHT INTO BIRMINGHAM ROAD DROP OFF AND LOAD,PROCEED STRAIGHT INTO AND RETURN BACK SAME ROUTE TO ETWATWA WEST TAXI RANK.
- 7.1.1.3 LAKESIDE TAXI RANK (Lake Side Mall) (Origin), FOURWAY STOP BP GARAGE TEMPORARY ALLOCATED TAXI RANK (BAPSFONTEIN) (Destination) - GPEMMBTA0110(1000P21000P800051282)FROM BENONI LAKESIDE TAXI RANK LOAD, TURN RIGHT INTO VOORTREKKER STREET, PROCEED AND JOIN SEVENTH STREET, TURN RIGHT INTO FIFTH STREET, TURN LEFT INTO PRETORIA ROAD, PROCEED STRAIGHT INTO BAPSFONTEIN FOURWAY STOP BP GARAGE TEMPORARY ALLOCATED TAXI RANK DROP OFF AND LOAD AND RETURN BACK SAME ROUTE TO BENONI LAKESIDE TAXI RANK.
- 7.1.1.4 LAS VEGAS TAXI RANK (ETWATWA) (Origin), ATLAS TAXI RANK (Destination) -GPEMMBTA0135(1000PE1205LI00051298)FROM LASVEGAS TAXI RANK(ETWATWA) LOAD, TURN LEFT INTO EISELEN STREET, TURN RIGHT INTO MADIKIZELA STREET, TURN RIGHT INTO HOLLFONTEIN ROAD, TURN RIGHT INTO N12, OFF RAMP AND TURN RIGHT INTO ATLAS ROAD DROP OFF AND LOAD, TURN RIGHT INTO FINCH ROAD, TURN LEFT INTO FINCH ROADAT ATLAS TAXI RANK DROP OFF AND LOAD AND RETURN BACK SAME ROUTE TO LASVEGAS TAXI RANK(ETWATWA).
- 7.1.1.4 ETWATWA WEST TAXI RANK (Origin), BENONI TRAFFIC CIRCLE CORNER OF LIVERPOOL, BIRNMINGHAM & READING STREET (Destination) GPEMMBTA0116A2(1001JI1000XP00051289)FROM BARCELONA TAXI RANK LOAD,PROCEED STRAIGHT INTO ETWATWA WEST TAXI RANK LOAD,PROCEED STRAIGHT INTO KOPIE MOTEBANG AVENUE,TURN RIGHT INTO HOLLFONTEIN ROAD,TURN RIGHT INTO N12,OFF RAMP INTO SNAKE ROAD,TURN RIGHT INTO NEW MODDER ROAD,PROCEED STRAIGHT AND JOIN AMPHILL ROAD DROP OFF AND LOAD, TURN LEFT INTO KIMBOLTON ROAD DROP OFF AND LOAD,PROCEED STRAIGHT AND JOIN LIVERPOOL ROAD,TURN RIGHT INTO LURTON ROAD DROP OFF AND LOAD,TURN LEFT INTO BIRMINGHAM ROAD DROP OFF AND LOAD,PROCEED STRAIGHT INTO BIRMINGHAM ROAD DROP OFF AND LOAD,PROCEED STRAIGHT INTO TRAFFIC CIRCLE AT BIRMINGHAM,LIVERPOOL AND READING STREET DROP OFF AND LOAD AND RETURN BACK SAME ROUTE TO ETWATWA WEST TAXI RANK.
- 7.1.1.4 NORTHMEAD MALL TAXI RANK (Origin), DAVEYTON MAIN TAXI RANK (Destination) -GPEMMBTA0139(1000J41000P800051300)FROM NORTHMEAD MALL TAXI RANK LOAD, PROCEED STRAIGHT INTO SECOND STREET, TURN LEFT INTO FIFTH STREET, TURN RIGHT INTO SNAKE ROAD, TURN LEFT INTO N12, OFF-RAMP AND TURN LEFT INTO R51 PAUL KRUGER ROAD, TURN RIGHT INTO KINGSWAY ROAD, TURN LEFT INTO HEALD ROAD DROP OFF AND LOAD, TURN LEFT INTO PASWANE STREET DROP OFF AND LOAD, TURN LEFT INTO NGOMANE STREET DROP OFF AND LOAD TURN RIGHT INTO SEHOKO STREET DROP OFF AND LOAD, PROCEED STRAIGHT INTO SIGALO STREET DROP OFF AND LOAD ALONG THE ROUTE, PROCEED STRAIGHT INTO TONGA STREET DROP 0FF ALONG THE ROUTE , PROCEED STRAIGHT INTO RAMZA STREET DROP OFF AND LOAD ALONG THE ROUTE PROCEED STRAIGHT INTO DUNGENI STREET DROP OFF AND LOAD ALONG THE ROUTE, TURN RIGHT INTO GUMEDE STREETDROP OFF AND LOAD ALONG THE ROUTE, PROCEED STRAIGHT INTO TURTON STREET DROP OFF AND LOAD, PROCEED STRAIGHT INTO MOCKE STREET DROP OFF AND LOAD ALONG THE ROUTE, PROCEED STRAIGHT INTO EISELEN STREET DROP OFF AND LOAD, TURN RIGHT INTO SEVISO STREET DROP OFF AND LOAD, TURN RIGHT INTO MOLOKO STREET DROP OFF AND LOAD, TURN RIGHT INTO INAMA STREET DROP OFF AND LOAD, TURN LEFT INTO EISELEN STREET DROP OFF AND LOAD ALONG THE ROUTE, PROCEED STRAIGHT INTO DAVEYTON MAIN TAXI RANK DROP OFF AND LOAD AND RETURN BACK SAME ROUTE TO NORTHMEAD MALL TAXI RANK.
- 7.1.1.4 DAVEYTON MAIN TAXI RANK (Origin), MAMELODI DENNEBOOM TAXI RANK (Destination) -GPEMMBTA0136(1000P81000PM10051299)FROM DAVEYTON MAIN TAXI RANK LOAD,TURN LEFT INTO EISELEN STREET,TURN LEFT INTO TURTON STREET PROCEED STRAIGHT AND JOIN LURRIE ROAD,TURN RIGHT INTO KERK STREET,TURN LEFT INTO GELDENHUIS ROAD,TURN RIGHT INTO R25 BAPSFONTEIN ROAD,TURN LEFT INTO WAPADRAND LYNWOOD ROAD,PROCEED STRAIGHT INTO SIMON VERMOOD ROAD,TURN RIGHT INTO WATLOO ROAD TURN RIGHT INTO TSAMAYA ROAD,TURN RIGHT INTO MAMELODI DENNEBOOM TAXI RANK DROP 0FF AND LOAD AND RETURN BACK SAME TO DAVEYTON MAIN TAXI RANK.
- 7.1.1.4 DUNSWART STATION TAXI RANK (Origin), KINGSWAY TAXI RANK (Destination) -GPEMMBTA0151(1000J31000P500051302)FROM DUNSWART STATION TAXI RANK LOAD, TURN LEFT INTO LINCOLN STREET, TURN RIGHT INTO BENLEY STREET, TURN LEFT INTO READING ROAD, TURN LEFT INTO LANCASTER STREET, TURN LEFT INTO R23, TURN RIGHT INTO MAIN REEF ROAD, TURN LEFT INTO R29, TURN LEFT INTO R51, DROP OFF AND LOAD, TURN LEFT INTO KINGSWAY TAXI RANK DROP OFF LOAD AND RETURN 142

This gazette is also available free online at www.gpwonline.co.za

BACK SAME ROUTE TO DUNSWART STATION TAXI RANK.

- 7.1.1.4 DAVEYTON MAIN TAXI RANK (Origin), SPRINGS STATION MAIN TAXI RANK (Destination) -GPEMMBTA0142(1000P81000OS00051301)FROM DAVEYTON STATION TAXI RANK LOAD,TURN RIGHT INTO EISELEN STREET, PROCEED STRAIGHT INTO HEALD ROAD,TURN RIGHT INTO KINGSWAY ROAD,TURN LEFT INTO R51 PAUL KRUGER ROAD,TURN LEFT INTO FOURTH AVENUE DROP OFF AND LOAD,TURN RIGHT INTO FIRST AVENUE DROP OFF AND LOAD,TURN LEFT INTO FIRST STREET DROP OFF AND LOAD,PROCEED STRAIGHT INTO SPRINGS STATION TAXI RANK DROP OFF AND LOAD AND RETURN BACK SAME ROUTE TO DAVEYTON MAIN TAXI RANK.
- 7.1.1.4 MAHAMBA TAXI RANK (Origin), KINGSWAY TAXI RANK (Destination) -GPEMMBTA0154(1000BX1000P500051304)FROM APEX INDUSTRIAL TEMPORARY ALLOCATED TAXI RANK LOAD, PROCEED STRAIGHT INTO APEX STREET, TURN RIGHT INTO DE TROIT ROAD, PROCEED STRAIGHT INTO APEX ROAD, TURN LEFT INTO MAIN REEF ROAD, TURN RIGHT INTO R29, TURN LEFT INTO R51 DROP OFF AND LOAD, TURN LEFT INTO KINGSWAY TAXI RANK DROP OFF AND LOAD AND RETURN BACK SAME ROUTE TO APEX INDUSTRIAL TEMPORARY ALLOCATED TAXI RANK.,
- 7.1.1.4 ACTONVILLE CIRCLE TAXI RANK (Origin), KINGSWAY TAXI RANK (Destination) -GPEMMBTA0153(1000BW1000P500051303)FROM ACTONVILLE CIRCLE TAXI RANK LOAD, PROCEED STRAIGHT INTO READING ROAD, TURN LEFT INTO LANCASTER ROAD, TURN LEFT INTO R23, TURN RTGHT INTO MAIN REEF ROAD, TURN LOEFT INTO R29, TURN LEFT INTO R51, DROP OFF AND LOAD, TURN LEFT INTO KINGSWAY TAXI RANK DROP OFF AND LOAD AND RETURN BACK SAME ROUTE TO ACTONVILLE CIRCLE TAXI RANK.
- 7.1.1.4 DAVEYTON MAIN TAXI RANK (Origin), PRETORIA LONG DISTANCE TAX RANK (Destination) -GPEMMBTA0156(1000P81001FJ10051306)FROM DAVEYTON TAXI RANK LOAD,PROCEED STRAIGHT INTO EISELEN STREET,TURN LEFT INTO TURTON STREET,PROCEED STRAIGHT INTO LURRIE ROAD,TURN RIGHT INTO KERK STREET,TURN LEFT INTO GELDENHUIS STREET R32,PROCEED STRAIGHT INTO BIRCH ROAD,PROCEED STRAIGHT AND JOIN ELMA ROAD,PROCEED STRAIGHT AND JOIN THIRD STREET,TURN RIGHT INTO R23,TURN RIGHT INTO R21,PROCEED STRAIGHT INTO MANDELA DRIVE,TURN LEFT INTO BOSMAN STREET,PROCEED STRAIGHT INTO PRETORIA LONG DISTANCE TAXI RANK DROP OFF AND LOAD,AND RETURN BACK SAME ROUTE TO DAVEYTON TAXI RANK.
- 7.1.1.4 BARCELONA TAXI RANK (Origin), RYNFIELD TEMPORARY ALLOCATED TAXI RANK (Destination) -GPEMMBTA0155(1000PD1203E900051305)FROM BARCELONA TAXI RANK LOAD,PROCEED STRAIGHT INTO MORGAN MTEBATEBA ROAD,PROCEED STRAIGHT INTO DURANT ROAD, PROCEED STRAIGHT INTO SPRINGS ROAD DROP OFF AND LOAD,TURN LEFT INTO PRETORIA ROAD DROP OFF AND LOAD,PROCEED STRAIGHT INTO HASSIE PARK IN RYNFIELD DROP OFF AND LOAD AND RETURN BACK SAME ROUTE TO BARCELONA TAXI RANK.
- 7.1.1.5 DAVEYTON CENTRAL TAXI RANK (Origin), ETWATWA EAST LASVEGAS TAXI RANK (Destination) -GPEMMBTA0158(1000P61001JI00051307)FROM DAVEYTON MAIN TAXI RANK LOAD, TURN LEFT INTO EISELEN STREET,TURN RIGHT INTO EISELEN STREET,TURN LEFT INTO KOPPIE MOTIBANG STREET DROP OFF AND LOAD,PROCEED STRAIGHT INTO LONDON CITY STREET DROP OFF AND LOAD,TURN LEFT INTO NGUNGUNYANE STREET DROP OFF AND LOD,TURN RIGHT ITO EMPILWENI STREET DROP OFF AND LOAD,PROCEED STRAIGHT INTO STATION STREET DROP OFF AND LOAD,TURN LEFT INTO EISELEN STREET DROP OFF AND LOAD,TURN LEFT INTO CHRIS HANI DRIVE DROP OFF AND LOAD, TURN RIGHT INTO MADIKIZELA ROAD DROP OFF AND LOAD,TURN RIGHT INTO GUINEA FOUL STREET DROP OFF AND LOAD,PROCEED STRAIGHT INTO MAIN STREET DROP OFF AND LOAD,TURN LEFT INTO EISELEN STREET DROP OFF AND LOAD TURN RIGHT INTO MAIN STREET DROP OFF AND LOAD,TURN LEFT INTO EISELEN STREET DROP OFF AND LOAD TURN RIGHT INTO ETWATWA EAST (LASVEGAS) TAXI RANK DROP OFF AND LOAD AND RETURN BACK SAME ROUTE TO DAVEYTON MAIN TAXI RANK.
- 7.1.1.5 Benoni Taxi Rank (Origin), Leporogong(Lebowakgomo) (Lepelle-Nkumpi Rural) (Destination) -GPEMM(BTALD)0138B(1000XP520ALB10198777)FROM BENONI STATION TAXI RANK LOAD,ITURN LEFT INTO LUTON ROAD,TURN LEFT INTO LIVERPOOL ROAD, TURN RIGHT INTO HAPUR AVENUE,TURN LEFT INTO BUNYAN STREET,PROCEED STRAIGHT AND JOIN GREAT NORTH, TURN RIGHT INTO HIGH ROAD,TURN RIGHT INTO R21,OFF-RAMP AND TURN RIGHT INTO N1, OFF-RAMP AND TURN RIGHT INTO SETTLERS, PROCEED STRAIGHT AND PASS ROADTAN, ZEBEDIELA, GROOTHOEK, TURN RIGHT TO LEBOWA-KGOMO, HABAKUK CHIKOANE TAXI RANK DROP OFF AND LOAD AND RETURN BACK SAME ROUTE TO BENONI STATION TAXI RANK.
- 7.1.1.5 BENONI STATION TAXI RANK (Origin), Kwamhlanga (Kwamahlanga) (Destination) -GPEMM(BTALD)0101(1000P18201D610198778)FROM BENONI STATION TAXI RANK LOAD,PROCEED STRAIGHT INTO LUTON ROAD,TURN LEFT INTO LIVERPOOL ROAD,TURN RIGHT INTO HARPUR AVENUE,TURN RIGHT INTO VOORTREKKER STREET,TURN LEFT INTO RANGEVIEW ROAD,PROCEED STRAIGHT AND JOIN SNAKE ROAD,PROCEED STRAIGHT AND JOIN PRETORIA ROAD,PROCEED STRAIGHT AND JOIN R25,BAPSFONTEIN ROAD,TURN LEFT INTO R568,PROCEED STRAIGHT INTO EKANGALA DROP OFF ALONG THE ROUTE,PROCEED STRAIGHT INTO KWAMHLANGA DROP OFF ALONG THE ROUTE, PROCEED STRAIGHT AND TURN RIGHT INTO

KWA MHLANGA TAXI RANK DROP OFF AND LOAD AND RETURN BACK SAME ROUTE TO BENONI STATION TAXI RANK.

7.1.1.5 BENONI STATION TAXI RANK (Origin), Polokwane Indian Centre Taxi rank (Destination) -GPEMM(BTA-LD)0137(1000P150023G10198710)BENONI STATION TAXI RANK TO POLOKWANE TAXI RANK FROM BENONI STATION TAXI RANK LOAD,TURN RIGHT INTO LUTON ROAD,TURN LEFT INTO LIVERPOOL STREET,TURN RIGHT INTO HARPUR STREET,TURN LEFT INTO BUNYAN STREET,PROCEED STRAIGHT AND JOIN GREAT NORTH,TURN RIGHT INTO HIGH ROAD,PROCEED STRAIGHT AND JOIN R23,TURN RIGHT INTO R21,OFF RAMP INTO NI NORTH,TURN LEFT INTO R101,PROCEED STRAIGHT AND PASS NABOOMSPRUIT,POTGIETERRUS,PROCEED STRAIGHT WITH R101, PROCEED STRAIGHT INTO POLOKWANE TOWNLANDS,TURN RIGHT INTO POLOKWANE TAXI RANK DROP OFF AND LOAD AND RETURN BACK SAME ROUTE TO BENONI STATION TAXI RANK.

- 7.1.1.5 Daveyton Central (Daveyton Central) (Origin), Umtata Main Rank (Destination) -GPEMM(BTALD)0120(1000P830014B10198779)FROM DAVEYTON CBD TAXI RANK LOAD, TURN RIGHT INTO EISELEN STREET, PROCEED STRAIGHT INTO HEALD STREET, TURN RIGHT INTO KINGSWAY ROAD, TURN LEFT INTO PAUL KRUGER ROAD R51, TURN RIGHT INTO N12, TURN LEFT INTO N1, TURN RIGHT INTO 12, PROCEED STRAIGHT AND PASS THE FOLLOWING TOWNS SASOL, KROONSTAD, VENTERSBURG, WYNBURG, BLOEMFONTEIN, RIEDERSBURG, SMITHFIELD, ROUXVILLE, PROCEED STRAIGHT INTO ALIWAL NORTH, DROP OFF, PROCEED STRAIGHT INTO JAMESTOWN DROP OFF, PROCEED STRAIGHT INTO DODRECHT DROP OFF, PROCEED STRAIGHT INTO INDWE DROP OFF, PROCEED STRAIGHT INTO ELLIOT DROP OFF, PROCEED STRAIGHT INTO CALA DROP OFF, PROCEED STRAIGHT INTO ENGCOBO, DROP OFF, PROCEED STRAIGHT INTO UMTATA EAGLES TEMPORARY ALLOCATED TAXI RANK, DROP OFF AND LOD AND RETURN BACK SAME ROUTE TO DAVEYTON CBD TAXI RANK.
- 7.1.1.5 Daveyton Central (Daveyton Central) (Origin), Umtata Main Rank (Destination) -GPEMM(BTALD)0120A1(1000P830014B10198780)FROM DAVEYTON CBD TAXI RANK LOAD, TURN RIGHT INTO EISELEN STREET, PROCEED STRAIGHT INTO HEADLD STREET, TURN RIGHT INTO KINGSWAY ROAD, TURN LEFT INTO PAUL KRUGER ROAD R51, TURN RIGHT INTO N12, PROCEED STRAIGHT AND PASS HEIDELBURG, VILLIERS, WARDEN, HARRY SMITH, ESCOURT, MOOI RIVER, HOWICK, OFF RAMP INTO R99, TURN RIGHT INTO PIETERMARITZBURG, PROCEED STRAIGHT AMND PASS THE FOLLWING TOWNS RICHMOND, IXOPO, DROP OFF, PROCEED STRAIGHT AINOT UM, ZIMKHULU TAXI RANK DROP OFF, PROCEED STRAIGHT INTO KOKSTAD, DROP OFF, PROCEED STRAIGHT INTO MOUNT AYLIFF, DROP OFF, PROCEED STRAIGHT INTO MOUNT FRERE, DROP OFF, PROCEED STRAIGHT INTO QUMBU DROP OFF, PROCEED STRAIGHT INTO TSOLO DROP OFF, PROCEED STRAIGHT AND TURN RIGHT INTO MADEIRA STREET INTO EAGLES STREET TEMPORARY ALLOCATED TAXI RANK AND RETUIRN BACK SAME ROUTE TO DAVEYTTON CBD TAXI RANK.
- 7.1.1.5 Daveyton Central (Daveyton Central) (Origin), Bushbuckridge (Bushbuckridge Rural) (Destination) -GPEMM(BTALD)0144(1000P8820AMP10198781)FROM DAVEYTON CBD TAXI RANK LOAD ,TURN RIGHT INTO EISELEN STREET,PROCEED STRAIGHT AND JOIN HEALD STREET, TURN RIGHT INTO KINGSWAY STREET, TURN LEFT INTO PAUL KRUGER ROAD R51, TURN LEFT INTO N12 WITBANK, PROCEED STRAIGHT AND JOIN N4,TURN LEFT INTO R40 WHITE RIVER,DROP OFF ALONG THE ROUTE,PROCEED STRAIGHT WITH R40 TO HAZYVIEW DROP OFF,PROCEED STRAIGHT INTO PAULIAN DRO OFF,PROCEED STRAIGHT WITH R40 TO BUSHBUCKRIDGE TAXI RANK DROP OFF AND LOAD AND RETURN BACK SAME ROUTE TO DAVEYTON CBD TAXI RANK.
- 7.1.1.5 Daveyton Central (Daveyton Central) (Origin), Burgersfort Taxi Rank (Destination) -GPEMM(BTALD)0147(1000P85000ZA10198850)FROM DAVEYTON CBD TAXI RANK LOAD ,TURN RIGHT INTO EISELEN STREET,PROCEED STRAIGHT AND JOIN HEALD STREET, TURN RIGHT INTO KINGSWAY STREET, TURN LEFT INTO PAUL KRUGER ROAD R51, TURN LEFT INTO N12 WITBANK, PROCEED STRAIGHT AND JOIN N4,PROCEED STRAIGHT AND PASS TOLL GATE,TURN LEFT INTO VAN DYKSDRIFT,TURN RIGHT INTO HOSPITAL ROAD,PROCEED STRAIGHT INTO CHURCH STREET,TURN RIGHT INTO COWAN NTULI STREET,TURN LEFT INTO MEYER STREET,PROCEED STRAIGHT INTO R555,PROCEED STRAIGHT AND PASS STEELPOORT, TURN RIGHT INTO R555,TURN LEFT INTO BURGESFORT TAXI RANK DROP OFF AND LOAD AND RETURN BACK SAME ROUTE TO DAVEYTON CBD TAXI RANK.
- 7.1.1.5 BENONI STATION TAXI RANK (Origin), Piet Retief (Piet Retief) (Destination) -GPEMM(BTALD)0141(1000P18201I410198861)FROM BENONI STATION TAXI RANK LOAD, TURN LEFT INTO LUTON ROAD, TURN RIGHT INTO LIVERPOOL ROAD, TURN LEFT INTO LANCASTER ROAD,TURN LEFT INTO R23,TURN RIGHT INTO MAIN REEF ROAD, TURN RIGHT INTO R51,TURN LEFT INTO FOURTH STREET,TURN LEFT INTO R29,ERMELO ROAD,PROCEED STRAIGHT AND PASS BETHAL N17,PROCEED STRAIGHT INTO ERMELLO R29,PROCEED STRAIGHT AND TURN RIGHT INTO PIET RETIEF, TURN RIGHT INTO VOORTREKKER STREET INTO PIET RETIEF TAXI RANK DROP OFF AND LOAD AND RETURN BACK SAME ROUTE TO BENONI STATION TAXI RANK.

- 7.1.1.5 DUNSWART STATION TAXI RANK (Origin), Dennilton (Greater Groblersdal Rural) (Destination) -GPEMM(BTALD)0145(1001JS5200UX10198863)FROM DUNSWART STATION TAXI RANK LOAD, TURN LEFT INTO COMMISIONER STREET,TURN RIGHT INTO MAIN REEF,PROCEED STRAIGHT INTO PRINCESS, PROCEED STRAIGHT AND JOIN NEW MODDER ROAD,TURN LEFT INTO SNAKE ROAD,INTO PRETORIA ROAD, PROCEED STRAIGHT INTO R25 (BAPSFONTEIN),PROCEED STRAIGHT AND PASS BRONKHORSTPRUIT,PROCEED STRAIGHT AND PASS VERENA DROP OFF ALONG THE ROUTE,PROCEED STRAIGHT INTO DENNILTON, TURN RIGHT INTO DENNILTON TAXI RANK DROP OFF AND LOAD AND RETURN SAME ROUTE TO DUNSWART STATION AXI RANK.
- 7.1.1.6 BENONI STATION TAXI RANK (Origin), Jane Furse Taxi rank(Ngwaritsi) (Destination) -GPEMM(BTALD)0143(1000P15000ZM10198782)FROM BENONI STATION RAXI RANK LOAD TURN LEFT INOT LUTON ROAD TURN RIGHT INTO LIVERPOOL ROAD TURN LEFT IOHARPUR STREET TURN RIGHT INO VOORTREEKEER TURN LEFT IO SNAKE ROAD PROCEED STRAIGHT ADNJOIN PRETORIA ROAD PROCEED STRAIGHT INO BAPSFONTEIN R25 PROCEED STRAIGHT INTO BRONKHORSTSPRUIT PROCEES INO DENNILTON PROCEED STRAIGHT INO GROBLESDAL PROCEED INTO STRAIGHT INO MOTETEMA PROCEED STRAIGHT INO TEFELKOP PROCEED STRAIGHT INTO MOSTERLOOS PROCEED STRAIGHT INO VLEISBOOM (MALAITA) PROCEED STRAIGHT INO NEBO PROCEED STRAIGHT INO GLENCOWIE PROCEED STRAIGHT INTO JANE FURSE TAXI RANK DROP OFF AND LOAD AND RETURN BACK SME ROUTE TO BENONI STATION TAXI RANK. KRUGER ROAD R51 TURN LEFT INTO N12 WITBANK PROCEED STRAIGHT AND JOIN N4 TURN LEFT INTO R40 WHIT RIVER DROP OFF ALONG THE ROUTE PROCEED STRAIGHT WITH R40 TO RETURN BACK SAME ROUTE TO DAVEYTON CBD TAXI RANK.
- 7.1.1.6 DUNSWART STATION TAXI RANK (Origin), SIYABUSWA TAXI RANK (Destination) -GPEMM(BTALD)0166(1001JS10024O10198864)FROM DUNSWART STATION TAXI RANK LOAD, TURN LEFT COMMISSIONER STREET, TURN RIGHT INTO MAIN REEF ROAD PROCEED STRAIGHT AND JOIN PRINCESS AVENUE, PROCEED STRAIGHT AND JOIN NEW MODDER ROAD,TURN LEFT INTO SNAKE ROAD,PROCEED STRAIGHT AND JOIN PRETORIA ROAD, PROCEED STRAIGHT AND JOIN BAPSFONTAIN R25, TURN LEFT INTO EKANDUSTRIA R568,PROCEED STRAIGHT AND PASS KWA-MHLANGA, PROCEED STRAIGHT AND PASS VAALBANK TURN RIGHT INTO MAPHOHLA INTO SIYABUSWA TAXI RANK DROP OFF AND LOAD AND RETURN BACK SAME ROUTE TO DUNSWART STATION TAXI RANK.
- 7.1.1.6 BENONI STATION TAXI RANK (Origin), Groblersdal (Groblersdal) (Destination) -GPEMM(BTALD)0169(1000P15201NM10198865)FROM BENONI STATION TAXI RANK LOAD,TURN LEFT INTO LUTON ROAD,TURN LEFT INTO LIVERPOOL ROAD, TURN RIGHT INTO HARPUR AVENUE, TURN RIGHT INTO VOORTREKKER STREET,TURN LEFT INTO R23, PROCEED STRAIGHT AND JOIN SNAKE ROAD,PROCEED STRAIGHT AND JOIN PRETORIA ROAD R25 (BAPSFONTEIN),PROCEED STRAIGHT AND PASS BRONKHORSPRUIT,PAS VERENA,PROCEED STRAIGHT AND PAASS DENNILTON .TURNRIGHTITNO R25,PROCEED STRAIGHT AND JOIN VAN RIEBEECK STREET,TURN RIGHT INTO VOORTREKKER STREET,TURN LEFT INTO KLIP STREET INTO GROBLERSDAL TAXI RANK DROP OFF AND LOAD AND RETURN BACK SAME ROUTE TO BENONI STATION TAXI RANK.

7.1.1.6 BENONI STATION TAXI RANK (Origin), Vryheid Taxi Rank (Destination) -GPEMM(BTALD)1133(1000P12001A410198868)BENONI STATION TAXI RANK VRYHEID TAXI RANK FROM BENONI STATION TAXI RANK LOAD, TURN RIGHT INTO LUTON ROAD, TURN RIGHT INTO LIVERPOOL STREET, TURN LEFT INTO LANCASTER ROAD, TURN RIGHT INTO R23 HEIDELBURG ROAD, TURN LEFT INTO N3, TURN LEFT ITNO R23, PROCEED STRAIGHT INTO BALFOUR ROAD, PROCEED STRAIGHT INTO STANDERTON, TURN RIGHT INTO WALTER SISULU DRIVE, TURN LEFT INTO DR. NELSON MANDELA DRIVE, RETURN BACK TO R23, PROCEED STRAIGHT INTO DAN PIENAAR STREET IN VOLKRUST, TURN LEFT INTO JOUBERT STREET, TURN RIGHT INTO LAINGSNEK STREET, PROCEED STRAIGHT INTO N11, PROCEED STRAIGHT AND TURN RIGHT INTO ALLEN STREET IN NEW CASTLE, INTO NEWCASTLE TAXI RANK DROP OFF, TURN LEFT INTO ALLEN STREET, PROCEED STRAIGHT AND JOIN N11, PROCEED STRAIGHT AND TURN LEFT INTO R68, TURN LEFT INTO R621, PROCEED STRAIGHT INTO KARREL LANDMAN STREET, TURN LEFT INTO VICTORIA STREET, INTO DUNDEE TAXI RANK DROP OFF, PROCEED STRAIGHT INTO R34, PROCEED STRAIGHT AND PASS KNGSLEY, BLOODRIVER, PROCEED STRAIGHT INTO CHURH STREET, TURNLEFT INTO VRYHEID TAXI RANK DROP OFF AND LOAD AND RETURN BACK SAME ROUTE TO BENONI STATION TAXI RANK.

7.1.1.6 DAVEYTON CENTRAL TAXI RANK (Origin), Ermelo (Ermelo) (Destination) -GPEMM(BTALD)0140(1001JU82026010198869)FROM DAVEYTON CBD TAXI RANK LOAD,TURN RIGHT INTO EISELEN STREET,PROCEED STRAIGHT AND JOIN HEALD STREET, TURN RIGHT KINGSWAY ROAD, TURN LEFT INTO PAUL KRUGER ROAD R51,TURN LEFT INTO FOURTH STREET, TURN LEFT INTO ERMELO ROAD R29 ,PROCEED STRAIGHT AND PASS BETHAL N17 ,PROCEED STRAIGHT AND TURN RIGHT INTO ERMELO TAXI RANK DROP OFF AND LOAD AND RETURN BACK SAME ROUTE TO DAVEYTON CBD TAXI RANK.

- 7.1.1.6 DAVEYTON CENTRAL TAXI RANK (Origin), KING WILLIAMSTOWN TAXI RANK (Destination) -GPEMM(BTALD)1121(1001JU10024Q00198871)FROM DAVEYTON CBD TAXI RANK LOAD,TURN RIGHT INTO EISELEN STREET, PROCEED STRAIGHT INTO HEADLD STREET, TURN RIGHT INTO KINGSWAY ROAD, TURN LEFT INTO PAUL KRUGER ROAD R51, TURN LEFT INTO N1, TURN RIGHT INTO 12, PROCEED STRAIGHT AND PASS THE FOLLOWING TOWNS :SASOL, KROONSTAD, VENTERSBURG, WYNBURG, BLOEMFONTEIN, RIEDERSBURG, SMITHFIELD, ROUXVILLE, PROCEED STRAIGHT INTO ALIWAL NORTH, DROP OFF, PROCEED STRAIGHT INTO JAMESTOWN DROP OFF, PROCEED STRAIGHT INTO QUEENSTOWN DROP OFF, PROCEED STRAIGHT INTO CATHCART DROP OFF, PROCEED STRAIGHT INTO STUTTERHEIM DROP OFF, PROCEED STRAIGHT AND TURN RIGHT INTO R46, PROCEED STRAIGHT INTO KING WILLIAM STOWN , INTO KING WILLIAMSTOWN TAXI RANK DROP OFF AND LOAD AND RETURN BACK SAME ROUTE TO DAVEYTON CBD TAXI RANK
- 7.1.1.6 DAVEYTON MAIN TAXI RANK (Origin), Graskop (Graskop) (Destination) -GPEMM(BTALD)0159(1001K08200XO10225148)FROM DAVEYTON TAXI RANK TO MATIBIDI TAXI RANK.

## FORWARD JOURNEY:

FROM DAVEYTON MAIN TAXI RANK, DAVEYTON, DISTRICT BENONI IN EKURHULENI METROPOLITAN MUNICIPALITY AT GAUTENG PROVINCE, PROCEED TO HEALD STREET, TURN LEFT INTO KINGSWAY AND CONTINUE WITH KINGSWAY TO THE R22 ON-RAMP. PROCEED ALONG THE R22 TO WITBANK WHERE THE R22 BECOMES THE N4. CONTINUE ON THE N4 VIA MIDDLEBURG TO BELFAST. AT BELFAST TURN ONTO THE R540 TO LYDENBURG AT LYDENBURG TURN ONTO THE R36 AND TRAVEL VIA OHRIGSTAD TO MOGABA WHERETHE VEHILCE WILL TURN ONTO R532 AND TRAVEL TO 96 MATIBIDI LOCATION, SITUATED ON ELANDSFONTEIN 435, DISTRUCT PLIGRIMS REST IN MPUMALANGA PROVINCE.

#### **RETURN JOURNEY:**

FROM 96 MATIBIDI LOCATION, SITUATED ON ELANDSFONTEIN 435 DISTRICT PILGRIMS REST, THE VEHICLE WILL TRAVEL ALONG R532 TO MOGABA AND THEN TURN ONTO THE R36 AND TRAVEL VIA OHRIGSTAD TO LYDENBURG AT LYDENBURG THE VEHICLE WILL TURN ONTO THE R540 AND TRAVEL TO BELFAST AT BELFAST CONTINUE ON THE N4 VIA MIDDLEBURG PROCEED ALONG N4 TO WITBANK WHERE THE N4 BECOMES THE R22 TAKE THE R22 OFF-RAMP AND TRAVEL TO KINGSWAY AND CONTINUE WITH KINGSWAY TURNING RIGHT INTO HEALD STREET AND PROCEED TO DAVEYTON MAIN TAXI RANK, DAVEYTON DISTRICT BENONI AT EKURHULENI METROPOLITAN MUNICIPALITY IN GAUTENG PROVINCE.

1) AOGPGP0125419 2) D M MNTAMBO 6209275669084	<ol> <li>1246 PADI, WATTVILLE, BENONI, 1516 Benoni Taxi</li></ol>
9	Association
<ul><li>4) not available New OL</li><li>6)</li></ul>	5) 1 x 15 (Seating) Gazette Number: EKU - New App 31 (10 Sep 2018)

7.1.) Proposed List of Routes

7.1.1.) Minibus taxi-type service

7.1.1.1. DAVEYTON CENTRAL TAXI RANK (Origin), ATLASVILLE TAXI RANK (Destination) -GPEMMBTA0125(1000P81205LI00051002)FROM DAVEYTON CENTRAL TAXI RANK LOAD, PROCEED STRAIGHT INTO TURTON STREET, PROCEED STRAIGHT AND JOIN LURRIE ROAD, TURN LEFT INTO KERK STREET, TURN LEFT INTO R51 PAUL KRUGER ROAD, DROP OFF AND LOAD, TURN RIGHT INTO BEDFONTEIN ROAD DROP OFF AND LOAD, TURN RIGHT INTO N12, OFF RAMP AND TURN RIGHT INTO ATLAS ROAD DROP OFF AND LOAD ALONG THE ROUTE, TURN RIGHT INTO FINCH ROAD, TURN LEFT INTO ATLAS TAXI RANK DROP OFF AND LOAD AND RETURN BACK SAME ROUTE TO DAVEYTON CENTRAL TAXI RANK.

- 7.1.1.2. LAS VEGAS TAXI RANK (ETWATWA) (Origin), SPRINGS STATION MAIN TAXI RANK (Destination) -GPEMMBTA0124(1000PE1000OS00051000)FROM LASVEGAS TAXI RANK (ETHWATHWA) LOAD, TURN LEFT INTO EISELEN STREET, TURN RIGHT INTO R555, PROCEED STRAIGHT INTO PANSY STREET, PROCEED STRAIGHT INTO MAIN WELGEDACHT DROP OFF AND LOAD, TURN LEFT INTO R29 SPRINGS ROAD DROP OFF AND LOAD TURN RIGHT INTO SECOND STREET DROP OFF AND LOAD PROCEED STRAIGHT INTO SPRINGS STATION TAXI RANK DROP OFF AND LOAD AND RETURN BACK SAME ROUTE TO LASVEGAS TAXI RANK(ETHWATHWA) .
- 7.1.1.3. DUNSWART STATION TAXI RANK (Origin), ATLAS TAXI RANK (Destination) -

GPEMMBTA0123(1000P81000J400050998)FROM DUNSWART STATION TAXI RANK LOAD, TURN LEFT INTO COMMISIONER STREET, TURN RIGHT INTO MAIN REEF ROAD, TURN LEFT INTO EDWARD STREET DROP OFF AND LOAD, TURN RIGHT INTO SUNNYSIDE STREET DROP OFF AND LOAD, TURN RIGHT INTO LAKEFIELD ROAD DROP OFF AND LOAD PROCEED STRAIGHT INTO MAIN REEF ROAD DROP OFF AND LOAD TURN LEFT INTO FUELED STREET DROP OFF AND L0AD, PROCEED STRAIGHT INTO MERCURY STREET DROP OFF AND LOAD, PROCEED STRAIGHT INTO ATLAS TAXI RANK DROP OFF AND LOAD AND RETURN BACK SAME ROUTE

TO DUNSWART STATION TAXI RANK.

- 7.1.1.4. BENONI STATION TAXI RANK (Origin), OAKMOOR A (OAKMOOR STATION) (Destination) -GPEMMBTA0121(1000P11000J00050997)FROM BENONI STATION TAXI RANK LOAD,TURN LEFT INTO LURTON ROAD,TURN LEFT INTO LIVERPOOL ROAD, TURN RIGHT INTO HARPUR AVENUE,TURN LEFT INTO BUNYAN STREET, PROCEED STRAIGHT INTO GREAT NORTH ROAD,TURN RIGHT INTO HIGH ROAD,PROCEED STRAIGHT INTO R23,TURN RIGHT INTO WORTHS STREET,TURN LEFT INTO OAKMORE STATION TAXI RANK DROP OFF AND LOAD AND RETURN BACK SAME ROUTE TO BENONI STATION TAXI RANK.
- 7.1.1.5. BENONI STATION TAXI RANK (Origin), BARCELONA TAXI RANK (Destination) -GPEMMBTA0127(1000P81000PM10051005)FROM BENONI STATION TAXI RANK LOAD, TURN LEFT INTO LURTON ROAD, TURN LEFT INTO LIVERPOOL ROAD, TURN RIGHT INTO HAPUR AVENUE, TURN LEFT INTO BUNYAN STREET, TURN RIGHT INTO N12, OFF-RAMP AND TURN LEFT INTO PUTFONTEIN ROAD DROP OFF AND LOAD, TURN LEFT INTO R51 DROP OFF AND LOAD, PROCEED STRAIGHT INTO DURANT ROAD DROP OFF AND LOAD, PROCEED STRAIGHT INTO MORGAN TEBATABA ROAD DROP OFF AND LOAD, PROCEED STRAIGHT INTO BARCELONA TAXI RANK DROP OFF AND LOAD AND RETURN BACK SAME ROUTE TO BENONI STATION TAXI RANK,
- 7.1.1.6. LAS VEGAS TAXI RANK (ETWATWA) (Origin), ATLASVILLE TAXI RANK (Destination) -GPEMMBTA0126(1000PE1205LI00051004)FROM LASVEGAS TAXI RANK(ETWATWA) LOAD,TURN LEFT INTO EISELEN STREET,TURN RIGHT INTO MADIKIZELA STREET,TURN RIGHT INTO HOLLFONTEIN ROAD,TURN RIGHT INTO N12,OFF RAMP AND TURN RIGHT INTO ATLAS ROAD DROP OFF AND LOAD,TURN RIGHT INTO FINCH ROAD,TURN LEFT INTO FINCH ROAD DROP OFF AND LOAD AND RETURN BACK SAME ROUTE TO ETWATWA TAXI RANK (ETWATWA).
- 7.1.1.7. BENONI STATION TAXI RANK (Origin), KEMPTON PARK STATION TAXI RANK (Destination) -GPEMMBTA0128(1000J41000P800051006)FROM BENONI STATION TAXI RANK LOAD, TURN LEFT INTO LURTON ROAD, TURN LEFT INTO LIVERPOOL ROAD, TURN RIGHT INTO HAPUR AVENUE, TURN LEFT INTO BUNYAN STREET ,PROCEED STRAIGHT INTO GREAT NORTH ROAD, POMONA M32, TURN LEFT INTO ALBERTROSS ROAD, TURN RIGHT INTO LANGHOVEN STREET, TURN LEFT INTO CENTRAL AVENUE, TURN LEFT INTO PRETORIA ROAD, TURN RIGHT INTO KEPMTON PARK STATION TAXI RANK DROP OFF AND LOAD AND RETURN BACK SAME ROUTE TO BENONI STATION TAXI RANK.
- 7.1.1.8. BENONI STATION TAXI RANK (Origin), OAKMORE STATION TAXI RANK (Destination) -GPEMMBTA0129(1000P81000OS00051007)FROM BENONI STATION TAXI RANK LOAD, TURN LEFT INTO LURTON ROAD, TURN LEFT INTO LIVERPOOL ROAD, TURN RIGHT INTO HARPUR AVENUE, TURN LEFT INTO BUNYAN STREET, PROCEED STRAIGHT INTO GREAT NORTH ROAD, TURN RIGHT INTO HIGH ROAD, PROCEED STRAIGHT INTO R23, TURN RIGHT INTO WORTHS STREET, TURN LEFT INTO OAKMORE STATION TAXI RANK DROP OFF AND LOAD AND RETURN BACK SAME ROUTE TO BENONI STATION TAXI RANK.
- 7.1.1.9. LAKESIDE TAXI RANK (Lake Side Mall) (Origin), SEYISO & EISELEN STREET TEMPORARY ALLOCATED TAXI RANK (DAVEYTON) (Destination) - GPEMMBTA0103A1(1000P21000P800051265)FROM TEMPORARY ALLOCATED TAXI RANK NEXT TO LAKESIDE MALL IN BENONI LOAD,TURN LEFT INTO VOORTREKKER STREET,TURN LEFT INTO KEMPSTON STREET,TURN RIGHT INTO WILLSTEAD STREET,TURN LEFT INTO PRINCESS STREET,PROCEED STRAIGHT AND JOIN NEW MODDER ROAD,TURN LEFT INTO DAVEYTON ROAD,PROCEED STRAIGHT INTO HEALD STREET DROP OFF AND LOAD ,PROCEED STRAIGHT INTO MATHEWSON STREET DROP OFF AND LOAD,PROCEED STRAIGHT INTO BRITS STREET DROP OFF AND LOAD,U-TURN AT MATHEWSON STREET,TURN LEFT INTO SEHOKO STREET DROP OFF AND LOAD,PROCEED STRAIGHT INTO THONGA STREET DROP OFF AND LOAD, TURN LEFT INTO DUNGENI STREET DROP OFF AND LOAD,U-TURN AT DUNGENI STREET, INTO EISELEN STREET TEMPORARY ALLOCATED TAXI RANK DROP OFF AND LOAD,U-TURN AT DUNGENI STREET, INTO EISELEN STREET TEMPORARY ALLOCATED TAXI RANK DROP OFF AND LOAD AND RETURN BACK SAME ROUTE TO LAKESIDE TAXI RANK.
- 7.1.1.1 DAVEYTON MAIN TAXI RANK (Origin), APEX-INDUSTRIES TAXI RANK (Destination) -GPEMMBTA0130(1000J11000P500051009)FROM DAVEYTON TAXI RANK LOAD, TURN RIGHT INTO EISELEN STREET, PROCEED STRAIGHT INTO HEALD STREET, PROCEED STRAIGHT INTO DAVEYTON ROAD, TURN LEFT INTO MAIN REEF ROAD, TURN RIGHT INTO APEX ROAD DROP OFF AND LOAD, TURN LEFT INTO DE TROIT ROAD, TURN RIGHT INTO APEX STREET, IN APEX INDUSTRIES DROP OFF AND LOAD AND RETURN BACK SAME ROUTE TO DAVEYTON TAXI RANK.
- 7.1.1.1 LAKESIDE TAXI RANK (Lake Side Mall) (Origin), SEYISO & EISELEN STREET TEMPORARY ALLOCATED TAXI RANK (DAVEYTON) (Destination) - GPEMMBTA0103A3(1000P21000P800051269)FROM TEMPORARY ALLOCATED TAXI RANK NEXT TO LAKESIDE MALL IN BENONI LOAD,TURN LEFT INTO VOORTREKKER STREET,TURN LEFT INTO KEMPSTON STREET,TURN RIGHT INTO WILLSTEAD STREET,TURN LEFT INTO PRINCESS STREET,PROCEED STRAIGHT AND JOIN NEW MODDER ROAD,TURN LEFT INTO DAVEYTON ROAD,PROCEED STRAIGHT INTO HEALD STREET DROP OFF AND LOAD,TURN LEFT INTO NGOMANI STREET DROP OFF AND LOAD,TUN RIGHT INTO SIGALO STREET DROP OFF AND LOAD,TURN RIGHT INTI GIJA STREET DROP-OFF AND LOAD,PROCEED STRAIGHT INTO HLAKWANE STREET DROP OFF AND LOAD,PROCEED STRAIGHT AND TURN LEFT INTO TUTON STREET DROP-OFF AND LOAD,PROCEED STRAIGHT AND TURN OFF AND LOAD,PROCEED STRAIGHT INTO SEVISO AND EISELEN STREET TEMPORARY ALLCATED TAXI RANK

DROP OFF AND LOAD AND RETURN BACK SAME ROUTE TO LAKESIDE MALL TAXI RANK(BENONI).

- 7.1.1.1 LAKESIDE TAXI RANK (Lake Side Mall) (Origin), SEYISO & EISELEN STREET TEMPORARY ALLOCATED TAXI RANK (DAVEYTON) (Destination) - GPEMMBTA0103A2(1000P21000P800051268)FROM TEMPORARY ALLOCATED TAXI RANK NEXT TO LAKESIDE MALL IN BENONI LOAD, TURN LEFT INTO VOORTREKKER STREET, TURN LEFT INTO KEMPSTON STREET, TURN RIGHT INTO WILLSTEAD STREET, TURN LEFT INTO PRINCESS STREET, PROCEED STRAIGHT AND JOIN NEW MODDER ROAD, TURN LEFT INTO DAVEYTON ROAD, PROCEED STRAIGHT INTO HEALD STREET DROP OFF AND LOAD, PROCEED STRAIGHT INTO MATHEWSON STREET DROP OFF AND LOAD, TURN LEFT INTO PHASWANA STREET DROP OFF AND LOAD, PROCEED STRAIGHT AND TURN RIGHT INTO SEHOKO STREET DROP OFF AND LOAD, PROCEED STRAIGHT INTO THONGA STREET, DROP OFF AND LOAD, PROCEED STRAIGHT INTO RHAMZA STREET DROP OFF AND LOAD, PROCEED STRAIGHT AND TURN RIGHT INTO GUMEDE STREET DROP- OFF AND LOAD, TURN LEFT INTO MOCKE STREET DROP OFF AND LOAD, PROCEED STRAIGHT INTO RHAMZA STREET DROP OFF AND LOAD, PROCEED STRAIGHT AND TURN RIGHT INTO GUMEDE STREET DROP- OFF AND LOAD, TURN LEFT INTO MOCKE STREET DROP OFF AND LOAD, TURN LEFT INTO EISELEN STREET DROP-OFF AND LOAD, PROCEED STRAIGHT INTO EISELEN STREET TEMPORARY ALLOCATED TAXI RANK DROP OFF AND LOAD AND RETURN BACK SAME ROUTE TO LAKESIDE MALL TAXI RANK(BENONI).
- 7.1.1.1 LAKESIDE TAXI RANK (Lake Side Mall) (Origin), SEYISO & EISELEN STREET TEMPORARY ALLOCATED TAXI RANK (DAVEYTON) (Destination) - GPEMMBTA0103A5(1000P21000P800051272)FROM TEMPORARY ALLOCATED TAXI RANK NEXT TO LAKESIDE MALL IN BENONI LOAD,TURN RIGHT INTO VOORTREKKER STREET,PROCEED STRAIGHT AND JOIN 7TH STREET,TURN RIGHT INTO 5TH STREET,TURN LEFT INTO 2ND STREET DROP OFF AND LOAD,TURN RIGHT INTO ELEVENTH STREET DROP OFF AND LOAD,TURN LEFT INTO PRETORIA ROAD DROP OFF AND LOAD,TURN RIGHT INTO SPRINGS ROAD R51 DROP OFF AND LOAD,TURN RIGHT INTO CONCOURT STREET/SENTRAST STREET DROP OFF AND LOAD,TURN LEFT INTO TOTIUS STREET DROP OFF AND LOAD,TURN RIGHT AND JOIN SPRINGS ROAD DROP OFFAND LOAD,TURN RIGHT INTO KINGSWAY ROAD DROP OFF AND LOAD,TURN LEFT INTO HEALD STREET, DROP OFF AND LOAD AND PROCEED STRAIGHT INTO VARIOUS ALTERNATIVES,DROP OFF AND LOAD AND RETURN BACK TO LAKESIDE TAXI RANK.
- 7.1.1.1 LAKESIDE TAXI RANK (Lake Side Mall) (Origin), DUNGENI (Daveyton) (Destination) -GPEMMBTA0102(1000P21383T900050992)FROM LAKESIDE MALL TAXI RANK LOAD, TURN LEFT INTO VOORTREKKER STREET, TURN LEFT INTO KEMPSTON STREET, TURN RIGHT INTO WILLSTEAD STREET, TURN LEFT INTO PRINCESS STREET, PROCEED STRAIGHT AND JOIN NEW MODDE ROAD, TURN LEFT INTO DAVEYTON ROAD, PROCEED STRAIGHT INTO HEALD STREET DROP OFF AND LOAD, PROCEED STRAIGHT INTO MATHEWSON STREET DROP OFF AND LOAD, PROCEED STRAIGHT INTO BRITS STREET DROP OFF AND LOAD, U-TURN AT MATHEWSON STREET, TURN LEFT INTO SEHOKO STREET DROP OFF AND LOAD, PROCEED STRAIGHT INTO THONGA STREET DROP OFF AND LOAD, TURN LEFT INTO DUNGENI STREET DROP OFF AND LOAD, U-TURN AT DUNGENI STREET, INTO EISELEN STREET DROP OFF AND LOAD AND RETURN BACK SAME ROUTE TO LAKESIDE TAXI RANK.
- 7.1.1.1 BENONI STATION TAXI RANK (Origin), BARCELONA TAXI RANK (Destination) -GPEMMBTA0119(1000P11000PD00050981)FROM BENONI STATION TAXI RANK LOAD, TURN LEFT INTO LURTON ROAD, TURN LEFT INTO LIVERPOOL ROAD, TURN RIGHT INTO HAPUR AVENUE, TURN LEFT INTO BUNYAN STREET, TURN RIGHT INTO N12, OFF-RAMP AND TURN LEFT INTO PUTFONTEIN ROAD DROP OFF AND LOAD, TURN LEFT INTO R51 DROP OFF AND LOAD, PROCEED STRAIGHT INTO DURANT ROAD DROP OFF AND LOAD, PROCEED STRAIGHT INTO MORGAN TEBATABA ROAD DROP OFF AND LOAD, PROCEED STRAIGHT INTO BARCELONA TAXI RANK DROP OFF AND LOAD AND RETURN BACK SAME ROUTE TO BENONI STATION TAXI RANK,
- 7.1.1.1 BARCELONA TAXI RANK (Origin), RYNFIELD TEMPORARY ALLOCATED TAXI RANK (Destination) -GPEMMBTA0133(1000PD1203E900050994)FROM BARCELONA TAXI RANK LOAD,PROCEED STRAIGHT INTO MORGAN MTEBATEBA ROAD,PROCEED STRAIGHT INTO DURANT ROAD, PROCEED STRAIGHT INTO SPRINGS ROAD DROP OFF AND LOAD,TURN LEFT INTO PRETORIA ROAD DROP OFF AND LOAD,PROCEED STRAIGHT INTO HASSIE PARK IN RYNFIELD DROP OFF AND LOAD AND RETURN BACK SAME ROUTE TO BARCELONA TAXI RANK.
- 7.1.1.1 LAKESIDE TAXI RANK (Lake Side Mall) (Origin), SEYISO & EISELEN STREET TEMPORARY ALLOCATED TAXI RANK (DAVEYTON) (Destination) - GPEMMBTA0103(1384361A2UYM00050996)FROM TEMPORARY ALLOCATED TAXI RANK NEXT TO LAKESIDE MALL IN BENONI LOAD TURN LEFT INTO VOORTREKKER STREET TURN LEFT INTO KEMPSTON STREET, TURN RIGHT INTO WILLSTEAD STREET, TURN LEFT INTO PRINCESS STREET, PROCEED STRAIGHT AND JOIN NEW MODDER ROAD, TURN LEFT INTO DAVEYTON ROAD, PROCEED STRAIGHT INTO HEALD STREET DROP OFF AND LOAD, PROCEED STRAIGHT INTO MATHEWSON STREET DROP OFF AND LOAD, PROCEED STRAIGHT INTO PHASWANA STREET DROP OFF AND LOAD, PROCEED STREET INTO NGOMANE STREET DROP OFF AND LOAD, PROCEED STRAIGHT INTO MPISANE STREET DROP OFF AND LOAD, PROCEED STRAIGHT INTO TRAFFIC CIRCLE DROP OFF AND LOAD, PROCEED STRAIGHT INTO EISELEN STREEET DROP OFF AND LOAD, PROCEED STRAIGHT INTO DAVEYTON MALL TAXI RANK DROP OFF AND LOAD, PROCEED STRAIGHT INTO EISELEN AND DUNGENI STREET DROP OFF AND LOAD, PROCEED STRAIGHT INTO WESLEY, PROCEED STRAIGHT INTO GUMEDE STREET, PROCEED STRAIGHT INTO THITHA THEATRE DROP OFF AND LOAD, PROCEED STRAIGHT INTO TUTON STREET DROP OFF AND LOAD, PROCEED STRAIGHT INTO CATHOLIC CHURCH DROP OFF AND LOAD, PROCEED STRAIGHT INTO GUMBI STREET DROP OFF AND LOAD, PROCEEED STRAIGHT INTO KWA KHUMALO SHOP DROP OFF AND LOAD, PROCEED STRAIGHT 148

INTO POLONY PASSAGE DROP OFF AND LOAD ,PROCEED STRAIGHT INTO NKABINDE STREET DROP OFF AND LOAD,PROCEED STRAIGHT INTO BHEKUZULU AND EISELEN STREET DROP OFF AND LOAD,PROCEED STRAIGHT INTO INAMA STREET DROP OFF AND LOAD,PROCEED STRAIGHT INTO SEYISO AND EISELEN TEMPORARY ALLOCATED TAXI RANK DROP- OFF AND LOAD AND RETURN BACK SAME ROUTE TO LAKESIDE TAXI RANK.

- 7.1.1.1 LAS VEGAS TAXI RANK (ETWATWA) (Origin), SPRINGS STATION MAIN TAXI RANK (Destination) -GPEMMBTA0132(1000BX1000P500050993)FROM LASVEGAS TAXI RANK (ETWATWA) LOAD,TURN LEFT INTO EISELEN STREET,TURN RIGHT INTO R555, PROCEED STRAIGHT INTO PANSY STREET,PROCEED STRAIGHT INTO MAIN WELGEDACHT DROP OFF AND LOAD,TURN LEFT INTO R29 SPRINGS ROAD DROP OFF AND LOAD,TURN RIGHT INTO SECOND STREET DROP OFF AND LOAD,PROCEED STRAIGHT INTO SPRINGS STATION TAXI RANK DROP OFF AND LOAD AND RETURN BACK SAME ROUTE TO LASVEGAS TAXI RANK(ETWATWA).
- 7.1.1.1 DAVEYTON CENTRAL TAXI RANK (Origin), ATLASVILLE TAXI RANK (Destination) -GPEMMBTA0134(1000P81000P700050995)FROM DAVEYTON CENTRAL TAXI RANK LOAD, PROCEED STRAIGHT INTO TURTON STREET, PROCEED STRAIGHT AND JOIN LURRIE ROAD, TURN LEFT INTO KERK STREET, TURN LEFT INTO R51 PAUL KRUGER ROAD, DROP OFF AND LOAD, TURN RIGHT INTO BEDFONTEIN ROAD DROP OFF AND LOAD, TURN RIGHT INTO N12, OFF RAMP AND TURN RIGHT INTO ATLAS ROAD DROP OFF AND LOAD ALONG THE ROUTE, TURN RIGHT INTO FINCH ROAD, TURN LEFT INTO ATLAS TAXI RANK DROP OFF AND LOAD AND RETURN BACK SAME ROUTE TO DAVEYTON CENTRAL TAXI RANK.
- 7.1.1.2 DAVEYTON MAIN TAXI RANK (Origin), NORTHMEAD TAXI RANK (Destination) -GPEMMBTA0131(1205LB1000P500050976)FROM DAVEYTON TAXI RANK LOAD, PROCEED STRAIGHT INTO TURTON STREET, PROCEED STRAIGHT INTO LURRIE ROAD, TURN LEFT INTO KERK STREET, TURN LEFT INTO R51, TURN RIGHT INTO PUTFONTEIN ROAD, TURN RIGHT INTO N12, OFF RAMP INTO SNAKE ROAD, TURN RIGHT INTO PRETORIA ROAD, TURN LEFT INTO ELEVENTH STREET, TURN RIGHT INTO O'LERRYMEIL STREET, PROCEED STRAIGHT INTO STOCKROSS STREET, PROCEED STRAIGHT AND JOIN HANNEKOM STREET, PROCEED STRAIGHT INTO WEBB STREET DROP OFF AND LOAD, TURN RIGHT INTO GREAT NBORTH ROAD DROP OFF AND LOAD, TURN LEFT INTO HOSPITAL ROAD DROP OFF AND LOAD, TURN LEFT INTO NORTHMEAD TAXI RANK DROP OFF AND LOAD AND RETURN BACK SAME ROUTE TO DAVEYTON TAXI RANK.
- 7.1.1.2 BENONI STATION TAXI RANK (Origin), PRETORIA BOSMAN STATION TAXI RANK (Destination) -GPEMMBTA0114(1000P71000L810050975)FROM BENONI STATION TAXI RANK LOAD, PROCEED STRAIGHT INTO LURTON ROAD, TURN LEFT INTO LIVERPOOL STREET, TURN RIGHT INTO HARPUR AVENUE, TURN LEFT INTO BUNYAN STREET, PROCEED STRAIGHT AND JOIN GREAT NORTH ROAD, TURN RIGHT INTO HIGH ROAD, PROCEED STRAIGHT AND JOIN R25 (OLIFANTS ROAD) TURN RIGHT INTO FREEWAY R21, PROCEED STRAIGHT INTO MANDELA DRIVE, TURN LEFT INTO BOSMAN STREET, PROCEED STRAIGHT INTO BOSMAN STATION TAXI RANK DROP OFF AND LOAD AND RETURN BACK SAME ROUTE TO BENONI TAXI RANK.
- 7.1.1.2 BENONI STATION TAXI RANK (Origin), DAVEYTON MAIN TAXI RANK (Destination) -GPEMMBTA0113(1000XP1001FJ10050974)FROM BENONI STATION TAXI RANK LOAD, TURN LEFT INTO LIVERPOOL ROAD, TURN RIGHT INTO HARPER AVENUE, TURN RIGHT INTO VOORTREKKER STREET, TURN LEFT INTO SNAKE ROAD, TURN RIGHT INTO MAIN REEF ROAD, TURN LEFT INTO DAVEYTON ROAD, PROCEED STRAIGHT AND JOIN HEALD STREET, PROCEED STRAIGHT INTO PHASWANE STREET DROP OFF AND LOAD, PROCEED STRAIGHT INTO NGOMANE STREET DROP OFF AND LOAD, PROCEED STRAIGHT INTO DUNGENI STREET DROP OFF AND LOAD, PROCEED STRAIGHT INTO SEHOKO STREET DROP OFF AND LOAD, PROCEED STRAIGHT INTO MOCKE STREET DROP OFF AND LOAD, PROCEED STRAIGHT INTO RAMZA STREET DROP OFF AND LOAD, PROCEED STRAIGHT INTO SEHOKO STREET DROP OFF AND LOAD, PROCEED STRAIGHT INTO MOCKE STREET DROP OFF AND LOAD, PROCEED STRAIGHT INTO RAMZA STREET DROP OFF AND LOAD, PROCEED STRAIGHT INTO ITHONGA STREET DROP OFF AND LOAD, PROCEED STRAIGHT INTO ISIGALO STREET DROP OFF AND LOAD, PROCEED STRAIGHT INTO GUMEDE STREET DROP OFF AND LOAD, PROCEED STRAIGHT INTO TURTON STREET DROP OFF AND LOAD, PROCEED STRAIGHT INTO MOLOKO STREET DROP OFF AND LOAD, PROCEED STRAIGHT INTO GUMEDE STREET DROP OFF AND LOAD, PROCEED STRAIGHT INTO TURTON STREET DROP OFF AND LOAD, PROCEED STRAIGHT INTO MOLOKO STREET DROP OFF AND LOAD, PROCEED STRAIGHT INTO BUD OFF AND LOAD, TURN LEFT INTO SEYISO STREET, TURN RIGHT INTO MOLOKO STREET JROP OFF AND LOAD, TURN LEFT INTO EISELEN STREET, PROCEED STRAIGHT INTO DAVEYTON MAIN TAXI RANK DROP OFF AND LOAD AND RETURN BACK SAME ROUTE TO BENONI STATION TAXI RANK.
- 7.1.1.2 BENONI MARKET TAXI RANK (Origin), MAMKELI STREET TEMPORARY ALLOCATED TAXI RANK (WATTVILLE) (Destination) - GPEMMBTA0115(1000XP1000P100050973)FROM BENONI MARKET TAXI RANK LOAD,TURN RIGHT INTO LURTON ROAD,TURN LEFT INTO BIRMINGHAM ROAD, TURN RIGHT INTO READING ROAD,PROCEED STRAIGHT AND JOIN MABUYA STREET DROP OFF AND LOAD,TURN LEFT INTO DUBE STREET DROP OFF AND LOAD,PROCEED STRAIGHT AND TURN RIGHT INTO XABA STREET DROP OFF AND LOAD,PROCEED STRAIGHT INTO MAMKELI STREET DROP OFF AND LOAD AND RETURN BACK SAME ROUTE TO BENONI MARKET TAXI RANK.
- 7.1.1.2 DAVEYTON MAIN TAXI RANK (Origin), OAKMORE STATION TAXI RANK (Destination) -GPEMMBTA0118(1000J21000J300050980)FROM DAVEYTON MAIN TAXI RANK LOAD, TURN RIGHT INTO EISELEN STREET, PROCEED STRAIGHT INTO HEALD STREET, TURN RIGHT INTO KINGSWAY ROAD, TURN RIGHT INTO R51, TURN LEFT INTO SPRINGS ROAD, PROCEED STRAIGHT AND TURN RIGHT INTO PRETORIA ROAD, TURN LEFT INTO PUTFONTEIN ROAD, TURN RIGHT INTO R23, TURN RIGHT INTO OLD PRETORIA ROAD, TURN LEFT INTO OAKMOOR STATION TAXI RANK DROP OFF AND LOAD AND RETURN BACK SAME ROUTE TO DAVEYTON 149

MAIN TAXI RANK .

- 7.1.1.2 ETWATWA EAST LASVEGAS TAXI RANK (Origin), BENONI TRAFFIC CIRCLE CORNER OF LIVERPOOL, BIRNMINGHAM & READING STREET (Destination) - GPEMMBTA0116(1000P81000XP00050977)FROM ETWATWA EAST LASVEGAS TAXI RANK LOAD,INTO EISELEN STREET,PROCEED STRAIGHT AND TURN RIGHT INTO MADIKIZELA STREET,TURN RIGHT INTO HOLLFONTEIN PROCEED STRAIGHT AND JOIN N12, OFF RAMP INTO SNAKE ROAD TURN RIGHT INTO NEW MODDER ROAD,PROCEED STRAIGHT AND JOIN AMPHILL ROAD DROP OFF AND LOAD, TURN LEFT INTO TOM JONES STREET DROP OFF AND LOAD,TURN RIGHT INTO HAPUR AVENUE DROP OFF AND LOAD, TURN LEFT INTO LIVERPOOL ROAD,TURN RIGHT INTO LURTON ROAD DROP OFF AND LOAD,TURN LEFT INTO BIRMINGHAM ROAD DROP OFF AND LOAD,PROCEED STRAIGHT INTO TRAFFIC CIRCLE AT BIRMINGHAM,LIVERPOOL AND READING DROP OFF AND LOAD AND RETURN BACK SAME ROUTE TO ETWATWA EAST LASVEGAS TAXI RANK.
- 7.1.1.2 DAVEYTON MAIN TAXI RANK (Origin), DUNSWART STATION TAXI RANK (Destination) -GPEMMBTA0112(1000XP1000P800050972)FROM DAVEYTON MAIN TAXI RANK LOAD,PROCEED STRAIGHT INTO EISELEN STREET,PROCEED STRAIGHT AND JOIN HEALD STREET,PROCEED STRAIGHT INTO DAVEYTON ROAD,TURN RIGHT INTO NEW MODDER ROAD,PROCEED STRAIGHT AND JOIN AMPHILL AVENUE,PROCEED STRAIGHT AND JOIN MAIN REEF ROAD,TURN LEFT INTO COMMISSIONER STREET,TURN RIGHT INTO DUNSWART TAXI RANK DROP OFF AND LOAD AND RETURN BACK SAME ROUTE TO DAVEYTON MAIN TAXI RANK.
- 7.1.1.2 BARCELONA TAXI RANK (Origin), DUNSWART STATION TAXI RANK (Destination) -GPEMMBTA0111(1000P81000J100050971)FROM BARCELONA TAXI RANK LOAD, PROCEED STRAIGHT INTO ETWATWA WEST TAXI RANK LOAD,PROCEED STRAIGHT INTO KOPIE MOTEBANG AVENUE,TURN RIGHT INTO HOLLFONTEIN ROAD,TURN RIGHT INTO N12,OFF RAMP INTO ATLAS ROAD, TURN RIGHT INTO COMMISIONER STREET,PROCEED STRAIGHT INTO DUNSWARD STATION TAXI RANK DROP OFF AND LOAD AND RETURN BACK SAME ROUTE TO BARCELONA TAXI RANK.
- 7.1.1.2 ETWATWA WEST TAXI RANK (Origin), HOSPITAL ROAD TAXI RANK (NORTHMEAD) (Destination) -GPEMMBTA0106A1(1001JI1000KP00051277)FROM BARCELONA TAXI RANK LOAD,PROCEED STRAIGHT INTO ETWATWA WEST TAXI RANK LOAD,PROCEED STRAIGHT INTO KOPIE MOTEBANG AVENUE,TURN RIGHT INTO HOLLFONTEIN ROAD,TURN RIGHT INTO N12,OFF RAMP INTO SNAKE ROAD,TURN RIGHT INTO PRETORIA ROAD,TURN LEFT INTO 11TH STREET,TURN RIGHT INTO O'LLERYMEIL STREET DROP- OFF AND LOAD,PROCEED STRAIGHT INTO STOCKROS STREET,DROP OFF AND LOAD,PROCEED STRAIGHT INTO HANNEKOM STREET DROP OFF AND LOAD ALONG THE ROUTE,PROCEED STRAIGHT INTO OAKS STREET DROP OFF AND LOAD ALONG THE ROUTE,PROCEED STRAIGHT INTO OFF ALONG THE ROUTE,PROCEED STRAIGHT INTO HOSPITAL ROAD DROP OFF,PROCEED STRAIGHT INTO WEBB STREET DROP OFF,PROCEED STRAIGHT INTO HOSPITAL ROAD TAXI RANK DROP OFF AND LOAD AND RETURN BACK SAME ROUTE TO ETWATWA WEST TAXI RANK.
- 7.1.1.2 ETWATWA EAST LASVEGAS TAXI RANK (Origin), DUNSWART STATION TAXI RANK (Destination) -GPEMMBTA0107(1001JI1000J200051278)FROM ETWATWA EAST LASVEGAS TAXI RANK LOAD,PROCEED STRAIGHT INTO EISELEN STREET,TURN RIGHT INTO MADIKIZELA STREET,PROCEED STRAIGHT AND TURN RIGHT INTO HOLLFONTEIN ROAD,TURN RIGHT INTO N12,OFF RAMP INTO ATLAS ROAD,TURN RIGHT INTO COMMISIONER STREET,PROCEED STRAIGHT INTO DUNSWARD STATION TAXI RANK DROP OFF AND LOAD AND RETURN BACK SAME ROUTE TO THWATHWA EAST LASVEGAS TAXI RANK.
- 7.1.1.3 BARCELONA TAXI RANK & ETWATWA WEST TAXI RANK (Origin), HOSPITAL ROAD TAXI RANK (FARAMEYER) (Destination) - GPEMMBTA0105A1(1000PD1000KP00051275)FROM BARCELONA TAXI RANK LOAD,PROCEED STRAIGHT INTO ETWATWA WEST TAXI RANK LOAD,PROCEED STRAIGHT INTO KOPIE MOTEBANG AVENUE,TURN RIGHT INTO HOLLFONTEIN ROAD,TURN RIGHT INTO N12,OFF RAMP INTO TOM JONES,TURN RIGHT INTO GREAT NORTH ROAD,TURN LEFT INTO MAIN STREET,TURN RIGHT INTO BAYLEY STREET,PROCEED STRAIGHT INTO SOUTHY STREET,PROCEED STRAIGHT INTO KEI ROAD,TURN LEFT INTO HOSPITAL ROAD TAXI RANK DROP OFF AND LOAD AND RETURN BACK SAME ROUTE TO THWATHWA EAST LASVEGAS TAXI RANK.
- 7.1.1.3 ETWATWA EAST LASVEGAS TAXI RANK (Origin), HOSPITAL ROAD TAXI RANK (NORTHMEAD) (Destination) -GPEMMBTA0106(1001JI1000KP00051276)FROM ETWATWA EAST LASVEGAS TAXI RANK LOAD,PROCEED STRAIGHT INTO EISELEN STREET, TURN RIGHT INTO MADIKIZELA STREET,TURN RIGHT INTO HOLLFONTEIN ROAD TURN RIGHT INTO N12,OFF RAMP INTO SNAKE ROAD ,TURN RIGHT INTO PRETORIA ROAD,TURN LEFT INTO 11TH STREET,TURN RIGHT INTO O'LLERYMEIL STREET DROP- OFF AND LOAD,PROCEED STRAIGHT INTO STOCKROS STREET,DROP OFF AND LOAD,PROCEED STRAIGHT INTO HANNEKOM STREET DROP OFF AND LOAD ALONG THE ROUTE,PROCEED STRAIGHT INTO OAKS STREET DROP OFF AND LOAD ALONG THE ROUTE,PROCEED STRAIGHT INTO GREAT NORTH ROAD DROP OFF ALONG THE ROUTE,PROCEED STRAIGHT INTO HOSPITAL ROAD DROP OFF,PROCEED STRAIGHT INTO WEBB STREET DROP OFF,PROCEED STRAIGHT INTO HOSPITAL ROAD TAXI RANK DROP OFF AND LOAD AND RETURN BACK SAME ROUTE TO ETWATWA EAST LASVEGAS TAXI RANK.

- 7.1.1.3 LAKESIDE TAXI RANK (Lake Side Mall) (Origin), SEYISO & EISELEN STREET TEMPORARY ALLOCATED TAXI RANK (DAVEYTON) (Destination) - GPEMMBTA0103A4(1000P21000P800051271)FROM TEMPORARY ALLOCATED TAXI RANK NEXT TO LAKESIDE MALL LOAD, TURN LEFT INTO VOORTREKKER STREET, TURN LEFT INTO KEMPSTON STREET, TURN RIGHT INTO WILLSTEAD STREET, TURN LEFT INTO PRINCESS STREET, PROCEED STRAIGHT AND JOIN NEW MODDE ROAD, TURN LEFT INTO DAVEYTON ROAD, PROCEED STRAIGHT INTO HEALD STREET DROP OFF AND LOAD, PROCEED STRAIGHT AND JOIN EISELEN STREET, TURN LEFT INTO MOCKE STREET DROP OFF AND LOAD, PROCEED STRAIGHT AND TURN LEFT INTO EISELEN STREET, PROCEED STRAIGHT INTO SEYISO AND EISELEN TEMPORARY ALLOCATED TAXI RANK DROP OFF AND LOAD, AND RETURN BACK SAME ROUTE TO LAKESIDE TAXI RANK.
- 7.1.1.3 SEYISO & EISELEN STREET TEMPORARY ALLOCATED TAXI RANK (DAVEYTON) (Origin), BENONI TRAFFIC CIRCLE CORNER OF LIVERPOOL, BIRNMINGHAM & READING STREET (Destination) GPEMMBTA0104(1000P81000XP00051273)FROM SEYISO & EISELEN TEMPORARY ALLOCATED TAXI RANK LOAD, TURN RIGHT INTO MOCKE STREET, TURN RIGHT5 INTO EISELEN STREET, PROCEED STRAIGHT INTO HEALD STREET, PROCEED STRAIGHT INTO DAVEYTON ROAD, TURN RIGHT INTO NEW MODDER ROAD, TURN RIGHT INTO AMPHILL AVENUE DROP OFF AND LOAD ALONG THE ROUTE, PROCEED STRAIGHT INTO KIMBOLTON ROAD DROP OFF ANHD LOAD ALONG THE ROUTE, PROCEED STRAIGHT INTO LUVERPOOL ROAD, TURN RIGHT INTO LUTON ROAD DROP OFF AND LOAD ALONG THE ROUTE, PROCEED STRAIGHT INTO LIVERPOOL ROAD, TURN RIGHT INTO LUTON ROAD DROP OFF AND LOAD ALONG THE ROUTE, PROCEED STRAIGHT AND TURN LEFT INTO BIRMINGHAM ROAD DROP OFF AND LOAD ALONG THE ROUTE PROCEED STRAIGHT INTO TURN LEFT INTO BIRMINGHAM ROAD DROP OFF AND LOAD ALONG THE ROUTE OR STRAIGHT INTO TURN LEFT INTO BIRMINGHAM AND READING STREET DROP OFF AND LOAD AND RETRUN BACK SAME ROUTE TO SEYISO & EISELEN TEMPORARY ALLOCATED TAXI RANK. ORIGIN & DESTINATION VISA VERSA???????
- 7.1.1.3 ETWATWA EAST LASVEGAS TAXI RANK (Origin), HOSPITAL ROAD TAXI RANK (FARAMEYER) (Destination) -GPEMMBTA0105(1001JI1000KP00051274)FROM ETWATWA EAST LASVEGAS TAXI RANK LOAD,PROCEED STRAIGHT EISELEN STREET,TURN RIGHT INTO MADIKIZELA STREET ,PROCEED STRAIGHT AND TURN RIGHT INTO HOLLFONTEIN ROAD,TURN RIGHT INTO N12,OFF RAMP INTO TOM JONES,TURN RIGHT INTO GREAT NORTH ROAD,TURN LEFT INTO MAIN STREET,TURN RIGHT INTO BAYLEY STREET,PROCEED STRAIGHT INTO SOUTH STREET,PROCEED STRAIGHT INTO KEI ROAD,TURN LEFT INTO HOSPITAL ROAD TAXI RANK DROP OFF AND LOAD AND RETURN BACK SAME ROUTE TO THWATHWA EAST LASVEGAS TAXI RANK.
- 7.1.1.3 ETWATWA WEST TAXI RANK (Origin), DUNSWART STATION TAXI RANK (Destination) -GPEMMBTA0107A1(1001JI1000J300051279)FROM BARCELONA TAXI RANK LOAD,PROCEED STRAIGHT INTO TWATWA WEST TAXI RANK LOAD,PROCEED STRAIGHT INTO KOPIE MOTEBANG AVENUE,TURN RIGHT INTO HOLLFONTEIN ROAD,TURN RIGHT INTO N12,OFF RAMP INTO ATLAS ROAD, TURN RIGHT INTO COMMISIONER STREET,PROCEED STRAIGHT INTO DUNSWARD STATION TAXI RANK DROP OFF AND LOAD AND RETURN BACK SAME ROUTE TO TWATWA WEST TAXI RANK.
- 7.1.1.3 DAVEYTON CENTRAL TAXI RANK (Origin), FARAMEYER HOSPITAL ROAD TAXI RANK (Destination) -GPEMMBTA0108(1000P81000KP00051280)FROM DAVEYTON CENTRAL TAXI RANK LOAD,PROCEED STRAIGHT INTO TURTON STREET,PROCEED STRAIGHT AND JOIN LURRIE ROAD,TURN LEFT INTO KERK STREET,PROCEED STRAIGHT INTO KINGSWAY ROAD, TURN RIGHT INTO PUTFONTEIN, PROCEED STRAIGHT INTO N12,TURN LEFT INTO TOM JONES STREET,TURN RIGHT INTO GREAT NORTH ROAD,TURN LEFT INTO MAIN ROAD,TURN RIGHT INTO BAILEY ROAD,PROCEED STRAIGHT AND JOIN MERCURY STREET,TURN RIGHT INTO SOUTHY STREET,PROCEED STRAIGHT INTO KEI STREET,PROCEED STRAIGHT INTO HOSPITAL ROAD TURN LEFT INTO HOSPITAL TAXI RANK DROP OFF AND LOAD AND RETURN BACK SAME ROUTE TO DAVEYTON CENTRAL TAXI RANK.
- 7.1.1.3 LAKESIDE TAXI RANK (Lake Side Mall) (Origin), NORTHMEAD TAXI RANK (Destination) -GPEMMBTA0109(1000P21000J400051281)FROM BENONI LAKESIDE TAXI RANK LOAD, PROCEED STRAIGHT INTO KEMPSTON STREET, TURN RIGHT INTO VOORTREKKER STREET, PROCEED STRAIGHT AND JOIN SEVENTH STREET, TURN RIGHT INTO WEBB STREET, PROCEED STRAIGHT AND JOIN HANNEKOM STREET, TURN LEFT INTO OAK STREET, PROCEED STRAIGHT AND JOIN BENONI ROAD, TURN RIGHT INTO QUEENSBERRY STREET DROP OFF AND LOAD, TURN LEFT AND TURN RIGHT INTO HIGH ROAD, PROCEED STRAIGHT INTO GREAT NORTH ROAD DROP OFF AND LOAD, TURN RIGHT INTO BAILEY STREET DROP OFF AND LOAD, PROCEED STRAIGHT INTO STOCKROSS STREET, PROCEED STRAIGHT INTO SOUTHY STREET DROP OFF AND LOAD, PROCEED STRAIGHT INTO MAIN ROAD, PROCEED STRAIGHT INTO NORTHMEAD TAXI RANK DROP OFF AND LOAD AND RETURN BACK SAME ROUTE BACK TO BENONI LAKESIDE TAXI RANK.
- 7.1.1.3 LAKESIDE TAXI RANK (Lake Side Mall) (Origin), FOURWAY STOP BP GARAGE TEMPORARY ALLOCATED TAXI RANK (BAPSFONTEIN) (Destination) - GPEMMBTA0110(1000P21000P800051282)FROM BENONI LAKESIDE TAXI RANK LOAD, TURN RIGHT INTO VOORTREKKER STREET, PROCEED AND JOIN SEVENTH STREET, TURN RIGHT INTO FIFTH STREET, TURN LEFT INTO PRETORIA ROAD, PROCEED STRAIGHT INTO BAPSFONTEIN FOURWAY STOP BP GARAGE TEMPORARY ALLOCATED TAXI RANK DROP OFF AND LOAD AND RETURN BACK SAME ROUTE TO BENONI LAKESIDE TAXI RANK.
- 7.1.1.3 BENONI STATION TAXI RANK (Origin), Groblersdal (Groblersdal) (Destination) -GPEMM(BTALD)0169(1000P15201NM10198865)FROM BENONI STATION TAXI RANK LOAD, TURN LEFT INTO LUTON ROAD, TURN LEFT INTO LIVERPOOL ROAD, TURN RIGHT INTO HARPUR AVENUE, TURN RIGHT INTO

VOORTREKKER STREET, TURN LEFT INTO R23, PROCEED STRAIGHT AND JOIN SNAKE ROAD, PROCEED STRAIGHT AND JOIN PRETORIA ROAD R25 (BAPSFONTEIN), PROCEED STRAIGHT AND PASS BRONKHORSPRUIT, PAS VERENA, PROCEED STRAIGHT AND PAASS DENNILTON . TURNRIGHTITNO R25, PROCEED STRAIGHT AND JOIN VAN RIEBEECK STREET, TURN RIGHT INTO VOORTREKKER STREET, TURN LEFT INTO KLIP STREET INTO GROBLERSDAL TAXI RANK DROP OFF AND LOAD AND RETURN BACK SAME ROUTE TO BENONI STATION TAXI RANK.

- 7.1.1.4 BENONI STATION TAXI RANK (Origin), Vryheid Taxi Rank (Destination) -
  - GPEMM(BTALD)1133(1000P12001A410198868)BENONI STATION TAXI RANK VRYHEID TAXI RANK FROM BENONI STATION TAXI RANK LOAD,TURN RIGHT INTO LUTON ROAD, TURN RIGHT INTO LIVERPOOL STREET, TURN LEFT INTO LANCASTER ROAD, TURN RIGHT INTO R23 HEIDELBURG ROAD,TURN LEFT INTO N3,TURN LEFT INTO R23,PROCEED STRAIGHT INTO BALFOUR ROAD,PROCEED STRAIGHT INTO STANDERTON,TURN RIGHT INTO WALTER SISULU DRIVE,TURN LEFT INTO DR. NELSON MANDELA DRIVE,RETURN BACK TO R23,PROCEED STRAIGHT INTO DAN PIENAAR STREET IN VOLKRUST,TURN LEFT INTO JOUBERT STREET, TURN RIGHT INTO LAINGSNEK STREET,PROCEED STRAIGHT INTO N11,PROCEED STRAIGHT AND TURN RIGHT INTO ALLEN STREET IN NEW CASTLE,INTO NEWCASTLE TAXI RANK MOP OFF,TURN LEFT INTO ALLEN STREET, PROCEED STRAIGHT AND JOIN N11, PROCEED STRAIGHT AND TURN LEFT INTO R621,PROCEED STRAIGHT INTO KARREL LANDMAN STREET,TURN LEFT INTO VICTORIA STREET,INTO DUNDEE TAXI RANK DROP OFF, PROCEED STRAIGHT INTO R34,PROCEED STRAIGHT AND PASS KNGSLEY,BLOODRIVER,PROCEED STRAIGHT INTO CHURH STREET,TURNLEFT INTO VRYHEID TAXI RANK DROP OFF AND LOAD AND RETURN BACK SAME ROUTE TO BENONI STATION TAXI RANK.
- 7.1.1.4 DAVEYTON CENTRAL TAXI RANK (Origin), Ermelo (Ermelo) (Destination) -GPEMM(BTALD)0140(1001JU82026010198869)FROM DAVEYTON CBD TAXI RANK LOAD,TURN RIGHT INTO EISELEN STREET,PROCEED STRAIGHT AND JOIN HEALD STREET, TURN RIGHT KINGSWAY ROAD, TURN LEFT INTO PAUL KRUGER ROAD R51,TURN LEFT INTO FOURTH STREET, TURN LEFT INTO ERMELO ROAD R29 ,PROCEED STRAIGHT AND PASS BETHAL N17 ,PROCEED STRAIGHT AND TURN RIGHT INTO ERMELO TAXI RANK DROP OFF AND LOAD AND RETURN BACK SAME ROUTE TO DAVEYTON CBD TAXI RANK.
- 7.1.1.4 DAVEYTON CENTRAL TAXI RANK (Origin), KING WILLIAMSTOWN TAXI RANK (Destination) -GPEMM(BTALD)1121(1001JU10024Q00198871)FROM DAVEYTON CBD TAXI RANK LOAD,TURN RIGHT INTO EISELEN STREET, PROCEED STRAIGHT INTO HEADLD STREET,TURN RIGHT INTO KINGSWAY ROAD,TURN LEFT INTO PAUL KRUGER ROAD R51, TURN LEFT INTO N1, TURN RIGHT INTO 12, PROCEED STRAIGHT AND PASS THE FOLLOWING TOWNS :SASOL, KROONSTAD, VENTERSBURG,WYNBURG,BLOEMFONTEIN, RIEDERSBURG,SMITHFIELD,ROUXVILLE,PROCEED STRAIGHT INTO ALIWAL NORTH, DROP OFF,PROCEED STRAIGHT INTO JAMESTOWN DROP OFF,PROCEED STRAIGHT INTO QUEENSTOWN DROP OFF, PROCEED STRAIGHT INTO CATHCART DROP OFF,PROCEED STRAIGHT INTO STUTTERHEIM DROP OFF,PROCEED STRAIGHT AND TURN RIGHT INTO R46,PROCEED STRAIGHT INTO KING WILLIAM STOWN, INTO KING WILLIAMSTOWN TAXI RANK DROP OFF AND LOAD AND RETURN BACK SAME ROUTE TO DAVEYTON CBD TAXI RANK .
- 7.1.1.4 DUNSWART STATION TAXI RANK (Origin), Dennilton (Greater Groblersdal Rural) (Destination) -GPEMM(BTALD)0145(1001JS5200UX10198863)FROM DUNSWART STATION TAXI RANK LOAD, TURN LEFT INTO COMMISIONER STREET,TURN RIGHT INTO MAIN REEF,PROCEED STRAIGHT INTO PRINCESS, PROCEED STRAIGHT AND JOIN NEW MODDER ROAD,TURN LEFT INTO SNAKE ROAD,INTO PRETORIA ROAD, PROCEED STRAIGHT INTO R25 (BAPSFONTEIN),PROCEED STRAIGHT AND PASS BRONKHORSTPRUIT,PROCEED STRAIGHT AND PASS VERENA DROP OFF ALONG THE ROUTE,PROCEED STRAIGHT INTO DENNILTON, TURN RIGHT INTO DENNILTON TAXI RANK DROP OFF AND LOAD AND RETURN SAME ROUTE TO DUNSWART STATION AXI RANK.
- 7.1.1.4 Daveyton Central (Daveyton Central) (Origin), Burgersfort Taxi Rank (Destination) -GPEMM(BTALD)0147(1000P85000ZA10198850)FROM DAVEYTON CBD TAXI RANK LOAD ,TURN RIGHT INTO EISELEN STREET,PROCEED STRAIGHT AND JOIN HEALD STREET, TURN RIGHT INTO KINGSWAY STREET, TURN LEFT INTO PAUL KRUGER ROAD R51, TURN LEFT INTO N12 WITBANK, PROCEED STRAIGHT AND JOIN N4,PROCEED STRAIGHT AND PASS TOLL GATE,TURN LEFT INTO VAN DYKSDRIFT,TURN RIGHT INTO HOSPITAL ROAD,PROCEED STRAIGHT INTO CHURCH STREET,TURN RIGHT INTO COWAN NTULI STREET,TURN LEFT INTO MEYER STREET,PROCEED STRAIGHT INTO R555,PROCEED STRAIGHT AND PASS STEELPOORT, TURN RIGHT INTO R555,TURN LEFT INTO BURGESFORT TAXI RANK DROP OFF AND LOAD AND RETURN BACK SAME ROUTE TO DAVEYTON CBD TAXI RANK.
- 7.1.1.4 BENONI STATION TAXI RANK (Origin), Piet Retief (Piet Retief) (Destination) -GPEMM(BTALD)0141(1000P18201I410198861)FROM BENONI STATION TAXI RANK LOAD, TURN LEFT INTO LUTON ROAD, TURN RIGHT INTO LIVERPOOL ROAD, TURN LEFT INTO LANCASTER ROAD, TURN LEFT INTO R23,TURN RIGHT INTO MAIN REEF ROAD, TURN RIGHT INTO R51,TURN LEFT INTO FOURTH STREET,TURN

LEFT INTO R29, ERMELO ROAD, PROCEED STRAIGHT AND PASS BETHAL N17, PROCEED STRAIGHT INTO ERMELLO R29, PROCEED STRAIGHT AND TURN RIGHT INTO PIET RETIEF, TURN RIGHT INTO VOORTREKKER STREET INTO PIET RETIEF TAXI RANK DROP OFF AND LOAD AND RETURN BACK SAME ROUTE TO BENONI STATION TAXI RANK.

- 7.1.1.4 Daveyton Central (Daveyton Central) (Origin), Bushbuckridge (Bushbuckridge Rural) (Destination) -GPEMM(BTALD)0144(1000P8820AMP10198781)FROM DAVEYTON CBD TAXI RANK LOAD ,TURN RIGHT INTO EISELEN STREET,PROCEED STRAIGHT AND JOIN HEALD STREET, TURN RIGHT INTO KINGSWAY STREET, TURN LEFT INTO PAUL KRUGER ROAD R51, TURN LEFT INTO N12 WITBANK, PROCEED STRAIGHT AND JOIN N4,TURN LEFT INTO R40 WHITE RIVER,DROP OFF ALONG THE ROUTE,PROCEED STRAIGHT WITH R40 TO HAZYVIEW DROP OFF,PROCEED STRAIGHT INTO PAULIAN DRO OFF,PROCEED STRAIGHT WITH R40 TO BUSHBUCKRIDGE TAXI RANK DROP OFF AND LOAD AND RETURN BACK SAME ROUTE TO DAVEYTON CBD TAXI RANK.
- 7.1.1.4 BENONI STATION TAXI RANK (Origin), Jane Furse Taxi rank(Ngwaritsi) (Destination) -GPEMM(BTALD)0143(1000P15000ZM10198782)FROM BENONI STATION RAXI RANK LOAD TURN LEFT INOT LUTON ROAD TURN RIGHT INTO LIVERPOOL ROAD TURN LEFT IOHARPUR STREET TURN RIGHT INO VOORTREEKEER TURN LEFT IO SNAKE ROAD PROCEED STRAIGHT ADNJOIN PRETORIA ROAD PROCEED STRAIGHT INO BAPSFONTEIN R25 PROCEED STRAIGHT INTO BRONKHORSTSPRUIT PROCEES INO DENNILTON PROCEED STRAIGHT INO GROBLESDAL PROCEED INTO STRAIGHT INO MOTETEMA PROCEED STRAIGHT INO TEFELKOP PROCEED STRAIGHT INTO MOSTERLOOS PROCEED STRAIGHT INO VLEISBOOM (MALAITA) PROCEED STRAIGHT INO NEBO PROCEED STRAIGHT INO GLENCOWIE PROCEED STRAIGHT INTO JANE FURSE TAXI RANK DROP OFF AND LOAD AND RETURN BACK SME ROUTE TO BENONI STATION TAXI RANK. KRUGER ROAD R51 TURN LEFT INTO N12 WITBANK PROCEED STRAIGHT AND JOIN N4 TURN LEFT INTO R40 WHIT RIVER DROP OFF ALONG THE ROUTE PROCEED STRAIGHT WITH R40 TO RETURN BACK SAME ROUTE TO DAVEYTON CBD TAXI RANK.
- 7.1.1.4 Daveyton Central (Daveyton Central) (Origin), Umtata Main Rank (Destination) -GPEMM(BTALD)0120(1000P830014B10198779)FROM DAVEYTON CBD TAXI RANK LOAD, TURN RIGHT INTO EISELEN STREET, PROCEED STRAIGHT INTO HEALD STREET, TURN RIGHT INTO KINGSWAY ROAD, TURN LEFT INTO PAUL KRUGER ROAD R51, TURN RIGHT INTO N12, TURN LEFT INTO N1, TURN RIGHT INTO 12, PROCEED STRAIGHT AND PASS THE FOLLOWING TOWNS SASOL, KROONSTAD, VENTERSBURG, WYNBURG, BLOEMFONTEIN, RIEDERSBURG, SMITHFIELD, ROUXVILLE, PROCEED STRAIGHT INTO ALIWAL NORTH, DROP OFF, PROCEED STRAIGHT INTO JAMESTOWN DROP OFF, PROCEED STRAIGHT INTO DODRECHT DROP OFF, PROCEED STRAIGHT INTO INDWE DROP OFF, PROCEED STRAIGHT INTO ELLIOT DROP OFF, PROCEED STRAIGHT INTO CALA DROP OFF, PROCEED STRAIGHT INTO ENGCOBO, DROP OFF, PROCEED STRAIGHT INTO UMTATA EAGLES TEMPORARY ALLOCATED TAXI RANK, DROP OFF AND LOD AND RETURN BACK SAME ROUTE TO DAVEYTON CBD TAXI RANK.
- 7.1.1.4 Daveyton Central (Daveyton Central) (Origin), Umtata Main Rank (Destination) -GPEMM(BTALD)0120A1(1000P830014B10198780)FROM DAVEYTON CBD TAXI RANK LOAD, TURN RIGHT INTO EISELEN STREET, PROCEED STRAIGHT INTO HEADLD STREET, TURN RIGHT INTO KINGSWAY ROAD, TURN LEFT INTO PAUL KRUGER ROAD R51, TURN RIGHT INTO N12, PROCEED STRAIGHT AND PASS HEIDELBURG, VILLIERS, WARDEN, HARRY SMITH, ESCOURT, MOOI RIVER, HOWICK, OFF RAMP INTO R99, TURN RIGHT INTO PIETERMARITZBURG, PROCEED STRAIGHT AMND PASS THE FOLLWING TOWNS RICHMOND, IXOPO, DROP OFF, PROCEED STRAIGHT AINOT UM, ZIMKHULU TAXI RANK DROP OFF, PROCEED STRAIGHT INTO KOKSTAD, DROP OFF, PROCEED STRAIGHT INTO MOUNT AYLIFF, DROP OFF, PROCEED STRAIGHT INTO MOUNT FRERE, DROP OFF, PROCEED STRAIGHT INTO QUMBU DROP OFF, PROCEED STRAIGHT INTO TSOLO DROP OFF, PROCEED STRAIGHT AND TURN RIGHT INTO MADEIRA STREET INTO EAGLES STREET TEMPORARY ALLOCATED TAXI RANK AND RETUIRN BACK SAME ROUTE TO DAVEYTTON CBD TAXI RANK.
- 7.1.1.5 Benoni Taxi Rank (Origin), Leporogong(Lebowakgomo) (Lepelle-Nkumpi Rural) (Destination) -GPEMM(BTALD)0138B(1000XP520ALB10198777)FROM BENONI STATION TAXI RANK LOAD,ITURN LEFT INTO LUTON ROAD,TURN LEFT INTO LIVERPOOL ROAD, TURN RIGHT INTO HAPUR AVENUE,TURN LEFT INTO BUNYAN STREET,PROCEED STRAIGHT AND JOIN GREAT NORTH, TURN RIGHT INTO HIGH ROAD,TURN RIGHT INTO R21,OFF-RAMP AND TURN RIGHT INTO N1, OFF-RAMP AND TURN RIGHT INTO SETTLERS, PROCEED STRAIGHT AND PASS ROADTAN, ZEBEDIELA, GROOTHOEK, TURN RIGHT TO LEBOWA-KGOMO, HABAKUK CHIKOANE TAXI RANK DROP OFF AND LOAD AND RETURN BACK SAME ROUTE TO BENONI STATION TAXI RANK.
- 7.1.1.5 BENONI STATION TAXI RANK (Origin), Kwamhlanga (Kwamahlanga) (Destination) -GPEMM(BTALD)0101(1000P18201D610198778)FROM BENONI STATION TAXI RANK LOAD, PROCEED STRAIGHT INTO LUTON ROAD, TURN LEFT INTO LIVERPOOL ROAD, TURN RIGHT INTO HARPUR AVENUE, TURN RIGHT INTO VOORTREKKER STREET, TURN LEFT INTO RANGEVIEW ROAD, PROCEED STRAIGHT AND JOIN SNAKE

ROAD, PROCEED STRAIGHT AND JOIN PRETORIA ROAD, PROCEED STRAIGHT AND JOIN R25, BAPSFONTEIN ROAD, TURN LEFT INTO R568, PROCEED STRAIGHT INTO EKANGALA DROP OFF ALONG THE ROUTE, PROCEED STRAIGHT INTO KWAMHLANGA DROP OFF ALONG THE ROUTE, PROCEED STRAIGHT AND TURN RIGHT INTO KWA MHLANGA TAXI RANK DROP OFF AND LOAD AND RETURN BACK SAME ROUTE TO BENONI STATION TAXI RANK.

7.1.1.5 BENONI STATION TAXI RANK (Origin), Polokwane Indian Centre Taxi rank (Destination) -GPEMM(BTA-LD)0137(1000P150023G10198710)BENONI STATION TAXI RANK TO POLOKWANE TAXI RANK FROM BENONI STATION TAXI RANK LOAD,TURN RIGHT INTO LUTON ROAD,TURN LEFT INTO LIVERPOOL STREET,TURN RIGHT INTO HARPUR STREET,TURN LEFT INTO BUNYAN STREET,PROCEED STRAIGHT AND JOIN GREAT NORTH,TURN RIGHT INTO HIGH ROAD,PROCEED STRAIGHT AND JOIN R23,TURN RIGHT INTO R21,OFF RAMP INTO NI NORTH,TURN LEFT INTO R101,PROCEED STRAIGHT AND PASS NABOOMSPRUIT,POTGIETERRUS,PROCEED STRAIGHT WITH R101, PROCEED STRAIGHT INTO POLOKWANE TOWNLANDS,TURN RIGHT INTO POLOKWANE TAXI RANK DROP OFF AND LOAD AND RETURN BACK SAME ROUTE TO BENONI STATION TAXI RANK.

7.1.1.5 DAVEYTON MAIN TAXI RANK (Origin), Graskop (Graskop) (Destination) -GPEMM(BTALD)0159(1001K08200XO10225148)FROM DAVEYTON TAXI RANK TO MATIBIDI TAXI RANK.

## FORWARD JOURNEY:

FROM DAVEYTON MAIN TAXI RANK, DAVEYTON, DISTRICT BENONI IN EKURHULENI METROPOLITAN MUNICIPALITY AT GAUTENG PROVINCE, PROCEED TO HEALD STREET, TURN LEFT INTO KINGSWAY AND CONTINUE WITH KINGSWAY TO THE R22 ON-RAMP. PROCEED ALONG THE R22 TO WITBANK WHERE THE R22 BECOMES THE N4. CONTINUE ON THE N4 VIA MIDDLEBURG TO BELFAST. AT BELFAST TURN ONTO THE R540 TO LYDENBURG AT LYDENBURG TURN ONTO THE R36 AND TRAVEL VIA OHRIGSTAD TO MOGABA WHERETHE VEHILCE WILL TURN ONTO R532 AND TRAVEL TO 96 MATIBIDI LOCATION, SITUATED ON ELANDSFONTEIN 435, DISTRUCT PLIGRIMS REST IN MPUMALANGA PROVINCE.

#### **RETURN JOURNEY:**

FROM 96 MATIBIDI LOCATION, SITUATED ON ELANDSFONTEIN 435 DISTRICT PILGRIMS REST, THE VEHICLE WILL TRAVEL ALONG R532 TO MOGABA AND THEN TURN ONTO THE R36 AND TRAVEL VIA OHRIGSTAD TO LYDENBURG AT LYDENBURG THE VEHICLE WILL TURN ONTO THE R540 AND TRAVEL TO BELFAST AT BELFAST CONTINUE ON THE N4 VIA MIDDLEBURG PROCEED ALONG N4 TO WITBANK WHERE THE N4 BECOMES THE R22 TAKE THE R22 OFF-RAMP AND TRAVEL TO KINGSWAY AND CONTINUE WITH KINGSWAY TURNING RIGHT INTO HEALD STREET AND PROCEED TO DAVEYTON MAIN TAXI RANK, DAVEYTON DISTRICT BENONI AT EKURHULENI METROPOLITAN MUNICIPALITY IN GAUTENG PROVINCE.

- 7.1.1.5 DAVEYTON MAIN TAXI RANK (Origin), PRETORIA LONG DISTANCE TAX RANK (Destination) -GPEMMBTA0156(1000P81001FJ10051306)FROM DAVEYTON TAXI RANK LOAD,PROCEED STRAIGHT INTO EISELEN STREET,TURN LEFT INTO TURTON STREET,PROCEED STRAIGHT INTO LURRIE ROAD,TURN RIGHT INTO KERK STREET,TURN LEFT INTO GELDENHUIS STREET R32,PROCEED STRAIGHT INTO BIRCH ROAD,PROCEED STRAIGHT AND JOIN ELMA ROAD,PROCEED STRAIGHT AND JOIN THIRD STREET,TURN RIGHT INTO R23,TURN RIGHT INTO R21,PROCEED STRAIGHT INTO MANDELA DRIVE,TURN LEFT INTO BOSMAN STREET,PROCEED STRAIGHT INTO PRETORIA LONG DISTANCE TAXI RANK DROP OFF AND LOAD,AND RETURN BACK SAME ROUTE TO DAVEYTON TAXI RANK.
- 7.1.1.5 DAVEYTON CENTRAL TAXI RANK (Origin), ETWATWA EAST LASVEGAS TAXI RANK (Destination) -GPEMMBTA0158(1000P61001JI00051307)FROM DAVEYTON MAIN TAXI RANK LOAD, TURN LEFT INTO EISELEN STREET,TURN RIGHT INTO EISELEN STREET,TURN LEFT INTO KOPPIE MOTIBANG STREET DROP OFF AND LOAD,PROCEED STRAIGHT INTO LONDON CITY STREET DROP OFF AND LOAD,TURN LEFT INTO NGUNGUNYANE STREET DROP OFF AND LOD,TURN RIGHT ITO EMPILWENI STREET DROP OFF AND LOAD,PROCEED STRAIGHT INTO STATION STREET DROP OFF AND LOAD,TURN LEFT INTO EISELEN STREET DROP OFF AND LOAD,TURN LEFT INTO CHRIS HANI DRIVE DROP OFF AND LOAD, TURN RIGHT INTO MADIKIZELA ROAD DROP OFF AND LOAD,TURN RIGHT INTO GUINEA FOUL STREET DROP OFF AND LOAD,PROCEED STRAIGHT INTO MAIN STREET DROP OFF AND LOAD,TURN LEFT INTO EISELEN STREET DROP OFF AND LOAD TURN RIGHT INTO MAIN STREET DROP OFF AND LOAD,TURN LEFT INTO EISELEN STREET DROP OFF AND LOAD TURN RIGHT INTO MAIN STREET DROP OFF AND LOAD,TURN LEFT INTO EISELEN STREET DROP OFF AND LOAD TURN RIGHT INTO ETWATWA EAST (LASVEGAS) TAXI RANK DROP OFF AND LOAD AND RETURN BACK SAME ROUTE TO DAVEYTON MAIN TAXI RANK.
- 7.1.1.5 MAHAMBA TAXI RANK (Origin), KINGSWAY TAXI RANK (Destination) -GPEMMBTA0154(1000BX1000P500051304)FROM APEX INDUSTRIAL TEMPORARY ALLOCATED TAXI RANK LOAD, PROCEED STRAIGHT INTO APEX STREET, TURN RIGHT INTO DE TROIT ROAD, PROCEED STRAIGHT INTO APEX ROAD, TURN LEFT INTO MAIN REEF ROAD, TURN RIGHT INTO R29, TURN LEFT INTO R51 DROP OFF AND LOAD, TURN LEFT INTO KINGSWAY TAXI RANK DROP OFF AND LOAD AND RETURN BACK SAME ROUTE TO APEX INDUSTRIAL TEMPORARY ALLOCATED TAXI RANK.,
- 7.1.1.5 BARCELONA TAXI RANK (Origin), RYNFIELD TEMPORARY ALLOCATED TAXI RANK (Destination) -

GPEMMBTA0155(1000PD1203E900051305)FROM BARCELONA TAXI RANK LOAD, PROCEED STRAIGHT INTO MORGAN MTEBATEBA ROAD, PROCEED STRAIGHT INTO DURANT ROAD, PROCEED STRAIGHT INTO SPRINGS ROAD DROP OFF AND LOAD, TURN LEFT INTO PRETORIA ROAD DROP OFF AND LOAD, PROCEED STRAIGHT INTO HASSIE PARK IN RYNFIELD DROP OFF AND LOAD AND RETURN BACK SAME ROUTE TO BARCELONA TAXI RANK.

- 7.1.1.5 NORTHMEAD MALL TAXI RANK (Origin), DAVEYTON MAIN TAXI RANK (Destination) -GPEMMBTA0139(1000J41000P800051300)FROM NORTHMEAD MALL TAXI RANK LOAD, PROCEED STRAIGHT INTO SECOND STREET, TURN LEFT INTO FIFTH STREET, TURN RIGHT INTO SNAKE ROAD, TURN LEFT INTO N12, OFF-RAMP AND TURN LEFT INTO R51 PAUL KRUGER ROAD, TURN RIGHT INTO KINGSWAY ROAD, TURN LEFT INTO HEALD ROAD DROP OFF AND LOAD, TURN LEFT INTO PASWANE STREET DROP OFF AND LOAD, TURN LEFT INTO NGOMANE STREET DROP OFF AND LOAD, TURN RIGHT INTO SEHOKO STREET DROP OFF AND LOAD.PROCEED STRAIGHT INTO SIGALO STREET DROP OFF AND LOAD ALONG THE ROUTE.PROCEED STRAIGHT INTO TONGA STREET DROP 0FF ALONG THE ROUTE , PROCEED STRAIGHT INTO RAMZA STREET DROP OFF AND LOAD ALONG THE ROUTE, PROCEED STRAIGHT INTO DUNGENI STREET DROP OFF AND LOAD ALONG THE ROUTE TURN RIGHT INTO GUMEDE STREETDROP OFF AND LOAD ALONG THE ROUTE PROCEED STRAIGHT INTO TURTON STREET DROP OFF AND LOAD, PROCEED STRAIGHT INTO MOCKE STREET DROP OFF AND LOAD ALONG THE ROUTE, PROCEED STRAIGHT INTO EISELEN STREET DROP OFF AND LOAD, TURN RIGHT INTO SEYISO STREET DROP OFF AND LOAD, TURN RIGHT INTO MOLOKO STREET DROP OFF AND LOAD, TURN RIGHT INTO INAMA STREET DROP OFF AND LOAD, TURN LEFT INTO EISELEN STREET DROP OFF AND LOAD ALONG THE ROUTE, PROCEED STRAIGHT INTO DAVEYTON MAIN TAXI RANK DROP OFF AND LOAD AND RETURN BACK SAME ROUTE TO NORTHMEAD MALL TAXI RANK.
- 7.1.1.5 DAVEYTON MAIN TAXI RANK (Origin), SPRINGS STATION MAIN TAXI RANK (Destination) -GPEMMBTA0142(1000P81000OS00051301)FROM DAVEYTON STATION TAXI RANK LOAD,TURN RIGHT INTO EISELEN STREET, PROCEED STRAIGHT INTO HEALD ROAD,TURN RIGHT INTO KINGSWAY ROAD,TURN LEFT INTO R51 PAUL KRUGER ROAD,TURN LEFT INTO FOURTH AVENUE DROP OFF AND LOAD,TURN RIGHT INTO FIRST AVENUE DROP OFF AND LOAD,TURN LEFT INTO FIRST STREET DROP OFF AND LOAD,PROCEED STRAIGHT INTO SPRINGS STATION TAXI RANK DROP OFF AND LOAD AND RETURN BACK SAME ROUTE TO DAVEYTON MAIN TAXI RANK.
- 7.1.1.6 DUNSWART STATION TAXI RANK (Origin), KINGSWAY TAXI RANK (Destination) -GPEMMBTA0151(1000J31000P500051302)FROM DUNSWART STATION TAXI RANK LOAD, TURN LEFT INTO LINCOLN STREET, TURN RIGHT INTO BENLEY STREET, TURN LEFT INTO READING ROAD, TURN LEFT INTO LANCASTER STREET, TURN LEFT INTO R23, TURN RIGHT INTO MAIN REEF ROAD, TURN LEFT INTO R29, TURN LEFT INTO R51, DROP OFF AND LOAD, TURN LEFT INTO KINGSWAY TAXI RANK DROP OFF LOAD AND RETURN BACK SAME ROUTE TO DUNSWART STATION TAXI RANK.
- 7.1.1.6 ACTONVILLE CIRCLE TAXI RANK (Origin), KINGSWAY TAXI RANK (Destination) -GPEMMBTA0153(1000BW1000P500051303)FROM ACTONVILLE CIRCLE TAXI RANK LOAD,PROCEED STRAIGHT INTO READING ROAD,TURN LEFT INTO LANCASTER ROAD,TURN LEFT INTO R23,TURN RTGHT INTO MAIN REEF ROAD,TURN LOEFT INTO R29,TURN LEFT INTO R51, DROP OFF AND LOAD,TURN LEFT INTO KINGSWAY TAXI RANK DROP OFF AND LOAD AND RETURN BACK SAME ROUTE TO ACTONVILLE CIRCLE TAXI RANK.
- 7.1.1.6 LAS VEGAS TAXI RANK (ETWATWA) (Origin), ATLAS TAXI RANK (Destination) -GPEMMBTA0135(1000PE1205LI00051298)FROM LASVEGAS TAXI RANK(ETWATWA) LOAD, TURN LEFT INTO EISELEN STREET, TURN RIGHT INTO MADIKIZELA STREET, TURN RIGHT INTO HOLLFONTEIN ROAD, TURN RIGHT INTO N12, OFF RAMP AND TURN RIGHT INTO ATLAS ROAD DROP OFF AND LOAD, TURN RIGHT INTO FINCH ROAD, TURN LEFT INTO FINCH ROADAT ATLAS TAXI RANK DROP OFF AND LOAD AND RETURN BACK SAME ROUTE TO LASVEGAS TAXI RANK(ETWATWA).
- 7.1.1.6 DAVEYTON MAIN TAXI RANK (Origin), MAMELODI DENNEBOOM TAXI RANK (Destination) -GPEMMBTA0136(1000P81000PM10051299)FROM DAVEYTON MAIN TAXI RANK LOAD,TURN LEFT INTO EISELEN STREET,TURN LEFT INTO TURTON STREET PROCEED STRAIGHT AND JOIN LURRIE ROAD,TURN RIGHT INTO KERK STREET,TURN LEFT INTO GELDENHUIS ROAD,TURN RIGHT INTO R25 BAPSFONTEIN ROAD,TURN LEFT INTO WAPADRAND LYNWOOD ROAD,PROCEED STRAIGHT INTO SIMON VERMOOD ROAD,TURN RIGHT INTO WATLOO ROAD TURN RIGHT INTO TSAMAYA ROAD,TURN RIGHT INTO MAMELODI DENNEBOOM TAXI RANK DROP 0FF AND LOAD AND RETURN BACK SAME TO DAVEYTON MAIN TAXI RANK.
- 7.1.1.6 ETWATWA WEST TAXI RANK (Origin), BENONI TRAFFIC CIRCLE CORNER OF LIVERPOOL, BIRNMINGHAM & READING STREET (Destination) GPEMMBTA0116A1(1001JI1000XP00051288)FROM BARCELONA TAXI RANK LOAD,PROCEED STRAIGHT INTO ETWATWA WEST TAXI RANK LOAD,PROCEED STRAIGHT INTO KOPIE MOTEBANG AVENUE,TURN RIGHT INTO HOLLFONTEIN ROAD,TURN RIGHT INTO N12,OFF RAMP INTO TOM JONES,TURN RIGHT INTO HARPUR STREET DROP OFF AND LOAD,TURN LEFT INTO LIVERPOOL STREET DROP OFF AND LOAD ,TURN LEFT INTO BIRMINGHAM ROAD DROP OFF AND LOAD,PROCEED STRAIGHT INTO BIRMINGHAM ROAD DROP OFF AND LOAD,PROCEED STRAIGHT INTO TRAFFIC CIRCLE AT BIRMINGHAM,LIVERPOOL AND READING STREET DROP OFF AND LOAD AND RETURN BACK SAME ROUTE TO ETWATWA WEST TAXI RANK.

7.1.) Proposed List of Routes7.1.1.) Minibus taxi-type service

- 7.1.1.6 ETWATWA WEST TAXI RANK (Origin), BENONI TRAFFIC CIRCLE CORNER OF LIVERPOOL, BIRNMINGHAM & READING STREET (Destination) GPEMMBTA0116A2(1001JI1000XP00051289)FROM BARCELONA TAXI RANK LOAD,PROCEED STRAIGHT INTO ETWATWA WEST TAXI RANK LOAD,PROCEED STRAIGHT INTO KOPIE MOTEBANG AVENUE,TURN RIGHT INTO HOLLFONTEIN ROAD,TURN RIGHT INTO N12,OFF RAMP INTO SNAKE ROAD,TURN RIGHT INTO NEW MODDER ROAD,PROCEED STRAIGHT AND JOIN AMPHILL ROAD DROP OFF AND LOAD, TURN LEFT INTO KIMBOLTON ROAD DROP OFF AND LOAD,PROCEED STRAIGHT AND JOIN LIVERPOOL ROAD,TURN RIGHT INTO LURTON ROAD DROP OFF AND LOAD,TURN LEFT INTO BIRMINGHAM ROAD DROP OFF AND LOAD,PROCEED STRAIGHT INTO BIRMINGHAM ROAD DROP OFF AND LOAD,ROCEED STRAIGHT INTO BIRMINGHAM,LIVERPOOL AND READING STREET DROP OFF AND LOAD AND RETURN BACK SAME ROUTE TO ETWATWA WEST TAXI RANK.
- 7.1.1.6 DUNSWART STATION TAXI RANK (Origin), SIYABUSWA TAXI RANK (Destination) -GPEMM(BTALD)0166(1001JS10024O10198864)FROM DUNSWART STATION TAXI RANK LOAD, TURN LEFT COMMISSIONER STREET, TURN RIGHT INTO MAIN REEF ROAD PROCEED STRAIGHT AND JOIN PRINCESS AVENUE, PROCEED STRAIGHT AND JOIN NEW MODDER ROAD,TURN LEFT INTO SNAKE ROAD,PROCEED STRAIGHT AND JOIN PRETORIA ROAD, PROCEED STRAIGHT AND JOIN BAPSFONTAIN R25, TURN LEFT INTO EKANDUSTRIA R568,PROCEED STRAIGHT AND PASS KWA-MHLANGA, PROCEED STRAIGHT AND PASS VAALBANK TURN RIGHT INTO MAPHOHLA INTO SIYABUSWA TAXI RANK DROP OFF AND LOAD AND RETURN BACK SAME ROUTE TO DUNSWART STATION TAXI RANK.

1) AOGPGP01254	20 2) SAZISO HAMILTON MAJOLA	3) 311 EMANDELENI, WATTVILLE, BENONI, 1501
0	7708055923081	Benoni Taxi Association
<ol><li>not available</li></ol>	New OL	5) 1 x 15 (Seating)
6)		Gazette Number: EKU - New App 31 (10 Sep 2018)

- 7.1.1.1. LAKESIDE TAXI RANK (Lake Side Mall) (Origin), FOURWAY STOP BP GARAGE TEMPORARY ALLOCATED TAXI RANK (BAPSFONTEIN) (Destination) - GPEMMBTA0110(1000P21000P800051282)FROM BENONI LAKESIDE TAXI RANK LOAD, TURN RIGHT INTO VOORTREKKER STREET, PROCEED AND JOIN SEVENTH STREET, TURN RIGHT INTO FIFTH STREET, TURN LEFT INTO PRETORIA ROAD, PROCEED STRAIGHT INTO BAPSFONTEIN FOURWAY STOP BP GARAGE TEMPORARY ALLOCATED TAXI RANK DROP OFF AND LOAD AND RETURN BACK SAME ROUTE TO BENONI LAKESIDE TAXI RANK.
- 7.1.1.2. LAKESIDE TAXI RANK (Lake Side Mall) (Origin), NORTHMEAD TAXI RANK (Destination) -GPEMMBTA0109(1000P21000J400051281)FROM BENONI LAKESIDE TAXI RANK LOAD, PROCEED STRAIGHT INTO KEMPSTON STREET, TURN RIGHT INTO VOORTREKKER STREET, PROCEED STRAIGHT AND JOIN SEVENTH STREET, TURN RIGHT INTO WEBB STREET, PROCEED STRAIGHT AND JOIN HANNEKOM STREET, TURN LEFT INTO OAK STREET, PROCEED STRAIGHT AND JOIN BENONI ROAD, TURN RIGHT INTO QUEENSBERRY STREET DROP OFF AND LOAD, TURN LEFT AND TURN RIGHT INTO HIGH ROAD ,PROCEED STRAIGHT INTO GREAT NORTH ROAD DROP OFF AND LOAD, TURN RIGHT INTO BAILEY STREET DROP OFF AND LOAD, PROCEED STRAIGHT INTO STOCKROSS STREET, PROCEED STRAIGHT INTO SOUTHY STREET DROP OFF AND LOAD, PROCEED STRAIGHT INTO MAIN ROAD ,PROCEED STRAIGHT INTO NORTHMEAD TAXI RANK DROP OFF AND LOAD AND RETURN BACK SAME ROUTE BACK TO BENONI LAKESIDE TAXI RANK.
- 7.1.1.3. DAVEYTON CENTRAL TAXI RANK (Origin), FARAMEYER HOSPITAL ROAD TAXI RANK (Destination) -GPEMMBTA0108(1000P81000KP00051280)FROM DAVEYTON CENTRAL TAXI RANK LOAD, PROCEED STRAIGHT INTO TURTON STREET, PROCEED STRAIGHT AND JOIN LURRIE ROAD, TURN LEFT INTO KERK STREET, PROCEED STRAIGHT INTO KINGSWAY ROAD, TURN RIGHT INTO PUTFONTEIN, PROCEED STRAIGHT INTO N12, TURN LEFT INTO TOM JONES STREET, TURN RIGHT INTO GREAT NORTH ROAD, TURN LEFT INTO MAIN ROAD, TURN RIGHT INTO BAILEY ROAD, PROCEED STRAIGHT AND JOIN MERCURY STREET, TURN RIGHT INTO SOUTHY STREET, PROCEED STRAIGHT INTO KEI STREET, PROCEED STRAIGHT INTO HOSPITAL ROAD TURN LEFT INTO HOSPITAL TAXI RANK DROP OFF AND LOAD AND RETURN BACK SAME ROUTE TO DAVEYTON CENTRAL TAXI RANK.
- 7.1.1.4. ETWATWA EAST LASVEGAS TAXI RANK (Origin), HOSPITAL ROAD TAXI RANK (FARAMEYER) (Destination) -GPEMMBTA0105(1001JI1000KP00051274)FROM ETWATWA EAST LASVEGAS TAXI RANK LOAD,PROCEED STRAIGHT EISELEN STREET,TURN RIGHT INTO MADIKIZELA STREET ,PROCEED STRAIGHT AND TURN RIGHT INTO HOLLFONTEIN ROAD,TURN RIGHT INTO N12,OFF RAMP INTO TOM JONES,TURN RIGHT INTO GREAT NORTH ROAD,TURN LEFT INTO MAIN STREET,TURN RIGHT INTO BAYLEY STREET,PROCEED STRAIGHT INTO SOUTH STREET,PROCEED STRAIGHT INTO KEI ROAD,TURN LEFT INTO HOSPITAL ROAD TAXI RANK DROP OFF AND LOAD AND RETURN BACK SAME ROUTE TO THWATHWA EAST LASVEGAS TAXI RANK.
- 7.1.1.5. SEYISO & EISELEN STREET TEMPORARY ALLOCATED TAXI RANK (DAVEYTON) (Origin), BENONI TRAFFIC CIRCLE CORNER OF LIVERPOOL, BIRNMINGHAM & READING STREET (Destination) -

GPEMMBTA0104(1000P81000XP00051273)FROM SEYISO & EISELEN TEMPORARY ALLOCATED TAXI RANK LOAD, TURN RIGHT INTO MOCKE STREET, TURN RIGHT5 INTO EISELEN STREET, PROCEED STRAIGHT INTO HEALD STREET, PROCEED STRAIGHT INTO DAVEYTON ROAD, TURN RIGHT INTO NEW MODDER ROAD, TURN RIGHT INTO AMPHILL AVENUE DROP OFF AND LOAD ALONG THE ROUTE, PROCEED STRAIGHT INTO KIMBOLTON ROAD DROP OFF ANHD LOAD ALONG THE ROUTE, PROCEED STRAIGHT INTO LIVERPOOL ROAD, TURN RIGHT INTO LUTON ROAD DROP OFF AN DLOAD ALONG THE ROUTE, PROCEED STRAIGHT AND TURN LEFT INTO BIRMINGHAM ROAD DROP OFF AND LOAD, PROCEED STRAIGHT INTO TRAFRIC CIRCLE CORNER OF LIVERPOOL, BIRMINGHSAM AND READING STREET DROP OFF AND LOAD AND RETRUN BACK SAME ROUTE TO SEYISO & EISELEN TEMPORARY ALLOCATED TAXI RANK. ORIGIN & DESTINATION VISA VERSA????????

- 7.1.1.6. ETWATWA EAST LASVEGAS TAXI RANK (Origin), HOSPITAL ROAD TAXI RANK (NORTHMEAD) (Destination) -GPEMMBTA0106(1001JI1000KP00051276)FROM ETWATWA EAST LASVEGAS TAXI RANK LOAD,PROCEED STRAIGHT INTO EISELEN STREET, TURN RIGHT INTO MADIKIZELA STREET,TURN RIGHT INTO HOLLFONTEIN ROAD TURN RIGHT INTO N12,OFF RAMP INTO SNAKE ROAD ,TURN RIGHT INTO PRETORIA ROAD,TURN LEFT INTO 11TH STREET,TURN RIGHT INTO O'LLERYMEIL STREET DROP- OFF AND LOAD,PROCEED STRAIGHT INTO STOCKROS STREET,DROP OFF AND LOAD,PROCEED STRAIGHT INTO HANNEKOM STREET DROP OFF AND LOAD ALONG THE ROUTE,PROCEED STRAIGHT INTO OAKS STREET DROP OFF AND LOAD ALONG THE ROUTE,PROCEED STRAIGHT INTO GREAT NORTH ROAD DROP OFF ALONG THE ROUTE,PROCEED STRAIGHT INTO HOSPITAL ROAD DROP OFF,PROCEED STRAIGHT INTO WEBB STREET DROP OFF,PROCEED STRAIGHT INTO HOSPITAL ROAD TAXI RANK DROP OFF AND LOAD AND RETURN BACK SAME ROUTE TO ETWATWA EAST LASVEGAS TAXI RANK.
- 7.1.1.7. BARCELONA TAXI RANK & ETWATWA WEST TAXI RANK (Origin), HOSPITAL ROAD TAXI RANK (FARAMEYER) (Destination) - GPEMMBTA0105A1(1000PD1000KP00051275)FROM BARCELONA TAXI RANK LOAD,PROCEED STRAIGHT INTO ETWATWA WEST TAXI RANK LOAD,PROCEED STRAIGHT INTO KOPIE MOTEBANG AVENUE,TURN RIGHT INTO HOLLFONTEIN ROAD,TURN RIGHT INTO N12,OFF RAMP INTO TOM JONES,TURN RIGHT INTO GREAT NORTH ROAD,TURN LEFT INTO MAIN STREET,TURN RIGHT INTO BAYLEY STREET,PROCEED STRAIGHT INTO SOUTHY STREET,PROCEED STRAIGHT INTO KEI ROAD,TURN LEFT INTO HOSPITAL ROAD TAXI RANK DROP OFF AND LOAD AND RETURN BACK SAME ROUTE TO THWATHWA EAST LASVEGAS TAXI RANK.
- 7.1.1.8. ETWATWA EAST LASVEGAS TAXI RANK (Origin), DUNSWART STATION TAXI RANK (Destination) -GPEMMBTA0107(1001JI1000J200051278)FROM ETWATWA EAST LASVEGAS TAXI RANK LOAD,PROCEED STRAIGHT INTO EISELEN STREET,TURN RIGHT INTO MADIKIZELA STREET ,PROCEED STRAIGHT AND TURN RIGHT INTO HOLLFONTEIN ROAD,TURN RIGHT INTO N12,OFF RAMP INTO ATLAS ROAD,TURN RIGHT INTO COMMISIONER STREET,PROCEED STRAIGHT INTO DUNSWARD STATION TAXI RANK DROP OFF AND LOAD AND RETURN BACK SAME ROUTE TO THWATHWA EAST LASVEGAS TAXI RANK.
- 7.1.1.9. ETWATWA WEST TAXI RANK (Origin), DUNSWART STATION TAXI RANK (Destination) -GPEMMBTA0107A1(1001JI1000J300051279)FROM BARCELONA TAXI RANK LOAD,PROCEED STRAIGHT INTO TWATWA WEST TAXI RANK LOAD,PROCEED STRAIGHT INTO KOPIE MOTEBANG AVENUE,TURN RIGHT INTO HOLLFONTEIN ROAD,TURN RIGHT INTO N12,OFF RAMP INTO ATLAS ROAD, TURN RIGHT INTO COMMISIONER STREET,PROCEED STRAIGHT INTO DUNSWARD STATION TAXI RANK DROP OFF AND LOAD AND RETURN BACK SAME ROUTE TO TWATWA WEST TAXI RANK.
- 7.1.1.1 ETWATWA WEST TAXI RANK (Origin), HOSPITAL ROAD TAXI RANK (NORTHMEAD) (Destination) -GPEMMBTA0106A1(1001JI1000KP00051277)FROM BARCELONA TAXI RANK LOAD,PROCEED STRAIGHT INTO ETWATWA WEST TAXI RANK LOAD,PROCEED STRAIGHT INTO KOPIE MOTEBANG AVENUE,TURN RIGHT INTO HOLLFONTEIN ROAD,TURN RIGHT INTO N12,OFF RAMP INTO SNAKE ROAD,TURN RIGHT INTO PRETORIA ROAD,TURN LEFT INTO 11TH STREET,TURN RIGHT INTO O'LLERYMEIL STREET DROP- OFF AND LOAD,PROCEED STRAIGHT INTO STOCKROS STREET,DROP OFF AND LOAD,PROCEED STRAIGHT INTO HANNEKOM STREET DROP OFF AND LOAD ALONG THE ROUTE,PROCEED STRAIGHT INTO OAKS STREET DROP OFF AND LOAD ALONG THE ROUTE,PROCEED STRAIGHT INTO OAKS STREET DROP OFF AND LOAD ALONG THE ROUTE,PROCEED STRAIGHT INTO OFF ALONG THE ROUTE,PROCEED STRAIGHT INTO HOSPITAL ROAD DROP OFF,PROCEED STRAIGHT INTO WEBB STREET DROP OFF,PROCEED STRAIGHT INTO HOSPITAL ROAD TAXI RANK DROP OFF AND LOAD AND RETURN BACK SAME ROUTE TO ETWATWA WEST TAXI RANK.
- 7.1.1.1 BARCELONA TAXI RANK (Origin), DUNSWART STATION TAXI RANK (Destination) -GPEMMBTA0111(1000P81000J100050971)FROM BARCELONA TAXI RANK LOAD, PROCEED STRAIGHT INTO ETWATWA WEST TAXI RANK LOAD,PROCEED STRAIGHT INTO KOPIE MOTEBANG AVENUE,TURN RIGHT INTO HOLLFONTEIN ROAD,TURN RIGHT INTO N12,OFF RAMP INTO ATLAS ROAD, TURN RIGHT INTO COMMISIONER STREET,PROCEED STRAIGHT INTO DUNSWARD STATION TAXI RANK DROP OFF AND LOAD AND RETURN BACK SAME ROUTE TO BARCELONA TAXI RANK.
- 7.1.1.1 BENONI MARKET TAXI RANK (Origin), MAMKELI STREET TEMPORARY ALLOCATED TAXI RANK (WATTVILLE) (Destination) - GPEMMBTA0115(1000XP1000P100050973)FROM BENONI MARKET TAXI RANK LOAD, TURN RIGHT INTO LURTON ROAD, TURN LEFT INTO BIRMINGHAM ROAD, TURN RIGHT INTO READING ROAD, PROCEED STRAIGHT AND JOIN MABUYA STREET DROP OFF AND LOAD, TURN LEFT INTO DUBE STREET DROP OFF AND LOAD, PROCEED STRAIGHT AND TURN RIGHT INTO XABA STREET DROP OFF AND LOAD, PROCEED STRAIGHT 167

INTO MAMKELI STREET DROP OFF AND LOAD AND RETURN BACK SAME ROUTE TO BENONI MARKET TAXI RANK.

- 7.1.1.1 DAVEYTON MAIN TAXI RANK (Origin), DUNSWART STATION TAXI RANK (Destination) -GPEMMBTA0112(1000XP1000P800050972)FROM DAVEYTON MAIN TAXI RANK LOAD,PROCEED STRAIGHT INTO EISELEN STREET,PROCEED STRAIGHT AND JOIN HEALD STREET,PROCEED STRAIGHT INTO DAVEYTON ROAD,TURN RIGHT INTO NEW MODDER ROAD,PROCEED STRAIGHT AND JOIN AMPHILL AVENUE,PROCEED STRAIGHT AND JOIN MAIN REEF ROAD,TURN LEFT INTO COMMISSIONER STREET,TURN RIGHT INTO DUNSWART TAXI RANK DROP OFF AND LOAD AND RETURN BACK SAME ROUTE TO DAVEYTON MAIN TAXI RANK.
- 7.1.1.1 DAVEYTON MAIN TAXI RANK (Origin), OAKMORE STATION TAXI RANK (Destination) -GPEMMBTA0118(1000J21000J300050980)FROM DAVEYTON MAIN TAXI RANK LOAD, TURN RIGHT INTO EISELEN STREET, PROCEED STRAIGHT INTO HEALD STREET, TURN RIGHT INTO KINGSWAY ROAD, TURN RIGHT INTO R51, TURN LEFT INTO SPRINGS ROAD, PROCEED STRAIGHT AND TURN RIGHT INTO PRETORIA ROAD, TURN LEFT INTO PUTFONTEIN ROAD, TURN RIGHT INTO R23, TURN RIGHT INTO OLD PRETORIA ROAD, TURN LEFT INTO OAKMOOR STATION TAXI RANK DROP OFF AND LOAD AND RETURN BACK SAME ROUTE TO DAVEYTON MAIN TAXI RANK.
- 7.1.1.1 ETWATWA EAST LASVEGAS TAXI RANK (Origin), BENONI TRAFFIC CIRCLE CORNER OF LIVERPOOL, BIRNMINGHAM & READING STREET (Destination) - GPEMMBTA0116(1000P81000XP00050977)FROM ETWATWA EAST LASVEGAS TAXI RANK LOAD,INTO EISELEN STREET,PROCEED STRAIGHT AND TURN RIGHT INTO MADIKIZELA STREET,TURN RIGHT INTO HOLLFONTEIN PROCEED STRAIGHT AND JOIN N12, OFF RAMP INTO SNAKE ROAD TURN RIGHT INTO NEW MODDER ROAD,PROCEED STRAIGHT AND JOIN AMPHILL ROAD DROP OFF AND LOAD, TURN LEFT INTO TOM JONES STREET DROP OFF AND LOAD,TURN RIGHT INTO HAPUR AVENUE DROP OFF AND LOAD, TURN LEFT INTO LIVERPOOL ROAD,TURN RIGHT INTO LURTON ROAD DROP OFF AND LOAD,TURN LEFT INTO BIRMINGHAM ROAD DROP OFF AND LOAD,PROCEED STRAIGHT INTO TRAFFIC CIRCLE AT BIRMINGHAM,LIVERPOOL AND READING DROP OFF AND LOAD AND RETURN BACK SAME ROUTE TO ETWATWA EAST LASVEGAS TAXI RANK.
- 7.1.1.1 BENONI STATION TAXI RANK (Origin), DAVEYTON MAIN TAXI RANK (Destination) -GPEMMBTA0113(1000XP1001FJ10050974)FROM BENONI STATION TAXI RANK LOAD, TURN LEFT INTO LIVERPOOL ROAD, TURN RIGHT INTO HARPER AVENUE, TURN RIGHT INTO VOORTREKKER STREET, TURN LEFT INTO SNAKE ROAD, TURN RIGHT INTO MAIN REEF ROAD, TURN LEFT INTO DAVEYTON ROAD, PROCEED STRAIGHT AND JOIN HEALD STREET, PROCEED STRAIGHT INTO PHASWANE STREET DROP OFF AND LOAD, PROCEED STRAIGHT INTO NGOMANE STREET DROP OFF AND LOAD, PROCEED STRAIGHT INTO DUNGENI STREET DROP OFF AND LOAD, PROCEED STRAIGHT INTO SEHOKO STREET DROP OFF AND LOAD, PROCEED STRAIGHT INTO MOCKE STREET DROP OFF AND LOAD, PROCEED STRAIGHT INTO RAMZA STREET DROP OFF AND LOAD, PROCEED STRAIGHT INTO SEHOKO STREET DROP OFF AND LOAD, PROCEED STRAIGHT INTO MOCKE STREET DROP OFF AND LOAD, PROCEED STRAIGHT INTO RAMZA STREET DROP OFF AND LOAD, PROCEED STRAIGHT INTO ITHONGA STREET DROP OFF AND LOAD, PROCEED STRAIGHT INTO ISIGALO STREET DROP OFF AND LOAD, PROCEED STRAIGHT INTO GUMEDE STREET DROP OFF AND LOAD, PROCEED STRAIGHT INTO TURTON STREET DROP OFF AND LOAD, PROCEED STRAIGHT INTO MOLOKO STREET DROP OFF AND LOAD, PROCEED STRAIGHT INTO EISELEN STREET DROP OFF AND LOAD, TURN LEFT INTO SEYISO STREET, TURN RIGHT INTO MOLOKO STREET, TURN RIGHT INTO INAMA STREET, TURN LEFT INTO EISELEN STREET, PROCEED STRAIGHT INTO DAVEYTON MAIN TAXI RANK DROP OFF AND LOAD AND RETURN BACK SAME ROUTE TO BENONI STATION TAXI RANK.
- 7.1.1.1 BENONI STATION TAXI RANK (Origin), PRETORIA BOSMAN STATION TAXI RANK (Destination) -GPEMMBTA0114(1000P71000L810050975)FROM BENONI STATION TAXI RANK LOAD,PROCEED STRAIGHT INTO LURTON ROAD, TURN LEFT INTO LIVERPOOL STREET,TURN RIGHT INTO HARPUR AVENUE,TURN LEFT INTO BUNYAN STREET,PROCEED STRAIGHT AND JOIN GREAT NORTH ROAD,TURN RIGHT INTO HIGH ROAD,PROCEED STRAIGHT AND JOIN R25 (OLIFANTS ROAD) TURN RIGHT INTO FREEWAY R21,PROCEED STRAIGHT INTO MANDELA DRIVE ,TURN LEFT INTO BOSMAN STREET, PROCEED STRAIGHT INTO BOSMAN STATION TAXI RANK DROP OFF AND LOAD AND RETURN BACK SAME ROUTE TO BENONI TAXI RANK.
- 7.1.1.1 DAVEYTON MAIN TAXI RANK (Origin), NORTHMEAD TAXI RANK (Destination) -GPEMMBTA0131(1205LB1000P500050976)FROM DAVEYTON TAXI RANK LOAD, PROCEED STRAIGHT INTO TURTON STREET, PROCEED STRAIGHT INTO LURRIE ROAD, TURN LEFT INTO KERK STREET, TURN LEFT INTO R51, TURN RIGHT INTO PUTFONTEIN ROAD, TURN RIGHT INTO N12, OFF RAMP INTO SNAKE ROAD, TURN RIGHT INTO PRETORIA ROAD, TURN LEFT INTO ELEVENTH STREET, TURN RIGHT INTO O'LERRYMEIL STREET, PROCEED STRAIGHT INTO STOCKROSS STREET, PROCEED STRAIGHT AND JOIN HANNEKOM STREET, PROCEED STRAIGHT INTO WEBB STREET DROP OFF AND LOAD, TURN RIGHT INTO GREAT NBORTH ROAD DROP OFF AND LOAD, TURN LEFT INTO HOSPITAL ROAD DROP OFF AND LOAD, TURN LEFT INTO NORTHMEAD TAXI RANK DROP OFF AND LOAD AND RETURN BACK SAME ROUTE TO DAVEYTON TAXI RANK.
- 7.1.1.1 DAVEYTON CENTRAL TAXI RANK (Origin), ATLASVILLE TAXI RANK (Destination) -GPEMMBTA0134(1000P81000P700050995)FROM DAVEYTON CENTRAL TAXI RANK LOAD, PROCEED STRAIGHT INTO TURTON STREET, PROCEED STRAIGHT AND JOIN LURRIE ROAD, TURN LEFT INTO KERK STREET, TURN LEFT INTO R51 PAUL KRUGER ROAD, DROP OFF AND LOAD, TURN RIGHT INTO BEDFONTEIN ROAD DROP OFF

AND LOAD, TURN RIGHT INTO N12, OFF RAMP AND TURN RIGHT INTO ATLAS ROAD DROP OFF AND LOAD ALONG THE ROUTE, TURN RIGHT INTO FINCH ROAD, TURN LEFT INTO ATLAS TAXI RANK DROP OFF AND LOAD AND RETURN BACK SAME ROUTE TO DAVEYTON CENTRAL TAXI RANK.

- 7.1.1.2 LAKESIDE TAXI RANK (Lake Side Mall) (Origin), SEYISO & EISELEN STREET TEMPORARY ALLOCATED TAXI RANK (DAVEYTON) (Destination) - GPEMMBTA0103(1384361A2UYM00050996)FROM TEMPORARY ALLOCATED TAXI RANK NEXT TO LAKESIDE MALL IN BENONI LOAD TURN LEFT INTO VOORTREKKER STREET TURN LEFT INTO KEMPSTON STREET, TURN RIGHT INTO WILLSTEAD STREET, TURN LEFT INTO PRINCESS STREET, PROCEED STRAIGHT AND JOIN NEW MODDER ROAD, TURN LEFT INTO DAVEYTON ROAD, PROCEED STRAIGHT INTO HEALD STREET DROP OFF AND LOAD, PROCEED STRAIGHT INTO MATHEWSON STREET DROP OFF AND LOAD, PROCEED STRAIGHT INTO PHASWANA STREET DROP OFF AND LOAD, PROCEED STREET INTO NGOMANE STREET DROP OFF AND LOAD, PROCEED STRAIGHT INTO MPISANE STREET DROP OFF AND LOAD, PROCEED STRAIGHT INTO TRAFFIC CIRCLE DROP OFF AND LOAD, PROCEED STRAIGHT INTO EISELEN STREEET DROP OFF AND LOAD, PROCEED STRAIGHT INTO DAVEYTON MALL TAXI RANK DROP OFF AND LOAD, PROCEED STRAIGHT INTO EISELEN AND DUNGENI STREET DROP OFF AND LOAD, PROCEED STRAIGHT INTO WESLEY, PROCEED STRAIGHT INTO GUMEDE STREET, PROCEED STRAIGHT INTO THITHA THEATRE DROP OFF AND LOAD, PROCEED STRAIGHT INTO TUTON STREET DROP OFF AND LOAD, PROCEED STRAIGHT INTO CATHOLIC CHURCH DROP OFF AND LOAD, PROCEED STRAIGHT INTO GUMBI STREET DROP OFF AND LOAD, PROCEEED STRAIGHT INTO KWA KHUMALO SHOP DROP OFF AND LOAD, PROCEED STRAIGHT INTO POLONY PASSAGE DROP OFF AND LOAD , PROCEED STRAIGHT INTO NKABINDE STREET DROP OFF AND LOAD, PROCEED STRAIGHT INTO BHEKUZULU AND EISELEN STREET DROP OFF AND LOAD, PROCEED STRAIGHT INTO INAMA STREET DROP OFF AND LOAD PROCEED STRAIGHT INTO SEYISO AND EISELEN TEMPORARY ALLOCATED TAXI RANK DROP- OFF AND LOAD AND RETURN BACK SAME ROUTE TO LAKESIDE TAXI RANK.
- 7.1.1.2 BENONI STATION TAXI RANK (Origin), OAKMOOR A (OAKMOOR STATION) (Destination) -GPEMMBTA0121(1000P11000J00050997)FROM BENONI STATION TAXI RANK LOAD, TURN LEFT INTO LURTON ROAD, TURN LEFT INTO LIVERPOOL ROAD, TURN RIGHT INTO HARPUR AVENUE, TURN LEFT INTO BUNYAN STREET, PROCEED STRAIGHT INTO GREAT NORTH ROAD, TURN RIGHT INTO HIGH ROAD, PROCEED STRAIGHT INTO R23, TURN RIGHT INTO WORTHS STREET, TURN LEFT INTO OAKMORE STATION TAXI RANK DROP OFF AND LOAD AND RETURN BACK SAME ROUTE TO BENONI STATION TAXI RANK.
- 7.1.1.2 BARCELONA TAXI RANK (Origin), RYNFIELD TEMPORARY ALLOCATED TAXI RANK (Destination) -GPEMMBTA0133(1000PD1203E900050994)FROM BARCELONA TAXI RANK LOAD, PROCEED STRAIGHT INTO MORGAN MTEBATEBA ROAD, PROCEED STRAIGHT INTO DURANT ROAD, PROCEED STRAIGHT INTO SPRINGS ROAD DROP OFF AND LOAD, TURN LEFT INTO PRETORIA ROAD DROP OFF AND LOAD, PROCEED STRAIGHT INTO HASSIE PARK IN RYNFIELD DROP OFF AND LOAD AND RETURN BACK SAME ROUTE TO BARCELONA TAXI RANK.
- 7.1.1.2 LAS VEGAS TAXI RANK (ETWATWA) (Origin), SPRINGS STATION MAIN TAXI RANK (Destination) -GPEMMBTA0132(1000BX1000P500050993)FROM LASVEGAS TAXI RANK (ETWATWA) LOAD,TURN LEFT INTO EISELEN STREET,TURN RIGHT INTO R555, PROCEED STRAIGHT INTO PANSY STREET,PROCEED STRAIGHT INTO MAIN WELGEDACHT DROP OFF AND LOAD,TURN LEFT INTO R29 SPRINGS ROAD DROP OFF AND LOAD,TURN RIGHT INTO SECOND STREET DROP OFF AND LOAD,PROCEED STRAIGHT INTO SPRINGS STATION TAXI RANK DROP OFF AND LOAD AND RETURN BACK SAME ROUTE TO LASVEGAS TAXI RANK(ETWATWA).
- 7.1.1.2 BENONI STATION TAXI RANK (Origin), BARCELONA TAXI RANK (Destination) -GPEMMBTA0119(1000P11000PD00050981)FROM BENONI STATION TAXI RANK LOAD, TURN LEFT INTO LURTON ROAD, TURN LEFT INTO LIVERPOOL ROAD, TURN RIGHT INTO HAPUR AVENUE, TURN LEFT INTO BUNYAN STREET, TURN RIGHT INTO N12, OFF-RAMP AND TURN LEFT INTO PUTFONTEIN ROAD DROP OFF AND LOAD, TURN LEFT INTO R51 DROP OFF AND LOAD, PROCEED STRAIGHT INTO DURANT ROAD DROP OFF AND LOAD, PROCEED STRAIGHT INTO MORGAN TEBATABA ROAD DROP OFF AND LOAD, PROCEED STRAIGHT INTO BARCELONA TAXI RANK DROP OFF AND LOAD AND RETURN BACK SAME ROUTE TO BENONI STATION TAXI RANK,
- 7.1.1.2 LAKESIDE TAXI RANK (Lake Side Mall) (Origin), DUNGENI (Daveyton) (Destination) -GPEMMBTA0102(1000P21383T900050992)FROM LAKESIDE MALL TAXI RANK LOAD, TURN LEFT INTO VOORTREKKER STREET, TURN LEFT INTO KEMPSTON STREET, TURN RIGHT INTO WILLSTEAD STREET, TURN LEFT INTO PRINCESS STREET, PROCEED STRAIGHT AND JOIN NEW MODDE ROAD, TURN LEFT INTO DAVEYTON ROAD, PROCEED STRAIGHT INTO HEALD STREET DROP OFF AND LOAD , PROCEED STRAIGHT INTO MATHEWSON STREET DROP OFF AND LOAD, PROCEED STRAIGHT INTO BRITS STREET DROP OFF AND LOAD, U-TURN AT MATHEWSON STREET, TURN LEFT INTO SEHOKO STREET DROP OFF AND LOAD, PROCEED STRAIGHT INTO THONGA STREET DROP OFF AND LOAD, TURN LEFT INTO DUNGENI STREET DROP OFF AND LOAD, U-TURN AT DUNGENI STREET, INTO EISELEN STREET DROP OFF AND LOAD AND RETURN BACK SAME ROUTE TO LAKESIDE TAXI RANK.
- 7.1.1.2 LAKESIDE TAXI RANK (Lake Side Mall) (Origin), SEYISO & EISELEN STREET TEMPORARY ALLOCATED TAXI RANK (DAVEYTON) (Destination) - GPEMMBTA0103A5(1000P21000P800051272)FROM TEMPORARY ALLOCATED

TAXI RANK NEXT TO LAKESIDE MALL IN BENONI LOAD, TURN RIGHT INTO VOORTREKKER STREET, PROCEED STRAIGHT AND JOIN 7TH STREET, TURN RIGHT INTO 5TH STREET, TURN LEFT INTO 2ND STREET DROP OFF AND LOAD, TURN RIGHT INTO ELEVENTH STREET DROP OFF AND LOAD, TURN LEFT INTO PRETORIA ROAD DROP OFF AND LOAD, TURN RIGHT INTO SPRINGS ROAD R51 DROP OFF AND LOAD, TURN RIGHT INTO CONCOURT STREET/SENTRAST STREET DROP OFF AND LOAD, TURN LEFT INTO TOTIUS STREET DROP OFF AND LOAD, TURN RIGHT AND JOIN SPRINGS ROAD DROP OFFAND LOAD, TURN RIGHT INTO KINGSWAY ROAD DROP OFF AND LOAD, TURN RIGHT INTO HEALD STREET, DROP OFF AND LOAD AND PROCEED STRAIGHT INTO VARIOUS ALTERNATIVES, DROP OFF AND LOAD AND RETURN BACK TO LAKESIDE TAXI RANK.

- 7.1.1.2 LAKESIDE TAXI RANK (Lake Side Mall) (Origin), SEYISO & EISELEN STREET TEMPORARY ALLOCATED TAXI RANK (DAVEYTON) (Destination) - GPEMMBTA0103A4(1000P21000P800051271)FROM TEMPORARY ALLOCATED TAXI RANK NEXT TO LAKESIDE MALL LOAD, TURN LEFT INTO VOORTREKKER STREET, TURN LEFT INTO KEMPSTON STREET, TURN RIGHT INTO WILLSTEAD STREET, TURN LEFT INTO PRINCESS STREET, PROCEED STRAIGHT AND JOIN NEW MODDE ROAD, TURN LEFT INTO DAVEYTON ROAD, PROCEED STRAIGHT INTO HEALD STREET DROP OFF AND LOAD, PROCEED STRAIGHT AND JOIN EISELEN STREET, TURN LEFT INTO MOCKE STREET DROP OFF AND LOAD, PROCEED STRAIGHT AND TURN LEFT INTO EISELEN STREET, PROCEED STRAIGHT INTO SEYISO AND EISELEN TEMPORARY ALLOCATED TAXI RANK DROP OFF AND LOAD, AND RETURN BACK SAME ROUTE TO LAKESIDE TAXI RANK.
- 7.1.1.2 LAKESIDE TAXI RANK (Lake Side Mall) (Origin), SEYISO & EISELEN STREET TEMPORARY ALLOCATED TAXI RANK (DAVEYTON) (Destination) - GPEMMBTA0103A2(1000P21000P800051268)FROM TEMPORARY ALLOCATED TAXI RANK NEXT TO LAKESIDE MALL IN BENONI LOAD, TURN LEFT INTO VOORTREKKER STREET, TURN LEFT INTO KEMPSTON STREET, TURN RIGHT INTO WILLSTEAD STREET, TURN LEFT INTO PRINCESS STREET, PROCEED STRAIGHT AND JOIN NEW MODDER ROAD, TURN LEFT INTO DAVEYTON ROAD, PROCEED STRAIGHT INTO HEALD STREET DROP OFF AND LOAD, PROCEED STRAIGHT INTO MATHEWSON STREET DROP OFF AND LOAD, TURN LEFT INTO PHASWANA STREET DROP OFF AND LOAD, PROCEED STRAIGHT AND TURN RIGHT INTO SEHOKO STREET DROP OFF AND LOAD, PROCEED STRAIGHT INTO THONGA STREET, DROP OFF AND LOAD, PROCEED STRAIGHT INTO RHAMZA STREET DROP OFF AND LOAD, PROCEED STRAIGHT AND TURN RIGHT INTO GUMEDE STREET DROP- OFF AND LOAD, TURN LEFT INTO MOCKE STREET DROP OFF AND LOAD, PROCEED STRAIGHT INTO RHAMZA STREET DROP OFF AND LOAD, PROCEED STRAIGHT AND TURN RIGHT INTO GUMEDE STREET DROP- OFF AND LOAD, TURN LEFT INTO MOCKE STREET DROP OFF AND LOAD, TURN LEFT INTO EISELEN STREET DROP-OFF AND LOAD, PROCEED STRAIGHT INTO EISELEN STREET TEMPORARY ALLOCATED TAXI RANK DROP OFF AND LOAD AND RETURN BACK SAME ROUTE TO LAKESIDE MALL TAXI RANK(BENONI).
- 7.1.1.2 LAKESIDE TAXI RANK (Lake Side Mall) (Origin), SEYISO & EISELEN STREET TEMPORARY ALLOCATED TAXI RANK (DAVEYTON) (Destination) - GPEMMBTA0103A3(1000P21000P800051269)FROM TEMPORARY ALLOCATED TAXI RANK NEXT TO LAKESIDE MALL IN BENONI LOAD,TURN LEFT INTO VOORTREKKER STREET,TURN LEFT INTO KEMPSTON STREET,TURN RIGHT INTO WILLSTEAD STREET,TURN LEFT INTO PRINCESS STREET,PROCEED STRAIGHT AND JOIN NEW MODDER ROAD,TURN LEFT INTO DAVEYTON ROAD,PROCEED STRAIGHT INTO HEALD STREET DROP OFF AND LOAD,TURN LEFT INTO NGOMANI STREET DROP OFF AND LOAD,TUN RIGHT INTO SIGALO STREET DROP OFF AND LOAD,TURN RIGHT INTI GIJA STREET DROP-OFF AND LOAD,PROCEED STRAIGHT INTO HLAKWANE STREET DROP OFF AND LOAD,PROCEED STRAIGHT INTO EISELEN DROP OFF AND LOAD,PROCEED STRAIGHT INTO SEYISO AND EISELEN STREET TEMPORARY ALLCATED TAXI RANK (DROP OFF AND LOAD, RETURN BACK SAME ROUTE TO LAKESIDE MALL TAXI RANK(BENONI).
- 7.1.1.3 LAKESIDE TAXI RANK (Lake Side Mall) (Origin), SEYISO & EISELEN STREET TEMPORARY ALLOCATED TAXI RANK (DAVEYTON) (Destination) - GPEMMBTA0103A1(1000P21000P800051265)FROM TEMPORARY ALLOCATED TAXI RANK NEXT TO LAKESIDE MALL IN BENONI LOAD,TURN LEFT INTO VOORTREKKER STREET,TURN LEFT INTO KEMPSTON STREET,TURN RIGHT INTO WILLSTEAD STREET,TURN LEFT INTO PRINCESS STREET,PROCEED STRAIGHT AND JOIN NEW MODDER ROAD,TURN LEFT INTO DAVEYTON ROAD,PROCEED STRAIGHT INTO HEALD STREET DROP OFF AND LOAD ,PROCEED STRAIGHT INTO MATHEWSON STREET DROP OFF AND LOAD,PROCEED STRAIGHT INTO BRITS STREET DROP OFF AND LOAD,U-TURN AT MATHEWSON STREET,TURN LEFT INTO SEHOKO STREET DROP OFF AND LOAD,PROCEED STRAIGHT INTO THONGA STREET DROP OFF AND LOAD, TURN LEFT INTO DUNGENI STREET DROP OFF AND LOAD,U-TURN AT DUNGENI STREET, INTO EISELEN STREET TEMPORARY ALLOCATED TAXI RANK DROP OFF AND LOAD,U-TURN AT DUNGENI STREET, INTO EISELEN STREET TEMPORARY ALLOCATED TAXI RANK DROP OFF AND LOAD AND RETURN BACK SAME ROUTE TO LAKESIDE TAXI RANK.
- 7.1.1.3 BENONI STATION TAXI RANK (Origin), OAKMORE STATION TAXI RANK (Destination) -GPEMMBTA0129(1000P81000OS00051007)FROM BENONI STATION TAXI RANK LOAD, TURN LEFT INTO LURTON ROAD, TURN LEFT INTO LIVERPOOL ROAD, TURN RIGHT INTO HARPUR AVENUE, TURN LEFT INTO BUNYAN STREET, PROCEED STRAIGHT INTO GREAT NORTH ROAD, TURN RIGHT INTO HIGH ROAD, PROCEED STRAIGHT INTO R23, TURN RIGHT INTO WORTHS STREET, TURN LEFT INTO OAKMORE STATION TAXI RANK DROP OFF AND LOAD AND RETURN BACK SAME ROUTE TO BENONI STATION TAXI RANK.
- 7.1.1.3 DAVEYTON MAIN TAXI RANK (Origin), APEX-INDUSTRIES TAXI RANK (Destination) -GPEMMBTA0130(1000J11000P500051009)FROM DAVEYTON TAXI RANK LOAD,TURN RIGHT INTO EISELEN STREET, PROCEED STRAIGHT INTO HEALD STREET,PROCEED STRAIGHT INTO DAVEYTON ROAD,TURN LEFT INTO MAIN REEF ROAD,TURN RIGHT INTO APEX ROAD DROP OFF AND LOAD,TURN LEFT INTO DE TROIT ROAD,TURN RIGHT INTO APEX STREET,IN APEX INDUSTRIES DROP OFF AND LOAD AND RETURN BACK SAME ROUTE TO DAVEYTON TAXI RANK.

- 7.1.1.3 BENONI STATION TAXI RANK (Origin), KEMPTON PARK STATION TAXI RANK (Destination) -GPEMMBTA0128(1000J41000P800051006)FROM BENONI STATION TAXI RANK LOAD, TURN LEFT INTO LURTON ROAD, TURN LEFT INTO LIVERPOOL ROAD, TURN RIGHT INTO HAPUR AVENUE, TURN LEFT INTO BUNYAN STREET , PROCEED STRAIGHT INTO GREAT NORTH ROAD, POMONA M32, TURN LEFT INTO ALBERTROSS ROAD, TURN RIGHT INTO LANGHOVEN STREET, TURN LEFT INTO CENTRAL AVENUE, TURN LEFT INTO PRETORIA ROAD, TURN RIGHT INTO KEPMTON PARK STATION TAXI RANK DROP OFF AND LOAD AND RETURN BACK SAME ROUTE TO BENONI STATION TAXI RANK.
- 7.1.1.3 BENONI STATION TAXI RANK (Origin), BARCELONA TAXI RANK (Destination) -GPEMMBTA0127(1000P81000PM10051005)FROM BENONI STATION TAXI RANK LOAD, TURN LEFT INTO LURTON ROAD, TURN LEFT INTO LIVERPOOL ROAD, TURN RIGHT INTO HAPUR AVENUE, TURN LEFT INTO BUNYAN STREET, TURN RIGHT INTO N12, OFF-RAMP AND TURN LEFT INTO PUTFONTEIN ROAD DROP OFF AND LOAD, TURN LEFT INTO R51 DROP OFF AND LOAD, PROCEED STRAIGHT INTO DURANT ROAD DROP OFF AND LOAD, PROCEED STRAIGHT INTO MORGAN TEBATABA ROAD DROP OFF AND LOAD, PROCEED STRAIGHT INTO BARCELONA TAXI RANK DROP OFF AND LOAD AND RETURN BACK SAME ROUTE TO BENONI STATION TAXI RANK,
- 7.1.1.3 LAS VEGAS TAXI RANK (ETWATWA) (Origin), ATLASVILLE TAXI RANK (Destination) -GPEMMBTA0126(1000PE1205LI00051004)FROM LASVEGAS TAXI RANK(ETWATWA) LOAD, TURN LEFT INTO EISELEN STREET, TURN RIGHT INTO MADIKIZELA STREET, TURN RIGHT INTO HOLLFONTEIN ROAD, TURN RIGHT INTO N12, OFF RAMP AND TURN RIGHT INTO ATLAS ROAD DROP OFF AND LOAD, TURN RIGHT INTO FINCH ROAD, TURN LEFT INTO FINCH ROAD DROP OFF AND LOAD AND RETURN BACK SAME ROUTE TO ETWATWA TAXI RANK (ETWATWA).
- 7.1.1.3 DUNSWART STATION TAXI RANK (Origin), ATLAS TAXI RANK (Destination) -GPEMMBTA0123(1000P81000J400050998)FROM DUNSWART STATION TAXI RANK LOAD, TURN LEFT INTO COMMISIONER STREET, TURN RIGHT INTO MAIN REEF ROAD, TURN LEFT INTO EDWARD STREET DROP OFF AND LOAD, TURN RIGHT INTO SUNNYSIDE STREET DROP OFF AND LOAD, TURN RIGHT INTO LAKEFIELD ROAD DROP OFF AND LOAD, PROCEED STRAIGHT INTO MAIN REEF ROAD DROP OFF AND LOAD, TURN LEFT INTO FUELED STREET DROP OFF AND LOAD, PROCEED STRAIGHT INTO MAIN REEF ROAD DROP OFF AND LOAD , TURN LEFT INTO LOAD, PROCEED STRAIGHT INTO ATLAS TAXI RANK DROP OFF AND LOAD AND RETURN BACK SAME ROUTE TO DUNSWART STATION TAXI RANK.
- 7.1.1.3 LAS VEGAS TAXI RANK (ETWATWA) (Origin), SPRINGS STATION MAIN TAXI RANK (Destination) -GPEMMBTA0124(1000PE1000OS00051000)FROM LASVEGAS TAXI RANK (ETHWATHWA) LOAD, TURN LEFT INTO EISELEN STREET, TURN RIGHT INTO R555, PROCEED STRAIGHT INTO PANSY STREET, PROCEED STRAIGHT INTO MAIN WELGEDACHT DROP OFF AND LOAD, TURN LEFT INTO R29 SPRINGS ROAD DROP OFF AND LOAD, TURN RIGHT INTO SECOND STREET DROP OFF AND LOAD, PROCEED STRAIGHT INTO SPRINGS STATION TAXI RANK DROP OFF AND LOAD AND RETURN BACK SAME ROUTE TO LASVEGAS TAXI RANK(ETHWATHWA).
- 7.1.1.3 DAVEYTON CENTRAL TAXI RANK (Origin), ATLASVILLE TAXI RANK (Destination) -GPEMMBTA0125(1000P81205LI00051002)FROM DAVEYTON CENTRAL TAXI RANK LOAD,PROCEED STRAIGHT INTO TURTON STREET,PROCEED STRAIGHT AND JOIN LURRIE ROAD,TURN LEFT INTO KERK STREET,TURN LEFT INTO R51 PAUL KRUGER ROAD,DROP OFF AND LOAD,TURN RIGHT INTO BEDFONTEIN ROAD DROP OFF AND LOAD,TURN RIGHT INTO N12,OFF RAMP AND TURN RIGHT INTO ATLAS ROAD DROP OFF AND LOAD ALONG THE ROUTE,TURN RIGHT INTO FINCH ROAD,TURN LEFT INTO ATLAS TAXI RANK DROP OFF AND LOAD AND RETURN BACK SAME ROUTE TO DAVEYTON CENTRAL TAXI RANK.
- 7.1.1.3 ETWATWA WEST TAXI RANK (Origin), BENONI TRAFFIC CIRCLE CORNER OF LIVERPOOL, BIRNMINGHAM & READING STREET (Destination) GPEMMBTA0116A2(1001JI1000XP00051289)FROM BARCELONA TAXI RANK LOAD,PROCEED STRAIGHT INTO ETWATWA WEST TAXI RANK LOAD,PROCEED STRAIGHT INTO KOPIE MOTEBANG AVENUE,TURN RIGHT INTO HOLLFONTEIN ROAD,TURN RIGHT INTO N12,OFF RAMP INTO SNAKE ROAD,TURN RIGHT INTO NEW MODDER ROAD,PROCEED STRAIGHT AND JOIN AMPHILL ROAD DROP OFF AND LOAD, TURN LEFT INTO KIMBOLTON ROAD DROP OFF AND LOAD,PROCEED STRAIGHT AND JOIN LIVERPOOL ROAD,TURN RIGHT INTO LURTON ROAD DROP OFF AND LOAD,TURN LEFT INTO BIRMINGHAM ROAD DROP OFF AND LOAD,PROCEED STRAIGHT INTO BIRMINGHAM ROAD DROP OFF AND LOAD,ROCEED STRAIGHT INTO TRAFFIC CIRCLE AT BIRMINGHAM,LIVERPOOL AND READING STREET DROP OFF AND LOAD AND RETURN BACK SAME ROUTE TO ETWATWA WEST TAXI RANK.
- 7.1.1.4 ETWATWA WEST TAXI RANK (Origin), BENONI TRAFFIC CIRCLE CORNER OF LIVERPOOL, BIRNMINGHAM & READING STREET (Destination) GPEMMBTA0116A1(1001JI1000XP00051288)FROM BARCELONA TAXI RANK LOAD,PROCEED STRAIGHT INTO ETWATWA WEST TAXI RANK LOAD,PROCEED STRAIGHT INTO KOPIE MOTEBANG AVENUE,TURN RIGHT INTO HOLLFONTEIN ROAD,TURN RIGHT INTO N12,OFF RAMP INTO TOM JONES,TURN RIGHT INTO HARPUR STREET DROP OFF AND LOAD,TURN LEFT INTO LIVERPOOL STREET DROP OFF AND LOAD,TURN LEFT INTO BIRMINGHAM ROAD DROP OFF AND LOAD,PROCEED STRAIGHT INTO BIRMINGHAM ROAD DROP OFF AND LOAD,PROCEED STRAIGHT INTO AND LOAD,PROCEED STRAIGHT INTO TRAFFIC CIRCLE AT BIRMINGHAM,LIVERPOOL AND LOAD PROCED STRAIGHT INTO TRAFFIC CIRCLE AT BIRMINGHAM,LIVERPOOL AND LOAD PROCED STRAIGHT INTO TRAFFIC CIRCLE AT BIRMINGHAM,LIVERPOOL AND LOAD PROCED STRAIGHT INTO TRAFFIC CIRCLE AT BIRMINGHAM,LIVERPOOL AND LOAD PROCED STRAIGHT INTO TRAFFIC CIRCLE AT BIRMINGHAM,LIVERPOOL AND LOAD PROCED STRAIGHT INTO TRAFFIC CIRCLE AT BIRMINGHAM,LIVERPOOL AND LOAD PROCED STRAIGHT INTO TRAFFIC CIRCLE AT BIRMINGHAM PROVINCE PROCED STRAIGHT INTO TRAFFIC CIRCLE AT BIRMINGHAM PROVINCE PROCED STRAIGHT INTO TRAFFIC CIRCLE AT BIRMINGHAM PROVINCE PROCED STRAIGH

READING STREET DROP OFF AND LOAD AND RETURN BACK SAME ROUTE TO ETWATWA WEST TAXI RANK.

- 7.1.1.4 LAS VEGAS TAXI RANK (ETWATWA) (Origin), ATLAS TAXI RANK (Destination) -GPEMMBTA0135(1000PE1205LI00051298)FROM LASVEGAS TAXI RANK(ETWATWA) LOAD, TURN LEFT INTO EISELEN STREET, TURN RIGHT INTO MADIKIZELA STREET, TURN RIGHT INTO HOLLFONTEIN ROAD, TURN RIGHT INTO N12, OFF RAMP AND TURN RIGHT INTO ATLAS ROAD DROP OFF AND LOAD, TURN RIGHT INTO FINCH ROAD, TURN LEFT INTO FINCH ROADAT ATLAS TAXI RANK DROP OFF AND LOAD AND RETURN BACK SAME ROUTE TO LASVEGAS TAXI RANK(ETWATWA).
- 7.1.1.4 DAVEYTON MAIN TAXI RANK (Origin), MAMELODI DENNEBOOM TAXI RANK (Destination) -GPEMMBTA0136(1000P81000PM10051299)FROM DAVEYTON MAIN TAXI RANK LOAD,TURN LEFT INTO EISELEN STREET,TURN LEFT INTO TURTON STREET PROCEED STRAIGHT AND JOIN LURRIE ROAD,TURN RIGHT INTO KERK STREET,TURN LEFT INTO GELDENHUIS ROAD,TURN RIGHT INTO R25 BAPSFONTEIN ROAD,TURN LEFT INTO WAPADRAND LYNWOOD ROAD,PROCEED STRAIGHT INTO SIMON VERMOOD ROAD,TURN RIGHT INTO WATLOO ROAD TURN RIGHT INTO TSAMAYA ROAD,TURN RIGHT INTO MAMELODI DENNEBOOM TAXI RANK DROP 0FF AND LOAD AND RETURN BACK SAME TO DAVEYTON MAIN TAXI RANK.
- 7.1.1.4 NORTHMEAD MALL TAXI RANK (Origin), DAVEYTON MAIN TAXI RANK (Destination) -GPEMMBTA0139(1000J41000P800051300)FROM NORTHMEAD MALL TAXI RANK LOAD, PROCEED STRAIGHT INTO SECOND STREET, TURN LEFT INTO FIFTH STREET, TURN RIGHT INTO SNAKE ROAD, TURN LEFT INTO N12, OFF-RAMP AND TURN LEFT INTO R51 PAUL KRUGER ROAD TURN RIGHT INTO KINGSWAY ROAD TURN LEFT INTO HEALD ROAD DROP OFF AND LOAD, TURN LEFT INTO PASWANE STREET DROP OFF AND LOAD, TURN LEFT INTO NGOMANE STREET DROP OFF AND LOAD, TURN RIGHT INTO SEHOKO STREET DROP OFF AND LOAD, PROCEED STRAIGHT INTO SIGALO STREET DROP OFF AND LOAD ALONG THE ROUTE, PROCEED STRAIGHT INTO TONGA STREET DROP 0FF ALONG THE ROUTE , PROCEED STRAIGHT INTO RAMZA STREET DROP OFF AND LOAD ALONG THE ROUTE, PROCEED STRAIGHT INTO DUNGENI STREET DROP OFF AND LOAD ALONG THE ROUTE.TURN RIGHT INTO GUMEDE STREETDROP OFF AND LOAD ALONG THE ROUTE.PROCEED STRAIGHT INTO TURTON STREET DROP OFF AND LOAD, PROCEED STRAIGHT INTO MOCKE STREET DROP OFF AND LOAD ALONG THE ROUTE, PROCEED STRAIGHT INTO EISELEN STREET DROP OFF AND LOAD, TURN RIGHT INTO SEYISO STREET DROP OFF AND LOAD, TURN RIGHT INTO MOLOKO STREET DROP OFF AND LOAD, TURN RIGHT INTO INAMA STREET DROP OFF AND LOAD, TURN LEFT INTO EISELEN STREET DROP OFF AND LOAD ALONG THE ROUTE, PROCEED STRAIGHT INTO DAVEYTON MAIN TAXI RANK DROP OFF AND LOAD AND RETURN BACK SAME ROUTE TO NORTHMEAD MALL TAXI RANK.
- 7.1.1.4 ACTONVILLE CIRCLE TAXI RANK (Origin), KINGSWAY TAXI RANK (Destination) -GPEMMBTA0153(1000BW1000P500051303)FROM ACTONVILLE CIRCLE TAXI RANK LOAD,PROCEED STRAIGHT INTO READING ROAD,TURN LEFT INTO LANCASTER ROAD,TURN LEFT INTO R23,TURN RTGHT INTO MAIN REEF ROAD,TURN LOEFT INTO R29,TURN LEFT INTO R51, DROP OFF AND LOAD,TURN LEFT INTO KINGSWAY TAXI RANK DROP OFF AND LOAD AND RETURN BACK SAME ROUTE TO ACTONVILLE CIRCLE TAXI RANK.
- 7.1.1.4 DUNSWART STATION TAXI RANK (Origin), KINGSWAY TAXI RANK (Destination) -GPEMMBTA0151(1000J31000P500051302)FROM DUNSWART STATION TAXI RANK LOAD, TURN LEFT INTO LINCOLN STREET, TURN RIGHT INTO BENLEY STREET, TURN LEFT INTO READING ROAD, TURN LEFT INTO LANCASTER STREET, TURN LEFT INTO R23, TURN RIGHT INTO MAIN REEF ROAD, TURN LEFT INTO R29, TURN LEFT INTO R51, DROP OFF AND LOAD, TURN LEFT INTO KINGSWAY TAXI RANK DROP OFF LOAD AND RETURN BACK SAME ROUTE TO DUNSWART STATION TAXI RANK.
- 7.1.1.4 DAVEYTON MAIN TAXI RANK (Origin), SPRINGS STATION MAIN TAXI RANK (Destination) -GPEMMBTA0142(1000P81000OS00051301)FROM DAVEYTON STATION TAXI RANK LOAD,TURN RIGHT INTO EISELEN STREET, PROCEED STRAIGHT INTO HEALD ROAD,TURN RIGHT INTO KINGSWAY ROAD,TURN LEFT INTO R51 PAUL KRUGER ROAD,TURN LEFT INTO FOURTH AVENUE DROP OFF AND LOAD,TURN RIGHT INTO FIRST AVENUE DROP OFF AND LOAD,TURN LEFT INTO FIRST STREET DROP OFF AND LOAD,PROCEED STRAIGHT INTO SPRINGS STATION TAXI RANK DROP OFF AND LOAD AND RETURN BACK SAME ROUTE TO DAVEYTON MAIN TAXI RANK.
- 7.1.1.4 BARCELONA TAXI RANK (Origin), RYNFIELD TEMPORARY ALLOCATED TAXI RANK (Destination) -GPEMMBTA0155(1000PD1203E900051305)FROM BARCELONA TAXI RANK LOAD,PROCEED STRAIGHT INTO MORGAN MTEBATEBA ROAD,PROCEED STRAIGHT INTO DURANT ROAD, PROCEED STRAIGHT INTO SPRINGS ROAD DROP OFF AND LOAD,TURN LEFT INTO PRETORIA ROAD DROP OFF AND LOAD,PROCEED STRAIGHT INTO HASSIE PARK IN RYNFIELD DROP OFF AND LOAD AND RETURN BACK SAME ROUTE TO BARCELONA TAXI RANK.
- 7.1.1.4 MAHAMBA TAXI RANK (Origin), KINGSWAY TAXI RANK (Destination) -GPEMMBTA0154(1000BX1000P500051304)FROM APEX INDUSTRIAL TEMPORARY ALLOCATED TAXI RANK LOAD, PROCEED STRAIGHT INTO APEX STREET, TURN RIGHT INTO DE TROIT ROAD, PROCEED STRAIGHT INTO APEX ROAD, TURN LEFT INTO MAIN REEF ROAD, TURN RIGHT INTO R29, TURN LEFT INTO R51 DROP OFF AND LOAD, TURN LEFT INTO KINGSWAY TAXI RANK DROP OFF AND LOAD AND RETURN BACK SAME ROUTE TO APEX INDUSTRIAL TEMPORARY ALLOCATED TAXI RANK.,

- 7.1.1.4 DAVEYTON CENTRAL TAXI RANK (Origin), ETWATWA EAST LASVEGAS TAXI RANK (Destination) -GPEMMBTA0158(1000P61001JI00051307)FROM DAVEYTON MAIN TAXI RANK LOAD, TURN LEFT INTO EISELEN STREET,TURN RIGHT INTO EISELEN STREET,TURN LEFT INTO KOPPIE MOTIBANG STREET DROP OFF AND LOAD,PROCEED STRAIGHT INTO LONDON CITY STREET DROP OFF AND LOAD,TURN LEFT INTO NGUNGUNYANE STREET DROP OFF AND LOD,TURN RIGHT ITO EMPILWENI STREET DROP OFF AND LOAD,PROCEED STRAIGHT INTO STATION STREET DROP OFF AND LOAD,TURN LEFT INTO EISELEN STREET DROP OFF AND LOAD,TURN LEFT INTO CHRIS HANI DRIVE DROP OFF AND LOAD, TURN RIGHT INTO MADIKIZELA ROAD DROP OFF AND LOAD,TURN RIGHT INTO GUINEA FOUL STREET DROP OFF AND LOAD,PROCEED STRAIGHT INTO MAIN STREET DROP OFF AND LOAD,TURN LEFT INTO EISELEN STREET DROP OFF AND LOAD TURN RIGHT INTO GUINEA FOUL STREET DROP OFF AND LOAD,PROCEED STRAIGHT INTO MAIN STREET DROP OFF AND LOAD,TURN LEFT INTO EISELEN STREET DROP OFF AND LOAD TURN RIGHT INTO ETWATWA EAST (LASVEGAS) TAXI RANK DROP OFF AND LOAD AND RETURN BACK SAME ROUTE TO DAVEYTON MAIN TAXI RANK.
- 7.1.1.5 DAVEYTON MAIN TAXI RANK (Origin), PRETORIA LONG DISTANCE TAX RANK (Destination) -GPEMMBTA0156(1000P81001FJ10051306)FROM DAVEYTON TAXI RANK LOAD,PROCEED STRAIGHT INTO EISELEN STREET,TURN LEFT INTO TURTON STREET,PROCEED STRAIGHT INTO LURRIE ROAD,TURN RIGHT INTO KERK STREET,TURN LEFT INTO GELDENHUIS STREET R32,PROCEED STRAIGHT INTO BIRCH ROAD,PROCEED STRAIGHT AND JOIN ELMA ROAD,PROCEED STRAIGHT AND JOIN THIRD STREET,TURN RIGHT INTO R23,TURN RIGHT INTO R21,PROCEED STRAIGHT INTO MANDELA DRIVE,TURN LEFT INTO BOSMAN STREET,PROCEED STRAIGHT INTO PRETORIA LONG DISTANCE TAXI RANK DROP OFF AND LOAD,AND RETURN BACK SAME ROUTE TO DAVEYTON TAXI RANK.
- 7.1.1.5 BENONI STATION TAXI RANK (Origin), Polokwane Indian Centre Taxi rank (Destination) -GPEMM(BTA-LD)0137(1000P150023G10198710)BENONI STATION TAXI RANK TO POLOKWANE TAXI RANK FROM BENONI STATION TAXI RANK LOAD,TURN RIGHT INTO LUTON ROAD,TURN LEFT INTO LIVERPOOL STREET,TURN RIGHT INTO HARPUR STREET,TURN LEFT INTO BUNYAN STREET,PROCEED STRAIGHT AND JOIN GREAT NORTH,TURN RIGHT INTO HIGH ROAD,PROCEED STRAIGHT AND JOIN R23,TURN RIGHT INTO R21,OFF RAMP INTO NI NORTH,TURN LEFT INTO R101,PROCEED STRAIGHT AND PASS NABOOMSPRUIT,POTGIETERRUS,PROCEED STRAIGHT WITH R101, PROCEED STRAIGHT INTO POLOKWANE TOWNLANDS,TURN RIGHT INTO POLOKWANE TAXI RANK DROP OFF AND LOAD AND RETURN BACK SAME ROUTE TO BENONI STATION TAXI RANK.
- 7.1.1.5 BENONI STATION TAXI RANK (Origin), Kwamhlanga (Kwamahlanga) (Destination) -GPEMM(BTALD)0101(1000P18201D610198778)FROM BENONI STATION TAXI RANK LOAD, PROCEED STRAIGHT INTO LUTON ROAD, TURN LEFT INTO LIVERPOOL ROAD, TURN RIGHT INTO HARPUR AVENUE, TURN RIGHT INTO VOORTREKKER STREET, TURN LEFT INTO RANGEVIEW ROAD, PROCEED STRAIGHT AND JOIN SNAKE ROAD, PROCEED STRAIGHT AND JOIN PRETORIA ROAD, PROCEED STRAIGHT AND JOIN R25, BAPSFONTEIN ROAD, TURN LEFT INTO R568, PROCEED STRAIGHT INTO EKANGALA DROP OFF ALONG THE ROUTE, PROCEED STRAIGHT INTO KWAMHLANGA DROP OFF ALONG THE ROUTE, PROCEED STRAIGHT AND TURN RIGHT INTO KWA MHLANGA TAXI RANK DROP OFF AND LOAD AND RETURN BACK SAME ROUTE TO BENONI STATION TAXI RANK.
- 7.1.1.5 Benoni Taxi Rank (Origin), Leporogong(Lebowakgomo) (Lepelle-Nkumpi Rural) (Destination) -GPEMM(BTALD)0138B(1000XP520ALB10198777)FROM BENONI STATION TAXI RANK LOAD,ITURN LEFT INTO LUTON ROAD,TURN LEFT INTO LIVERPOOL ROAD, TURN RIGHT INTO HAPUR AVENUE,TURN LEFT INTO BUNYAN STREET,PROCEED STRAIGHT AND JOIN GREAT NORTH, TURN RIGHT INTO HIGH ROAD,TURN RIGHT INTO R21,OFF-RAMP AND TURN RIGHT INTO N1, OFF-RAMP AND TURN RIGHT INTO SETTLERS, PROCEED STRAIGHT AND PASS ROADTAN, ZEBEDIELA, GROOTHOEK, TURN RIGHT TO LEBOWA-KGOMO, HABAKUK CHIKOANE TAXI RANK DROP OFF AND LOAD AND RETURN BACK SAME ROUTE TO BENONI STATION TAXI RANK.
- 7.1.1.5 Daveyton Central (Daveyton Central) (Origin), Umtata Main Rank (Destination) -GPEMM(BTALD)0120A1(1000P830014B10198780)FROM DAVEYTON CBD TAXI RANK LOAD, TURN RIGHT INTO EISELEN STREET, PROCEED STRAIGHT INTO HEADLD STREET, TURN RIGHT INTO KINGSWAY ROAD, TURN LEFT INTO PAUL KRUGER ROAD R51, TURN RIGHT INTO N12, PROCEED STRAIGHT AND PASS HEIDELBURG, VILLIERS, WARDEN, HARRY SMITH, ESCOURT, MOOI RIVER, HOWICK, OFF RAMP INTO R99, TURN RIGHT INTO PIETERMARITZBURG, PROCEED STRAIGHT AMND PASS THE FOLLWING TOWNS RICHMOND, IXOPO, DROP OFF, PROCEED STRAIGHT AINOT UM, ZIMKHULU TAXI RANK DROP OFF, PROCEED STRAIGHT INTO KOKSTAD, DROP OFF, PROCEED STRAIGHT INTO MOUNT AYLIFF, DROP OFF, PROCEED STRAIGHT INTO MOUNT FRERE, DROP OFF, PROCEED STRAIGHT INTO QUMBU DROP OFF, PROCEED STRAIGHT INTO TSOLO DROP OFF, PROCEED STRAIGHT AND TURN RIGHT INTO MADEIRA STREET INTO EAGLES STREET TEMPORARY ALLOCATED TAXI RANK AND RETUIRN BACK SAME ROUTE TO DAVEYTTON CBD TAXI RANK.
- 7.1.1.5 Daveyton Central (Daveyton Central) (Origin), Umtata Main Rank (Destination) -GPEMM(BTALD)0120(1000P830014B10198779)FROM DAVEYTON CBD TAXI RANK LOAD,TURN RIGHT INTO EISELEN STREET, PROCEED STRAIGHT INTO HEALD STREET,TURN RIGHT INTO KINGSWAY ROAD,TURN LEFT

INTO PAUL KRUGER ROAD R51,TURN RIGHT INTO N12,TURN LEFT INTO N1,TURN RIGHT INTO 12, PROCEED STRAIGHT AND PASS THE FOLLOWING TOWNS SASOL, KROONSTAD, VENTERSBURG,WYNBURG,BLOEMFONTEIN, RIEDERSBURG,SMITHFIELD,ROUXVILLE,PROCEED STRAIGHT INTO ALIWAL NORTH, DROP OFF,PROCEED STRAIGHT INTO JAMESTOWN DROP OFF,PROCEED STRAIGHT INTO DODRECHT DROP OFF,PROCEED STRAIGHT INTO INDWE DROP OFF,PROCEED STRAIGHT INTO ELLIOT DROP OFF, PROCEED STRAIGHT INTO CALA DROP OFF,PROCEED STRAIGHT INTO ENGCOBO, DROP OFF,PROCEED STRAIGHT INTO UMTATA EAGLES TEMPORARY ALLOCATED TAXI RANK, DROP OFF AND LOD AND RETURN BACK SAME ROUTE TO DAVEYTON CBD TAXI RANK.

- 7.1.1.5 BENONI STATION TAXI RANK (Origin), Jane Furse Taxi rank(Ngwaritsi) (Destination) -GPEMM(BTALD)0143(1000P15000ZM10198782)FROM BENONI STATION RAXI RANK LOAD TURN LEFT INOT LUTON ROAD TURN RIGHT INTO LIVERPOOL ROAD TURN LEFT IOHARPUR STREET TURN RIGHT INO VOORTREEKEER TURN LEFT IO SNAKE ROAD PROCEED STRAIGHT ADNJOIN PRETORIA ROAD PROCEED STRAIGHT INO BAPSFONTEIN R25 PROCEED STRAIGHT INTO BRONKHORSTSPRUIT PROCEES INO DENNILTON PROCEED STRAIGHT INO GROBLESDAL PROCEED INTO STRAIGHT INO MOTETEMA PROCEED STRAIGHT INO TEFELKOP PROCEED STRAIGHT INTO MOSTERLOOS PROCEED STRAIGHT INO VLEISBOOM (MALAITA) PROCEED STRAIGHT INO NEBO PROCEED STRAIGHT INO GLENCOWIE PROCEED STRAIGHT INTO JANE FURSE TAXI RANK DROP OFF AND LOAD AND RETURN BACK SME ROUTE TO BENONI STATION TAXI RANK. KRUGER ROAD R51 TURN LEFT INTO N12 WITBANK PROCEED STRAIGHT AND JOIN N4 TURN LEFT INTO R40 WHIT RIVER DROP OFF ALONG THE ROUTE PROCEED STRAIGHT WITH R40 TO RETURN BACK SAME ROUTE TO DAVEYTON CBD TAXI RANK.
- 7.1.1.5 Daveyton Central (Daveyton Central) (Origin), Bushbuckridge (Bushbuckridge Rural) (Destination) -GPEMM(BTALD)0144(1000P8820AMP10198781)FROM DAVEYTON CBD TAXI RANK LOAD ,TURN RIGHT INTO EISELEN STREET,PROCEED STRAIGHT AND JOIN HEALD STREET, TURN RIGHT INTO KINGSWAY STREET, TURN LEFT INTO PAUL KRUGER ROAD R51, TURN LEFT INTO N12 WITBANK, PROCEED STRAIGHT AND JOIN N4,TURN LEFT INTO R40 WHITE RIVER,DROP OFF ALONG THE ROUTE,PROCEED STRAIGHT WITH R40 TO HAZYVIEW DROP OFF,PROCEED STRAIGHT INTO PAULIAN DRO OFF,PROCEED STRAIGHT WITH R40 TO BUSHBUCKRIDGE TAXI RANK DROP OFF AND LOAD AND RETURN BACK SAME ROUTE TO DAVEYTON CBD TAXI RANK.
- 7.1.1.5 Daveyton Central (Daveyton Central) (Origin), Burgersfort Taxi Rank (Destination) -GPEMM(BTALD)0147(1000P85000ZA10198850)FROM DAVEYTON CBD TAXI RANK LOAD ,TURN RIGHT INTO EISELEN STREET,PROCEED STRAIGHT AND JOIN HEALD STREET, TURN RIGHT INTO KINGSWAY STREET, TURN LEFT INTO PAUL KRUGER ROAD R51, TURN LEFT INTO N12 WITBANK, PROCEED STRAIGHT AND JOIN N4,PROCEED STRAIGHT AND PASS TOLL GATE,TURN LEFT INTO VAN DYKSDRIFT,TURN RIGHT INTO HOSPITAL ROAD,PROCEED STRAIGHT INTO CHURCH STREET,TURN RIGHT INTO COWAN NTULI STREET,TURN LEFT INTO MEYER STREET,PROCEED STRAIGHT INTO R555,PROCEED STRAIGHT AND PASS STEELPOORT, TURN RIGHT INTO R555,TURN LEFT INTO BURGESFORT TAXI RANK DROP OFF AND LOAD AND RETURN BACK SAME ROUTE TO DAVEYTON CBD TAXI RANK.
- 7.1.1.5 DUNSWART STATION TAXI RANK (Origin), Dennilton (Greater Groblersdal Rural) (Destination) -GPEMM(BTALD)0145(1001JS5200UX10198863)FROM DUNSWART STATION TAXI RANK LOAD, TURN LEFT INTO COMMISIONER STREET,TURN RIGHT INTO MAIN REEF,PROCEED STRAIGHT INTO PRINCESS, PROCEED STRAIGHT AND JOIN NEW MODDER ROAD,TURN LEFT INTO SNAKE ROAD,INTO PRETORIA ROAD, PROCEED STRAIGHT INTO R25 (BAPSFONTEIN),PROCEED STRAIGHT AND PASS BRONKHORSTPRUIT,PROCEED STRAIGHT AND PASS VERENA DROP OFF ALONG THE ROUTE,PROCEED STRAIGHT INTO DENNILTON, TURN RIGHT INTO DENNILTON TAXI RANK DROP OFF AND LOAD AND RETURN SAME ROUTE TO DUNSWART STATION AXI RANK.

1) AOGPGP01254 7	424 2) ARSENIO NATANIEL MANDLATE 7009215999180	<ol> <li>10242 MONARENG STREET, KWATHEMA, SPRINGS, 1575 SPRINGS TAXI ASSOCIATION</li> </ol>
4) not available	New OL	5) 1 x 15 (Seating)
6)		Gazette Number: EKU - New App 31 (10 Sep 2018)

7.1.) Proposed List of Routes

7.1.1.) Minibus taxi-type service

7.1.1.1. SPRINGS MAIN TAXI RANK (Origin), BENONI STATION TAXI RANK (Destination) -GPEMM(STA)2207(1001OG1000P100056013)FROM SPRINGS MAIN TAXI RANK LOAD, TURN LEFT INTO FIRST STREET, TURN RIGHT INTO FIRST AVENUE, TURN LEFT INTO FOURTH AVENUE, TURN RIGHT INTO PAUL KRUGER ROAD, TURN LEFT INTO MAIN REEF ROAD R29, TURN LEFT INTO RANGE VIEW ROAD, TURN RIGHT 164

This gazette is also available free online at www.gpwonline.co.za

INTO VOORTREKKEER ROAD, TURN LEFT INTO UPPER AVENUE, TURN LEFT INTO LIVERPOOL ROAD, TURN RIGHT INTO LUTON ROAD, PROCEED STRAIGHT INTO BENONI STATION TAXI RANK DROP OFF AND LOAD AND RETURN BACK SAME ROUTE TO SPRINGS MAIN TAXI RANK.

7.1.1.2. SPRINGS MAIN TAXI RANK (Origin), BENONI STATION TAXI RANK (Destination) -GPEMM(STA)2207.A1(1001OG1000P100056014)FROM SPRINGS MAIN TAXI RANK LOAD,TURN LEFT INTO FIRST STREET, TURN RIGHT INTO FIRST AVENUE, TURN LEFT INTO FOURTH AVENUE, TURN RIGHT INTO PAUL KRUGER ROAD, TURN LEFT INTO MAIN REEF ROAD R29, TURN LEFT INTO RANGE VIEW ROAD, TURN RIGHT INTO VOORTREKKER ROAD, TURN RIGHT INTO LAKESIDE MALL TAXI RANK DROP OFF, TURN LEFT INTO VOORTREKKER STREET, PROCEED STRAIGHT INTO AMPTHILL STREET, TURN RIGHT INTO HARPUR STREET, TURN LEFT INTO LIVERPOOL STREET, TURN RIGHT INTO LUTON STREET, INTO BENONI STATION TAXI RANK DROP OFF.
RETURN ROUTE: FROM TAXI RANK TURN LEFT INTO LUTON STREET, TURNLEFT INTO LIVERPOOL STREET, TURN RIGHT INTO HARPUR STREET.TURN RIGHT INTO ANGE VIEW ROAD. TURN LEFT INTO RANGE VIEW

ROAD, TURN RIGHT INTO MAIN REEF ROAD AND RETURN BACK SAME ROUTE TO SPRINGS MAIN TAXI RANK.

- 7.1.1.3. SPRINGS MAIN TAXI RANK (Origin), JOHANNESBURG PARK CITY MAIN TAXI RANK (Destination) -GPEMM(STA)2211(1001OG1001S010056015)FROM SPRINGS MAIN TAXI RANK LOAD, TURN RIGHT INTO FIRST STREET RIGHT, TURN RIGHT INTO MAIN REEF ROAD, TURN LEFT INTO PLANTATION ROAD, TURN RIGHT INTO WEST ROAD R554, TURN LEFT INTO TONK METER ROAD, TURN RIGHT INTO N17, PROCEED STRAIGHT AND OFF RAMP INTO WEMMER PAN ROAD, TURN LEFT INTO FRINNEL ROAD, TURN RIGHT INTO ROSSETTENVILLE ROAD, PROCEED STRAIGHT AND JOIN VON WILLIEGH, TURN RIGHT INTO KLEIN STREET, TURN LEFT INTO PLEIN STREET, TURN LEFT INTO PLEIN STREET, TURN RIGHT INTO KLEIN STREET, TURN LEFT INTO DE VILLERS STREET, TURN LEFT INTO WANDERERS STREET, TURN LEFT INTO JOHANNEBURG PARK CITY TAXI RANK DROP OFF AND LOAD AND RETURN BACK SAME ROUTE TO SPRINGS MAIN TAXI RANK.
- 7.1.1.4. SPRINGS MAIN TAXI RANK (Origin), LAS VEGAS TAXI RANK (ETWATWA) (Destination) -GPEMM(STA)2215(1001OG1001K800056016)FROM SPRINGS MAIN TAXI RANK LOAD, TURN LEFT INTO FIRST STREET, TURN RIGHT TO FIRST AVENUE, TURN LEFT INTO SECOND STREET, TURN RIGHT WELGEDAGT ROAD (R555,) TURN RIGHT INTO N12 WITBANK ROAD, PROCEED STRAIGHT AND JOIN HOLLFONTEIN ROAD, TURN LEFT INTO EISELEN STREET, PROCEED STRAIGHT UNTIL LASVEGAS TEMPORARY ALLOCATED TAXI RANK DROP OFF AND LOAD AND RETURN BACK SAME ROUTE TO SPRINGS MAIN TAXI RANK.
- 7.1.1.5. SPRINGS MAIN TAXI RANK (Origin), BRAKPAN TAXI RANK (Destination) -GPEMM(STA)2216(1001OG10010700056017)FROM SPRINGS MAIN TAXI RANK LOAD, TURN RIGHT AT FIRST STREET, TURN RIGHT AT MAIN REEF ROAD DROP OFF AND LOAD, PROCEED STRAIGHT INTO TRAFFIC CIRCLE AND JOIN OLYMPIA, TURN RIGHT INTO PRICE GEORGE STREET M46, TURN LEFT INTO THOMAS STREET, TURN RIGHT INTO TWEEDY STREET, PROCEED STRAIGHT AND JOIN STATION ROAD INTO BRAKPAN STATION TAXI RANK DROP OFF AND LOAD AND RETURN BACK SAME ROUTE TO SPRINGS MAIN TAXI RANK.
- 7.1.1.6. MAJOLA TAXI RANK(KWA THEMA) (Origin), NATALSPRUIT HOSPITAL TAXI RANK IN KATLEHONG (Destination) -GPEMM(STA)2218(10000L1001L500056018)FROM MAJOLA TAXI RANK LOAD,TURN LEFT INTO MAJOLA STREET,TURN LEFT INTO THEMA ROAD,TURN LEFT INTO WEST ROAD,PROCEED STRAIGHT AND JOIN ALBERTON ROAD,TURN LEFT INTO TSWELOPELE,TURN RIGHT INTO KGOTSO PROCEED STRAIGHT AND TURN LEFT INTO NATALSPRUIT HOSPITAL TAXI RANK DROP OFF AND LOAD AND RETURN BACK SAME ROUTE TO SPRINGS MAIN TAXI RANK.
- 7.1.1.7. SPRINGS MAIN TAXI RANK (Origin), DAVEYTON MAIN TAXI RANK (Destination) -GPEMM(STA)2219(1001OG1001K000056019)FROM SPRINGS MAIN TAXI RANK LOAD, TURN LEFT INTO FIRST STREET, TURN RIGHT TO FIRST AVENUE, TURN LEFT INTO FOURTH AVENUE, TURN RIGHT INTO PAUL KRUGER ROAD, TURN RIGHT INTO HEILD STREET, TURN LEFT INTO EISELEN STREET, DROP OFF, PROCEED STRAIGHT INTO DAVEYTON TAXI RANK DROP OFF AND LOAD AND RETURN BACK SAME ROUTE TO SPRINGS MAIN TAXI RANK.
- 7.1.1.8. SPRINGS MAIN TAXI RANK (Origin), IMPUMELELO ROAD TEMPORARY ALLOCATED TAXI RANK(DEVON) (Destination) - GPEMM(STA)2221(1001OG1001VA00056020)FROM SPRINGS MAIN TAXI RANK LOAD, TURN LEFT INTO FIRST STREET, TURN RIGHT INTO FIRST AVENUE, PROCEED AND JOIN 3RD STREET, TUTRN LEFT ITNO ERMELO ROAD R29, PROCEED STRAIGHT AND PASS ENDICOTT DROP OFF AND LOAD, PROCEED STRAIGHT AND PASS DEVON DROP OFF AND LOAD AND RETURN BACK SAME ROUTE TO SPRINGS MAIN TAXI RANK.
- 7.1.1.9. SPRINGS MAIN TAXI RANK (Origin), NKOSI MAJOLA STREET (KWA THEMA) (Destination) -GPEMM(STA)2222(1001OG1001VB00056021)FROM SPRINGS MAIN TAXI RANK LOAD,TURN RIGHT AT FIRST STREET,TURN RIGHT AT MAIN REEF ROAD DROP OFF AND LOAD,PROCEED STRAIGHT AND TURN LEFT INTO PLANTATION ROAD DROP OFF AND LOAD,TURN RIGHT INTO WEST ROAD DROP OFF AND LOAD,TURN LEFT INTO THEMA ROAD DROP OFF AND LOAD,TURN LEFT INTO JOB MASEKO DROP OFF AND LOAD,TURN RIGHT INTO NKOSI STREET DROP OFF AND LOAD,TURN LEFT INTO THEMA ROAD DROP OFF AND LOAD,TURN LEFT INTO MAJOLA STREET DROP OFF AND LOAD,TURN LEFT INTO THEMA ROAD DROP OFF AND LOAD,TURN LEFT INTO MAJOLA STREET DROP OFF AND LOAD,TURN LEFT INTO KGASOANE STREET, DROP OFF AND LOAD,TURN RIGHT AT HLABANE DROP OFF AND LOAD,TURN LEFT INTO SHABANGU STREET DROP OFF AND LOAD,TURN RIGHT AT HLABANE DROP OFF AND LOAD,TURN LEFT INTO SHABANGU STREET DROP OFF AND LOAD,TURN RIGHT AT HLABANE DROP OFF AND LOAD,TURN LEFT INTO SHABANGU STREET DROP OFF AND


LOAD, TURN LEFT INTO NKOSI STREET DROP OFF AND LOAD.TURN RIGHT INTO JOB MASEKO DROP OFF AND LOAD,TURN RIGHT INTO THEMA ROAD DROP OFF AND LOAD,TURN RIGHT INTO HABEDI STREET DROP OFF AND LOAD,TURN LEFT INTO VLAKFONTEIN ROAD, DROP OFF AND LOAD,TURN RIGHT INTO SPRINGS WEST ROAD DROP OFF AND LOAD,TURN LEFT INTO INDUSTRY ROAD DROP OFF AND LOAD,TURN RIGHT INTO SOUTH MAIN REEF ROAD DROP OFF AND LOAD,TURN LEFT INTO FIRST STREET DROP OFF AND LOAD,TURN LEFT INTO SPRINGS MAIN TAXI RANK DROP OFF AND LOAD.

- 7.1.1.1 SPRINGS MAIN TAXI RANK (Origin), KGASOANE STREET (KWA THEMA) (Destination) -GPEMM(STA)2222.A1(1001OG1001VC00056022)FROM SPRINGS MAIN TAXI RANK LOAD,TURN RIGHT AT FIRST STREET,TURN RIGHT AT MAIN REEF ROAD DROP OFF AND LOAD,PROCEED STRAIGHT AND TURN LEFT INTO PLANTATION ROAD DROP OFF AND LOAD,TURN RIGHT INTO WEST ROAD DROP OFF AND LOAD,TURN LEFT INTO THEMA ROAD DROP OFF AND LOAD,TURN LEFT INTO JOB MASEKO DROP OFF AND LOAD, TURN LEFT INTO NKOSI STREET, DROP OFF AND LOAD,TURN RIGHT INTO SHABANGU STREET DROP OFF AND LOAD,TURN RIGHT INTO HLABANE STREET, DROP OFF AND LOAD .TURN LEFT INTO KGASOANE STREET DROP OFF AND LOA D,PROCEED STRAIGHT INTO RHOKANA STREET DROP OFF AND LOAD,TURN LEFT INTO NIGEL ROAD DROP OF AND LOAD, TURN RIGHT INTO 2ND STREET DROP OFF AND LOAD, TURN LEFT INTO 2ND AVENUE DROP OFF AND LOAD,TURN RIGHT INTO 1ST STREET DROP OFF, TURN LEFT INTO SPRINGS MAIN TAXI RANK DROP OFF AND LOAD.
- 7.1.1.1 SPRINGS MAIN TAXI RANK (Origin), REST IN PEACE SECTION (KWA THEMA) (Destination) -GPEMM(STA)2222.A2(1001OG1001VD00056023)FROM SPRINGS MAIN TAXI RANK LOAD, TURN RIGHT AT FIRST STREET, TURN RIGHT AT SOUTH MAIN REEF ROAD DROP OFF AND LOAD, TURN LEFT INTO PLANTATION ROAD DROP OFF AND LOAD, TURN RIGHT INTO SPRINGS WEST ROAD DROP OFF AND LOAD, TURN LEFT INTO VLAKFONTEIN ROAD DROP OFF AND LOAD, PROCEED STRAIGHT AND JOIN JOE MZAMANE DRIVE DROP OFF AND LOAD. TURN RIGHT INTO KGASOANE STREET DROP OFF AND LOAD, TURN LEFT INTO MOTLAPING STREET DROP OFF AND LOAD, TURN RIGHT INTO HUMA STREET DROP OFF AND LOAD, TURN LEFT INTO MARULE STREET DROP OFF AND LOAD, TURN RIGHT INTO BLOSSE STREET DROP OFF AND LOAD, TURN LEFT INTO RAMPELE STREET DROP OFF AND LOAD, TURN RIGHT INTO BLOSSE STREET DROP OFF AND LOAD, PROCEED STRAIGHT AND TURN RIGHT INTO NKOSI STREET DROP OFF AND LOAD, TURN LEFT INTO JOB MASEKO STREET DROP OFF AND LOAD, TURN RIGHT INTO THEMA ROAD DROP OFF AND LOAD, TURN RIGHT INTO SPRINGS WEST ROAD R554(WITPOORT) DROP OFF AND LOAD, PROCEED STRAIGHT AND TURN LEFT INTO 2ND STREET DROP OFF AND LOAD, TURN LEFT INTO 2ND AVENUE DROP OFF AND LOAD, TURN RIGHT INTO 1ST STREET, TURN LEFT INTO SPRINGS MAIN TAXI RANK DROP OFF AND LOAD.
- 7.1.1.1 SPRINGS MAIN TAXI RANK (Origin), HLALA -BADUZA STREET (KWA THEMA) (Destination) -GPEMM(STA)2222.A3(1001OG1001VE00056024)FROM SPRINGS MAIN TAXI RANK LOAD, TURN RIGHT AT FIRST STREET, TURN RIGHT AT SOUTH MAIN REEF ROAD DROP OFF AND LOAD, PROCEED STRAIGHT AND TURN LEFT INTO INDUSTRY ROAD DROP OFF AND LOAD, PROCEED STRAIGHT AND TURN RIGHT INTO WEST ROAD DROP OFF AND LOAD, TURN RIGHT INTO EPSTEIN ROAD DROP OFF AND LOAD, TURN LEFT INTO MEYER DRIVE DROP OFF AND LOAD, TURN RIGHT INTO PRINCE GEORGE STREET DROP OFF AND LOAD, TURN LEFT INTO FALCRUM ROAD DROP OFF AND LOAD, TURN RIGHT INTO SAN SALVADOR AVENUE. DROP OFF AND LOAD, PROCEED STRAIGHT AND TURN RIGHT INTO FALKRUM ROAD DROP OFF AND LOAD, PROCEED STRAIGHT INTO THEMA ROAD DROP OFF AND LOAD TURN LEFT INTO HABEDI STREET DROP OFF AND LOAD, TURN RIGHT INTO MOHLALA STREET DROP OFF AND LOAD, TURN LEFT INTO BADUZA STREET, TURN LEFT INTO SAM NGEMA DRIVE DROP OFF AND LOAD, TURN RIGHT INTO MONARENG STREET DROP OFF AND LOAD, TURN RIGHT INTO SHABANGU STREET, DROP OFFN AND LOAD, TURN LEFT INTO NYAWENI STREET DROP OFF AND LOAD, TURN LEFT INTO PHOSWAYO STREET DROP OFF AND LOAD, TURN LEFT INTO RAMOTHIBE STREET DROP OFF AND LOAD, TURN LEFT INTO KGASOANE STREET, DROP OFF AND LOAD, TURN RIGHT INTO NCWADI STREET DROP OFF AND LOAD, TURN RIGHT INTO THEMA ROAD DROP OFF AND LOAD, PROCEED STRAIGHT INTO FALCRUM STREET DROP OFF AND LOAD, TURN RIGHT INTO PRINCE GEORGE STREET DROP OFF AND LOAD, TURN LEFT INTO MEYER DRIVE DROP OFF AND LOAD, TURN RIGHT INTO OFF ROAD DROP OF AND LOAD, TURN LEFT INTO SPRINGS WEST ROAD DROP OFF AND LOAD, TURN LEFT INTO INDUSTRIA ROAD DROP OFF AND LOAD, TURN LEFT INTO GOLD ROAD DROP OFF AND LOAD, PROCEED STRAIGHT INTO MAIN AVENUE DROP OFF AND LOAD, TURN RIGHT INTO SOUTH MAIN REEF ROAD DROP OFF AND LOAD, T URN LEFT INTO 1ST STREET DROP OFF AND LOAD, TURN LEFT INTO SPRINGS MAIN TAXI RANK.
- 7.1.1.1 SPRINGS MAIN TAXI RANK (Origin), EXTENSION 2 (KWA THEMA) (Destination) -GPEMM(STA)2222.A4(1001OG1001VF00056025)FROM SPRINGS MAIN TAXI RANK LOAD, TURN RIGHT AT FIRST STREET, TURN RIGHT AT SOUTH MAIN REEF ROAD DROP OFF AND LOAD, TURN LEFT INTO PLANTATION ROAD DROP OFF AND LOAD, TURN RIGHT INTO SPRINGS WEST ROAD DROP OFF AND LOAD, TURN LEFT INTO VLAKFONTEIN ROAD DROP OFF AND LOAD, PROCEED STRAIGHT AND JOIN JOE MZAMANE DRIVE DROP OFF AND LOAD, TURN LEFT INTO SAM NGEMA DRIVE DROP OFF AND LOAD, TURN RIGHT INTO KGASOANE STREET DROP OFF AND LOAD, TURN LEFT INTO SAM NGEMA DRIVE DROP OFF AND LOAD, TURN RIGHT INTO MARULE STREET DROP OFF AND LOAD,TURN LEFT INTO SEPTEMBER STREET DROP OFF AND LOAD, TURN LEFT INTO MASEBENI STREET DROP OFF AND LOAD,TURN RIGHT INTO KGASOANE STREET DROP OFF AND LOAD,TURN LEFT INTO MASEBENI STREET DROP OFF AND LOAD,TURN RIGHT INTO KGASOANE STREET DROP OFF AND LOAD,TURN LEFT INTO TONKMETER ROAD DROP OFF AND LOAD,TURN RIGHT INTO SPRINGS WEST ROAD DROP OFF AND LOAD,TURN LEFT INTO PLANTATION ROAD DROP OFF AND LOAD,TURN RIGHT INTO SOUTH MAIN REEF ROAD,TURN LEFT INTO 1ST STREET,TURN LEFT INTO SPRINGS MAIN TAXI RANK.

- 7.1.1.1 SPRINGS MAIN TAXI RANK (Origin), EXTENSION 2 &4 (KWA THEMA) (Destination) -GPEMM(STA)2222.A5(1001OG1001VG00056026)FROM SPRINGS MAIN TAXI RANK LOAD,TURN RIGHT AT FIRST STREET,TURN RIGHT AT SOUTH MAIN REEF ROAD DROP OFF AND LOAD,TURN LEFT INTO PLANTATION ROAD DROP OFF AND LOAD,TURN RIGHT INTO SPRINGS WEST ROAD DROP OFF AND LOAD, TURN LEFT INTO TONKMETER ROAD DROP OFF AND LOAD,TURN RIGHT INTO RIETFONTEIN ROAD DROP OFF AND LOAD,TURN LEFT INTO JOE MZAMANE STREET DROP OFF AND LOAD,TURN LEFT INTO SAM NGEMA DRIVE DROP OFF AND LOAD,TURN LEFT INTO KGASOANE STREET, DROP OFF AND LOAD,TURN RIGHT INTO MASEBENI STREET DROP OFF AND LOAD,TURN LEFT INTO MOJELA STREET DROP OFF AND LOAD AND RETURN BACK SAME ROUTE TO SPRINGS MAIN TAXI RANK DROP OFF AND LOAD.
- 7.1.1.1 SPRINGS MAIN TAXI RANK (Origin), EXTENSION 3(KWA THEMA) (Destination) -GPEMM(STA)2222.A6(1001OG1001VH00056027)FROM SPRINGS MAIN TAXI RANK LOAD,TURN RIGHT AT FIRST STREET,TURN RIGHT AT SOUTH MAIN REEF ROAD DROP OFF AND LOAD,TURN LEFT INTO PLANTATION ROAD DROP OFF AND LOAD,TURN RIGHT INTO SPRINGS WEST ROAD DROP OFF AND LOAD,TURN LEFT INTO TONKMETER ROAD DROP OFF AND LOAD, TURN RIGHT INTO KGASOANE STREET DROP OFF AND LOAD,TURN LEFT INTO MASEBENI STREET DROP OFF AND LOAD,TURN RIGHT INTO SEPTEMBER STREET DROP OFF AND LOAD,TURN LEFT INTO MARULE STREET DROP OFF AND LOAD,TURN RIGHT INTO KGASOANE STREET DROP OFF AND LOAD,TURN LEFT INTO JOE MZAMANE STREET DROP OFF AND LOAD AND RETURN BACK SAME ROUTE TO SPRINGS MAIN TAXI RANK.
- 7.1.1.1 SPRINGS MAIN TAXI RANK (Origin), SELCOURT TAXI RANK (Destination) -GPEMM(STA)2223(1001OG1001VI00056028)FROM SPRINGS MAIN TAXI RANK LOAD, TURN RIGHT AT FIRST STREET, TURN LEFT INTO 5TH AVENUE, TURN RIGHT AT THIRD STREET PROCEED STRAIGHT AND JOIN NIGEL ROAD, DROP OFF AND LOAD, TURN LEFT INTO CHARTERLAND AVENUE, TURN RIGHT INTO SELCOURT TAXI RANK DROP OFF AND LOAD.
- 7.1.1.1 SPRINGS MAIN TAXI RANK (Origin), SELCOURT TAXI RANK (Destination) -GPEMM(STA)2223.A1(1001OG1001VI00056029)FROM SPRINGS MAIN TAXI RANK LOAD, TURN RIGHT INTO FIRST STREET, TURN LEFT INTO 5TH AVENUE, TURN RIGHT AT THIRD STREET PROCEED STRAIGHT AND JOIN NIGEL ROAD, DROP OFF AND LOAD, TURN LEFT INTO DAVIS DRIVE DROP OFF AND LOAD, TURN LEFT INTO JAN SMUTS STREET DROP OFF AND LOAD, TURN RIGHT INTO WIT ROAD DROP OFF AND LOAD, TURN LEFT INTO JANSEN ROAD DROP OFF AND LOAD, TURN RIGHT INTO HASSETT ROAD DROP OFF AND LOAD, TURN RIGHT INTO COWAN ROAD DROP OFF AND LOAD, TURN RIGHT INTO BUTLER STREET, DROP OFF AND LOAD, TURN LEFT INTO WIT STREET DROP OFF AND LOAD, TURN RIGHT INTO BUTLER STREET, DROP OFF AND LOAD, TURN LEFT INTO WIT STREET DROP OFF AND LOAD, TURN RIGHT INTO CHARTERLAND AVENUE, DROP OFF AND LOAD, TURN LEFT INTO SELCOURT TAXI RANK DROP OFF AND LOAD.
- 7.1.1.1 SPRINGS MAIN TAXI RANK (Origin), ENSTRA TEMPORARY ALLOCATED TAXI RANK NEXT TO CARLETON PAPER AT 3RD STREET (Destination) - GPEMM(STA)2224(1001OG1001VJ00056030)FROM SPRINGS MAIN TAXI RANK LOAD, TURN LEFT INTO FIRST STREET, TURN LEFT INTO 1ST AVENUE, TURN LEFT INTO 4TH AVENUE, PROCEED STRAIGHT AND TURNN RIGHT INTO 3RD STREET, PROCEED STRAIGHT AND TURN RIGHT INTO ENSTRA TEMPORARAY ALLOCATED TAXI RANK INTO AT 3RD STREET DROP OFF AND LOAD AND RETURN BACK SAME ROUTE TO SPRINGS MAIN TAXI RANK.
- 7.1.1.1 SPRINGS MAIN TAXI RANK (Origin), DUDUZA NALA TAXI RANK (Destination) -GPEMM(STA)2225(1001OG10010600056031)FROM SPRINGS MAIN TAXI RANK LOAD, TURN RIGHT INTO FIRST STREET, TURN LEFT INTO FIFTH AVENUE, TURN RIGHT INTO THIRD STREET PROCEED THEN JOIN NIGEL ROAD PROCEED, PASS DUNNOTAR TAXI RANK, DROP OFF, TURN RIGHT TO VLAKFONTEIN ROAD DROP OFF, TURN LEFT INTO SONNERKRAAL ROAD, TURN LEFT INTO NDUDULA STREET,TURN LEFT INTO NALA STREET, TURN LEFT INTO DUDUZA NALA TAXI RANK DROP OFF AND LOAD AND RETURN BACK SAME ROUTE TO SPRINGS MAIN TAXI RANK.
- 7.1.1.2 SPRINGS MAIN TAXI RANK (Origin), DUDUZA NALA TAXI RANK (Destination) -GPEMM(STA)2225.A1(1001OG1001O600056032)FROM SPRINGS MAIN TAXI RANK LOAD, TURN RIGHT AT FIRST STREET, TURN RIGHT AT SOUTH MAIN REEF ROAD DROP OFF AND LOAD, TURN LEFT INTO PLANTATION ROAD DROP OFF AND LOAD, TURN RIGHT INTO SPRINGS WEST ROAD DROP OFF AND LOAD, TURN LEFT INTO TONKMETER ROAD DROP OFF AND LOAD, PROCEED STRAIGHT INTO SONNEKRAAL STREET DROP OFF, TURN LEFT INTO NDUDULA STREET DROP OFF, TURN LEFT INTO NALA STREET DROP OFF, TURN LEFT INTO DUDUZA NALA TAXI RANK DROP OFF AND LOAD AND RETURN BACK SAME ROUTE TO SPRINGS MAIN TAXI RANK.
- 7.1.1.2 SPRINGS MAIN TAXI RANK (Origin), TUGELA –FERRY TAXI RANK (Destination) -GPEMM(STA)2206(1001OG1001YG00056428)FROM SPRINGS MAIN TAXI RANK LOAD, TURN LEFT INTO FIRST STREET, TURN RIGHT INTO FIRST AVENUE, TURN LEWFT INTO ERMELO ROAD R29, TURN RIGHT INTO WIT ROAD ,PROCEED STRAIGHT INTO NIGEL ROAR R51, PROCEED STRAIGHT AND JOIN R42, TURN LEFT INTO HARRYSMITH N3, OFF RAMP INTO NELSON MANDELA DRIVE ,PROCEED STRAIGHT AND JOIN VOLRUST ROAD R23, PROCEED STRAIGHT INTO DAN PIENAAR STREET, TURN LEFT INTO JOUBERT STREET, TURN RIGHT INTO LANGSNEK STREET, TURN, LEFT INTO VOLKRUST TAXI RANK DROP OFF, TURN LEFT INTO ALLEN

# **CONTINUES ON PAGE 386 - PART 4**

This gazette is also available free online at www.gpwonline.co.za



STREET, TURN RIGHT INTO KERKLAND STREET, TURN RIGHT INTO VOORTREKKER STREET, PROCEED STRAIGHT INTO NEW CASTLE ROAD N11./ R34, PROCEED STRAIGHT WITH VOORTREKKER STREET INTO NEW CASTLE TAXI RANK DROP OFF, PROCEED STRAIGHT WITH VOORTREKKER STREET, INTO KERKLAND STREET, TURN RIGHT INTO ALLEN STREET, PROCEED STRAIGHT INTO LADYSMITH ROAD N11, TURN LEFT INTO R68 DUNDEE ROAD, PROCEED STRAIGHT INTO KARREL LANDMAN STREET, PROCEED STRAIGHT INTO VICTORIA STREET, PROCEED STRAIGHT INTO DUNDEE MAIN TAXI RANK DROP OFF, TURN RIGHT INTO VILSON STREET, PROCEED STRAIGHT INTO GREYTOWN ROAD R33, PROCEED STRAIGHT INTO POMEROY STREET, TURN LEFT INTO POMEROY TAXI RANK DROP OFF, RETURN BACK TO POMEROY ROAD R33, PROCEED STRAIGHT INTO CHIEFS SKRAAL DROP OFF ALONG THE ROUTE, PROCEED STRAIGHT INTO NGIDI STORE DROP OFF, PROCEED STRAIGHT INTO TUGELA FERRY MAIN STREET, TURN LEFT INTO INKANYEZI CASH & CARRY COMPLEX, INTO TUGELA FERRY TAXI RANK DROP OFF AND LOAD AND RETURN BACK SAME ROUTE TO SPRINGS TAXI RANK.

1) AOGPGP0125429 5	9 2) BV MBOKAZI 7005075618084	<ol> <li>EXT1 JABULANI, BLOCK 28/6, PO KWA-XUMA, 1868 Izizwezomsinga Long Distance Taxi Association</li> </ol>	8
4) not available	New OL	5) 1 x 15 (Seating)	
6)		Gazette Number: EKU - New App 31 (10 Sep 2018)	

7.1.) Proposed List of Routes

- 7.1.1.) Minibus taxi-type service
- 7.1.1.1. SPRINGS MAIN TAXI RANK (Origin), Tugela (Mandeni Rural) (Destination) -
- GPEMM(ILDTA)1103(1001Y21001Y300056316)1103 FROM SPRINGS KWA THEMA MAJOLA TAXI RANK LOAD, TURN RIGHT INTO GASWANE STREET, TURN LEFT INTO NIGEL ROAD N17, ON RAMP INTO N3, PROCEED STRAIGHT ON N3, TURN LEFT INTO R23, PROCEED STRAIGHT INTO M2 SOUTH, OFFRAMP INTO N3 SOUTH, PROCEED STRAIGHT AND PASS HEIDELBERG, OFF RAMP INTO R23, PASS BALFOUR, PROCEED STRAIGHT INTO STANDERTON DROP OFF, TURN RIGHT INTO WALTER SISULU DRIVE, TURN LEFT INTO DR. NELSON MANDELA DRIVE, PROCEED STRAIGHT ON R23, PROCEED STRAIGHT INTO VOLKRAST TOWN DROP OFF. PROCEED AND JOIN DAN PINAAR STREET, TURN LEFT INTO JOUBERT STREET, PROCEED STRAIGHT AND TURN RIGHT INTO LANGSNEK STREET, PROCEED STRAIGHT INTO NEW CASTLE N11, TURN LEFT INTO ALLEN STREET, TURN RIGHT INTO KERKLAND STREET, TURN RIGHT INTO VOORTREKKER STREET AND PROCEED STRAIGHT INTO NEW CASTLE TAXI RANK DROP OFF, RETURN BACK TO ALLEN STREET, AND JOIN N11, PROCEED STRAIGHT AND JOIN R621, TURN LEFT INTO R68, PROCEED STRAIGHT AND JOIN ANN STREET TURN LEFT INTO VICTORIA STREET, INTO DUNDEE TAXI RANK DROP OFF, PROCEED STRAIGHT INTO WILSON STREET, TO R23 TO POMEROY, AT POMEROY TAXI RANK DROP OFF, PROCEED STRAIGHT ON R23 DROP OFF, PROCEED STRAIGHT INTO TUGELA FERRY TAXI RANK DROP OFF RETURN BACK TO R23, PROCEED STRAIGHT AT T-JUNCTION TURN RIGHT INTO DURBAN ROAD, TURN LEFT INTO BELL STREET, TURN LEFT INTO SURGENT STREET, PROCEED STRAIGHT INTO GREYTOWN TAXI RANK DROP OFF, AND RETURN BACK SAME ROUTE TO TUGELA FERRY TAXI RANK AND LOAD AND RETURN BACK SAME ROUTE TO SPRINGS KWA THEMA MAJOLA TAXI RANK.
- 7.1.1.2. GERMISTON MAIN TAXI RANK (Origin), TUGELA FERRY TAXI RANK (Destination) -GPEMM(ILDTA)1101(1001MM1001Y310056314)FROM GERMISTON MAIN TAXI RANK LOAD, PROCEED STRAIGHT INTO PLANTATION ROAD, TURN RIGHT INTO HIGH ROAD, TURN LEFT INTO PARK ROAD, PROCEED STRAIGHT AND JOIN JACK STREET, PROCEED STRAIGHT INTO M2 SOUTH, OFFRAMP INTO N3 SOUTH, PROCEED STRAIGHT AND PASS HEIDELBERG, OFF RAMP INTO R23, PASS BALFOUR, PROCEED STRAIGHT INTO STANDERTON, TURN RIGHT INTO WALTER SISULU DRIVE, TURN LEFT INTO DR. NELSON MANDELA DRIVE, PROCEED STRAIGHT ON R23, PROCEED STRAIGHT INTO VOLKRAST TOWN PROCEED AND JOIN DAN PINAAR STREET, TURN LEFT INTO JOUBERT STREET, PROCEED STRAIGHT AND TURN RIGHT INTO LANGSNEK STREET, PROCEED STRAIGHT AND JOIN N11, PROCEED STRAIGHT AND JOIN R621, TURN LEFT INTO R68, PROCEED STRAIGHT AND JOIN ANN STREET, TURN LEFT INTO VICTORIA STREET, INTO DUNDEE TAXI RANK DROP OFF. PROCEED STRAIGHT INTO WILSON STREET TO R23 TO POMEROY AT POMEROY TAXI RANK DROP OFF, PROCEED STRAIGHT ON R23 DROP OFF, PROCEED STRAIGHT INTO TUGELA FERRY TAXI RANK DROP OFF RETURN BACK TO R23, PROCEED STRAIGHT AT T-JUNCTION TURN RIGHT INTO DURBAN ROAD, TURN LEFT INTO BELL STREET, TURN LEFT INTO SURGENT STREET, PROCEED STRAIGHT INTO GREYTOWN TAXI RANK DROP OFF, AND RETURN BACK SAME ROUTE TO TUGELA FERRY TAXI RANK AND LOAD AND RETURN BACK SAME ROUTE TO GERMISTON MAIN TAXI RANK.
- 7.1.1.3. MAYE-MAYE JOHANNESBURG TEMPORARY ALLOCATED TAXI RANK (Origin), Tugela (Mandeni Rural) (Destination) - GPCOJ(ILDTA)1102.A1(1001Y22206W810120744)FROM MAYE-MAYE JOHANNESBURG TEMPORARY ALLOCATED TAXI RANK LOAD, TURN LEFT INTO CITY SUBURBAN STREET, TURN RIGHT INTO MARITZBURG STREET TURN LEFT INTO M2 EAST, PROCEED STRAIGHT UNTIL T-JUNCTION, TURN RIGHT INTO REFFINNERY STREET TURN LEFT INTO JACK STREET, PROCEED STRAIGHT AND JOIN PARK ROAD TURN RIGHT INTO RAILWAY STREET, TURN LEFT INTO GERMISTON MAIN TAXI RANK LOAD, PROCEED STRAIGHT INTO PLANTATION ROAD, TURN RIGHT INTO HIGH ROAD, TURN LEFT INTO PARK ROAD, PROCEED STRAIGHT AND JOIN JACK STREET, PROCEED STRAIGHT INTO M2 SOUTH, OFFRAMP INTO N3 SOUTH, PROCEED STRAIGHT AND PASS HEIDELBERG, OFF RAMP INTO R23, PASS BALFOUR, PROCEED STRAIGHT INTO STANDERTON, TURN RIGHT INTO WALTER SISULU DRIVE, TURN LEFT INTO DR. NELSON MANDELA DRIVE, PROCEED

STRAIGHT ON R23, PROCEED STRAIGHT INTO VOLKRAST TOWN PROCEED AND JOIN DAN PINAAR STREET, TURN LEFT INTO JOUBERT STREET, PROCEED STRAIGHT AND TURN RIGHT INTO LANGSNEK STREET, PROCEED STRAIGHT AND JOIN N11, PROCEED STRAIGHT AND JOIN R621, TURN LEFT INTO R68, PROCEED STRAIGHT AND JOIN ANN STREET, TURN LEFT INTO VICTORIA STREET, INTO DUNDEE TAXI RANK DROP OFF, PROCEED STRAIGHT INTO WILSON STRRET, TO R23 TO POMEROY, AT POMEROY TAXI RANK DROP OFF, PROCEED STRAIGHT ON R23 DROP OFF, PROCEED STRAIGHT INTO TUGELA FERRY TAXI RANK DROP OFF, RETURN BACK TO R23, PROCEED STRAIGHT AT T-JUNCTION TURN RIGHT INTO DURBAN ROAD, TURN LEFT INTO BELL STREET, TURN LEFT INTO SURGENT STREET, PROCEED STRAIGHT INTO GREYTOWN TAXI RANK DROP OFF, AND RETURN BACK SAME ROUTE TO TUGELA FERRY TAXI RANK AND LOAD AND RETURN BACK SAME ROUTE UNTIL M2 WEST OFF RAMP BENROSE TURN RIGHT INTO VICKERS ROAD, TURN LEFT INTO MAIN REEF ROAD, TURN LEFT INTO ANDERSON STREET TURN LEFT AND TURN RIGHT INTO FARADAY TAXI RANK DROP OFF, TURN RIGHT INTO VON VILLIEGH STREET DROP OFF, TURN LEFT INTO SUPPE STREET DROP OFF, TURN RIGHT INTO YON VILLIEGH STREET DROP OFF, TURN LEFT INTO MAYE MAYE JOHANNESBURG TEMPORARY ALLOCATED TAXI RANK.

7.1.1.4. MAYE-MAYE JOHANNESBURG TEMPORARY ALLOCATED TAXI RANK (Origin), TUGELA FERRY TAXI RANK (Destination) - GPEMM(ILDTA)1102(1001Y21001Y300056315)FROM MAYE-MAYE JOHANNESBURG TEMPORARY ALLOCATED TAXI RANK LOAD, TURN LEFT INTO CITY SUBURBAN STREET, TURN RIGHT INTO MARITZBURG STREET TURN LEFT INTO M2 EAST, OFF RAMP INTO N3 SOUTH, PROCEED STRAIGHT AND PASS HEIDELBERG, OFF RAMP INTO R23, PASS BALFOUR PROCEED STRAIGHT INTO STANDERTON TURN RIGHT INTO WALTER SISULU DRIVE, TURN LEFT INTO DR. NELSON MANDELA DRIVE, PROCEED STRAIGHT ON R23, PROCEED STRAIGHT INTO VOLKRAST TOWN PROCEED AND JOIN DAN PINAAR STREET, TURN LEFT INTO JOUBERT STREET, PROCEED STRAIGHT AND TURN RIGHT INTO LANGSNEK STREET, PROCEED STRAIGHT AND JOIN N11, PROCEED STRAIGHT AND JOIN R621, TURN LEFT INTO R68, PROCEED STRAIGHT AND JOIN ANN STREET, TURN LEFT INTO VICTORIA STREET, INTO DUNDEE TAXI RANK DROP OFF, PROCEED STRAIGHT INTO WILSON STRRET, TO R23 TO POMEROY, AT POMEROY TAXI RANK DROP OFF, PROCEED STRAIGHT ON R23 DROP OFF, PROCEED STRAIGHT INTO TUGELA FERRY TAXI RANK DROP OFF AND LOAD AND RETURN BACK SAME ROUTE UNTIL M2 WEST OFF RAMP BENROSE TURN RIGHT INTO VICKERS ROAD, TURN LEFT INTO MAIN REEF ROAD, TURN LEFT INTO ANDERSON STREET TURN LEFT AND TURN RIGHT INTO FARADAY TAXI RANK DROP OFF, TURN RIGHT INTO VON VILLIEGH STREET DROP OFF, TURN LEFT INTO JEPPE STREET DROP OFF, TURN RIGHT INTO SAUR STREET DROP OFF, BREE STREET DROP OFF TURN LEFT INTO TWIST STREET DROP OFF, TURN RIGHT INTO NOORD STREET DROP OFF AND RETURN BACK TO MAYE MAYE JOHANNESBURG TEMPORARY ALLOCATED TAXI RANK.

1) AOGPGP0125429 2) ES NTSWELEKILE 6306025943080		<ol> <li>1766 KHOZA STREET, PHOMOLONG, TEMBISA,</li></ol>	
9		1632 Johannesburg Tembisa Taxi Association	
<ol> <li>4) not available</li> <li>6)</li> </ol>	New OL	5) 1 x 15 (Seating) Gazette Number:	) EKU - New App 31 (10 Sep 2018)

- 7.1.) Proposed List of Routes
- 7.1.1.) Minibus taxi-type service
- 7.1.1.1 SWAZI INN TEMPORARY ALLOCATED TAXI RANK (Origin), JOHANNESBURG NOORD STREET TEMPORARY ALLOCATED TAXI RANK (Destination) - GPEMMJTTA1201(1001MJ1001M410051804)FROM SWAZI INN TEMPORARY ALLOCATED TAXI RANK LOAD TURN LEFT INTO GEORGE NYANGA STREET TURN RIGHT INTO D.M MAROKANE STREET AND JOIN REV. RTJ NAMANE TURN RIGHT INTO ANDREW MAPHETHU ROAD AND JOIN ZUURFONTEIN ROAD OFF RAMP, LEFT JOIN MODERFONTEIN ROAD R25 TURN LEFT INTO N3 PROCEED STRAIGHT INTO M2 WEST OFF RAMP INTO CLEVELAND DROP OFF AND LOAD BACK TO M2 WEST AND OFF RAMP AT DENVER DROP OFF AND LOAD BACK TO M2 WEST OFF RAMP AT GEORGECOCH DROP OFF AND LOAD BACK TO M2 WEST INTO HARROW ROAD OFF RAMP, TURN LEFT INTO ANDERSON STREET TURN RIGHT INTO TROYE STREET AND JOIN TWIST STREET ALONG THIS ROUTE FROM ANDERSON STREET UP UNTIL JOHANNESBURG NOORD STREET TEMPORARY ALLOCATED TAXI RANK DROP OFF AND LOAD RETURN THROUGH NOORD STREET TURN RIGHT INTO CLAIM STREET TURN LEFT INTO BREE STREET TURN LEFT INTO END STREET TURN RIGHT INTO CLAIM STREET TURN LEFT INTO BREE STREET TURN LEFT INTO END STREET TURN RIGHT INTO CLAIM STREET TURN LEFT INTO BREE STREET TURN LEFT INTO END STREET TURN RIGHT INTO ROCKEY STREET TURN RIGHT INTO HARROW ROAD ON RAMP INTO M2 EAST BACK THE SAME ROUTE TO SWAZI INN TEMPORARY ALLOCATED TAXI RANK.
- 7.1.1.2. SWAZI INN TEMPORARY ALLOCATED TAXI RANK (Origin), JOHANNESBURG NOORD STREET TEMPORARY ALLOCATED TAXI RANK (Destination) - GPEMMJTTA1201A1(1001MJ1001M410051805)FROM SWAZI INN TEMPORARY ALLOCATED TAXI RANK LOAD TURN LEFT INTO GEORGE NYANGA STREET TURN RIGHT INTO D.M MAROKANE STREET AND JOIN REV. RTJ NAMANE TURN RIGHT INTO ANDREW MAPHETHU ROAD AND JOIN ZUURFONTEIN ROAD PROCEED STRAIGHT AND JOIN S.M SONGO ROAD TURN RIGHT BARBARA ROAD TURN LEFT INTO ISANDO VALLEY ROAD TURN RIGHT INTO R24 OFF RAMP INTO EDENVALE DROP OFF AND LOAD PROCEEDON RAMP INTO R24 JOIN BROADWAY DROP OFF ALONG BROADWAY ROAD TURN RIGHT INTO KITCHNER ROAD PROCEED STRAIGHT INTO BEZEIDENHOUT ROAD DROP OFF AND JOIN COMMISSIONER

STREET DROP OFF TURN RIGHT INTO VON WIELIGH STREET DROP OFF PROCEED STRAIGHT AND TURN IGHT INTO BREE STREET DROP OFF PROCEED STRAIGHT AND TURN LEFT INTO TWIST STREET DROP OFF PROCEED STRAIGHT AND TURN RIGHT INTO JOHANNESBURG NOORD STREET TEMPORARY ALLOCATED TAXI RANK LOAD. IN RETURN TRIP TURN RIGHT INTO CLAIM STREET PROCEED AND JOIN MOOI STREET TURN LEFT INTO MARKET STREET RETURN BACK THE SAME ROUTE TO SWAZI INN TEMPORARY ALLOCATED TAXI RANK

- 7.1.1.3. PHOMOLONG TAXI RANK (Origin), JOHANNESBURG NOORD STREET TEMPORARY ALLOCATED TAXI RANK (Destination) GPEMMJTTA1202(1001MS1001M410051806)FROM PHOMOLONG TAXI RANK LOAD TURN LEFT INTO FREEDOM ROAD TURN LEFT INTO MODDERFONTEIN M39 STREET TURN RIGHT INTO ANDREW MAPHETHU STREET AND JOIN ZUURFONTEIN ROAD OFF RAMP, LEFT JOIN MODERFONTEIN ROAD R25 TURN LEFT INTO N3 PROCEED STRAIGHT INTO M2 WEST OFF RAMP INTO CLEVELAND DROP OFF AND LOAD BACK TO M2 WEST AND OFF RAMP AT DENVER DROP OFF AND LOAD BACK TO M2 WEST OFF RAMP AT GEORGECOCH DROP OFF AND LOAD BACK TO M2 WEST INTO HARROW ROAD OFF RAMP, TURN LEFT INTO ANDERSON STREET TURN RIGHT INTO TROYE STREET AND JOIN TWIST STREET ALONG THIS ROUTE FROM ANDERSON STREET UP UNTIL JOHANNESBURG NOORD STREET TEMPORARY ALLOCATED TAXI RANK DROP OFF AND LOAD RETURN THROUGH NOORD STREET TURN RIGHT INTO CLAIM STREET TURN LEFT INTO BREE STREET TURN LEFT INTO END STREET TURN RIGHT INTO HARROW ROAD ON RAMP INTO M2 BACK THE SAME ROUTE TO PHOMOLONG TAXI RANK.
- 7.1.1.4. PHOMOLONG TAXI RANK (Origin), JOHANNESBURG NOORD STREET TEMPORARY ALLOCATED TAXI RANK (Destination) GPEMMJTTA1202A1(1001MS1001M410051807)FROM PHOMOLONG TAXI RANK LOAD TURN LEFT INTO TURN LEFT INT FREEDOM ROAD AND TURN LEFT INTO MODDERFONTEIN M39 TURN RIGHT INTO ANDREW MAPHETHU STREET AND JOIN ZUURFONTEIN ROAD PROCEED STRAIGHT AND JOIN S.M SONGO ROAD TURN RIGHT BARBARA ROAD TURN LEFT INTO ISANDO VALLEY ROAD TURN RIGHT INTO R24 OFF RAMP INTO EDENVALE DROP OFF AND LOAD PROCEEDON RAMP INTO R24 JOIN BROADWAY DROP OFF ALONG BROADWAY ROAD TURN RIGHT INTO KITCHNER ROAD PROCEED STRAIGHT INTO BEZEIDENHOUT ROAD DROP OFF AND JOIN COMMISSIONER STREET DROP OFF TURN RIGHT INTO VON WIELIGH STREET DROP OFF PROCEED STRAIGHT AND TURN RIGHT INTO JOHANNESBURG NOORD STREET TEMPORARY ALLOCATED TAXI RANK LOAD. IN RETURN TRIP TURN RIGHT INTO CLAIM STREET PROCEED AND JOIN MOOI STREET TURN LEFT INTO MARKET STREET RETURN BACK THE SAME ROUTE PHOMOLONG TAXI RANK.
- 7.1.1.5. MODDERFONTEIN/LONG MEADOW/FOUNDER'S VIEW TEMPORARY ALLOCATED TAXI RANK (Origin), JOHANNESBURG NOORD STREET TEMPORARY ALLOCATED TAXI RANK (Destination) -GPEMMJTTA1203(1001MU1001M410051808)FROM MODDERFONTEIN/LONG MEADOW/ FOUNDER'S VIEW TEMPORARY ALLOCATED TAXI RANK LOAD JOIN MODERFONTEIN ROAD R25, ON THE LEFT, OR RIGHT THEY LINK ALONG THE WAY TURN LEFT INTO N3 LINKSFIELD ROEDE JOIN R24,B OFF RAMP INTO EASTGATE SHOPPING CENTRE DROP OFF AND LOAD AND ON RAMP INTO R24 JOIN BROADWAY DROP OFF ALONG BROADWAY ROAD TURN RIGHT INTO KITCHNER ROAD PROCEED STRAIGHT INTO BEZEIDENHOUT ROAD DROP OFF AND JOIN COMMISSIONER STREET DROP OFF TURN RIGHT INTO VON WIELIGH STREET DROP OFF PROCEED STRAIGHT AND TURN IGHT INTO BREE STREET DROP OFF PROCEED STRAIGHT AND TURN LEFT INTO TWIST STREET DROP OFF PROCEED STRAIGHT AND TURN RIGHT INTO JOHANNESBURG NOORD STREET TEMPORARY ALLOCATED TAXI RANK LOAD. IN RETURN TRIP TURN RIGHT INTO CLAIM STREET PROCEED AND JOIN MOOI STREET TURN LEFT INTO MARKET STREET RETURN BACK THE SAME ROUTE TO MODDERFONTEIN/LONG MEADOW/FOUNDERS VIEW TEMPORARY ALLOCATED TAXI RANK.
- 7.1.1.6. TEMBISA THITENG TAXI RANK (Origin), JOHANNESBURG NOORD STREET TEMPORARY ALLOCATED TAXI RANK (Destination) GPEMMJTTA1204(1001MK1001M410051809)FROM THITENG TAXI RANK LOAD TURN RIGHT INTO ANDREW MAPHETHU STREET AND JOIN ZUURFONTEIN ROAD PROCEED STRAIGHT AND JOIN S.M SONGO ROAD TURN RIGHT BARBARA ROAD TURN LEFT INTO ISANDO VALLEY ROAD TURN RIGHT INTO R24 OFF RAMP INTO EDENVALE DROP OFF AND LOAD PROCEED ON R24 OFF RAMP INTO EASTGATE SHOPPING CENTRE DROP OFF AND LOAD AND ON RAMP INTO R24 JOIN BROADWAY DROP OFF ALONG BROADWAY ROAD TURN RIGHT INTO KITCHNER ROAD PROCEED STRAIGHT INTO BEZEIDENHOUT ROAD DROP OFF AND JOIN COMMISSIONER STREET DROP OFF TURN RIGHT INTO VON WIELIGH STREET DROP OFF PROCEED STRAIGHT AND TURN LEFT INTO TWIST STREET DROP OFF PROCEED STRAIGHT AND TURN LEFT INTO TWIST STREET DROP OFF PROCEED STRAIGHT AND TURN RIGHT INTO KITCELED STRAIGHT AND TURN RIGHT INTO BEEL DROP OFF PROCEED STRAIGHT AND TURN LEFT INTO TWIST STREET DROP OFF PROCEED STRAIGHT AND TURN RIGHT INTO BEEL DROP OFF PROCEED STRAIGHT AND TURN LEFT INTO TWIST STREET DROP OFF PROCEED STRAIGHT AND TURN RIGHT INTO CLAIM STREET PROCEED AND JOIN MOOI STREET TURN LEFT INTO MARKET STREET RETURN BACK THE SAME ROUTE TO THITENG TAXI RANK.
- 7.1.1.7. TEMBISA THITENG TAXI RANK (Origin), JOHANNESBURG NOORD STREET TEMPORARY ALLOCATED TAXI RANK (Destination) - GPEMMJTTA1204A1(1001MK1001M410051810)FROM THITENG TAXI RANK LOAD TURN LEFT INTO ANDREW MAPHETHU ROAD JOIN MODERFONTEIN ROAD R25, ON THE LEFT, OR RIGHT THEY LINK ALONG THE

WAY TURN LEFT INTO N3 LINKSFIELD ROAD OFF RAMP M2 WEST OFF RAMP INTO CLEVELAND DROP OFF AND LOAD BACK TO M2 WEST AND OFF RAMP AT DENVER DROP OFF AND LOAD BACK TO M2 WEST OFF RAMP AT GEORGECOCH DROP OFF AND LOAD BACK TO M2 WEST INTO HARROW ROAD OFF RAMP, TURN LEFT INTO ANDERSON STREET TURN RIGHT INTO TROYE STREET AND JOIN TWIST STREET ALONG THIS ROUTE FROM ANDERSON STREET UP UNTIL JOHANNESBURG NOORD STREET TEMPORARY ALLOCATED TAXI RANK DROP OFF AND LOAD. TURN RIGHT INTO JOHANNESBURG NOORD STREET TEMPORARY ALLOCATED TAXI RANK DROP OFF AND LOAD RETURN THROUGH NOORD STREET TURN RIGHT INTO CLAIM STREET TURN LEFT INTO BREE STREET TURN LEFT INTO END STREET TURN RIGHT INTO GREEN STREET TURN RIGHT INTO HARROW ROAD ON RAMP INTO M2 EAST BACK THE SAME ROUTE TO THITENG TAXI RANK.

- 7.1.1.8. OR TAMBO INTERNATIONAL AIRPORT TEMPORARY ALLOCATED TAXI RANK (Origin), JOHANNESBURG NOORD STREET TEMPORARY ALLOCATED TAXI RANK (Destination) GPEMMJTTA1205(1001K61001M410051811)FROM JOHANNESBURG INTERNATIONAL AIRPORT TEMPORARY ALLOCATED TAXI RANK LOAD JOIN R21 PROCEED STRAIGHT TO R24 OFF RAMP INTO EDENVALE DROP OFF AND LOAD PROCEED ON R24 OFF RAMP INTO EASTGATE SHOPPING CENTRE DROP OFF AND LOAD AND ON RAMP INTO R24 JOIN BROADWAY DROP OFF ALONG BROADWAY ROAD TURN RIGHT INTO KITCHNER ROAD PROCEED STRAIGHT INTO BEZEIDENHOUT ROAD DROP OFF AND JOIN COMMISSIONER STREET DROP OFF TURN RIGHT INTO VON WIELIGH STREET DROP OFF PROCEED STRAIGHT AND TURN LEFT INTO TWIST STREET DROP OFF PROCEED STRAIGHT AND TURN RIGHT INTO JOHANNESBURG NOORD STREET TEMPORARY ALLOCATED TAXI RANK LOAD. IN RETURN TRIP TURN RIGHT INTO CLAIM STREET PROCEED AND JOIN MOOI STREET TURN LEFT INTO MARKET STREET RETURN BACK THE SAME ROUTE TO JOHANNESBURG INTERNATIONAL AIRPORT TAXI RANK.
- 7.1.1.9. OR TAMBO INTERNATIONAL AIRPORT TEMPORARY ALLOCATED TAXI RANK (Origin), JOHANNESBURG NOORD STREET TEMPORARY ALLOCATED TAXI RANK (Destination) GPEMMJTTA1205A1(1001K61001M410051812)FROM JOHANNESBURG INTERNATIONAL AIRPORT TEMPORARY ALLOCATED TAXI RANK LOAD JOIN R21 PROCEED STRAIGHT TO R24 OFF RAMP INTO EDENVALE DROP OFF AND LOAD PROCEED ON R24 OFF RAMP LEFT INTO N3 PROCEED STRAIGHT INTO M2 WEST OFF RAMP INTO CLEVELAND DROP OFF AND LOAD BACK TO M2 WEST AND OFF RAMP AT DENVER DROP OFF AND LOAD BACK TO M2 WEST OFF RAMP AT GEORGECOCH DROP OFF AND LOAD BACK TO M2 WEST INTO HARROW ROAD OFF RAMP, TURN LEFT INTO ANDERSON STREET TURN RIGHT INTO TROYE STREET AND JOIN TWIST STREET ALONG THIS ROUTE FROM ANDERSON STREET UP UNTIL JOHANNESBURG NOORD STREET TEMPORARY ALLOCATED TAXI RANK DROP OFF AND LOAD. TURN RIGHT INTO JOHANNESBURG NOORD STREET TURN RIGHT INTO CLAIM STREET TURN LEFT INTO BREE STREET TURN LEFT INTO END STREET TURN RIGHT INTO CLAIM STREET TURN RIGHT INTO HARROW ROAD OFF AND LOAD TAXI RANK DROP OFF AND LOAD. TURN RIGHT INTO STREET TURN RIGHT INTO CLAIM STREET TURN LEFT INTO BREE STREET TURN LEFT INTO RIGHT INTO END STREET TURN RIGHT INTO CLAIM STREET TURN RIGHT INTO HARROW ROAD ON RAMP INTO M2 EAST BACK THE SAME ROUTE TO JOHANNESBURG INTERNATIONAL AIRPORT TEMPORARY ALLOCATED TAXI RANK DROP OFF AND LOAD RAMP INTO M2 EAST BACK THE SAME ROUTE TO JOHANNESBURG INTERNATIONAL AIRPORT TEMPORARY ALLOCATED TAXI RANK.
- 7.1.1.1 ISANDO TEMPORARY ALLOCATED TAXI RANK (Origin), JOHANNESBURG NOORD STREET TEMPORARY ALLOCATED TAXI RANK (Destination) - GPEMMJTTA1206(1205KP1001M410051813)FROM ISANDO TEMPORARY ALLOCATED TAXI RANK LOAD TURN LEFT INTO FOUNDRY STREET PROCEED STRAIGHT TURN RIGHT INTO BARBARA ZON ROAD TURN LEFT INTO R24 OFF RAMP INTO EDENVALE DROP OFF AND LOAD PROCEED ON R24 OFF RAMP LEFT INTO N3 PROCEED STRAIGHT INTO M2 WEST OFF RAMP INTO CLEVELAND DROP OFF AND LOAD BACK TO M2 WEST AND OFF RAMP AT DENVER DROP OFF AND LOAD BACK TO M2 WEST OFF RAMP AT GEORGECOCH DROP OFF AND LOAD BACK TO M2 WEST INTO HARROW ROAD OFF RAMP, TURN LEFT INTO ANDERSON STREET TURN RIGHT INTO TROYE STREET AND JOIN TWIST STREET ALONG THIS ROUTE FROM ANDERSON STREET UP UNTIL JOHANNESBURG NOORD STREET TEMPORARY ALLOCATED TAXI RANK DROP OFF AND LOAD. TURN RIGHT INTO JOHANNESBURG NOORD STREET TEMPORARY ALLOCATED TAXI RANK DROP OFF AND LOAD RETURN THROUGH NOORD STREET TURN RIGHT INTO CLAIM STREET TURN LEFT INTO BREE STREET TURN LEFT INTO END STREET TURN RIGHT INTO CLAIM STREET TURN LEFT INTO BREE STREET TURN LEFT INTO END STREET TURN RIGHT INTO GREEN STREET TURN RIGHT INTO HARROW ROAD ON RAMP INTO M2 EAST BACK THE SAME ROUTE TO ISANDO TEMPORARY ALLOCATED TAXI RANK.
- 7.1.1.1 ISANDO TEMPORARY ALLOCATED TAXI RANK (Origin), JOHANNESBURG NOORD STREET TEMPORARY ALLOCATED TAXI RANK (Destination) - GPEMMJTTA1206A1(1205KP1001M410051814)FROM ISANDO TEMPORARY ALLOCATED TAXI RANK LOAD TURN LEFT INTO FOUNDRY STREET PROCEED STRAIGHT TURN RIGHT BARBARA ZON ROAD TURN LEFT INTO HERMAN ROAD PROCEED STRAIGHT AND TURN LEFT INTO KUSHKES STREET DROP OFF AND LOAD AND BACK TO HERMAN ROAD TURN LEFT INTO GERMISTON ROAD DROP OFF AND LOAD TURN RIGHT AND JOIN N12 (JOHANNESBURG) PROCEED STRAIGHT AND JOIN R24 OFF RAMP INTO EASTGATE SHOPPING CENTRE DROP OFF AND LOAD AND ON RAMP INTO R24 JOIN BROADWAY DROP OFF ALONG BROADWAY ROAD TURN RIGHT INTO KITCHNER ROAD PROCEED STRAIGHT INTO BEZEIDENHOUT ROAD DROP OFF AND JOIN COMMISSIONER STREET DROP OFF TURN RIGHT INTO VON WIELIGH STREET DROP OFF PROCEED STRAIGHT AND TURN RIGHT INTO BREE STREET DROP OFF PROCEED STRAIGHT AND TURN LEFT INTO TWIST STREET DROP OFF PROCEED STRAIGHT AND TURN RIGHT INTO JOHANNESBURG NOORD STREET TEMPORARY ALLOCATED TAXI RANK LOAD. IN RETURN TRIP TURN RIGHT INTO CLAIM STREET PROCEED AND JOIN MOOI STREET TURN LEFT INTO MARKET STREET RETURN BACK THE SAME ROUTE TO ISANDO TEMPORARY ALLOCATED TAXI RANK.

- 7.1.1.1 ISANDO TEMPORARY ALLOCATED TAXI RANK (Origin), JOHANNESBURG NOORD STREET TEMPORARY ALLOCATED TAXI RANK (Destination) - GPEMMJTTA1206A2(1205KP1001M410051815)FROM ISANDO TEMPORARY ALLOCATED TAXI RANK LOAD TURN LEFT INTO FOUNDRY STREET PROCEED STRAIGHT TURN RIGHT INTO BARBARA ZON ROAD TURN LEFT INTO HERMAN ROAD PROCEED STRAIGHT AND TURN LEFT INTO KUSHKES STREET DROP OFF AND LOAD AND BACK TO HERMAN ROAD TURN RIGHT INTO GERMISTON ROAD DROP OFF AND LOAD TURN LEFT AND JOIN R24 OFF RAMP INTO EASTGATE SHOPPING CENTRE DROP OFF AND LOAD AND ON RAMP INTO R24 JOIN BROADWAY DROP OFF ALONG BROADWAY ROAD TURN RIGHT INTO KITCHNER ROAD PROCEED STRAIGHT INTO BEZEIDENHOUT ROAD DROP OFF AND JOIN COMMISSIONER STREET DROP OFF TURN RIGHT INTO VON WIELIGH STREET DROP OFF PROCEED STRAIGHT AND TURN RIGHT INTO BREE STREET DROP OFF PROCEED STRAIGHT AND TURN LEFT INTO TWIST STREET DROP OFF PROCEED STRAIGHT AND TURN RIGHT INTO JOHANNESBURG NOORD STREET TEMPORARY ALLOCATED TAXI RANK LOAD. IN RETURN TRIP TURN RIGHT INTO CLAIM STREET PROCEED AND JOIN MOOI STREET TURN LEFT INTO MARKET STREET RETURN BACK THE SAME ROUTE TO ISANDO TEMPORARY ALLOCATED TAXI RANK.
- 7.1.1.1 KEMPTON PARK TEMPORARY ALLOCATED TAXI RANK(HOLDING BAY) (Origin), JOHANNESBURG NOORD STREET TEMPORARY ALLOCATED TAXI RANK (Destination) - GPEMMJTTA1207(1205KP1001M410051816)FROM KEMPTON PARK TEMPORARY ALLOCATED TAXI RANK LOAD (HOLDING AREA) TURN LEFT INTO PRETORIA ROAD ,TURN RIGHT INTO CENTRAL ROAD, TURN RIGHT INTO R21, PROCEED STRAIGHT INTO R24, OFF RAMP INTO EDENVALE DROP OFF AND LOAD PROCEED ON R24 OFF RAMP INTO EASTGATE SHOPPING CENTRE DROP OFF AND LOAD AND ON RAMP INTO R24 JOIN BROADWAY DROP OFF ALONG BROADWAY ROAD TURN RIGHT INTO KITCHNER ROAD PROCEED STRAIGHT INTO BEZEIDENHOUT ROAD DROP OFF AND JOIN COMMISSIONER STREET DROP OFF TURN RIGHT INTO VON WIELIGH STREET DROP OFF PROCEED STRAIGHT AND TURN IGHT INTO BREE STREET DROP OFF PROCEED STRAIGHT AND TURN LEFT INTO TWIST STREET DROP OFF PROCEED STRAIGHT AND TURN RIGHT INTO JOHANNESBURG NOORD STREET TEMPORARY ALLOCATED TAXI RANK LOAD. IN RETURN TRIP TURN RIGHT INTO CLAIM STREET PROCEED AND JOIN MOOI STREET TURN LEFT INTO MARKET STREET RETURN BACK THE SAME ROUTE TO KEMPTON PARK TEMPORARY ALLOCATED (HOLDING AREA).
- 7.1.1.1 EDENVALE TAXI RANK (Origin), JOHANNESBURG NOORD STREET TEMPORARY ALLOCATED TAXI RANK (Destination) - GPEMMJTTA1210(1001MI1001M410051820)FROM EDENVALE TAXI RANK LOAD PROCCE STRAIGHT INTO JAN VAN JASVELDT CURVE INTO ANDRIES PRETORIUS ROAD,PROCEED STRAIGHT INTO VAN RIEBECK AVENUE ,TURN RIGHT INTO R24, OFF RAMP INTO EDENVALE DROP OFF AND LOAD PROCEED ON R24 OFF RAMP INTO EASTGATE SHOPPING CENTRE DROP OFF AND LOAD AND ON RAMP INTO R24 JOIN BROADWAY DROP OFF ALONG BROADWAY ROAD TURN RIGHT INTO KITCHENER ROAD PROCEED STRAIGHT INTO BEZUIDENHOUT ROAD DROP OFF AND JOIN COMMISSIONER STREET DROP OFF TURN RIGHT INTO VON WIELIGH STREET DROP OFF PROCEED STRAIGHT AND TURN RIGHT INTO BREE STREET DROP OFF PROCEED STRAIGHT AND TURN LEFT INTO TWIST STREET DROP OFF PROCEED STRAIGHT AND TURN RIGHT INTO JOHANNESBURG NOORD STREET TEMPORARY ALLOCATED TAXI RANK LOAD. RETURN TRIP: TURN RIGHT INTO CLAIM STREET PROCEED AND JOIN MOOI STREET TURN LEFT INTO MARKET STREET RETURN BACK THE SAME ROUTE TO EDENVALE TAXI RANK.
- 7.1.1.1 MEADOWDALE KUSHKES STREET TEMPORARY ALLOCATED TAXI RANK (Origin), JOHANNESBURG NOORD STREET TEMPORARY ALLOCATED TAXI RANK (Destination) GPEMMJTTA1208(1001MT1001M410051819)FROM MEADOWDALE KUSHKES STREET TEMPORARY ALLOCATED TAXI RANK LOAD TURN LEFT INTO HERMAN ROAD PROCEED STRAIGHT TURN LEFT AND JOIN GERMISTON ROAD TURN RIGHT AND JOIN N12 (JOHANNESBURG) PROCEED STRAIGHT AND JOIN R24 OFF RAMP INTO EASTGATE SHOPPING CENTRE DROP OFF AND LOAD AND ON RAMP INTO R24 JOIN BROADWAY DROP OFF ALONG BROADWAY ROAD TURN RIGHT INTO KITCHNER ROAD PROCEED STRAIGHT INTO BEZEIDENHOUT ROAD DROP OFF AND JOIN COMMISSIONER STREET DROP OFF TURN RIGHT INTO VON WIELIGH STREET DROP OFF PROCEED STRAIGHT AND TURN RIGHT INTO BREE STREET DROP OFF PROCEED STRAIGHT AND TURN RIGHT INTO BREE STREET DROP OFF PROCEED STRAIGHT AND TURN RIGHT INTO BREE STREET DROP OFF PROCEED STRAIGHT AND TURN RIGHT INTO BREE STREET DROP OFF PROCEED STRAIGHT AND TURN RIGHT INTO BREE STREET DROP OFF PROCEED STRAIGHT AND TURN RIGHT INTO BREE STREET DROP OFF PROCEED STRAIGHT AND TURN RIGHT INTO JOHANNESBURG NOORD STREET TEMPORARY ALLOCATED TAXI RANK LOAD. IN RETURN TRIP TURN RIGHT INTO CLAIM STREET PROCEED AND JOIN MOOI STREET TURN LEFT INTO MARKET STREET RETURN BACK THE SAME ROUTE TO MEADOWDALE KUSHKES TEMPORARY ALLOCATED TAXI RANK.
- 7.1.1.1 MEADOWDALE KUSHKES STREET TEMPORARY ALLOCATED TAXI RANK (Origin), JOHANNESBURG NOORD STREET TEMPORARY ALLOCATED TAXI RANK (Destination) - GPEMMJTTA1209(1001MT1001M410051818)FROM MEADOWDALE KUSHKES STREET TEMPORARY ALLOCATED TAXI RANK LOAD TURN LEFT INTO HERMAN ROAD PROCEED STRAIGHT TURN RIGHT AND JOIN GERMISTON ROAD DROP OFF AND LOAD AND TURN LEFT AND JOIN R24 OFF RAMP INTO EASTGATE SHOPPING CENTRE DROP OFF AND LOAD AND ON RAMP INTO R24 JOIN BROADWAY DROP OFF ALONG BROADWAY ROAD TURN RIGHT INTO KITCHNER ROAD PROCEED STRAIGHT INTO BEZEIDENHOUT ROAD DROP OFF AND JOIN COMMISSIONER STREET DROP OFF TURN

RIGHT INTO VON WIELIGH STREET DROP OFF PROCEED STRAIGHT AND TURN RIGHT INTO BREE STREET DROP OFF PROCEED STRAIGHT AND TURN LEFT INTO TWIST STREET DROP OFF PROCEED STRAIGHT AND TURN RIGHT INTO JOHANNESBURG NOORD STREET TEMPORARY ALLOCATED TAXI RANK LOAD. IN RETURN TRIP TURN RIGHT INTO CLAIM STREET PROCEED AND JOIN MOOI STREET TURN LEFT INTO MARKET STREET RETURN BACK THE SAME ROUTE TO MEADOWDALE KUSHKES TEMPORARY ALLOCATED TAXI RANK.

7.1.1.1 KEMPTON PARK TEMPORARY ALLOCATED TAXI RANK(HOLDING BAY) (Origin), JOHANNESBURG NOORD STREET TEMPORARY ALLOCATED TAXI RANK (Destination) - GPEMMJTTA1207A1(1001K61001M410051817)FROM KEMPTON PARK TEMPORARY ALLOCATED TAXI RANK LOAD (HOLDING AREA) TURN LEFT INTO PRETORIA ROAD ,TURN RIGHT INTO CENTRAL ROAD, TURN RIGHT INTO R21, PROCEED STRAIGHT INTOR24 OFF RAMP LEFT INTO N3 PROCEED STRAIGHT INTO M2 WEST OFF RAMP INTO CLEVELAND DROP OFF AND LOAD BACK TO M2 WEST AND OFF RAMP AT DENVER DROP OFF AND LOAD BACK TO M2 WEST OFF RAMP NOAD OFF RAMP, TURN LEFT INTO ANDERSON STREET TURN RIGHT INTO TROYE STREET AND JOIN TWIST STREET ALONG THIS ROUTE FROM ANDERSON STREET UP UNTIL JOHANNESBURG NOORD STREET TEMPORARY ALLOCATED TAXI RANK DROP OFF AND LOAD RETURN THROUGH NOORD STREET TURN RIGHT INTO CLAIM STREET TURN RIGHT INTO BREE STREET TURN LEFT INTO END STREET TURN RIGHT INTO END STREET TURN RIGHT INTO CLAIM STREET TURN RIGHT INTO MORD STREET TURN RIGHT INTO CLAIM STREET TURN RIGHT INTO BACK TO M2 WEST AND STREET TURN RIGHT INTO CLAIM STREET TURN RIGHT INTO BACK TO MS TREET TURN RIGHT INTO CLAIM STREET TURN RIGHT INTO BACK TO MS AND STREET TURN RIGHT INTO CLAIM STREET TURN RIGHT INTO MS AND STREET TURN RIGHT INTO CLAIM STREET TURN RIGHT INTO MS AND STREET TURN RIGHT INTO CLAIM STREET TURN RIGHT INTO MS AND STREET TURN RIGHT INTO CLAIM STREET TURN RIGHT INTO BREE STREET TURN LEFT INTO END STREET TURN RIGHT INTO MS AND STREET TURN R

1) AOGPGP0125430 0	0 2) ES NTSWELEKILE 6306025943080	<ol> <li>1766 KHOZA STREET, PHOMOLONG, TEMBISA, 1632 Johannesburg Tembisa Taxi Association</li> </ol>
4) not available	New OL	5) 1 x 15 (Seating)
6)		Gazette Number: EKU - New App 31 (10 Sep 2018)

7.1.) Proposed List of Routes

7.1.1.) Minibus taxi-type service

- 7.1.1.1. ISANDO TEMPORARY ALLOCATED TAXI RANK (Origin), JOHANNESBURG NOORD STREET TEMPORARY ALLOCATED TAXI RANK (Destination) - GPEMMJTTA1206A2(1205KP1001M410051815)FROM ISANDO TEMPORARY ALLOCATED TAXI RANK LOAD TURN LEFT INTO FOUNDRY STREET PROCEED STRAIGHT TURN RIGHT INTO BARBARA ZON ROAD TURN LEFT INTO HERMAN ROAD PROCEED STRAIGHT AND TURN LEFT INTO KUSHKES STREET DROP OFF AND LOAD AND BACK TO HERMAN ROAD TURN RIGHT INTO GERMISTON ROAD DROP OFF AND LOAD TURN LEFT AND JOIN R24 OFF RAMP INTO EASTGATE SHOPPING CENTRE DROP OFF AND LOAD AND ON RAMP INTO R24 JOIN BROADWAY DROP OFF ALONG BROADWAY ROAD TURN RIGHT INTO KITCHNER ROAD PROCEED STRAIGHT INTO BEZEIDENHOUT ROAD DROP OFF AND JOIN COMMISSIONER STREET DROP OFF TURN RIGHT INTO VON WIELIGH STREET DROP OFF PROCEED STRAIGHT AND TURN RIGHT INTO BREE STREET DROP OFF PROCEED STRAIGHT AND TURN LEFT INTO TWIST STREET DROP OFF PROCEED STRAIGHT AND TURN RIGHT INTO JOHANNESBURG NOORD STREET TEMPORARY ALLOCATED TAXI RANK LOAD. IN RETURN TRIP TURN RIGHT INTO CLAIM STREET PROCEED AND JOIN MOOI STREET TURN LEFT INTO MARKET STREET RETURN BACK THE SAME ROUTE TO ISANDO TEMPORARY ALLOCATED TAXI RANK.
- 7.1.1.2. KEMPTON PARK TEMPORARY ALLOCATED TAXI RANK(HOLDING BAY) (Origin), JOHANNESBURG NOORD STREET TEMPORARY ALLOCATED TAXI RANK (Destination) - GPEMMJTTA1207(1205KP1001M410051816)FROM KEMPTON PARK TEMPORARY ALLOCATED TAXI RANK LOAD (HOLDING AREA) TURN LEFT INTO PRETORIA ROAD ,TURN RIGHT INTO CENTRAL ROAD, TURN RIGHT INTO R21, PROCEED STRAIGHT INTO R24, OFF RAMP INTO EDENVALE DROP OFF AND LOAD PROCEED ON R24 OFF RAMP INTO EASTGATE SHOPPING CENTRE DROP OFF AND LOAD AND ON RAMP INTO R24 JOIN BROADWAY DROP OFF ALONG BROADWAY ROAD TURN RIGHT INTO KITCHNER ROAD PROCEED STRAIGHT INTO BEZEIDENHOUT ROAD DROP OFF AND JOIN COMMISSIONER STREET DROP OFF TURN RIGHT INTO VON WIELIGH STREET DROP OFF PROCEED STRAIGHT AND TURN IGHT INTO BREE STREET DROP OFF PROCEED STRAIGHT AND TURN LEFT INTO TWIST STREET DROP OFF PROCEED STRAIGHT AND TURN RIGHT INTO JOHANNESBURG NOORD STREET TEMPORARY ALLOCATED TAXI RANK LOAD. IN RETURN TRIP TURN RIGHT INTO CLAIM STREET PROCEED AND JOIN MOOI STREET TURN LEFT INTO MARKET STREET RETURN BACK THE SAME ROUTE TO KEMPTON PARK TEMPORARY ALLOCATED (HOLDING AREA).
- 7.1.1.3. ISANDO TEMPORARY ALLOCATED TAXI RANK (Origin), JOHANNESBURG NOORD STREET TEMPORARY ALLOCATED TAXI RANK (Destination) - GPEMMJTTA1206(1205KP1001M410051813)FROM ISANDO TEMPORARY ALLOCATED TAXI RANK LOAD TURN LEFT INTO FOUNDRY STREET PROCEED STRAIGHT TURN RIGHT INTO BARBARA ZON ROAD TURN LEFT INTO R24 OFF RAMP INTO EDENVALE DROP OFF AND LOAD PROCEED ON R24 OFF RAMP LEFT INTO N3 PROCEED STRAIGHT INTO M2 WEST OFF RAMP INTO CLEVELAND DROP OFF AND LOAD BACK TO M2 WEST AND OFF RAMP AT DENVER DROP OFF AND LOAD BACK TO M2 WEST OFF RAMP AT GEORGECOCH DROP OFF AND LOAD BACK TO M2 WEST INTO HARROW ROAD OFF RAMP, TURN

LEFT INTO ANDERSON STREET TURN RIGHT INTO TROYE STREET AND JOIN TWIST STREET ALONG THIS ROUTE FROM ANDERSON STREET UP UNTIL JOHANNESBURG NOORD STREET TEMPORARY ALLOCATED TAXI RANK DROP OFF AND LOAD. TURN RIGHT INTO JOHANNESBURG NOORD STREET TEMPORARY ALLOCATED TAXI RANK DROP OFF AND LOAD RETURN THROUGH NOORD STREET TURN RIGHT INTO CLAIM STREET TURN LEFT INTO BREE STREET TURN LEFT INTO END STREET TURN RIGHT INTO GREEN STREET TURN RIGHT INTO HARROW ROAD ON RAMP INTO M2 EAST BACK THE SAME ROUTE TO ISANDO TEMPORARY ALLOCATED TAXI RANK.

- 7.1.1.4. ISANDO TEMPORARY ALLOCATED TAXI RANK (Origin), JOHANNESBURG NOORD STREET TEMPORARY ALLOCATED TAXI RANK (Destination) - GPEMMJTTA1206A1(1205KP1001M410051814)FROM ISANDO TEMPORARY ALLOCATED TAXI RANK LOAD TURN LEFT INTO FOUNDRY STREET PROCEED STRAIGHT TURN RIGHT BARBARA ZON ROAD TURN LEFT INTO HERMAN ROAD PROCEED STRAIGHT AND TURN LEFT INTO KUSHKES STREET DROP OFF AND LOAD AND BACK TO HERMAN ROAD TURN LEFT INTO GERMISTON ROAD DROP OFF AND LOAD TURN RIGHT AND JOIN N12 (JOHANNESBURG) PROCEED STRAIGHT AND JOIN R24 OFF RAMP INTO EASTGATE SHOPPING CENTRE DROP OFF AND LOAD AND ON RAMP INTO R24 JOIN BROADWAY DROP OFF ALONG BROADWAY ROAD TURN RIGHT INTO KITCHNER ROAD PROCEED STRAIGHT INTO BEZEIDENHOUT ROAD DROP OFF AND JOIN COMMISSIONER STREET DROP OFF TURN RIGHT INTO VON WIELIGH STREET DROP OFF PROCEED STRAIGHT AND TURN RIGHT INTO BREE STREET DROP OFF PROCEED STRAIGHT AND TURN LEFT INTO TWIST STREET DROP OFF PROCEED STRAIGHT AND TURN RIGHT INTO JOHANNESBURG NOORD STREET TEMPORARY ALLOCATED TAXI RANK LOAD. IN RETURN TRIP TURN RIGHT INTO CLAIM STREET PROCEED AND JOIN MOOI STREET TURN LEFT INTO MARKET STREET RETURN BACK THE SAME ROUTE TO ISANDO TEMPORARY ALLOCATED TAXI RANK.
- 7.1.1.5. OR TAMBO INTERNATIONAL AIRPORT TEMPORARY ALLOCATED TAXI RANK (Origin), JOHANNESBURG NOORD STREET TEMPORARY ALLOCATED TAXI RANK (Destination) GPEMMJTTA1205(1001K61001M410051811)FROM JOHANNESBURG INTERNATIONAL AIRPORT TEMPORARY ALLOCATED TAXI RANK LOAD JOIN R21 PROCEED STRAIGHT TO R24 OFF RAMP INTO EDENVALE DROP OFF AND LOAD PROCEED ON R24 OFF RAMP INTO EASTGATE SHOPPING CENTRE DROP OFF AND LOAD AND ON RAMP INTO R24 JOIN BROADWAY DROP OFF ALONG BROADWAY ROAD TURN RIGHT INTO KITCHNER ROAD PROCEED STRAIGHT INTO BEZEIDENHOUT ROAD DROP OFF AND JOIN COMMISSIONER STREET DROP OFF TURN RIGHT INTO VON WIELIGH STREET DROP OFF PROCEED STRAIGHT AND TURN LEFT INTO TWIST STREET DROP OFF PROCEED STRAIGHT AND TURN RIGHT INTO JOHANNESBURG NOORD STREET TEMPORARY ALLOCATED TAXI RANK LOAD. IN RETURN TRIP TURN RIGHT INTO CLAIM STREET PROCEED AND JOIN MOOI STREET TURN LEFT INTO MARKET STREET RETURN BACK THE SAME ROUTE TO JOHANNESBURG INTERNATIONAL AIRPORT TAXI RANK.
- 7.1.1.6. OR TAMBO INTERNATIONAL AIRPORT TEMPORARY ALLOCATED TAXI RANK (Origin), JOHANNESBURG NOORD STREET TEMPORARY ALLOCATED TAXI RANK (Destination) GPEMMJTTA1205A1(1001K61001M410051812)FROM JOHANNESBURG INTERNATIONAL AIRPORT TEMPORARY ALLOCATED TAXI RANK LOAD JOIN R21 PROCEED STRAIGHT TO R24 OFF RAMP INTO EDENVALE DROP OFF AND LOAD PROCEED ON R24 OFF RAMP LEFT INTO N3 PROCEED STRAIGHT INTO M2 WEST OFF RAMP INTO CLEVELAND DROP OFF AND LOAD BACK TO M2 WEST AND OFF RAMP AT DENVER DROP OFF AND LOAD BACK TO M2 WEST OFF RAMP AT GEORGECOCH DROP OFF AND LOAD BACK TO M2 WEST INTO HARROW ROAD OFF RAMP, TURN LEFT INTO ANDERSON STREET TURN RIGHT INTO TROYE STREET AND JOIN TWIST STREET ALONG THIS ROUTE FROM ANDERSON STREET UP UNTIL JOHANNESBURG NOORD STREET TURN ALLOCATED TAXI RANK DROP OFF AND LOAD RETURN THROUGH NOORD STREET TURN RIGHT INTO CLAIM STREET TURN LEFT INTO BREE STREET TURN LEFT INTO BREE TURN RIGHT INTO END STREET TURN RIGHT INTO CLAIM STREET TURN RIGHT INTO BREE STREET TURN LEFT INTO RIGHT INTO END STREET TURN RIGHT INTO CLAIM STREET TURN RIGHT INTO M2 EAST BACK THE SAME ROUTE TO JOHANNESBURG INTERNATIONAL AIRPORT TEMPORARY ALLOCATED TAXI RANK DRAD ON RAMP INTO M2 EAST BACK THE SAME ROUTE TO JOHANNESBURG INTERNATIONAL AIRPORT TEMPORARY ALLOCATED TAXI RANK.
- 7.1.1.7. TEMBISA THITENG TAXI RANK (Origin), JOHANNESBURG NOORD STREET TEMPORARY ALLOCATED TAXI RANK (Destination) GPEMMJTTA1204(1001MK1001M410051809)FROM THITENG TAXI RANK LOAD TURN RIGHT INTO ANDREW MAPHETHU STREET AND JOIN ZUURFONTEIN ROAD PROCEED STRAIGHT AND JOIN S.M SONGO ROAD TURN RIGHT BARBARA ROAD TURN LEFT INTO ISANDO VALLEY ROAD TURN RIGHT INTO R24 OFF RAMP INTO EDENVALE DROP OFF AND LOAD PROCEED ON R24 OFF RAMP INTO EASTGATE SHOPPING CENTRE DROP OFF AND LOAD AND ON RAMP INTO R24 JOIN BROADWAY DROP OFF ALONG BROADWAY ROAD TURN RIGHT INTO KITCHNER ROAD PROCEED STRAIGHT INTO BEZEIDENHOUT ROAD DROP OFF AND JOIN COMMISSIONER STREET DROP OFF TURN RIGHT INTO VON WIELIGH STREET DROP OFF PROCEED STRAIGHT AND TURN LEFT INTO TWIST STREET DROP OFF PROCEED STRAIGHT AND TURN LEFT INTO TWIST STREET DROP OFF PROCEED STRAIGHT AND TURN RIGHT INTO BEEL DROP OFF PROCEED STRAIGHT AND TURN LEFT INTO TURNS TREET DROP OFF PROCEED STRAIGHT INTO JOHANNESBURG NOORD STREET TEMPORARY ALLOCATED TAXI RANK LOAD. IN RETURN TRIP TURN RIGHT INTO CLAIM STREET PROCEED AND JOIN MOOI STREET TURN LEFT INTO MARKET STREET RETURN BACK THE SAME ROUTE TO THITENG TAXI RANK.
- 7.1.1.8. TEMBISA THITENG TAXI RANK (Origin), JOHANNESBURG NOORD STREET TEMPORARY ALLOCATED TAXI RANK 174

(Destination) - GPEMMJTTA1204A1(1001MK1001M410051810)FROM THITENG TAXI RANK LOAD TURN LEFT INTO ANDREW MAPHETHU ROAD JOIN MODERFONTEIN ROAD R25, ON THE LEFT, OR RIGHT THEY LINK ALONG THE WAY TURN LEFT INTO N3 LINKSFIELD ROAD OFF RAMP M2 WEST OFF RAMP INTO CLEVELAND DROP OFF AND LOAD BACK TO M2 WEST AND OFF RAMP AT DENVER DROP OFF AND LOAD BACK TO M2 WEST OFF RAMP AT GEORGECOCH DROP OFF AND LOAD BACK TO M2 WEST INTO HARROW ROAD OFF RAMP, TURN LEFT INTO ANDERSON STREET TURN RIGHT INTO TROYE STREET AND JOIN TWIST STREET ALONG THIS ROUTE FROM ANDERSON STREET UP UNTIL JOHANNESBURG NOORD STREET TEMPORARY ALLOCATED TAXI RANK DROP OFF AND LOAD. TURN RIGHT INTO JOHANNESBURG NOORD STREET TEMPORARY ALLOCATED TAXI RANK DROP OFF AND LOAD RETURN THROUGH NOORD STREET TURN RIGHT INTO CLAIM STREET TURN LEFT INTO BREE STREET TURN LEFT INTO END STREET TURN RIGHT INTO GREEN STREET TURN RIGHT INTO HARROW ROAD ON RAMP INTO M2 EAST BACK THE SAME ROUTE TO THITENG TAXI RANK.

- 7.1.1.9. PHOMOLONG TAXI RANK (Origin), JOHANNESBURG NOORD STREET TEMPORARY ALLOCATED TAXI RANK (Destination) GPEMMJTTA1202A1(1001MS1001M410051807)FROM PHOMOLONG TAXI RANK LOAD TURN LEFT INTO TURN LEFT INT FREEDOM ROAD AND TURN LEFT INTO MODDERFONTEIN M39 TURN RIGHT INTO ANDREW MAPHETHU STREET AND JOIN ZUURFONTEIN ROAD PROCEED STRAIGHT AND JOIN S.M SONGO ROAD TURN RIGHT BARBARA ROAD TURN LEFT INTO ISANDO VALLEY ROAD TURN RIGHT INTO R24 OFF RAMP INTO EDENVALE DROP OFF AND LOAD PROCEEDON RAMP INTO R24 JOIN BROADWAY DROP OFF ALONG BROADWAY ROAD TURN RIGHT INTO KITCHNER ROAD PROCEED STRAIGHT INTO BEZEIDENHOUT ROAD DROP OFF AND JOIN COMMISSIONER STREET DROP OFF TURN RIGHT INTO VON WIELIGH STREET DROP OFF PROCEED STRAIGHT AND TURN RIGHT INTO JOHANNESBURG NOORD STREET TEMPORARY ALLOCATED TAXI RANK LOAD. IN RETURN TRIP TURN RIGHT INTO CLAIM STREET PROCEED AND JOIN MOOI STREET TURN LEFT INTO MARKET STREET RETURN BACK THE SAME ROUTE PHOMOLONG TAXI RANK.
- 7.1.1.1 MODDERFONTEIN/LONG MEADOW/FOUNDER'S VIEW TEMPORARY ALLOCATED TAXI RANK (Origin), JOHANNESBURG NOORD STREET TEMPORARY ALLOCATED TAXI RANK (Destination) -GPEMMJTTA1203(1001MU1001M410051808)FROM MODDERFONTEIN/LONG MEADOW/ FOUNDER'S VIEW TEMPORARY ALLOCATED TAXI RANK LOAD JOIN MODERFONTEIN ROAD R25, ON THE LEFT, OR RIGHT THEY LINK ALONG THE WAY TURN LEFT INTO N3 LINKSFIELD ROEDE JOIN R24,B OFF RAMP INTO EASTGATE SHOPPING CENTRE DROP OFF AND LOAD AND ON RAMP INTO R24 JOIN BROADWAY DROP OFF ALONG BROADWAY ROAD TURN RIGHT INTO KITCHNER ROAD PROCEED STRAIGHT INTO BEZEIDENHOUT ROAD DROP OFF AND JOIN COMMISSIONER STREET DROP OFF TURN RIGHT INTO VON WIELIGH STREET DROP OFF PROCEED STRAIGHT AND TURN IGHT INTO BREE STREET DROP OFF PROCEED STRAIGHT AND TURN LEFT INTO TWIST STREET DROP OFF PROCEED STRAIGHT AND TURN RIGHT INTO JOHANNESBURG NOORD STREET TEMPORARY ALLOCATED TAXI RANK LOAD. IN RETURN TRIP TURN RIGHT INTO CLAIM STREET PROCEED AND JOIN MOOI STREET TURN LEFT INTO MARKET STREET RETURN BACK THE SAME ROUTE TO MODDERFONTEIN/LONG MEADOW/FOUNDERS VIEW TEMPORARY ALLOCATED TAXI RANK.
- 7.1.1.1 SWAZI INN TEMPORARY ALLOCATED TAXI RANK (Origin), JOHANNESBURG NOORD STREET TEMPORARY ALLOCATED TAXI RANK (Destination) - GPEMMJTTA1201A1(1001MJ1001M410051805)FROM SWAZI INN TEMPORARY ALLOCATED TAXI RANK LOAD TURN LEFT INTO GEORGE NYANGA STREET TURN RIGHT INTO D.M MAROKANE STREET AND JOIN REV. RTJ NAMANE TURN RIGHT INTO ANDREW MAPHETHU ROAD AND JOIN ZUURFONTEIN ROAD PROCEED STRAIGHT AND JOIN S.M SONGO ROAD TURN RIGHT BARBARA ROAD TURN LEFT INTO ISANDO VALLEY ROAD TURN RIGHT INTO R24 OFF RAMP INTO EDENVALE DROP OFF AND LOAD PROCEEDON RAMP INTO R24 JOIN BROADWAY DROP OFF ALONG BROADWAY ROAD TURN RIGHT INTO KITCHNER ROAD PROCEED STRAIGHT INTO BEZEIDENHOUT ROAD DROP OFF AND JOIN COMMISSIONER STREET DROP OFF TURN RIGHT INTO VON WIELIGH STREET DROP OFF PROCEED STRAIGHT AND TURN IGHT INTO BREE STREET DROP OFF PROCEED STRAIGHT AND TURN LEFT INTO TWIST STREET DROP OFF PROCEED STRAIGHT AND TURN RIGHT INTO JOHANNESBURG NOORD STREET TEMPORARY ALLOCATED TAXI RANK LOAD. IN RETURN TRIP TURN RIGHT INTO CLAIM STREET PROCEED AND JOIN MOOI STREET TURN LEFT INTO MARKET STREET RETURN BACK THE SAME ROUTE TO SWAZI INN TEMPORARY ALLOCATED TAXI RANK
- 7.1.1.1 PHOMOLONG TAXI RANK (Origin), JOHANNESBURG NOORD STREET TEMPORARY ALLOCATED TAXI RANK (Destination) - GPEMMJTTA1202(1001MS1001M410051806)FROM PHOMOLONG TAXI RANK LOAD TURN LEFT INTO FREEDOM ROAD TURN LEFT INTO MODDERFONTEIN M39 STREET TURN RIGHT INTO ANDREW MAPHETHU STREET AND JOIN ZUURFONTEIN ROAD OFF RAMP, LEFT JOIN MODERFONTEIN ROAD R25 TURN LEFT INTO N3 PROCEED STRAIGHT INTO M2 WEST OFF RAMP INTO CLEVELAND DROP OFF AND LOAD BACK TO M2 WEST AND OFF RAMP AT DENVER DROP OFF AND LOAD BACK TO M2 WEST OFF RAMP AT GEORGECOCH DROP OFF AND LOAD BACK TO M2 WEST INTO HARROW ROAD OFF RAMP, TURN LEFT INTO ANDERSON STREET TURN RIGHT INTO TROYE STREET AND JOIN TWIST STREET ALONG THIS ROUTE FROM ANDERSON STREET UP UNTIL JOHANNESBURG NOORD STREET TEMPORARY ALLOCATED TAXI RANK DROP OFF AND LOAD RETURN THROUGH NOORD STREET TURN RIGHT INTO CLAIM STREET TURN LEFT INTO BREE STREET TURN LEFT INTO END STREET TURN RIGHT INTO ROCKY STREET TURN RIGHT INTO HARROW

ROAD ON RAMP INTO M2 EAST BACK THE SAME ROUTE TO PHOMOLONG TAXI RANK.

- 7.1.1.1 SWAZI INN TEMPORARY ALLOCATED TAXI RANK (Origin), JOHANNESBURG NOORD STREET TEMPORARY ALLOCATED TAXI RANK (Destination) - GPEMMJTTA1201(1001MJ1001M410051804)FROM SWAZI INN TEMPORARY ALLOCATED TAXI RANK LOAD TURN LEFT INTO GEORGE NYANGA STREET TURN RIGHT INTO D.M MAROKANE STREET AND JOIN REV. RTJ NAMANE TURN RIGHT INTO ANDREW MAPHETHU ROAD AND JOIN ZUURFONTEIN ROAD OFF RAMP, LEFT JOIN MODERFONTEIN ROAD R25 TURN LEFT INTO N3 PROCEED STRAIGHT INTO M2 WEST OFF RAMP INTO CLEVELAND DROP OFF AND LOAD BACK TO M2 WEST AND OFF RAMP AT DENVER DROP OFF AND LOAD BACK TO M2 WEST OFF RAMP AT GEORGECOCH DROP OFF AND LOAD BACK TO M2 WEST INTO HARROW ROAD OFF RAMP, TURN LEFT INTO ANDERSON STREET TURN RIGHT INTO TROYE STREET AND JOIN TWIST STREET ALONG THIS ROUTE FROM ANDERSON STREET UP UNTIL JOHANNESBURG NOORD STREET TEMPORARY ALLOCATED TAXI RANK DROP OFF AND LOAD RETURN THROUGH NOORD STREET TURN RIGHT INTO CLAIM STREET TURN LEFT INTO BREE STREET TURN LEFT INTO END STREET TURN RIGHT INTO CLAIM STREET TURN LEFT INTO BREE STREET TURN LEFT INTO END STREET TURN RIGHT INTO CLAIM STREET TURN LEFT INTO BREE STREET TURN LEFT INTO END STREET TURN RIGHT INTO ROCKEY STREET TURN RIGHT INTO HARROW ROAD ON RAMP INTO M2 EAST BACK THE SAME ROUTE TO SWAZI INN TEMPORARY ALLOCATED TAXI RANK.
- 7.1.1.1 MEADOWDALE KUSHKES STREET TEMPORARY ALLOCATED TAXI RANK (Origin), JOHANNESBURG NOORD STREET TEMPORARY ALLOCATED TAXI RANK (Destination) - GPEMMJTTA1209(1001MT1001M410051818)FROM MEADOWDALE KUSHKES STREET TEMPORARY ALLOCATED TAXI RANK LOAD TURN LEFT INTO HERMAN ROAD PROCEED STRAIGHT TURN RIGHT AND JOIN GERMISTON ROAD DROP OFF AND LOAD AND TURN LEFT AND JOIN R24 OFF RAMP INTO EASTGATE SHOPPING CENTRE DROP OFF AND LOAD AND ON RAMP INTO R24 JOIN BROADWAY DROP OFF ALONG BROADWAY ROAD TURN RIGHT INTO KITCHNER ROAD PROCEED STRAIGHT INTO BEZEIDENHOUT ROAD DROP OFF AND JOIN COMMISSIONER STREET DROP OFF TURN RIGHT INTO VON WIELIGH STREET DROP OFF PROCEED STRAIGHT AND TURN RIGHT INTO BREE STREET DROP OFF PROCEED STRAIGHT AND TURN LEFT INTO TWIST STREET DROP OFF PROCEED STRAIGHT AND TURN RIGHT INTO JOHANNESBURG NOORD STREET TEMPORARY ALLOCATED TAXI RANK LOAD. IN RETURN TRIP TURN RIGHT INTO CLAIM STREET PROCEED AND JOIN MOOI STREET TURN LEFT INTO MARKET STREET RETURN BACK THE SAME ROUTE TO MEADOWDALE KUSHKES TEMPORARY ALLOCATED TAXI RANK.
- 7.1.1.1 KEMPTON PARK TEMPORARY ALLOCATED TAXI RANK (HOLDING BAY) (Origin), JOHANNESBURG NOORD STREET TEMPORARY ALLOCATED TAXI RANK (Destination) GPEMMJTTA1207A1(1001K61001M410051817)FROM KEMPTON PARK TEMPORARY ALLOCATED TAXI RANK LOAD (HOLDING AREA) TURN LEFT INTO PRETORIA ROAD, TURN RIGHT INTO CENTRAL ROAD, TURN RIGHT INTO R21, PROCEED STRAIGHT INTOR24 OFF RAMP LEFT INTO N3 PROCEED STRAIGHT INTO M2 WEST OFF RAMP INTO CLEVELAND DROP OFF AND LOAD BACK TO M2 WEST AND OFF RAMP AT DENVER DROP OFF AND LOAD BACK TO M2 WEST OFF RAMP INTO CLEVELAND DROP OFF AND LOAD BACK TO M2 WEST INTO HARROW ROAD OFF RAMP, TURN LEFT INTO ANDERSON STREET TURN RIGHT INTO TROYE STREET AND JOIN TWIST STREET ALONG THIS ROUTE FROM ANDERSON STREET UP UNTIL JOHANNESBURG NOORD STREET TEMPORARY ALLOCATED TAXI RANK DROP OFF AND LOAD RETURN THROUGH NOORD STREET TURN RIGHT INTO CLAIM STREET TURN RIGHT INTO BREE STREET TURN LEFT INTO END STREET TURN RIGHT INTO CLAIM STREET TURN RIGHT INTO M2 BACK THE SAME ROUTE TO KEMPTON PARK TEMPORARY ALLOCATED TAXI RANK DRAD OFF AND LOAD ON RAMP INTO M2 EAST BACK THE SAME ROUTE TO KEMPTON PARK TEMPORARY ALLOCATED TAXI RANK MORD OFF AND LOAD RAMP INTO M2 EAST BACK THE SAME ROUTE TO KEMPTON PARK TEMPORARY ALLOCATED TAXI RANK (HOLDING BAY)
- 7.1.1.1 EDENVALE TAXI RANK (Origin), JOHANNESBURG NOORD STREET TEMPORARY ALLOCATED TAXI RANK (Destination) GPEMMJTTA1210(1001MI1001M410051820)FROM EDENVALE TAXI RANK LOAD PROCCE STRAIGHT INTO JAN VAN JASVELDT CURVE INTO ANDRIES PRETORIUS ROAD,PROCEED STRAIGHT INTO VAN RIEBECK AVENUE,TURN RIGHT INTO R24, OFF RAMP INTO EDENVALE DROP OFF AND LOAD PROCEED ON R24 OFF RAMP INTO EASTGATE SHOPPING CENTRE DROP OFF AND LOAD AND ON RAMP INTO R24 JOIN BROADWAY DROP OFF ALONG BROADWAY ROAD TURN RIGHT INTO KITCHENER ROAD PROCEED STRAIGHT INTO BEZUIDENHOUT ROAD DROP OFF AND JOIN COMMISSIONER STREET DROP OFF TURN RIGHT INTO VON WIELIGH STREET DROP OFF PROCEED STRAIGHT AND TURN RIGHT INTO BREE STREET DROP OFF PROCEED STRAIGHT AND TURN RIGHT INTO BREE STREET DROP OFF PROCEED STRAIGHT AND TURN RIGHT INTO BREE STREET DROP OFF PROCEED STRAIGHT AND TURN RIGHT INTO BREE STREET DROP OFF PROCEED STRAIGHT AND TURN RIGHT INTO WIELIGH STREET DROP OFF PROCEED STRAIGHT AND TURN RIGHT INTO RIGHT INTO BREE STREET DROP OFF PROCEED STRAIGHT AND TURN RIGHT INTO RIGHT INTO BREE STREET DROP OFF PROCEED STRAIGHT AND TURN RIGHT INTO TWIST STREET DROP OFF PROCEED STRAIGHT AND TURN RIGHT INTO JOHANNESBURG NOORD STREET TEMPORARY ALLOCATED TAXI RANK LOAD.
  RETURN TRIP: TURN RIGHT INTO CLAIM STREET PROCEED AND JOIN MOOI STREET TURN LEFT INTO MARKET STREET RETURN BACK THE SAME ROUTE TO EDENVALE TAXI RANK.
- 7.1.1.1 MEADOWDALE KUSHKES STREET TEMPORARY ALLOCATED TAXI RANK (Origin), JOHANNESBURG NOORD STREET TEMPORARY ALLOCATED TAXI RANK (Destination) - GPEMMJTTA1208(1001MT1001M410051819)FROM MEADOWDALE KUSHKES STREET TEMPORARY ALLOCATED TAXI RANK LOAD TURN LEFT INTO HERMAN ROAD PROCEED STRAIGHT TURN LEFT AND JOIN GERMISTON ROAD TURN RIGHT AND JOIN N12 (JOHANNESBURG) PROCEED STRAIGHT AND JOIN R24 OFF RAMP INTO EASTGATE SHOPPING CENTRE DROP OFF AND LOAD AND ON RAMP INTO R24 JOIN BROADWAY DROP OFF ALONG BROADWAY ROAD TURN RIGHT INTO KITCHNER ROAD PROCEED STRAIGHT INTO BEZEIDENHOUT ROAD DROP OFF AND JOIN COMMISSIONER STREET DROP OFF TURN RIGHT INTO VON WIELIGH STREET DROP OFF PROCEED

STRAIGHT AND TURN RIGHT INTO BREE STREET DROP OFF PROCEED STRAIGHT AND TURN LEFT INTO TWIST STREET DROP OFF PROCEED STRAIGHT AND TURN RIGHT INTO JOHANNESBURG NOORD STREET TEMPORARY ALLOCATED TAXI RANK LOAD. IN RETURN TRIP TURN RIGHT INTO CLAIM STREET PROCEED AND JOIN MOOI STREET TURN LEFT INTO MARKET STREET RETURN BACK THE SAME ROUTE TO MEADOWDALE KUSHKES TEMPORARY ALLOCATED TAXI RANK.

1) AOGPGP0125430 2) A.B. MNTAMBO 7810300577082

6)

 3) 5217 DELLIS ROAD, BENONI, EKURHULENI, 1852 Benoni Taxi Association
 5) 1 x 15 (Seating)
 Gazette Number: EKU - New App 31 (10 Sep 2018)

- 7.1.) Proposed List of Routes
- 7.1.1.) Minibus taxi-type service
- 7.1.1.1. DAVEYTON CENTRAL TAXI RANK (Origin), ETWATWA EAST LASVEGAS TAXI RANK (Destination) -GPEMMBTA0158(1000P61001JI00051307)FROM DAVEYTON MAIN TAXI RANK LOAD, TURN LEFT INTO EISELEN STREET,TURN RIGHT INTO EISELEN STREET,TURN LEFT INTO KOPPIE MOTIBANG STREET DROP OFF AND LOAD,PROCEED STRAIGHT INTO LONDON CITY STREET DROP OFF AND LOAD,TURN LEFT INTO NGUNGUNYANE STREET DROP OFF AND LOD,TURN RIGHT ITO EMPILWENI STREET DROP OFF AND LOAD,PROCEED STRAIGHT INTO STATION STREET DROP OFF AND LOAD,TURN LEFT INTO EISELEN STREET DROP OFF AND LOAD,TURN LEFT INTO CHRIS HANI DRIVE DROP OFF AND LOAD, TURN RIGHT INTO MADIKIZELA ROAD DROP OFF AND LOAD,TURN RIGHT INTO GUINEA FOUL STREET DROP OFF AND LOAD,PROCEED STRAIGHT INTO MAIN STREET DROP OFF AND LOAD,TURN LEFT INTO EISELEN STREET DROP OFF AND LOAD TURN RIGHT INTO CHRIS HANI DRIVE DROP OFF AND LOAD, TURN RIGHT INTO MADIKIZELA ROAD DROP OFF AND LOAD,TURN RIGHT INTO GUINEA FOUL STREET DROP OFF AND LOAD,PROCEED STRAIGHT INTO MAIN STREET DROP OFF AND LOAD,TURN LEFT INTO EISELEN STREET DROP OFF AND LOAD TURN RIGHT INTO ETWATWA EAST (LASVEGAS) TAXI RANK DROP OFF AND LOAD AND RETURN BACK SAME ROUTE TO DAVEYTON MAIN TAXI RANK.
- 7.1.1.2. BARCELONA TAXI RANK (Origin), RYNFIELD TEMPORARY ALLOCATED TAXI RANK (Destination) -GPEMMBTA0155(1000PD1203E900051305)FROM BARCELONA TAXI RANK LOAD, PROCEED STRAIGHT INTO MORGAN MTEBATEBA ROAD, PROCEED STRAIGHT INTO DURANT ROAD, PROCEED STRAIGHT INTO SPRINGS ROAD DROP OFF AND LOAD, TURN LEFT INTO PRETORIA ROAD DROP OFF AND LOAD, PROCEED STRAIGHT INTO HASSIE PARK IN RYNFIELD DROP OFF AND LOAD AND RETURN BACK SAME ROUTE TO BARCELONA TAXI RANK.
- 7.1.1.3. DAVEYTON MAIN TAXI RANK (Origin), PRETORIA LONG DISTANCE TAX RANK (Destination) -GPEMMBTA0156(1000P81001FJ10051306)FROM DAVEYTON TAXI RANK LOAD,PROCEED STRAIGHT INTO EISELEN STREET,TURN LEFT INTO TURTON STREET,PROCEED STRAIGHT INTO LURRIE ROAD,TURN RIGHT INTO KERK STREET,TURN LEFT INTO GELDENHUIS STREET R32,PROCEED STRAIGHT INTO BIRCH ROAD,PROCEED STRAIGHT AND JOIN ELMA ROAD,PROCEED STRAIGHT AND JOIN THIRD STREET,TURN RIGHT INTO R23,TURN RIGHT INTO R21,PROCEED STRAIGHT INTO MANDELA DRIVE,TURN LEFT INTO BOSMAN STREET,PROCEED STRAIGHT INTO PRETORIA LONG DISTANCE TAXI RANK DROP OFF AND LOAD,AND RETURN BACK SAME ROUTE TO DAVEYTON TAXI RANK.
- 7.1.1.4. ACTONVILLE CIRCLE TAXI RANK (Origin), KINGSWAY TAXI RANK (Destination) -GPEMMBTA0153(1000BW1000P500051303)FROM ACTONVILLE CIRCLE TAXI RANK LOAD,PROCEED STRAIGHT INTO READING ROAD,TURN LEFT INTO LANCASTER ROAD,TURN LEFT INTO R23,TURN RTGHT INTO MAIN REEF ROAD,TURN LOEFT INTO R29,TURN LEFT INTO R51, DROP OFF AND LOAD,TURN LEFT INTO KINGSWAY TAXI RANK DROP OFF AND LOAD AND RETURN BACK SAME ROUTE TO ACTONVILLE CIRCLE TAXI RANK.
- 7.1.1.5. MAHAMBA TAXI RANK (Origin), KINGSWAY TAXI RANK (Destination) -GPEMMBTA0154(1000BX1000P500051304)FROM APEX INDUSTRIAL TEMPORARY ALLOCATED TAXI RANK LOAD, PROCEED STRAIGHT INTO APEX STREET, TURN RIGHT INTO DE TROIT ROAD, PROCEED STRAIGHT INTO APEX ROAD, TURN LEFT INTO MAIN REEF ROAD, TURN RIGHT INTO R29, TURN LEFT INTO R51 DROP OFF AND LOAD, TURN LEFT INTO KINGSWAY TAXI RANK DROP OFF AND LOAD AND RETURN BACK SAME ROUTE TO APEX INDUSTRIAL TEMPORARY ALLOCATED TAXI RANK.,
- 7.1.1.6. DAVEYTON MAIN TAXI RANK (Origin), SPRINGS STATION MAIN TAXI RANK (Destination) -GPEMMBTA0142(1000P81000OS00051301)FROM DAVEYTON STATION TAXI RANK LOAD,TURN RIGHT INTO EISELEN STREET, PROCEED STRAIGHT INTO HEALD ROAD,TURN RIGHT INTO KINGSWAY ROAD,TURN LEFT INTO R51 PAUL KRUGER ROAD,TURN LEFT INTO FOURTH AVENUE DROP OFF AND LOAD,TURN RIGHT INTO FIRST AVENUE DROP OFF AND LOAD,TURN LEFT INTO FIRST STREET DROP OFF AND LOAD,PROCEED STRAIGHT INTO SPRINGS STATION TAXI RANK DROP OFF AND LOAD AND RETURN BACK SAME ROUTE TO DAVEYTON MAIN TAXI RANK.
- 7.1.1.7. DUNSWART STATION TAXI RANK (Origin), KINGSWAY TAXI RANK (Destination) -

<sup>4)</sup> not available New OL

GPEMMBTA0151(1000J31000P500051302)FROM DUNSWART STATION TAXI RANK LOAD, TURN LEFT INTO LINCOLN STREET, TURN RIGHT INTO BENLEY STREET, TURN LEFT INTO READING ROAD, TURN LEFT INTO LANCASTER STREET, TURN LEFT INTO R23, TURN RIGHT INTO MAIN REEF ROAD, TURN LEFT INTO R29, TURN LEFT INTO R51, DROP OFF AND LOAD, TURN LEFT INTO KINGSWAY TAXI RANK DROP OFF LOAD AND RETURN BACK SAME ROUTE TO DUNSWART STATION TAXI RANK.

- 7.1.1.8. DAVEYTON MAIN TAXI RANK (Origin), MAMELODI DENNEBOOM TAXI RANK (Destination) -GPEMMBTA0136(1000P81000PM10051299)FROM DAVEYTON MAIN TAXI RANK LOAD, TURN LEFT INTO EISELEN STREET, TURN LEFT INTO TURTON STREET PROCEED STRAIGHT AND JOIN LURRIE ROAD, TURN RIGHT INTO KERK STREET, TURN LEFT INTO GELDENHUIS ROAD, TURN RIGHT INTO R25 BAPSFONTEIN ROAD, TURN LEFT INTO WAPADRAND LYNWOOD ROAD, PROCEED STRAIGHT INTO SIMON VERMOOD ROAD, TURN RIGHT INTO WATLOO ROAD TURN RIGHT INTO TSAMAYA ROAD, TURN RIGHT INTO MAMELODI DENNEBOOM TAXI RANK DROP 0FF AND LOAD AND RETURN BACK SAME TO DAVEYTON MAIN TAXI RANK.
- 7.1.1.9. NORTHMEAD MALL TAXI RANK (Origin), DAVEYTON MAIN TAXI RANK (Destination) -GPEMMBTA0139(1000J41000P800051300)FROM NORTHMEAD MALL TAXI RANK LOAD. PROCEED STRAIGHT INTO SECOND STREET, TURN LEFT INTO FIFTH STREET, TURN RIGHT INTO SNAKE ROAD, TURN LEFT INTO N12, OFF-RAMP AND TURN LEFT INTO R51 PAUL KRUGER ROAD, TURN RIGHT INTO KINGSWAY ROAD, TURN LEFT INTO HEALD ROAD DROP OFF AND LOAD, TURN LEFT INTO PASWANE STREET DROP OFF AND LOAD, TURN LEFT INTO NGOMANE STREET DROP OFF AND LOAD, TURN RIGHT INTO SEHOKO STREET DROP OFF AND LOAD, PROCEED STRAIGHT INTO SIGALO STREET DROP OFF AND LOAD ALONG THE ROUTE, PROCEED STRAIGHT INTO TONGA STREET DROP OFF ALONG THE ROUTE. PROCEED STRAIGHT INTO RAMZA STREET DROP OFF AND LOAD ALONG THE ROUTE, PROCEED STRAIGHT INTO DUNGENI STREET DROP OFF AND LOAD ALONG THE ROUTE, TURN RIGHT INTO GUMEDE STREETDROP OFF AND LOAD ALONG THE ROUTE, PROCEED STRAIGHT INTO TURTON STREET DROP OFF AND LOAD, PROCEED STRAIGHT INTO MOCKE STREET DROP OFF AND LOAD ALONG THE ROUTE, PROCEED STRAIGHT INTO EISELEN STREET DROP OFF AND LOAD, TURN RIGHT INTO SEYISO STREET DROP OFF AND LOAD, TURN RIGHT INTO MOLOKO STREET DROP OFF AND LOAD, TURN RIGHT INTO INAMA STREET DROP OFF AND LOAD, TURN LEFT INTO EISELEN STREET DROP OFF AND LOAD ALONG THE ROUTE. PROCEED STRAIGHT INTO DAVEYTON MAIN TAXI RANK DROP OFF AND LOAD AND RETURN BACK SAME ROUTE TO NORTHMEAD MALL TAXI RANK.
- 7.1.1.1 ETWATWA WEST TAXI RANK (Origin), BENONI TRAFFIC CIRCLE CORNER OF LIVERPOOL, BIRNMINGHAM & READING STREET (Destination) GPEMMBTA0116A2(1001JI1000XP00051289)FROM BARCELONA TAXI RANK LOAD,PROCEED STRAIGHT INTO ETWATWA WEST TAXI RANK LOAD,PROCEED STRAIGHT INTO KOPIE MOTEBANG AVENUE,TURN RIGHT INTO HOLLFONTEIN ROAD,TURN RIGHT INTO N12,OFF RAMP INTO SNAKE ROAD,TURN RIGHT INTO NEW MODDER ROAD,PROCEED STRAIGHT AND JOIN AMPHILL ROAD DROP OFF AND LOAD, TURN LEFT INTO KIMBOLTON ROAD DROP OFF AND LOAD,PROCEED STRAIGHT AND JOIN LIVERPOOL ROAD,TURN RIGHT INTO LURTON ROAD DROP OFF AND LOAD,TURN LEFT INTO BIRMINGHAM ROAD DROP OFF AND LOAD,PROCEED STRAIGHT INTO BIRMINGHAM ROAD DROP OFF AND LOAD,PROCEED STRAIGHT INTO TRAFFIC CIRCLE AT BIRMINGHAM,LIVERPOOL AND READING STREET DROP OFF AND LOAD AND RETURN BACK SAME ROUTE TO ETWATWA WEST TAXI RANK.
- 7.1.1.1 LAS VEGAS TAXI RANK (ETWATWA) (Origin), ATLAS TAXI RANK (Destination) -GPEMMBTA0135(1000PE1205LI00051298)FROM LASVEGAS TAXI RANK(ETWATWA) LOAD, TURN LEFT INTO EISELEN STREET, TURN RIGHT INTO MADIKIZELA STREET, TURN RIGHT INTO HOLLFONTEIN ROAD, TURN RIGHT INTO N12, OFF RAMP AND TURN RIGHT INTO ATLAS ROAD DROP OFF AND LOAD, TURN RIGHT INTO FINCH ROAD, TURN LEFT INTO FINCH ROADAT ATLAS TAXI RANK DROP OFF AND LOAD AND RETURN BACK SAME ROUTE TO LASVEGAS TAXI RANK(ETWATWA).
- 7.1.1.1 LAKESIDE TAXI RANK (Lake Side Mall) (Origin), FOURWAY STOP BP GARAGE TEMPORARY ALLOCATED TAXI RANK (BAPSFONTEIN) (Destination) - GPEMMBTA0110(1000P21000P800051282)FROM BENONI LAKESIDE TAXI RANK LOAD, TURN RIGHT INTO VOORTREKKER STREET, PROCEED AND JOIN SEVENTH STREET, TURN RIGHT INTO FIFTH STREET, TURN LEFT INTO PRETORIA ROAD, PROCEED STRAIGHT INTO BAPSFONTEIN FOURWAY STOP BP GARAGE TEMPORARY ALLOCATED TAXI RANK DROP OFF AND LOAD AND RETURN BACK SAME ROUTE TO BENONI LAKESIDE TAXI RANK.
- 7.1.1.1 ETWATWA WEST TAXI RANK (Origin), BENONI TRAFFIC CIRCLE CORNER OF LIVERPOOL, BIRNMINGHAM & READING STREET (Destination) GPEMMBTA0116A1(1001JI1000XP00051288)FROM BARCELONA TAXI RANK LOAD,PROCEED STRAIGHT INTO ETWATWA WEST TAXI RANK LOAD,PROCEED STRAIGHT INTO KOPIE MOTEBANG AVENUE,TURN RIGHT INTO HOLLFONTEIN ROAD,TURN RIGHT INTO N12,OFF RAMP INTO TOM JONES,TURN RIGHT INTO HARPUR STREET DROP OFF AND LOAD,TURN LEFT INTO LIVERPOOL STREET DROP OFF AND LOAD ,TURN LEFT INTO BIRMINGHAM ROAD DROP OFF AND LOAD,PROCEED STRAIGHT INTO BIRMINGHAM ROAD DROP OFF AND LOAD,PROCEED STRAIGHT INTO AND RETURN BACK SAME ROUTE TO ETWATWA WEST TAXI RANK.
- 7.1.1.1 DAVEYTON CENTRAL TAXI RANK (Origin), FARAMEYER HOSPITAL ROAD TAXI RANK (Destination) -GPEMMBTA0108(1000P81000KP00051280)FROM DAVEYTON CENTRAL TAXI RANK LOAD,PROCEED STRAIGHT INTO TURTON STREET,PROCEED STRAIGHT AND JOIN LURRIE ROAD,TURN LEFT INTO KERK STREET,PROCEED STRAIGHT INTO KINGSWAY ROAD, TURN RIGHT INTO PUTFONTEIN, PROCEED STRAIGHT

INTO N12,TURN LEFT INTO TOM JONES STREET,TURN RIGHT INTO GREAT NORTH ROAD,TURN LEFT INTO MAIN ROAD,TURN RIGHT INTO BAILEY ROAD,PROCEED STRAIGHT AND JOIN MERCURY STREET,TURN RIGHT INTO SOUTHY STREET,PROCEED STRAIGHT INTO KEI STREET,PROCEED STRAIGHT INTO HOSPITAL ROAD TURN LEFT INTO HOSPITAL TAXI RANK DROP OFF AND LOAD AND RETURN BACK SAME ROUTE TO DAVEYTON CENTRAL TAXI RANK.

- 7.1.1.1 LAKESIDE TAXI RANK (Lake Side Mall) (Origin), NORTHMEAD TAXI RANK (Destination) -GPEMMBTA0109(1000P21000J400051281)FROM BENONI LAKESIDE TAXI RANK LOAD, PROCEED STRAIGHT INTO KEMPSTON STREET, TURN RIGHT INTO VOORTREKKER STREET, PROCEED STRAIGHT AND JOIN SEVENTH STREET, TURN RIGHT INTO WEBB STREET, PROCEED STRAIGHT AND JOIN HANNEKOM STREET, TURN LEFT INTO OAK STREET, PROCEED STRAIGHT AND JOIN BENONI ROAD, TURN RIGHT INTO QUEENSBERRY STREET DROP OFF AND LOAD, TURN LEFT AND TURN RIGHT INTO HIGH ROAD , PROCEED STRAIGHT INTO GREAT NORTH ROAD DROP OFF AND LOAD, TURN RIGHT INTO BAILEY STREET DROP OFF AND LOAD, PROCEED STRAIGHT INTO STOCKROSS STREET, PROCEED STRAIGHT INTO SOUTHY STREET DROP OFF AND LOAD, PROCEED STRAIGHT INTO MAIN ROAD , PROCEED STRAIGHT INTO NORTHMEAD TAXI RANK DROP OFF AND LOAD AND RETURN BACK SAME ROUTE BACK TO BENONI LAKESIDE TAXI RANK.
- 7.1.1.1 ETWATWA EAST LASVEGAS TAXI RANK (Origin), DUNSWART STATION TAXI RANK (Destination) -GPEMMBTA0107(1001JI1000J200051278)FROM ETWATWA EAST LASVEGAS TAXI RANK LOAD,PROCEED STRAIGHT INTO EISELEN STREET,TURN RIGHT INTO MADIKIZELA STREET ,PROCEED STRAIGHT AND TURN RIGHT INTO HOLLFONTEIN ROAD,TURN RIGHT INTO N12,OFF RAMP INTO ATLAS ROAD,TURN RIGHT INTO COMMISIONER STREET,PROCEED STRAIGHT INTO DUNSWARD STATION TAXI RANK DROP OFF AND LOAD AND RETURN BACK SAME ROUTE TO THWATHWA EAST LASVEGAS TAXI RANK.
- 7.1.1.1 ETWATWA WEST TAXI RANK (Origin), DUNSWART STATION TAXI RANK (Destination) -GPEMMBTA0107A1(1001JI1000J300051279)FROM BARCELONA TAXI RANK LOAD,PROCEED STRAIGHT INTO TWATWA WEST TAXI RANK LOAD,PROCEED STRAIGHT INTO KOPIE MOTEBANG AVENUE,TURN RIGHT INTO HOLLFONTEIN ROAD,TURN RIGHT INTO N12,OFF RAMP INTO ATLAS ROAD, TURN RIGHT INTO COMMISIONER STREET,PROCEED STRAIGHT INTO DUNSWARD STATION TAXI RANK DROP OFF AND LOAD AND RETURN BACK SAME ROUTE TO TWATWA WEST TAXI RANK.
- 7.1.1.1 ETWATWA EAST LASVEGAS TAXI RANK (Origin), HOSPITAL ROAD TAXI RANK (NORTHMEAD) (Destination) -GPEMMBTA0106(1001JI1000KP00051276)FROM ETWATWA EAST LASVEGAS TAXI RANK LOAD,PROCEED STRAIGHT INTO EISELEN STREET, TURN RIGHT INTO MADIKIZELA STREET,TURN RIGHT INTO HOLLFONTEIN ROAD TURN RIGHT INTO N12,OFF RAMP INTO SNAKE ROAD ,TURN RIGHT INTO PRETORIA ROAD,TURN LEFT INTO 11TH STREET,TURN RIGHT INTO O'LLEYMEIL STREET DROP- OFF AND LOAD,PROCEED STRAIGHT INTO STOCKROS STREET,DROP OFF AND LOAD,PROCEED STRAIGHT INTO HANNEKOM STREET DROP OFF AND LOAD ALONG THE ROUTE,PROCEED STRAIGHT INTO OAKS STREET DROP OFF AND LOAD ALONG THE ROUTE,PROCEED STRAIGHT INTO GREAT NORTH ROAD DROP OFF ALONG THE ROUTE,PROCEED STRAIGHT INTO HOSPITAL ROAD DROP OFF,PROCEED STRAIGHT INTO WEBB STREET DROP OFF,PROCEED STRAIGHT INTO HOSPITAL ROAD TAXI RANK DROP OFF AND LOAD AND RETURN BACK SAME ROUTE TO ETWATWA EAST LASVEGAS TAXI RANK.
- 7.1.1.1 ETWATWA WEST TAXI RANK (Origin), HOSPITAL ROAD TAXI RANK (NORTHMEAD) (Destination) -GPEMMBTA0106A1(1001JI1000KP00051277)FROM BARCELONA TAXI RANK LOAD,PROCEED STRAIGHT INTO ETWATWA WEST TAXI RANK LOAD,PROCEED STRAIGHT INTO KOPIE MOTEBANG AVENUE,TURN RIGHT INTO HOLLFONTEIN ROAD,TURN RIGHT INTO N12,OFF RAMP INTO SNAKE ROAD,TURN RIGHT INTO PRETORIA ROAD,TURN LEFT INTO 11TH STREET,TURN RIGHT INTO O'LLERYMEIL STREET DROP- OFF AND LOAD,PROCEED STRAIGHT INTO STOCKROS STREET,DROP OFF AND LOAD,PROCEED STRAIGHT INTO HANNEKOM STREET DROP OFF AND LOAD ALONG THE ROUTE,PROCEED STRAIGHT INTO OAKS STREET DROP OFF AND LOAD ALONG THE ROUTE,PROCEED STRAIGHT INTO OAKS STREET DROP OFF AND LOAD ALONG THE ROUTE,PROCEED STRAIGHT INTO OFF ALONG THE ROUTE,PROCEED STRAIGHT INTO HOSPITAL ROAD DROP OFF,PROCEED STRAIGHT INTO WEBB STREET DROP OFF,PROCEED STRAIGHT INTO HOSPITAL ROAD TAXI RANK DROP OFF AND LOAD AND RETURN BACK SAME ROUTE TO ETWATWA WEST TAXI RANK.
- 7.1.1.2 ETWATWA EAST LASVEGAS TAXI RANK (Origin), HOSPITAL ROAD TAXI RANK (FARAMEYER) (Destination) -GPEMMBTA0105(1001JI1000KP00051274)FROM ETWATWA EAST LASVEGAS TAXI RANK LOAD,PROCEED STRAIGHT EISELEN STREET,TURN RIGHT INTO MADIKIZELA STREET ,PROCEED STRAIGHT AND TURN RIGHT INTO HOLLFONTEIN ROAD,TURN RIGHT INTO N12,OFF RAMP INTO TOM JONES,TURN RIGHT INTO GREAT NORTH ROAD,TURN LEFT INTO MAIN STREET,TURN RIGHT INTO BAYLEY STREET,PROCEED STRAIGHT INTO SOUTH STREET,PROCEED STRAIGHT INTO KEI ROAD,TURN LEFT INTO HOSPITAL ROAD TAXI RANK DROP OFF AND LOAD AND RETURN BACK SAME ROUTE TO THWATHWA EAST LASVEGAS TAXI RANK.
- 7.1.1.2 BARCELONA TAXI RANK & ETWATWA WEST TAXI RANK (Origin), HOSPITAL ROAD TAXI RANK (FARAMEYER) (Destination) - GPEMMBTA0105A1(1000PD1000KP00051275)FROM BARCELONA TAXI RANK LOAD,PROCEED STRAIGHT INTO ETWATWA WEST TAXI RANK LOAD,PROCEED STRAIGHT INTO KOPIE MOTEBANG AVENUE,TURN RIGHT INTO HOLLFONTEIN ROAD,TURN RIGHT INTO N12,OFF RAMP INTO TOM JONES,TURN RIGHT INTO GREAT NORTH ROAD,TURN LEFT INTO MAIN STREET,TURN RIGHT INTO BAYLEY STREET,PROCEED STRAIGHT INTO SOUTHY STREET,PROCEED STRAIGHT INTO KEI ROAD,TURN LEFT INTO

**398** No. 41911

HOSPITAL ROAD TAXI RANK DROP OFF AND LOAD AND RETURN BACK SAME ROUTE TO THWATHWA EAST LASVEGAS TAXI RANK.

- 7.1.1.2 LAKESIDE TAXI RANK (Lake Side Mall) (Origin), SEYISO & EISELEN STREET TEMPORARY ALLOCATED TAXI RANK (DAVEYTON) (Destination) - GPEMMBTA0103A5(1000P21000P800051272)FROM TEMPORARY ALLOCATED TAXI RANK NEXT TO LAKESIDE MALL IN BENONI LOAD,TURN RIGHT INTO VOORTREKKER STREET,PROCEED STRAIGHT AND JOIN 7TH STREET,TURN RIGHT INTO 5TH STREET,TURN LEFT INTO 2ND STREET DROP OFF AND LOAD,TURN RIGHT INTO ELEVENTH STREET DROP OFF AND LOAD,TURN LEFT INTO PRETORIA ROAD DROP OFF AND LOAD,TURN RIGHT INTO SPRINGS ROAD R51 DROP OFF AND LOAD,TURN RIGHT INTO CONCOURT STREET/SENTRAST STREET DROP OFF AND LOAD,TURN LEFT INTO TOTIUS STREET DROP OFF AND LOAD,TURN RIGHT AND JOIN SPRINGS ROAD DROP OFFAND LOAD,TURN RIGHT INTO KINGSWAY ROAD DROP OFF AND LOAD,TURN LEFT INTO HEALD STREET, DROP OFF AND LOAD AND PROCEED STRAIGHT INTO VARIOUS ALTERNATIVES,DROP OFF AND LOAD AND RETURN BACK TO LAKESIDE TAXI RANK.
- 7.1.1.2 SEYISO & EISELEN STREET TEMPORARY ALLOCATED TAXI RANK (DAVEYTON) (Origin), BENONI TRAFFIC CIRCLE CORNER OF LIVERPOOL, BIRNMINGHAM & READING STREET (Destination) GPEMMBTA0104(1000P81000XP00051273)FROM SEYISO & EISELEN TEMPORARY ALLOCATED TAXI RANK LOAD, TURN RIGHT INTO MOCKE STREET, TURN RIGHT5 INTO EISELEN STREET, PROCEED STRAIGHT INTO HEALD STREET, PROCEED STRAIGHT INTO DAVEYTON ROAD, TURN RIGHT INTO NEW MODDER ROAD, TURN RIGHT INTO AMPHILL AVENUE DROP OFF AND LOAD ALONG THE ROUTE, PROCEED STRAIGHT INTO KIMBOLTON ROAD DROP OFF ANHD LOAD ALONG THE ROUTE, PROCEED STRAIGHT INTO LIVERPOOL ROAD, TURN RIGHT INTO LUTON ROAD DROP OFF AND LOAD ALONG THE ROUTE, PROCEED STRAIGHT INTO LIVERPOOL ROAD, TURN RIGHT INTO LUTON ROAD DROP OFF AND LOAD ALONG THE ROUTE, PROCEED STRAIGHT AND TURN LEFT INTO BIRMINGHAM ROAD DROP OFF AND LOAD ALONG THE ROUTE PROCEED STRAIGHT INTO TAFRIC CIRCLE CORNER OF LIVERPOOL, BIRMINGHSAM AND READING STREET DROP OFF AND LOAD AND RETRUN BACK SAME ROUTE TO SEYISO & EISELEN TEMPORARY ALLOCATED TAXI RANK. ORIGIN & DESTINATION VISA VERSA??????
- 7.1.1.2 DAVEYTON CENTRAL TAXI RANK (Origin), ATLASVILLE TAXI RANK (Destination) -GPEMMBTA0125(1000P81205LI00051002)FROM DAVEYTON CENTRAL TAXI RANK LOAD,PROCEED STRAIGHT INTO TURTON STREET,PROCEED STRAIGHT AND JOIN LURRIE ROAD,TURN LEFT INTO KERK STREET,TURN LEFT INTO R51 PAUL KRUGER ROAD,DROP OFF AND LOAD,TURN RIGHT INTO BEDFONTEIN ROAD DROP OFF AND LOAD,TURN RIGHT INTO N12,OFF RAMP AND TURN RIGHT INTO ATLAS ROAD DROP OFF AND LOAD ALONG THE ROUTE,TURN RIGHT INTO FINCH ROAD,TURN LEFT INTO ATLAS TAXI RANK DROP OFF AND LOAD AND RETURN BACK SAME ROUTE TO DAVEYTON CENTRAL TAXI RANK.
- 7.1.1.2 LAS VEGAS TAXI RANK (ETWATWA) (Origin), ATLASVILLE TAXI RANK (Destination) -GPEMMBTA0126(1000PE1205LI00051004)FROM LASVEGAS TAXI RANK(ETWATWA) LOAD,TURN LEFT INTO EISELEN STREET,TURN RIGHT INTO MADIKIZELA STREET,TURN RIGHT INTO HOLLFONTEIN ROAD,TURN RIGHT INTO N12,OFF RAMP AND TURN RIGHT INTO ATLAS ROAD DROP OFF AND LOAD,TURN RIGHT INTO FINCH ROAD,TURN LEFT INTO FINCH ROAD DROP OFF AND LOAD AND RETURN BACK SAME ROUTE TO ETWATWA TAXI RANK (ETWATWA).
- 7.1.1.2 BENONI STATION TAXI RANK (Origin), BARCELONA TAXI RANK (Destination) -GPEMMBTA0127(1000P81000PM10051005)FROM BENONI STATION TAXI RANK LOAD, TURN LEFT INTO LURTON ROAD, TURN LEFT INTO LIVERPOOL ROAD, TURN RIGHT INTO HAPUR AVENUE, TURN LEFT INTO BUNYAN STREET, TURN RIGHT INTO N12, OFF-RAMP AND TURN LEFT INTO PUTFONTEIN ROAD DROP OFF AND LOAD, TURN LEFT INTO R51 DROP OFF AND LOAD, PROCEED STRAIGHT INTO DURANT ROAD DROP OFF AND LOAD, PROCEED STRAIGHT INTO MORGAN TEBATABA ROAD DROP OFF AND LOAD, PROCEED STRAIGHT INTO BARCELONA TAXI RANK DROP OFF AND LOAD AND RETURN BACK SAME ROUTE TO BENONI STATION TAXI RANK,
- 7.1.1.2 BENONI STATION TAXI RANK (Origin), KEMPTON PARK STATION TAXI RANK (Destination) -GPEMMBTA0128(1000J41000P800051006)FROM BENONI STATION TAXI RANK LOAD,TURN LEFT INTO LURTON ROAD,TURN LEFT INTO LIVERPOOL ROAD,TURN RIGHT INTO HAPUR AVENUE,TURN LEFT INTO BUNYAN STREET ,PROCEED STRAIGHT INTO GREAT NORTH ROAD, POMONA M32,TURN LEFT INTO ALBERTROSS ROAD,TURN RIGHT INTO LANGHOVEN STREET,TURN LEFT INTO CENTRAL AVENUE, TURN LEFT INTO PRETORIA ROAD,TURN RIGHT INTO KEPMTON PARK STATION TAXI RANK DROP OFF AND LOAD AND RETURN BACK SAME ROUTE TO BENONI STATION TAXI RANK.
- 7.1.1.2 BENONI STATION TAXI RANK (Origin), OAKMORE STATION TAXI RANK (Destination) -GPEMMBTA0129(1000P81000OS00051007)FROM BENONI STATION TAXI RANK LOAD, TURN LEFT INTO LURTON ROAD, TURN LEFT INTO LIVERPOOL ROAD, TURN RIGHT INTO HARPUR AVENUE, TURN LEFT INTO BUNYAN STREET, PROCEED STRAIGHT INTO GREAT NORTH ROAD, TURN RIGHT INTO HIGH ROAD, PROCEED STRAIGHT INTO R23, TURN RIGHT INTO WORTHS STREET, TURN LEFT INTO OAKMORE STATION TAXI RANK DROP OFF AND LOAD AND RETURN BACK SAME ROUTE TO BENONI STATION TAXI RANK.
- 7.1.1.2 DAVEYTON MAIN TAXI RANK (Origin), APEX-INDUSTRIES TAXI RANK (Destination) -GPEMMBTA0130(1000J11000P500051009)FROM DAVEYTON TAXI RANK LOAD,TURN RIGHT INTO EISELEN

STREET, PROCEED STRAIGHT INTO HEALD STREET, PROCEED STRAIGHT INTO DAVEYTON ROAD, TURN LEFT INTO MAIN REEF ROAD, TURN RIGHT INTO APEX ROAD DROP OFF AND LOAD, TURN LEFT INTO DE TROIT ROAD, TURN RIGHT INTO APEX STREET, IN APEX INDUSTRIES DROP OFF AND LOAD AND RETURN BACK SAME ROUTE TO DAVEYTON TAXI RANK.

- 7.1.1.3 LAKESIDE TAXI RANK (Lake Side Mall) (Origin), SEYISO & EISELEN STREET TEMPORARY ALLOCATED TAXI RANK (DAVEYTON) (Destination) - GPEMMBTA0103A1(1000P21000P800051265)FROM TEMPORARY ALLOCATED TAXI RANK NEXT TO LAKESIDE MALL IN BENONI LOAD,TURN LEFT INTO VOORTREKKER STREET,TURN LEFT INTO KEMPSTON STREET,TURN RIGHT INTO WILLSTEAD STREET,TURN LEFT INTO PRINCESS STREET,PROCEED STRAIGHT AND JOIN NEW MODDER ROAD,TURN LEFT INTO DAVEYTON ROAD,PROCEED STRAIGHT INTO HEALD STREET DROP OFF AND LOAD ,PROCEED STRAIGHT INTO MATHEWSON STREET DROP OFF AND LOAD,PROCEED STRAIGHT INTO BRITS STREET DROP OFF AND LOAD,U-TURN AT MATHEWSON STREET,TURN LEFT INTO SEHOKO STREET DROP OFF AND LOAD,PROCEED STRAIGHT INTO THONGA STREET DROP OFF AND LOAD, TURN LEFT INTO DUNGENI STREET DROP OFF AND LOAD,U-TURN AT DUNGENI STREET, INTO EISELEN STREET TEMPORARY ALLOCATED TAXI RANK DROP OFF AND LOAD,U-TURN AT DUNGENI STREET, INTO EISELEN STREET TEMPORARY ALLOCATED TAXI RANK DROP OFF AND LOAD AND RETURN BACK SAME ROUTE TO LAKESIDE TAXI RANK.
- 7.1.1.3 LAKESIDE TAXI RANK (Lake Side Mall) (Origin), SEYISO & EISELEN STREET TEMPORARY ALLOCATED TAXI RANK (DAVEYTON) (Destination) - GPEMMBTA0103A2(1000P21000P800051268)FROM TEMPORARY ALLOCATED TAXI RANK NEXT TO LAKESIDE MALL IN BENONI LOAD,TURN LEFT INTO VOORTREKKER STREET,TURN LEFT INTO KEMPSTON STREET,TURN RIGHT INTO WILLSTEAD STREET,TURN LEFT INTO PRINCESS STREET,PROCEED STRAIGHT AND JOIN NEW MODDER ROAD,TURN LEFT INTO DAVEYTON ROAD,PROCEED STRAIGHT INTO HEALD STREET DROP OFF AND LOAD,PROCEED STRAIGHT INTO MATHEWSON STREET DROP OFF AND LOAD,TURN LEFT INTO PHASWANA STREET DROP OFF AND LOAD,PROCEED STRAIGHT AND TURN RIGHT INTO SEHOKO STREET DROP OFF AND LOAD,PROCEED STRAIGHT INTO THONGA STREET,DROP OFF AND LOAD, PROCEED STRAIGHT INTO RHAMZA STREET DROP OFF AND LOAD,PROCEED STRAIGHT AND TURN RIGHT INTO GUMEDE STREET DROP- OFF AND LOAD,TURN LEFT INTO MOCKE STREET DROP OFF AND LOAD,PROCEED STRAIGHT INTO RHAMZA STREET DROP OFF AND LOAD,PROCEED STRAIGHT AND TURN RIGHT INTO GUMEDE STREET DROP- OFF AND LOAD,TURN LEFT INTO MOCKE STREET DROP OFF AND LOAD,TURN LEFT INTO EISELEN STREET DROP-OFF AND LOAD,PROCEED STRAIGHT INTO EISELEN STREET TEMPORARY ALLOCATED TAXI RANK DROP OFF AND LOAD AND RETURN BACK SAME ROUTE TO LAKESIDE MALL TAXI RANK(BENONI).
- 7.1.1.3 LAKESIDE TAXI RANK (Lake Side Mall) (Origin), SEYISO & EISELEN STREET TEMPORARY ALLOCATED TAXI RANK (DAVEYTON) (Destination) - GPEMMBTA0103A3(1000P21000P800051269)FROM TEMPORARY ALLOCATED TAXI RANK NEXT TO LAKESIDE MALL IN BENONI LOAD,TURN LEFT INTO VOORTREKKER STREET,TURN LEFT INTO KEMPSTON STREET,TURN RIGHT INTO WILLSTEAD STREET,TURN LEFT INTO PRINCESS STREET,PROCEED STRAIGHT AND JOIN NEW MODDER ROAD,TURN LEFT INTO DAVEYTON ROAD,PROCEED STRAIGHT INTO HEALD STREET DROP OFF AND LOAD,TURN LEFT INTO NGOMANI STREET DROP OFF AND LOAD,TUN RIGHT INTO SIGALO STREET DROP OFF AND LOAD,TURN RIGHT INTI GIJA STREET DROP-OFF AND LOAD,PROCEED STRAIGHT INTO HLAKWANE STREET DROP OFF AND LOAD,PROCEED STRAIGHT AND TURN LEFT INTO TUTON STREET DROP-OFF AND LOAD,PROCEED STRAIGHT AND TURN COFF AND LOAD,PROCEED STRAIGHT INTO SEYISO AND EISELEN STREET TEMPORARY ALLCATED TAXI RANK DROP OFF AND LOAD AND RETURN BACK SAME ROUTE TO LAKESIDE MALL TAXI RANK(BENONI).
- 7.1.1.3 LAKESIDE TAXI RANK (Lake Side Mall) (Origin), SEYISO & EISELEN STREET TEMPORARY ALLOCATED TAXI RANK (DAVEYTON) (Destination) - GPEMMBTA0103A4(1000P21000P800051271)FROM TEMPORARY ALLOCATED TAXI RANK NEXT TO LAKESIDE MALL LOAD, TURN LEFT INTO VOORTREKKER STREET, TURN LEFT INTO KEMPSTON STREET, TURN RIGHT INTO WILLSTEAD STREET, TURN LEFT INTO PRINCESS STREET, PROCEED STRAIGHT AND JOIN NEW MODDE ROAD, TURN LEFT INTO DAVEYTON ROAD, PROCEED STRAIGHT INTO HEALD STREET DROP OFF AND LOAD, PROCEED STRAIGHT AND JOIN EISELEN STREET, TURN LEFT INTO MOCKE STREET DROP OFF AND LOAD, PROCEED STRAIGHT AND TURN LEFT INTO EISELEN STREET, PROCEED STRAIGHT INTO SEYISO AND EISELEN TEMPORARY ALLOCATED TAXI RANK DROP OFF AND LOAD, AND RETURN BACK SAME ROUTE TO LAKESIDE TAXI RANK.
- 7.1.1.3 BARCELONA TAXI RANK (Origin), DUNSWART STATION TAXI RANK (Destination) -GPEMMBTA0111(1000P81000J100050971)FROM BARCELONA TAXI RANK LOAD, PROCEED STRAIGHT INTO ETWATWA WEST TAXI RANK LOAD,PROCEED STRAIGHT INTO KOPIE MOTEBANG AVENUE,TURN RIGHT INTO HOLLFONTEIN ROAD,TURN RIGHT INTO N12,OFF RAMP INTO ATLAS ROAD, TURN RIGHT INTO COMMISIONER STREET,PROCEED STRAIGHT INTO DUNSWARD STATION TAXI RANK DROP OFF AND LOAD AND RETURN BACK SAME ROUTE TO BARCELONA TAXI RANK.
- 7.1.1.3 DAVEYTON MAIN TAXI RANK (Origin), DUNSWART STATION TAXI RANK (Destination) -GPEMMBTA0112(1000XP1000P800050972)FROM DAVEYTON MAIN TAXI RANK LOAD,PROCEED STRAIGHT INTO EISELEN STREET,PROCEED STRAIGHT AND JOIN HEALD STREET,PROCEED STRAIGHT INTO DAVEYTON ROAD,TURN RIGHT INTO NEW MODDER ROAD,PROCEED STRAIGHT AND JOIN AMPHILL AVENUE,PROCEED STRAIGHT AND JOIN MAIN REEF ROAD,TURN LEFT INTO COMMISSIONER STREET,TURN RIGHT INTO DUNSWART TAXI RANK DROP OFF AND LOAD AND RETURN BACK SAME ROUTE TO DAVEYTON MAIN TAXI RANK.
- 7.1.1.3 BENONI MARKET TAXI RANK (Origin), MAMKELI STREET TEMPORARY ALLOCATED TAXI RANK (WATTVILLE) 181

(Destination) - GPEMMBTA0115(1000XP1000P100050973)FROM BENONI MARKET TAXI RANK LOAD, TURN RIGHT INTO LURTON ROAD, TURN LEFT INTO BIRMINGHAM ROAD, TURN RIGHT INTO READING ROAD, PROCEED STRAIGHT AND JOIN MABUYA STREET DROP OFF AND LOAD, TURN LEFT INTO DUBE STREET DROP OFF AND LOAD, PROCEED STRAIGHT AND TURN RIGHT INTO XABA STREET DROP OFF AND LOAD, PROCEED STRAIGHT INTO MAMKELI STREET DROP OFF AND LOAD AND RETURN BACK SAME ROUTE TO BENONI MARKET TAXI RANK.

- 7.1.1.3 BENONI STATION TAXI RANK (Origin), DAVEYTON MAIN TAXI RANK (Destination) -GPEMMBTA0113(1000XP1001FJ10050974)FROM BENONI STATION TAXI RANK LOAD, TURN LEFT INTO LIVERPOOL ROAD, TURN RIGHT INTO HARPER AVENUE, TURN RIGHT INTO VOORTREKKER STREET, TURN LEFT INTO SNAKE ROAD, TURN RIGHT INTO MAIN REEF ROAD, TURN LEFT INTO DAVEYTON ROAD, PROCEED STRAIGHT AND JOIN HEALD STREET, PROCEED STRAIGHT INTO PHASWANE STREET DROP OFF AND LOAD, PROCEED STRAIGHT INTO NGOMANE STREET DROP OFF AND LOAD, PROCEED STRAIGHT INTO NGOMANE STREET DROP OFF AND LOAD, PROCEED STRAIGHT INTO MOCKE STREET DROP OFF AND LOAD, PROCEED STRAIGHT INTO SEHOKO STREET DROP OFF AND LOAD, PROCEED STRAIGHT INTO MOCKE STREET DROP OFF AND LOAD, PROCEED STRAIGHT INTO RAMZA STREET DROP OFF AND LOAD, PROCEED STRAIGHT INTO SEHOKO STREET DROP OFF AND LOAD, PROCEED STRAIGHT INTO ISIGALO STREET DROP OFF AND LOAD, PROCEED STRAIGHT INTO RAMZA STREET DROP OFF AND LOAD, PROCEED STRAIGHT INTO GUMEDE STREET DROP OFF AND LOAD, PROCEED STRAIGHT INTO TURTON STREET DROP OFF AND LOAD, PROCEED STRAIGHT INTO MOLOKO STREET DROP OFF AND LOAD, PROCEED STRAIGHT INTO GUMEDE STREET DROP OFF AND LOAD, PROCEED STRAIGHT INTO TURTON STREET DROP OFF AND LOAD, PROCEED STRAIGHT INTO MOLOKO STREET DROP OFF AND LOAD, PROCEED STRAIGHT INTO EISELEN STREET DROP OFF AND LOAD, TURN LEFT INTO SEYISO STREET, TURN RIGHT INTO MOLOKO STREET , TURN RIGHT INTO INAMA STREET, TURN LEFT INTO EISELEN STREET, PROCEED STRAIGHT INTO DAVEYTON MAIN TAXI RANK DROP OFF AND LOAD AND RETURN BACK SAME ROUTE TO BENONI STATION TAXI RANK.
- 7.1.1.3 BENONI STATION TAXI RANK (Origin), PRETORIA BOSMAN STATION TAXI RANK (Destination) -GPEMMBTA0114(1000P71000L810050975)FROM BENONI STATION TAXI RANK LOAD,PROCEED STRAIGHT INTO LURTON ROAD, TURN LEFT INTO LIVERPOOL STREET,TURN RIGHT INTO HARPUR AVENUE,TURN LEFT INTO BUNYAN STREET,PROCEED STRAIGHT AND JOIN GREAT NORTH ROAD,TURN RIGHT INTO HIGH ROAD,PROCEED STRAIGHT AND JOIN R25 (OLIFANTS ROAD) TURN RIGHT INTO FREEWAY R21,PROCEED STRAIGHT INTO MANDELA DRIVE ,TURN LEFT INTO BOSMAN STREET, PROCEED STRAIGHT INTO BOSMAN STATION TAXI RANK DROP OFF AND LOAD AND RETURN BACK SAME ROUTE TO BENONI TAXI RANK.
- 7.1.1.3 DAVEYTON MAIN TAXI RANK (Origin), NORTHMEAD TAXI RANK (Destination) -GPEMMBTA0131(1205LB1000P500050976)FROM DAVEYTON TAXI RANK LOAD, PROCEED STRAIGHT INTO TURTON STREET, PROCEED STRAIGHT INTO LURRIE ROAD, TURN LEFT INTO KERK STREET, TURN LEFT INTO R51, TURN RIGHT INTO PUTFONTEIN ROAD, TURN RIGHT INTO N12, OFF RAMP INTO SNAKE ROAD, TURN RIGHT INTO PRETORIA ROAD, TURN LEFT INTO ELEVENTH STREET, TURN RIGHT INTO O'LERRYMEIL STREET, PROCEED STRAIGHT INTO STOCKROSS STREET, PROCEED STRAIGHT AND JOIN HANNEKOM STREET, PROCEED STRAIGHT INTO WEBB STREET DROP OFF AND LOAD, TURN RIGHT INTO GREAT NBORTH ROAD DROP OFF AND LOAD, TURN LEFT INTO HOSPITAL ROAD DROP OFF AND LOAD, TURN LEFT INTO NORTHMEAD TAXI RANK DROP OFF AND LOAD AND RETURN BACK SAME ROUTE TO DAVEYTON TAXI RANK.
- 7.1.1.4 ETWATWA EAST LASVEGAS TAXI RANK (Origin), BENONI TRAFFIC CIRCLE CORNER OF LIVERPOOL, BIRNMINGHAM & READING STREET (Destination) - GPEMMBTA0116(1000P81000XP00050977)FROM ETWATWA EAST LASVEGAS TAXI RANK LOAD,INTO EISELEN STREET,PROCEED STRAIGHT AND TURN RIGHT INTO MADIKIZELA STREET,TURN RIGHT INTO HOLLFONTEIN PROCEED STRAIGHT AND JOIN N12, OFF RAMP INTO SNAKE ROAD TURN RIGHT INTO NEW MODDER ROAD,PROCEED STRAIGHT AND JOIN AMPHILL ROAD DROP OFF AND LOAD, TURN LEFT INTO TOM JONES STREET DROP OFF AND LOAD,TURN RIGHT INTO HAPUR AVENUE DROP OFF AND LOAD, TURN LEFT INTO LIVERPOOL ROAD,TURN RIGHT INTO LURTON ROAD DROP OFF AND LOAD,TURN LEFT INTO BIRMINGHAM ROAD DROP OFF AND LOAD,PROCEED STRAIGHT INTO TRAFFIC CIRCLE AT BIRMINGHAM,LIVERPOOL AND READING DROP OFF AND LOAD AND RETURN BACK SAME ROUTE TO ETWATWA EAST LASVEGAS TAXI RANK.
- 7.1.1.4 LAKESIDE TAXI RANK (Lake Side Mall) (Origin), SEYISO & EISELEN STREET TEMPORARY ALLOCATED TAXI RANK (DAVEYTON) (Destination) - GPEMMBTA0103(1384361A2UYM00050996)FROM TEMPORARY ALLOCATED TAXI RANK NEXT TO LAKESIDE MALL IN BENONI LOAD TURN LEFT INTO VOORTREKKER STREET TURN LEFT INTO KEMPSTON STREET, TURN RIGHT INTO WILLSTEAD STREET, TURN LEFT INTO PRINCESS STREET, PROCEED STRAIGHT AND JOIN NEW MODDER ROAD, TURN LEFT INTO DAVEYTON ROAD, PROCEED STRAIGHT INTO HEALD STREET DROP OFF AND LOAD, PROCEED STRAIGHT INTO MATHEWSON STREET DROP OFF AND LOAD, PROCEED STRAIGHT INTO PHASWANA STREET DROP OFF AND LOAD, PROCEED STREET INTO NGOMANE STREET DROP OFF AND LOAD, PROCEED STRAIGHT INTO MPISANE STREET DROP OFF AND LOAD, PROCEED STRAIGHT INTO TRAFFIC CIRCLE DROP OFF AND LOAD, PROCEED STRAIGHT INTO EISELEN STREEET DROP OFF AND LOAD, PROCEED STRAIGHT INTO DAVEYTON MALL TAXI RANK DROP OFF AND LOAD, PROCEED STRAIGHT INTO EISELEN AND DUNGENI STREET DROP OFF AND LOAD, PROCEED STRAIGHT INTO WESLEY, PROCEED STRAIGHT INTO GUMEDE STREET, PROCEED STRAIGHT INTO THITHA THEATRE DROP OFF AND LOAD, PROCEED STRAIGHT INTO TUTON STREET DROP OFF AND LOAD, PROCEED STRAIGHT INTO CATHOLIC CHURCH DROP OFF AND LOAD, PROCEED STRAIGHT INTO GUMBI STREET DROP OFF AND LOAD, PROCEEED STRAIGHT INTO KWA KHUMALO SHOP DROP OFF AND LOAD, PROCEED STRAIGHT INTO POLONY PASSAGE DROP OFF AND LOAD ,PROCEED STRAIGHT INTO NKABINDE STREET DROP OFF AND LOAD, PROCEED STRAIGHT INTO BHEKUZULU AND EISELEN STREET DROP OFF AND LOAD, PROCEED

STRAIGHT INTO INAMA STREET DROP OFF AND LOAD.PROCEED STRAIGHT INTO SEYISO AND EISELEN TEMPORARY ALLOCATED TAXI RANK DROP- OFF AND LOAD AND RETURN BACK SAME ROUTE TO LAKESIDE TAXI RANK.

- 7.1.1.4 BENONI STATION TAXI RANK (Origin), OAKMOOR A (OAKMOOR STATION) (Destination) -GPEMMBTA0121(1000P11000J000050997)FROM BENONI STATION TAXI RANK LOAD, TURN LEFT INTO LURTON ROAD TURN LEFT INTO LIVERPOOL ROAD. TURN RIGHT INTO HARPUR AVENUE TURN LEFT INTO BUNYAN STREET, PROCEED STRAIGHT INTO GREAT NORTH ROAD, TURN RIGHT INTO HIGH ROAD, PROCEED STRAIGHT INTO R23, TURN RIGHT INTO WORTHS STREET, TURN LEFT INTO OAKMORE STATION TAXI RANK DROP OFF AND LOAD AND RETURN BACK SAME ROUTE TO BENONI STATION TAXI RANK.
- 7.1.1.4 DUNSWART STATION TAXI RANK (Origin), ATLAS TAXI RANK (Destination) -GPEMMBTA0123(1000P81000J400050998)FROM DUNSWART STATION TAXI RANK LOAD. TURN LEFT INTO COMMISIONER STREET, TURN RIGHT INTO MAIN REEF ROAD, TURN LEFT INTO EDWARD STREET DROP OFF AND LOAD, TURN RIGHT INTO SUNNYSIDE STREET DROP OFF AND LOAD, TURN RIGHT INTO LAKEFIELD ROAD DROP OFF AND LOAD, PROCEED STRAIGHT INTO MAIN REEF ROAD DROP OFF AND LOAD, TURN LEFT INTO FUELED STREET DROP OFF AND L0AD, PROCEED STRAIGHT INTO MERCURY STREET DROP OFF AND LOAD, PROCEED STRAIGHT INTO ATLAS TAXI RANK DROP OFF AND LOAD AND RETURN BACK SAME ROUTE TO DUNSWART STATION TAXI RANK.
- 7.1.1.4 LAS VEGAS TAXI RANK (ETWATWA) (Origin), SPRINGS STATION MAIN TAXI RANK (Destination) -GPEMMBTA0124(1000PÈ1000OS00051000)FROM LASVEGAS TAXI RANK (ETHWATHWA) LOAD, TURN LEFT INTO EISELEN STREET, TURN RIGHT INTO R555, PROCEED STRAIGHT INTO PANSY STREET, PROCEED STRAIGHT INTO MAIN WELGEDACHT DROP OFF AND LOAD, TURN LEFT INTO R29 SPRINGS ROAD DROP OFF AND LOAD TURN RIGHT INTO SECOND STREET DROP OFF AND LOAD PROCEED STRAIGHT INTO SPRINGS STATION TAXI RANK DROP OFF AND LOAD AND RETURN BACK SAME ROUTE TO LASVEGAS TAXI RANK(ETHWATHWA) .
- 7.1.1.4 DAVEYTON MAIN TAXI RANK (Origin), OAKMORE STATION TAXI RANK (Destination) -GPEMMBTA0118(1000J21000J300050980)FROM DAVEYTON MAIN TAXI RANK LOAD, TURN RIGHT INTO EISELEN STREET.PROCEED STRAIGHT INTO HEALD STREET.TURN RIGHT INTO KINGSWAY ROAD.TURN RIGHT INTO R51, TURN LEFT INTO SPRINGS ROAD, PROCEED STRAIGHT AND TURN RIGHT INTO PRETORIA ROAD, TURN LEFT INTO PUTFONTEIN ROAD, TURN RIGHT INTO R23, TURN RIGHT INTO OLD PRETORIA ROAD, TURN LEFT INTO OAKMOOR STATION TAXI RANK DROP OFF AND LOAD AND RETURN BACK SAME ROUTE TO DAVEYTON MAIN TAXI RANK .
- 7.1.1.4 BENONI STATION TAXI RANK (Origin), BARCELONA TAXI RANK (Destination) -GPEMMBTA0119(1000P11000PD00050981)FROM BENONI STATION TAXI RANK LOAD, TURN LEFT INTO LURTON ROAD, TURN LEFT INTO LIVERPOOL ROAD, TURN RIGHT INTO HAPUR AVENUE, TURN LEFT INTO BUNYAN STREET, TURN RIGHT INTO N12, OFF-RAMP AND TURN LEFT INTO PUTFONTEIN ROAD DROP OFF AND LOAD, TURN LEFT INTO R51 DROP OFF AND LOAD, PROCEED STRAIGHT INTO DURANT ROAD DROP OFF AND LOAD, PROCEED STRAIGHT INTO MORGAN TEBATABA ROAD DROP OFF AND LOAD, PROCEED STRAIGHT INTO BARCELONA TAXI RANK DROP OFF AND LOAD AND RETURN BACK SAME ROUTE TO BENONI STATION TAXI RANK.
- 7.1.1.4 LAKESIDE TAXI RANK (Lake Side Mall) (Origin), DUNGENI (Daveyton) (Destination) -GPEMMBTA0102(1000P21383T900050992) FROM LAKESIDE MALL TAXI RANK LOAD, TURN LEFT INTO VOORTREKKER STREET, TURN LEFT INTO KEMPSTON STREET, TURN RIGHT INTO WILLSTEAD STREET, TURN LEFT INTO PRINCESS STREET, PROCEED STRAIGHT AND JOIN NEW MODDE ROAD, TURN LEFT INTO DAVEYTON ROAD, PROCEED STRAIGHT INTO HEALD STREET DROP OFF AND LOAD , PROCEED STRAIGHT INTO MATHEWSON STREET DROP OFF AND LOAD PROCEED STRAIGHT INTO BRITS STREET DROP OFF AND LOAD, U-TURN AT MATHEWSON STREET, TURN LEFT INTO SEHOKO STREET DROP OFF AND LOAD, PROCEED STRAIGHT INTO THONGA STREET DROP OFF AND LOAD, TURN LEFT INTO DUNGENI STREET DROP OFF AND LOAD, U-TURN AT DUNGENI STREET, INTO EISELEN STREET DROP OFF AND LOAD AND RETURN BACK SAME ROUTE TO LAKESIDE TAXI RANK.
- 7.1.1.4 LAS VEGAS TAXI RANK (ETWATWA) (Origin), SPRINGS STATION MAIN TAXI RANK (Destination) -GPEMMBTA0132(1000BX1000P500050993)FROM LASVEGAS TAXI RANK (ETWATWA) LOAD, TURN LEFT INTO EISELEN STREET, TURN RIGHT INTO R555, PROCEED STRAIGHT INTO PANSY STREET, PROCEED STRAIGHT INTO MAIN WELGEDACHT DROP OFF AND LOAD, TURN LEFT INTO R29 SPRINGS ROAD DROP OFF AND LOAD.TURN RIGHT INTO SECOND STREET DROP OFF AND LOAD, PROCEED STRAIGHT INTO SPRINGS STATION TAXI RANK DROP OFF AND LOAD AND RETURN BACK SAME ROUTE TO LASVEGAS TAXI RANK(ETWATWA).
- 7.1.1.4 BARCELONA TAXI RANK (Origin), RYNFIELD TEMPORARY ALLOCATED TAXI RANK (Destination) -GPEMMBTA0133(1000PD1203E900050994)FROM BARCELONA TAXI RANK LOAD PROCEED STRAIGHT INTO MORGAN MTEBATEBA ROAD, PROCEED STRAIGHT INTO DURANT ROAD, PROCEED STRAIGHT INTO SPRINGS ROAD DROP OFF AND LOAD, TURN LEFT INTO PRETORIA ROAD DROP OFF AND LOAD, PROCEED STRAIGHT INTO HASSIE PARK IN RYNFIELD DROP OFF AND LOAD AND RETURN BACK SAME ROUTE TO BARCELONA

TAXI RANK.

- 7.1.1.5 DAVEYTON CENTRAL TAXI RANK (Origin), ATLASVILLE TAXI RANK (Destination) -GPEMMBTA0134(1000P81000P700050995)FROM DAVEYTON CENTRAL TAXI RANK LOAD, PROCEED STRAIGHT INTO TURTON STREET, PROCEED STRAIGHT AND JOIN LURRIE ROAD, TURN LEFT INTO KERK STREET, TURN LEFT INTO R51 PAUL KRUGER ROAD, DROP OFF AND LOAD, TURN RIGHT INTO BEDFONTEIN ROAD DROP OFF AND LOAD TURN RIGHT INTO N12 OFF RAMP AND TURN RIGHT INTO ATLAS ROAD DROP OFF AND LOAD ALONG THE ROUTE TURN RIGHT INTO FINCH ROAD TURN LEFT INTO ATLAS TAXI RANK DROP OFF AND LOAD AND RETURN BACK SAME ROUTE TO DAVEYTON CENTRAL TAXI RANK.
- 7.1.1.5 Daveyton Central (Daveyton Central) (Origin), Umtata Main Rank (Destination) -GPEMM(BTALD)0120A1(1000P830014B10198780)FROM DAVEYTON CBD TAXI RANK LOAD, TURN RIGHT INTO EISELEN STREET, PROCEED STRAIGHT INTO HEADLD STREET, TURN RIGHT INTO KINGSWAY ROAD, TURN LEFT INTO PAUL KRUGER ROAD R51, TURN RIGHT INTO N12, PROCEED STRAIGHT AND PASS HEIDELBURG, VILLIERS, WARDEN, HARRY SMITH, ESCOURT, MOOI RIVER, HOWICK, OFF RAMP INTO R99, TURN RIGHT INTO PIETERMARITZBURG, PROCEED STRAIGHT AMND PASS THE FOLLWING TOWNS RICHMOND, IXOPO, DROP OFF, PROCEED STRAIGHT AINOT UM, ZIMKHULU TAXI RANK DROP OFF, PROCEED STRAIGHT INTO KOKSTAD, DROP OFF, PROCEED STRAIGHT INTO MOUNT AYLIFF, DROP OFF, PROCEED STRAIGHT INTO MOUNT FRERE, DROP OFF, PROCEED STRAIGHT INTO QUMBU DROP OFF, PROCEED STRAIGHT INTO TSOLO DROP OFF, PROCEED STRAIGHT AND TURN RIGHT INTO MADEIRA STREET INTO EAGLES STREET TEMPORARY ALLOCATED TAXI RANK AND RETUIRN BACK SAME ROUTE TO DAVEYTTON CBD TAXI RANK.
- 7.1.1.5 Daveyton Central (Daveyton Central) (Origin), Umtata Main Rank (Destination) -GPEMM(BTALD)0120(1000P830014B10198779)FROM DAVEYTON CBD TAXI RANK LOAD.TURN RIGHT INTO EISELEN STREET, PROCEED STRAIGHT INTO HEALD STREET, TURN RIGHT INTO KINGSWAY ROAD, TURN LEFT INTO PAUL KRUGER ROAD R51,TURN RIGHT INTO N12,TURN LEFT INTO N1,TURN RIGHT INTO 12, PROCEED STRAIGHT AND PASS THE FOLLOWING TOWNS SASOL, KROONSTAD. VENTERSBURG,WYNBURG,BLOEMFONTEIN, RIEDERSBURG,SMITHFIELD,ROUXVILLE,PROCEED STRAIGHT INTO ALIWAL NORTH, DROP OFF, PROCEED STRAIGHT INTO JAMESTOWN DROP OFF, PROCEED STRAIGHT INTO DODRECHT DROP OFF, PROCEED STRAIGHT INTO INDWE DROP OFF, PROCEED STRAIGHT INTO ELLIOT DROP OFF, PROCEED STRAIGHT INTO CALA DROP OFF, PROCEED STRIAGHT INTO ENGCOBO, DROP OFF, PROCEED STRAIGHT INTO UMTATA EAGLES TEMPORARY ALLOCATED TAXI RANK, DROP OFF AND LOD AND RETURN BACK SAME ROUTE TO DAVEYTON CBD TAXI RANK.
- 7.1.1.5 BENONI STATION TAXI RANK (Origin), Kwamhlanga (Kwamahlanga) (Destination) -GPEMM(BTALD)0101(1000P18201D610198778)FROM BENONI STATION TAXI RANK LOAD, PROCEED STRAIGHT INTO LUTON ROAD, TURN LEFT INTO LIVERPOOL ROAD, TURN RIGHT INTO HARPUR AVENUE, TURN RIGHT INTO VOORTREKKER STREET.TURN LEFT INTO RANGEVIEW ROAD.PROCEED STRAIGHT AND JOIN SNAKE ROAD, PROCEED STRAIGHT AND JOIN PRETORIA ROAD, PROCEED STRAIGHT AND JOIN R25, BAPSFONTEIN ROAD, TURN LEFT INTO R568, PROCEED STRAIGHT INTO EKANGALA DROP OFF ALONG THE ROUTE, PROCEED STRAIGHT INTO KWAMHLANGA DROP OFF ALONG THE ROUTE, PROCEED STRAIGHT AND TURN RIGHT INTO KWA MHLANGA TAXI RANK DROP OFF AND LOAD AND RETURN BACK SAME ROUTE TO BENONI STATION TAXI RANK.
- 7.1.1.5 DAVEYTON CENTRAL TAXI RANK (Origin), KING WILLIAMSTOWN TAXI RANK (Destination) -GPEMM(BTALD)1121(1001JU10024Q00198871)FROM DAVEYTON CBD TAXI RANK LOAD, TURN RIGHT INTO EISELEN STREET, PROCEED STRAIGHT INTO HEADLD STREET, TURN RIGHT INTO KINGSWAY ROAD, TURN LEFT INTO PAUL KRUGER ROAD R51, TURN LEFT INTO N1, TURN RIGHT INTO 12, PROCEED STRAIGHT AND PASS THE FOLLOWING TOWNS :SASOL, KROONSTAD, VENTERSBURG, WYNBURG, BLOEMFONTEIN, RIEDERSBURG, SMITHFIELD, ROUXVILLE, PROCEED STRAIGHT INTO ALIWAL NORTH, DROP OFF, PROCEED STRAIGHT INTO JAMESTOWN DROP OFF.PROCEED STRAIGHT INTO QUEENSTOWN DROP OFF.PROCEED STRAIGHT INTO CATHCART DROP OFF, PROCEED STRAIGHT INTO STUTTERHEIM DROP OFF, PROCEED STRAIGHT AND TURN RIGHT INTO R46.PROCEED STRAIGHT INTO KING WILLIAM STOWN .INTO KING WILLIAMSTOWN TAXI RANK DROP OFF AND LOAD AND RETURN BACK SAME ROUTE TO DAVEYTON CBD TAXI RANK .
- 7.1.1.5 DAVEYTON CENTRAL TAXI RANK (Origin), Ermelo (Ermelo) (Destination) -GPEMM(BTALD)0140(1001JU82026010198869)FROM DAVEYTON CBD TAXI RANK LOAD, TURN RIGHT INTO EISELEN STREET, PROCEED STRAIGHT AND JOIN HEALD STREET, TURN RIGHT KINGSWAY ROAD, TURN LEFT INTO PAUL KRUGER ROAD R51, TURN LEFT INTO FOURTH STREET, TURN LEFT INTO ERMELO ROAD R29 PROCEED STRAIGHT AND PASS BETHAL N17 , PROCEED STRAIGHT AND TURN RIGHT INTO ERMELO TAXI, RANK DROP OFF AND LOAD AND RETURN BACK SAME ROUTE TO DAVEYTON CBD TAXI RANK.
- 7.1.1.5 BENONI STATION TAXI RANK (Origin), Vryheid Taxi Rank (Destination) -GPEMM(BTALD)1133(1000P12001Ă410198868)BENONI STATION TAXI RANK VRYHEID TAXI RANK FROM BENONI STATION TAXI RANK LOAD, TURN RIGHT INTO LUTON ROAD, TURN RIGHT INTO LIVERPOOL STREET, TURN LEFT INTO LANCASTER ROAD, TURN RIGHT INTO R23 HEIDELBURG ROAD, TURN LEFT INTO N3. TURN

LEFT ITNO R23.PROCEED STRAIGHT INTO BALFOUR ROAD.PROCEED STRAIGHT INTO STANDERTON.TURN RIGHT INTO WALTER SISULU DRIVE, TURN LEFT INTO DR. NELSON MANDELA DRIVE, RETURN BACK TO R23, PROCEED STRAIGHT INTO DAN PIENAAR STREET IN VOLKRUST, TURN LEFT INTO JOUBERT STREET, TURN RIGHT INTO LAINGSNEK STREET, PROCEED STRAIGHT INTO N11, PROCEED STRAIGHT AND TURN RIGHT INTO ALLEN STREET IN NEW CASTLE, INTO NEWCASTLE TAXI RANK DROP OFF, TURN LEFT INTO ALLEN STREET, PROCEED STRAIGHT AND JOIN N11, PROCEED STRAIGHT AND TURN LEFT INTO R68, TURN LEFT INTO R621, PROCEED STRAIGHT INTO KARREL LANDMAN STREET, TURN LEFT INTO VICTORIA STREET, INTO DUNDEE TAXI RANK DROP OFF, PROCEED STRAIGHT INTO R34, PROCEED STRAIGHT AND PASS KNGSLEY, BLOODRIVER, PROCEED STRAIGHT INTO CHURH STREEET, TURNLEFT INTO VRYHEID TAXI RANK DROP OFF AND LOAD AND RETURN BACK SAME ROUTE TO BENONI STATION TAXI RANK.

- 7.1.1.5 DUNSWART STATION TAXI RANK (Origin), SIYABUSWA TAXI RANK (Destination) -GPEMM(BTALD)0166(1001JS10024O10198864)FROM DUNSWART STATION TAXI RANK LOAD, TURN LEFT COMMISSIONER STREET, TURN RIGHT INTO MAIN REEF ROAD PROCEED STRAIGHT AND JOIN PRINCESS AVENUE, PROCEED STRAIGHT AND JOIN NEW MODDER ROAD, TURN LEFT INTO SNAKE ROAD, PROCEED STRAIGHT AND JOIN PRETORIA ROAD, PROCEED STRAIGHT AND JOIN BAPSFONTAIN R25, TURN LEFT INTO EKANDUSTRIA R568, PROCEED STRAIGHT AND PASS KWA-MHLANGA, PROCEED STRAIGHT AND PASS VAALBANK TURN RIGHT INTO MAPHOHLA INTO SIYABUSWA TAXI RANK DROP OFF AND LOAD AND RETURN BACK SAME ROUTE TO DUNSWART STATION TAXI RANK.
- 7.1.1.5 BENONI STATION TAXI RANK (Origin), Piet Retief (Piet Retief) (Destination) -GPEMM(BTALD)0141(1000P18201I410198861)FROM BENONI STATION TAXI RANK LOAD, TURN LEFT INTO LUTON ROAD, TURN RIGHT INTO LIVERPOOL ROAD, TURN LEFT INTO LANCASTER ROAD, TURN LEFT INTO R23, TURN RIGHT INTO MAIN REEF ROAD, TURN RIGHT INTO R51, TURN LEFT INTO FOURTH STREET, TURN LEFT INTO R29, ERMELO ROAD, PROCEED STRAIGHT AND PASS BETHAL N17, PROCEED STRAIGHT INTO ERMELLO R29, PROCEED STRAIGHT AND TURN RIGHT INTO PIET RETIEF, TURN RIGHT INTO VOORTREKKER STREET INTO PIET RETIEF TAXI RANK DROP OFF AND LOAD AND RETURN BACK SAME ROUTE TO BENONI STATION TAXI RANK.

1) AOGPGP0125434 2) MONGADI WILLIAM MODUPO		3) 9 BARNES AVENUE, KEMPTON PARK, KEMPTON	
0	5502205370083	PARK, 1619 KEMPTON PARK TAXI ASSOCIATION	
4) not available	New OL	5) 1 x 15 (Seating)	
6)		Gazette Number: EKU - New App 31 (10 Sep 2018)	

7.1.) Proposed List of Routes

- 7.1.1.) Minibus taxi-type service
- 7.1.1.1. KEMPTON PARK MAIN TAXI RANK (Origin), Schoemansdal (Nkomazi Rural) (Destination) -GPEMMKPTA1426-INP(1001N78207AA10186168)FROM KEMPTON PARK MAIN TAXI RANK, PRETORIA ROAD TO SCHOEMANSDAL JUNCTION SHOPPING PLAZA TAXI RANK IN MPUMALANGA PROVINCE.

FROM KEMPTON PARK MAIN TAXI RANK PRETORIA ROAD, TURN RIGHT CENTRAL AVE AND JOIN R21 FREE WAY OFF RAMP INTO ATLAS ROAD, PROCEED STRAIGHT AND TURN LEFT INTO N12 WITBANK FREE WAY, PROCEED STRAIGHT INTO N4 MIDDLEBURG TOLL ROUTE PROCEED STRAIGHT AND PASS MACHADO TOLL GATE INTO N4 ROUTE AND PASS NELSPRUIT CBD, CROSS OVER R40 INTO SAMORA MICHEL DRIVE, PROCEED INTO N4 PASS KANYAMAZANE AND MATSULA OFF RAMP INTO KHOMAZI TOLL PLAZA GATE STRAIGHT WITH N4 PASS MALELANA AIR STREET AND DROP OFF PROCEED AND TURN LEFT INTO JEPPES REEF R570, PROCEED STRAIGHT TO SCHOEMANSDAL JUNCTION SHOPPING PLAZA TAXI RANK, DROP OFF AND LOAD AS PER ARRANGEMENT AND RETURN WITH THE SAME ROUTE TO KEMPTON PARK TAXI RANK.

- 7.1.1.2. KEMPTON PARK MAIN TAXI RANK (Origin), Thohoyandou (Thohayandou) (Destination) -GPEMMKPTA1426-IV(1001N75209HL10186308)VENDA TAXI RANK (MVUSULUDZO) DESCRIPTION: FROM KEMPTON PARK TAXI RANK JOIN PRETORIA ROAD TURN LEFT JOIN R21, TURN RIGHT INTO N1 PROCEED STRAIGHT INTO KRANSKOP TOLL GATE PROCEED STRAIGHT INTO GROBLER STREET TURN LEFT INTO MARKS STREET PROCEED STRAIGHT AND JOIN LANDROS MARE TURN RIGHT INTO N1 PASS BOTLOKWA TAXI RANK DROP OFF AND PROCEED STRAIGHT ON N1 TO MAKHADO TAXI RANK DOP OFF TURN RIGHT AND JOIN R524 TO THOHOYANDOU TURN LEFT INTO MAIN ROAD TURN RIGHT INTO THE DEPARTMENT OF LABOUR TURN LEFT INTO MVUSULUDZO TAXI RANK DROP OFF AND LOAD RETURN BACK THE SAME ROUTE TO OAKMOOR WEST TAXI
- 7.1.1.3. KEMPTON PARK HOLDING AREA TEMPORARY ALLOCATED TAXI RANK (Origin), Lebowakgomo (Lepelle-Nkumpi Rural) (Destination) - GPEMMKPTA1421INP(1001TJ52097V10184573)FROM KEMPTON PARK HOLDING AREA TURN **RIGHT TO CENTRAL AVENUE**

STRAIGHT TO JOIN R21 PROCEED STRAIGHT TURN RIGHT TO M87 PROCEED STRAIGHT AND TURN RIGHT TO R50 BAPSFONTEIN TURN LEFT R25 PROCEED STRAIGHT TURN LEFT TO R568 ENKANDUSTRIA PROCEED STRAIGHT TO KWA-MHLANGA TURN RIGHT TO JOIN MOLOTO ROAD PROCEED STRAIGHT TO MARBLE HULL TURN LEFT YO R518 PROCEED STRAIGHT TO MOLETLANE VILLAGE DISCO RANK, PROCEED STRAIGHT TURN RIGHT TO LEBOWAKGOMO AND STRAIGHT TO PODINGWANE 1&2 AND RETURN TO THE SAME ROUTE.

- 7.1.1.4. KEMPTON PARK HOLDING AREA TEMPORARY ALLOCATED TAXI RANK (Origin), Bushbuckridge (Bushbuckridge Rural) (Destination) GPEMMKPTA1422INP(1001TJ820AMP10184574)FROM KEMPTON PARK HOLDING AREA TURN RIGHT TO CENTRAL AVENUE STRAIGHT TO JOIN R21 PROCEED STRAIGHT TURN RIGHT TO M87 PROCEED STRAIGHT AND TURN RIGHT TO R50 BAPSFONTEIN TURN LEFT R25 PROCEED STRAIGHT TO BRONKHORSPRUIT TURN RIGHT TO JOIN N4 HIGH WAY PROCEED STRAIGHT TO WITBANK AND PROCEED STRAIGHT TO BELFAST PROCEED STRAIGHT TO NELSPRUIT AND TURN LEFT TO R40 STRAIGHT TO HAZEYVIEW AND STRAIGHT TO BUSHBUCKRIDGE PROCEED STRAIGHT TO ACORNHOEK TAXI RANK AND RETURN THE SAME ROUTE.
- 7.1.1.5. KEMPTON PARK HOLDING AREA TEMPORARY ALLOCATED TAXI RANK (Origin), Acornhoek (Bushbuckridge Rural) (Destination) - GPEMMKPTA1423INP(1001TJ8209C110184575)FROM KEMPTON PARK HOLDING AREA TURN RIGHT TO CENTRAL AVENUE STRAIGHT TO JOIN R21 TURN RIGHT ATLAS ROAD AND TURN LEFT TO JOIN N12 HIGHWAY STRAIGHT TO WITBANK AND STRAIGHT TO BELFAST AND TURN LEFT TO R33 AND TURN RIGHT TO R540 DULLSTROOM AND TURN LEFT TO MASHISHI VOORTREKKER STREET TURN RIGHT TO DECLERO STREET AND PROCEED STRAIGHT TO LYDENBURG AND PROCEED STRAIGHT TO R36 OHRIGSTAD TURN RIGHT TO R53 STRAIGHT TO ACORNHOEK TAXI RANK AND RETURN THE SAME ROUTE.
- 7.1.1.6. KEMPTON PARK HOLDING AREA TEMPORARY ALLOCATED TAXI RANK (Origin), PIETERSBURG RSA TAXI RANK (Destination) - GPEMMKPTA1424INP(1001TJ50022Y10184576)FROM KEMPTON PARK HOLDING AREA TURN RIGHT TO CENTRAL AVENUE STRAIGHT TO JOIN R21, PROCEED STRAIGHT TO MOKOPANE, PROCEED STRAIGHT TO NABOOM SPRUIT AND PROCEED STRAIGHT TO POTGIETERSRUS PROCEED STRAIGHT TO PIETERSBURG PICK N PAY TAXI RANK AND RETURN THE THE SAME ROUTE.
- 7.1.1.7. KEMPTON PARK MAIN TAXI RANK (Origin), Schoemansdal (Nkomazi Rural) (Destination) -GPEMMKPTA1426INP(1001N78207AA10186167)FROM KEMPTON PARK MAIN TAXI RANK, PRETORIA ROAD TO SCHOEMANSDAL JUNCTION SHOPPING PLAZA TAXI RANK IN MPUMALANGA PROVINCE.

FROM KEMPTON PARK MAIN TAXI RANK PRETORIA ROAD, TURN RIGHT CENTRAL AVE AND JOIN R21 FREE WAY OFF RAMP INTO ATLAS ROAD, PROCEED STRAIGHT AND TURN LEFT INTO N12 WITBANK FREE WAY, PROCEED STRAIGHT INTO N4 MIDDLEBURG TOLL ROUTE PROCEED STRAIGHT AND PASS MACHADO TOLL GATE INTO N4 ROUTE AND PASS NELSPRUIT CBD, CROSS OVER R40 INTO SAMORA MICHEL DRIVE, PROCEED INTO N4 PASS KANYAMAZANE AND MATSULA OFF RAMP INTO KHOMAZI TOLL PLAZA GATE STRAIGHT WITH N4 PASS MALELANA AIR STREET AND DROP OFF PROCEED AND TURN LEFT INTO JEPPES REEF R570, PROCEED STRAIGHT TO SCHOEMANSDAL JUNCTION SHOPPING PLAZA TAXI RANK, DROP OFF AND LOAD AS PER ARRANGEMENT AND RETURN WITH THE SAME ROUTE TO KEMPTON PARK TAXI RANK.

- 7.1.1.8. KEMPTON PARK HOLDING AREA TEMPORARY ALLOCATED TAXI RANK (Origin), POMONA CORNER HIGH STREET AND THOMAS STREET TEMPORARY ALLOCATED TAXI RANK (Destination) -GPEMMKPTA1410(1001TJ1001TR00054650)FROM KEMPTON PARK HOLDING TEMPORARY ALLOCATED TAXI RANK LOAD TURN RIGHT INTO PRETORIA ROAD TURN LEFT INTO PARK STREET TURN RUGHT LANGENHOVEN STREET TURN LEFT INTO ALBATROS PROCEED STRAIGHT TO POMONA ROAD DROP OFF AND LOAD PROCEED STRAIGHT TO 3RD AVENUE PROCEED STRAIGHT TO ELM ROAD TURN RIGHT INTO GLEN GORIE STREET PROCEED TO BENONI TURN RIGHT INTO QUEENSBERY STREET DROP OFF AND LOAD, PROCEED AND TURN LEFT AT THOMAS DROP OFF AND LOAD TURN RIGHT OR LEFT INTO HIGH ROAD DROP OFF AND LOAD PROCEED ON LEFT ON HIGH ROAD TURN RIGHT INTO GREAT NORTH TURN LEFT INTO POMONA ROAD TO JOIN ALBATROS TURN RIGHT CIPRESS STREET AND TURN LEFT TO JOIN PARK STREET OR TURN RIGHT INTO GLADIATOR AND TURN LEFT TO JOIN PARK TURN RIGHT AT PRETORUIS STREET AND LEFT INTO KEMPTON PARK HOLDING AREA.
- 7.1.1.9. KEMPTON PARK HOLDING AREA TEMPORARY ALLOCATED TAXI RANK (Origin), DAVEYTON SQUARE TAXI RANK (Destination) - GPEMMKPTA1416(1001TJ1001TP00054651)FROM KEMPTON PARK HOLDING AREA TEMPORARY ALLOCATED TAXI RANK LOAD TURN RIGHT INTO PRETORIA ROAD TURN LEFT INTO PARKS ROAD (3 OPTIONS) GLADIATOR, CYPRESS AND LANGENHOVEN TURN RIGHT INTO ALBATROS PROCEED STRAIGHT INTO POMONA ROAD PROCEED TO 3RD AVENUE PROCEED STRAIGHT INTO ELM ROAD PROCEED STRAIGHT INTO BIRCH ROAD TURN LEFT INTO ZESFONTEIN ROAD TURN RIGHT INTO GELDENHUIS ROAD TURN RIGHT INTO KERK STREET TURN LEFT INTO LURIE STREET PROCEED STRAIGHT 186

TO JOIN TURTON PROCEED STRAIGHT TO ESSELEN TURN RIGHT INTO EMBUSWENI TO JOIN DAVEYTON SQUARE TAXI RANK DROP OFF AND LOAD, AND RETURN BACK SAME ROUTE TO ISANDO/CROWN CORK TAXI RANK AT FOUNDARY ROAD.

7.1.1.1 KEMPTON PARK HOLDING AREA TEMPORARY ALLOCATED TAXI RANK (Origin), ALEXANDRA (WYNBERG) CORNER 4TH STREET AND NORTH STREET (Destination) - GPEMMKPTA1414(1001TJ1001TT10054652)FROM KEMPTON PARK HOLDING AREA TEMPORARY ALLOCATED TAXI RANK LOAD TURN RIGHT INTO PRETORIA TURN RIGHT INTO PLEIN ST6REET TURN RIGHT INTO ZUURFONTEIN ROAD LEFT INTO PARKLAND ROAD LEFT INTO MODDERFONTEIN PROCEED STRAIGHTDROP OFF AND LOAD RIGHT INTO WORDS WORTH PROCEED TO MAIN ROAD PROCEED STRAIGHT INTO CUNNING ROAD DROP OFF AND LOAD PROCEDE STRAIGHT TURN LEFT INTO WYNBERG/ LONDON ROAD PROCEED STRAIGHT TO ARKWRIGHT TURN RIGHT INTO 3RD STREET TURN L EFT DROP OFF AND LOAD AND TURN RIGHT INTO 4TH STREET PROCEED TO ALEXANDRA (WYNBERG) CORNER 4TH STREET AND NORTH STREET.

## ALTERNATIVE ROUTE:

FROM CUNNING ROAD PROCEED STRAIGHT TO 13TH AVENUE DROP OFFR AND LOAD TURN LEFT INTO ROOSEVELDT DROP OFF ALONG THE ROUTE, TURN RIGHT INTO 1ST AVENUE TURN LEFT INTO 2ND STREET TURN LEFT AND TURN RIGHT INTO 4TH STREET AT THE TAXI RANK DROP OFF AND LOAD RETURN SAME ROUTE.

- 7.1.1.1 KEMPTON PARK HOLDING AREA TEMPORARY ALLOCATED TAXI RANK (Origin), BRAKPAN TAXI RANK (Destination) GPEMMKPTA1413(1001TJ10010700054653)FROM KEMPTON PARK HOLDING AREA TEMPORARY ALLOCATED TAXI RANK LOAD TURN LEFT INTO PRETORIA ROAD ,TURN RIGHT INTO CENTRAL AVENUE JOIN VOORTREKKER STREET JOIN R21 PROCEED STRAIGHT TO JOIN N2 TURN LEFT INTO N12 PROCEED STRAIGHT TURN RIGHT INTO SNAKE ROAD,TURN LEFT INTO M46 ROAD PROCEED STRAIGHT DROP OFF AND LOAD ALONG THE ROUTE TURN LEFT INTO BRAKPAN ROAD PROCEED STRAIGHT TO STATION ROAD DROP OFF AND LOAD AT BRAKPAN TAXI RANK AND RETURN BACK SAME ROUTE.
- 7.1.1.1 KEMPTON PARK HOLDING AREA TEMPORARY ALLOCATED TAXI RANK (Origin), BOKSBURG DUNSWART TAXI RANK (Destination) - GPEMMKPTA1412(1001TJ1001TN00054654)FROM KEMPTON PARK HOLDING AREA TEMPORARY ALLOCATED TAXI RANK LOAD TURN LEFT INTO PRETORIA ROAD TURN RIGHT INTO CENTRAL AVENUE TO JOIN VOORTREKKER ROAD, JOIN R21 PROCEED STRAIGHT TO JOIN RIETFONTEIN DROP OFF AND LOAD AT EAST RAND MALL PROCEED STRAIGHT AND DROP OFF ALONG THE ROAD TURN LEFT INTO CARSON STREET TO JOIN MAIN REEF ROAD INTO THE DUNSWART TAXI RANK , RETURN ON R21 TURN LEFT INTO GRIFFITHS STREET DROP OFF TURN RIGHT INTO PRETORIA ROAD DROP OFF PROCEED TO YORK STREET PROCEED STRAIGHT TO PRETORIA ROAD TURN LEFT INTO A HOLDING AREA .
- 7.1.1.1 KEMPTON PARK HOLDING AREA TEMPORARY ALLOCATED TAXI RANK (Origin), BOKSBURG DUNSWART TAXI RANK (Destination) - GPEMMKPTA1412A1(1001TJ1001TN00054655)FROM KEMPTON PARK HOLDING AREA TEMPORARY ALLOCATED TAXI RANK LOAD TURN RIGHT INTO PRETORIA ROAD TURN LEFT INTO PARK STREET, TURN RIGHT INTO GLADIATOR STREET/ CYPRESS/ LANGENHOVEN STREET TURN RIGHT INTO ALBATROS STREET DROP OFF AND LOAD ALONG THE ROUTE PROCEED STRAIGHT AND TURN AND RIGHT INTO GREAT NORTH TURN RIGHT INTO ATLAS ROAD DROP OFF AND LOAD PROCEED STRAIGHT AND TURN LEFT AND RIGHT INTO MAIN REEF ROAD INTO DUNSWART DROP OFF AND LOAD.
- 7.1.1.1 KEMPTON PARK HOLDING AREA TEMPORARY ALLOCATED TAXI RANK (Origin), JOHANNESBURG CORNER DE VILLIERS STREET AND CLAIM STREET TEMPORARY ALLOCATED TAXI RANK (Destination) GPEMMKPTA1404A1(1001TJ1001TS10054656)FROM KEMPTON PARK HOLDING AREA TEMPORARY ALLOCATED TAXI RANK LOAD, TURN LEFT INTO PRETORIA ROAD, PROCEED AND TURN RIGHT CENTRAL AVENUE, PROCEED AND JOIN VOORTREKKER ROAD, PROCEED AND TURN RIGHT INTO R21, PROCEED STRAIGHT AND JOIN R24, PROCEED AND JOIN N12, PROCEED AND JOIN BROADWAY ROAD DROP OFF, PROCEED AND JOIN KITCHENER AVENUE DROP OFF, PROCEED AND JOIN BEZEDUINHOUT ROAD DROP OFF, PROCEED AND JOIN COMMISSIONER STREET DROP OFF, AND TURN RIGHT INTO TROYE STREET DROP OFF, PROCEED AND JOIN TWIST STREET DROP OFF, TURN RIGHT INTO NOORD STREET DROP OFF, TURN RIGHT INTO JOHANNESBURG CORNER DE VILLIERS STREET AND CLAIM STREET TEMPORARY ALLOCATED TAXI RANK DROP OFF AND LOAD.

RETURN: FROM JOHANNESBURG CORNER DE VILLIERS STREET AND CLAIM STREET TEMPORARY ALLOCATED TAXI RANK, PROCEED AND INTO CLAIM STREET AND TURN LEFT INTO MARKET STREET, RETURN BACK THE SAME ROUTE UNTIL R24, TURN LEFT INTO BARBARA ROAD, TURN BARBARA ZONE ROAD DROP OFF AND LOAD, PROCEED AND JOIN ANDRE GREYVENSTEIN STREET DROP OFF AND LOAD, TURN LEFT INTO YORK STREET DROP OFF AND LOAD PROCEED AND JOIN PRETORIA ROAD DROP OFF AND LOAD, TURN LEFT INTO KEMPTON PARK HOLDING AREA TEMPORARY ALLOCATED TAXI RANK.

7.1.1.1 KEMPTON PARK HOLDING AREA TEMPORARY ALLOCATED TAXI RANK (Origin), IMPALA TEMPORARY ALLOCATED TAXI RANK (Destination) - GPEMMKPTA1405(1001TJ1001TK00054657)FROM KEMPTON PARK HOLDING AREA TEMPORARY ALLOCATED TAXI RANK LOAD, TURN LEFT INTO PRETORIA ROAD, PROCEED AND TURN RIGHT CENTRAL AVENUE, PROCEED AND JOIN VOORTREKKER ROAD, PROCEED AND TURN LEFT TO JOIN R21, PROCEED STRAIGHT AND TURN LEFT AND TURN RIGHT INTO ATLAS ROAD DROP OFF AND

LOAD, TURN RIGHT AND PROCEED STRAIGHT AND TURN RIGHT INTO BONAERO DRIVE, TURN RIGHT AND MAKE A U- TURN, DROP OFF AND LOAD AT SAFAIR FACTORY TURN RIGHT AT JMB HERTZOG PROCEED STRAIGHT AND JOIN TEMPEL HOF SOUTH AND TURN RIGHT INTO ALTLAS TURN RIGHT INTO DENEL AVIATION ,TURN RIGHT INTO ATLAS ROAD, TURN LEFT INTO FINCH ROAD DROP OFF AND LOAD, TURN RIGHT INTO REIER ROAD DROP OFF AND LOAD, PROCEED TO JOIN MERCURY STREET, TURN RIGHT INTO ATLAS DROP OFF AND LOAD AT IMPALA TEMPORARY ALLOCATED TAXI RANK RETURN BACK TO JOIN ATLAS ROAD,TURN RIGHT AND TURN LEFT INTO GREAT NORTH PROCEED STRAIGHT AND TURN LEFT TO JOIN PARK STREET OR TURN RIGHT INTO GLADIATOR AND TURN RIGHT CIPRESS STREET AND TURN LEFT TO JOIN PARK STREET AND LEFT INTO KEMPTON PARK HOLDING AREA TEMPORARY ALLOCATED.

7.1.1.1 ISANDO CROWN CORK TAXI RANK (Origin), KEMPTON PARK HOLDING AREA TEMPORARY ALLOCATED TAXI RANK (Destination) - GPEMMKPTA1417(1001TM1001TJ00054658)FROM KEMPTON PARK HOLDING AREA TEMPORARY ALLOCATED TAXI RANK LOAD, TURN LEFT INTO PRETORIA ROAD, PROCEED AND TURN RIGHT CENTRAL AVENUE, PROCEED AND JOIN VOORTREKKER ROAD, PROCEED AND TURN RIGHT INTO R21, PROCEED STRAIGHT AND JOIN R24, PROCEED AND JOIN N12, PROCEED AND JOIN BROADWAY ROAD DROP OFF, PROCEED AND JOIN KITCHENER AVENUE DROP OFF, PROCEED AND JOIN BEZEDUINHOUT ROAD DROP OFF, PROCEED AND JOIN COMMISSIONER STREET DROP OFF, AND TURN RIGHT INTO TROYE STREET DROP OFF, PROCEED AND JOIN TWIST STREET DROP OFF, TURN RIGHT INTO NOORD STREET DROP OFF, TURN RIGHT INTO JOHANNESBURG CORNER DE VILLIERS STREET AND CLAIM STREET TEMPORARY ALLOCATED TAXI RANK DROP OFF AND LOAD.

RETURN: FROM JOHANNESBURG CORNER DE VILLIERS STREET AND CLAIM STREET TEMPORARY ALLOCATED TAXI RANK, PROCEED AND INTO CLAIM STREET AND TURN LEFT INTO MARKET STREET,

RETURN BACK THE SAME ROUTE UNTIL R24, TURN LEFT INTO BARBARA ROAD, TURN BARBARA ZONE ROAD DROP OFF AND LOAD, PROCEED AND JOIN ANDRE GREYVENSTEIN STREET DROP OFF AND LOAD, TURN LEFT INTO YORK STREET DROP OFF AND LOAD PROCEED AND JOIN PRETORIA ROAD DROP OFF AND LOAD, TURN LEFT INTO KEMPTON PARK HOLDING AREA TEMPORARY ALLOCATED TAXI RANK.

7.1.1.1 KEMPTON PARK HOLDING AREA TEMPORARY ALLOCATED TAXI RANK (Origin), JOHANNESBURG CORNER DE VILLIERS STREET AND CLAIM STREET TEMPORARY ALLOCATED TAXI RANK (Destination) - GPEMMKPTA1404(1001TJ1001TS10054659)FROM KEMPTON PARK HOLDING AREA TEMPORARY ALLOCATED TAXI RANK LOAD, TURN LEFT INTO PRETORIA ROAD, PROCEED AND TURN RIGHT CENTRAL ROAD, PROCEED AND JOIN VOORTREKKER ROAD, PROCEED AND TURN RIGHT INTO R21, PROCEED AND JOIN N12, PROCEED AND JOIN BROADWAY ROAD DROP OFF, PROCEED AND JOIN KITCHENER AVENUE DROP OFF, PROCEED AND JOIN BEZEDUINHOUT ROAD DROP OFF, PROCEED AND JOIN KITCHENER AVENUE DROP OFF, PROCEED AND TURN RIGHT INTO TROYE STREET DROP OFF, PROCEED AND JOIN TWIST STREET DROP OFF, AND TURN RIGHT INTO TROYE STREET DROP OFF, PROCEED AND JOIN TWIST STREET DROP OFF, TURN RIGHT INTO NOORD STREET DROP OFF, TURN RIGHT INTO JOHANNESBURG CORNER DE VILLIERS STREET AND CLAIM STREET TEMPORARY ALLOCATED TAXI RANK DROP OFF AND LOAD.

ALLOCATED TAXI RANK, PROCEED AND INTO CLAIM STREET AND TURN LEFT INTO MARKET STREET, RETURN BACK THE SAME ROUTE TO KEMPTON PARK HOLDING AREA TEMPORARY ALLOCATED TAXI RANK.

7.1.1.1 KEMPTON PARK MAIN TAXI RANK (Origin), TEMBISA HOSPITAL TAXI RANK(MAIN LINE) (Destination) -GPEMMKPTA1402A1(1001N71001SE00054660)FROM KEMPTON PARK MAIN TAXI RANK LOAD, INTO KRAAYENBRINK STREET, TURN LEFT INTO PRETORIA ROAD, PROCEED ALONG THE ROUTE DROP OFF AND LOAD, PROCEED STRAIGHT AND TURN LEFT INTO TEMBISA NEW ROAD ALONG THE ROUTE DROP OFF AND LOAD, PROCEED AND JOIN RUTH FIRST DROP OFF AND LOAD, TURN RIGHT INTO ZEPH MOTHOPENG ALONG THE ROUTE DROP OFF AND LOAD, PROCEED AND JOIN GRIFFITHS MXENGE STREET DROP OFF AND LOAD, PROCEED AND JOIN GRIFFITHS MXENGE STREET DROP OFF AND LOAD, PROCEED AND TURN RIGHT INTO FLINT MAZIBUKO STREET DROP OFF AND LOAD, PROCEED INTO TEMBISA HOSPITAL TAXI RANK AT CORNER FLINT MAZIBUKO STREET DROP OFF AND LOAD.

RETURN ROUTE : FROM TEMBISA HOSPITAL TAXI RANK AT CORNER FLINT MAZIBUKO AND SAMORA MACHEL STREET, JOIN SAMORA MACHEL, TURN RIGHT INTO REV RTJ NAMANE STREET ALONG THE ROUTE DROP OFF AND LOAD, RETURN BACK THE SAME ROUTE TO KEMPTON PARK MAIN TAXI RANK.

- 7.1.1.1 KEMPTON PARK MAIN TAXI RANK (Origin), RABIE RIDGE TAXI RANK (Destination) -GPEMMKPTA1401(1001N71001TI00054669)FROM KEMPTON PARK MAIN TAXI RANK LOAD, TURN LEFT INTO PRETORIA ROAD PROCEED AND TURN LEFT INTO C.R SWART, PROCEED STRAIGHT AND JOIN ZUURFONTEIN ROAD ALONG THE ROUTE DROP OFF AND LOAD, PROCEED STRAIGHT AND TURN LEFT INTO MODDERFONTEIN ROAD DROP OFF, PROCEED AND TURN RIGHT INTO RIETDUIKER ROAD DROP OFF, TURN LEFT KRAAI STREET DROP OFF, TURN LEFT INTO RABIE RIDGE TAXI RANK, DROP OFF AND LOAD RETURN BACK THE SAME ROUTE TO KEMPTON PARK MAIN TAXI RANK.
- 7.1.1.2 KEMPTON PARK MAIN TAXI RANK (Origin), TEMBISA HOSPITAL TAXI RANK(MAIN LINE) (Destination) -GPEMMKPTA1402(1001N71001SE00054670)FROM KEMPTON PARK MAIN TAXI RANK LOAD, TURN LEFT INTO

PRETORIA ROAD PROCEED AND TURN LEFT INTO C.R SWART, PROCEED STRAIGHT AND JOIN ZUURFONTEIN ROAD ALONG THE ROUTE DROP OFF AND LOAD, PROCEED STRAIGHT AND JOIN ANDREW MAPHETHU DRIVE DROP OFF AND LOAD, PROCEED ON ANDREW MAPHETHU ALONG THE ROUTE PASS THE FOLLOWING PLACES: MTHAMBEKA, SANGWENI, THITENG, LEKANENG, MPHO, ISIVANA, ISIZIBA, ENDULWENI ALONG THE ROUTE DROP OFF AND LOAD, PROCEED AND TURN RIGHT INTO HLAHLANDLELA STREET DROP OFF, PROCEED AND TURN RIGHT INTO SAM MOLELE STREET DROP OFF, PROCEED AND TURN RIGHT INTO BRIAN MAZIBUKO DRIVE DROP OFF, PROCEED STRAIGHT UNTIL T-JUNCTION TURN RIGHT INTO REV RTJ NAMANE DRIVE DROP OFF AND LOAD, PROCEED TURN LEFT INTO RUTH FIRST STREET DROP OFF AND LOAD, PROCEED TURN RIGHT INTO ZEPH MOTHOPENG STREET DROP OFF AND LOAD, PROCEED AND JOIN GRIFFITHS MXENGE STREET DROP OFF AND LOAD, PROCEED AND TURN RIGHT INTO FLINT MAZIBUKO STREET DROP OFF AND LOAD, PROCEED INTO TEMBISA HOSPITAL TAXI RANK AT CORNER FLINT MAZIBUKO STREET AND SAMORA MACHEL STREET DROP OFF AND LOAD. IN RETURN: FROM TEMBISA HOSPITAL TAXI RANK AT CORNER FLINT MAZIBUKO AND SAMORA MACHEL STREET, TURN RIGHT INTO REV RTJ NAMANE AND RETURN BACK THE SAME ROUTE TO KEMPTON PARK MAIN TAXI RANK.

- 7.1.1.2 KEMPTON PARK MAIN TAXI RANK (Origin), MIDRAND MAIN TAXI RANK (Destination) -GPEMMKPTA1411(1001N71001KO10054671)FROM KEMPTON PARK MAIN TAXI RANK LOAWD TURN RIGHT INTO KRAAYENBRINK TURN LEFT INTO PRETORIA OLD TURN LEFT INTO C.R.SWART PROCEED STRAIGHT IN TO ZUURFONTEIN TURN LEFT INTO ALLANDALE ROAD TURN RIGHT INTO R101 TURN LEFT INTO SUTTIE ROAD PROCEED STRAGHT TO JOIN JAMES STREET TURN RIGHT INTO OLD PRETORIA ROAD DROP OFF AND LOAQD PROCEED STRAIGHT AND TURN RIGHT INTO SOUTH STREET AND TURN LEFT INTO MARKET STREET TO MIDRAND TAXI RANK RETURN BACK SAME ROUTE.
- 7.1.1.2 TEMBISA HOSPITAL TAXI RANK(MAIN LINE) (Origin), SPARTAN INDUSTRIAL AREA CORNER FITTER AND GREEN ROAD (Destination) - GPEMMKPTA1408(1001SE1001TL00054672)FROM TEMBISA HOSPITAL LOAD TURN RIGHT INTO SAMORA MARCHEL TURN RIGHT INTO REVEREND NAMANI (3 OPTIONS) MAINLINE, STRAGHT LINE & RABASOTHO LINE TURN LEFT AND RIGHT INTO ANDREW MAPHETHO DRIVE PROCEED AND JOIN ZUURFONTEIN ROAD TURN RIGHT INTO PLEIN STREET DROP OF AND LOAD TURN LEFT INTO LOVATO STREET TURN RIGHT INTO FOREMAN DROP OFF AND LOAD TURN LEFT INTO VUURSLAG STREET DROP OFF AND LOAD BACK INTO FOREMAN PROCEED UNTIL JOIN PLEIN ROAD DROP OFF AND LOAD TURN RIGHT INTO CHESTNUT STREET DROP OFF AND LOAD OR PROCEED TO NEWTON STREET DROP OFF AND LOAD OR TURN INTO KELVIN ROAD DROP OFF AND LOADS TO JOIN CORNER FITTER ROAD AND CHESTNUT DROP OFF AND LOAD.
- 7.1.1.2 TEMBISA HOSPITAL TAXI RANK(MAIN LINE) (Origin), ELANDSFONTEIN TEMPORARY ALLOCATED TAXI RANK (Destination) - GPEMMKPTA1415(1001SE1001TO00054673)FROM TEMBISA HOSPITAL LOAD TURN RIGHT INTO SAMORA MARCHEL TURN RIGHT INTO REVEREND NAMANI (3 OPTIONS) MAINLINE, STRAGHT LINE & RABASOTHO LINE TURN LEFT, OR RIGHT OR STRAIGHT INTO ANDREW MAPHETHO DRIVE PROCEED AND JOIN ZUURFONTEIN ROAD TO JOIN ISANDO ROAD PROCEED STRAIGHT DROP OFF AND LOAD TURN LEFT INTO DIESEL STREET TURN RIGHT INTO HATTINGH STREET PROCEED STRAIGHT INTO PROCEED STRAIGHT INTO CORNER KRAFT AND AMBER STREET ALONG THE ROUTE DROP OFF AND LOAD AND RETURN SAME ROUTE.
- 7.1.1.2 TEMBISA HOSPITAL TAXI RANK(MAIN LINE) (Origin), CROYDON TAXI RANK (Destination) -GPEMMKPTA1418A1(1001SE1001TQ00054674)FROM TEMBISA HOSPITAL LOAD TURN RIGHT INTO SAMORA MARCHEL TURN RIGHT INTO REVEREND NAMANI (3 OPTIONS) MAINLINE, STRAGHT LINE & RABASOTHO LINE TURN LEFT,OR TURN RIGHT OR PROCEED STRAIGHT INTO ANDREW MAPHETHO DRIVE PROCEED AND JOIN ZUURFONTEIN ROAD TO JOIN ISANDO ROAD TURN RIGHT INTO SERENA STREET DROP OFF AND LOAD ALONG THE ROUTE,TURN RIGHT INTO JACOB LOOTS PROCEED STRAIGHT INTO MAJOR MILLER, MAKE A U-TURN RETURN SAME ROUTE TILL TURN RIGHT INTO ISANDO ROAD TURN RIGHT INTO BRABAZON TO JOIN CROYDON TAXI RANK DROP OFF AND LOAD AND RETURN BACK SAME ROUTE TO TEMBISA HOSPITAL TAXI RANK.
- 7.1.1.2 TEMBISA HOSPITAL TAXI RANK(MAIN LINE) (Origin), ISANDO CROWN CORK TAXI RANK (Destination) -GPEMMKPTA1409(1001SE1001TM00054675)FROM TEMBISA HOSPITAL LOAD TURN RIGHT INTO SAMORA MARCHEL TURN RIGHT INTO REVEREND NAMANI (3 OPTIONS) MAINLINE, STRAIGHT LINE & RABASOTHO LINE TURN LEFT, OR RIGHT OR STRAIGHT INTO ANDREW MAPHETHO DRIVE PROCEED AND JOIN ZUURFONTEIN ROAD TO JOIN ISANDO ROAD TURN LEFT INTO BREWERY STREET TURN RIGHT INTO MONTEER STREET DROP OFF AND LOAD TURN RIGHT INTO FONDARY ROAD DROP OFF AND LOAD TO CROWNCORK ISANDO TAXI RANK AND RETURN BACK SAME ROUTE.
- 7.1.1.2 TEMBISA HOSPITAL TAXI RANK(MAIN LINE) (Origin), CROYDON TAXI RANK (Destination) -GPEMMKPTA1418(1001SE1001TQ00054676)FROM TEMBISA HOSPITAL LOAD TURN RIGHT INTO SAMORA MARCHEL TURN RIGHT INTO REVEREND NAMANI (3 OPTIONS) MAINLINE, STRAIGHT LINE & RABASOTHO LINE TURN LEFT, OR RIGHT OR STRAIGHT INTO ANDREW MAPHETHO DRIVE PROCEED AND JOIN ZUURFONTEIN ROAD TO JOIN ISANDO ROAD TURN RIGHT INTO BRABAZON INTO CROYDON TAXI RANK DDROP OFF AND LOAD AND RETURN SAME ROUTE TO TEMBISA HOSPITAL TAXI RANK.

- 7.1.1.2 KEMPTON PARK HOLDING AREA TEMPORARY ALLOCATED TAXI RANK (Origin), GERMISTON MAIN TAXI RANK (Destination) GPEMMKPTA1407(1001TJ1001MM00054677)kempKEMPTON PARK HOLDING AREA TEMPORARY ALLOCATED TAXI RANK LOAD TURN RIGHT INTO PRETOTRIA ROAD PROCEED STRAIGHT TO JOIN YORK STREET PROCEED STRAIGHT TO JET PARK ROAD DROP OFF AND LOAD ALONG THE ROUTE TURN RIGHT INTO NORTH REEF, TURN LEFT INTO KRAFT STREET PROCEED STRAIGHT TO ACACIA STREET PROCEED STRAIGHT TO HOMESTEAD STREET TURN RIGHT INTO MAIN REEF ROAD DROP OFF AND LOAD ALONG THE ROUTE TURN RIGHT INTO KRAFT STREET DROP OFF AND LOAD ALONG THE ROUTE TURN RIGHT INTO KARAFT STREET TURN RIGHT INTO MAIN REEF ROAD DROP OFF AND LOAD ALONG THE ROUTE TURN LEFT INTO STANLEY STREET DROP OFF AND LOAD ALONG THE ROUTE TURN LEFT INTO STANLEY STREET DROP OFF AND LOAD ALONG THE ROUTE TURN RIGHT INTO KESWICK ROAD PROCEED STRAIGHT TO JOIN VICTORIA ROAD TURN LEFT INTO JACK STREET PROCEED STRAIGHT TO PARK, TURN RIGHT INTO RAILWAY STREET TURN LEFT INTO PLANTATION ROAD TURN RIGHT INTO THE GERMISTON MAIN TAXI RANK.
- 7.1.1.2 KEMPTON PARK MAIN TAXI RANK (Origin), PHOMOLONG TAXI RANK (Destination) -GPEMMKPTA1406(1001N71001MS00054678)KEMPTON PARK MAIN TAXI RANK LOAD TURN LEFT INTO PRETORIA ROAD PROCEED STRAIGHT AND TURN RIGHT INTO C.R. SWART DRIVE, TO JOIN ZUURFONTEIN ROAD ALONG THE ROUTE DROP OFF AND LOAD PROCEED STRAIGHT TO ANDREW MAPHETO ALONG THE ROUTE DROP OFF AND LOAD ,TURN LEFT INTO S.M. SONGO ROAD DROP OFF AND LOAD ALONG THE ROUTE , TURN LEFT INTO MADUNA DRIVE , TURN RIGHT INTO EDWARD AVENUE TURN LEFT TO PHOMOLONG TAXI RANK RETURN BACK TURN RIGHT INOT EDWARD ROAD TURN RIGHT INTO MADUNA, TURN LEFT INTO S.M.SONGO ,TURN RIGHT INTO ANDREW MAPHETHO TO KEMPTON PARK MAIN TAXI RANK.
- 7.1.1.2 KEMPTON PARK HOLDING AREA TEMPORARY ALLOCATED TAXI RANK (Origin), Witbank (Witbank) (Destination) -GPEMMKPTA1410INP(1001TJ8203FF10178431)FROM KEMPTON PARK HOLDING AREA TURN RIGHT TO CENTRAL AVENUE TRAIGHT TO JOIN R21 AND PROCEED STRAIGHT TURN RIGHT TO JOIN M87 PROCEED STRAIGHT TO TURN RIGHT TO R50 TURN LEFT TO BAPSFONTEIN R25 PROCEED TO BRONKHORSPRUIT TURN RIGHT TO JOIN N4 HIGHWAY, PROCEED AND JOIN MAIN STREET, PROCEED STRAIGHT TO WITBANK TAXI RANK AND RETURN TO THE SAME ROUTE. B.FROM KEMPTON PARK HOLDING AREA TURN RIGHT TO CENTRAL AVENUE STRAIGHT TO JOIN R21 TURN RIGHT TO JOIN ATLAS ROAD TURN LEFT TO JOIN N12 TURN HIGH WAY PROCEED STRAIGHT TO WITBANK RIGHT TO JOIN ATLAS ROAD TURN LEFT TO JOIN N12 TURN HIGH WAY PROCEED STRAIGHT TO WITBANK RANK AND RETURN TO THE SAME.
- 7.1.1.3 KEMPTON PARK MAIN TAXI RANK (Origin), Moletlane Village (Lepelle-Nkumpi Rural) (Destination) -GPEMMKPTA1412A(1001N7520AKX10184123)FROM KEMPTON PARK HOLDING AREA TURN RIGHT TO CENTRAL AVENUE
  - STRAIGHT TO JOIN R21PROCEED STRAIGHT TURN OFF TO JOIN N1 HIGHWAY PROCEED STRAIGHT TURN RIGHT TO SETLERS ROAD TURN LEFT TO CRECY R516 TURN LEFT TO RPEDTAN R516 PROCEED STRAIGHT TO MOLETLANE VILLAGE DISCO RANK AND PROCEED
- 7.1.1.3 KEMPTON PARK HOLDING AREA TEMPORARY ALLOCATED TAXI RANK (Origin), Witbank (Witbank) (Destination) -GPEMMKPTA1410A1INP(1001TJ8203FF10184570) FROM KEMPTON PARK HOLDING AREA TURN RIGHT TO CENTRAL AVENUE STRAIGHT TO JOIN R21 TURN RIGHT TO JOIN ATLAS ROAD TURN LEFT TO JOIN N12, PROCEED AND OFFRAMP INTO R555, TURN RIGHT INTO MAIN STREET AND PROCEED STRAIGHT TO WITBANK TAXI RANK AND RETURN TO THE SAME.
- 7.1.1.3 KEMPTON PARK HOLDING AREA TEMPORARY ALLOCATED TAXI RANK (Origin), Kwamhlanga (Kwamahlanga) (Destination) GPEMMKPTA1419INP(1001TJ8201D610184571)

FROM KEMPTON PARK HOLDING AREA TURN RIGHT TO CENTRAL AVENUE STRAIGHT TO JOIN R21 PROCEED STRAIGHT TURN RIGHT TO M87 PROCEED STRAIGHT TURN RIGHT R50 BAPSFONTEIN TURN LEFT TO R568 TURN RIGHT TO JOIN ATLAS ROAD TURN LEFT TO JOIN N25 PROCEED STRAIGHT TURN LEFT TO R568 EKANDUSTRIA PROCEED STRAIGHT TO KWA-MHLANGA TURN RIGHT TO JOIN MOLOTO ROAD PROCEED STRAIGHT TO SIYABUSWA TAXI RANK RETURN THE SAME ROUTE.

7.1.1.3 KEMPTON PARK HOLDING AREA TEMPORARY ALLOCATED TAXI RANK (Origin), Kwamhlanga NU (Kwamahlanga) (Destination) - GPEMMNKPTA1420INP(1001TJ8201D510184572)FROM KEMPTON PARK HOLDING AREA TURN RIGHT TO CENTRAL AVENUE STRAIGHT TO JOIN R21 PROCEED STRAIGHT TURN RIGHT TO JOIN N1 HIGHWAY PROCEED STRAIGHT TURN RIGHT TO ZAMBESI DRIVE AND TURN LEFT TO JOIN MOLOTO ROAD AND PROCEED STRAIGHT TO KWA-MHLANGA TAXI RANK AND RETURN THE SAME ROUTE.

1) AOGPGP0125438 2) MP HLATSHWAYO 6601175388080 3) 809 SHIPHALANE STREET, EXT 8 TSAKANE,

0		BRAKPAN, 1550 GREATER BRAKPAN TAXI ASSOCIATION
<ol> <li>4) not available</li> <li>6)</li> </ol>	New OL	5) 1 x 15 (Seating) Gazette Number: EKU - New App 31 (10 Sep 2018)

7.1.) Proposed List of Routes

7.1.1.) Minibus taxi-type service

- 7.1.1.1. Geluksdal (Geluksdal Rank) (Origin), SPRINGS STATION MAIN TAXI RANK (Destination) -GPEMM(GBTA)0834(1000OE1001K900056548)FROM GELUKSDAL TEMPORARY ALLOCATED TAXI RANK LOAD,TURN LEFT INTO GELUKSDAL ROAD, TURN LEFT INTO 12TH ROAD,TURN RIGHT INTO KWA-THEMA ROAD, TURN RIGHT INTO SPRINGS WEST ROAD,TURN LEFT INTO 2ND STREET,TURN LEFT INTO 2ND AVENUE,TURN RIGHT INTO 1ST STREET,TURN LEFT INTO SPRING STATION TAXI RANK DROP OFF AND LOAD AND RETURN BACK SAME ROUTE TO GELUKSDAL TEMPORARY ALLOCATED TAXI RANK.
- 7.1.1.2. TSAKANE MAIN TAXI RANK (Origin), BRAKPAN STATION TAXI RANK (Destination) -GPEMM(GBTA)0835(1001ZZ1001ZV00056549)FROM TSAKANE TOWNSHIP LOAD,PROCEED STRAIGHT AND JOIN GELUKSDAL ROAD DROP OFF AND LOAD,TURN RIGHT INTO HEIDELBURG ROAD DROP OFF AND LOAD,PROCEED STRAIGHT INTO DALPARK EXTENSION 1 DROP OFF AND LOAD,PROCEED STRAIGHT INTO MINNERBRON, PROCEED STRAIGHT INTO DALPARK EXTENSION 6 DROP OFF AND LOAD, PROCEED STRAIGHT INTO LACHVILLE DROP OFF AND LOAD, PROCEED STRAIGHT INTO BRENDHEST DROP OFF AND LOAD, PROCEED STRAIGHT INTO STATE MINES DROP OFF AND LOAD, AND RETURN BACK SAME ROUTE TO TSAKANE TOWNSHIP.
- 7.1.1.3. TSAKANE MAIN TAXI RANK (Origin), ALBERTON PADSTOW TAXI RANK (Destination) -GPEMM(GBTA)0836(1001ZZ1001OP00056550)FROM TSAKANE TOWNSHIP LOAD,TURN LEFT INTO ZULU STREET,PROCEED STRAIGHT AND JOIN 12TH ROAD,TURN LEFT INTO GELUKSDAL ROAD,TURN RIGHT INTO HEIDELBURG ROAD,TURN LEFT INTO ELSBURG ROAD R554,TURN LEFT INTO HEIDELBURG ROAD,TURN RIGHT INTO PADSTON STREET, TURN LEFT INTO PADSTONE TAXI RANK DROP OFF AND LOAD AND RETURN BACK SAME ROUTE TO TSAKANE TOWNSHIP.
- 7.1.1.4. CARNIVAL CITY TAXI RANK (Origin), ALBERTON PADSTOW TAXI RANK (Destination) -GPEMM(GBTA)0837(1001ZX1001OP00056551)FROM CARNIVAL CITY CASINO TAXI RANK,TURN RIGHT INTO R554,TURN LEFT INTO HEIDELBURG ROAD,TURN RIGHT INTO PADSTONE STREET, TU RN LEFT INTO PADSTON TAXI RANK DROP OFF AND LOAD AND RETURN BACK SAME ROUTE TO TSAKANE TOWNSHIP.
- 7.1.1.5. GELUKSDAL BLUE TAXI RANK (Origin), BRAKPAN STATION TAXI RANK (Destination) -GPEMM(GBTA)0804A1(1001ZW1001ZV00056515)FROM GELUKSDAL BLUE TAXI RANK TAXI LOAD, PROCEED STRAIGHT INTO UITTOG AVENUE, TURN RIGHT INTO RHEUMANELLA DRIVE, TURN LEFT INTO GELUKSDAL ROAD, TURN RIGHT INTO HEIDELBERG ROAD, TURN RIGHT INTO KOOT STREET DROP OFF AND LOAD, PROCEED STRAIGHT AND JOIN DENNER ROAD, DROP OFF AND LOAD, PROCED STRAIGHT AND JOIN GOODS ROAD, TURN RIGHT INTO STOFFBERG AVENUE DROP OFF AND LOAD ALONG THE ROUTE, PROCEED STRAIGHT AND TURN LEFT INTO CAVENDISH AVENUE ROP OFF AND LOAD ,TURN LEFT INTO VOORTREKKER STREET DROP OFF AND LOAD, PROCEED STRAIGHT AND TURN LEFT INTO STATION ROAD DROP OFF AND LOAD, PROCEED STRAIGHT INTO BRAKPAN STATION TAXI RANK DROP OFF AND LOAD AND RETURN BACK SAME ROUTE TO GELUKSDAL BLUE TAXI RANK.

В

- 7.1.1.6. GELUKSDAL BLUE TAXI RANK (Origin), BRAKPAN STATION TAXI RANK (Destination) -GPEMM(GBTA)0804A2(1001ZW1001ZV00056516)FROM GELUKSDAL BLUE TAXI RANK TAXI LOAD, PROCEED STRAIGHT INTO UITTOG AVENUE, TURN RIGHT INTO RUTH FIRST STREET,TURN RIGHT INTI KENNETH WILLIAMS DRIVE,TUTRN LEFT INTO RHEUMANELLA DRIVE,TURN LEFT INTO GELUKSDAL ROAD,TURN RIGHT INTO HEIDELBERG ROAD,TURN RIGHT INTO KOOT STREET DROP OFF AND LOAD,PROCEED STRAIGHT AND JOIN DENNER ROAD,DROP OFF AND LOAD PROCED STRAIGHT AND JOIN GOODS ROAD, TURN RIGHT INTO STOFFBERG AVENUE DROP OFF AND LOAD ALONG THE ROUTE ,PROCEED STRAIGHT AND TURN LEFT INTO CAVENDISH AVENUE ROP OFF AND LOAD,TURN LEFT INTO VOORTREKKER STREET DROP OFF AND LOAD,PROCEED STRAIGHT AND TURN LEFT INTO STATION ROAD DROP OFF AND LOAD,PROCEED STRAIGHT INTO BRAKPAN STATION TAXI RANK DROP OFF AND LOAD AND RETURN BACK SAME ROUTE TO GELUKSDAL BLUE TAXI RANK.
- 7.1.1.7. MALANDELA TAXI RANK (Origin), DUNSWART STATION TAXI RANK (Destination) -GPEMM(GBTA)0817A1(1002061001JS00056529)FROM MALANDELA TAXI RANK LOAD, TURN LEFT INTO ZULU, PROCEED STRAIGHT INTO 12TH ROAD, TURN LEFT INTO GELUKSDAL ROAD, TURN RIGHT INTO HEIDELBURG ROAD, TURN LEFT INTO ELSBURG ROAD, PROCEED STRAIGHT INTO CARNIVAL CITY DROP OFF, TURN RIGHT INTO VAN DYK ROAD, TURN LEFT INTO AIRPORT ROAD, TURN RIGHT INTO BARRY MARAIS ROAD, PROCEED STRAIGHT AND JOIN COMMISSIONER DROP OFF AND LOAD, TURN LEFT INTO MAIN REEF ROAD, TURN LEFT INTO DUNSWART TAXI RANK DROP OFF AN DLOAD AND RETURN BACK SAME ROUTE TO MALANDELA TAXI

RANK.

- 7.1.1.8. TSAKANE MAIN TAXI RANK (Origin), VOSLOORUS TRANSFER TAXI RANK (Destination) -GPEMM(GBTA)0819(1001ZZ10010V00056530)FROM TSAKANE MAIN TAXI RANK LOAD, TURN LEFT INTO VLAKFONTEIN ROAD, TURN LEFT INTO 12TH ROAD, TURN RIGHT INTO GELUKSDAL ROAD, TURN LEFT INTO HEIDELBERG ROAD, TURN RIGHT INTO R550, TURN RIGHT INTO DIANA ROAD, TURN RIGHT INTO R103, TUR N LEFT INTO BARRY MARAIS ROAD, TURN LET INTO VOSLOORUS TRANSFER TAXI RANLK DROP OFF AND LOAD AND RETURN BACK SAME ROUTE TO TSAKANE MAIN TAXI RANK.
- 7.1.1.9. TSAKANE MAIN TAXI RANK (Origin), BRAKPAN STATION TAXI RANK (Destination) -GPEMM(GBTA)0812A1(1001ZZ1001ZV00056525)FROM TSAKANE TOWNSHIP PROCEED STRAIGHT INTO BLACK ROAD,TURN LEFT INTO VLAKFONTEIN DROP OFF AND LOAD, ,TURN RIGHT INTO 12TH ROAD DROP OFF AND LOAD,TURN RIGHT INTO KWA THEMA ROAD,PROCEED STRAIGHT AND JOIN RIETVILLE ,TURNN LEFT INTO PRINCE GEORGE STREET DROP OFF AND LOAD,TURN LEFT INTO STOFFBERG STREET,TURN RIGHT INTO STATION ROAD,PROCEED STRAIGHT INTO BRAKPAN STATION TAXI RANK DROP OFF AND LOAD AND RETURN BACK SAME ROUTE TO TSAKANE TOWNSHIP..
- 7.1.1.1 BRAKPAN STATION TAXI RANK (Origin), GERMISTON MAIN TAXI RANK (Destination) -GPEMM(GBTA)0815(1001ZV1001MM00056526)FROM GREATER BRAKPAN STATION TAXI RANK LOAD, TURN LEFT INTO STATION ROAD, TURN LEFT INTO VOORTREKKER, TURN LEFT INTO VAN DER WALT STREET, TURN RIGHT INTO HENDRICK POTGIETER, PROCEED STRAIGHT INTO ATHLONE SDTREET, PROCEED STRAIGHT INTO AIRPORT ROAD DROP OFF AND LOAD, PROCEED STRAIGHT INTO JUBILEE STREET, TURN LEFT INTO LEEUWKOP ROAD ,TURN ROIGHT INTO M46 WEST, TURN RIGHT INTO RAILWAY STREET, TURN RIGHT INTO GERMISTON STATION TAXI RANK DROP OFF AND LOAD AND RETURN BACK SAME ROUTE TO GREATER BRAKPAN STATION TAXI RANK.
- 7.1.1.1 GELUKSDAL BLUE TAXI RANK (Origin), BRAKPAN STATION TAXI RANK (Destination) -GPEMM(GBTA)0804(1001ZW1001ZV00056514)FROM GELUKSDAL BLUE TAXI RANK LOAD, PROCEED STRAIGHT INTO UITTOG AVENUE, TURN RIGHT GELUKSDAL ROAD, TURN LEFT INTO 12TH ROAD DROP OFF AND LOAD ALONG THE ROUTE, TURN LEFT INTO ERGO ROAD DROP OFF AND LOAD ALONG THE ROUTE, PROCEED STRAIGHT AND JOIN LEMMER ROAD DROP OFF AND LOAD ALONG THE ROUTE, TURN RIGHT INTO GOODS ROAD DROP OFF AND LOAD ALONG THE ROUTE ,TURN RIGHT INTO STOFFBERG AVENUE DROP OFF AND LOAD ALONG THE ROUTE, PROCEED STRAIGHT AND TURN LEFT INTO CAVENDISH AVENUE ROP OFF AND LOAD, TURN LEFT INTO VOORTREKKER STREET DROP OFF AND LOAD,PROCEED STRAIGHT AND TURN LEFT INTO STATION ROAD DROP OFF AND LOAD,PROCEED STRAIGHT INTO BRAKPAN STATION TAXI RANK DROP OFF AND LOAD AND RETURN BACK SAME ROUTE TO GELUKSDAL BLUE TAXI RANK.
- 7.1.1.1 CARNIVAL CITY TAXI RANK (Origin), JOHANNERSBURG CNR.WANDERERS STREET & NOORD STREET TEMPORARY ALLOCATED TAXI RANK (Destination) - GPEMM(GBTA)0816(1001ZX10020510056527)FROM CARNIVAL CASINO TAXI RANK LOAD,TURN LEFT INTO R554,TURN LEFT INTO R23,TURN LEFT N17, OFF RAMP,TURN LEFT INTO PRETORIA ROAD,TURN LEFT INTO M2,TURN LEFT JOE SLOVO DRIVE,TURN LEFT INTO ANDERSON STREET,TURN RIGHT INTO TROYE STREET DROP OFF,TURN LEFT INTO COMMISSIONER STREET DROP OFF, TURN RIGHT INTO VON WEILLEIGH STREET DROP OFF, KLEIN STREET DROP OFF,TURN LEFT PLEIN DROP OFF, TURN RIGHT INTO WANDERERS STREET DROP OFF AND LOAD IN CORNER WANDERERS AND NOORD STREET AND RETURN BACK SAME ROUTE TO CARNIVAL CITY CASINO TAXI RANK.
- 7.1.1.1 MALANDELA TAXI RANK (Origin), DUNSWART STATION TAXI RANK (Destination) -GPEMM(GBTA)0817(1002061001JS00056528)FROM MALANDELA TAXI RANK LOAD, TURN LEFT INTO ZULU, PROCEED STRAIGHT INTO 12TH ROAD, TURN LEFT INTO GELUKSDAL ROAD, TURN RIGHT INTO HEIDELBURG ROAD, TURN LEFT INTO AIRPORT ROAD, TURN RIGHT INTO BARRY MARAIS ROAD, PROCEED STRAIGHT AND JOIN COMMISSIONER DROP OFF AND LOAD, TURN LEFT INTO MAIN REEF ROAD, TURN LEFT INTO DUNSWART TAXI RANK DROP OFF AN DLOAD AND RETURN BACK SAME ROUTE TO MALANDELA TAXI RANK.
- 7.1.1.1 GELUKSDAL BLUE TAXI RANK (Origin), CARNIVAL CITY TAXI RANK (Destination) -GPEMM(GBTA)0805(1001ZW1001ZX00056517)FROM GELUKSDAL BLUE TAXI RANK TAXI LOAD,PROCEED STRAIGHT INTO UITTOG AVENUE,TURN LEFT INTO GELUKSDAL ROAD,PROCEED STRAIGHT AND TURN RIGHT INTO HEIDELBURG ROAD,TURN LEFT INTO AIRPORT ROAD DROP OFF,PROCEED STRAIGHT AND TURN LEFT INTO ELSBURG ROAD,TURN RIGHT INTO CARNIVAL CITY TAXI RANK DROP OFF AND LOAD AND RETURN BACK SAME ROUTE TO GELUKSDAL BLUE TAXI RANK.
- 7.1.1.1 GELUKSDAL BLUE TAXI RANK (Origin), DUNSWART STATION TAXI RANK (Destination) -GPEMM(GBTA)0806(1001ZW1001JS00056518)FROM GELUKSDAL BLUE TAXI RANK TAXI LOAD,PROCEED STRAIGHT INTO UITTOG AVENUE,TURN LEFT INTO GELUKSDAL ROAD,TURN RIGHT INTO HEILDELBURG ROAD PROCEED STRAIGHT AND TURN LEFT INTO AIRPORT ROAD DROP OFF AND LOAD,TURN RIGHT INTO VAN DYK ROAD,PROCEED STRAIGHT INTO BARRY MARAIS DRIVE ,TURN RIGHT COMMISSIONER STREET DROP OFF,TURN LEFT INTO MAIN REEF ROAD TURN LEFT INTO DUNSWART STATION TAXI RANK DROP OFF 192

AND LOAD AND RETURN BACK SAME ROUTE TO GELUKSDAL BLUE TAXI RANK .

- 7.1.1.1 TSAKANE MAIN TAXI RANK (Origin), HEIDELBERG TAXI RANK\* (Destination) -GPEMM(GBTA)0808(1001ZZ1001WM10056519)FROM TSAKANE TAXI RANK LOAD,PROCEED STRAIGHT AND JOIN GELUKSDAL ROAD,TURN LEFT INTO R23,TURN LEFT INTO LOUW STREET,TURN RIGHT INTO JACOBS STREET,TURN LEFT INTO VOORTREKKER STREET,PROCEED STRAIGHT INTO HEIDELBERG TAXI RANK DROP OFF AND LOAD AND RETURN BACK SAME ROUTE TO TSAKANE TAXI RANK.
- 7.1.1.1 BRAKPAN STATION TAXI RANK (Origin), BOSMAN STATION MAIN TAXI RANK (Destination) -GPEMM(GBTA)0809(1001ZV1001RS10056520)FROM BRAKPAN STATION TAXI RANK LOAD, TURN LEFT INTO STATION ROAD, PROCEED STRAIGHT INTO MAIN REEF ROAD, TURN RIGHT INTO SNAKE ROAD, TURN LEFT INTO PRETORIA ROAD, TURN RIGHT INTO GREAT NORTH ROAD ,PROCEED STRAIGHT AND TURN RIGHT INTO BRAND WOOD PARK, TURN RIGHT INTO R21,PROCEED STRAIGHT AND JOIN VAN DER WALT STREET, TURN LEFT INTO RAILWAY STREET, TURN RIGHT INTO BOSMAN STREET,PROCEED STRAIGHT INTO PRETORIA STATION BOSMAN TAXI RANK DROP OFF AND LOAD AND RETURN BACK SAME ROUTE TO BRAKPAN STATION TAXI RANK.
- 7.1.1.1 BRAKPAN STATION TAXI RANK (Origin), PRETORIA PUTLA TAXI RANK (Destination) -GPEMM(GBTA)0810(1001ZV10020410056521)FROM BRAKPAN STATION TAXI RANK LOAD, TURN LEFT STATION ROAD, PROCEED STRAIGHT INTO MAIN REEF ROAD, TURN RIGHT INTO SNAKE ROAD, TURN LEFT INTO PRETORIA ROAD, TURN RIGHT INTO GREAT NORTH ROAD, PROCEED STRAIGHT AND TURN RIGHT INTO BRAND WOOD PARK, TURN RIGHT INTO R21, PROCEED STRAIGHT AND JOIN VAN DER WALT STREET, TURN RIGHT INTO BOOM STREET, TURN LEFT INTO H.F. VERWOERD ROAD, TURN RIGHT INTO PUTLA TAXI RANK DROP OFF AND LOAD AND RETURN BACK SAME ROUTE TO BRAKPAN STATION TAXI RANK
- 7.1.1.1 BRAKPAN STATION TAXI RANK (Origin), PRETORIA PUTLA TAXI RANK (Destination) -GPEMM(GBTA)0810A1(1001ZV10020410056522)FROM BRAKPAN STATION TAXI RANK LOAD, TURN LEFT STATION ROAD, PROCEED STRAIGHT INTO MAIN REEF ROAD, TURN RIGHT INTO SNAKE ROAD, TURN LEFT INTO PRETORIA ROAD, TURN RIGHT INTO GREAT NORTH ROAD , PROCEED STRAIGHT AND TURN RIGHT INTO BRAND WOOD PARK, TURN RIGHT INTO R23, PROCEED STRAIGHT AND TURN RIGHT INTO PRETORIA ROAD, DROP OFF AT OAKMOOR EAST TAXI RANK, PROCEED STRAIGHT AND TURN RIGHT INTO OLIFANTSFONTEIN ROAD, ON RAMP INTO R21, PROCEED STRAIGHT AND JOIN VAN DER WALT STREET, TURN RIGHT INTO BOOM STREET, TURN LEFT INTO H.F. VERWOERD ROAD , TURN RIGHT INTO PUTLA TAXI RANK DROP OFF AND LOAD AND RETURN BACK SAME ROUTE TO BRAKPAN STATION TAXI RANK.
- 7.1.1.2 TSAKANE MAIN TAXI RANK (Origin), MEYERTON TAXI RANK (MEYERTON) (Destination) -GPEMM(GBTA)0811(1001ZZ10002J10056523)FROM TSAKANE MAIN TAXI RANK TURN RIGHT INTO BLACK ROAD,TURN RIGHT INTO NDABA STREET,PROCEED STRAIGHT INTO 12TH ROAD,TURN LEFT INTO GELUKSDAL ROAD,TURN LEFT INTO HEIDELBURG ROAD,PROCEED STRAIGHT AND TURN RIGHT INTO R550,TURN LEFT INTO M6,PROCEED STRAIGHT INTO DALESIDE DROP OFF,PROCEED STRAIGHT INTO MEYERTON TAXI RANK DROP OFF AND LOAD AND RETURN BACK SAME ROUTE TO TSAKANE MAIN TAXI RANK.
- 7.1.1.2 TSAKANE MAIN TAXI RANK (Origin), BRAKPAN STATION TAXI RANK (Destination) -GPEMM(GBTA)0812(1001ZZ1001ZV00056524)FROM TSAKANE TOWNSHIP PROCEED STRAIGHT INTO BLACK ROAD,TURN LEFT INTO VLAKFONTEIN DROP OFF AND LOAD, ,TURN RIGHT INTO 12TH ROAD DROP OFF AND LOAD,TURN LEFT INTO ERGO ROAD DROP OFF AND LOAD ,TURN LEFT INTO LEMMER ROAD DROP OFF AND LOAD,TURN RIGHT INTO GOODS ROAD DROP OFF AND LOAD,TURN RIGHT INTO STOFBERG ROAD,TURN LEFT INTO CAVENDISH ROAD DROP OFF AND LOAD,TURN LEFT INTO VOORTREKKER DROP OFF,TURN LEFT INTOO STATION ROAD DROP OFF,PROCEED STRAIGHT INTO BRAKPAN STATION TAXI RANK DROP OFF AND LOD AND RETURN BACK SAME ROUTE TO TSAKANE TOWNSHIP.
- 7.1.1.2 TSAKANE MAIN TAXI RANK (Origin), VOSLOORUS TRANSFER TAXI RANK (Destination) -GPEMM(GBTA)0819A1(1001ZZ1001OV00056531)FROM TSAKANE MAIN TAXI RANK LOAD, TURN LEFT INTO VLAKFONTEIN ROAD, TURN RIGHT INTO 12TH ROAD, TURN LEFT INTO ERGO ROAD, TURN LEFT INTO SPRINGS ROAD, PROCEED STRAIGHT AND JOIN R554, TURN LEFT INTO BARRY MARAIS ROAD, TURN LEFT INTO VOSLOORUS TRANSFER TAXI RANK DROP OFF AND LOAD AND RETURN BACK SAME ROUTE TO TSAKANE MAIN TAXI RANK.
- 7.1.1.2 TSAKANE MAIN TAXI RANK (Origin), DUNSWART STATION TAXI RANK (Destination) -GPEMM(GBTA)0820(1001ZZ1001JS00056532)FROM TAXI TSAKANE MAIN RANK LOAD, TURN LEFT INTO VLAKFONTEIN ROAD, TURN RIGHT INTO 12TH ROAD, TURN LEFT INTO ERGO ROAD, TURN LEFT INTO N17, TURN RIGHT INTO HEIDELBURG ROAD, TURN LEFT INTO AIRPORT ROAD, TURN RIGHT INTO BARRY MARAIS ROAD DROP OFF, PROCEED STRAIGHT AND TURN RIGHT INTO COMMISSIONER STREET, TURN LEFT INTO MAIN REEF ROAD, TURN LEFT INTO DUNSWART TAXI RANK DROP OFF AND LOAD AND RETURN BACK SAME

ROUTE TO TSAKANE MAIN TAXI RANK.

- 7.1.1.2 BRAKPAN STATION TAXI RANK (Origin), JOHANNESBURG WANDERES MAIN RANK (Destination) -GPEMM(GBTA)0821(1001ZV1001M410056533)FROM BRAKPAN STATION TAXI RANK LOAD, TURN LEFT INTO STATION, TURN LEFT INTO VOORTREKKER ROAD, TURN LEFT INTO VAN DER WALT STREET, TURN RIGHT INTO HENDRICK PORGIETER, PROCEED STRSAIGHT AND JOIN ATHLONE ROAD, PROCEED STRAIGHT AND TURN LEFT INTO HEIDELBURG ROAD, ON RAMP INTO N17, TURN RIGHT INTO WEMMER PAN ROAD, PROCEED STRAIGHT INTO ROSETTEN ROAD DROP OFF ALONG THE ROUTE ,PROCED STRAIGHT AND JOIN VON WEILLEIGH DROP OFF, PROCED STRAIGHT AND JOIN KLEIN STREET DROP OFF, PROCEED STRAIGHT INTO WANDERERS STREET TAXI RANK DROP OFF AND LOAD AND RETURN BACK SAME ROUTE TO BRAKPAN STATION TAXI RANK.
- 7.1.1.2 TSAKANE MAIN TAXI RANK (Origin), GERMISTON STATION MAIN TAXI RANK (Destination) -GPEMM(GBTA)0822(1001ZZ1001N300056534)FROM TSAKANE MAIN TAXOI RANK LOAD,TURN LEFT INTO VLAKFONTEIN ROAD,TURN RIGHT INTO 12TH ROAD,TURN LEFT INTO ERGO ROAD,TURN LEFT INTO N17, OFF RAMP AND TURN RIGHT INTO OSBORN ROAD, TURN RIGHT OINTO ELSBURG ROAD,TURN RIGHT INTO DUNKIRK ROAD,TURN LEFT INTO RAILWAY STREET DROP OFF ,TURN LEFT INTO PLANTATION ROAD,PROCEED STRAIGHT INTO GERMISTON STATION TAXI RANK AND RETURN BACK SAME ROUTE TO TSAKANE MAIN TAXI RANK.
- 7.1.1.2 TSAKANE MAIN TAXI RANK (Origin), GERMISTON STATION MAIN TAXI RANK (Destination) -GPEMM(GBTA)0822A1(1001ZZ1001N300056535)FROM TSAKANE MAIN TAXI RANK LOAD,TURN LEFT INTO VLAKFONTEIN ROAD,TURN RIGHT INTO 12TH ROAD,TURN LEFT INTO ERGO ROAD,TURN LEFT INTO SPRINGS ROAD,TURN RIGHT INTO HEIDELBERG ROAD,TURN LEFT INTO AIRPORT ROAD, PROCEED STRAIGHT AND JOIN JUBILEE ROAD,TURN LEFT INTO LEEWPOORT ROAD DROP OFF, PROCEED STRAIGHT AND TURN LEFT INTO M46 WEST,TURN RIGHT INTO RAILWAY STREET DROP OFF,TURN RIGHT INTO PLANTATION STREET PROCEED STRAIGHT INTO GERMISTON STATION TAXI RANK AND RETURN BACK SAME ROUTE TO TSAKANE MAIN TAXI RANK.,
- 7.1.1.2 TSAKANE MAIN TAXI RANK (Origin), EDENVALE TAXI RANK (Destination) -GPEMM(GBTA)0823(1001ZZ1001NK00056536)FROM TSAKANE MAIN TAXI RANK LOAD, TURN LEFT INTO VLAKFONTEIN ROAD, TURN RIGHT INTO 12TH ROAD, TURN LEFT INTO ERGO ROAD, TURN LEFT INTO SPRINGS ROAD, TURN RIGHT INTO R23 HEIDELBERG, TURN LEFT INTO N12, OFF RAMP INTO EDENVALE, ROAD, TURN RIGHT INTO VAN HENDRICK STREET, TURN RIGHT INTO 2ND AVENUE, TURN LEFT INTO VOORTREKKER ROAD, TURN RIGHT INTO HENDRICK POTGIETER STREET, PROCEED STRAIGHT TO EDENVALE WEST ROAD, TURN RIGHT INTO EDENVALE MAIN TAXI RANK DROP OFF AND LOAD AND RETURN BACK SAME ROUTE TO TSAKANE MAIN TAXI RANK.
- 7.1.1.2 BRAKPAN STATION TAXI RANK (Origin), SPRINGS STATION MAIN TAXI RANK (Destination) -GPEMM(GBTA)0824(1001ZV1001K900056537)FROM BRAKPAN STATION TAXI RANK LOAD TURN LEFT INTO STATION ROAD,TURN LEFT INTO STOFFBERG AVENUE,TURN RIGHT INTO PRINCE GEORGE AVENUE,TURN LEFT INTO MAIN REEF ROAD, TURN LEFT INTO 1ST STREET DROP OFF, TURN LEFT INTO SPRINGS STATION TAXI RANK DROP OFF AN DLOAD AND RETURN BACK SAME ROUTE TO BRAKPAN STATION TAXI RANK.
- 7.1.1.2 CARNIVAL CITY TAXI RANK (Origin), BENONI STATION TAXI RANK (Destination) -GPEMM(GBTA)0826(1001ZX1000P100056538)FROM CARNIVAL CITY TAXI RANK LOAD, TURN LEFT INTO R554, TURN LEFT INTO R23,(RANGE VIEW ROAD), TURN LEFT INTO LANCASTER STREET, TURN RIGHT INTO DAGENHAM STREET, TURN RIGHT INTO LUTON ROAD INTO BENONI STATION TAXI RANK DROP OFF AND LOAD AND RETURN BACK SAME ROUTE TO CARNIVAL CITY TAXI RANK.
- 7.1.1.3 BRAKPAN STATION TAXI RANK (Origin), BENONI STATION TAXI RANK (Destination) -GPEMM(GBTA)0827(1001ZV1000P100056539)FROM BRAKPAN STATION TAXI RANK LOAD, TURN LEFT INTO STATION ROAD, TURN LEFT INTO M56, TURN RIGHT INTO R23, TURN LEFT INTO LANCASTER ROAD, TURN RIGHT INTO DAGENHAM STREET, TURN RIGHT INTO BOLTON, TURN RIGHT INTO LUTON STREET, PROCEED STRAIGHT INTO BENONI STATION TAXI RANK DROP OFF AND LOAD AND RETURN BACK SAME ROUTE TO BRAKPAN STATION TAXI RANK.
- 7.1.1.3 BRAKPAN STATION TAXI RANK (Origin), BENONI STATION TAXI RANK (Destination) -GPEMM(GBTA)0827A1(1001ZV1000P100056540)FROM BRAKPAN STATION TAXI RANK LOAD, TURN LEFT INTO STATION ROAD, TURN RIGHT INTO VOORTREKKER STREET, TURN LEFT INTO PRINCE GEORGE AVENUE, PROCEED STRAIGHT AND JOIN MAIN REEF ROAD, TURN LEFT INTO AMPHILL ROAD DROP OFF, TURN LEFT INTO LIVERPOOL STREET, TURN RIGHT INTO LUTON ROAD, INTO BENONI TAXI RANK DROP OFF AND LOAD AND RETURN BACK SAME ROUTE TO BRAKPAN STATION TAXI RANK.
- 7.1.1.3 TSAKANE MAIN TAXI RANK (Origin), DAVEYTON MAIN TAXI RANK (Destination) -

GPEMM(GBTA)0828(1001ZZ1001K000056541)FROM TSAKANE MAIN TAXI RANK LOAD, TURN LEFT INTO VLAKFONTEIN ROAD, TURN RIGHT INTO 12TH ROAD, TURN RIGHT INTO KWATHEMA ROAD, TURN RIGHT INTO SPRINGS WEST ROAD, TURN LEFT INTO PRINCE GEORGE, TURN LEFT INTO PRINCE GEORGE AVENUE, PROCEED STRAIGHT INTO M545, TURN RIGHT INTO HERALD STREET, TURN LEFT INTO ESSELEN STREET, TURN LEFT INTO DAVEYTON CIVIC TAXI RANK DROP OFF AND LOAD AND RETURN BACK SAME ROUTE TO TSAKANE MAIN TAXI RANK.

- 7.1.1.3 TSAKANE MAIN TAXI RANK (Origin), DAVEYTON CENTRAL TAXI RANK (Destination) -GPEMM(GBTA)0829(1001ZZ1001JU00056542)FROM TSAKANE PHOLOSONG TAXI RANK LOAD, TURN RIGHT INTO NDABA STREET, TURN RIGHT INTO 12TH ROAD, TURN LEFT INTO GELUKSDAL ROAD, TURN LETF INTO RHEUMANELLA CRESENT, PROCEED STRAIGHT INTO UITTOG AVENUE, TURN LEFTINTO GELUKSDAL ROAD, TURN RIGHT INTO HEIDELBURG ROAD, TURN RIGHT INTO MODDER ROAD, TURN LEFT INTO MAIN REEF ROAD, PROCEED STRAIGHT INTO EISELLEN STREET, PROCEED STRAIGHT INTO DAVEYTON CIVIC RANK DROP OFF AND LOAD AND RETURN BACK SAME ROUTE TO TSAKANE PHOLOSONG TAXI RANK.
- 7.1.1.3 BRAKPAN STATION TAXI RANK (Origin), Duduza (Duduza) (Destination) -GPEMM(GBTA)0830(1001ZV1000OA00056543)FROM BRAKPAN STATION TAXI RANK LOAD,TURN RIGHT INTO STATION ROAD,TURN RIGHT INTO STOFFBERG ROAD,PROCEED STRAIGHTAND TURTN LEFT INTO GOODS ROAD,TURN LEFT INTO LEMMER ROAD, TURN RIGHT ERGO ROAD, TURN RIGHT INTO 12TH ROAD, TURN LEFT INTO VLAKFONTEIN ROAD,TURN RIGHT INTO SONNERSTRAL ROAD,TURN LEFT INTO NDUDULA STREET DROP OFF,TURN LEFT INTO NALA STREET DROP OFF ,TURN RIGHT INTO LEKOPE STREET DROP OFF,PROCEED STRAIGHT INTO JACOBS STREET DROP OFF AND RETURN BACK SAME ROUTE TO BRAKPAN STATION TAXI RANK.
- 7.1.1.3 BRAKPAN STATION TAXI RANK (Origin), BENONI MARKET TAXI RANK (Destination) -GPEMM(GBTA)0831(1001ZV1001K200056545)FROMB RAKPAN STATION TAXI RANK LOAD, TURN LEFT INTO STATION ROAD, TURN RIGHT INTO VOORTREKKER STREET, PROCEED STRAIGHT AND TURN LEFT PRINCE GEORGE, PROCEED STRAIGHT AND JOIN MAIN REEF ROAD, PROCEED STRAIGHT INOT NEW MODDER ROAD, TURN LEFT INTO AMPTHILL AVENUE, TURN LEFT INTO KIMBLETON AVENUE, PROCEED STRAIGHT AND JOIN LIVERPOOL ROAD, TURN RIGHT INTO LUTON, INTO BENONI MARKET TAXI RANK DROP OFF AND LOAD AND RETURN BACK SAME ROUTE TO BRAKPAN STATION TAXI RANK.
- 7.1.1.3 BRAKPAN STATION TAXI RANK (Origin), DAVEYTON CENTRAL TAXI RANK (Destination) -GPEMM(GBTA)0832(1001ZV1001JU00056546)FROM BRAKPAN STATION TAXI RANK LOAD, TURN LEFT INTO STATION ROAD, TURN RIGHT INTO VOORTREKKER STREET, TURN RIGHT INTO HOSPITAL STREET, TURN RIGHT INTO MAINREEF ROAD, TURN LEFT INTO KINGSWAY STREET, TURN RIGHT INTO HERALD STREET, PROCEED STRAIGGHT AND TURN LEFT INTO ESSELEN TURN LEFT INTO DAVEYTON CIVIC TAXI RANK DROP OFF AND LOAD AND RETURN BACK SAME ROUTE TO BRAKPAN STATION TAXI RANK.
- 7.1.1.3 TSAKANE MAIN TAXI RANK (Origin), KEMPTON PARK STATION TAXI RANK (Destination) -GPEMM(GBTA)0833(1001ZZ1001K600056547)FROM TSAKANE MAIN TAXI RANK LOAD,TURN LEFT INTO VLAKFONTEIN ROAD,TURN RIGHT INTO 12TH ROAD,TURN LEFT INTO ERGO ROAD,TURN LEFT INTO SPRINGS ROAD, TURN RIGHT INTO M45,TURN RIGHT INTO R23,PROCEED STRAIGHT INTO O.RELLY MERRY STREET,TURN RIGHT INTO GREAT NORTH STREET, PROCEED STRAIGHT INTO NORTH ROAD, PROCEED STRAIGHT AND JOIN PRETORIA ROAD,PROCEED STRAIGHT INTO V.R SWART DROP OFF,PROCEED STRAIGHT AND JOIN ZUURFONTEIN ROAD,PROCEED STRAIGHT INTO KEMPTON PARK STATION TAXI RANK DROP OFF AND LOAD AND RETURN BACK SAME ROUTE TO TSAKANE MAIN TAXI RANK.

, , ,	ALFRED NKOSANA NTSHINGILA 6803285544087		HOE SECTION, KATLEHONG, 1432 KATLEHONG PEOPLES TAXI
<ol> <li>not available</li> <li>Net</li> </ol>	w OL	5) 1 x 15 (Seating) Gazette Number:	) EKU - New App 31 (10 Sep 2018)

- 7.1.) Proposed List of Routes
- 7.1.1.) Minibus taxi-type service
- 7.1.1.1. KATLEHONG KAPTA TAXI RANK (Origin), R543 (Piet Retief) (Destination) -
  - GPEMM(KAPTA)1324(10010F1001N300137283)FROM NATALSPRUIT TAXI RANK INTO KGOTSO STREET JOIN BLACK REEF ROAD, TURN RIGHT INTO DEKEMA ROAD, TURN LEFT INTO OSBORN ROAD, TURN RIGHT INTO SOUTH RAND FREEWAY N17 EAST PROCEED STRAIGHT TO LEANDRA, KINROSS, TRICHARD, BETHAL, ERMELO, TURN RIGHT INTO N2, SHEEPMOOR, PUANBULT, DRIEFONTEIN, ISWEPE DROP AND LOAD, TO PIET RETIEF DROP AND LOAD, TURN LEFT INTO R543 TO MAHAMBA BOARDER INTO A TEMPORALY ALLOCATED RANK AND RETURN THE SAME ROUE COME BACK SAME ROUTE.
- 7.1.1.2. KATLEHONG KAPTA TAXI RANK (Origin), SPRINGS MAIN TAXI RANK (Destination) -

GPEMM(KAPTA)1312(10010F10010G00137832)FROM NATALSPRUIT HOSPITAL TAXI RANK LOAD, TURN INTO KGOTSO STREET PROCEED STRAIGHT INTO MASAKHANE STREET, PROCEED STRAIGHT INTO BLACK REEF ROAD, TURN LEFT INTO NEDERVEEN ROAD, TURN LEFT INTO HEIDELBERG ROAD, TURN LEFT INTO VAN DYK ROAD DROP OFF AND LOAD, PROCEED STRAIGHT INTO BRAKPAN ROAD DROP OFF AND LOAD, PROCEED STRAIGHT INTO BRAKPAN ROAD DROP OFF AND LOAD, PROCEED STRAIGHT INTO BRAKPAN ROAD DROP OFF AND LOAD, PROCEED STRAIGHT INTO CARNIVAL CITY TAXI RANK DROP OFF AND LOAD, PROCEED STRAIGHT AND JOIN SPRINGS ROAD, TURN LEFT INTO SOUTH MAIN REEF ROAD, TURN LEFT INTO 1ST STREET, INTO SPRINGS MAIN TAXI RANK DROP OFF AND LOAD AND RETURN BACK SAME ROUTE TO NATALSPRUIT HOSPITAL TAXI RANK.

- 7.1.1.3. KATLEHONG KAPTA TAXI RANK (Origin), MAJOLA TAXI RANK(KWA THEMA) (Destination) -GPEMM(KAPTA)1312A1(1001OF1000OL00137837)FROM NATALSPRUIT HOSPITAL TAXI RANK LOAD, TURN INTO KGOTSO STREET PROCEED STRAIGHT INTO MASAKHANE STREET,,PROCEED STRAIGHT INTO BLACK REEF ROAD,TURN LEFT INTO NEDERVEEN ROAD,TURN LEFT INTO HEIDELBERG ROAD,TURN LEFT INTO VAN DYK ROAD DROP OFF AND LOAD,PROCEED STRAIGHT INTO NORTH BOUNDARY ROAD DROP OFF AND LOAD,PROCEED STRAIGHT INTO BRAKPAN ROAD DROP OFF AND LOAD,PROCEED STRAIGHT AND JOIN SPRINGS ROAD,TURN RIGHT INTO KWA THEMA ROAD,PROCEED STRAIGHT INTO MAJOLA TAXI RANK DROP OFF AND LOAD AND RETURN BACK SAME ROUTE TO NATALSPRUIT HOSPITAL TAXI RANK.
- 7.1.1.4. NATALSPRUIT HOSPITAL TAXI RANK IN KATLEHONG (Origin), MAIN REEF (Primrose) (Destination) -GPEMM(KAPTA)1311(1001OF136FX700137842)FROM NATALSPRUIT HOSPITAL TAXI RANK LOAD, TURN LEFT INTO KGOTSO STREET, PROCEED STRAIGHT INTO MASAKHANE STREET PROCEED STRAIGHT INTO BLACK REEF ROAD,PROCEED STRAIGHT INTO WITS RIFLES DRIVE,PROCEED STRAIGHT INTO RUSSEL ROAD,TURN LEFT INTO RAND AIRPORT ROAD DROP OFF AND LOAD,TURN RIGHT INTO POWER STREET DROP OFF AND LOAD,TURN LEFT INTO LAKE ROAD DROP OFF AND LOAD,PROCEED STRAIGHT INTO REFINERY ROAD,TURN LEFT INTO BARLOW STREET,DROP OFF AND LOAD,PROCEED STRAIGHT INTO NASMITH AVENUE DROP OFF AND LOAD,PROCEED STRAIGHT INTO JUPITER STREET, TURN RIGHT INTO LOWER GERMISTON ROAD DROP OFF AND LOAD,TURN LEFT INTO MAIN REEF ROAD DROP OFF AND LOAD,TURN RIGHT INTO CLEVELAND ROAD DRO OFF ADN LOAD,TURN RIGHT INTO JULES STREET,PROCEED STRAIGHT INTO GELDENHUIS ROAD,PROCEED STRAIGHT INTO CYDONIA ROAD DROP OFF AND LOAD,RETURN BACK SAME ROUTE UNTIL MAIN REEF ROAD TEMPORARY ALLOCATED TAXI RANK DROP OFF AND LOAD AND RETURN BACK SAME ROUTE TO NATALSPSRUIT HOSPITAL TAXI RANK.
- 7.1.1.5. NATALSPRUIT HOSPITAL TAXI RANK IN KATLEHONG (Origin), ZONE 4 KATLEHONG GARDENS (Destination) -GPEMM(KAPTA)1328A5(10010F134ZYQ00137848)FROM NATALSPRUIT HOSPITAL TAXI RANK LOAD TURN LEFT INTO HOSPITAL STREET, TURN RIGHT INTO MPHIKE STREET THROUGH THE FOLLOWING SECTIONS; HLAHATSI, PHAKE, TSOLO, AROUND KATLEHONG HIGH SCHOOL CIRCLE, DROP AND LOAD, HLONGWANE, MOSELIKI,NDLANZI, MOKOENA. MONISI, RAMOKONOPI WEST, POLICE STATION DROP LOAD, DIKOLE, SILUMAVIEW AND KATLEHONG GARDENS INTO A TEMPORALY ALLOCATED RANK AND RETURN THE SAME ROUTE.
- 7.1.1.6. NATALSPRUIT HOSPITAL TAXI RANK IN KATLEHONG (Origin), ELANDSFONTEIN STATION TAXI RANK (Destination) - GPEMM(KAPTA)1316(1001OF1000IP00137856)FROM NATALSPRUIT HOSPITAL TAXI RANK LOAD, IO KGOTSO STREET, BLACK REEF ROAD, PROCEED THROUGH DINWIDDLE INTO WITS RIFLES DRIVE INTO RUSSEL ROAD INTO LAKE ROAD, PROCEED INTO JOUBERT STREET, TURN LEFT AT PRESIDENT STREET, TURN LEFT INTO JOHAN RISSIK ROAD DROP AND LOAD, JOIN MAY DEE STREET, JOIN SHAMROCK TURN RIGHT INTO PRETORIA ROAD JOIN KRAFT STREET AND TURN LEFRT INTO ELANDSFONTEIN TAXI RANK DROP AND LOAD RETURN THE SAME ROUTE.
- 7.1.1.7. KATLEHONG KAPTA TAXI RANK (Origin), EAST RAND STATION TAXI RANK (Destination) -GPEMM(KAPTA)1319(10010F10010100137858)FROM NATALSPRUIT HOSPITAL TAXI RANK LOAD, JOIN KGOTSO STREET, JOIN MASAKHANE STREET, PROCEED WITH BLACK REEF ROAD, TURN RIGHT INTO DEKEMA ROAD, JOIN SAREL HATTING DROP AND LOAD, TURN LEFT INTO HIEDELBERG ROAD, TURN LEFT INTO BOKSBURG ROAD, TURN RIGHT INRO BUTCH JANTJIES STREET DROP AND LOAD, TURN LEFT INTO ELSBURG STREET, TURN LEFT INTO LEON FERREIRA STREET AND TURN LEFT INTO EAST RAND TAXI RANK AND RETURN THE SAME ROUTE.
- 7.1.1.8. NATALSPRUIT HOSPITAL TAXI RANK IN KATLEHONG (Origin), PALMRIDGE TEMPORARY ALLOCATED TAXI RANK (Destination) - GPEMM(KAPTA)1328A4(1001OF10009X00137862)FROM NATALSPRUIT HOSPITAL TAXI RANK LOAD, TURN LEFT INTO HOSPITAL STREET, TURN RIGHT INTO KGOTSO STREET DROP AND LOAD THROUGH THE FOLLOWING SECTIONS THWALA, NCALA, MAVIMBELA, RADEBE, MNGADI AND BUYAFUTHI HOSTEL, TURN LEFT INTO VENUS STREET, TURN RIGHT INTO MASAKHANE ROAD, JOIN PALMRIDGE ROAD, TURN RIGHT INTO CELTIS STREET AND TURN RIGHT INTO PALMRIDGE TAXI RANK DROP AND LOAD AND RETURN THE SAME ROUTE.

7.1.1.9. NATALSPRUIT HOSPITAL TAXI RANK IN KATLEHONG (Origin), GERMISTON STATION MAIN TAXI RANK (Destination) - GPEMM(KAPTA)1301(1001OF1001N300137880)FROM NATALSPRUIT HOSPITAL TAXI RANK LOAD, TURN LEFT INTO HOSPITAL STREET,TURN LEFT INTO KGOTSO STREET DROP OFF AND LOAD,PROCEED STRAIGHT INTO MASAKHANE STREET DROP OFF AND LOAD,PROCEED STRAIGHT INTO BLACK REEF ROAD, PROCEED STRAIGHT INTO WITS RIFLES DRIVE DROP OFF AND LOAD,PROCEED STRAGHT INTO RUSSEL ROAD DROP OFF AND LOAD,PROCEED STRAIGHT INTO RUSSEL STRAIGHT INTO JOUBERT STREET DROP OFF AND LOAD,TURN LEFT INTO MEYER STREET DROP OFF AND LOAD,TURN RIGHT INTO JACK STREET DROP OFF AND LOAD,TURN RIGHT INTO RAILWAY STREET DROP OFF AND LOAD,TURN LEFT INTO PLANTATION ROAD DROP OFF INTO GERMISTON STATION TAXI RANK DROP OFF AND LOAD.

RETURN ROUTE: FROM THE TAXI RANK TURN RIGHT INTO PLANTATION ROAD, TURN RIGHT INTO RAND ROAD, TURN LEFT INTO PARK ROAD, TURN LEFT INTO VICTORIA STREET, TURN RIGHT INTO GEORGE STREET, TURN LEFT INTO JOUBERT STREET AND RETURN BACK SAME ROUTE TO NATALSPRUIT HOSPITAL TAXI RANK.

ALTERNATIVE RETURN ROUTE: FROM THE TAXI RANK TURN RIGHT INTO PLANTATION ROAD, TURN LEFT INTO RAILWAY STREET, TURN RIGHT INTO OOSTHUIZEN STREET OR LINTON JONES STREET, PROCEED STRAIGHT AND JOIN POWER STREET, TURN LEFT INTO JOUBERT STREET AND RETURN BACK SAME ROUTE TO NATALSPRUIT HOSPITAL TAXI RANK.

7.1.1.1 MOLELEKI EXTENTION 2 TEMPORARY ALLOCATED TAXI RANK (Origin), GERMISTON STATION MAIN TAXI RANK (Destination) - GPEMM(KAPTA)1304(1359QL1001N300137461)FROM MOLELEKI EXTENTION 2 TAXI RANK LOAD,TURN LEFT INTO KGOTSO STREET,TURN LEFT INTO MERCURY AND VERNUS STREET DROP OFF AND LOAD,PROCEED STRAIGHT INTO BIERMAN STREET,PROCEED STRAIGHT AND JOIN BRICKFIELD STREET DROP OFF AND LOAD,PROCEED STRAIGHT AND JOIN LEONDALE ROAD DROP OFF AND LOAD,TURN LEFT INTO NEDERVEEN ROAD,TURN RIGHT IN TO BLACK REEF ROAD DROP OFF LOAD,TURN RIGHT INTO DEKEMA ROAD DROP OFF AND LOAD,TURN STREET DROP OFF AND LOAD,TURN RIGHT INTO DEKEMA ROAD DROP OFF AND LOAD,TURN STREET DROP OFF AND LOAD,TURN RIGHT INTO VOORTREKKER STREET,TURN RIGHT INTO BLAGK REEF DROP OFF AND LOAD,TURN LEFT INTO VOORTREKKER STREET,TURN RIGHT INTO ELSBURG ROAD,PROCEED STRAIGHT INTO SIMON BEKKER STREET DROP OFF AND LOAD,TURN LEFT INTO CLINWADE STREET DROP OFF AND LOAD ALONG THE ROUTE,TURN LEFT INTO LINTON JONES ROAD DROP OFF AND LOAD,TURN LEFT INTO RAILWAY STREET INTO GERMISTON STATION TAXI RANK DROP OFF AND LOAD.

RETURN ROUTE: FROM THE TAXI RANK, TURN LEFT INTO RAILWAY STREET, TURN RIGHT INTO LINTON JONES, TURN RIGHT INTO COLLINWADE STREET, AND RETURN BACK SAME ROUTE TO MOLELEKI EXTENSION 2 TEMPORARY ALLOCATED TAXI RANK.

7.1.1.1 KATLEHONG KAPTA TAXI RANK (Origin), EDENVALE EASTLEIGH COMMUTERS TAXI RANK (Destination) -GPEMM(KAPTA)1314(10010F1001MD00137463)FROM NATALSPRUIT HOSPITAL TAXI RANK LOAD, TURN LEFT INTO HOSPITAL STREET,TURN LEFT INTO KGOTSO STREET,PROCEED STRAIGHT INTO MASAKHANE STREET,PROCEED STRAIGHT INTO BLACK REEF ROAD,TURN LEFT INTO OLD HEIDELBURG ROAD,TURN RIGHT INTO N3 NORTH,PROCEED STRAIGHT AND OFF RAMP INTO VAN BUREN STREET,PROCEED STRAIGHT AND TURN LEFT INTO NORTH REEF ROAD DROP OFF AND LOAD,PROCEED STRAIGHT AND TURN LEFT INTO A.G.DE WITT STREET,PROCEED STRAIGHT INTO VAN RIEBEECK STREET DRO P OFF AND LOAD,TURN RIGHT INTO 9TH STREET,TURN RIGHT INTO ANDRIES POT GIETER STREET DROP OFF AND LOAD,PROCEED STRAIGHT AND TURN LEFT INTO EDENVALE ROAD,INTO EDENVALE EATLEIGH COMMUTERS TAXI RANK DROP OFF AND LOAD.

RETURN ROUTE:FROM TAXI RANK,TURN LEFT INTO MAIN ROAD,TURN RIGHT INTO HORWOOD STREET,TURN LEFT INTO 9TH STREET,TURN RIGHT INTO R24,PROCEED STRAIGHT INTO N3,OFF RAMP INTO OLD HEIDELBURG ROAD,TURN RIGHT INTO BLACK REEF ROAD,PROCEED STRAIGHT AND JOIN MASAKHANE STREET,PROCEED STRAIGHT INTO KGOTSO STREET,INTO NATALSPRUIT HOSPITAL TAXI RANK.

- 7.1.1.1 KATLEHONG KAPTA TAXI RANK (Origin), NGUZA (Vosloorus) (Stopping Point 1), NGUZA (Vosloorus) (Destination) -GPEMM(KAPTA)1328A2(1001OF1351CF00137297)FROM ENOCH SONTONGA TAXI RANK LOAD, TURN LEFT INTO SONTONGA ROAD, TURN LEFT INTO M7, TURN LEFT INTO KAUNDA ROAD, PROCEED STRAIGHT INTO MERCURY STREET, TURN RIGHT INTO MAHOADISA STREET DROP OFF AND LOAD, PROCEED TO NGANU ROAD DROP OFF AND LOAD, TURN LEFT INTO MAGODISA STREET, PROCEED TO NGUZA STREET TEMP0RARY ALLOCATED TAXI RANK DROP OFF AND LOAD AND RETURN BACK SAME ROUTE TO KATHLEHONG HOSPITAL T AXI RANK.
- 7.1.1.1 NATALSPRUIT HOSPITAL TAXI RANK IN KATLEHONG (Origin), DUDUZA BLUEGUM VIEW TEMPORARY ALLOCATED TAXI RANK (Destination) - GPEMM(KAPTA)1317(10010F10010800137829)FROM NATALSPRUIT HOSPITAL TAXI RANK LOAD, TURN LEFT INTO HOSPITAL ROAD, AND TURN RIGHT INTO SONTONGA ROAD, TURN LEFT INTO THUTONG STREET,TURN LEFT INTO BIERMAN ROAD, PROCEED STRAIGHT AND JOIN SEFOLO STREET, AND PROCEED STRAIGHT AND RIGHT INTO MOKGAKO STREET, TURN LEFT INTO M.C. BOTHA STREET DROP OFF AND LOAD AT LESEDI SHOPPING CENTRE AND TURN RIGHT INTO BARRY MARAIS

ROAD, TURN RIGHT INTO GOLD SPOT TEMPORARY ALLOCATED TAXI RANK DROP OFF AND LOAD, TURN LEFT INTO BARRY MARAIS ROAD, TURN RIGHT INTO R103 PROCEED STRAIGHT AND TURN RIGHT INTO DIANA ROAD, PROCEED AND TURN RIGHT INTO R550 ALBERTON ROAD, TURN LEFT INTO SONNERSTRAAL STREET, INTO DUDUZA BLUE GUM VIEW TEMPORARY ALLOCATED TAXI RANK DROP OFF AND LOAD AND RETURN BACK SAME ROUTE TO NATALSPRUIT HOSPITAL TAXI RANK.

7.1.1.1 MOLELEKI EXTENTION 2 TEMPORARY ALLOCATED TAXI RANK (Origin), GERMISTON STATION MAIN TAXI RANK (Destination) - GPEMM(KAPTA)1303(1359QL1001N300137458)FROM MOLELEKI EXTENSION 2 TAXI RANK LOAD,TURN LEFT INTO KGOTSO STREET,TURN LEFT INTO MERCURY AND VERNUS STREET DROP OFF AND LOAD,PROCEED STRAIGHT INTO BIERMAN STREET,PROCEED STRAIGHT AND JOIN BRICKFIELD STREET DROP OFF AND LOAD, PROCEED STRAIGHT AND JOIN LEONDALE ROAD DROP OFF AND LOAD,PROCEED STRAIGHT AND JOIN OSBORN ROAD,PROCEED STRAIGHT ANDN JOIN WERBER ROAD DROP OFF AND LOAD, PROCEED STRAIGHT IN TO PRESIDENT STREET DROP OFF AND LOAD,TURN RIGHT INTO JACK STREET DROP OFF AND LOAD,PROCEED STRAIGHT IN TO PRESIDENT STREET DROP OFF AND LOAD,TURN RIGHT INTO JACK STREET DROP OFF AND LOAD, TURN RIGHT INTO FRESIDENT STREET DROP OFF AND LOAD, TURN RIGHT INTO ACK STREET DROP OFF AND LOAD, TURN RIGHT INTO ACK STREET DROP OFF AND LOAD, TURN RIGHT INTO ACK STREET DROP OFF AND LOAD, TURN RIGHT INTO ACK STREET DROP OFF AND LOAD, TURN RIGHT INTO ACK STREET DROP OFF AND LOAD, TURN RIGHT INTO ACK STREET DROP OFF AND LOAD, TURN RIGHT INTO ACK STREET DROP OFF AND LOAD, TURN RIGHT INTO ACK STREET DROP OFF AND LOAD, TURN RIGHT INTO ACK STREET DROP OFF AND LOAD, TURN RIGHT INTO ACK STREET DROP OFF AND LOAD, TURN RIGHT INTO ACK STREET DROP OFF AND LOAD, TURN RIGHT INTO ACK STREET DROP OFF AND LOAD, TURN RIGHT INTO ACK STREET DROP OFF AND LOAD, TURN RIGHT INTO ACK STREET DROP OFF AND LOAD, TURN RIGHT INTO ACK STREET, TURN LEFT INTO GERMISTON STATION TAXI RANK DROP OFF AND LOAD.

RETURN ROUTE: FROM THE TAXI RANK TURN RIGHT INTO PLANTATION ROAD, TURN LEFT INTO RAILWAY STREET, TURN RIGHT INTO LINTON JONES, TURN LEFT INTO WERBER STREET, TURN RIGHT INTO OSBORN STREET, PROCEED STRAIGHT AND JOIN LEONDALE ROAD, PROCEED STRAIGHT AND JOIN BRICKFIELD STREET, STREET, TURN RIGHT INTO VERNUS STREET, TURN LEFT INTO MAMPAI STREET INTO MOLELEKI EXTENSION 2 TEMPORARY ALLOCATED TAXI RANK.

- 7.1.1.1 GERMISTON STATION MAIN TAXI RANK (Origin), Spruitview (Germiston) (Destination) -GPEMM(KAPTA)1305(1001N31205C300137292)FROM GERMISTON PARK RANK LOAD AND PROCEED TO JACK STREET, KAHAN ROAD INTO M2, TURN LEFT INTO N3 SOUTH, TURN LEFT INTO LEONDALE ROAD TO PHUMULA DROP AND LOAD AT A TEMPORALY ALLOCATED RANK AND COME BACK WITH SAME ROAD TO SPRUITVIEW JOIN BRIECKFIELD ROAD, TURN RIGHT INTO O.P.J.SILUMA STREET, RIGHT INTO O.A.D. MAGAGULA CRESENT, U-TURNAND PROCEED WITH MAGAGULA, TURN LEFT INTO MOAGI STREET INTO SPRUITVIEW RETURN TO SPRUITVIEW SHOPPING CENTRE TAXI RANK DROP AND LOAD AND RETURN BACK SAME ROUTE TO GEMISTON PARK TAXI RANK.
- 7.1.1.1 GERMISTON MAIN TAXI RANK (Origin), SPRUITVIEW SHOPPING CENTRE (Destination) GPEMM(KAPTA)1320 (1001MM1001US00147797)FROM GERMISTON PARK RANK LOAD, PROCEED TO JACK STREET, KAHAN ROAD INTO M2, TURN LEFT INTO N3 SOUTH, TURN LEFT INTO LEONDALE ROAD TO PHUMULA DROP AND LOAD AT A TEMPORALY ALLOCATED RANK AND COME BACK WITH SAME ROAD TO SPRUITVIEW JOIN BRIECKFIELD ROAD, TURN RIGHT INTO O.P.J.SILUMA STREET, RIGHT INTO O.A.D. MAGAGULA CRESENT, U-TURNAND PROCEED WITH MAGAGULA, TURN LEFT INTO MOAGI STREET INTO SPRUITVIEW RETURN TO SPRUITVIEW SHOPPING CENTRE TAXI RANK DROP AND LOAD AND RETURN BACK SAME ROUTE TO GEMISTON PARK TAXI RANK.
- 7.1.1.1 NATALSPRUIT HOSPITAL TAXI RANK (Origin), GERMISTON STATION MAIN TAXI RANK (Destination) -GPEMM(KAPTA)1302A(1002451001N300147804) FROM NATALSPRUIT HOSPITAL TAXI RANK LOAD, TURN LEFT INTO HOSPITAL STREET,TURN LEFT INTO KGOTSO STREET DROP OFF AND LOAD,PROCEED STRAIGHT INTO MASAKHANE STREET DROP OFF AND LOAD,PROCEED STRAIGHT INTO BLACK REEF ROAD,TURN RIGHT INTO JUNCTION HILL INTO DEKEMA ROAD DROP OFF AND LOAD,TURN LEFT INTO OSBORN ROAD, DROP OFF AND LOAD,PROCEED STRAIGHT INTO WERBER ROAD,PROCEED STRAIGHT IN TO PRESIDENT STREET DROP OFF AND LOAD,TURN RIGHT INTO JACK STREET DROP OFF AND LOAD,PROCEED STRAIGHT AND JOIN PARK ROAD DROP OFF AND LOAD, TURN RIGHT INTO RAILWAY STREET,TURN LEFT INTO GERMISTON STATION TAXI RANK DROP OFF AND LOAD, RETURN ROUTE: FROM THE TAXI RANK TURN RIGHT INTO PLANTATION ROAD,TURN LEFT INTO RAILWAY STREET,TURN RIGHT INTO LINTON JONES,TURN LEFT INTO WERBER STREET AND RETURN BACK SAME ROUTE TO KATLEHONG HOSPITAL TAXI RANK.
- 7.1.1.1 GERMISTON STATION MAIN TAXI RANK (Origin), THITENG TAXI RANK (Destination) -GPEMM(KAPTA)1323(1001N31001SD00137312)FROM GERMISTON STATION TAXI RANK INTO PLANTATION STREET,TURN RIGHT INTO RAND ROAD, TURN LEFT INTO PARK ROAD JOIN JACK STREET,TURN RIGHT INTO MEYER STREET PROCEED STRAIGHT JOIN JOHAN RISSIK ROAD, TURN LEFT INTO SHAMROCK ROAD, TURN LEFT INTO CHURCHILL STREET JOIN MAIN STREET, TURN RIGHT INTO MAIN STREET JOIN GERMISTON/ EDENVALE STREET, TURN RIGHT INTO HERMAN STREET, TURN LEFT INTO SHALTON STREET, TURN RIGHT INTO SANDVALE JOIN BRABAZON ROAD, TURN LEFT TO ISANDO ROAD INTO ZUURFONTEIN ROAD PROCEED STRAIHGT TO TEMBISA SANGWENI TAXI AND RETURN.
- 7.1.1.1 GERMISTON STATION MAIN TAXI RANK (Origin), Rondebult (Germiston) (Destination) -

GPEMM(KAPTA)1310(1001N31205CT00137316)FROM GERMISTON STATION TAXI RANK LOAD, TURN LEFT INTO RAILWAY STREET, TURN RIGHT IMNO LINTON JONES STREET, TURN LEFT INTO VICTORIA ROAD , PROCEED STRAIGHT INTO ELSBURG ROAD DROP OFF AND LOAD, TURN LEFT INTO VOORTREKKER ROAD DROP OFF AND LOAD, TURN LEFT INTO DRUG STREET DROP OFF AND LOAD, TURN RIGHT INTO HEIDELBURG ROAD DROP OFF AND LOAD, PROCEED STRAIGHT INTO VEGIELAND DROP OFF AND LOAD, TURN RIGHT INTO SOUTH BOUNDARY, TURN LEFT INTO KAOKAO STREET, PROCEED STRAIGHT AND CROSS A LEVEL CROSSING INTO RONDEBULT TEMPORARY ALLOCATED TAXI RANK DROP OFF AND LOAD AND RETURN BACK SAME ROUTE TO GERMISTON STATION TAXI RANK.

- 7.1.1.2 GERMISTON STATION MAIN TAXI RANK (Origin), Rondebult (Germiston) (Destination) -GPEMM(KAPTA)1310A1(1001N31205CT00137320)FROM GERMISTON STATION TAXI RANK LOAD, TURN LEFT INTO RAILWAY STREET, TURN RIGHT INTO LINTON JONES STREET, TURN LEFT INTO VICTORIA ROAD PROCEED STRAIGHT INTO ELSBURG ROAD DROP OFF AND LOAD, TURN LEFT INTO VOORTREKKER ROAD DROP OFF AND LOAD, TURN LEFT INTO DRUG STREET DROP OFF AND LOAD, TURN RIGHT INTO HEIDELBURG ROAD DROP OFF AND LOAD, TURN RIGHT INTO VAN DYK ROAD DROP OFF AND LOAD, TURN LEFT INTO LEONDALE ROAD DROP OFF AND LOAD, OR TURN LEFT INTO HEIDELBURG ROAD DROP OFF AND LOAD PROCEED STRAIGHT INTO RONDEBULT, TURN LET INTO GRAPEFRUIT STREET, PROCEED STRAIGHT INTO PHELINDABA STREET, TURN RIGHT INTO HIBISCUS STREET INTO RONDEBULT TEMPORARY ALLOCATED TAXI RANK DROP OFF AND LOAD, AND RETURN BACK SAME ROUTE TO GERMISTON STATION TAXI RANK.
- 7.1.1.2 GERMISTON STATION MAIN TAXI RANK (Origin), Palmridge (Germiston) (Destination) -GPEMM(KAPTA)1318(1001N31205AW00137326)FROM GERMISTON STATION TAXI RANK, INTO PLANTATION STREET TURN RIGHT INTO RAND ROAD TURN LEFT INTO PARK ROAD JOIN JACK STREET, PROCEED STRAIGHT INTO KAHAN ROAD INTO M2 FREEWAY, TURN LEFT INTO N3 SOUTH JOIN N12 WEST, TURN LEFT INTO R26 TO VEREENIGING.TURN LEFT INTO M7 ROAD.PROVINCIAL ROAD, TURN RIGHT INTO OLD RIETFONTEIN ROAD TURN RIGHT INTO PALMRIDGE ROAD TURN LEFT INTO CELTIS ROAD,TURN RIGHT INTO MQANDANE STREET AND TURN LEFT INTO A TEMPORALY ALLOCATED TAXI RANK AT EMAGANDAGANDENI.RETURN SAME ROUTE WITH PICK UP AND DROP OFFS BACK TO GERMISTON STATION TAXI RANK.
- 7.1.1.2 GERMISTON STATION MAIN TAXI RANK (Origin), Palmridge (Germiston) (Destination) -GPEMM(KAPTA)1318A1(1001N31205AW00137421)FROM GERMISTON STATION TAXI RANK, INTO PLANTATION STREET TURN RIGHT INTO RAND ROAD TURN LEFT INTO PARK ROAD JOIN JACK STREET, PROCEED STRAIGHT INTO KAHAN ROAD INTO M2 FREEWAY, TURN LEFT INTO N3 SOUTH JOIN N12 WEST, TURN LEFT INTO R26 TO VEREENIGING.TURN LEFT INTO M7 ROAD, TURN RIGHT INTO SONTONGA ROAD, TURN LEFT INTO CELTIS STREET, PROCEED STRAIGHT AND JOIN NAMHLANJE STREET, INTO SONWABO TEMPORARY ALLOCATED TAXI RANK.
- 7.1.1.2 GERMISTON STATION MAIN TAXI RANK (Origin), TSAKA TAXI RANK (Destination) -GPEMM(KAPTA)1321(1001N31001MP00137429)FROM GERMISTON TAXI RANK INTO PLANTATION ROAD, TURN RIGHT INTO RAND STREET,TURN LEFT INTO PARK ROAD JOIN JACK STREET, TURN RIGHT INTO MEYER STREET JOIN JOHAN RISSIK ROAD, TURN LEFT INTO SHAMROCK ROAD,TURN RIGHT INTO CHURCHILL ROAD JOIN MAIN ROAD, TURN RIGHT INTO GERMISTON ROAD, TURN RIGHT INTO HERMAN STREET R24 INDUSTRIAL AREA IN MEADOWDALE DROP AND LOAD, TURN LEFT INTO SHELTON AVENUE JOIN HARRIS ROAD, TURN RIGHT INTO VENDA ROAD, DROP OFF ALONG THE ROAD IN SEBENZA INDUSTRIES, TURN LEFT BUWBES STREET, TURN LEFT INTO TERRACE ROAD AND RIGHT INTO TSAKA TAXI RANK AND RETURN SAME ROUTE.
- 7.1.1.2 KGOTSO TEMPORARY ALLOCATED TAXI RANK (KATLEHONG) (Origin), GERMISTON STATION MAIN TAXI RANK (Destination) GPEMM(KAPTA)1301A3(1351SE1001N300137441)FROM KGOTSO TEMPORARY ALLOCATED TAXI RANK LOAD, PROCEED STRAIGHT INTO MASAKHANE STREET DROP OFF AND LOAD, PROCEED STRAIGHT INTO BLACK REEF ROAD, PROCEED STRAIGHT INTO WITS RIFLES DRIVE DROP OFF AND LOAD, PROCEED STRAIGHT INTO RUSSEL ROAD DROP OFF AND LOAD, PROCEED STRAIGHT INTO LAKE ROAD DROP OFF AND LOAD, PROCEED STRAIGHT INTO JOUBERT STREET DROP OFF AND LOAD, TURN LEFT INTO MEYER STREET DROP OFF AND LOAD, TURN RIGHT INTO PARK STREET DROP OFF AND LOAD, TURN RIGHT INTO RAILWAY STREET DROP OFF AND LOAD, TURN LEFT INTO PLANTATION ROAD DROP OFF INTO GERMISTON STATION TAXI RANK DROP OFF AND LOAD.

RETURN ROUTE: FROM THE TAXI RANK TURN RIGHT INTO PLANTATION ROAD, TURN RIGHT INTO RAND ROAD, TURN LEFT INTO PARK ROAD, TURN LEFT INTO VICTORIA STREET, TURN RIGHT INTO GEORGE STREET, TURN LEFT INTO JOUBERT STREET AND RETURN BACK SAME ROUTE TO NATALSPRUIT HOSPITAL TAXI RANK.

ALTERNATIVE RETURN ROUTE: FROM THE TAXI RANK TURN RIGHT INTO PLANTATION ROAD, TURN LEFT INTO RAILWAY STREET, TURN RIGHT INTO OOSTHUIZEN STREET OR LINTON JONES STREET, PROCEED STRAIGHT AND JOIN POWER STREET, TURN LEFT INTO JOUBERT STREET AND RETURN BACK SAME ROUTE

TO NATALSPRUIT HOSPITAL TAXI RANK.

7.1.1.2 KGOTSO TEMPORARY ALLOCATED TAXI RANK (KATLEHONG) (Origin), GERMISTON STATION MAIN TAXI RANK (Destination) - GPEMM(KAPTA)1301A2(1352C11001N300137447)FROM KWESINI TEMPORARY ALLOCATED TAXI RANK LOAD, PROCEED STRAIGHT INTO MASAKHANE STREET DROP OFF AND LOAD, PROCEED STRAIGHT INTO BLACK REEF ROAD, PROCEED STRAIGHT INTO WITS RIFLES DRIVE DROP OFF AND LOAD, PROCEED STRAGHT INTO RUSSEL ROAD DROP OFF AND LOAD, PROCEED STRAIGHT INTO LAKE ROAD DROP OFF AND LOAD, PROCEED STRAIGHT INTO JOUBERT STREET DROP OFF AND LOAD, TURN LEFT INTO MEYER STREET DROP OFF AND LOAD, TURN RIGHT INTO PARK STREET DROP OFF AND LOAD, TURN RIGHT INTO RAILWAY STREET DROP OFF AND LOAD, TURN LEFT INTO PLANTATION ROAD DROP OFF INTO GERMISTON STATION TAXI RANK DROP OFF AND LOAD.

RETURN ROUTE: FROM THE TAXI RANK TURN RIGHT INTO PLANTATION ROAD, TURN RIGHT INTO RAND ROAD, TURN LEFT INTO PARK ROAD, TURN LEFT INTO VICTORIA STREET, TURN RIGHT INTO GEORGE STREET, TURN LEFT INTO JOUBERT STREET AND RETURN BACK SAME ROUTE TO NATALSPRUIT HOSPITAL TAXI RANK.

ALTERNATIVE RETURN ROUTE: FROM THE TAXI RANK TURN RIGHT INTO PLANTATION ROAD, TURN LEFT INTO RAILWAY STREET, TURN RIGHT INTO OOSTHUIZEN STREET OR LINTON JONES STREET, PROCEED STRAIGHT AND JOIN POWER STREET, TURN LEFT INTO JOUBERT STREET AND RETURN BACK SAME ROUTE TO NATALSPRUIT HOSPITAL TAXI RANK.

- 7.1.1.2 KATLEHONG KAPTA TAXI RANK (Origin), MASAKHANE (Katlehong & Tokoza) (Destination) -GPEMM(KAPTA)1328(1001OF1352C100137887)FROM NATALSPRUIT HOSPITAL TAXI RANK LOAD, TURN LEFT INTO HOSPITAL STREET, TURN RIGHT INTO MASAKHANE ROAD DROP AND LOAD THROUGH THE FOLLOWING SECTIONS; THWALA, NGEMA, GOBA, NCALA, MAVIMBELA, ZUMA, RADEBE, SALI AND MNGADI AND PROCEED TO KWESINE TEMPORALY ALLOCATED RANK AND RETURN SAME ROUTE
- 7.1.1.2 NATALSPRUIT HOSPITAL TAXI RANK IN KATLEHONG (Origin), ZONE 7 / SILUMA TEMP. ALLOCATED TAXI RANK (Destination) - GPEMM(KAPTA)1328A6(1001OF134ZRN00137889)FROM NATALSPRUIT HOSPITAL TAXI RANK LOAD, TURN LEFT INTO HOSPITAL STREET, TURN RIGHT INTO SONTONGA ROAD DROP LOAD THROUGH THE FOLLOWING SECTIONS; MOTSAMAI, MOPEDI, PHAKE, PHOKO, PHADIMA, MOSELIKI, MOFOKENG, MOKOENA, MONISE, RAMOKOPI EAST, RAMOKONOPI WEST, DIKOLE, MOLELEKI, AP KHUMALO, SILUMA, KATLEHONG GARDENS, DROP AND LOAD INTO A TEMPORARY ALLOCATED TAXI RANK AND RETURN SAME ROUTE.
- 7.1.1.2 ZONKIZIZWE EXTENTION 2 (SUNRISE) TEMPORARY ALLOCATED TAXI RANK (Origin), GERMISTON STATION MAIN TAXI RANK (Destination) GPEMM(KAPTA)1304A1(1000B31001N300138073)FROM ZONKIZIZWE EXTENSION 2(SUNRISE) TEMPORARY ALLOCATED TAXI RANK LOAD,PROCEED STRAIGHT INTO KHOTSO STREET,TURN RIGHT INTO MERCURY STREET AND VERNUS STREET DROP OFF AND LOAD,PROCEED STRAIGHT INTO BIERMAN STREET,PROCEED STRAIGHT AND JOIN BRICKFIELD STREET DROP OFF AND LOAD,PROCEED STRAIGHT AND JOIN LEONDALE ROAD DROP OFF AND LOAD,TURN LEFT INTO HEIDELBURG ROAD,TURN LEFT INTO NEDERVEEN ROAD,TURN RIGHT IN TO BLACK REEF ROAD DROP OFF LOAD,TURN RIGHT INTO DEKEMA ROAD DROP OFF AND LOAD,TURN LEFT INTO SHEFTIELD STREET,TURN RIGHT INTO DRUG STREET DROP OFF AND LOAD,TURN LEFT INTO GUTHRIE STREET,TURN RIGHT INTO DRUG STREET DROP OFF AND LOAD,TURN LEFT INTO VOORTREKKER STREET,TURN RIGHT INTO ELSBURG ROAD,PROCEED STRAIGHT INTO SIMON BEKKER STREET DROP OFF AND LOAD,TURN LEFT INTO CLINWADE STREET DROP OFF AND LOAD ALONG THE ROUTE,TURN LEFT INTO LINTON JONES ROAD DROP OFF AND LOAD,TURN LEFT INTO RAILWAY STREET INTO GERMISTON STATION TAXI RANK DROP OFF AND LOAD.

RETURN ROUTE: FROM THE TAXI RANK, TURN LEFT INTO RAILWAY STREET, TURN RIGHT INTO LINTON JONES, TURN RIGHT INTO COLLINWADE STREET, AND RETURN BACK SAME ROUTE TO MOLELEKI EXTENSION 2 TEMPORARY ALLOCATED TAXI RANK.

7.1.1.2 ZONKIZIZWE EXTENTION 2 (SUNRISE) TEMPORARY ALLOCATED TAXI RANK (Origin), GERMISTON STATION MAIN TAXI RANK (Destination) - GPEMM\*KAPTA)1303A1(1000B31001N300138079)FROM ZONKIZIZWE EXTENSION 2(SUNRISE) TEMPORARY ALLOCATED TAXI RANK LOAD,PROCEED STRAIGHT INTO KHOTSO STREET,TURN LEFT INTO MERCURY STREET AND VERNUS STREET DROP OFF AND LOAD,PROCEED STRAIGHT INTO BIERMAN STREET,PROCEED STRAIGHT AND JOIN BRICKFIELD ROAD,PROCEED STRAIGHT AND JOIN LEONDALE ROAD DROP OFF AND LOAD,PROCEED STRAIGHT AND JOIN OSBORN ROAD DROP OFF AND LOAD,TURN RIGHT INTO OLIVIER ROAD,PROCEED STRAIGHT INTO WOORTREKKER STREET,TURN LEFT INTO ELSBURG ROAD DROP OFF AND LOAD,PROCEED STRAIGHT INTO MEYER STREET DROP OFF AND LOAD,TURN RIGHT INTO JACK STREET DROP OFF AND LOAD,PROCEED STRAIGHT AND JOIN PARK,TURN RIGHT INTO RAILWAY STREET TURN LEFT INTO GERMISTON STATION TAXI RANK DROP OFF AND LOAD.

RETURN ROUTE: FROM THE TAXI RANK TURN RIGHT INTO PLANTATION ROAD, TURN LEFT INTO RAILWAY STREET, TURN RIGHT INTO LINTON JONES, TURN LEFT INTO VICTORIA STREET, TURN LEFT INTO ELSBURG AND RETURN BACK THE SAME ROUTE TO KATLEHONG HOSPITAL TAXI RANK.

7.1.1.3 ZONKIZIZWE EXTENTION 2 (SUNRISE) TEMPORARY ALLOCATED TAXI RANK (Origin), GERMISTON STATION MAIN TAXI RANK (Destination) - GPEMM(KAPTA)1307(1000B31001N300138081)FROM ZONKIZIZWE EXTENSION 2 (SUNRISE) KATLEHONG SOUTH LOAD, TURN RIGHT INTO MERCURY STREET DROP OFF AND LOAD CORNER OF VERNUS STREET AND MERCURY STREET, PROCEED STRAIGHT INTO BRICKFIELD STREET, TURN LEFT INTO N3, OFF RAMP INTO M2 EAST, TURN LEFT INTO REFINERY STREET, TURN LEFT INTO SHALAND STREET DROP OFF AND LOAD, RETURN BACK TO REFINERY STREET, TURN LEFT INTO JACK STREET, PROCEED STRAIGHT INTO PARK STREET, TURN RIGHT INTO RAILWAY STREET, TURN RIGHT INTO PLANTATION STREET INTO GERMISTON STATION TAXI RANK DROP OFF AND LOAD.

RETURN ROUTE: FROM THE TAXI RANK TURN RIGHT INTO PLANTATION ROAD, TURN RIGHT INTO RAND ROAD, TURN LEFT INTO PARK ROAD, PROCEED STRAIGHT INTO JACK STREET, PROCEED STRAIGHT INTO M2 WEST, PROCED STRAIGHT INTO N3 SOUTH AND RETURN BACK SAME ROUTE TO ZONKIZIZWE EXTENSION 2 (SUNRISE)KATLEHONG SOUTH.

- 7.1.1.3 Zonkesizwe (Zonkesizwe) (Origin), Natalspruit Station (Natalspruit Station) (Destination) -GPEMM(KAPTA)1332(1000A21000AL00138085)FROM ZONKIZIZWE EXTENSION 1, 2 AND 3 TAXI RANKS INTO FIRST AVENUE, JOIN CHAT STREET, TURRN RIGHT INTO MERCURY STREET, TURN LEFT INTO VENUS STREET, TURN RIGHT INTO SONTONGA ROAD, TURN RIGHT INTO HOSPITAL STREET TO NATALSPRUIT TAXI RANK DROP AND/ OR PROCEED WITH KGOTSO STREET, TURN LEFT INTO TSHABALALA STREET THROUGH MANDELA SECTION TO A TEMPORALY ALLOCATED TAXI RANK AT NATALSPRUIT STATION WITH INTERMEDIATE PICK UPS AND DROP OFFS AND RETURN SAME ROUTE.
- 7.1.1.3 Sunrise(Katlehong) (Sunrise(Katlehong)) (Origin), JOHANNESBURG METRO MALL TAXI RANK (Destination) -GPEMM(KAPTA)1313A1(1000B31001RW10138093)FROM ZONKIZIZWE EXT.2 TEMPORARY ALLOCATED TAXI RANK(SUNRISE) LOAD, PROCEED STRAIGHT AND JOIN KGOTSO STREET,TURN RIGHT INTO MERCURY STREET DROP OFF AND LOAD CORNER MERCURY AND VERNUS STREET,PROCEED STRAIGHT AND JOIN BRICKFIELD STREET,PROCEED STRAIGHT INTO LEONDALE ROAD,PROCEED STRAIGHT INTO M2 EAST,OFF RAMP INTO RISSIK STREET DROP OFF,TURN LEFT INTO JEPPE STREET,PROCEED STRAIGHT INTO SAUER STREET DROP OFF,TURN LEFT INTO PIM STREET,INTO BREE TAXI RANK DROP OFF AND LOAD.

RETURN ROUTE:FROM BREE TAXI RANK,PROCEED STRAIGHT INTO PIM STREET,TURN LEFT INTO WEST STREET,TURN LEFT INTO BREE STREET,PROCEED STRAIGHT AND TURN LEFT INTO END ,TURN RIGHT INTO ROCKEY STREET,TURN RIGHT INTO SIVE WRIGHT STREET,PROCEED STRAIGHT INTO M2 EAST AND RETURN BACK SAME ROUTE TO SONTONGA MALL TAXI RANK.

- 7.1.1.3 ZONKIZIZWE TAXI RANK (Origin), GERMISTON STATION MAIN TAXI RANK (Destination) -GPEMM(KAPTA)1336(1001OT1001N300138101)FROM ZONKEZIZWE EXTENSION 1,2,3 TAXI RANKS THROUGH THE FOLLOWING STREETS:CHAT STREET, FIRST AVENUE STREET INTO M7(K146), TURN RIGHT INTO MERCURY STREET. PROCEED STRAIGHT TO BRICKFIELD ROAD, LEONDALE ROAD, INTO MEYER STREET AND TURN RIGHT INTO PARK ROAD, TURN RIGHT INTO RAILWAY STREET INTO GERMISTON STATION TAXI RANK DROP OFF AND LOAD AND RETURN BACK SAME ROUTE.
- 7.1.1.3 SPRUITVIEW SHOPPING CENTRE (Origin), Eastgate Mall Rank (Bradford Weg) (Destination) -GPEMM(KAPTA)1315A1(1001US1000HQ00138104)FROM SPRUITVIEW SHOPPING MALL TAXI RANK LOAD,TURN RIGHT INTO MOAGI STREET,TURN RIGHT INTO BRICKFIELD ROAD,PROCEED STRAIGHT INTO LEONDALE ROAD,TURN RIGHT INTO N3 NORTH,PROCEED STRAIGHT AND OFF RAMP INTO VAN BUREN STREET,PROCEED STRAIGHT INTO VAN DE LINDEN ROAD,TURN LEFT INTO SMITH ROAD DROP OFF AND LOAD,TURN RIGHT INTO ANGUS STREET OR TURN LEFT INTO BRADFORD STREET,PROCEED STRAIGHT INTO EAST GATE MALL SHOPPING TAXI RANK DROP OFF AND LOAD RETURN SAME ROUTE UNTIL N3,OFF RAMP INTO LEONDALE ROAD,PROCEED STRAIGHT INTO BRICKFIELD ,TURN RIGHT INTO O.J. SILUMA STREET,TURN RIGHT INTO O..A.D MAGAGULA CRESCENT,U-TURN AND PROCEED TO MAGAGULA,TURN LEFT INTO BRICKFIELD STREET,TURN RIGHT INTO MOAGI STREET INTO SPRUITVIEW SHOPPING MALL TAXI RANK DROP OFF AND LOAD.
- 7.1.1.3 SONTONGA TEMPORARY TAXI RANK (KATLEHONG) CNR. M7 & SONTONGA STR. (Origin), ELS PARK TEMP. ALLOCATEDTAXI RANK (Destination) - GPEMM(KAPTA)1309A1(13502710022U00138108)FROM SONTONGA STREET TEMPORARY ALLOCATED TAXI RANK CORNER M7 AND SONTONGA STREET LOAD, TURN LEFT INTO HOSPITAL STREET, TURN LEFT INTO KGOTSO STREET, PROCEED STRAIGHT INTO MASAKHANE STREET WITH DROP OFFS AND PICK UPS, PROCEED STRAIGHT AND JOIN BLACK REEF ROADTURN LEFT AT NEDERVEEN ROAD DROP OFF AND PICK UP, PROCEED STRAIGHT INTO VAN DYK ROAD, DROP OFF AND PICK UP, TURN LEFT INTO HIEDELBURG ROAD, TURN RIGHT INTO KING FISHER ROAD, TURN RIGHT INTO SUNWARD PARK PICK N' PAY DROP OFF AND LOAD AND RETURN THE SAME ROUTETO NATAL SPRUIT HOSPITAL TAXI RANK.

- 7.1.1.3 NATALSPRUIT HOSPITAL TAXI RANK IN KATLEHONG (Origin), LEONDALE (Spruitview) (Destination) -GPEMM(KAPTA)1328A7(1001L51350ZG00138830)FROM NATALSPRUIT HOSPITAL TAXI RANK LOAD, TURN LEFT INTO HOSPITAL STREET, TURN RIGHT INTO SONTONGA ROAD DROP LOAD THROUGH THE FOLLOWING SECTIONS; MOTSAMAI, MOPEDI, PHAKE, PHOKO, PHADIMA, TURN LEFT INTO VLAKPLAAS ROAD, TURN LEFT INTO BRICKFIELD ROAD, TURN LEFT INTO TSAKA STREET, TURN RIGHT INTO O.A.D. MAGAGULA STREET, PROCEED STRAIGHT WITH MAGAGULA DROP OFF AND LOAD TO SPRUITVIEW GARDENS U-TURN AND TURN LEFT INTO O.P.J. SILUMA DRIVE PROCEED AND JOIN MOAGI STREET, PROCEED STRAIGHT INTO LEONDALE SHOPPING COMPLEX DROP OFF AND LOAD,TURN RIGHT NTO BRICKFIELD ROAD, JOIN LEONDALE ROAD,DROP OFF AND LOAD, TURN RIGHT INTO NOLUTANDO STREET, DROP AND LOAD, PROCEED TO MARBLETON INTO A TEMPORARY ALLOCATED TAXI RANK DROP OFF AND LOAD AND RETURN BACK SAME ROUTE TO KATLEHONG HOSPITAL TAXI RANK.
- 7.1.1.3 NATALSPRUIT HOSPITAL TAXI RANK IN KATLEHONG (Origin), NGUZA (Vosloorus) (Destination) -GPEMM(KAPTA)1328A1(1001L51351CF00138831)FROM NATALSPRUIT HOSPITAL TAXI RANK LOAD, TURN LEFT INTO HOSPITAL STREET, TURN RIGHT INTO SONTONGA STREET, TURN LEFT INTO VLAKPLAAS ROAD DROP OFF AND LOAD, PROCEED STRAIGHT AND JOIN BARRY MARAIS ROAD, TURN LEFT INTO MOKGAKO STREET, TURN LEFT INTO HATTINGH DRIVE, TURN LEFT INTO M.C. BOTHA DRIVE DROP OFF AND LOAD, TURN LEFT INTO SAM SEKOATI STREET DROP OFF AND LOAD, PROCEED STRAIGHT AND TURN LEFT INTO SITHOHIMELA STREET DEROP OFF AND LOAD, TURN RIGHT INTO NGUZA STREET TEMPORARY ALLOCATED TAXI RANK DROP OFF AND LOAD AND RETURN BACK SAME ROUTE TO KATHLEHONG HOSPITAL TAXI RANK.
- 7.1.1.3 Natalspruit hospital (Kgotso Street) (Origin), OAKMORE STATION TAXI RANK (Destination) -GPEMM(KAPTA)1327(1000AH1001K400138832)FROM NATALSPRUIT TAXI RANK INTO KGOTSO STREET JOIN BLACK REEF ROAD, TURN LEFT HEIDELBERG ROAD, TUN RIGHT INTO N3 NORTH FREEWAY, TURN RIGHT INTO N12 FREEWAY, AND TURN LEFT INTO R24 FREEWAY. TURN LEFT INTO BARBARA ROAD, TURN RIGHT INTO BARBAZON ROAD JOIN ANDRE GREYVENSTEIN ROAD, TURN LEFT INTO PREATORIA ROAD PROCEED THROUGH KEMPTON PARK ALONG PRETORIA ROAD M57, TURN LEFT INTO SAM MOLELE DRIVE SOUTH, TURN RIGHT INTO SAM MOLELE DRIVE EAST, TURN RIGHT INTO BRIAN MAZIBUKO DRIVE EAST AND TURN RIGHT INTO OAKMOOR STATION AND RETURN.
- 7.1.1.3 Zonkesizwe (Zonkesizwe) (Origin), Natalspruit Station (Natalspruit Station) (Destination) -GPEMM(KAPTA)1332A1(1000A21000AL00138833)FROM ZONKIZIZWE EXTENSION 1, 2 AND 3 TAXI RANKS INTO FIRST AVENUE, JOIN CHAT STREET, TURRN RIGHT INTO MERCURY STREET, TURN LEFT INTO VENUS STREET, TURN RIGHT INTO SONTONGA ROAD, TURN RIGHT INTO HOSPITAL STREET TO NATALSPRUIT TAXI RANK DROP AND/ OR PROCEED WITH KGOTSO STREET, TURN LEFT INTO TSHABALALA STREET THROUGH MANDELA SECTION TO A TEMPORALY ALLOCATED TAXI RANK AT NATALSPRUIT STATION WITH INTERMEDIATE PICK UPS AND DROP OFFS AND RETURN SAME ROUTE.

7.1.1.4 Palmridge (Celtis Street & Palmridge Road) (Origin), JOHANNESBURG METRO MALL TAXI RANK (Destination) -GPEMM(KAPTA)1338(10009X1001RX10138836)FROM PALMRIDGE EXTENTION 6/7 (EMABHODINI) AT CORNER ESONTWENI STREETAND NAMHLANJE STREET, JOIN NAMHLANJE STREET, JOIN CELTIS STREET, TURN RIGHT INTO SONTONGA ROAD, TURN RIGHT INTO M7(K146) TO JOIN N12 NORTH TO STEELDALE. JOIN OLD HEIDELBURG ROAD VIA MARKET INTO M2 WEST. OFF INTO RISSIK ROAD, TURN LEFT INTO JEPPE STREET, TURN RIGHT AT WEST STREET INTO METRO MALL TAXI RANK DROP OFF AND LOAD. (JOINT VENTURE BETWEEN K.A.P.T.A. AND FARADAY TAXI ASSOCIATION). Operated by gata

- 7.1.1.4 PALMRIDGE TEMPORARY ALLOCATED TAXI RANK (Origin), NATALSPRUIT HOSPITAL TAXI RANK IN KATLEHONG (Destination) - GPEMM(KAPTA)1331(10009X1000AH00138837)FROM PALMRIDGE EXTENTION 6/7 (EMABHODINI) AT CORNER ESONTWENI STREETAND NAMHLANJE STREET, JOIN NAMHLANJE STREET, JOIN CELTIS STREET, TURN RIGHT INTO SONTONGA ROAD, TURN LEFT INTO M7 ROAD, TURN RIGHT INTO MPHIKE STREET DROP AND LOAD, VIA RAMOKONOPI WEST POLICE STATION THROUGH THE FOLLOWING SECTIONS: MONISE, MOKOENA, NDLANZI, HLONGWANE, TSOLO AND HLAHATSI DROP AND LOAD, TURN RIGHT INTO KGOTSO STREET, TURN LEFT INTO NATALSPRUIT HOSPITAL TAXI RANK DROP OFFF AND LOAD AND RETURN BACK SAME ROUTE.
- 7.1.1.4 PALMRIDGE TEMPORARY ALLOCATED TAXI RANK (Origin), NATALSPRUIT HOSPITAL TAXI RANK IN KATLEHONG (Destination) - GPEMM(KAPTA)1331A1(1001P21001L500138838)FROM PALMRIDGE EXTENTION 6 AT CORNER UMQANDANE AND SONTONGA TAXI RANK TURN LEFT INTO UMQANDANE STREET, TURN LEFT INTO UDENGE STREET, TURN LEFT INTO UMBULUZI STREET, TURN RIGHT INTO SEFOKOBELEA STREET, TURN LEFT INTO CELTIS STREET, TURN RIGHT INTO COMPRETUM DRIVE, TURN RIGHT INTO CELTIS STREET, TURN LEFT INTO PALMRIDGE ROAD, JOIN MASAKHANE ROAD, TURN LEFT INTO VENUS STREET, TURN RIGHT INTO KGOTSO STREET DROP/LOAD, TURN LEFT INTO NATALSPRUIT HOSPITAL TAXI RANK DROP AND LOAD RETURN SAME ROUTE.

- 7.1.1.4 PALMRIDGE TEMPORARY ALLOCATED TAXI RANK (Origin), HENNIE ALBERTS (Meyersdal) (Destination) -GPEMM(KAPTA)1335(1001P21355GH00138839)FROM PALMRIDGE EXTENSION 1, 2,3,4,5,6,7,8. AND TAXI RANK INTO UMQANDANE STREET, NAMHLANJE STREET, UMBULUZI STREET, CELTIS STREET, COBRETOM STREET, PALMRIDGE ROAD, TURN LEFT INTO M7. JOIN KLIPRIVIER ROAD, TURN RIGHT INTO ANDRIES ROAD, TURN LEFT INTO DEVAAL STREET, JOIN MATHILDA STREET, PROCEED TO HENNIE ALBERTS STREET, CONTINUE TO MEYERSDAL TEMPORARY ALLOCATED TAXI RANK DROP OFF AND LOAD AND RETURN BACK SAME ROUTE.
- 7.1.1.4 PALMRIDGE TEMPORARY ALLOCATED TAXI RANK (Origin), ALBERTON DU PLESSIS TAXI RANK (Destination) -GPEMM(KAPTA)1334(1001P21001OQ00138840)FROM PALMRIDGE EXTENSION 1, 2, 3, 4, 5, 6, 7, AND 8 ANY OTHER NEW DEVELOPMENTS INTO THE FOLLOWING STREETS: UMQANDANE STREET, NAMHLANJE STREET, UMBULUZI STREET, CELTIS STREET, COMBRETUM STREET, PALMRIDGE ROAD, SONTONGA ROAD, TURN LEFT INTO M7 JOIN OLD VEREENIGING ROAD INTO OLD HEIDELBURG ROAD TURN RIGHT INTO RING ROAD WEST, PROCEED AND JOIN RING ROAD EAST, TURN RIGHT INTO DU PLESSIS STREET, TURN LEFT INTO DU PLESSIS TAXI RANK DROP OFF AND LOAD AND RETURN.

(THE OPERATION IS A JOINT VENTURE BETWEEN G.A.T.A. AND KAPTA).

7.1.1.4 SONTONGA TEMPORARY TAXI RANK (KATLEHONG) CNR. M7 & SONTONGA STR. (Origin), GERMISTON STATION MAIN TAXI RANK (Destination) - GPEMM(KAPTA)1301A1(134ZRN1001N300138881)FROM SONTONGA TEMPORARY ALLOCATED TAXI RANK CORNER M7 AND SONTONGA STREET,LOAD,PROCEED STRAIGHT INTO SONTONGA SHOPPING MALL LOAD,PROCEED STRAIGHT INTO KATLEHONG RECREATION CENTRE LOAD ALONG THE ROUTE,PROCEED STRAIGHT INTO MASAKHANE STREET,DROP OFF AND LOAD,PROCEED STRAIGHT INTO BLACK REEF ROAD,PROCEED STRAIGHT INTO WITS RIFLES DRIVE DROP OFF AND LOAD,PROCEED STRAIGHT INTO JOUBERT STREET DROP OFF AND LOAD,TURN LEFT INTO MEYER STREET DROP OFF AND LOAD,TURN RIGHT INTO JOUBERT STREET DROP OFF AND LOAD,TURN RIGHT INTO MEYER STREET DROP OFF AND LOAD,TURN RIGHT INTO PLANTATION ROAD DROP OFF INTO GERMISTON STATION TAXI RANK DROP OFF AND LOAD.

RETURN ROUTE: FROM THE TAXI RANK TURN RIGHT INTO PLANTATION ROAD, TURN RIGHT INTO RAND ROAD, TURN LEFT INTO PARK ROAD, TURN LEFT INTO VICTORIA STREET, TURN RIGHT INTO GEORGE STREET, TURN LEFT INTO JOUBERT STREET AND RETURN BACK SAME ROUTE TO NATALSPRUIT HOSPITAL TAXI RANK.

ALTERNATIVE RETURN ROUTE: FROM THE TAXI RANK TURN RIGHT INTO PLANTATION ROAD, TURN LEFT INTO RAILWAY STREET, TURN RIGHT INTO OOSTHUIZEN STREET OR LINTON JONES STREET, PROCEED STRAIGHT AND JOIN POWER STREET, TURN LEFT INTO JOUBERT STREET AND RETURN BACK SAME ROUTE TO NATALSPRUIT HOSPITAL TAXI RANK.

7.1.1.4 PALMRIDGE TEMPORARY ALLOCATED TAXI RANK (Origin), VEREENIGING MAIN TAXI RANK (Destination) -GPEMM(KAPTA)1337(1001P21001GD10138882)FROM PALMRIDGE EXTENSION 1,2,3,4,5,6,7, AND 8 TAXI RANKS INTO MQANDANE STREET, JOIN NAMHLANJE STREET, JOIN CELTIS STREET, TURN RIGHT INTO SONTONGA ROAD,TURN LEFT INTO M7,TURN RIGHT INTO OLD VEREENIGING ROAD,TURN RIGHT INTO N12 FREEWAY, TURN LEFT INTO MEYERTON OFF RAMP, DROP OFF,RETURN BACK TO N12 FREWAY,OFF RAMP INTO VOORTREKKER ROAD, INTO VEREENIGING MAIN TAXI RANK DROP OFF AND LOAD AND RETURN BACK SAME ROUTE.

(THE OPERATION IS A JOINT VENTURE WITH MEYERTON AFRICAN TAXI ASSOCIATION).

- 7.1.1.4 Natalspruit hospital (Kgotso Street) (Origin), ALEXANDRA PAN AFRICA TAXI RANK (Destination) -GPEMM(KAPTA)1330(1000AH1001NM10138883)FROM NATALSPRUIT TAXI RANK LOAD, INTO KGOTSO STREET, JOIN MASAKHANE STREET, JOIN BLACK REEF ROAD, TURN LEFT INTO HEIDELBERG ROAD, TURN RIGHT INTO N3 FREEWAY, TURN LEFT INTO MOODERFONTEIN OFF RAMP, TURN RIGHT INTO WORDS ROAD DROP LOAD NEAR EDENVALE HOSPITAL TURN LEFT INTO MAIN ROAD INTO CANNING ROAD JOIN NINTH AVENUE, TURN RIGHT INTO LOUIS BOTHA DRIVE DROP LOAD, TURN RIGHT INTO SECOND AVENUE INTO PAN AFRICAN TAXI RANK AND RETURN SAME ROUTE. (JOINT VENTURE - ATA)
- 7.1.1.4 Natalspruit hospital (Kgotso Street) (Origin), GERMISTON STATION MAIN TAXI RANK (Destination) -GPEMM(KAPTA)1302(1000AH1001N300138893)FROM NATALSPRUIT HOSPITAL TAXI RANK LOAD, TURN LEFT INTO HOSPITAL STREET, TURN LEFT INTO KGOTSO STREET DROP OFF AND LOAD, PROCEED STRAIGHT INTO MASAKHANE STREET DROP OFF AND LOAD, PROCEED STRAIGHT INTO BLACK REEF ROAD, PROCEED STRAIGHT INTO WITS RIFLES DRIVE DROP OFF AND LOAD, PROCEED STRAGHT INTO RUSSEL ROAD DROP OFF AND LOAD, PROCEED STRAIGHT INTO LAKE ROAD DROP OFF AND LOAD, PROCEED STRAIGHT INTO JOUBERT STREET DROP OFF AND LOAD, TURN LEFT INTO MEYER STREET DROP OFF AND LOAD, TURN RIGHT INTO JACK STREET DROP OFF AND LOAD, TURN RIGHT INTO RAILWAY STREET DROP OFF AND LOAD, TURN LEFT INTO PLANTATION ROAD DROP OFF INTO GERMISTON STATION TAXI RANK DROP OFF AND LOAD.

RETURN ROUTE: FROM THE TAXI RANK TURN RIGHT INTO PLANTATION ROAD, TURN RIGHT INTO RAND ROAD, TURN LEFT INTO PARK ROAD, TURN LEFT INTO VICTORIA STREET, TURN RIGHT INTO GEORGE STREET, TURN LEFT INTO JOUBERT STREET AND RETURN BACK SAME ROUTE TO NATALSPRUIT HOSPITAL TAXI RANK.

- 7.1.1.4 DONDONALD TAXI RANK (Origin), Wadeville North (Osborn Road) (Destination) -GPEMM(KAPTA)1308A1(1000HU1000B200139158)FROM GERMISTON JOURBET STREET TEMPORALY ALLOCATED TAXI RANK LOAD, TURN RIGHT INTO PARK ROAD, TURN LEFT INTO VICTORIA ROAD AND PROCEED TO ELSBURG ROAD, TURN LEFT INTO VOORTREKKER ROAD, TURN LEFT INTO BRUG STREET, TURN RIGHT INTO GERMISTON HEIDELBERG ROAD, TURN RIGHT INTO GRACELAND VILLAGE AND WADEVILLE INDUSTRIAL SITE INT A TEMPORALY ALLOCATED RANK
- 7.1.1.5 NATALSPRUIT HOSPITAL TAXI RANK IN KATLEHONG (Origin), SUNWARD PARK PICK' PAY TEMPORARY ALLOCATED TAXI RANK (Destination) - GPEMM(KAPTA)1309(1001L510022U00139166)FROM NATALSPRUIT HOSPITAL TAXI RANK LOAD,TURN LEFT INTO HOSPITAL STREET,TURN LEFT INTO KGOTSO STREET,PROCEED STRAIGHT INTO MASAKHANE STREET DROP OFF AND LOAD,PROCEED STRAIGHT AND JOIN BLACK REEF ROAD DROP OFF AND LOAD,TURN LEFT INTO NEDERVEEN ROAD DROP OFF AND LOAD,PROCEED STRAIGHT INTO VAN DYK ROAD,DROP OFF AND LOAD,TURN LEFT INTO HEIDELBURG ROAD,TURN RIGHT INTO KINGFISHER ROAD,TURN RIGHT INTO SUNWARD PARK PICK N' PAY DROP OFF AND LOAD AND RETRUN BACK SAME ROUTE TO NATALSPRUIT HOSPITAL TAXI RANK.
- 7.1.1.5 Natalspruit hospital (Kgotso Street) (Origin), Piet Retief (Piet Retief) (Destination) -GPEMM(KAPTA)1324A1(1000AH8201I410139170)FROM NATALSPRUIT TAXI RANK INTO KGOTSO STREET JOIN BLACK REEF ROAD, TURN RIGHT INTO DEKEMA ROAD, TURN LEFT INTO OSBORN ROAD, TURN RIGHT INTO SOUTH RAND FREEWAY N17 EAST PROCEED STRAIGHT TO LEANDRA, KINROSS, TRICHARD, BETHAL, ERMELO, TURN RIGHT INTO R65 TO AMSTERDAM DROP AND LOAD, TURN RIGHT INTO R33 TURN LEFT INTO N2 TO PIET RETIEF DROP AND LOAD, AND RETURN SAME ROUTE TO KATHLEHONG HOSPITAL TAXI RANK.
- 7.1.1.5 NATALSPRUIT HOSPITAL TAXI RANK IN KATLEHONG (Origin), ROETS (Vosloorus) (Destination) -GPEMM(KAPTA)1328A3(1001L51350X100139172)FROM NATALSPRUIT HOSPITAL TAXI RANK LOAD, TURN LEFT INTO HOSPITAL STREET, TURN RIGHT INTO SONTONGA STREET, TURN LEFT INTO VLAKPLAAS ROAD DROP OFF AND LOAD, PROCEED STRAIGHT INTO BARRY MARAIS DRIVE DROP OFF AND LOAD, TURN LEFT INTO MOKGAKWE STREET, TURN RIGHT INTO M.C BOTHA DRIVE, TURN LEFT INTO ROETS DRIVE DROP OFF AND LOAD, TURN LEFT TINTO NGUZA STREET TEMPORARY ALLOCATED TAXI RANK DROP OFF AND LOAD AND RETURN BACK SAME ROUTE TO KATHLEHONG HOSPITAL TAXI RANK.
- 7.1.1.5 MPHIKE STREET TEMPORARY TAXI RANK (KATLEHONG) (Origin), GERMISTON STATION MAIN TAXI RANK (Destination) - GPEMM(KAPTA)1301.A4(1352C11001N300139601)FROM MPHIKE TEMPORARY ALLOCATED TAXI RANK LOAD,TURN LEFT INTO SONTONGA STREET LOAD,TURN RIGHT INTO MASAKHANE STREET,DROP OFF AND LOAD,PROCEED STRAIGHT INTO BLACK REEF ROAD,PROCEED STRAIGHT INTO WITS RIFLES DRIVE DROP OFF AND LOAD,PROCEED STRAIGHT INTO RUSSEL ROAD DROP OFF AND LOAD,PROCEED STRAIGHT INTO LAKE ROAD DROP OFF AND LOAD DROP OFF AND LOAD,PROCEED STRAIGHT INTO JOUBERT STREET DROP OFF AND LOAD,TURN LEFT INTO MEYER STREET DROP OFF AND LOAD,TURN RIGHT INTO PARK STREET DROP OFF AND LOAD,TURN RIGHT INTO RAILWAY STREET DROP OFF AND LOAD,TURN LEFT INTO PLANTATION ROAD DROP OFF INTO GERMISTON STATION TAXI RANK DROP OFF AND LOAD.

RETURN ROUTE: FROM THE TAXI RANK TURN RIGHT INTO PLANTATION ROAD, TURN RIGHT INTO RAND ROAD, TURN LEFT INTO PARK ROAD, TURN LEFT INTO VICTORIA STREET, TURN RIGHT INTO GEORGE STREET, TURN LEFT INTO JOUBERT STREET AND RETURN BACK SAME ROUTE TO NATALSPRUIT HOSPITAL TAXI RANK.

ALTERNATIVE RETURN ROUTE: FROM THE TAXI RANK TURN RIGHT INTO PLANTATION ROAD, TURN LEFT INTO RAILWAY STREET, TURN RIGHT INTO OOSTHUIZEN STREET OR LINTON JONES STREET, PROCEED STRAIGHT AND JOIN POWER STREET, TURN LEFT INTO JOUBERT STREET AND RETURN BACK SAME ROUTE TO NATALSPRUIT HOSPITAL TAXI RANK.

7.1.1.5 SONTONGA TEMPORARY TAXI RANK (KATLEHONG) CNR. M7 & SONTONGA STR. (Origin), JOHANNESBURG METRO MALL TAXI RANK (Destination) - GPEMM(KAPTA)1313(1002331001RW10147703)FROM SONTONGA MALL TAXI RANK LOAD, TURN RIGHT INTO SONTONGA ROAD, TURN RIGHT INTO VENUS STREET, PROCEED STRAIGHT AND TURN LEFT INTO MERCURY STREET, PROCEED STRAIGHT INTO BRICKFIELD ROAD, PROCEED STRAIGHT INTO LEONDALE ROAD, TURN LEFT INTO N3 NORTH, TURN LEFT INTO M2 WEST, TURN LEFT INTO JOE SLOVO DRIVE, TURN LEFT INTO MOSELEY STREET DROP OFF, TURN RIGHT INTO END STREET DROP OFF, TURN LEFT INTO JEPPE STREET DROP OFF, PROCEED STRAIGHT INTO SAUER STREET DROP OFF, TURN LEFT INTO PIM STREET, INTO BREE TAXI RANK DROP OFF AND LOAD.

RETURN ROUTE:FROM BREE TAXI RANK,PROCEED STRAIGHT INTO PIM STREET,TURN LEFT INTO WEST STREET,TURN LEFT INTO BREE STREET,PROCEED STRAIGHT AND TURN LEFT INTO END ,TURN RIGHT INTO ROCKEY STREET,TURN RIGHT INTO SIVE WRIGHT STREET,PROCEED STRAIGHT INTO M2 EAST ANDN RETURN BACK SAME ROUTE TO SONTONGA MALL TAXI RANK.

7.1.1.5 NATALSPRUIT HOSPITAL TAXI RANK IN KATLEHONG (Origin), EAST-WEST CBD LOOP BRT STATION (NEWTOWN CIRCLE) (Destination) - GPEMM(KAPTA)3115(1001L510024310147704)FROM NATALSPRUIT HOSPITAL TAXI RANK LOAD, TURN LEFT INTO HOSPITAL STREET,TURN LEFT INTO KGOTSO STREET,PROCEED STRAIGHT INTO MASAKHANE STREET,PROCEED STRAIGHT INTO BLACK REEF ROAD,TURN LEFT INTO OLD HEIDELBURG ROAD,TURN RIGHT INTO N3 NORTH,PROCEED STRAIGHT AND OFF RAMP INTO VAN BUREN STREET,PROCEED STRAIGHT INTO VAN DE LINDEN ROAD,TURN LEFT INTO SMITH ROAD DROP OFF AND LOAD,TURN RIGHT INTO ANGUS STREET OR TURN LEFT INTO BRADFORD STREET,PROCEED STRAIGHT INTO EAST GATE MALL SHOPPING TAXI RANK DROP OFF AND LOAD,

RETURN ROUTE:FROM TAXI RANK TURN LEFT INTO BRADFORD STREET,PROCEED STRAIGHT INTO R24,PROCEED STRAIGHT INTO N12,ON RAMP INTO N3 SOUTH, OFF RAMP INTO OLD HEIDELBURG ROAD,TURN RIGHT INTO BLACK REEF ROAD,PROCEED STRAIGHT AND JOIN MASAKHANE STREET,PROCEED STRAIGHT INTO KGOTSO STREET,INTO NATALSPRUIT HOSPITAL TAXI RANK.

- 7.1.1.5 NATALSPRUIT HOSPITAL TAXI RANK IN KATLEHONG (Origin), Natalspruit Station (Natalspruit Station) (Destination) -GPEMM(KAPTA)1328A8(1001L51000AL00147788)KATLEHONG/ NATALSPRUIT HOSPITAL TAXI RANK (LOCAL OPERATIONS) FROM NATALSPRUIT TAXI RANK LOAD, TURN LEFT INTO HOSPITAL STREET, TURN LEFT INTO KGOTSO STREET DROP AND LOAD THROUGH THE FOLLOWING SECTIONS; SKHOSANA, MAPHANGA, CREDI,AND NHLAPHO, TURN LEFT INTO TSHABALALA STREET THROUGH MANDELA SECTION TO A TEMPORALY ALLOCATED TAXI RANK AT NATALSPRUIT STATION
- 7.1.1.5 KATLEHONG KAPTA TAXI RANK (Origin), KEMPTON PARK MAIN TAXI RANK (Destination) GPEMM(KAPTA)1326 (10010F1001N700147790)KATLEHONG HOSPITAL TAXI RANK KEMPTON PARK TAXI RANK FROM NATALSPRUIT TAXI RANK LOAD, TO KGOTSO STREET JOIN BLACKREEF ROAD, TURN LEFT INTO HEIDELBERG ROAD AND RIGHT INTO N3 FREE WAY NORTH. TURN RIGHT INTO N12,TAKE R24 FREE WAY, TURN LEFT INTO BARBARA, TURN RIGHT INTO BARBAZON ROAD JOIN ANDRE GREYVENSTEIN ROAD THROUGH SPARTAN DROP, TURN LEFT INTO PRETORIA ROAD AND TURN LEFT INTO KEMPTON PARK TAXI RANK DROP AND LOAD AND RETURN SAME ROUTE.
- 7.1.1.5 KATLEHONG HOSPITAL TAXI RANK (Origin), Nqutu Taxi Rank (Destination) -GPEMM(KAPTA)1325A.(1002462001A010266758)FROM KATLEHONG HOSPITAL TAXI RANK LOAD, INTO KGOTSO STREET JOIN BLACK REEF ROAD, TURN LEFT INTO HEIDELBERG ROAD PICK UP POINTS AT MORENA BRIDGE RETURN WITH SAME ROAD (HEIDELBERG ROAD) ONTO N3 SOUTH FREEWAY ROAD, TURN LEFT INTO R23 BALFOUR ROAD, GREYLINGSTAD, STANDERTON, VOLKSRUST, TURN RIGHT INTO N11, TURN LEFT R34 TO NEWCASTLE TOWN DROP OFF AT NEWCASTLE TAXI RANK, U TURN AND CONTINUE VIA R34 AND JOIN UTRECHT ROAD PROCEED TO BLOOD RIVER, THROUGH NTABEBOMVU DROP AT KWA-GRACE PROCEED TO NQUTU TAXI RANK DROP OFF AND LOAD RETURN SAME ROUTE.
- 7.1.1.5 Sunriseview (Germiston) (Origin), JOHANNESBURG METRO MALL TAXI RANK (Destination) -GPEMM(KAPTA)1313A2(1205CM1001RX10137471)FROM MOLELEKI EXTENSION 2 TEMPORARY ALLOCATED TAXI RANK(KATLEHONG SOUTH)LOAD, TURN LEFT INTO KGOTSO STREET,TURN LEFT INTO MERCURY STREET,DROP OFF AND LOAD AT CORNER VERNUS STREET, PROCEED STRAIGHT AND JOIN BRICKFIELD STREET,PROCEED STRAIGHT INTO LEONDALE ROAD,PROCEED STRAIGHT INTO M2 EAST,OFF RAMP INTO RISSIK STREET DROP OFF,TURN LEFT INTO JEPPE STREET,PROCEED STRAIGHT INTO SAUER STREET DROP OFF,TURN LEFT INTO PIM STREET,INTO BREE TAXI RANK DROP OFF AND LOAD.

RETURN ROUTE:FROM BREE TAXI RANK,PROCEED STRAIGHT INTO PIM STREET,TURN LEFT INTO WEST STREET,TURN LEFT INTO BREE STREET,PROCEED STRAIGHT AND TURN LEFT INTO END ,TURN RIGHT INTO ROCKEY STREET,TURN RIGHT INTO SIVE WRIGHT STREET,PROCEED STRAIGHT INTO M2 EAST AND RETURN BACK SAME ROUTE TO SONTONGA MALL TAXI RANK. (Once operated)

7.1.1.6 JOUBERT (Germiston) (Origin), Eastrand Station (Commissioner Street) (Destination) -GPEMM(Kapta)1308(134ZOK1000BU00137305)FROM GERMISTON JOUBERT STREET TEMPORARY ALLOCATED TAXI RANK LOAD, TURN RIGHT INTO PARK ROAD, TURN LEFT INTO VICTORIA STREET AND PROCEED TO ELSBURG ROAD, TURN LEFT INTO VOORTREKKER ROAD, TURN LEFT INTO BRUG STREET PROCEED TO

BOKSBURG ROAD, ENTER RAMAPHOSA STREET DROP OFF, TURN LEFT INTO ST. ANTHONY'S STREET, TURN LEFT INTO LEON FERREIRA TO EAST RAND STATION DROP OFF AND LOAD AND RETURN BACK SAME ROUTE TO GERMISTON JOUBERT STREET TEMPORARY ALLOCATED TAXI RANK.

- 7.1.1.6 Katlehong & Tokoza (Germiston) (Origin), KATLEHONG KAPTA TAXI RANK (Destination) -GPEMM(KAPTA)1333(1205B01001OF00137453)FROM MAGAGULA HEIGHTS TAXI RANK INTO S. RINGANE STREET, TURN LEFT INTO M7(K146), TURN RIGHT INTO PALMRIDGE AVENUE THROUGH KWANELE TOWNSHIP, TURN LEFT INTO VENUS STREET, TURN RIGHT INTO KGOTSO STREET DROP/LOAD, TURN LEFT INTO NATALSPRUIT TAXI RANK DROP OFF AND LOAD AND RETURN BACK SAME ROUTE.
- 7.1.1.6 Katlehong & Tokoza (Germiston) (Origin), ALBERTON DU PLESSIS TAXI RANK (Destination) -GPEMM(KAPTA)1306(1205B01001OQ00137288)FROM CORNER VERNUS AND MERCURY STREET TEMPORARY ALLOCATED TAXI RANK(KATLEHONG SOUTH) LOAD,TURN LEFT INTO MERCURY STREET,PROCEED STRAIGHT INTO BRICKFIELD STREET DROP OFF AND LOAD,PROCEED STRAIGHT INTO LEONDALE ROAD,TURN LEFT INTO N3 NORTH,OFF RAMP INTO GRAY AVENUE,TURN LEFT INTO KRITZINGER ROAD,TURN LEFT INTO PIETER UYS STREET,TURN RIGHT INTO DU PLESSIS STREET,INTO ALBERTON DU PLESSIS TAXI RANK DROP OFF AND LOAD AND RETURN BACK SAME ROUTE TO CORNER VERNUS AND MERCURY STREET TEMPORARY ALLOCATED TAXI RANK(KATLEHONG SOUTH)

1) AOGPGP0125446 2) K NGULUBE 7409115713089 1	<ol> <li>1363 ROETS DRIVE, ROCKVILLE EXT 2, VOSLOORUS, 1475 Ezibeleni Sterkspruit Long Distance Taxi Association</li> </ol>
4) not available New OL	5) 1 x 22 (Seating)
6)	Gazette Number: EKU - New App 31 (10 Sep 2018)

7.1.) Proposed List of Routes

7.1.1.) Minibus taxi-type service

7.1.1.1. GERMISTON MAIN TAXI RANK (Origin), Sterkspruit (Durban Metro) (Destination) -

GPEKU(ESLDTA)001(1001MM22065O10224617)FROM GERMISTON TAXI RANK PROCEED STRAIGHT TO PLANTATION STREET TURN RIGHT INTO PARK ROAD AND LEFT INTO JACK STREET,PROCEED STRAIGHT TO M2 WEST, TURN LEFT TO VEREENIGING R59 OFF RAMP INTO VOORTREKKER STREET IN VEREERNIGING TURN LEFT ROADS AVENUE JOIN UNION ROAD PROCEED AND PICK UP AT VEREERNIGING STATION PROCEED STRAIGHT AND TURN LEFT JAN SMUTS AVENUE UP TO SASOLBURG CROSS ROAD THEN TURN LEFT INTO R26 TO HEILBRON PROCEED PETRUSTEYN TURN RIGHT INTO R707 TO LINDELY PASS LINDELY, ARLINGTON PROCEED STRAIGHT TO T- JUNCTION AND TURN RIGHT INTO R26 PROCEED STRAIGHT INTO SENEKAL TURN LEFT INTO R708 TO MAQUARD PASS CLOCOLAN PASS LADYBRAND, PICK UP AND DROP OFF AT HOBHOUSE, WEPENER, VAN STADENRUS, ZASTRON, TELLE BRIDGE AND PROCEED TO STERKSPRUIT TAXI RANK AND RETURN THE SAME ROUTE TO GERMISTON TAXI RANK.

1) AOGPGP0125446 2) K NGULUBE 7409115713089 2	<ol> <li>1363 ROETS DRIVE, ROCKVILLE EXT 2, VOSLOORUS, 1475 Ezibeleni Sterkspruit Long Distance Taxi Association</li> </ol>	
<ol> <li>4) not available New OL</li> <li>6)</li> </ol>	5) 1 x 22 (Seating) Gazette Number: EKU - New App 31 (10 Sep 2018)	

7.1.) Proposed List of Routes

7.1.1.) Minibus taxi-type service

7.1.1.1. GERMISTON MAIN TAXI RANK (Origin), Sterkspruit (Durban Metro) (Destination) -

GPEKU(ESLDTA)001(1001MM22065010224617)FROM GERMISTON TAXI RANK PROCEED STRAIGHT TO PLANTATION STREET TURN RIGHT INTO PARK ROAD AND LEFT INTO JACK STREET, PROCEED STRAIGHT TO M2 WEST, TURN LEFT TO VEREENIGING R59 OFF RAMP INTO VOORTREKKER STREET IN VEREERNIGING TURN LEFT ROADS AVENUE JOIN UNION ROAD PROCEED AND PICK UP AT VEREERNIGING STATION PROCEED STRAIGHT AND TURN LEFT JAN SMUTS AVENUE UP TO SASOLBURG CROSS ROAD THEN TURN LEFT INTO R26 TO HEILBRON PROCEED PETRUSTEYN TURN RIGHT INTO R707 TO LINDELY PASS LINDELY, ARLINGTON PROCEED STRAIGHT TO T- JUNCTION AND TURN RIGHT INTO R26 PROCEED STRAIGHT INTO SENEKAL TURN LEFT INTO R708 TO MAQUARD PASS CLOCOLAN PASS LADYBRAND, PICK UP AND DROP OFF AT HOBHOUSE, WEPENER, VAN STADENRUS, ZASTRON, TELLE BRIDGE AND PROCEED TO STERKSPRUIT TAXI RANK AND RETURN THE SAME ROUTE TO GERMISTON TAXI RANK.

1) AOGPGP0125446 2) K NGULUBE 7409115713089

3) 1363 ROETS DRIVE, ROCKVILLE EXT 2,

3		VOSLOORUS, 1475 Ezibeleni Sterkspruit Long Distance Taxi Association	
<ol> <li>4) not available</li> <li>6)</li> </ol>	New OL	5) 1 x 22 (Seating Gazette Number:	) EKU - New App 31 (10 Sep 2018)

7.1.) Proposed List of Routes

7.1.1.) Minibus taxi-type service

- 7.1.1.1. GERMISTON MAIN TAXI RANK (Origin), Sterkspruit (Durban Metro) (Destination) -
- GPEKU(ESLDTA)001(1001MM22065010224617)FROM GERMISTON TAXI RANK PROCEED STRAIGHT TO PLANTATION STREET TURN RIGHT INTO PARK ROAD AND LEFT INTO JACK STREET, PROCEED STRAIGHT TO M2 WEST, TURN LEFT TO VEREENIGING R59 OFF RAMP INTO VOORTREKKER STREET IN VEREERNIGING TURN LEFT ROADS AVENUE JOIN UNION ROAD PROCEED AND PICK UP AT VEREERNIGING STATION PROCEED STRAIGHT AND TURN LEFT JAN SMUTS AVENUE UP TO SASOLBURG CROSS ROAD THEN TURN LEFT INTO R26 TO HEILBRON PROCEED PETRUSTEYN TURN RIGHT INTO R707 TO LINDELY PASS LINDELY, ARLINGTON PROCEED STRAIGHT TO T- JUNCTION AND TURN RIGHT INTO R26 PROCEED STRAIGHT INTO SENEKAL TURN LEFT INTO R708 TO MAQUARD PASS CLOCOLAN PASS LADYBRAND, PICK UP AND DROP OFF AT HOBHOUSE, WEPENER, VAN STADENRUS, ZASTRON, TELLE BRIDGE AND PROCEED TO STERKSPRUIT TAXI RANK AND RETURN THE SAME ROUTE TO GERMISTON TAXI RANK.

1) AOGPGP0125446 2) K NGULUBE 7409115713089 4	<ol> <li>1363 ROETS DRIVE, ROCKVILLE EXT 2, VOSLOORUS, 1475 Ezibeleni Sterkspruit Long Distance Taxi Association</li> </ol>
<ul><li>4) not available New OL</li><li>6)</li></ul>	5) 1 x 22 (Seating) Gazette Number: EKU - New App 31 (10 Sep 2018)

7.1.) Proposed List of Routes7.1.1.) Minibus taxi-type service

7.1.1.1. GERMISTON MAIN TAXI RANK (Origin), Sterkspruit (Durban Metro) (Destination) -GPEKU(ESLDTA)001(1001MM22065O10224617)FROM GERMISTON TAXI RANK PROCEED STRAIGHT TO PLANTATION STREET TURN RIGHT INTO PARK ROAD AND LEFT INTO JACK STREET,PROCEED STRAIGHT TO M2 WEST, TURN LEFT TO VEREENIGING R59 OFF RAMP INTO VOORTREKKER STREET IN VEREERNIGING TURN LEFT ROADS AVENUE JOIN UNION ROAD PROCEED AND PICK UP AT VEREERNIGING STATION PROCEED STRAIGHT AND TURN LEFT JAN SMUTS AVENUE UP TO SASOLBURG CROSS ROAD THEN TURN LEFT INTO R26 TO HEILBRON PROCEED PETRUSTEYN TURN RIGHT INTO R707 TO LINDELY PASS LINDELY, ARLINGTON PROCEED STRAIGHT TO T- JUNCTION AND TURN RIGHT INTO R26 PROCEED STRAIGHT INTO SENEKAL TURN LEFT INTO R708 TO MAQUARD PASS CLOCOLAN PASS LADYBRAND, PICK UP AND DROP OFF AT HOBHOUSE, WEPENER, VAN STADENRUS, ZASTRON, TELLE BRIDGE AND PROCEED TO STERKSPRUIT TAXI RANK AND RETURN THE SAME ROUTE TO GERMISTON TAXI RANK.

1) AOGPGP0125446 2) FC MTHOMBENI 6801075566088		<ol> <li>3605 SOLPLAATJIE STREET, ZAMANI SECTION,</li></ol>	
8		DUDUZA, 1496 Nigel Taxi Association	
<ul><li>4) not available</li><li>New (</li></ul>	OL	5) 1 x 15 (Seating) Gazette Number:	

7.1.) Proposed List of Routes

7.1.1.) Minibus taxi-type service

7.1.1.1. NIGEL MAIN TAXI RANK (Origin) - GPEMM(NTA)1706(10010911004810058408)FROM NIGEL MAIN TAXI RANK LOAD, TURN LEFT INTO NORTHERN ROAD, TURN LEFT INTO EUFEES STREET TURN RIGHT INTO R550 BALFOUR ROAD, TURN LEFT INTO DEVON ROAD TURN LEFT INTO KAFFERSPRUIT ROAD, PROCEED STRAIGHT INTO DEVON TAXI RANK DROP OFF AND LOAD,

RETURN BACK THE SAME ROUTE TO NIGEL MAIN TAXI RANK.

7.1.1.2. DUDUZA BLUEGUM VIEW TEMPORARY ALLOCATED TAXI RANK (Origin), KATLEHONG KAPTA TAXI RANK (Destination) - GPEMMNTA1707(1001081205B000051911)FROM DUDUZA BLUEGUM VIEW TEMPORARY ALLOCATED TAXI RANK LOAD, TURN LEFT SONNERSTRAAL STREET, TURN RIGHT INTO R550 ALBERTON ROAD PROCEED TURN RIGHT INTO DIANA ROAD, PROCEED TURN RIGHT INTO R103 PROCEED AND TURN LEFT INTO BARRY MARAIS ROAD, TURN RIGHT INTO GOLD SPOT TEMPORARY ALLOCATED TAXI RANK DROP OFF AND LOAD, TURN RIGHT INTO BARRY MARIAS ROAD, TURN RIGHT INTO MOKGAKO STREET PROCEED AND JOIN SEFOLO STREET, TURN LEFT INTO BIERMAN ROAD, PROCEED AND JOIN THUSONG STREET PROCEED AND TURN LEFT INTO BIERMAN ROAD, PROCEED AND JOIN THUSONG STREET PROCEED AND JOIN KHOTSO STREET PROCEED AND TURN LEFT INTO HOSPITAL ROAD AND TURN RIGHT INTO KATLEHONG KAPTA TAXI RANK DROP OFF AND LOAD. RETURN BACK THE SAME ROUTE TO DUDUZA BLUEGUM VIEW

TEMPORARY ALLOCATED TAXI RANK.

- 7.1.1.3. DUDUZA BLUEGUM VIEW TEMPORARY ALLOCATED TAXI RANK (Origin), VOSTERSKROON INDUSTRIAL AREA (Destination) - GPEMMNTA1703A(10010810010B00051904)FROM DUDUZA BLUEGUM VIEW TEMPORARY ALLOCATED TAXI RANK LOAD, TURN RIGHT INTO MANDELA ROAD DROP OFF AND LOAD, PROCEED AND TURN RIGHT INTO LETSAPA STREET DROP OFF AND LOAD, TURN RIGHT INTO DUDUZA ROAD DROP OFF AND LOAD PROCEED AND JOIN WEGENER ROAD DROP OFF AND LOAD PROCEED AND JOIN VERSTERSKROON INDUSTRIAL SITE AREA DROP OFF AND LOAD TURN RIGHT INTO NIGEL MARIEVALE ROAD DROP OFF AND LOAD, RETURN BACK THE SAME ROUTE TO DUDUZA BLUEGUM VIEW TEMPORARY ALLOCATED TAXI RANK.
- 7.1.1.4. DUDUZA NALA TAXI RANK (Origin), VOSTERKROON INDUSTRIAL SITE MARIE (Destination) -GPEMMNTA1703(10010610010A00051903)FROM DUDUZA NALA TAXI RANK LOAD, TURN LEFT INTO NALA STREET PROCEED STRAIGHT AND TURN RIGHT INTO DUDUZA ROAD PROCEED AND JOIN WEGENER ROAD PROCEED AND JOIN VERSTERSKROON INDUSTRIAL SITE AREA DROP OFF AND LOAD TURN RIGHT INTO NIGEL MARIEVALE ROAD DROP OFF AND LOAD, RETURN BACK THE SAME ROUTE TO DUDUZA NALA TAXI RANK.
- 7.1.1.5. DUDUZA BLUEGUM VIEW TEMPORARY ALLOCATED TAXI RANK (Origin), NIGEL MAIN TAXI RANK (Destination) -GPEMMNTA1702A2(10010810010900051902)FROM DUDUZA BLUEGUM VIEW TEMPORARY ALLOCATED TAXI RANK LOAD, TURN RIGHT INTO MANDELA ROAD, AT THE FOURWAYS STOP TURN RIGHT INTO LEKOPE STREET PROCEED AND JOIN R550 PROCEED STRAIGHT TURN RIGHT INTO SPRINGS ROAD DROP OFF PROCEED STRAIGHT INTO NIGEL TOWN ALONG THE ROUTE DROP OFF PROCEED AND TURN RIGHT INTO NORTHERN ROAD TURN LEFT INTO NIGEL MAIN TAXI RANK DROP OFF AND LOAD RETURN BACK THE SAME ROUTE DUDUZA BLUEGUM VIEW TEMPORARY ALLOCATED TAXI RANK.
- 7.1.1.6. NIGEL MAIN TAXI RANK (Origin), Standerton (Destination) GPEMMNTA1705(1001098100JS10051929)FROM NIGEL MAIN TAXI RANK LOAD, TURN LEFT INTO NORTHERN ROAD, TURN LEFT INTO EEUFES STREET TURN RIGHT INTO R550 BALFOUR ROAD PROCEED AND JOIN R51, PROCEED STRAIGHT AND TURN LEFT INTO R23, PASS GREYLINGSTAD DROP OFF AND LOAD, PROCEED STRAIGHT TO STANDERTON MAIN TAXI RANK DROP OFF AND LOAD, RETURN BACK THE SAME ROUTE TO NIGEL MAIN TAXI RANK.
- 7.1.1.7. ALRA PARK TAXI RANK (Origin), PRETORIUSTAD INDUSTRIAL AREA (NIGEL STATION) (Destination) -GPEMMNTA1717(10000W10010E00051928)FROM ALRA PARK TAXI RANK LOAD, TURN LEFT INTO GAZEELLE DRIVE, TURN RIGHT INTO ZEBRA AVENUE, TURN LEFT INTO BALFOUR ROAD R51, TURN LEFT INTO EEUFES ROAD DROP OFF, TURN RIGHT INTO NORTHERN ROAD DROP OFF, TURN LEFT INTO SPRINGS ROAD DROP OFF, PROCEED AND TURN LEFT INTO NIGEL SPRINGS ROAD DROP OFF, TURN RIGHT INTO STATION ROAD DROP OFF, PROCEED STRAIGHT INTO PRETORIUSSTAD INDUSTRIAL AREA TURN LEFT INTO BICKLEY ROAD PROCEED AND JOIN KARIBA ROAD DROP OFF, TURN RIGHT INTO JOHNSON DROP OFF AND LOAD, PROCEED AND JOIN STATION ROAD DROP OFF AND LOAD, RETURN BACK THE SAME ROUTE TO ALRA PARK TAXI RANK.
- 7.1.1.8. ALRA PARK TAXI RANK (Origin), NIGEL MAIN TAXI RANK (Destination) -GPEMMNTA1716(1000OW10010900051927)FROM ALRA PARK TAXI RANK LOAD, TURN LEFT INTO GAZEELLE DRIVE, TURN RIGHT INTO ZEBRA AVENUE, TURN LEFT INTO BALFOUR ROAD R51, TURN LEFT INTO EEUFES ROAD DROP OFF, TURN RIGHT INTO HENDRICK VERWOED DROP OFF, TURN RIGHT INTO 2ND AVENUE DROP OFF, PROCEED STRAIGHT INTO NIGEL MAIN TAXI RANK DROP OFF AND LOAD, RETURN BACK THE SAME ROUTE ALRA PARK TAXI RANK.
- 7.1.1.9. ALRA PARK TAXI RANK (Origin), VOSTERSKROON INDUSTRIAL AREA (Destination) -GPEMMNTA1715(1000OW1205R000051926)FROM ALRA PARK MAIN TAXI RANK LOAD, TURN LEFT INTO GAZEELLE DRIVE, TURN RIGHT INTO ZEBRA AVENUE, TURN LEFT INTO BALFOUR ROAD R51, PROCEED AND TURN RIGHT INTO NIGEL VORSTERKROON INDUSTRIAL AREA MARIEVALE ROAD DROP OFF AND LOAD, RETURN BACK THE SAME ROUTE TO ALRA PARK TAXI RANK.
- 7.1.1.1 NIGEL MAIN TAXI RANK (Origin), HEIDELBERG MAIN TAXI RANK (Destination) -GPEMMNTA1713(10010910000310051925)FROM NIGEL MAIN TAXI RANK LOAD, TURN RIGHT INTO NORTHERN ROAD TURN LEFT INTO SPRINGS NIGEL ROAD R42, TURN LEFT INTO HEIDELBERG ROAD, TURN RIGHT INTO DAVIDS STREET, TURN LEFT INTO NIGEL – SPRINGS ROAD PROCEED AND TURN LEFT INTO ACKERMAN ROAD TURN LEFT INTO PROCEED STRAIGHT INTO HEIDELBERG MAIN TAXI RANK DROP OFF AND LOAD. RETURN BACK THE SAME ROUTE TO NIGEL MAIN TAXI RANK.
- 7.1.1.1 DUDUZA BLUEGUM VIEW TEMPORARY ALLOCATED TAXI RANK (Origin), PRETORIUSTAD INDUSTRIAL SITE 208

(Destination) - GPEMMNTA1712A1(10010810010D00051924)FROM DUDUZA BLUEGUM VIEW TEMPORARY ALLOCATED TAXI RANK LOAD, TURN RIGHT INTO MANDELA ROAD DROP OFF AND LOAD, TURN RIGHT INTO LEKOPE STREET DROP OFF AND LOAD, TURN LEFT INTO ALBERTON ROAD TURN RIGHT INTO NIGEL ROAD DROP OFF AND LOAD, PROCEED STRAIGHT AND TURN RIGHT INTO VISAGIE ROAD PROCEED STRAIGHT INTO BICKLEY ROAD DROP OFF AND LOAD, PROCEED AND JOIN KARIBA ROAD DROP OFF AND LOAD, TURN RIGHT INTO JOHNSON ROAD DROP OFF AND LOAD, RETURN BACK INTO VESAGIE ROAD RETURN BACK THE SAME ROUTE TO DUDUZA BLUEGUM VIEW TEMPORARY ALLOCATED TAXI RANK.

- 7.1.1.1 DUDUZA BLUEGUM VIEW TEMPORARY ALLOCATED TAXI RANK (Origin), PRETORIUSTAD INDUSTRIAL SITE (Destination) - GPEMMNTA1712(10010810010D00051923)FROM DUDUZA BLUEGUM VIEW TEMPORARY ALLOCATED TAXI RANK LOAD, TURN RIGHT INTO MANDELA ROAD DROP OFF AND LOAD, TURN RIGHT INTO LETSAPA STREET DROP OFF AND LOAD, TURN RIGHT INTO DUDUZA ROAD, PROCEED AND TURN RIGHT INTO NIGEL ROAD DROP OFF AND LOAD, PROCEED STRAIGHT AND TURN RIGHT INTO VISAGIE ROAD PROCEED STRAIGHT INTO BICKLEY ROAD DROP OFF AND LOAD, PROCEED AND JOIN KARIBA ROAD DROP OFF AND LOAD, TURN RIGHT INTO JOHNSON ROAD DROP OFF AND LOAD, RETURN BACK INTO VESAGIE ROAD RETURN BACK THE SAME ROUTE TO DUDUZA BLUEGUM VIEW TEMPORARY ALLOCATED TAXI RANK.
- 7.1.1.1 DUDUZA NALA TAXI RANK (Origin), PRETORIUSTAD INDUSTRIAL SITE (Destination) -GPEMMNTA1711(10010610010D00051922)FROM DUDUZA NALA TAXI RANK LOAD, TURN RIGHT INTO DUDUZA ROAD, PROCEED AND TURN RIGHT INTO NIGEL ROAD DROP OFF AND LOAD, PROCEED STRAIGHT AND TURN RIGHT INTO VISAGIE ROAD PROCEED STRAIGHT INTO BICKLEY ROAD DROP OFF AND LOAD, PROCEED AND JOIN KARIBA ROAD DROP OFF AND LOAD, TURN RIGHT INTO JOHNSON ROAD DROP OFF AND LOAD, RETURN BACK INTO VESAGIE ROAD RETURN BACK THE SAME ROUTE TO DUDUZA NALA TAXI RANK.
- 7.1.1.1 DUDUZA BLUEGUM VIEW TEMPORARY ALLOCATED TAXI RANK (Origin), SHARON PARK TAXI RANK (Destination) - GPEMMNTA1710(10010810010C00051921)FROM DUDUZA BLUEGUM VIEW TEMPORARY ALLOCATED TAXI RANK LOAD, TURN LEFT INTO NALA STREET, TURN RIGHT INTO NDUDULA STREET, PROCEED AND TURN RIGHT INTO SONNERSTRAAL STREET DROP OFF AND LOAD, TURN RIGHT VLAKFONTEIN DROP OFF AND LOAD, TURN LEFT INTO NIGEL ROAD DROP OFF AND LOAD, PROCEED STRAIGHT INTO DUNNOTTAR TAXI RANK DROP OFF AND LOAD, RETURN INTO NIGEL ROAD STRAIGHT INTO SHARON TAXI RANK DROP OFF AND LOAD AND RETURN BACK THE SAME ROUTE TO DUDUZA BLUEGUM VIEW TEMPORARY ALLOCATED TAXI RANK.
- 7.1.1.1 DUDUZA NALA TAXI RANK (Origin), SHARON PARK TAXI RANK (Destination) -GPEMMNTA1709(10010610010C00051920)FROM DUDUZA NALA TAXI RANK LOAD, TURN LEFT INTO NALA STREET, TURN RIGHT INTO NDUDULA STREET, PROCEED AND TURN RIGHT INTO SONNERSTRAAL STREET DROP OFF AND LOAD, TURN RIGHT VLAKFONTEIN DROP OFF AND LOAD, TURN LEFT INTO NIGEL ROAD DROP OFF AND LOAD, PROCEED STRAIGHT INTO DUNNOTTAR TAXI RANK DROP OFF AND LOAD, RETURN INTO NIGEL ROAD STRAIGHT INTO SHARON TAXI RANK DROP OFF AND LOAD RETURN BACK THE SAME ROUTE TO DUDUZA NALA TAXI RANK.
- 7.1.1.1 NIGEL MAIN TAXI RANK (Origin), SPRINGS MAIN TAXI RANK (Destination) -GPEMMNTA1708A1(1001091001K900051919)FROM NIGEL MAIN TAXI RANK LOAD, TURN RIGHT INTO NORTHERN ROAD, TURN LEFT INTO SPRINGS ROAD, TURN RIGHT INTO NIGEL-SPRINGS ROAD R51, PROCEED AND TURN LEFT INTO AERODROME ROAD, TURN RIGHT INTO NIGEL ROAD SOUTH DUNNOTTAR DROP OFF, PROCEED STRAIGHT ON NIGEL ROAD SOUTH ALONG THE ROUTE DROP OFF AND LOAD, PROCEED STRAIGHT AND JOIN 2ND STREET, PROCEED AND TURN LEFT INTO 2ND AVENUE PROCEED STRAIGHT INTO SPRINGS MAIN TAXI RANK DROP OFF AND LOAD, RETURN BACK THE SAME ROUTE TO NIGEL MAIN TAXI RANK.
- 7.1.1.1 NIGEL MAIN TAXI RANK (Origin), SPRINGS MAIN TAXI RANK (Destination) -GPEMMNTA1708(1001091001K900051918)FROM NIGEL MAIN TAXI RANK LOAD, TURN RIGHT INTO NORTHERN ROAD, TURN LEFT INTO SPRINGS ROAD, TURN RIGHT INTO NIGEL-SPRINGS ROAD R51 PROCEED STRAIGHT INTO NUFFIELD DROP OFF AND LOAD PROCEED AND TURN LEFT INTO ERMELO ROAD DROP OFF, PROCEED AND JOIN 2ND AVENUE DROP OFF, TURN RIGHT INTO 1ST STREET PROCEED STRAIGHT INTO SPRINGS MAIN TAXI RANK DROP OFF AND LOAD. IN RETURN TURN LEFT INTO 1ST STREET, TURN RIGHT INTO 1ST AVENUE, PROCEED AND JOIN ERMELO ROAD, RETURN BACK THE SAME ROUTE TO NIGEL MAIN TAXI RANK.
- 7.1.1.1 DUDUZA BLUEGUM VIEW TEMPORARY ALLOCATED TAXI RANK (Origin), KATLEHONG KAPTA TAXI RANK (Destination) GPEMMNTA1707A1(1001081205B000051914)FROM DUDUZA BLUEGUM VIEW TEMPORARY ALLOCATED TAXI RANK LOAD, TURN LEFT SONNERSTRAAL STREET, TURN RIGHT INTO R550 ALBERTON ROAD PROCEED TURN RIGHT INTO DIANA ROAD, PROCEED TURN RIGHT INTO R103 PROCEED AND TURN LEFT INTO BARRY MARAIS ROAD, TURN RIGHT INTO GOLD SPOT TEMPORARY ALLOCATED TAXI RANK DROP OFF AND LOAD, TURN RIGHT INTO BARRY MARIAS ROAD, TURN RIGHT INTO MOKGAKO STREET PROCEED AND DIN 209

SEFOLO STREET, TURN LEFT INTO BIERMAN ROAD, PROCEED AND TURN RIGHT INTO SOTONGA ROAD PROCEED AND TURN LEFT HOSPITAL ROAD PROCEED STRAIGHT AND TURN RIGHT INTO KATLEHONG KAPTA TAXI RANK DROP OFF AND LOAD, RETURN BACK THE SAME ROUTE TO DUDUZA BLUEGUM VIEW TEMPORARY ALLOCATED TAXI RANK.

- 7.1.1.1 DUDUZA BLUEGUM VIEW TEMPORARY ALLOCATED TAXI RANK (Origin), NIGEL MAIN TAXI RANK (Destination) -GPEMMNTA1702A1(10010810010900051901)FROM DUDUZA BLUEGUM VIEW TAXI RANK LOAD, TURN RIGHT INTO MANDELA STREET PROCEED STRAIGHT AND TURN RIGHT INTO LETSAPA STREET PROCEED STRAIGHT INTO DUDUZA ROAD TURN RIGHT INTO SPRINGS ROAD DROP OFF PROCEED STRAIGHT INTO NIGEL TOWN ALONG THE ROUTE DROP OFF PROCEED AND TURN RIGHT INTO NORTHERN ROAD TURN LEFT INTO NIGEL MAIN TAXI RANK DROP OFF AND LOAD RETURN BACK THE SAME ROUTE DUDUZA BLUEGUM VIEW TEMPORARY ALLOCATED TAXI RANK.
- 7.1.1.2 DUDUZA NALA TAXI RANK (Origin), NIGEL MAIN TAXI RANK (Destination) -GPEMMNTA1702(10010610010900051900)FROM DUDUZA NALA TAXI RANK LOAD, TURN LEFT INTO NALA STREET TURN RIGHT INTO DUDUZA SPRINGS ROAD DROP OFF PROCEED STRAIGHT INTO NIGEL TOWN ALONG THE ROUTE DROP OFF PROCEED AND TURN RIGHT INTO NORTHERN ROAD TURN LEFT INTO NIGEL MAIN TAXI RANK DROP OFF AND LOAD RETURN BACK THE SAME ROUTE DUDUZA NALA TAXI RANK.
- 7.1.1.2 DUDUZA BLUEGUM VIEW TEMPORARY ALLOCATED TAXI RANK (Origin), BRAKPAN TAXI RANK (Destination) -GPEMMNTA1701A3(10010810010700051899)FROM DUDUZA NALA TAXI RANK LOAD, TURN RIGHT INTO NALA STREET, TURN RIGHT INTO NDUDULA STREET PROCEED UNTIL AT THE FOURWAYS STOP TURN RIGHT INTO SONNESTRAAL ROAD, PROCEED STRAIGHT UNTIL AT THE FOURWAYS STOP TURN LEFT INTO VLAKFOTEIN ROAD M45 ALONG THE ROUTE DROP OFF AND LOAD, PROCEED STRAIGHT INTO KWATSADUZA TAXI RANK DROP OFF AND LOAD, PROCEED ON VLAKFONTEIN ROAD PROCEED AND TURN RIGHT INTO 12 AVENUE DROP OFF PROCEED AND TURN LEFT ERGO ROAD DROP OFF, PROCEED AND TURN LEFT INTO SPRINGS ROAD R554, PROCEED AND JOIN ELSBURG ROAD TURN RIGHT INTO CENTURY ROAD STRAIGHT INTO CARNICAL CITY DROP OFF AND LOAD RETURN BACK INTO ELSBURG AND TURN LEFT HEIDELBERG ROAD R23 TURN LEFT INTO AIRPORT ROAD TURN LEFT INTO WORDWORTH STREET STRAIGHT INTO CARNICAL MALL DROP OFF AND LOAD, TURN RIGHT INTO AIRPORT ROAD PROCEED STRAIGHT ATHLONE AVENUE PROCEED AND JOIN HENDRICK POTGIETER ROAD AND TURN LEFT INTO VAN DER WALT ROAD, TURN RIGHT INTO VOORTREKKER ROAD TURN RIGHT INTO STATION STREET TURN RIGHT INTO BRAKPAN TAXI RANK DROP OFF AND LOAD RETURN BACK THE SAME ROUTE TO DUDUZA NALA TAXI RANK.
- 7.1.1.2 DUDUZA NALA TAXI RANK (Origin), BRAKPAN TAXI RANK (Destination) -GPEMMNTA1701A2(10010610010700051898)FROM DUDUZA NALA TAXI RANK LOAD, TURN RIGHT INTO NALA STREET, TURN RIGHT INTO NDUDULA STREET PROCEED UNTIL AT THE FOURWAYS STOP TURN RIGHT INTO SONNESTRAAL ROAD, PROCEED STRAIGHT UNTIL AT THE FOURWAYS STOP TURN LEFT INTO VLAKFOTEIN ROAD M45 ALONG THE ROUTE DROP OFF AND LOAD, PROCEED STRAIGHT INTO KWATSADUZA TAXI RANK DROP OFF AND LOAD, PROCEED ON VLAKFONTEIN ROAD PROCEED AND TURN RIGHT INTO 12 AVENUE DROP OFF PROCEED AND TURN LEFT ERGO ROAD DROP OFF, PROCEED AND TURN LEFT INTO SPRINGS ROAD R554, PROCEED AND JOIN ELSBURG ROAD TURN RIGHT INTO CENTURY ROAD STRAIGHT INTO CARNIVAL CITY DROP OFF AND LOAD RETURN BACK INTO ELSBURG AND TURN LEFT HEIDELBERG ROAD R23 TURN LEFT INTO AIRPORT ROAD TURN LEFT INTO WORDWORTH STREET STRAIGHT INTO CARNICAL MALL DROP OFF AND LOAD, TURN RIGHT INTO AIRPORT ROAD PROCEED STRAIGHT ATHLONE AVENUE PROCEED AND JOIN HENDRICK POTGIETER ROAD AND TURN LEFT INTO VAN DER WALT ROAD, TURN RIGHT INTO VOORTREKKER ROAD TURN RIGHT INTO STATION STREET TURN RIGHT INTO BRAKPAN TAXI RANK DROP OFF AND LOAD RETURN BACK THE SAME ROUTE TO DUDUZA NALA TAXI RANK.
- 7.1.1.2 DUDUZA BLUEGUM VIEW TEMPORARY ALLOCATED TAXI RANK (Origin), BRAKPAN TAXI RANK (Destination) -GPEMMNTA1701A1(10010810010700051897)FROM DUDUZA NALA TAXI RANK LOAD, TURN RIGHT INTO NALA STREET, TURN RIGHT INTO NDUDULA STREET PROCEED UNTIL AT THE FOURWAYS STOP TURN RIGHT INTO SONNESTRAAL ROAD, PROCEED STRAIGHT UNTIL AT THE FOURWAYS STOP TURN LEFT INTO VLAKFOTEIN ROAD M45 ALONG THE ROUTE DROP OFF AND LOAD, PROCEED STRAIGHT INTO KWATSADUZA TAXI RANK DROP OFF AND LOAD, PROCEED ON VLAKFONTEIN ROAD PROCEED AND TURN RIGHT INTO 12 AVENUE DROP OFF PROCEED AND TURN LEFT ERGO ROAD DROP OFF, PROCEED STRAIGHT AND TURN LEFT INTO LEMMER ROAD DROP OFF, TURN RIGHT INTO GOODS ROAD DROP OFF, TURN RIGHT INTO STOFFBURG AVENUE, TURN LEFT INTO STATION ROAD TURN LEFT INTO BRAKPAN TAXI RANK DROP OFF AND LOAD, IN RETURN TURN LEFT INTO STATION ROAD, TURN LEFT INTO VOORTREKKER STREET, TURN LEFT INTO GOODS ROAD, RETURN BACK THE SAME ROUTE TO DUDUZA BLUEGUM VIEW TEMPORARY ALLOCATED TAXI RANK.
- 7.1.1.2 DUDUZA NALA TAXI RANK (Origin), BRAKPAN TAXI RANK (Destination) -GPEMMNTA1701(10010610010700051896)FROM DUDUZA NALA TAXI RANK LOAD, TURN RIGHT INTO NALA STREET, TURN RIGHT INTO NDUDULA STREET PROCEED UNTIL AT THE FOURWAYS STOP TURN RIGHT INTO SONNESTRAAL ROAD, PROCEED STRAIGHT UNTIL AT THE FOURWAYS STOP TURN LEFT INTO VLAKFOTEIN ROAD M45 ALONG THE ROUTE DROP OFF AND LOAD, PROCEED STRAIGHT INTO KWATSADUZA TAXI RANK

DROP OFF AND LOAD, PROCEED ON VLAKFONTEIN ROAD PROCEED AND TURN RIGHT INTO 12 AVENUE DROP OFF PROCEED AND TURN LEFT ERGO ROAD DROP OFF, PROCEED STRAIGHT AND TURN LEFT INTO LEMMER ROAD DROP OFF, TURN RIGHT INTO GOODS ROAD DROP OFF, TURN RIGHT INTO STOFFBURG AVENUE, TURN LEFT INTO STATION ROAD TURN LEFT INTO BRAKPAN TAXI RANK DROP OFF AND LOAD, IN RETURN TURN LEFT INTO STATION ROAD, TURN LEFT INTO VOORTREKKER STREET, TURN LEFT INTO GOODS ROAD, RETURN BACK THE SAME ROUTE TO DUDUZA NALA TAXI RANK.

1) AOGPGP0125453 2) PJ Mphofela 5211205733080 7		<ol> <li>34 Caroline Street, Dawn Park, Boksburg, 1474 Vosloorus &amp; Boksburg District Taxi Association</li> </ol>	
4) not available	New OL	5) 1 x 15 (Seating	)
6)		Gazette Number:	EKU - New App 31 (10 Sep 2018)

7.1.) Proposed List of Routes

7.1.1.) Minibus taxi-type service

- 7.1.1.1. DUNSWART STATION TAXI RANK (Origin), Pongola Taxi Rank (Destination) -GPEMM(VBDTA)3108.INP(1001JS20019F10119225)FROM DUNSWART STATION TAXI RANK LOAD, TURN RIGHT INTO MAIN REEF ROAD, TURN RIGHT INTO VAN DYK, TURN LEFT INTO JUBILEE ROAD, TURN RIGHT INTO HEIDELBERG ROAD AND TURN LEFT INTO N17 FREEWAY TO LEANDRA, TURN RIGHT INTO N2 ROAD, PROCEED STRAIGHT INTO KINROSS DROP OFF, PASS THE FOLLOWING TOWNS: TRICHARDT DROP OFF, BETHAL DROP OFF, ERMELO DROP OFF, PIET RETIEF TAXI RANK DROP OFF, PROCEED STRAIGHT INTO PONGOLA TAXI RANK DROP OFF AND LOAD AND RETURN BACK SAME ROUTE TO DUNSWART STATION TAXI RANK.
- 7.1.1.2. EAST RAND MALL TEMPORARY ALLOCATED TAXI RANK (Origin), DAVEYTON MAIN TAXI RANK (Destination) -GPEMM(VBDTA)3134(1001001001K000057251)FROM EAST RAND MALL ALLOCATED TAXI RANK LOAD, TURN RIGHT INTO NORTH RAND ROAD DROP OFF AND LOAD,TURN LEFT INTO ATLAS ROAD DROP OFF LOAD,PROCEED STRAIGHT AND JOIN N12,OFF RAMP INTO HEALD ROAD,TURN RIGHT INTO R51 DROP OFF AND LOAD,PROCEED STRAIGHT INTO DAVEYTON TAXI RANK DROP OFF AND LOAD AND RETURN BACK SAME ROUTE TO EAST RAND MALL TEMPORARY ALLOCATED TAXI RANK.

ALTERNATIVE RETURN ROUTE: FROM THE TAXI RANK, TURN LEFT INTO EISELEN STREET, TURN RIGHT INTO HEALD ROAD, PROCEED STRAIGHT AND JOIN HARRY GWALA, PROCEED STRAIGHT INTO CLOVERDEAN, TURN LEFT INTO PUTFONTEIN ROAD, PROCEED STRAIGHT AND TURN RIGHT INTO N12, TURN LEFT INTO RIETFONTEIN ROAD, INTO EAST RAND MALL TEMPORARY ALLOCATED TAXI RANK.

- 7.1.1.3. VOSLOORUS TRANSFER TAXI RANK (Origin), Pietermaritzburg Taxi Rank (Destination) -GPEMM(VBDTA)3109.INP(10010V20018310119226)FROM VOSLOORUS TRANSFER TAXI RANK LOAD, TURN RIGHT INTO BARRY MARAIS ROAD, TURN LEFT INTO N3, PROCEED STRAIGHT INTO HEIDELBERG, PASS THE FOLLOWING TOWNS: VILLIERS, WARDEN, HARRYSMITH, DROP OFF, VAN REENEN, PROCEED STRAIGHT INTO LADYSMITH TAXI RANK DROP OFF, PROCEED STRAIGHT INTO COLENZO, ESCOURT, MOOI RIVER INTO PIETERMARITZBURG TAXI RANK DROP OFF ONLY AND RETURN BACK SAME ROUTE TO LADYSMITH TAXI RANK LOAD AND RETURN BACK SAME ROUTE TO VOSLOORUS TRANSFER TAXI RANK.
- 7.1.1.4. VOSLOORUS TRANSFER TAXI RANK (Origin), Pietersburg Central (Pietersburg) (Destination) -GPEMM(VBDTA)3110.INP(10010V52090G10119227)FROM VOSLOORUS TRANSFER TAXI RANK, TURN RIGHT INTO BARRY MARAIS ROAD, TURN LEFT INTO M43, TURN LEFT INTO RIETFONTEIN ROAD, PROCCED STRAIGHT AND JOIN R21, AND PASS JOHANNESBURG INTERNATIONAL AIRPORT, PROCEED AND TURN LEFT ON THE OFF RAMP JOINING N1, PROCEED STRAIGHT INTO PIETERSBURG FREEWAY AND INTO PIETERSBURG STATION DROP OFF AND LOAD AND RETURN BACK SAME ROUTE TO VOSLOORUS TRANSFER TAXI RANK.
- 7.1.1.5. VOSLOORUS TRANSFER TAXI RANK (Origin), Ulundi Plaza Taxi Rank (Destination) -GPEMM(VBDTA)3112.INP(10010V20019I10119229)FROM VOSLOORUS TRANSFER TAXI RANK LOAD TURN RIGHT INTO BARRY MARAIS, TURN LEFT INTO N3, TURN LEFT INTO R23 BALFOUR ROAD, PROCEED STRAIGHT INTO MPUMALANGA, PROCEED STRAIGHT INTO R23, PROCEED STRAIGHT INTO STANDERTON TAXI RANK DROP OFF RETURN BACK TO R23, TURN RIGHT INTO ROMBARD STREET, TURN LEFT INTO HANDEL STREET, PROCEED STRAIGHT INTO VOLKRUST TAXI RANK DROP OFF, PROCEED STRAIGHT INTO N11, TURN LEFT INTO R34, PASS UTRECHT R33, TURN LEFT INTO R34, PROCEED STRAIGHT INTO VRYHEID ROAD, INTO VRYHEID TAXI RANK DROP OFF, PASS BABANANGO, PROCEED STRAIGHT INTO R34 MELMOTH ROAD, PROCEED STRAIGHT INTO MELMOTH TAXI RANK DROP OFF, TURN RIGHT INTO PRINCESS MAGOGO STREET, PROCEED STRAIGHT INTO R66 MAHLABATHINI, TURN RIGHT INTO MKABAYI STREET, PROCEED STRAIGHT INTO ULUNDI TAXI RANK DROP OFF AND LOAD AND RETURN BACK SAME ROUTE TO VOSLOORUS TRANSFER TAXI RANK.

## 7.1.1.6. VOSLOORUS TRANSFER TAXI RANK (Origin), Ulundi Plaza Taxi Rank (Destination) -

GPEMM(VBDTA)3112..A1.INP(10010V20019I10119230)FROM VOSLOORUS TRANSFER TAXI RANK LOAD TURN RIGHT INTO BARRY MARAIS, TURN LEFT INTO N3, TURN LEFT INTO R23 BALFOUR ROAD, PROCEED STRAIGHT INTO MPUMALANGA, PROCEED STRAIGHT INTO R23, PROCEED STRAIGHT INTO STANDERTON TAXI RANK DROP OFF RETURN BACK TO R23, TURN RIGHT INTO ROMBARD STREET, TURN LEFT INTO HANDEL STREET, PROCEED STRAIGHT INTO VOLKRUST TAXI RANK DROP OFF, PROCEED STRAIGHT INTO N11, TURN LEFT INTO R34, PASS UTRECHT R33, TURN LEFT INTO R34, PROCEED STRAIGHT INTO VRYHEID ROAD, INTO VRYHEID TAXI RANK DROP OFF, PASS BABANANGO, PROCEED STRAIGHT INTO R34 MELMOTH ROAD, PROCEED STRAIGHT INTO MELMOTH TAXI RANK DROP OFF, TURN RIGHT INTO PRINCESS MAGOGO STREET, PROCEED STRAIGHT INTO R66 MAHLABATHINI, TURN LEFT INTO R244 NTLAZATSHE ROAD, TURN LEFT INTO R700 DLEBE ROAD, PROCEED STRAIGHT INTO ULUNDI TAXI RANK DROP OFF AND LOAD AND RETURN BACK SAME ROUTE TO VOSLOORUS TRANSFER TAXI RANK.

7.1.1.7. SUNWARD PARK PICK' PAY TEMPORARY ALLOCATED TAXI RANK (Origin), GERMISTON STATION MAIN TAXI RANK (Destination) - GPEMM(VBDTA)3125(10022U1001N300057243)FROM SUNWARD PARK PICK 'N PAY TAXI RANK LOAD,PROCEED STRAIGHT INTO KING FISHER STREET, PROCEED STRAIGHT INTO FREEWAY PARK,TURN RIGHT INTO HEIDELBURG ROAD,PROCEED STRAIGHT INTO GRACELAND DROP OFF AND LOAD,PROCEED STRAIGHT AND TURN LEFT INTO BRUG STREET,TURN RIGHT INTO VOORTREKKER STREET DROP OFF AND LOAD,TURN LEFT INTO ELSBURG ROAD,PROCEED STRAIGHT INTO PRESIDENT STREET DROP OFF AND LOAD, PROCEED STRAIGHT AND JOIN MEYER STREET DROP OFF AND LOAD,PROCEED STRAIGHT AND JOIN JACK STREET DROP OFF,TURN RIGHT INTO RAILWAY STREET,TURN LEFT INTO PLANTATION STREET INTO GERMISTON STATION TAXI RANK DROP OFF AND LOAD.

RETURN ROUTE: FROM THE TAXI RANK, TURN LEFT INT0 RAILWAY STREET, TURN LEFT INTO LINTON JONES STREET, PROCEED STRAIGHT AND JOIN LOWER STREET, TURN RIGHT INTO ELSBURG ROAD, TURN LEFT INTO HEIDELBURG ROAD, PROCEED STRAIGHT INTO KING FISHER STREET, AND RETURN BACK SAME ROUTE TO SUNWARD PARK PICK' PAY TEMPORARY ALLOCATED TAXI RANK.

- 7.1.1.8. DUNSWART STATION TAXI RANK (Origin), KINGFISHER (Freeway Park) (Destination) -GPEMM(VBDTA)3127(1001JS1001N300057244)FROM DUNSWART TAXI RANK LOAD,TURN RIGHT INTO MAIN REEF ROAD,TURN LEFT INTO COMMISSIONER TREET,TURN LEFT INTO ATLAS ROAD,PROCEED STRAIGHT INTO VAN DYK ROAD,TURN RIGHT INJTO MIMOSA STREET,PROCEED STRAIGHT INTO PARK RAND SHOPPING COMPLEX DROP OFF AND LOAD,PROCEED STRAIGHT INTO VAN WYK RYLAAN,TURN LEFT INTO OPPERMAN STREET DROP OFF AND LOAD,TURN LEFT INTO SLATTER STREET DROP OFF AND LOAD,TURN RIGHT INTO KIRSCH STREET DROP OFF AND LOAD,TURN LEFT INTO TRICHARD TREET DROP OFF AND LOAD,PROCEED STRAIGHT INTO PARK RAND DROP OFF AND LOAD,TURN RIGHT INTO KING FISHER AVENUE DROP OFF AND LOAD,PROCEED STRAIGHT AND TURN LEFT INTO MORGENSTER ROAD DROP OFF AND LOAD,TURN LEFT INTO RONDEBULT ROAD,TURN RIGHT INTO KING FISHER AVENUE DROP OFF AND LOAD,TURN LEFT INTO RONDEBULT ROAD,TURN RIGHT INTO KING FISHER AVENUE DROP OFF AND LOAD, RETURN BACK SAME ROUTE TO DUNSWART TAXI RANK.
- 7.1.1.9. DUNSWART STATION TAXI RANK (Origin), GERMISTON STATION MAIN TAXI RANK (Destination) -GPEMM(VBDTA)3128(1001JS1001N300057245)FROM DUNSWART STATION TAXI RANK LOAD, PROCEED STRAIGHT INTO ATLAS ROAD,TURN RIGHT INTO MAIN REEF ROAD, TURN RIGHT INTO COMMISSIONER STREET,PROCEED STRAIGHT INTO LEEUPORT, PROCEED STRAIGHT AND PASS BOKSBURG TAXI RANK DROP OFF AND LOAD, PROCEED STRAIGHT AND TURN RIGHT INTO RONDEBULT ROAD,OFF RAMP INTO M46, TURN LEFT INTO COMMISSIONER STREET, PROCEED STRAIGHT INTO EAST RAND STATION DROP OFF AND LOAD, PROCEED STRAIGHT INTO LINTON JONES STREET DROP OFF AND LOAD,PROCEED STRAIGHT INTO RAMAPHOSA SQUATTER CAMP DROP OFF AND LOAD,PROCEED STRAIGHT INTO DELMO GARDENS,PROCEED STRAIGHT INTO DELMO PARK DROP OFF AND LOAD,PROCEED STRAIGHT INTO ANGELO HOSTEL, TURN RIGHT INTO RAILWAY STREET,TURN RIGHT INTO PLANTATION STREET INTO GERMISTON STATION TAXI RANK DROP OFF AND LOAD AND RETURN BACK SAME ROUTE TO DUNSWART STATION TAXI RANK.
- 7.1.1.1 DUNSWART STATION TAXI RANK (Origin), JOHANNESBURG JACK MINCER TAXI RANK (Destination) -GPEMM(VBDTA)3129(1001JS1001YI10057246)FROM DUNSWART TAXI RAN LOAD,TURN LEFT INTO MIAN REEF ROAD,PROCEED STRAIGHT INTO CASON ROAD DROP OFF AND LOAD,TURN RIGHT INTO RIETFONTEIN ROAD,TURN RIGHT INTO BENTEL ROAD DROP OFF AND LOAD,PROCEED STRAIGHT INTO EAST RAND MALL DROP OFF AND LOAD,RETURN BACK TO BENTEL ROAD,TURN RIGHT INTO RIETFONTEIN ROAD,PROCEED STRAIGHT INTO R21,OFF RAMP INTO N12 TO WEST,PROCEED STRAIGHT AND OFF RAMP INTO R29,PROCEED STRAIGHT INTO BROADWAY ROAD,PROCEED STRAIGHT INTO KISHENER STREET,PROCEED STRAIGHT INTO BEZUIDENHOUT DROP OFF AND LOAD,PROCEED STRAIGHT INTO COMMISSIONER STREET,TURN RIGHT INTO TROY STREET,PROCEED STRAIGHT INTO TWIST STREET,TURN LEFT INTO PLEIN STREET INTO JOHANNEBURG JACK MINCER TAXI RANK DROP OFF AND LOAD.

RETURN ROUTE: FROM TAXI RANK, TURN LEFT INTO TWIST STREET, PROCEED STRAIGHT INTO SMITH STREET, TURN LEFT INTO BEZUIDENHOUT STREET ANDN RETURN BACK SAME ROUTE TO DUNSWART TAXI RANK.

- 7.1.1.1 BOKSBURG TOWN MARKET TAXI RANK (Origin), GERMISTON STATION MAIN TAXI RANK (Destination) -GPEMM(VBDTA)3130(1001NW1001N300057247)ROM BOKSBURG TAXI RANK LOAD,TURN LEFT INTO LEEWPOORT STREET, TURN RIGHT INTO RONDEBULT ROAD, OFF RAMP INTO M46, TURN LEFT INTO COMMISSIONER STREET, PROCEED STRAIGHT INTO EAST RAND STATION DROP OFF AND LOAD, PROCEED STRAIGHT INTO LINTON JONES STREET DROP OFF AND LOAD,PROCEED STRAIGHT INTO RAMOPHOSA SQUATTER CAMP DROP OFF AND LOAD,PROCEED STRAIGHT INTO DELMO GARDENS,PROCEED STRAIGHT INTO DELMO PARK DROP OFF AND LOAD,PROCEED STRAIGHT INTO ANGELO HOSTEL, TURN RIGHT INTO RAILWAY STREET,TURN RIGHT INTO PLANTATION STREET INTO GERMISTON STATION TAXI RANK DROP OFF AND LOAD AND RETURN BACK SAME ROUTE TO DUNSWART STATION TAXI RANK.
- 7.1.1.1 BOKSBURG TOWN MARKET TAXI RANK (Origin), BENONI STATION TAXI RANK (Destination) -GPEMM(VBDTA)3131(1001NW1000P100057248)3131 FROM BOKSBURG TAXI RANK LOAD, PROCEED STRAIGHT INTO LEEUWPOORT STREET DROP OFF AND LOAD, PROCEED STRAIGHT INTO COMMISSIONER STREET DROP OFF AND LOAD, TURN RIGHT INTO LINCOLN ROAD DROP OFF AND LOAD, TURN RIGHT INTO BIRMINGHAM STREET DROP OFF AND LOAD, TURN LEFT INTO LUTON ROAD INTO BENONI STATION TAXI RANK DROP OFF AND LOAD AND RETURN BACK SAME ROUTE TO BOSBURG TAXI RANK.
- 7.1.1.1 VOSLOORUS TRANSFER TAXI RANK (Origin), BENONI STATION-LAKESIDE MAIN TAXI RANK (Destination) -GPEMM(VBDTA)3132(10010V1001SY00057249)FROM VOSLOORUS TRANSFER TAXI RANK LOAD, TURN RIGHT INTO BARRY MARAIS STREET, TURN RIGHT INTO VAN DYK STREET, TURN RIGHT INTO BRAKPAN ROAD, DROP OFF AT CARNIVAL CITY, TURN LEFT INTO HEIDELBURG ROAD, PROCEED STRAIGHT ANDN TURN LEFT INTO ACTOVILLE, TURN RIGHT INTO LUTON STREET, INTO BENONI STATION TAXI RANK DROP OFF AND LOAD, PROCEED STRAIGHT INTO LIVERPOOL STREET, TURN RIGHT INTO HARPUR STREET, TURN LEFT INTO VOORTREKKER STREET, PROCEED STRAIGHT INTO NORTHMEAD, PROCEED STRAIGHT INTO SOUTH AND MAIN STREET DROP OFF AND LOAD, PROCEED STRAIGHT INTO LAKEIDE MALL TAXI RANK DROP OFF AND LOAD.

RETURN ROUTE: FROM LAKESIDE MALL TAXI RANK, TURN LEFT INTO WILLSTEAD STREET, TURN LEFT INTO VOORTREKKER STREET, TURN RIGHT INTO TOM JONES STREET, INTO HEIDELBURG ROAD INTO VOSLOORUS TRANFER TAXI RANK.

7.1.1.1 VOSLOORUS TRANSFER TAXI RANK (Origin), BENONI STATION-LAKESIDE MAIN TAXI RANK (Destination) -GPEMM(VBDTA)3132A1(10010V1001SY00057250)FROM VOSLOORUS TRANSFER TAXI RANK LOAD,TURN RIGHT INTO BARRY MARAIS STREET,PROCEED STRAIGHT AND JOIN VAN DYK STREET,TURN RIGHT INTI JUBILLEE STREET,PROCEED STRAIGHT INTO CARNIVAL MALL DROP OFF AND LOAD,TURN LEFT INTO HEIDELBURG ROAD, PROCEED STRAIGHT ANDN TURN LEFT INTO ACTOVILLE,TURN RIGHT INTO LUTON STREET,INTO BENONI STATION TAXI RANK DROP OFF AND LOAD,PROCEED STRAIGHT INTO LOTON STREET,TURN RIGHT INTO HARPUR STREET,TURN LEFT INTO VOORTREKKER STREET,PROCEED STRAIGHT INTO NORTHMEAD,PROCEED STRAIGHT INTO SOUTH AND MAIN STREET DROP OFF AND LOAD,PROCEED STRAIGHT INTO LAKESIDE MALL TAXI RANK DROP OFF AND LOAD.

RETURN ROUTE: FROM LAKESIDE MALL TAXI RANK, TURN LEFT INTO WILLSTEAD STREET, TURN LEFT INTO VOORTREKKER STREET, TURN RIGHT INTO TOM JONES STREET, INTO HEIDELBURG ROAD INTO VOSLOORUS TRANFER TAXI RANK.

- 7.1.1.1 VOSLOORUS TRANSFER TAXI RANK (Origin), Vryheid Taxi Rank (Destination) -GPEMM(VBDTA)3124.INP(10010V2001A410119231)FROM VOSLOORUS TRANSFER TAXI RANK LOAD, TURN RIGHT INTO BARRY MARAIS, TURN LEFT INTO N3, TURN LEFT INTO R23 BALFOUR ROAD, PROCEED STRAIGHT INTO MPUMALANGA, PROCEED STRAIGHT INTO R23, PROCEED STRAIGHT INTO STANDERTON TAXI RANK DROP OFF RETURN BACK TO R23, TURN RIGHT INTO ROMBARD STREET, TURN LEFT INTO HANDEL STREET, PROCEED STRAIGHT INTO VOLKRUST TAXI RANK DROP OFF, TURN LEFT INTO N11, TURN LEFT INTO R34 UTRECHT, PROCEED STRAIGHT AND TURN LEFT INTO VRYHEID TOWN INTO VRYHEID TAXI RANK DROP OFF, PROCEED STRAIGHT INTO MONDLO TAXI RANK DROP OFF AND LOAD AND RETURN BACK SAME ROUTE TO VOSLOORUS TRANSFER TAXI RANK.
- 7.1.1.1 VOSLOORUS TRANSFER TAXI RANK (Origin), Nqutu Taxi Rank (Destination) -GPEMM(VBDTA)3126.INP(10010V2001A010119233)FROM VOSLOORUS TRANSFER TAXI RANK LOAD, TURN RIGHT INTO BARRY MARAIS ROAD, TURN LEFT INTO N3 FREEWAY, PASS HEIDELBURG AND TURN LEFT INTO R23, PASS THE FOLLOWING TOWNS :BALFOUR, GREYLINGSTAD, STANDERTON, VOLKSRAST, PROCEED STRAIGHT AND JOIN N11, PASS NEWCASTLE, TURN LEFT INTO DUNNOUSER, TURN LEFT INTO R621, DUNDEE ROAD, TURN LEFT INTO DUNDEE TAXI RANK DROP OFF, RETURN BACK TO R621, TURN LEFT INTO R68, PROCEED STRAIGHT INTO NQUTU TAXI RANK DROP OFF AND LOAD AND RETURN BACK SAME ROUTE TO VOSLOORUS TRANSFER TAXI RANK.

ALTERNATIVE RETURN ROUTE: FROM NQUTHU TAXI RANK TURN RIGHT INTO R34, PROCEED STRAIGHT INTO BLOOD RIVER, PROCEEED STRAIGHT INTO UTRECHT, PROCEED STRAIGHT AND JOIN N11, BACK SAME ROUTE TO VOSLOORUS TRANSFER TAXI RANK.

- 7.1.1.1 VOSLOORUS TRANSFER TAXI RANK (Origin), Newcastle Taxi Rank (Destination) -GPEMM(VBDTA)3133.INP(10010V20018Z10119234)FROM VOSLOORUS TRANSFER TAXI RANK LOAD, TURN RIGHT INTO BARRY MARAIS ROAD, TURN LEFT INTO N3 FREEWAY, PASS HEIDELBURG AND TURN LEFT INTO R23, PASS THE FOLLOWING TOWNS: BALFOUR, GREYLINGSTAD, STANDERTON, VOLKSRAST, PROCEED STRAIGHT AND JOIN N11, PROCEED STRAIGHT INTO NEWCASTLE TAXI RANK DROP OFF AND LOAD AND RETURN BACK SAME ROUTE TO VOSLOORUS TRANSFER TAXI RANK.
- 7.1.1.1 VOSLOORUS TRANSFER TAXI RANK (Origin), Dennilton (Greater Groblersdal Rural) (Destination) -GPEMM(VBDTA)3137.INP(10010V8200UX10119236)FROM DUNSWARTSTATION TAXI RANK LOAD, PROCEED STRAIGHT INTO ATLAS ROAD, TURN RIGHT INTO N12 FREEWAY OFF-RAMP, PROCEED STRAIGHT INTO OLD PRETORIA ROAD R25, PROCEED STRAIGHT INTO BAPSFONTEIN DROP OFF, PROCEED STRAIGHT INTO BRONKHORSPRUIT DROP OFF, PROCEED STRAIGHT INTO VERENA DROP OFF, PROCEED STRAIGHT INTO DENNILTON TAXI RANK DROP OFF AND LOAD, AND RETURN BACK THE SAME ROUTE TO VOSLOORUS TRAN SFER TAXI RANK.
- 7.1.1.1 VOSLOORUS TRANSFER TAXI RANK (Origin), Nkandla Taxi Rank (Destination) -GPEMM(VBDTA)3141.INP(10010V20019Z10119238)FROM VOSLOORUS TRANSFER TAXI RANK LOAD, TURN RIGHT INTO BARRY MARAIS ROAD, TURN LEFT INTO N3, PASS HEIDELBURG, PROCEED STRAIGHT AND OFF RAMP INTO R23, PROCEED STRAIGHT INTO BALFOUR, PROCEED STRAIGHT AND PASS STANDERTON, TURN RIGHT INTO N11, TURN LEFT INTO R34, PROCEED STRAIGHT INTO UTRECHT, PROCEED STRAIGHT AND PASS BLOOD RIVER, PROCEED STRAIGHT AND PASS NQUTHU, PROCEED STRAIGHT AND TURN RIGHT INTO P50/3 ROAD, PROCEED STRAIGHT INTO FORTRUIS SHOP, DROP OFF, PROCEED STRAIGHT INTO NKANDLA, TURN RIGHT INTO NKANDLA TAXI RANK DROP OFF AND LOAD AND RETURN BACK SAME ROUTE TO VOSLOORUS TRANSFER TAXI RANK.
- 7.1.1.2 VOSLOORUS TRANSFER TAXI RANK (Origin), Babanango Taxi Rank (Destination) -GPEMM(VBDTA)3142.INP(10010V20019R10119240)FROM VOSLOORUS TRANSFER TAXI RANK LOAD TURN RIGHT INTO BARRY MARAIS ROAD, TURN LEFT INTO N3, PASS HEIDELBURG, TURN LEFT INTO R23, PASS BALFOUR, GREYLINGSTAD, STANDERTON, VOLKRAST, PROCEED STRAIGHT AND JOIN N11, TURN LEFT INTO UTRECHT R34, PROCEED STRAIGHT INTO BLOOD RIVER, PROCEED STRAIGHT INTO NQUTHU TAXI RANK, PROCEED STRAIGHT INTO BABANANGO TAXI RANK DROP OFF AND LOAD AND RETURN BACK SAME ROUTE TO VOSLOORUS TRANSFER TAXI RANK.
- 7.1.1.2 VOSLOORUS TRANSFER TAXI RANK (Origin), Dundee Taxi Rank (Destination) -GPEMM(VBDTA)3143.INP(10010V2001AT10119241)FROM VOSLOORUS TRANSFER TAXI RANK LOAD,TURN RIGHT INTO BARRY MARAIS ROAD,TURN LEFT INTO N3, PASS HEIDELBURG,TURN LEFT INTO R23, PASS BALFOUR, GREYLINGSTAD, STANDERTON, VOLKRAST, PROCEED STRAIGHT AND JOIN N11, PASS NEW CASTLE, TURN LEFT INTO DUNHOUSER R621, TURN LEFT INTO DUNDEE TAXI RANK DROP OFF AND LOAD AND RETURN BACK SAME ROUTE TO VOSLOORUS TRANSFER TAXI RANK.
- 7.1.1.2 VOSLOORUS TRANSFER TAXI RANK (Origin), Nongoma Taxi Rank (Destination) -GPEMM(VBDTA)3144.INP(1001OV20019H10119242)FROM VOSLOORUS TRANSFER TAXI RANK LOAD, TURN RIGHT INTO BARRY MARAIS ROAD, TURN LEFT INTO N3, PASS HEIDELBURG,TURN LEFT INTO R23, PASS BALFOUR, GREYLINGSTAD, STANDERTON, BOMBARD STREET, HANDEL STREET, BOTHA ROAD, STANDERTON TOWN, VOLKRAST, JUBERT LAINGSNER VOLKRAST TOWNPROCEED STRAIGHT AND JOIN N11, TURN LEFT INTO R34, PASS UTRECHT ROAD, TURN LEFT INTO BLOOD RIVER, PROCEED STRAIGHT INTO VRYHEID TOWN, TURN LEFT INTO HLOBANE R69, PASS ALFA, PASS NGOME, TURN RIGHT INTO R618, PROCEED STRAIGHT INTO NONGOMA TAXI RANK DROP OFF AND LOAD AND RETURN BACK SAME ROUTE TO VOSLOORUS TRANSFER TAXI RANK.
- 7.1.1.2 VOSLOORUS TRANSFER TAXI RANK (Origin), JOHANNESBURG JACK MINCER TAXI RANK (Destination) -GPEMM(VBDTA)3101(10010V1001YI10057213)FROM VOSLOORUS TRANSFER TAXI RANK LOAD, PROCEED STRAIGHT INTO N3, PROCEED STRAIGHT INTO M2 WEST PROCEED OFF RAMP LEFT INTO CLEVELAND DROP OFF, RETURN BACK TO M2 WEST OFF RAMP LEFT INTO BENROSE DROP OFF, RETURN BACK TO M2 WEST PROCEED STRAIGHT AND OFF RAMP INTO JOE SLOVO DRIVE PROCEED AND TURN LEFT INTO MOSELEY STREET DROP OFF TURN RIGHT INTO END STREET DROP OFF, TURN LEFT INTO JEPPE STREET DROP OFF PROCEED STRAIGHT AND TURN RIGHT INTO END STREET DROP OFF, TURN RIGHT INTO BREE STREET DROP OFF AND TURN LEFT INTO WANDERERS STREET DROP OFF, TURN RIGHT INTO PLEIN STREET DROP OFF PROCEED STRAIGHT INTO JOHANNESBURG JACK MINCER TAXI RANK DROP OFF AND LOAD. IN RETURN TURN RIGHT INTO PLEIN STREET, TURN RIGHT INTO BANKET STREET, TURN LEFT INTO BREE STREET, TURN LEFT INTO PLEIN STREET, TURN RIGHT INTO BANKET STREET, TURN LEFT INTO BREE STREET, TURN LEFT INTO PLEIN STREET, TURN RIGHT INTO BANKET STREET, TURN RIGHT INTO SIVERWRIGHT AVENUE M2 EAST, RETURN BACK THE SAME ROUTE TO VOSLOORUS TRANSFER TAXI RANK.
- 7.1.1.2 VOSLOORUS TRANSFER TAXI RANK (Origin), JOHANNESBURG JACK MINCER TAXI RANK (Destination) -

GPEMM(VBDTA)3101A1(10010V1001YI10057214)FROM VOSLOORUS TRANSFER TAXI RANK LOAD, PROCEED STRAIGHT INTO N3, PROCEED STRAIGHT INTO M2 WEST PROCEED OFF RAMP LEFT INTO CLEVELAND DROP OFF, RETURN BACK TO M2 WEST OFF RAMP LEFT INTO BENROSE DROP OFF, RETURN BACK TO M2 WEST PROCEED STRAIGHT AND OFF RAMP LEFT INTO JOE SLOVO DRIVE PROCEED AND TURN LEFT INTO ANDERSON STREET DROP OFF, TURN RIGHT INTO TROYE STREET DROP OFF, TURN LEFT INTO JEPPE STREET DROP OFF, TURN RIGHT INTO KRUIS STREET DROP OFF, TURN RIGHT INTO BREE STREET DROP OFF AND TURN LEFT INTO WANDERERS STREET DROP OFF, TURN RIGHT INTO PLEIN STREET DROP OFF PROCEED STRAIGHT INTO JOHANNESBURG JACK MINCER TAXI RANK DROP OFF AND LOAD. IN RETURN TURN RIGHT INTO PLEIN STREET, TURN RIGHT INTO BANKET STREET, TURN LEFT INTO BREE STREET, TURN LEFT INTO PLEIN STREET, TURN RIGHT INTO BANKET STREET, TURN LEFT INTO BREE STREET, TURN LEFT INTO PLEIN STREET, TURN RIGHT INTO BANKET STREET, TURN LEFT INTO BREE STREET, TURN LEFT INTO END STREET, TURN RIGHT INTO ROCKEY STREET, TURN RIGHT INTO SIVERWRIGHT AVENUE M2 EAST, RETURN BACK THE SAME ROUTE TO VOSLOORUS TRANSFER TAXI RANK.

7.1.1.2 Vosloorus Taxi Rank (Origin), JOHANNESBURG JACK MINCER TAXI RANK (Destination) -GPEMM(VBDTA)3102(10017V1001YI10057215)FROM VOSLOORUS SEBENZA TAXI RANK LOAD, TURN RIGHT INTO SAM SEKOATI STREET, TURN RIGHT INTO BARRY MARIAS STREET AND TURN LEFT INTO N3 , PROCEED STRAIGHT INTO M2 WEST PROCEED OFF RAMP LEFT INTO CLEVELAND DROP OFF, RETURN BACK TO M2 WEST OFF RAMP LEFT INTO BENROSE DROP OFF, RETURN BACK TO M2 WEST PROCEED STRAIGHT AND OFF RAMP LEFT INTO JOE SLOVO DRIVE PROCEED AND TURN LEFT INTO MOSELEY STREET DROP OFF TURN RIGHT INTO END STREET DROP OFF, TURN LEFT INTO JEPPE STREET DROP OFF PROCEED STRAIGHT AND TURN RIGHT INTO KRUIS STREET DROP OFF, TURN RIGHT INTO BEE STREET DROP OFF AND TURN LEFT INTO WANDERERS STREET DROP OFF, TURN RIGHT INTO PLEIN STREET DROP OFF PROCEED STRAIGHT INTO JOHANNESBURG JACK MINCER TAXI RANK DROP OFF AND LOAD. IN RETURN TURN RIGHT INTO PLEIN STREET, TURN RIGHT INTO BANKET STREET, TURN LEFT INTO BREE STREET, TURN LEFT INTO PLEIN STREET, TURN RIGHT INTO BANKET STREET, TURN LEFT INTO BREE STREET, TURN LEFT INTO PLEIN STREET, TURN RIGHT INTO BANKET STREET, TURN RIGHT INTO SIVERWRIGHT AVENUE M2 EAST, RETURN BACK THE SAME ROUTE TO VOSLOORUS TRANSFER TAXI RANK.

7.1.1.2 Vosloorus Taxi Rank (Origin), JOHANNESBURG JACK MINCER TAXI RANK (Destination) -GPEMM(VBDTA)3102A1(10017V1001YI10057216)FROM SEBENZA TAXI RANK LOAD, TURN RIGHT INTO SAM SEKOATI STREET, TURN RIGHT INTO BARRY MARIAS STREET AND TURN LEFT INTO N3 , PROCEED STRAIGHT INTO M2 WEST PROCEED OFF RAMP LEFT INTO CLEVELAND DROP OFF, RETURN BACK TO M2 WEST OFF RAMP LEFT INTO BENROSE DROP OFF, RETURN BACK TO M2 WEST PROCEED STRAIGHT AND OFF RAMP LEFT INTO JOE SLOVO DRIVE PROCEED AND TURN LEFT INTO ANDERSON STREET DROP OFF, TURN RIGHT INTO TROYE STREET DROP OFF, TURN LEFT INTO JEPPE STREET DROP OFF, TURN RIGHT INTO KRUIS STREET DROP OFF, TURN RIGHT INTO BREE STREET DROP OFF AND TURN LEFT INTO WANDERERS STREET DROP OFF, TURN RIGHT INTO PLEIN STREET DROP OFF PROCEED STRAIGHT INTO JOHANNESBURG JACK MINCER TAXI RANK DROP OFF AND LOAD. IN RETURN TURN RIGHT INTO PLEIN STREET, TURN RIGHT INTO BANKET STREET, TURN LEFT INTO BREE

STREET, TURN LEFT INTO END STREET, TURN RIGHT INTO BANKET STREET, TURN LEFT INTO BREE STREET, TURN LEFT INTO END STREET, TURN RIGHT INTO ROCKEY STREET, TURN RIGHT INTO SIVERWRIGHT AVENUE M2 EAST, RETURN BACK THE SAME ROUTE TO VOSLOORUS TRANSFER TAXI RANK.

- 7.1.1.2 VOSLOORUS CORNER MZUKUZA STREET & KUSASA STREET TEMPORARY ALLOCATED TAXI RANK (Origin). JOHANNESBURG JACK MINCER TAXI RANK (Destination) - GPEMM(VBDTA)3103(10022N1001YI10057217)FROM VOSLOORUS CORNER MZUKUZA STREET & KUSASA STREET TEMPORARY ALLOCATED TAXI RANK LOAD. TURN LEFT INTO KUSASA STREET, TURN RIGHT INTO NGUZA STREET, OR PROCEED AND JOIN SAM SEKOATI AVENUE, TURN LEFT SITHOHIMELA STREET, TURN RIGHT INTO SAM SEKOATI AVENUE, TURN RIGHT INTO BARRY MARIAS STREET AND TURN LEFT INTO N3, PROCEED STRAIGHT INTO M2 WEST PROCEED OFF RAMP LEFT INTO CLEVELAND DROP OFF, RETURN BACK TO M2 WEST OFF RAMP LEFT INTO BENROSE DROP OFF. RETURN BACK TO M2 WEST PROCEED STRAIGHT AND OFF RAMP LEFT INTO JOE SLOVO DRIVE PROCEED AND TURN LEFT INTO ANDERSON STREET DROP OFF, TURN RIGHT INTO TROYE STREET DROP OFF, TURN LEFT INTO JEPPE STREET DROP OFF, TURN RIGHT INTO KRUIS STREET DROP OFF, TURN RIGHT INTO BREE STREET DROP OFF AND TURN LEFT INTO WANDERERS STREET DROP OFF, TURN RIGHT INTO PLEIN STREET DROP OFF PROCEED STRAIGHT INTO JOHANNESBURG JACK MINCER TAXI RANK DROP OFF AND LOAD. IN RETURN TURN RIGHT INTO PLEIN STREET, TURN RIGHT INTO BANKET STREET, TURN LEFT INTO BREE STREET, TURN LEFT INTO END STREET, TURN RIGHT INTO ROCKEY STREET, TURN RIGHT INTO SIVERWRIGHT AVENUE M2 EAST, RETURN BACK THE SAME ROUTE TO VOSLOORUS CORNER MZUKUZA STREET & KUSASA STREET TEMPORARY ALLOCATED TAXI RANK.
- 7.1.1.2 VOSLOORUS CORNER MZUKUZA STREET & KUSASA STREET TEMPORARY ALLOCATED TAXI RANK (Origin), JOHANNESBURG JACK MINCER TAXI RANK (Destination) - GPEMM(VBDTA)3103A1(10022N1001Y110057218)FROM VOSLOORUS CORNER MZUKUZA STREET & KUSASA STREET TEMPORARY ALLOCATED TAXI RANK LOAD, TURN LEFT INTO KUSASA STREET, TURN RIGHT INTO NGUZA STREET, OR PROCEED STRAIGHT AND JOIN SAM SEKOATI AVENUE, TURN LEFT INTO SITHOHIMELA STREET, TURN RIGHT INTO SAM SEKOATI AVENUE, TURN RIGHT INTO BARRY MARIAS STREET AND TURN LEFT INTO N3 , PROCEED STRAIGHT INTO M2 WEST PROCEED OFF RAMP LEFT INTO CLEVELAND DROP OFF, RETURN BACK TO M2 WEST OFF RAMP LEFT INTO BENROSE DROP OFF, RETURN BACK TO M2 WEST PROCEED STRAIGHT AND OFF RAMP LEFT INTO JOE SLOVO DRIVE PROCEED AND TURN LEFT, PROCEED STRAIGHT AND OFF RAMP LEFT INTO JOE SLOVO DRIVE PROCEED AND TURN LEFT, PROCEED STRAIGHT AND OFF RAMP LEFT INTO JOE SLOVO DRIVE PROCEED AND TURN LEFT INTO MOSELEY STREET DROP OFF TURN RIGHT INTO END STREET DROP OFF, TURN LEFT INTO JEPPE STREET DROP OFF PROCEED STRAIGHT AND TURN RIGHT INTO KRUIS STREET DROP OFF, TURN RIGHT INTO BREE STREET DROP OFF AND TURN LEFT INTO WANDERERS STREET DROP OFF, TURN RIGHT INTO PLEIN STREET DROP OFF PROCEED STRAIGHT INTO JOHANNESBURG JACK MINCER

## TAXI RANK DROP OFF AND LOAD.

IN RETURN TURN RIGHT INTO PLEIN STREET, TURN RIGHT INTO BANKET STREET, TURN LEFT INTO BREE STREET, TURN LEFT INTO END STREET, TURN RIGHT INTO ROCKEY STREET, TURN RIGHT INTO SIVERWRIGHT AVENUE M2 EAST, RETURN BACK THE SAME ROUTE TO VOSLOORUS TRANSFER TAXI RANK.

7.1.1.2 VOSLOORUS LESEDI TAXI RANK (Origin), JOHANNESBURG JACK MINCER TAXI RANK (Destination) -GPEMM(VBDTA)3104(1002201001YI10057219)FROM VOSLOORUS LESEDI TAXI RANK LOAD, TURN RIGHT INTO MC BOTHA STREET, TURN LEFT INTO MOAGI STREET PROCEED AND JOIN T.P SILUMA DRIVE AND TURN RIGHT INTO BRICKFIELD ROAD AND TURN LEFT INTO N3 WEST PROCEED STRAIGHT INTO M2 WEST PROCEED OFF RAMP LEFT INTO CLEVELAND DROP OFF, RETURN BACK TO M2 WEST OFF RAMP LEFT INTO BENROSE DROP OFF, RETURN BACK TO M2 WEST PROCEED STRAIGHT AND OFF RAMP LEFT INTO JOE SLOVO DRIVE PROCEED AND TURN LEFT, PROCEED STRAIGHT AND OFF RAMP LEFT INTO JOE SLOVO DRIVE PROCEED AND TURN LEFT, PROCEED STRAIGHT AND OFF RAMP LEFT INTO JOE SLOVO DRIVE PROCEED AND TURN LEFT INTO MOSELEY STREET DROP OFF TURN RIGHT INTO END STREET DROP OFF, TURN LEFT INTO JEPPE STREET DROP OFF PROCEED STRAIGHT AND TURN RIGHT INTO KRUIS STREET DROP OFF, TURN RIGHT INTO BREE STREET DROP OFF AND TURN LEFT INTO WANDERERS STREET DROP OFF, TURN RIGHT INTO PLEIN STREET DROP OFF PROCEED STRAIGHT INTO JOHANNESBURG JACK MINCER TAXI RANK DROP OFF AND LOAD.

IN RETURN TURN RIGHT INTO PLEIN STREET, TURN RIGHT INTO BANKET STREET, TURN LEFT INTO BREE STREET, TURN LEFT INTO END STREET, TURN RIGHT INTO ROCKEY STREET, TURN RIGHT INTO SIVERWRIGHT AVENUE M2 EAST, RETURN BACK THE SAME ROUTE TO VOSLOORUS LESEDI TAXI RANK.

7.1.1.3 VOSLOORUS LESEDI TAXI RANK (Origin), JOHANNESBURG JACK MINCER TAXI RANK (Destination) -GPEMM(VBDTA)3104A1(1002201001YI10057220)FROM VOSLOORUS LESEDI TAXI RANK LOAD, TURN RIGHT INTO MC BOTHA STREET, TURN LEFT INTO MOAGI STREET PROCEED AND JOIN T.P SILUMA DRIVE AND TURN RIGHT INTO BRICKFIELD ROAD AND TURN LEFT INTO N3 WEST PROCEED STRAIGHT INTO M2 WEST PROCEED OFF RAMP LEFT INTO CLEVELAND DROP OFF, RETURN BACK TO M2 WEST OFF RAMP LEFT INTO BENROSE DROP OFF, RETURN BACK TO M2 WEST PROCEED STRAIGHT AND OFF RAMP LEFT INTO JOE SLOVO DRIVE PROCEED AND TURN LEFT, PROCEED STRAIGHT AND OFF RAMP LEFT INTO JOE SLOVO DRIVE PROCEED AND TURN LEFT INTO ANDERSON STREET DROP OFF, TURN RIGHT INTO TROYE STREET DROP OFF, TURN LEFT INTO JEPPE STREET DROP OFF, TURN RIGHT INTO TROYE STREET DROP OFF, TURN LEFT INTO JEPPE STREET DROP OFF, TURN RIGHT INTO KUIS STREET DROP OFF, TURN RIGHT INTO BREE STREET DROP OFF AND TURN LEFT INTO WANDERERS STREET DROP OFF, TURN RIGHT INTO PLEIN STREET DROP OFF PROCEED STRAIGHT INTO JOHANNESBURG JACK MINCER TAXI RANK DROP OFF AND LOAD.

IN RETURN TURN RIGHT INTO PLEIN STREET, TURN RIGHT INTO BANKET STREET, TURN LEFT INTO BREE STREET, TURN LEFT INTO END STREET, TURN RIGHT INTO ROCKEY STREET, TURN RIGHT INTO SIVERWRIGHT AVENUE M2 EAST, RETURN BACK THE SAME ROUTE TO VOSLOORUS LESEDI TAXI RANK.

7.1.1.3 VOSLOORUS PHASE 1 NGANU STREET TEMPORARY ALLOCATED TAXI RANK (Origin), JOHANNESBURG JACK MINCER TAXI RANK (Destination) - GPEMM(VBDTA)3105(10022P1001YI10057221)FROM VOSLOORUS PHASE 1 NGANU STREET TEMPORARY ALLOCATED TAXI RANK LOAD, TURN RIGHT INTO NGUNU STREET PROCEED AND TURN RIGHT INTO KHOZA STREET, TURN LEFT INTO ROETS DRIVE PROCEED AND TURN RIGHT INTO KHOZA STREET, TURN LEFT INTO ROETS DRIVE PROCEED AND TURN RIGHT INTO MOAGI STREET PROCEED AND JOIN T.P SILUMA DRIVE AND TURN RIGHT INTO MOAGI STREET PROCEED AND JOIN T.P SILUMA DRIVE AND TURN RIGHT INTO BRICKFIELD ROAD AND TURN LEFT INTO N3 WEST PROCEED STRAIGHT INTO M2 WEST PROCEED OFF RAMP LEFT INTO CLEVELAND DROP OFF, RETURN BACK TO M2 WEST OFF RAMP LEFT INTO BENROSE DROP OFF, RETURN BACK TO M2 WEST PROCEED STRAIGHT AND OFF RAMP LEFT INTO JOE SLOVO DRIVE PROCEED AND TURN LEFT, PROCEED STRAIGHT AND OFF RAMP LEFT INTO JOE SLOVO DRIVE PROCEED AND TURN LEFT, PROCEED STRAIGHT AND OFF RAMP LEFT INTO JOE SLOVO DRIVE PROCEED AND TURN LEFT. INTO MOSELEY STREET DROP OFF TURN RIGHT INTO END STREET DROP OFF, TURN RIGHT INTO BREE STREET DROP OFF AND TURN RIGHT INTO KRUIS STREET DROP OFF, TURN RIGHT INTO BREE STREET DROP OFF AND TURN LEFT INTO JOHANNESBURG JACK MINCER TAXI RANK DROP OFF AND LOAD.

IN RETURN TURN RIGHT INTO PLEIN STREET, TURN RIGHT INTO BANKET STREET, TURN LEFT INTO BREE STREET, TURN LEFT INTO END STREET, TURN RIGHT INTO ROCKEY STREET, TURN RIGHT INTO SIVERWRIGHT AVENUE M2 EAST, RETURN BACK THE SAME ROUTE TO VOSLOORUS LESEDI TAXI RANK.

7.1.1.3 VOSLOORUS PHASE 1 NGANU STREET TEMPORARY ALLOCATED TAXI RANK (Origin), JOHANNESBURG JACK MINCER TAXI RANK (Destination) - GPEMM(VBDTA)3105A1(10022P1001YI10057222)FROM VOSLOORUS PHASE 1 NGANU STREET TEMPORARY ALLOCATED TAXI RANK LOAD, , TURN RIGHT INTO NGUNU STREET PROCEED AND TURN RIGHT INTO KHOZA STREET, TURN LEFT INTO ROETS DRIVE PROCEED AND TURN RIGHT INTO MOAGI STREET PROCEED AND JOIN T.P SILUMA DRIVE AND TURN RIGHT INTO BRICKFIELD ROAD AND TURN LEFT INTO N3 WEST PROCEED STRAIGHT INTO M2 WEST PROCEED OFF RAMP LEFT INTO CLEVELAND DROP OFF, RETURN BACK TO M2 WEST OFF RAMP LEFT INTO BENROSE DROP OFF, RETURN BACK TO M2 WEST PROCEED STRAIGHT AND OFF RAMP LEFT INTO JOE SLOVO DRIVE PROCEED AND TURN LEFT, PROCEED STRAIGHT AND OFF RAMP LEFT INTO JOE SLOVO DRIVE PROCEED AND TURN LEFT, PROCEED STRAIGHT AND OFF RAMP LEFT INTO JOE SLOVO DRIVE PROCEED AND TURN LEFT, INTO ANDERSON STREET DROP OFF, TURN RIGHT INTO TROYE STREET DROP OFF, TURN LEFT INTO JEPPE STREET DROP OFF, TURN RIGHT INTO KRUIS STREET DROP OFF, TURN RIGHT INTO BREE STREET DROP OFF AND TURN LEFT INTO WANDERERS STREET DROP OFF, TURN RIGHT

INTO PLEIN STREET DROP OFF PROCEED STRAIGHT INTO JOHANNESBURG JACK MINCER TAXI RANK DROP OFF AND LOAD.

IN RETURN TURN RIGHT INTO PLEIN STREET, TURN RIGHT INTO BANKET STREET, TURN LEFT INTO BREE STREET, TURN LEFT INTO END STREET, TURN RIGHT INTO ROCKEY STREET, TURN RIGHT INTO SIVERWRIGHT AVENUE M2 EAST, RETURN BACK THE SAME ROUTE TO VOSLOORUS PHASE 1 NGANU STREET TEMPORARY ALLOCATED TAXI RANK.

7.1.1.3 VOSLOORUS TRANSFER TAXI RANK (Origin), JOHANNESBURG JACK MINCER TAXI RANK (Destination) -GPEMM(VBDTA)3106(10010V1001YI10057223)FROM VOSLOORUS TRANSFER TAXI RANK LOAD,PROCEED STRAIGHT INTO N3,PROCEED STRAIGHT AND JOIN M2,PROCEED STRAIGHT AND TURN RIGHT INTO REFINERY ROAD,TURN LEFT INTO PARK STREET,PROCEED STRAIGHT INTO JACK STREET,PROCEED STRAIGHT AND TURN RIGHT INTO RAILWAY STREET,TURN LEFT INTO PLANTATION STREET DROP OFF AND LOAD.

RETURN ROUTE: FROM TAXI RANK PROCEED STRAIGHT INTO PLANTATION STREET, TURN RIGHT INTO PARK ROAD, PROCEED STRAIGHT INTO JACK STREET AND RETURN BACK SAME ROUTE TO VOSLOORUS TRANSFER TAXI RANK.

7.1.1.3 DUNSWART STATION TAXI RANK (Origin), ELANDSFONTEIN STATION TAXI RANK (Destination) -GPEMM(VBDTA)3107(1001JS1000IP00057224)FROM DUNSWART TAXI RANK LOAD,TURN LEFT INTO MAIN REEF ROAD,PROCEED STRAIGHT INTO CASON ROAD, PROCEED STRAIGHT AND PASS ANGELO AND LILLIANTON,PROCEED STRAIGHT INTO KNIGHTS HOSPITAL DROP OFF AND LOAD,TURN LEFT INTO MAIN STREET,PROCEED STRAIGHT AND PASS WITFIELD INDUSTRIA,PROCEED STRAIGHT INTO N12,TURN LEFT INTO JET PARK ROAD,TURN RIGHT INTO JET PARK ROAD,PROCEED STRAIGHT INTO ELANDSFONTEIN TAXI RANK DROP OFF AND LOAD AND RETURN BACK SAME ROUTE TO DUNSWART TAXI RANK.

ALTERNATIVE RETURN ROUTE:FROM ELANDSFONTEIN TAXI RANK,PROCEED STRAIGHT INTO J.P.ROAD,TURN RIGHT INTO GRIFFITHS ROAD,TURN LEFT INTO JONES ROAD,PROCEED STRAIGHT AND PASS E MPERORS PALACE DROP OFF AND LOAD,RETURN BACK TO JONES ROAD,TURN RIGHT INTO JONES ROAD,TURN LEFT INTO SPRINGBOK ROAD DROP OFF A AND LOAD,TURN LEFT INTO YALDWYN ROAD DROP OFF AND LOAD,PROCEED STRAIGHT INTO RICH ROAD,TUR LEFT INTO ATLAS ROAD,TURN RIGHT IN TO MERCURY STREET,PASS FINCH STREET,PROCEED STRAIGHT AN D TURN LEFT INTO VERNUS STREET,TURN LEFT INTO REIER STREET DROP OFF AND LOAD,TURN RIGHT INTO ATLAS VILLE TAXI RANK DROP OFF AND LOAD,TURN RIGHT INTO FINCH STREET.PROCEED STRAIGHT INTO ELIZABETH ROAD,PROCEED STRAIGHT INTO BARTLET ROAD,PASS THE FOLLOWING TOWNS: BEYERS PARK,IMPALA PARK,TURN LEFT INTO DOMEHL ROAD,PROCEED STRAIGHT AND TURN RIGHT INTO SKEW ROAD,TURN LEFT INTO DAUL SMITH ROAD,TURN RIGHT INTO ATLAS ROAD,TURN LEFT INTO COMMISIONER STREET,TURN RIGHT INTO CASON STREET INTO MAIN REEF ROAD INTO DUNSWART TAXI RANK.

- 7.1.1.3 DUNSWART STATION TAXI RANK (Origin), ELANDSFONTEIN STATION TAXI RANK (Destination) GPEMM (VBDTA)3107(1001JS1000IP00057225)FROM DUNSWART TAXI RANK LOAD, TURN LEFT INTO MAIN REEF ROAD, PROCEED STRAIGHT INTO CASON ROAD, TURN RIGHT INTO PRETORIA ROAD, PROCEED STRAIGHT INTO JET PARK ROAD, TURN RIGHT INTO JET PARK ROAD, TURN LEFT INTO JET PARK ROAD, INTO ELANDSFONTEIN TAXI RANK DROP OFF AND LOAD, AND RETURN BACK SAME ROUTE TO DUNSWART TAXI RANK.
- 7.1.1.3 DUNSWART STATION TAXI RANK (Origin), ELANDSFONTEIN STATION TAXI RANK (Destination) GPEMM (VBDTA)3107A1(1001JS1000IP00057226)FROM DUNSWART TAXI RANK LOAD,TURN LEFT INTO MAIN REEF ROAD,PROCEED STRAIGHT INTO CASON ROAD,TURN RIGHT INTO PRETORIA ROAD, PROCEED STRAIGHT INTO JET PARK ROAD,TURN RIGHT INTO JET PARK ROAD,TURN LEFT INTO JET PARK ROAD,INTO ELANDSFONTEIN TAXI RANK DROP OFF AND LOAD,AND RETURN BACK SAME ROUTE TO DUNSWART TAXI RANK.
- 7.1.1.3 MAILULA TAXI RANK(VOSLOORUS) (Origin), BOKSBURG TOWN MARKET TAXI RANK (Destination) GPEMM (VBDTA)3111(10022Q1001NW00057227)FROM VOSLOORUS MAILULA TAXI RANK LOAD, TURN RIGHT INTO ROETS DRIVE, TURN LEFT INTO MOAGI STREET,TURN RIGHT INTO GAMPU STREET,TURN RIGHT INTO MABASO STREET,PROCEED STRAIGHT AND JOIN M.C. BOTHA DRIVE,PROCEED STRAIGHT AND JOIN BARRY MARAIS DRIVE,TURN RIGHT INTO OLD HEIDELBURG ROAD,TURN LEFT INTO HEIDELBURG ROAD,PROCEED STRAIGHT AND PASS VEGIELAND DROP OFF AND LOAD,TURN RIGHT INTO NORTH BOUNDARY ROAD,TURN RIGHT INTO AGULHAAS STREET,PASS GROENEVALE AND KLIPOORTJIE DROP OFF AND LOAD,TURN LEFT INTO RONDEBULT DROP OFF AND LOAD, PROCEED STRAIGHT AND OFF RAMP INTO M46,TURN LEFT INTO COMMISSIONER STREET INTO EAST RAND STATION DROP OFF AND LOAD,RETURN BACK TO COMMISSIONER STREET,TURN LEFT INTO RISSIK STREET,PROCEED STRAIGHT INTO COMET ROAD,PROCED STRAIGHT AND TURN RIGHT INTO RONDEBULT ROAD,PROCEED STRAIGHT AND TURN LEFT INTO RONDEBULT DROP OFF AND LOAD,PROCEED STRAIGHT INTO COMET ROAD,PROCED STRAIGHT AND TURN RIGHT INTO RONDEBULT ROAD,PROCEED STRAIGHT INTO COMET ROAD,PROCED STRAIGHT AND TURN RIGHT INTO RONDEBULT ROAD,PROCEED STRAIGHT INTO COMET ROAD,PROCED STRAIGHT AND TURN RIGHT INTO RONDEBULT ROAD,PROCEED STRAIGHT INTO COMET ROAD,PROCED STRAIGHT AND TURN RIGHT INTO RONDEBULT ROAD,PROCEED STRAIGHT INTO COMET ROAD,PROCED STRAIGHT AND TURN RIGHT INTO RONDEBULT ROAD,PROCEED STRAIGHT INTO EAST RAND MALL DROP OFF AND LOAD,TURN

RIGHT INTO NORTH RAND ROAD, PROCEED STRAIGHT AND TURN RIGHT INTO PRITCHARD STREET, PROCEED STRAIGHT AND TURN RIUGHT INTO LEEWPOORT STREET, TURN LEFT INTO PRETORIA ROAD, TURN LEFT INTO ADDERLEY ROAD INTO BOKSBURG TAXI RANK DROP OFF AND LOAD AND RETURN BACK SAME ROUTE TO MAILULA TAXI RANK (VOSLOORUS).

- 7.1.1.3 VOSLOORUS TRANSFER TAXI RANK (Origin), BOKSBURG TOWN MARKET TAXI RANK (Destination) GPEMM (VBDTA)3111 A1(10010V1001NW00057228)FROM VOSLOORUS TRANSFER TAXI RANK LOAD,PROCEED STRAIGHT INTO BARRY MARAIS DRIVE,TURN LEFT INTO VILLA LIZA DROP OFF AND LOAD ALONG THE ROUTE,PROCEED STRAIGHT INTO DAWN PARK DROP OFF AND LOAD ALONG THE ROUTE,TURN LEFT INTO RONDEBULT,TURN RIGHT INTO KING FISHER STREET,PROCEED STRAIGHT AND PASS SUNWARD PARK HOSPITAL DROP OFF AND LOAD ALONG THE ROUTE ,TURN LEFT INTO TRICHART STREET, PROCEED STRAIGHT AND PASS PARK RAND DROP OFF AND LOAD,TURN LEFT INTO ADDERLEY ROAD INTO BOKSBURG TAXI RANK DROP OFF AND LOAD AND RETURN BACK SAME ROUTE TO VOSLOORUS TAXI RANK.
- 7.1.1.3 VOSLOORUS TRANSFER TAXI RANK (Origin), DUNSWART STATION TAXI RANK (Destination) GPEMM (VBDTA)3113(10010V1001JS00057229)FROM VOSLOORUS TRANSFER TAXI RANK LOAD,PROCEED STRAIGHT INTO BARRY MARAIS ROAD,PROCEED STRAIGHT INTO OLD HEIDELBURG ROAD DROP OFF AND LOAD,PROCEED STRAIGHT WITH BARRY MARAIS DRIVE,TO VILLA LIZA DROP OFF AND LOAD,PROCEED STRAIGHT INTO DAWN PARK DROP OFF AND LOAD,PROCEED STRAIGHT INTO HOLOMISA DROP OFF AND LOAD,PROCEED STRAIGHT INTO BOKSBURG PRISON DROP OFF AND LOAD,PROCEED STRAIGHT INTO VAN DYK ROAD,PROCEED STRAIGHT INTO ATLAS ROAD,PROCEED STRAIGHT INTO PAUL SMITH ROAD,PROCEED STRAIGHT INTO INDUSTRIAL SITE DROP OFF AND LOAD,TURN LEFT INTO 14TH AVENUE,TURN LEFT INTO MAIN REEF ROAD,INTO DUNSWART STATION TAXI RANK DROP OFF AND LOAD.
- 7.1.1.4 VOSLOORUS TRANSFER TAXI RANK (Origin), DUNSWART STATION TAXI RANK (Destination) GPEMM (VBDTA)3113 A1(10010V1001JS00057230)FROM VOSLOORUS TRANSFER TAXI RANK LOAD,PROCEED STRAIGHT INTO BARRY MARAIS ROAD,PROCEED STRAIGHT INTO OLD HEIDELBURG ROAD DROP OFF AND LOAD,PROCEED STRAIGHT WITH BARRY MARAIS DRIVE,TO VILLA LIZA DROP OFF AND LOAD,PROCEED STRAIGHT INTO DAWN PARK DROPOFF AND LOAD,PROCEED STRAIGHT INTO HOLOMISA DROP OFF AND LOAD,PROCEED STRAIGHT INTO DAWN PARK DROPOFF AND LOAD,PROCEED STRAIGHT INTO BOKSBURG PRISON DROP OFF AND LOAD,PROCEED STRAIGHT INTO VAN DYK ROAD, TURN LEFT INTO BAKPAN ROAD,TURN RIGHT INTO COMMISSIONER STREET INTO LEVER BROTHERS DROP OFF AND LOAD,PASS COLGATE PALMOLIVE,PROCEED STRAIGHT AND TURN LEFT INTO MAIN REEF ROAD INTO DUNSWART STATION TAXI RANK DROP OFF AND LOAD AND RETURN BACK SAME ROUTE TO VOSLOORUS TRANSFER TAXI RANK.
- 7.1.1.4 DUNSWART STATION TAXI RANK (Origin), KEMPTON PARK STATION TAXI RANK (Destination) -GPEMM(VBDTA)3114(1001JS1001K600057231)FROM DUNSWART TAXI RANK LOAD, TURN LEFT INTO MAIN REEFR ROAD, PROCEED STRAIGHT INTO CASON ROAD, PROCEED STRAIGHT AN DTUR RIGHT INTO RIETFONTEIN ROAD, PROCFEED TRAIGHT INTO R21, OFF RAMP INTO GRIFFITHS ROAD, TURNN RIGHT INTO GRIFFITHS ROAD, TURN LEFT INTO JONES ROAD, PROCEED STRAIGHT AND PASS EMPERORS PALACE DROP OFF AND LOAD, TURN RIGHT INTO PRETORIA ROAD, PROCEED STRAIGHT INTO RHODES FIELD DROP OFF AND LOAD, TURN LEFT INTO KEMPTON PARK STATION TAXI RANK DROP OFF AND LOAD AND RETURN BACK SAME ROUTE TO DUNSWART TAXI RANK.

ALTERNATIVE RETURN ROUTE: FROM TAXI RANK TURN LEFT INTO PRETORIA ROAD, TURN RIGHT INTO CENTRAL AVENUE, TURN RIGHT INTO LANGENHOVEN ROAD, TURN LEFT INTO ALBETROS STREET, PROCEED STRAIGHT AND OFF RAMP INTO R23 BENONI ROAD, TURN RIGHT INTO ATLAS ROAD, PROCEED STRAIGHT INTO M43, TURN LEFT INTO COMMISSIONER STREET, TURN RIGHT INTO MAIN REEF ROAD INTO DUNSWART TAXI RANK.

7.1.1.4 ZONKIZIZWE EXTENSION 2 (SUNRISE) (Origin), GERMISTON STATION MAIN TAXI RANK (Destination) -GPEMM(VBDTA)3115(10022R1001N300057232)FROM ZONKIZIZWE EXTENSION 2(SUNRISE) TEMPORARY ALLOCATED TAXI RANK LOAD,PROCEED STRAIGHT INTO KHOTSO STREET,TURN LEFT INTO MERCURY STREET AND VERNUS STREET DROP OFF AND LOAD,PROCEED STRAIGHT INTO BIERMAN STREET,PROCEED STRAIGHT AND JOIN BRICKFIELD ROAD,PROCEED STRAIGHT AND JOIN LEONDALE ROAD DROP OFF AND LOAD,PROCEED STRAIGHT AND JOIN OSBORN ROAD DROP OFF AND LOAD,TURN LEFT INTO ROSSOUW STREET,PROCEED STRAIGHT AND JOIN WADEVILLE ROAD,TURN LEFT INTO DAVIDSON STREET,PRPOCEED STRAIGHT AND TURN LEFT INTO DEKEMA STREET,PROCEED STRAIGHT AND TURN LEFT INTO OSBORN STREET,PROCEED STRAIGHT AND JOIN OLIVIER ROAD,PROCEED STRAIGHT INTO VOORTREKKER STREET,TURN LEFT INTO ELSBURG ROAD DROP OFF AND LOAD,PROCEED STRAIGHT INTO MEYER STREET DROP OFF AND LOAD,TURN RIGHT INTO JACK STREET DROP OFF AND LOAD,PROCEED STRAIGHT AND JOIN PARK,TURN RIGHT INTO RAILWAY STREET TURN LEFT INTO GERMISTON STATION TAXI RANK DROP OFF AND LOAD.

RETURN ROUTE: FROM THE TAXI RANK TURN RIGHT INTO PLANTATION ROAD, TURN LEFT INTO RAILWAY STREET,TURN RIGHT INTO LINTON JONES,TURN LEFT INTO VICTORIA STREET,TURN LEFT INTO ELSBURG AND RETURN BACK THE SAME ROUTE TO ZONKIZIZWE EXTENION 2 (SUNRISE) TEMPORARY ALLOCATED TAXI

## RANK.

- 7.1.1.4 VOSLOORUS TRANSFER TAXI RANK (Origin), ALBERTON TAXI RANK (Destination) -
  - GPEMM(VBDTA)3116(10010V10010U00057233)FROM VOSLOORUS TRANSFER TAXI RANK LOAD, PROCEED STRAIGHT INTO N3,PROCEED STRAIGHT AND OFF RAMP INTO GREY AVENUE,TURN LEFT INTO KRITZINGER ROAD,PROCEED STRAIGHT AND TURN RIGHT INTO KRITZINGER ROAD DROP OFF AND LOAD,TURN RIGHT INTO BLOWTALP STREET,PROCEED STRAIGHT AND TURN LEFT INTO RADIO ROAD DROP OFF AND LOAD,TURN RIGHT INTO ANDRIES PRETORIUS ROAD DROP OFF AND LOAD,TURN LEFT INTO 2ND AVENUE DROP OFF AND LOAD,TURN RIGHT INTO HENDRICK POT GIETER DROP OFF AND LOAD,TURN LEFT INTO 7TH STREET,PROCEED STRAIGHT AND JOIN REDRUTHN STREET DROP OFF AND LOAD,TURN LEFT INTO CLINTON ROAD,PROCEED STRAIGHT INTO SHOPRITE DROP OFF AND LOAD,PROCEEE TRAIGHT INTO CLINTON DROP OFF AND LOAD,TURN RIGHT INTO RINGPAD WEG,TURN LEFT INTO HELSTON ROAD,TURN RIGHT INTO VOORTREKKER STREET,TURN LEFT INTO RING ROAD EAST INTO ALBERTON TAXI RANK DROP OFF AND LOAD.

RETURN ROUTE: FROM TAXI RANK TURN LEFT INTO PADSTOW STREET, TURN LEFT INTO VOORTREKKER STREET, TURN RIGHT INTO RING ROAD EAST, TURN LEFT INTO HEIDELBURG ROAD, PROCEED STRAIGHT AND OFF RAMP INTO N3, OFF RAMP INTO VOSLOORUS, TURN RIGHT INTO BARRY MARAIS DRIVE INTO VOSLOORUS TRANSFER TAXI RANK.

ALTERNATIVE RETURN ROUTE:FROM TAXI RANK RETURN UNTIL BARRY MARAIS DRIVE,TURN RIGHT INTO M.C. BOTHA DRIVE, TURN LEFT INTO SAM SEKOATI DRIVE, TURN RIGHT INTO MASIANOKE STREET,PROCEED STRAIGHT AND PASS KINGDOM HALL,PROCEED TRAIGHT AND TURN LEFT INTO MOAGI STREET,PROCEED STRAIGHT AND TURN RIGHT INTO ROETS DRIVE DROP OFF AND LOAD,PROCEED STRAIGHT AND TURN RIGHT INTO DIBETSO STREET DROP OFF AND LOAD,TURN LEFT INTO MOAGI STREET,TURN RIGHT INTO HATTINGH DRIVE,TURN LEFT INTO M.C.BOTHA DRIVE INTO VOSLOORUS TRANSFER TAXI RANK DROP OFF AND LOAD.

7.1.1.4 VOSLOORUS TRANSFER TAXI RANK (Origin), ALBERTON TAXI RANK (Destination) - GPEMM(VBDTA)3116 A1(10010V10010U00057234)FROM VOSLOORUS TRANSFER TAXI RANK LOAD, PROCEED STRAIGHT INTO N3,OFF RAMP INTO HEIDELBURG ROAD,TURN RIGHT INTO HEIDELBURG ROAD ,TURN LEFT INTO VEREENIGING ROAD,TURN RIGHT INTO ANDRE MARIUS STREET,PROCEED STRAIGHT AND JOIN BOSWORTH STREET DROP OFF AND LOAD,TURN RIGHT INTO POT GIETER STREET DROP OFF AND LOAD,TURN RIGHT INTO DAN JACOBS STREET,TURN LEFT INTO VEREENIGING ROAD,TURN LEFT INTO HEIDELBURGB ROAD,TURN RIGHT INTO VOORTREKKER STREET,TURN RIGHT INTO RING ROAD EAST,INTO ALBERTON TAXI RANK DROP OFF AND LOAD AND RETURN BACK SAME ROUTE TO VOSLOORUS TRANSFER TAXI RANK.

ALTERNATIVE RETURN ROUTE: FROM TAXI RANK TURN LEFT INTO PADSTOW STREET, TURN LEFT INTO VOORTREKKER STREET, TURN RIGHT INTO RING ROAD EAS, TURN LEFT INTO HEIDELBURG ROAD, PROCEED STRAIGHT AND PASS LEONDALE, ROODEKOP, TURN RIGHT INTO OLD HEIDELBURG ROAD, TURN RIGHT INTO LEONDALE ROAD, TURN RIGHT INTO BRINKFIELD STREET, TURN LEFT INTO MOAGI STREET, INTO SPRUITVIEW SHOPPING COMPLEX DROP OFF AND LOAD, TURN LEFT INTO NOMBHELA DRIVE, PROCEED STRAIGHT AND TURN LEFT INTO M.C. BOTHA DRIVE INTO VOSLOORUS TRANSFRER TAXI RANK DROP OFF AND LOAD.

7.1.1.4 VOSLOORUS TRANSFER TAXI RANK (Origin), GERMISTON STATION MAIN TAXI RANK (Destination) -GPEMM(VBDTA)3117(10010V1001N300057235)FROM VOSLOORUS TRANSFER TAXI RANK LOAD, TURN RIGHT INTO BARRY MARAIS STREET, TURN RIGHT INTO OLD HEIDELBURG ROAD, TURN LEFT INTO HEIDELBURG ROAD, PROCEEED STRAIGHT INTO PLANTATION FARM DROP OFF AND LOAD, PROCEED STRAIGHT AND PASS RONDEBULT SCHOOL DROP OFF AND LOAD, PROCEED STRAIGHT INTO VEGIELAND DROP OFF AND LOAD, PROCEED STRAIGHT INTO ELSPARK PICK'N PAY DROP OFF AND LOAD, PROCEED STRAIGHT INTO GRACELAND DROP OFF AND LOAD, PROCEED STRAIGHT AND TURN LEFT INTO BURG ROAD, TURN RIGHT INTO VOORTREKKER STREET, TURN RIGHT INTO VOORTRELKKER STREET, PROCEED STRAIGHT AND PASS ELISBSURG STATION DROP OFF AND LOAD, TURN LEFT INTO ELSBURG ROAD, PROCEED STRAIGHT AND PASS PARK HILL, PROCEED STRAIGHT AND JOIN PRESIDENT STREET, PROCEED STRAIGHT AND JOIN MEYER STREET DROP OFF AND LOAD, PROCEED STRAIGHT AND JOIN JACK STREET DROP OFF, TURN RIGHT INTO RAILWAY STREET, TURN LEFT INTO PLANTATION STREET INTO GERMISTON STATION TAXI RANK DROP OFF AND LOAD.

RETURN ROUTE: FROM THE TAXI RANK, TURN LEFT INTO RAILWAY STREET, TURN LEFT INTO LINTON JONES STREET, PROCEED STRAIGHT AND JOIN LOWER STREET, TURN RIGHT INTO ELBURG ROAD, TURN LEFT INTO HEIDELBURG ROAD AND RETURN BACK SAME ROUTE TO VOSLOORUS TRANSFER TAXI RANK.

7.1.1.4 MAILULA TAXI RANK(VOSLOORUS) (Origin), GERMISTON STATION MAIN TAXI RANK (Destination) -GPEMM(VBDTA)3118(10022Q1001N300057236)FROM MAILULA TAXI RANK LOAD, TURN LEFT INTO MAHOOADISA ROAD, TURN RIGHT INTO BIERMAN STREET, PROCEEED STRAIGHT INTO BRINKFIELD STREET, PROCEED STRAIGHT INTO LEONDALE ROAD, PROCEED STRAIGHT AND TURN LEFT INTO OLD HEIDELBURG ROAD, TURN RIGHT INTO VAN DYK ROAD, TURN LEFT INTO OSBORN ROAD, PROCEED STRAIGHT INTO OLIVER STREET DROP OFF, PROCEED STRAIGHT INTO VOORTREKKER STREET, TURN LEFT INTO ELIBURG ROAD, PROCEED STRAIGHT INTO PRESIDENT STREET, TURN LEFT INTO MEYER STREET DROP OFF, TURN RIGHT INTO JACK STREET, TURN RIGHT INTO RAILWAY STREET, TURN LEFT INTO PLANTATION

STREET INTO GERMISTON STATION TAXI RANK DROP OFF AND LOAD AND RETURN BACK SAME ROUTE TO MAILULA TAXI RANK.

- 7.1.1.4 VOSLOORUS LESEDI TAXI RANK (Origin), GERMISTON STATION MAIN TAXI RANK (Destination) -GPEMM(VBDTA)3119(1002201001N300057237)FROM VOSLOORUS LESEDI TAXI RANK LOAD, TURN RIGHT INTO M.C BOTHA ROAD,PROCEED STRAIGHT AND JOIN BARRY MARAIS, TURN LEFT INTO OLD HEIDELBERG ROAD, PROCEED STRAIGHT AND TURN RIGHT TO VAN DYK ROAD, TURN LEFT INTO OSBORN STREET, PROCEED STRAIGHT INTO OLIVER STREET DROP OFF, PROCEED STRAIGHT INTO VOORTREKKER STREET, TURN LEFT INTO ELISBURG ROAD,PROCEED STRAIGHT INTO PRESIDENT STREET,TURN LEFT INTO MEYER STREET DROP OFF,TURN RIGHT INTO JACK STREET,TURN RIGHT INTO RAILWAY STREET,TURN LEFT INTO PLANTATION STREET INTO GERMISTON STATION TAXI RANK DROP OFF AND LOAD AND RETURN BACK SAME ROUTE TO VOSLOORUS LESEDI TAXI RANK.
- 7.1.1.4 SPRUITVIEW SHOPPING CENTRE (Origin), GERMISTON STATION MAIN TAXI RANK (Destination) -GPEMM(VBDTA)3120(1001US1001N300057238)FROM SPRUITVIEW SHOPPING COMPLEX TAXI RANK LOAD,TURN RIGHT INTO MOAGI STREET,TURN RIGHT INTO BRICKFIELD STREET,PROCEED STRAIGHT INTO LEONDALE ROAD,PROCEED STRAIGHT AND PASS PHUMULA, PROCEED STRAIGHT INTO OSBORN ROAD, PROCEED STRAIGHT INTO OLIVIER STREET,PROCEED STRAIGHT INTO VOORTREKKER STREET,PROCEED STRAIGHT INTO TURN LEFT INTO ELSBURG ROAD,PROCEED STRAIGHT AND PASS PARK HILL,PROCEED STRAIGHT AND JOIN PRESIDENT STREET,PROCEED STRAIGHT AND JOIN MEYER STREET DROP OFF AND LOAD,PROCEED STRAIGHT AND JOIN JACK STREET DROP OFF,TURN RIGHT INTO RAILWAY STREET,TURN LEFT INTO PLANTATION STREET INTO GERMISTON STATION TAXI RANK DROP OFF AND LOAD. RETURN ROUTE: FROM THE TAXI RANK,TURN LEFT INTO RAILWAY STREET,TURN LEFT INTO LINTON JONES STREET,PROCEED STRAIGHT AND JOIN LOWER STREET,TURN RIGHT INTO ELBURG ROAD, TURN LEFT INTO HEIDELBURG ROAD AND RETURN BACK AME ROUTE TO SPRUITVIEW SHOPPING COMPLEX TAXI RANK.
- 7.1.1.4 PHUMULA TEMPORARY ALLOCATED TAXI RANK (Origin), JOHANNESBURG JACK MINCER TAXI RANK (Destination) - GPEMM(VBDTA)3121(10022S1001YI10057239)FROM PHUMULA TEMPORARY ALLOCATED TAXI RANK LOAD,TURN LEFT INTO OLD HEIDELBURG ROAD,PROCEED STRAIGHT AND PASS ROODEKOP DROP OFF,PROCEED STRAIGHT AND TURN RIGHT INTO N3,PROCEED STRAIGHT INTO M2 WEST,TURN LOEFT INTO JOE SLOVO DRIVE,TURN LEFT INTO SIMMET STREET DROP OFF,PROCEED STRAIGHT INTO JEPPE STREET DROP OFF,TURN RIGHT INTO KRUIS STREET DROP OFF,TURN RIGHT INTO WANDERERS STREET DROP OFF,TURN RIGHT INTO PLEIN STREET DROP OFF,TURN RIGHT INTO KLEIN STREET DROP OFF,TURN LEFT INTO BREE STREET DROP OFF,TURN RIGHT INTO JACK MINCER TAXI RANK DROP OFF AND LOAD AND RETURN BACK SAME ROUTE TO PHUMULA TEMPORARY ALLOCATED TAXI RANK.
- 7.1.1.5 DUNSWART STATION TAXI RANK (Origin), Malandela(Tsakane) (Malandela) (Destination) -GPEMM(VBDTA)3122(1001JS1000O900057240)FROM DUNSWART STATION TAXI RANK LOAD, TURNN RIGHT INTO MAINREEF ROAD, TURN LEFT INTO COMMISSIONER STREE, TURN LEFT INTO ATLAS STREET, PROCEED STRAIGHT INTO VAN DYK ROAD, TURN LEFT INTO JUBILLEE ROAD, PROCEED STRAIGHT INTO LOUW STREET, PROCEED STRAIGHT INTO R554 BRAKPAN ROAD, PROCEED STRAIGHT INTO CARNIVAL CITY DROP OFF AND LOAD, TURN RIGHT INTO HEIDELBURG ROAD, PROCEED STRAIGHT AND PASS DALPARK EXT.1 DROP OFF AND LOAD, PROCEED STRAIGHT INTO HEIDELBURG ROAD, TURN LEFT INTO GELUKSDAL ROAD DROP OFF AND LOAD, TURN RIGHT INTO 12TH STREET, PROCEED STRAIGHT AND JOIN ZULU STREET, TURN LEFT INTO MALANDELA STREET, TURN LEFT INTO MHLAMBE STREET, INTO MALANDELA TAXI RANK DROP OFF AND LOAD AND RETURN BACK SAME ROUTE TO DUNSWART TAXI RANK.
- 7.1.1.5 DUNSWART STATION TAXI RANK (Origin), DUDUZA TAXI RANK BAY NO.803 (Destination) -GPEMM(VBDTA)3122A1(1001JS1001V800057241)FROM DUNSWART STATION TAXI RANK LOAD, TURN RIGHT INTO MAIN REEF ROAD, TURN LEFT INTO COMMISSIONER STREE, TURN LEFT INTO ATLAS STREET, PROCEED STRAIGHT INTO VAN DYK ROAD, TURN LEFT INTO JUBILLEE ROAD, PROCEED STRAIGHT AND PASS CARNIVAL MALL DROP OFF AND LOAD, TURN RIGHT INTO HEIDELBURG ROAD, TURN LEFT INTO GELUKSDAL ROAD DROP OFF AND LOAD, TURN RIGHT INTO 12TH STREET, PROCEED STRAIGHT AND JOIN ZULU STREET, TURN LEFT INTO MALANDELA STREET DROP OFF AND LOAD, TURN LEFT INTO NDABEZITHA STRAIGHT DROP OFF AND LOAD, PROCEED STRAIGHT INTO DUDUZA TAXI RANJK DROP OFF AND LOAD. RETURN ROUTE: FROM TAXI RANK TURN LEFT INTO VLAKFONTEIN ROAD, PROCEED STRAIGHT INTO 12TH STREET, PROCEED STRAIGHT AND TURN LEFT INTO VLAKFONTEIN ROAD, PROCEED STRAIGHT INTO 12TH STREET, PROCEED STRAIGHT AND TURN LEFT INTO SPRINGS ROAD, TURN RIGHT INTO R23 BENONI, TURN LEFT INTO JUBILEE STREET AND RETURN SAME ROUTE TO DUNSWART TAXI RANK.
- 7.1.1.5 VALELISA TEMPORARY ALLOCATED TAXI RANK(DAWN PARK) (Origin), GERMISTON STATION MAIN TAXI RANK (Destination) - GPEMM(VBDTA)3123(10022T1001N300057242)FROM VALELISA TEMPORARY ALLOCATED TAXI RANK LOAD,PROCEED STRAIGHT INTO LAMA STREET,TURN RIGHT INTO WATERBUCK STREET,TURN RIGHT INTO ELEPHANT STREET,TURN LEFT INTO PATRIDGE STREET,PROCEED STRAIGHT INTO DAWN PARK TAXI RANK LOAD,RETURN BACK TO PATRIDGE STREET,TURN LEFT INTO BARRY MARAIS STREET,PROCEED

STRAIGHT AND PASS HOLOMISA, TURN LEFT INTO EAST CENTRAL ROAD, PRO CEED STRAIGHT AND PASS WINDMILL PARK, TURN RIGHT INTO RONDEBULT ROAD, TURN LEFT INTO VAN DYK ROAD, PROCEED STRAIGHT AND TURN RIGHT INTO OLD HEIDELBURG ROAD, PROCEED STRAIGHT INTO ELSPARK PICK'N PAY DROP OFF AND LOAD, PROCEED STRAIGHT INTO GRACELAND DROP OFF AND LOAD, PROCEED STRAIGHT AND TURN LEFT INTO BURG ROAD, TURN RIGHT INTO VOORTREKKER STREET, TURN RIGHT INTO VOORTREKKER STREET, PROCEED STRAIGHT AND PASS ELISBURG STATION DROP OFF AND LOAD, TURN LEFT INTO ELSBURG ROAD, PROCEED STRAIGHT AND PASS ELISBURG STATION DROP OFF AND LOAD, TURN LEFT INTO STREET, PROCEED STRAIGHT AND PASS PARK HILL, PROCEED STRAIGHT AND JOIN PRESIDENT STREET, PROCEED STRAIGHT AND JOIN MEYER STREET DROP OFF AND LOAD, PROCEED STRAIGHT AND JOIN MEYER STREET DROP OFF AND LOAD, PROCEED STRAIGHT AND JOIN MEYER STREET DROP OFF AND LOAD, PROCEED STRAIGHT AND JOIN MEYER STREET DROP OFF AND LOAD, PROCEED STRAIGHT AND JOIN STREET JINTO GERMISTON STATION TAXI RANK DROP OFF AND LOAD.

RETURN ROUTE: FROM THE TAXI RANK,TURN LEFT INT0 RAILWAY STREET,TURN LEFT INTO LINTON JONES STREET,PROCEED STRAIGHT AND JOIN LOWER STREET,TURN RIGHT INTO ELBURG ROAD, TURN LEFT INTO HEIDELBURG ROAD,TURN LEFT INTO WEST CENTRAL,PROCEED STRAIGHT INTO SOUTH BOUNDARY, TURN RIGHT INTO EAST CENTRAL ,AND RETURN BACK ROUTE TO VALELISA TEMPORARY ALLOCATED TAXI RANK(DAWN PARK)

5) 1 x 15 (Seating)

3) GERMISTON, GERMISTON, GERMISTON, 1400 GREATER GERMISTON TAXI ASSOCIATION

Gazette Number: EKU - New App 31 (10 Sep 2018)

- 1) AOGPGP0125453 2) MO MTHETHWA 7201225484085
- 4) not available New OL
- 6)

9

- 7.1.) Proposed List of Routes
- 7.1.1.) Minibus taxi-type service
- 7.1.1.1. EASTGATE MAIN TAXI RANK @ THE SHOPPING CENTRE (Origin), ELANDSFONTEIN STATION TAXI RANK (Destination) - GPEMM(GGTA)0901(1001LD1000IP00055577)FROM EASTGATE SHOPPING CENTRE TAXI RANK LOAD, TURN RIGHT INTO BRAADFORD ROAD, TURN LEFT INTO SMITH ROAD DROP OFF AND LOAD, PROCEED STRAIGHT INTO KLOOF STREET DROP OFF AND LOAD, TURN LEFT INTO VAN BUREN STREET DROP OFF AND LOAD, PROCEED STRAIGHT AND JOIN NORTH REEF ROAD DROP OFF AND LOAD, TURN LEFT INTO BARBARA ROAD DROP OFF AND LOAD, TURN RIGHT INTO ATLAS ROAD DROP OFF AND LOAD, TURN LEFT INTO CRAFT ROAD DROP OFF AND LOAD, TURN LEFT INTO AMBER STREET DROP OFF AND LOAD, TURN RIGHT INTO ELANDFONTEIN STATION TAXI RANK DROP OFF AND LOAD.

RETURN ROUTE: TURN RIGHT INTO AMBER ROAD, TURN LEFT INTO SERENADE STREET, TURN RIGHT INTO ATLAS ROAD, AND RETURN BACK SAME ROUTE TO EASTGATE SHOPPING CENTRE TAXI RANK.

7.1.1.2. EASTGATE MAIN TAXI RANK @ THE SHOPPING CENTRE (Origin), ELANDSFONTEIN STATION TAXI RANK (Destination) - GPEMM(GGTA)0901.A1(1001LD1000IP00055578)FROM EASTGATE SHOPPING CENTRE TAXI RANK LOAD, TURN RIGHT INTO BRAADFORD ROAD, TURN LEFT INTO NICOL ROAD, TURN RIGHT INTO ABROATH ROAD, TURN LEFT INTO SMITH ROAD, PROCEED STRAIGHT AND JOIN KLOOF, TURN LEFT INTO VAN BUREN STREET DROP OFF AND LOAD, PROCEED STRAIGHT AND JOIN NORTH REEF ROAD DROP OFF AND LOAD, TURN LEFT INTO SAM GREEN ROAD DROP OFF AND LOAD, PROCEED STRAIGHT AND JOIN NORTH REEF, TORIGHT AND JOIN TUNEY STREET, TURN LEFT INTO BARBARA STREET, TURN RIGHT INTO OLIFANTS STREET, PROCEED STRAIGHT AND JOIN SERENADE ROAD, TURN LEFT INTO ELANDFONTEIN STATION TAXI RANK DROP OFF AND LOAD.

RETURN ROUTE: TURN RIGHT INTO AMBER ROAD, TURN LEFT ITNO SERENADE STREET, TURN RIGHT INTO ATLAS ROAD, AND RETURN BACK SAME ROUTE TO EASTGATE SHOPPING CENTRE TAXI RANK.

7.1.1.3. EASTGATE MAIN TAXI RANK @ THE SHOPPING CENTRE (Origin), ELANDSFONTEIN STATION TAXI RANK (Destination) - GPEMM(GGTA)0901.A2(1001LD1000IP00055579)FROM EASTGATE SHOPPING CENTRE TAXI RANK LOAD, TURN LEFT INTO BRAADFORD ROAD, PROCEED STRAIGHT INTO N12, PROCEED STRAIGHT AND TURN LEFT INTO KRAFT ROAD, TURN LEFT INTO AMBER ROAD, TURN RIGHT INTO ELANDSFONTEIN STATION TAXI RANK.

RETURN ROUTE: TURN RIGHT INTO AMBER ROAD, TURN LEFT ITNO SERENADE STREET, TURN RIGHT INTO ATLAS ROAD, AND RETURN BACK SAME ROUTE TO EASTGATE SHOPPING CENTRE TAXI RANK.

7.1.1.4. EASTGATE MAIN TAXI RANK @ THE SHOPPING CENTRE (Origin), EDENMALL TAXI RANK (Destination) -GPEMM(GGTA)0902(1001LD1001MN00055580)FROM EAST GATE SHOPPING CENTRE TAXI RANK LOAD,TURN LEFT INTO BRAAD FORD STREET,TURN RIGHT INTO VISCOUNT ROAD, TURN LEFT INTO ABROATH ROAD,TURN LET INTO VAN DER LINDEN ROAD DROP OFF AND LOAD,TURN RIGHT INTO BOEING WEST DROP OFF AND LOAD,PROCEED STRAIGHT INTO CIVIC DRIVE DROP OFF AND LOAD,TURN LEFT INTO PEN HURST STREET DROP OFF AND LOAD,TURN RIGHT INTO FAIRWAY AVENUE DROP OFF AND LOAD,TURN RIGHT INTO MARAIS STREET DROP OFF AND LOAD, TURN LET INTO BOEING EAST DROP OFF AND LOAD,TURN LEFT INTO

1ST STREET DROP OFF AND LOAD, TURN RIGHT INTO 2ND STREET DROP OFF AND LOAD, TURN LEFT INTO VOORTREKKER STREET DROP OFF AND LOAD, TURN LEFT INTO EDENMALL TAXI RANK DROP OFF AND LOAD.

RETURN ROUTE : FROM EDENMALL TAXI RANK, TURN RIGHT INTO VOORTREKKER STREET, TURN RIGHT INTO 3RD STREET, TURN LEFT INTO 8TH STREET LOAD, TURN RIGHT INTO HOWARD ROAD DROP OFF AND LOAD, TURN LEFT INTO 1ST STREET AND RETURN BACK SAME ROUTE TO EASTGATE SHOPPING CENTRE TAXI RANK.

7.1.1.5. GERMISTON STATION MAIN TAXI RANK (Origin), EASTLEIGH COMMUTA CENTRE TAXI RANK (EDENVALE) (Destination) - GPEMM(GGTA)0903(1001N31001U000055581)FROM GERMISTON STATION TAXI RANK LOAD,TURN RIGHT INTO PLANTATION ROAD,TURN RIGHT INTO RAND ROAD,TURN LEFT IN TO PARK ROAD,TURN RIGHT INTO MEYERS STREET,PROCEED STRRAIGHT INTO JOHAN RISSIK ROAD DROP OFF AND LOAD,PROCEED STRAIGHT INTO MAY DEEP ROAD TO PARK ROAD TURN RIGHT TO MEYER STREET,DROP OFF AND LOAD, TURN LEFT INTO MAIN REEF ROAD,PROCEEED STRAIGHT INTO SHAMROCK ROAD DROP OFF AND LOAD,PROCEED STRAIGHT INTO A.G. DE WET AVENUE,DROP OFF AND LOAD,PROCEED STRAIGHT INTO EDENVALE ROAD DROP OFF AND LOAD,PROCEED STRAIGHT INTO VAN RIEBEECK AVENUE DROP OFF AND LOAD,TURN RIGHT INTO 2ND STREET,DROP OFF AND LOAD,TURN LEFT INTO MAIN ROAD,DROP OFF AND LOAD,PROCEED STRAIGHT INTO EASTLEIGH COMMUNITY MAIN TAXI RANK DROP OFF AND LOAD.

RETURN ROUTE: TURN RIGHT INTO MAIN ROAD, PROCEED STRAIGHT AND TURN RIGHT INTO HOUT STREET DROP OFF AND LOAD, AND RETURN BACK SAME ROUTE TO GERMISTON STATION TAXI RANK.

7.1.1.6. GERMISTON STATION MAIN TAXI RANK (Origin), EASTLEIGH COMMUTA CENTRE TAXI RANK (EDENVALE) (Destination) - GPEMM(GGTA)0903.A1(1001N31001UO00055582)FROM GERMISTON STATION TAXI RANK LOAD, TURN RIGHT INTO PLANTATION ROAD, TURN RIGHT INTO RAND ROAD, TURN LEFT IN TO PARK ROAD, TURN RIGHT INTO MEYERS STREET, PROCEED STRRAIGHT INTO JOHAN RISSIK ROAD DROP OFF AND LOAD, PROCEED STRAIGHT INTO MAY DEEP ROAD TO PARK ROAD TURN RIGHT TO MEYER STREET, DROP OFF AND LOAD, TURN LEFT INTO MAIN REEF ROAD, PROCEEED STRAIGHT INTO SHAMROCK ROAD DROP OFF AND LOAD, TURN RIGHT INTO CHURCH HILL AVENUE, PROCEED STRAIGHT INTO MAIN ROAD DROP OFF AND LOAD, TURN RIGHT INTO CHURCH HILL AVENUE, DROP OFF AND LOAD, PROCEED STRAIGHT INTO BENVALE ROAD DROP OFF AND LOAD, PROCEED STRAIGHT INTO VAN RIEBEECK AVENUE DROP OFF AND LOAD, TURN RIGHT INTO 2ND STREET, DROP OFF AND LOAD, TURN LEFT INTO MAIN ROAD, DROP OFF AND LOAD, TURN RIGHT INTO 2ND STREET, DROP OFF AND LOAD, TURN LEFT INTO MAIN ROAD, DROP OFF AND LOAD, PROCEED STRAIGHT INTO EASTLEIGH COMMUNITY MAIN TAXI RANK DROP OFF AND LOAD.

RETURN ROUTE: TURN RIGHT INTO MAIN ROAD, TURN LEFT INTO EDENVALE ROAD, PROCEED STRAIGHT AND TURN RIGHT INTO HOUT STREET DROP OFF AND LOAD, AND RETURN BACK SAME ROUTE TO GERMISTON STATION TAXI RANK.

ALTERNATIVE RETURN ROUTE: TURN LEFT INTO MAIN ROAD, PROCEED STRAIGHT AND TURN RIGHT INTO HOUT STREET DROP OFF AND LOAD, AND RETURN BACK SAME ROUTE TO GERMISTON STATION TAXI RANK.

- 7.1.1.7. GERMISTON STATION MAIN TAXI RANK (Origin), EASTLEIGH COMMUTA CENTRE TAXI RANK (EDENVALE) (Destination) - GPEMM(GGTA)0903.A2(1001N31001UO00055583)FROM GERMISTON STATION TAXI RANK LOAD, TURN RIGHT INTO PLANTATION ROAD, TURN RIGHT INTO RAND ROAD, TURN LEFT IN TO PARK ROAD, TURN RIGHT INTO MEYERS STREET, PROCEED STRRAIGHT INTO JOHAN RISSIK ROAD DROP OFF AND LOAD, PROCEED STRAIGHT INTO MAY DEEP ROAD TO PARK ROAD TURN RIGHT TO MEYER STREET, DROP OFF AND LOAD, TURN LEFT INTO MAIN REEF ROAD, PROCEEED STRAIGHT INTO SHAMROCK ROAD DROP OFF AND LOAD, TURN RIGHT INTO CHURCH HILL AVENUE, PROCEED STRAIGHT INTO MAIN ROAD DROP OFF AND LOAD, TURN RIGHT INTO CHURCH HILL AVENUE, DROP OFF AND LOAD, PROCEED STRAIGHT INTO BENVALE ROAD DROP OFF AND LOAD, PROCEED STRAIGHT INTO VAN RIEBEECK AVENUE DROP OFF AND LOAD, TURN RIGHT INTO POT GIETER STREET DROP OFF AND LOAD, PROCEED STRAIGHT AND JOIN EDENVALE ROAD DROP OFF AND LOAD, PROCEED STRAIGHT INTO VAN RIEBEECK AVENUE DROP OFF AND LOAD, TURN RIGHT INTO POT GIETER STREET DROP OFF AND LOAD, PROCEED STRAIGHT AND JOIN EDENVALE ROAD DROP OFF AND LOAD, PROCEED STRAIGHT INTO EASTLEIGH TAXI RANK DROP OFF AND LOAD, AND RETURN BACK SAME ROUTE TO GERMISTON STATION TAXI RANK
- 7.1.1.8. GERMISTON STATION MAIN TAXI RANK (Origin), EDENVALE EXTENSION 1 TEMPORARY ALLOCATED TAXI RANK (Destination) - GPEMM(GGTA)0904(1001N31001UP00055586)FROM GERMISTON STATION TAXI RANK LOAD, TURN RIGHT INTO PLANTATION ROAD, TURN RIGHT INTO RAND ROAD, TURN LEFT IN TO PARK ROAD, TURN RIGHT INTO MEYERS STREET, PROCEED STRRAIGHT INTO JOHAN RISSIK ROAD DROP OFF AND LOAD, PROCEED STRAIGHT INTO MAY DEEP ROAD TO PARK ROAD TURN RIGHT TO MEYER STREET, DROP OFF AND LOAD, TURN LEFT INTO MAIN REEF ROAD, PROCEEED STRAIGHT INTO SHAMROCK ROAD DROP OFF AND LOAD, TURN RIGHT INTO CHURCH HILL AVENUE, PROCEED STRAIGHT INTO MAIN ROAD DROP OFF AND LOAD, TURN RIGHT INTO A.G. DE WET AVENUE, DROP OFF AND LOAD, PROCEED STRAIGHT INTO A.G. DE WET AVENUE, DROP OFF AND LOAD, PROCEED STRAIGHT INTO EDENVALE ROAD DROP OFF AND LOAD, PROCEED STRAIGHT INTO VAN RIEBEECK AVENUE DROP OFF AND LOAD AND RETURN BACK SAME ROUTE TO GERMISTON STATION TAXI RANK.

- 7.1.1.9. GERMISTON STATION MAIN TAXI RANK (Origin), EDENMALL TAXI RANK (Destination) -GPEMM(GGTA)0905(1001N31001MN00055592)FROM GERMISTON STATION TAXI RANK LOAD,TURN RIGHT INTO PLANTATION ROAD,TURN RIGHT INTO RAND ROAD,TURN LEFT IN TO PARK ROAD,TURN RIGHT INTO MEYERS STREET,PROCEED STRRAIGHT INTO JOHAN RISSIK ROAD DROP OFF AND LOAD,PROCEED STRAIGHT INTO MAY DEEP ROAD TO PARK ROAD TURN RIGHT TO MEYER STREET,DROP OFF AND LOAD,TURN RIGHT INTO MAIN REEF ROAD,PROCEED STRAIGHT INTO SHAMROCK ROAD DROP OFF AND LOAD,TURN RIGHT INTO CHURCH HILL AVENUE,PROCEED STRAIGHT INTO SHAMROCK ROAD DROP OFF AND LOAD,TURN RIGHT INTO A.G. DE WET AVENUE,DROP OFF AND LOAD,PROCEED STRAIGHT INTO EDENVALE ROAD DROP OFF AND LOAD,PROCEED STRAIGHT INTO VAN RIEBEECK AVENUE DROP OFF AND LOAD,TURN RIGHT INTO 3RD STREET,TURN LEFT INTO VOORTREKKER STREET,TURN LEFT INTO EDEN MALL TAXI RANK DROP OFF AND LOAD AND RETURN BACK SAME ROUTE TO GERMISTON STATION TAXI RANK.
- 7.1.1.1 GERMISTON STATION MAIN TAXI RANK (Origin), SEBENZA TAXI RANK (Destination) -GPEMM(GGTA)0906(1001N31001UQ00055593)FROM GERMISTON STATION TAXI RANK LOAD, TURN RIGHT INTO PLANTATION ROAD, TURN RIGHT INTO RAND ROAD, TURN LEFT IN TO PARK ROAD, TURN RIGHT INTO MEYERS STREET, PROCEED STRRAIGHT INTO JOHAN RISSIK ROAD DROP OFF AND LOAD,PROCEED STRAIGHT INTO MAY DEEP ROAD TO PARK ROAD TURN RIGHT TO MEYER STREET, DROP OFF AND LOAD, TURN LEFT INTO MAIN REEF ROAD, PROCEEED STRAIGHT INTO SHAMROCK ROAD DROP OFF AND LOAD, PROCEED STRAIGHT INTO A.G. DE WET AVENUE, DROP OFF AND LOAD,PROCEED STRAIGHT INTO EDENVALE ROAD, TURN RIGHT INTO A.G. DE WET AVENUE, DROP OFF AND LOAD,PROCEED STRAIGHT INTO EDENVALE ROAD, TURN RIGHT INTO DICKCAM ROAD, TURN RIGHT INTO HERMAN STREET DROP OFF AND LOAD,TURN LEFT INTO SHERLTON STREET DROP OFF AND LOAD,PROCEED STRAIGHT INTO HARRIS ROAD,PROCEED STRAIGHTINTO BESCHANA ROAD DROP OFF AND LOAD,TURN RIGHT INTO VENDA ROAD DROP OFF AND LOAD,TURN LEFT INTO BEUKES ROAD DROP OFF AND LOAD,TURN LEFT INTO SEBENZA TAXI RANK DROP OFF AND LOAD AND

RETURN ROUTE: RETURN BACK UNTIL GERMISTON, TURN RIGHT INTO VICTORIA STREET, TURN LEFT INTO PARK ROAD DRO OFF, TURN RIGHT INTO RAILWAY STREET, DROP OFF, AND TURN LEFT INTO GERMISTON STATION TAXI RANK.

- 7.1.1.1 GERMISTON STATION MAIN TAXI RANK (Origin), TEMBISA THITENG TAXI RANK (Destination) -GPEMM(GGTA)0907(1001N31001MK00055594)FROM GERMISTON STATION TAXI RANK LOAD, TURN RIGHT INTO PLANTATION ROAD,TURN RIGHT INTO RAND ROAD,TURN LEFT IN TO PARK ROAD,TURN RIGHT INTO MEYERS STREET,PROCEED STRAIGHT INTO JOHAN RISSIK ROAD DROP OFF AND LOAD,PROCEED STRAIGHT INTO MAY DEEP ROAD TO PARK ROAD TURN RIGHT TO MEYER STREET,TUTRN RIGHT INTO MILNER STREET,PROCEED STRAIGHT INTO KESWICK STREET,TURN LEFT INTO STANLEY STREET,TURN RIGHT INTO MAIN REEF ROAD,TURN LFET INTO HOMESTEAD ROAD,PROCEED STRAIGHT INTO ACACIA ROAD,PROCEED STRAIGHT INTO BARBARA ROAD,TURN RIGHT INTO ELECTRON AVENUE,DROP OFF AND LOAD,TURN LEFT INTO ISANDO ROAD,DROP OFF AND LOAD,PROCEED STRAIGHT INTO ZUURFONTEIN ROAD DROP OFF AND LOAD,PROCEED STRAIGHT INTO ANDREW MAPHETHO DRIVE,DROP OFF AND LOAD,TURN RIGHT INTO BENJI STREET,TURN LEFT INTO THITENG TAXI RANK DROP OFF AND LOAD AND RETURN BACK SAME ROUTE TO GERMISTON STATION TAXI RANK.
- 7.1.1.1 GERMISTON STATION MAIN TAXI RANK (Origin), TEMBISA THITENG TAXI RANK (Destination) -GPEMM(GGTA)0907.A1(1001N31001MK00055595)FROM GERMISTON STATION TAXI RANK LOAD, TURN RIGHT INTO PLANTATION ROAD, TURN RIGHT INTO RAND ROAD, TURN LEFT IN TO PARK ROAD, TURN RIGHT INTO MEYERS STREET, PROCEED STRRAIGHT INTO JOHAN RISSIK ROAD DROP OFF AND LOAD, PROCEED STRAIGHT INTO MAY DEEP ROAD TO PARK ROAD TURN RIGHT TO MEYER STREET, DROP OFF AND LOAD, TURN LEFT INTO MAIN REEF ROAD, PROCEEED STRAIGHT INTO SHAMROCK ROAD DROP OFF AND LOAD, PROCEED STRAIGHT INTO A.G. DE WET AVENUE, DROP OFF AND LOAD, PROCEED STRAIGHT INTO EDENVALE ROAD, TURN RIGHT INTO DICKCAM ROAD, TURN RIGHT INTO HERMAN STREET DROP OFF AND LOAD, TURN LEFT INTO SHERLTON STREET, TURN RIGHT INTO SAND VALLE ROAD, PROCEED STRAIGHT INTO BRABAZONE ROAD, TURN LEFT INTO ISANDO ROAD, PROCEED STRAIGHT INTO ZUURFONTEIN ROAD DROP OFF AND LOAD, PROCEED STRAIGHT INTO ANDREW MAPHETHO DRIVE, DROP OFF AND LOAD, TURN RIGHT INTO BENJI STREET, TURN LEFT INTO THITENG TAXI RANK DROP OFF AND LOAD AND RETURN BACK SAME ROUTE TO GERMISTON STATION TAXI RANK.
- 7.1.1.1 GERMISTON STATION MAIN TAXI RANK (Origin), EASTGATE MAIN TAXI RANK @ THE SHOPPING CENTRE (Destination) - GPEMM(GGTA)0908(1001N31001LD00055596)FROM GERMISTON STATION TAXI RANK LOAD, TURN RIGHT INTO PLANTATION STREET, TURN RIGHT INTO RAND ROAD, TURN LEFT INTO PARK STREET , TURN LETF INTO JACK STREET, TURN RIGHT INTO MEYER STREET, TURN LEFT INTO EXODUS STREET, TURN LEFT INTO MAIN REEF ROAD, PROCEED STRAIGHT AND JOIN STANHOPE STREET, TURN RIGHT INTO MULLINS STREET, TURN RIGHT INTO OXFORD ROAD DROP OFF AND LOAD, TURN LEFT INTO SMITH ROAD DROP OFF AND LOAD, TURN RIGHT INTO BRAADFORD ROAD DROP OFF , TURN LEFT INTO VISCOUNT ROAD, TURN LEFT INTO EASTGATE SHOPPING CENTRE TAXI RANK DROP OFF AND LOAD,

RETURN ROUTE: RETURN BACK SAME ROUTE UNTIL EXODUS STREET, PROCEED STRAIGHT AND JOIN VICTORIA STREET, TURN LEFT INTO JACK STREET, PROCEED STRAIGHT AND JOIN RAILWAY STREET, TURN LEFT INTO GERMISTON STATION TAXI RANK.

ALTERNATIVE RETURN ROUTE: FROM EASTGATE TAXI RANK ,TURN LEFT INTO BRAAD FORD STREET,PROCEED STRAIGHT INTO N12,PROCEED STRAIGHT AND JOIN N3,OFF RAMP INTO REFINERY,TURN LEFT INTO JACK STREET AND RETURN BACK SAME ROUTE TO GERMISTON STATION TAXI RANK.

- 7.1.1.1 GERMISTON STATION MAIN TAXI RANK (Origin), EASTGATE MAIN TAXI RANK @ THE SHOPPING CENTRE (Destination) - GPEMM(GGTA)0908.A1(1001N31001LD00055597)FROM GERMISTON STATION TAXI RANK LOAD,TURN RIGHT INTO HIGH ROAD,TURN RIGHT INTO PARK ROAD,TURN RIGHT INTO JOUBERT STREET,TURN LEFT INTO ODENDAAL ROAD,TURN RIGHT INTO MEYER STREET,PROCEED STRAIGHT AND JOIN RISSIK STREET,TURN LEFT INTO MAIN REEF ROAD DROP OFF AND LOAD,PROCEED STRAIGHT AND JOIN SHAMROCK ROAD DROP OFF AND LOAD,PROCEED STRAIGHT AND JOIN A.G. DE WET ROAD,DROP OFF AND LOAD,TURN LEFT INTO KLOOF ROAD DROP OFF AND LOAD,TURN RIGHT INTO KINGSROAD DROP OFF AND LOAD,TURN LEFT INTO VAN BUREN ROAD DROP OFF AND LOAD,PROCEED STRAIGHT AND JOIN SMITH DROP OFF, TURN RIGHT INTO BRAAD FORD ROAD DROP OFF, AND LOAD,PROCEED STRAIGHT AND JOIN SMITH DROP OFF, TURN RIGHT INTO BRAAD FORD ROAD DROP OFF AND LOAD, AND RETURN BACK SAME ROUTE TO GERMISTON STATION TAXI RANK.
- 7.1.1.1 GERMISTON STATION MAIN TAXI RANK (Origin), EASTGATE MAIN TAXI RANK @ THE SHOPPING CENTRE (Destination) - GPEMM(GGTA)0908.A2(1001N31001LD00055599)FROM GERMISTON STATION TAXI RANK LOAD,PROCEED STRAIGHT AND JOIN PLANTATION ROAD,TURN RIGHT INTO RAND ROAD,TURN LEFT INTO PARK STREET,TURN LEFT INTO JACK STREET,PROCEED STRAIGHT AND JOIN M2 WEST,PROCEED STRAIGHT AND JOIN N3 NORTH,VAN BUREN OFF RAMP DROP OFF AND LOAD,PROCEED STRSIGHT AND JOIN VANDEN LINDEN ROAD DROP OFF AND LOAD,TUTRN LEFT ITNO SMITH ROAD DROP OFF AND LOAD,TURN RIGHT ITNO ABROATH ROAD DROP OFF AND LOAD,.TUTRN LEFT ITNO VISCOUNT ROAD,TURN LEFT INTO EAST GATE SHOPPING CENTRE DROP OFF AND LOAD AND RREWTURNBACK SAME ROUTE TO GERMISTON STATION TAXI RANK.
- 7.1.1.1 GERMISTON STATION MAIN TAXI RANK (Origin), MIDRAND MAIN TAXI RANK (Destination) -GPEMM(GGTA)0909(1001N31001KO10055600)FROM GERMISTON STATION TAXI RANK LOAD,TURN TURN RIGHT INTO PLANTATION STREET,TURN RIGHT INTO RAND ROAD,TURN LEFT INTO PARK STREET ,TURN LEFT INTO JACK STREET,PROCEED STRAIGHT INTO M2 WEST,TURN RIGHT INTO N3 NORTH ,TURN RIGHT INTO MODDERFONTEIN OFF RAMP,DROP OFF AND LOAD,RETURN BACK TO N3 NORTH,TURN RIGHT INTO N1 NORTH,TURN RIGHT INTO ALANDALE ROAD,TURN LEFT INTO OLD PRETORIA ROAD DROP OFF AND LOAD AND RETURN BACK SAME ROUTE TO GERMISTON STATION TAXI RANK.
- 7.1.1.1 GERMISTON STATION MAIN TAXI RANK (Origin), TAXIDO JUNCTION PLATFORM 37, VEREENIGING (Destination) -GPEMM(GGTA)0910(1001N31001V210055603)FROM GERMISTON STATION TAXI RANK LOAD, TURN TURN RIGHT INTO PLANTATION STREET, TURN RIGHT INTO RAND ROAD, TURN LEFT INTO PARK STREET , TURN LEFT INTO JACK STREET, PROCEED STRAIGHT INTO M2 WEST, TURN RIGHT INTO N3 SOUTH, PROCEED STRAIGHT INTO N12, PROCEED STRAIGHT AND JOIN R59, OFF RAMP INTO SWARTKPOPPIES DROP OFF AND LOAD, OFF RAMP INTO KLIPRIVIER DROP OFF, OFF RAMP INTO RAND VAAL 39 DROP OFF AND LOAD, PROCEED STRAIGHT INTO BLOCKHOUSE STOP ONE DROP OFF AND LOAD, OFF RAMP INTO RAND EVATON DROP OFF AND LOAD, OFF RAMP INTO RAND VAAL WALKERVILLE, PROCEED STRAIGHT INTO HENLEY DRIVE DRO OFF AND LOAD, OFF RAMP INTO MEYER STREET DROP OFF, OFF RAMP INTO JOHANDEO ROAD DROP OFF AND LOAD, OFF RAMP INTO VERWOERD DROP OFF AND LOAD, PROCEED STRAIGHT INTO BLOCKHOUSE STOP ONE DROP OFF AND DROP OFF AND LOAD, PROCEED STRAIGHT INTO MEYER STREET DROP OFF, OFF RAMP INTO JOHANDEO ROAD DROP OFF AND LOAD, OFF RAMP INTO VERWOERD DROP OFF AND LOAD, PROCEED STRAIGHT INTO VILLIERS REDAN DROP OFF AND LOAD, OFF RAMP INTO VOORTREKKER STREET, DROP OFF, TURN LEFT INTO BEACONSFIELD, PROCEED STRAIGHT INTO VEREENIGING TAXIDO JUNCTION TAXI DROP OFF AND LOAD. RETURN ROUTE : RETURN BACK SAME ROUTE UNTIL GERMISTON, TURN RIGHT ITMO REFINERY ROAD., TURN LEFT INTO JACK STREET DROP OFF, PROCEED STRAIGHT INTO PARLK ROAD DROP OFF, TURN RIGHT INTO RAILWAY STREET, DROP OFF, TURN LEFT INTO GERMISTON STATION TAXI RANK.
- 7.1.1.1 GERMISTON STATION MAIN TAXI RANK (Origin), BENONI STATION TAXI RANK (Destination) -GPEMM(GGTA)0911(1001N31000P100055604)FROM GERMISTON STATION TAXI RANK LOAD,TURN LEFT INTO RAILWAY STREET,TURN LEFT INTO LINTON JONES STREET,PROCEED STRAIGHT AND JOIN TIDE ROAD,PROCEED STRAIGHT INTO LOWER BOKSBURG ROAD,PROCEED STRAIGHT INTO RONDEBULT ROAD,TURN LEFT INTO COMMISIONER STREET DROP OFF,PROCEED STRAIGHT INTO LEEUWPOORT STREET,PROCEED STRAIGHT AND JOIN COMMISIONER STREET DROP OFF ,TURN RIGHT INTO LINCOLN ROAD DROP OFF,TURN RIGHT INTO BIRMINGHAM STREET,TURN LEFT INTO LYNTON STREET,DROP OFF AND LOAD,PROCEED STRAIGHT INTO BENONI STATION TAXI RANK DROP OFF AND LOAD AND RETURN BACK SAME ROUTE TO GERMISTON STATION TAXI RANK.
- 7.1.1.1 GERMISTON STATION MAIN TAXI RANK (Origin), CORNER LUTHANDO STREET & LEONDALE ROAD (LEONDALE) (Destination) - GPEMM(GGTA)0912(1001N31001UR00055605)FROM GERMISTON STATION TAXI RANK LOAD, TURN LEFT INTO RAILWAY STREET, TURN RIGHT INTO OOSTHUIZEN STREET, TURN LEFT INTO VICTORIA STREET, PROCEED STRAIGHT AND JOIN ELSBURG ROAD DROP OFF AND LOAD, PROCEED STRAIGHT AND JOIN OLIVIER ROAD DROP OFF AND LOAD, PROCEED STRAIGHT AND JOIN WERBER ROAD, PROCEED STRAIGHT AND JOIN OSBORN ROAD, PROCEED STRAIGHT AND DROP OFF AND LOAD AT LICENCE DEPARTMENT, TURN RIGHT INTO VAN DYK ROAD R554, PROCEED STRAIGHT INTO HEIDELBURG 224

ROAD DROP OFF AND LOAD, TURN LEFT INTO CALTEX GARAGE, BLOUBOK WEG DROP OFF AND LOAD, TURN RIGHT INTO CURRY STREET DROP OFF AND LOAD, TURN LEFT INTO AGAPANTUS WEG DROP OFF AND LOAD, TURN LEFT ITNO REEEBOK STREET DROP OFF AND LOAD, PROCEED STRAIGHT INTO LUNDLELO STREET, DROP OFF AND LOAD, TURN LEFT INTO LUTHANDO STREET AND LEONDALE ROAD DROP OFF AND LOAD AND RETURN BACK SAME ROUTE UNTIL ELSBURG, JOIN MEYER STREET, TURN RIGHT INTO JACK STREET, TURN RIGHT INTO RAILWAY STREET, TURN LET INTO GERMISTON STATION TAXI RANK.

7.1.1.2 GERMISTON STATION MAIN TAXI RANK (Origin), LESEDI TAXI RANK (VOSLOORUS) (Destination) -GPEMM(GGTA)0914(1001N31001UT00055610)FROM GERMISTON STATION TAXI RANK LOAD,TURN LEFT INTO RAILWAY STREET, TURN RIGHT INTO OOSTHUIZEN STREET,TURN LEFT INTO VICTORIA STREET, PROCEED STRAIGHT AND JOIN ELSBURG ROAD,PROCEED STRAIGHT AND JOIN OLIVIER ROAD,PROCEED STRAIGHT AND JOIN WERBER ROAD,PROCEED STRAIGHT AND JOIN OSBORN ROAD AND DEKEMA STREET, DROP OFF AND LOAD,PROCEED STRAIGHT AND JOIN LEONDALE ROAD,TURN LEFT INTO R103,OLD HEIDELBURG ROAD DROP OFF AND LOAD,TURN RIGHT INTO BARRY MARAIS DRIVE,TURN RIGHT INTO SAM SEKOATI AVENUE DROP OFF AND LOAD,PROCEED STRAIGHT AND JOIN UKUSAKUSA STREET DROP OFF AND LOAD,PROCEED STRAIGHT AND TURN RIGHT INTO UMZUKUZA STREET DROP OFF AND LOAD, PROCEED STRAIGHT AND TURN RIGHT INTO UMZUKUZA STREET DROP OFF AND LOAD, PROCEED STRAIGHT INTO EXTENSION 25 DROP OFF AND LOAD,RETURN BACK TO SAM SEKOATI AVENUE,TURN LEFT INTO NGUZA STREET DROP OFF AND LOAD,PROCEED STRAIGHT INTO EXTENSION 28 DROP OFF AND LOAD ALONG THE ROUTE,TURN RIGHT INTO UMZILA STREET DROP OFF AND LOAD ,TURN LEFT INTO BOTSWANA STREET DROP OFF AND LOAD,TURN RIGHT INTO KHOZA STREET DROP OFF AND LOAD,TURN RIGHT INTO BOTSWANA STREET DROP OFF AND LOAD,TURN RIGHT INTO KHOZA STREET DFRO OFF AND LOAD,TURN LEFT INTO ROETS DRIVE,TURN RIGHT INOT M.C. BOTHA DRIVE,TURN RIGHT INTO LESEDI TAXI RANK(VOSLOORUS) DROP OFF AND LOAD.

RETURN ROUTE: FROM LESEDI TAXI RANK TURN RIGHT INTO M.C.BOTHA DRIVE, PROCEED STRAIGHT AND JOIN BARRY MARAIS DRIVE, TURN RIGHT INTO OLD HEIDELBURG ROAD, LOAD, AND REUTRN BACK SAME ROUTE TO GERMISTON STATION TAXI RANK.

ALTERNATIVE RETURN ROUTE: FROM LESEDI TAXI RANK TURN RIGHT INTO M.C.BOTHA DRIVE, PROCEED STRAIGHT AND JOIN BARRY MARAIS DRIVE, ON RAMP INTO N3, OFF RAMP INTO GERMISTON, PROCEED STRAIGHT AND JOIN REFINERY ROAD DROP OFF, TURN LEFT INTO JACK STREET DROP OFF, TURN RIGHT INTO RAILWAY STREET, TURN LEFT INTO GERMISTON STATION TAXI RANK.

- 7.1.1.2 GERMISTON STATION MAIN TAXI RANK (Origin), SPRUITVIEW SHOPPING CENTRE (Destination) -GPEMM(GGTA)0913(1001N31001US00055612)FROM GERMISTON STATION TAXI RANK LOAD, TURN LEFT INTO RAILWAY STREET, TURN RIGHT INTO OOSTHUIZEN STREET,TURN LEFT INTO VICTORIA STREET, PROCEED STRAIGHT AND JOIN ELSBURG ROAD DROP OFF AND LOAD,PROCEED STRAIGHT AND JOIN OLIVIER ROAD DROP OFF AND LOAD,PROCEED STRAIGHT AND JOIN WERBER ROAD,PROCEED STRAIGHT AND JOIN OLIVIER ROAD DROP OFF AND LOAD,PROCEED STRAIGHT AND DOP OFF AND LOAD AT LICENCE DEPARTMENT,TURN RIGHT INTO VAN DYK ROAD R554,PROCEED STRAIGHT INTO LEONDALE ROAD,PROCEED STRAIGHT AND TURN RIGHT INTO SILUMA DRIVE DROP OFF AND LOAD,TURN LEFT INTO TSOMI STREET,TURN RIGHT INTO LEONDALE ROAD,TURN RIGHT INTO NOMBHELA ROAD DROP OFF AND LOAD,TURN RIGHT INTO THEKWANE DRIVE DROP OFF AND LOAD,TURN LEFT INTO RED SQUARE STREET(MFUNDO PARK) DROP OFF AND LOAD,TURN RIGHT INTO NGOLWANE STREET,TURN LEFT INTO LEFOKOANE STREET DROP OFF AND LOAD,TURN RIGHT INTO NGOLWANE STREET,TURN LEFT INTO SPRUITVIEW SHOPPING CENTER DROP OFF AND LOAD AND RETURN BACK SAME ROUTE UNTIL ELSBURG,JOIN MEYER STREET,TURN RIGHT INTO JACK STREET,TURN RIGHT INTO RAILWAY STREET,TURN LET INTO GERMISTON STATION TAXI RANK.
- 7.1.1.2 GERMISTON STATION MAIN TAXI RANK (Origin), VOSLOORUS TRANSFER TAXI RANK (Destination) -GPEMM(GGTA)0916(1001N31001OV00055616)FROM GERMISTON STATION TAXI RANK LOAD, TURN LEFT INTO RAILWAY STREET, TURN RIGHT INTO OOSTHUIZEN STREET, TURN LEFT INTO VICTORIA STREET, PROCEED STRAIGHT AND JOIN ELSBURG ROAD, PROCEED STRAIGHT AND JOIN OLIVIER ROAD, PROCEED STRAIGHT AND JOIN WERBER ROAD, PROCEED STRAIGHT AND JOIN OSBORN ROAD, TURN LEFT INTO NITROGEN STREET DROP OFF AND LOAD, TURN LEFT INTO DRAGON STREET DROP OFF AND LOAD, TURN RIGHT INTO OSBORN ROAD, PROCEED STRAIGHT INTO LEONDALE ROAD, TURN LEFT INTO R103, OLD HEIDELBURG ROAD DROP OFF AND LOAD, TURN RIGHT INTO BARRY MARAIS DRIVE, TURN LEFT INTO VOSLOORUS TRANSFER TAXI RANK DROP OFF AND LOAD AND RETURN BACK UNTIL ELSBURG JOIN MEYER STREET, TURN RIGHT INTO JACK STREET, TURN RIGHT INTO RAILWAY STREET, TURN LET INTO GERMISTON STATION TAXI RANK.
- 7.1.1.2 GERMISTON STATION MAIN TAXI RANK (Origin), CORNER LUTHANDO STREET & LEONDALE ROAD (LEONDALE) (Destination) - GPEMM(GGTA)0915(1001N31001UR00055617)FROM GERMISTON STATION RANK LOAD, FROM GERMISTON STATION TAXI RANK LOAD, TURN LEFT INTO RAILWAY STREET, TURN RIGHT INTO OOSTHUIZEN STREET, TURN LEFT INTO VICTORIA STREET, PROCEED STRAIGHT AND JOIN ELSBURG ROAD DROP OFF AND LOAD,PROCEED STRAIGHT AND JOIN OLIVIER ROAD DROP OFF AND LOAD,PROCEED STRAIGHT AND JOIN WERBER ROAD,PROCEED STRAIGHT AND JOIN OSBORN ROAD,PROCEED STRAIGHT AND DROP OFF AND LOAD AT LICENCE DEPARTMENT,TURN RIGHT INTO VAN DYK ROAD R554,PROCEED STRAIGHT AND JOIN LEONDALE ROAD,TURN LEFT INTO LUTHANDO STREET DROP OFF AND LOAD,TURN LEFT INTO LITHEMBA STREET,TURN RIGHT INTO BUSASA STREET,RETURN BACK TO LUTHANDO STREET AND LITHEMBA STREET DROP OFF AND LOAD AND RETURN BACK SAME ROUTE UNTIL ELSBURG JOIN MEYER STREET,TURN RIGHT INTO JACK STREET,TURN RIGHT INTO RAILWAY STREET,TURN LET INTO GERMISTON STATION TAXI RANK.

7.1.1.2 GERMISTON STATION MAIN TAXI RANK (Origin), JOHANNESBURG NOORD STREET TEMPORARY ALLOCATED TAXI RANK (Destination) - GPEMM(GGTA)0917.A1(1001N31001ND10055620)FROM GERMISTON STATION TAXI RANK LOAD,PROCEED STRAIGHT AND JOIN PLANTATION ROAD,TURN RIGHT INTO RAND ROAD,TURN LEFT INTO PARK STREET,TURN LEFT INTO JACK STREET,PROCEED STRAIGHT AND JOIN M2 WEST,OFF RAMP INTO CLEVELAND DROP OFF,ON RAMP AND JOIN M2 WEST,OFF RAMP INTO DENVER DROP OFF,ON RAMP INTO M2 WEST AND OFF RAMP INTO BENROSE DROP OFF,ON RAMP INTO M2 WEST,OFF RAMP INTO GAZAINE,ON RAMP INTO M2 WEST,ON RAMP INTO JOE SLOVO DRIVE,PROCEED STRAIGHT AND TURN LEFT INTO MOOI STREET DROP OFF,TURN RIGHT INTO END STREET,PROCEED STRAIGHT AND JOIN NOORD STREET TEMPORARY ALLOCATED TAXI RANK DROP OFF AND LOAD.

RETURN ROUTE: FROM NOORD STREET,TURN RIGHT INTO END STREET,TURN LEFT INTO ROCKEY STREET,TURN RIGHT INTO SIVEWRIGHT STREET,PROCEED STRAIGHT AND ON RAMP INTO M2 EAST,TURN RIGHT INTO REFINERY ROAD,TURN LEFT INTO JACK STREET DROP OFF,PROCEED STRAIGHT AND JOIN PARK ROAD DROP OFF, TURN RIGHT INTO RAILWAY STREET DROP OFF,TURN LEFT INTO GERNISTON STATION TAXI RANK.

- 7.1.1.2 GERMISTON STATION MAIN TAXI RANK (Origin), JOHANNESBURG NOORD STREET TEMPORARY ALLOCATED TAXI RANK (Destination) - GPEMM(GGTA)0917(1001N31001ND10055621)FROM GERMISTON STATION TAXI RANK LOAD,PROCEED STRAIGHT AND JOIN PLANTATION ROAD,TURN RIGHT INTO RAND ROAD,TURN LEFT INTO PARK STREET,TURN LEFT INTO JACK STREET,PROCEED STRAIGHT AND JOIN M2 WEST,OFF RAMP INTO CLEVELAND DROP OFF,ON RAMP AND JOIN M2 WEST,OFF RAMP INTO DENVER DROP OFF,ON RAMP INTO WEST AND OFF RAMP INTO BENROSE DROP OFF,ON RAMP INTO M2 WEST,OFF RAMP INTO GAZAINE,ON RAMP INTO M2 WEST,ON RAMP INTO JOE SLOVO DRIVE,OFF RAMP INTO ANDERSON STREET DROP OFF,TURN RIGHT INTO TROYE STREET DROP OFF,PROCEED STRAIGHT AND JOIN TWIST STREET,TURN RIGHT INTO NOORD STREET TEMPORARY ALLOCATED TAXI RANK DROP OFF AND LOAD . RETURN ROUTE: FROM NOORD STREET,TURN RIGHT INTO END STREET,TURN LEFT INTO ROCKEY STREET,TURN RIGHT INTO SIVEWRIGHT STREET,PROCEED STRAIGHT AND ON RAMP INTO M2 EAST,TURN RIGHT INTO REFINERY ROAD,TURN LEFT INTO JACK STREET DROP OFF,PROCEED STRAIGHT AND JOIN PARK ROAD DROP OFF, TURN RIGHT INTO RAILWAY STREET DROP OFF,TURN LEFT INTO GERMISTON STATION TAXI RANK.
- 7.1.1.2 GERMISTON STATION MAIN TAXI RANK (Origin), Brakpan Station (Station & Victoria) (Destination) -GPEMM(GGTA)0918(1001N31000OJ00055622)FROM GERMISTON STATION TAXI RANK LOAD, TURN LEFT INTO RAILWAY STREET, TURN LEFT INTO LINTON JONES STREET, PROCEED STRAIGHT AND JOIN TIDE ROAD, PROCEED STRAIGHT INTO LOWER BOKSBURG ROAD, PROCEED STRAIGHT INTO RONDEBULT ROAD, TURN LEFT INTO COMMISIONER STREET DROP OFF, PROCEED STRAIGHT INTO LEEUWPOORT STREET, TURN RIGHT INTO JUBILLE ROAD, PROCEED STRAIGHT AND JOIN AIRPORT ROAD, PROCEED STRAIGHT AND JOIN ATHLONE DRIVE, TURN LEFT INTO VAN DER WALT ROAD, DROP OFF, TURN RIGHT INTO VOORTREKKER STREET DROP OFF, PROCEED STRAIGHT INTO MAKPAN STATION TAXI RANK DROP OFF AND LOAD AND RETURN BACK SAME ROUTE TO GERMISTON STATION TAXI RANK.

7.1.1.2 ZONKIZIZWE TAXI RANK (Origin), GERMISTON STATION MAIN TAXI RANK (Destination) -GPEMM(GGTA)0919(1001OT1001N300055623)FROM ZONKIZIZWE TAXI RANK LOAD, TURN LEFT INTO NIGEL ROAD R550, TURN LEFT INTO MAGAGULA STREET, DROP OFF AND LOAD, TURN LEFT INTO VLAKPLAAS, PROCEED STRAIGHT AND TURN LEFT INTO ALBERTON ROAD DROP OFF AND LOAD, TURN RIGHT INTO HEIDELBURG ROAD R35 DROP OFF AND LOAD, PROCEED STRAIGHT INTO RONDEBULT, PROCEED STRAIGHT INTO VAN DYK STREET, PASS ELSPARK DROP OFF AND LOAD, PROCEED STRAIGHT INTO GRACELAND DROP OFF AND LOAD, PROCEED STRAIGHT INTO GRACELAND DROP OFF AND LOAD, PROCEED STRAIGHT INTO BRUG STRAIGHT INTO SAREL HATTINGH STREET, TURN LEFT INTO HEIDELBURG ROAD, TURN LEFT INTO BRUG STREET, TURN RIGHT INTO VOORTREKKER STREET DROP OFF AND LOAD, TURN RIGHT INTO ELSBURG ROAD, PROCEED STRAIGHT AND JOIN MEYER STREET DROP OFF AND LOAD, TURN RIGHT INTO JACK STREET DROP OFF, PROCEED STRAIGHT INTO RAILWAY STREET DROP OFF, PROCEED STRAIGHT INTO GERMISTON STATION TAXI RANK.

RETURN ROUTE: FROM TAXI RANK TURN LEFT INTO INSTITUTE STREET, TURN RIGHT INTO QUARRY STREET, TURN LEFT INTO RAILWAY STREET. TURN RIGHT INTO DUNKIRK STREET, TURN LEFT INTO ELSBURG AND RETURN BACK SAME ROUTE TO ZONKIZIZWE TAXI RANK.

ALTERNATIVE RETURN ROUTE: FROM TAXI RANK TURN LEFT INTO LINTON JONES, PROCEED STRAIGHT AND JOIN LOWER BOKSBURG ROAD, PROCEED STRAIGHT AND JOIN COMMISIONER STREET, TURN RIGHT INTO ELSBURG ROAD M35, PROCEED STRAIGHT INTO RAMAPHOSA DROP OFF AND LOAD ALONG THE ROUTE UNTIL ZONKIZIZWE TAXI RANK,, TURN LEFT INTO HEIDELBURG ROAD, TURN LEFT IT O KING FISHER STREET, PROCEED STRAIGHT INTO FREEWAY PARK DROP OFF AND LOAD, PROCEED STRAIGHT INTO SUNWARD PARK, U-TURN INTO KING FISHER STREET, TURN LEFT INTO HEIDELBURG ROAD, TURN LEFT INTO KALBEJOU STREET, TURN LEFT INTO GROONEWALT STREET, TURN RIGHT INTO AGULLHAS STREET, PROCEED STRAIGHT INTO GROONEWALT STREET, TURN RIGHT INTO OUTENIQUE STREET, JOIN HEIDELBURG ROAD, M35, TURN LEFT INTO HEIDELBURG R103, TURN RIGHT INTO VLAKPAAS AND KLIP RIVIER, TURN RIGHT INTO MAGAGULA STREET DROP OFF, TURN RIGHT INTO RAND VAAL DROP OFF

AND LOAD, TURN RIGHT INTO ZONKIZIZWE TAXI RANK DROP OFF AND LOAD.

- 7.1.1.2 GERMISTON STATION MAIN TAXI RANK (Origin), CORNER RADAMELA STREET & PHELANDABA STREET(RONDEBUILT) (Destination) - GPEMM(GGTA)0920(1001N31001UU00055624)FROM GERMISTON STATION TAXI RANK LOAD,TURN LEFT INTO RAILWAY STREET, TURN RIGHT INTO OOSTHUIZEN STREET,TURN LEFT INTO VICTORIA STREET, PROCEED STRAIGHT AND JOIN ELSBURG ROAD,PROCEED STRAIGHT AND JOIN OLIVIER ROAD,PROCEED STRAIGHT AND JOIN WERBER ROAD,PROCEED STRAIGHT AND JOIN OSBORN ROAD,TURN LEFT INTO NITROGEN STREET DROP OFF AND LOAD,TURN LEFT INTO DRAGON STREET DROP OFF AND LOAD,TURN RIGHT INTO OSBORN ROAD,PROCEED STRAIGHT INTO LEONDALE ROAD,TURN LEFT INTO R103,OLD HEIDELBURG ROAD, TURN LEFT INTO KERATANANG STREET DROP OFF,TURN RIGHT INTO PHELANDABA STREET AND RADAMELA STREET DROP OFF AND LOAD, AND RETURN BACK UNTIL ELSBURG JOIN MEYER STREET,TURN RIGHT INTO JACK STREET,TURN RIGHT INTO RAILWAY STREET,TURN LET INTO GERMISTON STATION TAXI RANK.
- 7.1.1.2 ZONKIZIZWE TAXI RANK (Origin), GERMISTON STATION MAIN TAXI RANK (Destination) -GPEMM(GGTA)0919.A1(1001OT1001N300055625)FROM ZONKIZIZWE TAXI RANK LOAD, TURN RIGHT INTO M53, PROCEED STRAIGHT AND JOIN MERCURY STREET DROP OFF, PROCEED STRAIGHT AND JOIN OSBORN STREET DROP OFF, PROCEED STRAIGHT AND JOIN OLIVER STREET DROP OFF, PROCEED STRAIGHT INTO ELSBURG DROP OFF AND LOAD, TURN RIGHT INTO AND DUNKIRK STREET DROP OFF AND LOAD, TURN LEFT INTO RAILWAY STREET DROP OFF, TURN RIGHT INTO GERMISTON STATION TAXI RANK DROP OFF AND LOAD AND RETURN BACK SAME ROUTE TO ZONKIZIZWE TAXI RANK.
- 7.1.1.3 GERMISTON STATION MAIN TAXI RANK (Origin), MANAKO SHOPPING CENTRE(WADEVILLE) (Destination) -GPEMM(GGTA)0921(1001N31001UV00055626)FROM GERMISTON STATION TAXI RANK LOAD, TURN LEFT INTO RAILWAY STREET, TURN RIGHT INTO OOSTHUIZEN STREET, TURN LEFT INTO VICTORIA STREET, PROCEED STRAIGHT AND JOIN ELSBURG ROAD DROP OFF, PROCEED STRAIGHT AND JOIN OLIVIER ROAD DROP OFF, PROCEED STRAIGHT AND JOIN WERBER ROAD DROP OFF, PROCEED STRAIGHT AND JOIN OSBORN ROAD DROP OFF, TURN RIGHT INTO DEKEMA ROAD DROP OFF, INTO MANAKO SHPOPPING CENTRE DROP OFF AND LOAD AND RETURN BACK SAME ROUTE TO GERMISTON STATION TAXI RANK.
- 7.1.1.3 GERMISTON STATION MAIN TAXI RANK (Origin), MANAKO SHOPPING CENTRE (WADEVILLE) (Destination) -GPEMM (GGTA)0921.A1 (1001N31001UV00055627) FROM GERMISTON STATION TAXI RANK LOAD, TURN RIGHT INTO QUARRY STREET, TURN RIGHT INTO RAILWAY STREET, TURN RIGHT INTO LINTON JONES STREET, PROCEED STRAIGHT INTO POWER STREET, WERBER ROAD DROP OFF AND LOAD, PROCEED STRAIGHT AND JOIN OSBORN ROAD DROP OFF AND LOAD, TURN LEFT INTO LAMP STREET, TURN RIGHT INTO MANCHESTER STREET DROP OFF AND LOAD, TURN LEFT INTO DEKEMA STREET DROP OFF AND LOAD , TURN RIGHT INTO DEKEMA STREET, INTO MANAKO SHOPPING CENTRE DROP OFF AND LOAD. RETURN ROUTE: FROM MANAKO, TURN RIGHT INTO BLACK REEF ROAD, TURN RIGHT INTO RUSSEL ROAD DROP OFF AND LOAD, PROCEED STRAIGHT AND JOIN JOUBERT STREET, TURN LEFT INTO MEYER STREET, TURN RIGHT INTO JACK STREET, TURN RIGHT INTO RAILWAY STREET, INTO GERMISTON STATION TAXI RANK.
- 7.1.1.3 GERMISTON STATION MAIN TAXI RANK (Origin), DUKATHOLE TAXI RANK (Destination) -GPEMM(GGTA)0922(1001N31000B400055628)FROM GERMISTON STATION TAXI RANK LOAD, TURN LEFT INTO RAILWAY STREET, DROP OFF AND LOAD, PROCRED STRAIGHT AND JOIN LABBAS ROAD, DROP OFF AND LOAD, TURN LEFT INTO VAN LINGEN STREET DROP OFF AND LOAD, TURN RIGHT INTO MOLLER ROAD DROP OFF AND LOAD, TURN RIGHT INTO LINK STREET DROP OFF AJND LOAD, TURN LEFT INTO JACK PINAAR STREET DROP OFF AND LOAD, PROCEED STRAIGHT AND JOIN VAN LINGEN STREET, PROCEED STRAIGHT INTO DUKATHOLE TAXI RANK DROP OFF AND LOAD AND RETURN BACK SAME ROUTE TO GERMISTON STATION TAXI RANK .
- 7.1.1.3 GERMISTON STATION MAIN TAXI RANK (Origin), DUKATHOLE EXTENSION 9 TEMPORARY ALLOCATED TAXI RANK (Destination) - GPEMM(GGTA)0922. A1(1001N31001UW00055629)FROM GERMISTON STATION TAXI RANK LOAD, TURN LEFT INTO RAILWAY STREET, DROP OFF AND LOAD, PROCEED STRAIGHT AND JOIN LABBAS ROAD, DROP OFF AND LOAD, TURN RIGHT INTO DUNKIRK ROAD, TURN LEFT INTO ELLISBURG ROAD DROP OFF AND LOAD, TURN LEFT INTO OSTEND STREET, PROCEED STRAIGHT INTO SIMON BEKKER ROAD, DROP OFF AND LOAD, TURN LEFT INTO HENDERSON ROAD, TURN RIGHT INTO MFULA ROAD, INTO DUKATHOLE EXTENSIN 9 TEMPORARY ALLOOCATED TAXI RANK DROP OFF AND LOAD AND RETURN BACK SAME ROUTE TO GERMISTON STATION TAXI RANK.

RETURN ROUTE :FROM EXTENSION 9 RANK,PROCEED STRAIGHT INTO MZIMAYI STREET,TURN LEFT INTO SENZELA STREET,TURN LEFT INTO SIMON BEKKER STREET,TURN LEFT INTO LOWER BOKSBURG DROP OFF AND LOAD,PROCEED STRAIGHT AND JOIN LINTON JONES ROAD,TURN RIGHT INTO RAILWAY STREET,TURN RIGHT INTO GERMISTON STATION TAXI RANK.

7.1.1.3 GERMISTON STATION MAIN TAXI RANK (Origin), PHOLA PARK TEMPORARY ALLOCATED TAXI RANK (Destination) - GPEMM(GGTA)0923.A1(1001N31001UX00055630)FROM GERMISTON STATION TAXI RANK LOAD, TURN RIGHT INTO RAILWAY STREET, TURN RIGHT INTO LINTON JONES STREET, PROCEED STRAIGHT

INTO POWER STREET, WERBER ROAD DROP OFF AND LOAD, PROCEED STRAIGHT AND JOIN ALBERTON ROAD, TURN LEFT INTO 2ND AVENUE, TURN RIGHT INTO DU PLESSIS STREET DROP OFF, TURN RIGHT INTO VOORTREKKER STREET DROP OFF, ROAD, RIGHT INTO SWARTKPOPPIES ROAD DROP OFF, PROCEED STRAIGHT AND JOIN POTGIETER STREET DROP OFF, TURN LEFT INTO JACOB STREET DROP OFF, TURN RIGHT AND JOIN BOSWORTH STREET DROP OFF, PROCEED STRAIGHT AND JOIN KHUMALO STREET, PROCEED STRAIGHT INTO PHJOL PARK TEMPORARY ALLOCATED TAXI RANK DROP OFF AND LOAD, AND RETURN BACK SAME ROUTE TO GERMISTON STATION TAXI RANK.

- 7.1.1.3 GERMISTON STATION MAIN TAXI RANK (Origin), PHOLA PARK TEMPORARY ALLOCATED TAXI RANK (Destination) - GPEMM(GGTA)0923(1001N31001UX00055631)FROM GERMISTON STATION TAXI RANK LOAD,TURN RIGHT INTO RAILWAY STREET,TURN RIGHT INTO LINTON JONES STREET, PROCEED STRAIGHT INTO POWER STREET, WERBER ROAD DROP OFF AND LOAD,PROCEED STRAIGHT AND JOIN ALBERTON ROAD,TURN LEFT INTO 2ND AVENUE,TURN RIGHT INTO DU PLESSIS STREET DROP OFF,TURN RIGHT INTO VOORTREKKER STREET DROP OFF,TURN RIGHT INTO RING ROAD DROP OFF,PROCEED STRAIGHT AND JOIN HEIDELBURG ROAD, PROCEED STRAIGHTAND JOIN VEREENIGING ROAD, TURN RIGHT AND JOIN BOSWORTH STREET DROP OFF, PROCEED STRAIGHT AND JOIN KHUMALO STREET, PROCEED STRAIGHT INTO PHJOL PARK TEMPORARY ALLOCATED TAXI RANK DROP OFF AND LOAD, AND RETURN BACK SAME ROUTE TO GERMISTON STATION TAXI RANK.
- 7.1.1.3 GERMISTON STATION MAIN TAXI RANK (Origin), PHOLA PARK TEMPORARY ALLOCATED TAXI RANK (Destination) - GPEMM(GGTA)0923.A2(1001N31001UX00055632)FROM GERMISTON STATION TAXI RANK LOAD,PROCEED STRAIGHT AND JOIN PLANTATION ROAD,TURN RIGHT INTO RAND ROAD,TURN LEFT INTO PARK STREET,TURN LEFT INTO JACK STREET,PROCEED STRAIGHT AND JOIN M2 WEST,TURNN LEFT INTO N3,PROCEED STRAIGHT AND JOIN R59 VEREENIGING ROAD,OFF RAMP INTO JACKSON STREET,PROCEED STRAIGHT AND JOIN K146,TURN LEFT INTO PHOLA PARK TEMPORARY ALLOCATED TAXI RANK AND RETURN BACK SAME ROUTE TO GERMISTON STATION TAXI RANK
- 7.1.1.3 GERMISTON STATION MAIN TAXI RANK (Origin), KRAFT STREET & AMBER ROAD TEMPORARY ALOOCATED TAXI RANK(ELANDSFONTEIN) (Destination) - GPEMM(GGTA)0924(1001N31001UY00055633)FROM GERMISTON TAXI RANK LOAD, TURN RIGHT INTO PLANTATION, TURN RIGHT TO RAND ROAD TURN LEFT TO PARK ROAD, TURN RIGHT TO MEYER STREET, TURN LEFT INTO JOHANN RISSIK STREET, TURN RIGHT INTO RIETFONTEIN ROAD DROP OFF AND LOAD, PROCEED STRAIGHT AND JOIN PRETORIA ROAD, PROCEED STRAIGHT AND JOIN KRAFT ROAD DROP OFF AND LOAD, TURN LEFT INTO AMBER ROAD, TURN RIGHT INTO ELANDSFONTEIN TAXI RANK DROP OFF AND LOAD AND RETURN BACK THE SAME ROUTE UNTIL VICTORIA STREET, PROCEED STRAIGHT INTO STATION STREET, PROCEED STRAIGHT INTO RAILWAY STREET, TURN LEFT INTO GERMISTON STATION TAXI RANK.
- 7.1.1.3 GERMISTON STATION MAIN TAXI RANK (Origin), KRAFT STREET & AMBER ROAD TEMPORARY ALOOCATED TAXI RANK(ELANDSFONTEIN) (Destination) GPEMM(GGTA)0924.A1(1001N31001UY00055634)FROM GERMISTON TAXI RANK LOAD, TURN RIGHT INTO PLANTATION, TURN RIGHT TO RAND ROAD TURN LEFT TO PARK ROAD, TURN RIGHT TO MEYER STREET, TURN RIGHT INTO MILNER STREET, PROCEED STRAIGHT AND JOIN KNIGHTS ROAD, DROP OFF AND LOAD, TURN RIGHT INTO SHAFT ROAD, DROP OFF AND LOAD, TURN LEFTINTO STANLEY STREET DROP OFF AND LOAD, TURN RIGHT INTO MAIN REEF ROAD, DROP OFF AND LOAD, TURN RIGHT INTO PIET ROAD DROP OFF AND LOAD, TURN RIGHT INTO MAIN REEF ROAD, DROP OFF AND LOAD, TURN LEFTINTO PIET ROAD DROP OFF AND LOAD, TURN RIGHT INTO MAIN REEF ROAD, DROP OFF AND LOAD, TURN LEFT INTO PIET ROAD DROP OFF AAND LOAD, PROCEED STRAIGHT AND JOIN HOMESSTAD ROAD DROP OFF AND LOAD, PROCEED STRAIGHT AND JOIN BARBARA ROAD DROP OFF AND LOAD, TURN LEFT INTO RICHARD AVE,TURN RIGHT INTO ECTAVIA ROAD,TURN RIGHT INTO NORTH REEF ROAD DROP OFF AND LOAD,TURN LEFT INTO BARBARA ROAD,PROCEED STRAIGHT AND JOIN NORTH ROAD,PROCEED STRAIGHT AND JOIN ATLAS ROAD,TURN LEFT INTO SERENADE WEG,TURN LEFT INTO AMBER ROAD IN TO ELANDSFONTEIN TAXI RANK DROP OFF AND LOAD AND RETURN BACK SAME ROUTE TO GERMISTON STATION TAXI RANK.

ALTERNATIVE RETURN ROUTE:FROM ELANDSFONTEIN RANK, TURN RIGHT INTO TURN RIGHT INTO SERENADE WEG ,PROCEED STRAIGHT AND JOIN LOLIFANT STREET,TURN RIGHT INTO BARBARA ROAD,TURN RIGHT INTO TUNEY WEG DROP OFF AND LOAD,TURTNN LEFT INTO GROSS STREET,DROP OFF AND LOAD,PROCEED STRIAGHT INTO EXCESS STREET,DROP OFF AND LOAD,PROCEED STRAIGHT INTO GROSS STREET,TURN RIGHTINTO EVERGREEEN ROAD,TURN LEFT INTO SAMEGREEN ROAD DROP OFF AND LOAD,TURN RIGHT INTO WINDSOR STREET,DROP OFF AND LOAD,TURN LEFT INTO ROAD AVENUE,TURN RIGHT INTO WINDSOR STREET,DROP OFF AND LOAD,TURN LEFT INTO ROAD AVENUE,TURN RIGHT INTO PRETORIA ROAD,DROP- OFF AND LOAD,TURN LEFT INTO SHAMROCK ROAD,PROCEED STRAIGHT AND JOIN MAIN REEF ROAD,TURN RIGHT INTO JOHANN RISSIK ROAD, PROCEED STRAIGHT AND JOIN VICTORIA STREET,TURN LEFT INTO SIMMER STREET,TURN RIGHT INTO WATSON STREET,TURN LEFT INTO KNOX STREET DROP OFF,PROCEED STRAIGHT AND JOIN SATATION STREET,PROCEED STRAIGHT INTO RAILWAY STREET DROP OFF ,INTO GERMISTON STATION TAXI RANK.

7.1.1.3 GERMISTON STATION MAIN TAXI RANK (Origin), GELDENHUIS ROAD TEMPORARY ALLOCATED TAXI RANK(MALVERN) (Destination) - GPEMM(GGTA)0925(1001N31001UZ10055635)FROM GERMISTON STATION TAXI RANK LOAD, TURN RIGHT INTO PLANTATION ROAD,TURN RIGHT INTO RAND ROAD,TURN LEFT INTO PARK ROAD,TURN RIGHT INTO MAYER STREET DROP OFF AND LOAD ALL THE WAY UNTIL GELDENHUIS ROAD ,TURN LEFT INTO JOHANN RISSIK STREET,TURN LEFT INTO WOYGHWOOD ROAD,TURN RIGHT INTO LOBELLA ROAD,TURN LEFT INTO CYDORVIA ROAD, JOIN GELDENHUIS ROAD TEMPORARY ALLOCATED TAXI RANK DROP OFF AND LOAD AND RETURN BACK SAME ROUTE TO GERMISTON STATION TAXI RANK.

7.1.1.4 GERMISTON STATION MAIN TAXI RANK (Origin), PLEIN STREET TEMPORARY ALLOCATED TAXI RANK(KEMPTON PARK) (Destination) - GPEMM(GGTA)0926(1001N31001V000055636)FROM GERMISTON STATION TAXI RANK,TURN RIGHT INTO PLANTATION ROAD,TURN RIGHT RAND ROAD,TURN LEFT INTO PARK ROAD, TURN RIGHT INTO MAYER STREET,TURN RIGHT INTO MILNER ROAD,PROCEED STRAIGHT AND JOIN KNIGHTS ROAD,TURN RIGHT INTO MAIN REEF ROAD,TURN LEFT INTO HOMESTEAD ROAD, PROCEED STRAIGHT AND JOIN BARBARA ROAD,PROCEED STRAIGHT INTO ISANDO ROAD DROP OFF AND LOAD TURN RIGHT INTO ANDRE GREYVENSTEIN ROAD, DROP OFF AND LOAD, TURN RIGHT INTO ELECTRON AVENUE,TURN RIGHT INTO PRETORIA ROAD,TURN LEFT INTO HOLIDAY, TURN LEFT INTO AIRPORT, DROP OFF, ALONG THE AIRPORT,TURN LEFT IMTO VOORTREKKER STREET,PROCEED STRAIGHT AND JOIN CENTRAL AVENUE,DROP OFF,TURN LEFT OIMT PRETORIA ROAD, TURN RIGHT INTO PLEIN STREET DROP OFF AND LOAD. RETURN ROUTE :FROM RANK TURN RIGHT INTO PRETORIA ROAD,PROCEED STRAIGHT AND JOIN JET PARK

RETURN ROUTE :FROM RANK TURN RIGHT INTO PRETORIA ROAD,PROCEED STRAIGHT AND JOIN JET PARK ROAD,TURN RIGHT INTO MAIN REEF ROAD,TURN LEFT INTO KRAFT ROAD AND RETURN BACK SAME ROUTE TO GERMISTON STATION TAXI RANK.

- 7.1.1.4 GERMISTON STATION MAIN TAXI RANK (Origin), FIELD WEG TEMPORARY ALLOCATED TAXI RANK (ENGELO) (Destination) - GPEMM(GGTA)0927(1001N31001V100055637)FROM GERMISTON STATION TAXI RANK LOAD, TURN RIGHT INTO PLANTATION, TURN RIGHT INTO RAND ROAD, TURN LEFT INTO PARK ROAD, TURN RIGHT INTO MAYER STREET, PROCEED STRAIGHT AND JOIN JOHANN RISSIK STREET, PROCEED STRAIGHT AND JOIN MAIN REEF ROAD, DROP OFF AND LOAD, PROCEED STRAIGHT INTO FIELD WEG TEMPORARY ALLOCATED TAXI RANK (ENGELO)DROP OFF AND LOAD AND RETURN BACK SAME ROUTE TO GERMISTON STATION TAXI RANK.
- 7.1.1.4 GERMISTON MAIN TAXI RANK (Origin), RAMAPHOSA/REIGER PARK EXT1,2&5 TEMPORARY ALLOCATED TAXI RANK(FISH EAGLE TRAFFIC CIRCLE) (Destination - GPEMM(GGTA)1013(1001MM1001O300184904) GERMISTON MAIN TAXI RANK RAMAPHOSA TAXI RANK FROM GERMISTON TAXI RANK TURN LEFT INTO RAILWAY STREET, PROCEED AND JOIN LABASSEC STREET, TURN RIGHT INTO DUNKIRK STREET, TURN LEFT ELSBURG ROAD, PROCEED STRAIGHT AND TURN LEFT INTO VOORTREWKKER STREET, TURN LEFT INTO BRUG ROAD, PROCEED AND JOIN ELSBURG ROAD, TURN LEFT INTO RAMOPHOSA TAXI RANK AND RETURN BARG THE SAME ROUTE.
- 7.1.1.4 GERMISTON MAIN TAXI RANK (Origin), Malvern (Jules Str.& Geldenhuis Stenlope) (Destination) -GPEMM(GGTA)0923A(1001MM1000HO10184905)FROM GERMISTON STATION TAXI RANK LOAD, TURN RIGHT INTO PLANTATION ROAD,TURN RIGHT INTO RAND ROAD,TURN LEFT INTO PARK ROAD,TURN RIGHT INTO MAYER STREET DROP OFF AND LOAD ALL THE WAY UNTIL GELDENHUIS ROAD ,TURN LEFT INTO JOHANN RISSIK STREET,TURN LEFT INTO WOYGHWOOD ROAD,TURN RIGHT INTO LOBELLA ROAD,TURN LEFT INTO CYDORVIA ROAD, JOIN GELDENHUIS ROAD TEMPORARY ALLOCATED TAXI RANK DROP OFF AND LOAD AND RETURN BACK SAME ROUTE TO GERMISTON STATION TAXI RANK.
- 7.1.1.4 GERMISTON MAIN TAXI RANK (Origin), WINDMILL PARK TEMPORARY ALLOCATED TAXI RANK (Destination) -GPEMM(GGTA)1011(1001MM1001NZ00184906)FROM GERMISTON TAXI RANK TURN LEFT INTO RAILWAY STREET, TURN RIGHT INTO OOSTHUISEN STREET, TURN LEFT INTO VICTORIA STREET, TURN LEFT INTO VOORTREKKER STREET, PROCEED STRAIGHT AND TURN LEFT INTO BRUG STREET, TURN LEFT INTO HEIDELBURG ROAD, PROCEED STRAIGHT AND TURN LEFT INTO VAN-DYK ROAD, TURN RIGHT INTO (R21 BOKBURG) RONDEBUILT ROAD, TURN LEFT INTO EAST CENTRAL ROAD, PROCEED TO WIND MILL PARK TAXI RANK OFFLOAD AND LOAD, RETURN BACK THE SAME ROUTE.
- 7.1.1.4 GERMISTON MAIN TAXI RANK (Origin), CARNIVAL CITY TAXI RANK (Destination) -GPEMM(GGTA)1002(1001MM1001ZX00184907)GERMISTON PHUMLA/ BUHLE/ RONDEBUILT CARNIVAL TAXI RANK FROM PHUMLA LUTHANDO TAXI RANK, TURN RIGHT INTO LEONDALE ROAD, PROCEED STRAIGHT, TURN RIGHT INTO BRAKPAN ROAD, PROCEED STRAIGHT TO CARNIVAL, TURN LEFT INTO BENONI ROAD, TURN LEFT BOKSBURG ROAD M56, TURN LEFT INTO CARNIVAL TAXI RANK AND RETURN BURG THE SAME ROUTE ROUTE B. FROM BUHLE PARK NITROGEN TAXI RANK, TURN RIGHT INTO OABORN ROAD, TURN LEFT AND JOIN VAN DYK, PROCEED AND JOIN BRAKPAN ROAD, PROCEED STRAIGHT TO AND OFFLOAD AT CARNIVAL, TURN LEFT INTO BENONI ROAD, TURN LEFT INTO BOKSBURG ROAD M56, TURN LEFT INTO TANGE VIEW AT CARNIVAL TAXI RANK, RETURN BACK THE SAME ROUTE. ROUTE B. FROM RONDERBUILT PHELINDABA STREET, TURN LEFT TO RADAMELA ROAD, PROCEED AND JOIN HEIDELBURG ROAD, TURN RIGHT INTO LEONDALE ROAD, TURN RIGHT INTO BRAKPAN ROAD, PROCEED STRAIGHT TO CARNIVAL OFFLOAD AND LOAD, TURN LEFT INTO BENONI ROAD, TURN LEFT INTO BOKSBURG ROAD M56, TURN LEFT INTO RANGE VIEW AND PROCEED STRAIGHT INTO CARNIVAL TAXI RANK, OFFLOD
- 7.1.1.4 GERMISTON MAIN TAXI RANK (Origin), CARNIVAL CITY TAXI RANK (Destination) -GPEMM(GGTA)1008(1001MM1001ZX00184909)GERMISTON MAIN TAXI RANK CARNIVAL MALL TAXI RANK PHUMLA –CARNIVAL MALL LUTHANDO TAXI RANK STOP TURN RIGHT LEONDALE ROAD PROCEED STRAIGHT TURN RIGHT BRAKPAN RD

AND LOAD, RETURN BACK THE SAME ROUTE.

PROCEED STRAIGHT OFF LOADING AT CARNIVAL TURN LEFT BENONI HRD TURN LEFT BOKSBURG ROAD (M56) TURN LEFT RANGE VIEW CARNIVAL TAXI RANK AND RETURN SAME ROUTE BUHLE PARK TO CARNIVAL MALL

NITROGEN TAXI RANK TURN RIGHT TO OSBON TURN LEFT JOIN VYN DYK BRAKPAN RD PROCEED STRAIGHT OFF LOADING AT CARNIVAL TURN LEFT BENONI RD TURN LEFT BOKSBURG ROAD(M56) TURN LEFT RANGE VIEW CARNIVAL TAXI RANK AND RETURN SAME ROUTE

RONDERBULT TO CARNIVAL MALL PHELANDABA STR TURN LEFT TO RADAMELA TO JOIN HEIDELBURG ROAD TO TURN RIGHT LEONDALE ROAD BRAKPAN RD PROCEED STRAIGHT OFF LOADING AT CARNIVAL TURN LEFT BENONI RD TURN LEFT BOKSBURG RAOD (M56) TURN LEFT RANGE VIEW CARNIVAL TAXI RANK AND RETURN SAME ROUTE

RONDERBULT – EAST RAND MALL

PHELANDABA STR TURN LEFT TO JOIN RADAMELA STR STOP SIGN TURN RIGHT TO JOIN HEIDELBURG RD TURN RIGHT JOIN LEONDALE RD TO JOIN VYN DYK RD TURN LEFT TO RICHARD ST PROCEED STRAIGHT BOKSBURG DROP OFF RIGHT OOSERLIG ST TURN LEFT COMMISSIONER RD TURN RIGHT TO COME T ROAD TURN RIGHT TO RONDERBULT ST PROCEED STRAIGHT TURN REETFONTEIN RD PROCEED STRAIGHT TURN RIGHT BENTHAL AVE TURN RIGHT EAST RAND MALL TAXI RANK AND RETURN

7.1.1.4 Leondale (Old Heidelberg) (Origin), KLEIN (Hillbrow) (Destination) - GPEMM(GGTA)1004(1000BG13612B10184911) LEONDALE TAXI RANK JOHANNESBURG FROM LEONDALE TAXI RANK PROCEED STRAIGHT NAD JOIN GOUSBLOM WEG, TURN LEFT INTO DEDERVEN WEG, TURN RIGHT INTO BLOU BOK WEG, TURN LEFT INTO ALBERTON ROAD, TURN RIGHT INTO N3, PROCEED STRAIGHT AND OFF RAMP INTO M2, PROCEED AND OFFLOAD AT CLEVELAND, PROCEED WITH M2 AND OFFLOAD AT DENVER, PROCEED AND OFFLOAD AT BENROSE, PROCEED AND OFFRAMP INTO JOE SLOVO STREET, TURN LEFT INTO MOSELEY STREET, TURN RIGHT INTO END STREET, TURN LEFT INTO JEPPE STREET, TURN RIGHT INTO KRUIS STREET, PROCEED AND JOIN WANDERES STREET, TURN RIGHT INTO PLEIN STREET, PROCEED AND JOIN KLEIN STREET OFFLOAD AND LOAD, RETURN BACK THE SAME ROAD.

ROUTE B. FROM PHUMLA TAXI RANK LUTHANDO STREET, TURN LEFT INTO LEONDALE ROAD, TURN RIGHT TO JOIN N3, PROCEED STRAIGHT AND OFF RAMP INTO M2, PROCEED AND OFFLOAD AT CLEVELAND, PROCEED WITH M2 AND OFFLOAD AT DENVER, PROCEED AND OFFLOAD AT BENROSE, PROCEED AND OFFRAMP INTO JOE SLOVO STREET, TURN LEFT INTO MOSELEY STREET, TURN RIGHT INTO END STREET, TURN LEFT INTO JEPPE STREET, TURN RIGHT INTO KRUIS STREET, PROCEED AND JOIN WANDERES STREET, TURN RIGHT INTO PLEIN STREET, PROCEED AND JOIN KLEIN STREET OFFLOAD AND LOAD, RETURN BACK THE SAME ROAD.

ROUTE C. FROM RONDERBUILT PHELANDABA STREET, TURN LEFT INTO RATAMELA, TURN RIGHT INTO HEIDELBURG ROAD, PROCEED AND JOIN ALBERTON ROAD, TURN RIGHT INTO N3, PROCEED STRAIGHT AND OFF RAMP INTO M2, PROCEED AND OFFLOAD AT CLEVELAND, PROCEED WITH M2 AND OFFLOAD AT DENVER, PROCEED AND OFFLOAD AT BENROSE, PROCEED AND OFFRAMP INTO JOE SLOVO STREET, TURN LEFT INTO MOSELEY STREET, TURN RIGHT INTO END STREET, TURN LEFT INTO JEPPE STREET, TURN RIGHT INTO KRUIS STREET, PROCEED AND JOIN WANDERES STREET, TURN RIGHT INTO PLEIN STREET, PROCEED AND JOIN WANDERES STREET, TURN RIGHT INTO PLEIN STREET, PROCEED AND JOIN KLEIN STREET OFFLOAD AND LOAD, RETURN BACK THE SAME ROAD. ROUTE D. FROM BUHLE PARK NITROGEN TAXI RANK, TURN RIGHT INTO OABORN ROAD, TURN RIGHT AND JOIN ALBERTON ROAD, PROCEED STRAIGHT AND JOIN N3, PROCEED STRAIGHT AND OFF RAMP INTO M2, PROCEED AND OFFLOAD AT CLEVELAND, PROCEED WITH M2 AND OFFLOAD AT DENVER, PROCEED AND OFFLOAD AT DENVER, PROCEED AND OFFLOAD AND LOAD, STREET, TURN LEFT INTO MOSELEY STREET, TURN RIGHT INTO END STREET, TURN RIGHT INTO MSELEY STREET, TURN RIGHT INTO END STREET, TURN LEFT INTO MOSELEY STREET, TURN RIGHT INTO END STREET, TURN RIGHT INTO MOSELEY STREET, TURN RIGHT INTO END STREET, TURN RIGHT INTO KRUIS STREET, STREET, TURN RIGHT INTO KRUIS STREET, STREET, TURN RIGHT INTO KRUIS STREET, TURN RIGHT INTO FLEIN STREET, PROCEED AND JOIN KLEIN STREET, TURN RIGHT INTO HOAD, RETURN BACK THE SAME ROAD.

7.1.1.4 GERMISTON MAIN TAXI RANK (Origin), Plein & Wanderas (Plein & Wanderers) (Destination) -GPEMM(GGTA)0924A1(1001MM1000FM10184912)FROM GERMISTON STATION TAXI RANK,TURN RIGHT INTO PLANTATION ROAD,TURN RIGHT RAND ROAD,TURN LEFT INTO PARK ROAD, TURN RIGHT INTO MAYER STREET,TURN RIGHT INTO MILNER ROAD,PROCEED STRAIGHT AND JOIN KNIGHTS ROAD,TURN RIGHT INTO MAIN REEF ROAD,TURN LEFT INTO HOMESTEAD ROAD, PROCEED STRAIGHT AND JOIN BARBARA ROAD,PROCEED STRAIGHT INTO ISANDO ROAD DROP OFF AND LOAD TURN RIGHT INTO ANDRE GREYVENSTEIN ROAD, DROP OFF AND LOAD, TURN RIGHT INTO ELECTRON AVENUE,TURN RIGHT INTO PRETORIA ROAD,TURN LEFT INTO HOLIDAY, TURN LEFT INTO AIRPORT, DROP OFF, ALONG THE AIRPORT,TURN LEFT IMTO VOORTREKKER STREET,PROCEED STRAIGHT AND JOIN CENTRAL AVENUE,DROP OFF,TURN LEFT OIMT PRETORIA ROAD, TURN RIGHT INTO PLEIN STREET DROP OFF AND LOAD.

RETURN ROUTE :FROM RANK TURN RIGHT INTO PRETORIA ROAD,PROCEED STRAIGHT AND JOIN JET PARK ROAD,TURN RIGHT INTO MAIN REEF ROAD,TURN LEFT INTO KRAFT ROAD AND RETURN BACK SAME ROUTE TO GERMISTON STATION TAXI RANK.

7.1.1.4 GERMISTON MAIN TAXI RANK (Origin), Villa Lisa (Boksburg) (Destination) -

GPEMM(GGTA)1005(1001MM1205DC00184913) GERMISTON MAIN TAXI RANK DAWN PARK – VILLA LISSA TAXI RANK FROM GERMISTON TAXI RANK TURN LEFT INTO RAILWAY STREET, TURN RIGHT INTO OOSTHUISEN STREET, TURN LEFT INTO VICTORIA STREET, TURN LEFT INTO VOORTREKKER STREET, PROCEED STRAIGHT AND TURN LEFT INTO BRUG STREET, TURN LEFT INTO HEIDELBURG ROAD, TURN LEFT INTO WEST CENTRAL ROAD, OFFLOAD AND LOAD, TURN RIGHT INTO SABLE STREET OFFLOAD, PROCEED

STRAIGHT AAND JOIN HASSIK STREET, , PROCEED AND JOIN PATRIDGE STREET OFFLOAD AND LOAD, TURN RIGHT INTO ELEPHANT STREET, TURN LEFT INTO WATERBURG STREET, TURN LEFT INTO LAMA STREET, PROCEED TO MABATO STREET, PROCEED STRAIGHT TO VILLA VISSA TAXI RANK AND RETURN BACK THE SAME ROUTE.

7.1.1.5 SPRUITVIEW SHOPPING CENTRE (Origin), ALBERTON TAXI RANK (Destination) -GPEMM(GGTA)0926A1(1001US1001OU00184914)SPRUITVIEW TAXI RANK ALBERTON TAXI RANK FROM SPRUITVIEW TAXI RANK TURN RIGHT INTO R53 AND PROCEED STRAIGHT AND TURN LEFT INTO R103, PROCEED AND TURN LEFT INTO R554, PROCEED STRAIGHT AND JOIN VOORTREKKER TO ALBERTON TAXI RANK.

ALTERNATIVEL 1. FROM PHUMULA EXTENTION 21 TAXI RANK, TURN RIGHT INTO R53 AND PROCEED STRAIGHT AND TURN LEFT INTO R103, PROCEED AND TURN LEFT INTO R554, PROCEED STRAIGHT AND JOIN VOORTREKKER TO ALBERTON TAXI RANK.

ALTERNATIVEL 2. FROM SPAR TAXI RANK TURN RIGHT INTO GUOSBLOM STREET, TURN LEFT INTO NEDERVEENWEG, PROCEED AND JOIN R554, PROCEED AND JOIN VOORTREKKER STREET TO ALBERTON TAXI RANK, RETURN BACK THE SAME ROUTE/S

- 7.1.1.5 GERMISTON STATION MAIN TAXI RANK (Origin), VEREENIGING TAXIDO JUCTION TAXI RANK (Destination) -GPEMM(GGTA)0908a(1001N31001I310185822)GERMISTON STATION TAXI RANK TAXIDO JUNCTION PLATFORM 37. VEREENIGING FROM GERMISTON STATION TAXI RANK LOAD, TURN TURN RIGHT INTO PLANTATION STREET, TURN RIGHT INTO RAND ROAD, TURN LEFT INTO PARK STREET, TURN LEFT INTO JACK STREET.PROCEED STRAIGHT INTO M2 WEST.TURN RIGHT INTO N3 SOUTH.PROCEED STRAIGHT INTO N12, PROCEED STRAIGHT AND JOIN R59, OFF RAMP INTO SWARTKPOPPIES DROP OFF AND LOAD, OFF RAMP INTO KLIPRIVIER DROP OFF, OFF RAMP INTO RAND VAAL 39 DROP OFF AND LOAD, PROCEED STRAIGHT INTO BLOCKHOUSE STOP ONE DROP OFF AND LOAD, OFF RAMP INTO RAND EVATON DROP OFF AND LOAD, OFF RAMP INTO RAND VAAL WALKERVILLE, PROCEED STRAIGHT INTO HENLEY DRIVE DRO OFF AND LOAD, PROCEED STRAIGHT INTO MEYER STREET DROP OFF, OFF RAMP INTO JOHANDEO ROAD DROP OFF AND LOAD OFF RAMP INTO VERWOERD DROP OFF AND LOAD PROCEED STRAIGHT INTO VILLIERS REDAN DROP OFF AND LOAD.OFF RAMP INTO VOORTREKKER STREET.DROP OFF .TURN LEFT INTO BEACONSFIELD, PROCEED STRAIGHT INTO VEREENIGING TAXIDO JUNCTION TAXI DROP OFF AND LOAD. RETURN ROUTE : RETURN BACK SAME ROUTE UNTIL GERMISTON, TURN RIGHT ITMO REFINERY ROAD., TURN LEFT INTO JACK STREET DROP OFF, PROCEED STRAIGHT INTO PARLK ROAD DROP OFF, TURN RIGHT INTO RAILWAY STREET, DROP OFF, TURN LEFT INTO GERMISTON STATION TAXI RANK. ALTINATIVE: FROM GERMISTON STATION MAIN TAXI RANK LOAD, TURN RIGHT INTO PLANTATION STREET, TURN RIGHT INTO RAND ROAD, TURN LEFT INTO PARK STREET, LEFT INTO JACK STREET, PROCEED STRAIGHT AND JOIN M2 WEST, TURN RIGHT INTO N3 SOUTH, PROCEED STRAGHT AND JOIN N12, PROCEED AND JOIN R59, OFF RAMP AT ROUX ROAD, PROCEED AND JOIN ST. PATRICK ROAD, DROP OFF AND LOAD, TURN LEFT INTO FALCON ROAD, TURN RIGHT INTO PALM SPRINS MALL TAXI RANK, TURN LEFT INTO R55, PROCEED STRAIGHT AND JOIN RESIDENSIA ROAD TO JOIN R82, TURN RIGHT AND PROCEED STRAIGHT TO VEREENIGING, TURN RIGHT INTO VEREENIGING TAXIDO JUNKTION TAXI RANK OFFPLOAD AND LOAD, RETURN ROUTE: TURN RIGHT INTO UNION STREET, TURN RIGHT INTO VOORTREKKER STREET R82, PROCEED AND JOIN R59, PROCEED AND AND JOIN MEYERTON ROAD, PROCEED AND TURN LEFT TO JOIN **R59 TO GERMISTON TAXI RANK.**
- 7.1.1.5 GERMISTON MAIN TAXI RANK (Origin), GELDENHUIS (Germiston Other) (Destination) -GPEMMGGTA0908(1001MM133SMP00185824)FROM GERMISTON STATION TAXI RANK LOAD, TURN RIGHT INTO PLANTATION ROAD,TURN RIGHT INTO RAND ROAD,TURN LEFT INTO PARK ROAD,TURN RIGHT INTO MAYER STREET DROP OFF AND LOAD ALL THE WAY UNTIL GELDENHUIS ROAD ,TURN LEFT INTO JOHANN RISSIK STREET,TURN LEFT INTO WOYGHWOOD ROAD,TURN RIGHT INTO LOBELLA ROAD,TURN LEFT INTO CYDORVIA ROAD, JOIN GELDENHUIS ROAD TEMPORARY ALLOCATED TAXI RANK DROP OFF AND LOAD AND RETURN BACK SAME ROUTE TO GERMISTON STATION TAXI RANK.
- 7.1.1.5 GERMISTON MAIN TAXI RANK (Origin), Chris Hani Informal (Benoni) (Destination) GPEMMGGTA1001 (1001MM1203EJ00185825)GERMISTON MAIN TAXI RANK RONDEBUILT / MAPLETON CHRIS HANI MALL TAXI RANK FROM RONDERBUILT CORNER RATAMELA AND PHILINDABA STREET TURN LEFT INTO PHELINDABA, TURN RIGHT INTO HEIDELBURG ROAD, TURN LEFT INTO LEONDALE ROAD, PROCEED AND JOIN BRICKFIELD ROAD, PROCEED STRAIGHT AND TURN LEFT INTO CHRIS HANI MALL TAXI RANK DROP OFF AND LOAD. RETURN BACK THE SAME ROUTE ROUTE B. FROM MAPLETON TAXI RANK TURN RIGHT LUTHANDO STREET, PROCEED STRAIGHT AND TURN LEFT INTO LEONDALE ROAD, PROCEED AND JOIN BRICKSFIELD ROAD, PROCEED STRAIGHT AND TURN LEFT INTO LEONDALE ROAD, RETURN BACK THE SAME ROUTE.
- 7.1.1.5 GERMISTON MAIN TAXI RANK (Origin), RANDBURG MAIN TAXI RANK (Destination) -GPEMM(GGTA)1019A(1001MM1001RB10185827)FROM GERMISTON TAXI RANK TURN RIGHT TO PLANTATION ROAD, TURN RIGHT TO HIGH ROAD, TURN LEFT TO PARK ROAD, PROCEED STRAIGHT TO JACK STREET, M2 WEST AND TURN RIGHT TO N3 NORTH FREEWAY OFFRAMP TO MARLBORO DRIVE, TURN LEFT DROP OFF AND LOAD, PROCEED STRAIGHT AND TURN LEFT TO KATHERINE STREET VIA SANDTON DROP AND LOAD AND PROCEED AND TURN RIGHT INTO WILLIAM NICOL DRIVE, TURN LEFT TO REPUBLIC DRIVE, TURN RIGHT INTO JAN SMUTS DRIVE, PROCEED STRAGHT TO RANDBURG TAXI RANK AND RETURN BACK TO GERMISTON THE SANE ROUTE.

7.1.1.5 GERMISTON MAIN TAXI RANK (Origin), ALBERTON TAXI RANK (Destination) -

GPEMM(GGTA)1012(1001MM1001OU00185828)FROM GERMISTON TAXI RANK TURN LEFT INTO RAILWAY STREET, TURN RIGHT INTO DUNKIRK ROAD, TURRN LEFT INTO M53 ELSBURG ROAD, PROCEED STRAIGHT AND TURN LEFT INTO VOORTREKKER STREET, TURN LEFT INTO DRUG ROAD, TURN RIGHT INTO M35 ELSPARK ROAD, TURN LEFT INTO R554 BRAKPAN ROAD, OFF LOAD AND LOAD, PROCEED AND TURN RIGHT TO JOIN R550 NIGEL ROAD, PROCEED AND TURN RIGHT INTO M63, PROCEED AND TURN RIGHT TO JOIN NORTH ROAD, TURN LEFT INTO NIGEL TAXI RANK, DROP OFF, PROCEED AND TURN LEFT INTO NORTHERN ROAD, TURN LEFT TO R51, TURN RIGHT TO NANNA STREET TURN LEFT TO ARALA PARK TAXI RANK, DROP OFF AND LOAD, RETURN BACK TO NIGEL TAXI RANK, TURN LEFT TO R51, TURM LEFT TO M63 DUNNO TIAR, TURN LEFT TO N17, TURN RIGHT TO M53 OSBORN ROAD, TURN LEFT TO ELSBURG ROAD, PROCEED AND JOIN PRESIDENT STREET TO JOIN MEYER STREET, TURN RIGHT TO JACK STREET, PROCEED AND JOIN PARK ROAD PROCEED, TURN RIGHT AND JOIN RAILWAY STREET, TURN LEFT INTO GERMISTON TAXI RANK DROP OFF AND LOAD.

ALTERNATIVE: FROM GERMISTON TAXI RANK TURN LEFT INTO RAILWAY STREET, TURN RIGHT INTO DUNKIRK ROAD, TURRN LEFT INTO M53 ELSBURG ROAD, LOAD FROM DEKEMA MALL WADEVILLE TURN LEFT AND RIGHT INTO DEKEMA ROAD, TURN RIGHT TO JOIN OSBORN ROAD M53, TURN LEFT TO JOIN R554 BRAKPAN ROAD, TURN RIGHT INTO M35 RONDEBULT ROAD, LEFT INTO R550 NIGEL ROAD, PROCEED STRAIGHT AND TURN LEFT INTO SONOROR STREET, TURN INTO DUDUZA TAXI RANK OFFLOAD AND LOAD, TURN LEFT ON THE SAME ROUTE AND RIGHT INTO R550 KLIPRIVIER ROAD, TURN RIGHT TO JOIN R103 ALBERTON ROAD, TURN LEFT INTO R554, RIGHT INTO BLACK REEF ROAD, PROCEED STRAIGHT AND JOIN M37, TURN RIGHT INTO DEKEMA ROAD M94 DROP OFF AND LOAD, RETURN THE SAME ROUTE.

7.1.1.5 GERMISTON MAIN TAXI RANK (Origin), Duduza (Duduza) (Destination) -GPEMM(GGTA)1010(1001MM1000OA00185829)FROM GERMISTON STATION RANK TURN LEFT INTO RAILWAY STREET, TURN RIGHT INTO DUNKIRK ROAD, TURN LEFT INTO ELSBURG ROAD,, PROCEED TO OLIVER ROAD, WEBBER ROAD, TURN LEFT INTO N17, OFFRAMP INTO BRAKPAN ROAD, TURN RIGHT INTO ERGO ROAD M45, TURN RIGHT INTO 14TH VAENUE, OFFLOAD AND TURN LEFT INTO VLAKFONTEIN ROAD,TURN RIGHT INTO DUDUZA MAIN TAXI RANK, RETURN BACK THE SAME ROUTE.
B. FROM DEKEMA MALL WADEVILLE TURN RIGHT INTO OSBORN ROAD M53, PROCEED STRAIGHT AND TURN LEFT INTO R554, PPROCEED STRAIGHT AND JOIN M63 SPRINGS ROAD LOAD AND OFFLOAD, TURN RIGHT INTO ERGO ROAD M45, TURN RIGHT INTO 12TH AVENUE, OFFLOAD AND LOAD, PROCEED TO VLAKFONTEIN ROAD OFFLOAD AND LOAD, PROCEED AND JOIN BLACK ROAD TO DUDUZA MAIN TAXI RANK OFFLOD AND LOAD, RETURN BACK THE SAME ROUTE

7.1.1.5 GERMISTON MAIN TAXI RANK (Origin), Duduza (Duduza) (Destination) -GPEMMGGTA1010(1001MM1000A00185833)FROM GERMISTON STATION RANK TURN LEFT INTO RAILWAY STREET, TURN RIGHT INTO DUNKIRK ROAD, TURN LEFT INTO ELSBURG ROAD,, PROCEED TO OLIVER ROAD, WEBBER ROAD, TURN LEFT INTO N17, OFFRAMP INTO BRAKPAN ROAD, TURN RIGHT INTO ERGO ROAD M45, TURN RIGHT INTO 14TH VAENUE, OFFLOAD AND TURN LEFT INTO VLAKFONTEIN ROAD,TURN RIGHT INTO DUDUZA MAIN TAXI RANK, RETURN BACK THE SAME ROUTE.
B. FROM DEKEMA MALL WADEVILLE TURN RIGHT INTO OSBORN ROAD M53, PROCEED STRAIGHT AND TURN LEFT INTO R554, PPROCEED STRAIGHT AND JOIN M63 SPRINGS ROAD LOAD AND OFFLOAD, TURN RIGHT INTO ERGO ROAD M45, TURN RIGHT INTO 12TH AVENUE, OFFLOAD AND LOAD, PROCEED TO VLAKFONTEIN ROAD OFFLOAD AND LOAD, PROCEED AND JOIN BLACK ROAD TO DUDUZA MAIN TAXI RANK OFFLOD AND LOAD, RETURN BACK THE SAME ROUTE

1) AOGPGP0125457 2) BZ XIMBA 7003025665081 4	3) NO 8 VICTORIA STREET, GERMISITON, EKURHULENI, 1401 BIRCHLEIGH OAKMOOR TAXI ASSOCIATION
<ol> <li>not available New OL</li> <li>6)</li> </ol>	5) 1 x 15 (Seating) Gazette Number: EKU - New App 31 (10 Sep 2018)
7.1.) Proposed List of Routes 7.1.1.) Minibus taxi-type service	

- 7.1.1.1. OAKMOOR EAST TAXI RANK (Origin), ACCONHOEK TAXI RANK (MPUMALANGA) (Destination) -GPEMMOCTS1806(1000J01000PZ10051792)FROM OAKMOOR EAST TAXI RANK LOAD, TURN RIGHT INTO PRETORIA ROAD, PROCEED AND TURN LEFT INTO R25 PROCEED UNTIL T-JUNCTION TURN RIGHT INTO R50 ALONG THE ROUTE DROP OFF AND LOAD, PROCEED UNTIL BAPSFONTEIN CORNER R25 AND R50, TURN LEFT INTO R25 PROCEED STRAIGHT ALONG THE ROUTE DROP OFF AND LOAD, PROCEED UNTIL FOURWAYS STOP AND TURN LEFT CHURCH STREET TURN RIGHT INTO LANHAM PROCEED AND TURN LEFT INTO KORT STREET INTO BRONKHOURSPRUIT TAXI RANK DROP OFF AND LOAD AND RETURN BACK THE SAME ROUTE TO OAKMOOR EAST TAXI RANK.
- 7.1.1.2. OAKMOOR EAST TAXI RANK (Origin), DAVEYTON MAIN TAXI RANK (Destination) -

GPEMMOCTS1804(1000J01001K000051793)FROM OAKMOOR EAST TAXI RANK LOAD, TURN RIGHT INTO PRETORIA ROAD, PROCEED STRAIGHT AND JOIN R23 PROCEED AND CROSS R21, TURN LEFT AND JOIN 3RD AVENUE, PROCEED AND JOIN ELM STREET, PROCEED AND JOIN BIRCH STREET, PROCEED STRAIGHT UNTIL T-JUNCTION, TURN RIGHT INTO ZESFONTEIN ROAD, PROCEED AND JOIN PRETORIA ROAD, TURN LEFT INTO SPRINGS ROAD PROCEED AND TURN RIGHT INTO R51, TURN LEFT INTO KERK STREET DROP OFF, PROCEED INTO LURIE STREET DROP OFF, PROCEED AND JOIN TURTON STREET,TURN RIGHT INTO EISELEN STREET ,PROCEED STRAIGHT AND TURN RIGHT INTO MBUSWENI STREET INTO DAVEYTON MAIN TAXI RANK DROP OFF AND LOAD AND RETURN BACK THE SAME ROUTE TO OAKMOOR EAST TAXI RANK.

7.1.1.3. OAKMOOR EAST TAXI RANK (Origin), BENONI STATION TAXI RANK (Destination) -GPEMMOCTS1803A1(1001K41000P100051794)FROM OAKMOOR EAST TAXI RANK LOAD, TURN RIGHT INTO PRETORIA ROAD, PROCEED AND TURN RIGHT INTO R23 PASS WILLOWPARK DROP OFF AND LOAD, PROCEED STRAIGHT AND JOIN HIGH ROAD,AND TURN LEFT INTO GREAT NORTH ROAD DROP OFF AND LOAD, PROCEED STRAIGHT UNTIL TOM JONES STREET ALONG THE ROUTE DROP OFF AND LOAD, PROCEED AND TURN RIGHT INTO HARPUR STREET DROP OFF AND LOAD, TURN LEFT INTO LIVERPOOL STREET DROP OFF AND LOAD, TURN RIGHT INTO LUTOL STREET DROP OFF AND LOAD, TURN RIGHT INTO BENONI TAXI RANK DROP OFF AND LOAD.

IN RETURN: FROM BENONI TAXI RANK, TURN LEFT INTO LUTOL STREET, TURN LEFT INTO LIVERPOOL STREET, TURN RIGHT INTO HARPUR AVENUE, TURN LEFT INTO BUNYAN STREET, PROCEED AND JOIN GREAT NORTH ALONG THE ROUTE LOAD PROCEED STRAIGHT AND JOIN DANN ROAD DROP OFF AND LOAD, PROCEED AND TURN LEFT INTO VELD STREET,TURN RIGHT INTO VLEI STREET ALONG THE ROUTE DROP OFF AND LOAD, TURN RIGHT INTO PRETORIA ROAD DROP OFF AND LOAD, PROCEED STRAIGHT INTO OAKMOOR EAST TAXI RANK.

- 7.1.1.4. BIRCHLEIGH STATION(LAY-BEY) (Origin), CORNER QUININE STREET & MONUMENT STREET (KEMPTON PARK) (Destination) - GPEMMOCTS1802(1000JD1000JD00051803)FROM BIRCHLEIGH STATION (LAY-BEY) LOAD, TURN LEFT INTO PRETORIA ROAD, PROCEED AND TURN RIGHT INTO VLEI STREET DROP OFF AND LOAD, TURN LEFT INTO VELD STREET DROP OFF AND LOAD, PROCEED INTO QUININE STREET OR BRAAMBOS STREET DROP OFF AND LOAD, TURN RIGHT INTO MONUMENT STREET DROP OFF AND LOAD PROCEED TO CORNER QUININE STREET & MONUMENT STREET DROP OFF AND LOAD, U-TURN, PROCEED ON MONUMENT STREET DROP OFF AND LOAD PROCEED AND TURN RIGHT INTO RIETFONTEIN ROAD/ TURN LEFT INTO VLEI STREET DROP OFF AND LOAD, PROCEED AND TURN RIGHT INTO POORT STREET DROP OFF AND LOAD, PROCEED AND JOIN VELD STREET DROP OFF AND LOAD, TURN LEFT INTO VLEI STREET DROP OFF AND LOAD, PROCEED AND JOIN VELD STREET DROP OFF AND LOAD, TURN LEFT INTO VLEI STREET DROP OFF AND LOAD, PROCEED AND JOIN VELD STREET DROP OFF AND LOAD, TURN RIGHT INTO POERT STREET DROP OFF AND LOAD, TURN LEFT INTO PRETORIA ROAD DROP OFF AND LOAD, TURN RIGHT INTO BIRCHLEIGH STATION (LAY-BEY).
- 7.1.1.5. OAKMOOR EAST TAXI RANK (Origin), BENONI STATION TAXI RANK (Destination) -

GPEMMOCTS1803(1000J01000P100051795)FROM OAKMOOR EAST TAXI RANK LOAD, TURN RIGHT INTO PRETORIA ROAD, PROCEED AND TURN RIGHT INTO R23 PASS WILLOWPARK DROP OFF AND LOAD, PROCEED STRAIGHT AND JOIN HIGH ROAD, PROCEED STRAIGHT AND TURN LEFT INTO GREAT NORTH ROAD DROP OFF AND LOAD, PROCEED STRAIGHT UNTIL TOM JONES STREET ALONG THE ROUTE DROP OFF AND LOAD, PROCEED AND TURN RIGHT INTO HARPUR STREET DROP OFF AND LOAD, TURN LEFT INTO LIVERPOOL STREET DROP OFF AND LOAD, TURN RIGHT INTO LUTOL STREET DROP OFF AND LOAD, TURN RIGHT INTO BENONI TAXI RANK DROP OFF AND LOAD.

IN RETURN: FROM BENONI TAXI RANK, TURN LEFT INTO LUTOL STREET, TURN LEFT INTO LIVERPOOL STREET, TURN RIGHT INTO HARPUR AVENUE, TURN LEFT INTO BUNYAN STREET, PROCEED AND JOIN GREAT NORTH ALONG THE ROUTE LOAD, RETURN BACK THE SAME ROUTE TO OAKMOOR EAST TAXI RANK.

- 7.1.1.6. OAKMOOR EAST TAXI RANK (Origin), DAVEYTON MAIN TAXI RANK (Destination) -GPEMMOCTS1804A2(1000J01001K000051796)FROM OAKMOOR EAST TAXI RANK LOAD, TURN RIGHT INTO PRETORIA ROAD, PROCEED AND TURN LEFT INTO R25, PROCEED UNTIL T-JUNCTION TURN RIGHT INTO R50, TURN RIGHT INTO R555, PROCEED AND TURN RIGHT INTO EISELEN STREET DROP OFF, PROCEED AND TURN RIGHT INTO EMBUSWENI STREET INTO DAVEYTON TAXI RANK DROP OFF AND LOAD AND RETURN BACK THE SAME ROUTE TO OAKMOOR EAST TAXI RANK.
- 7.1.1.7. OAKMOOR EAST TAXI RANK (Origin), Witbank (Witbank) (Destination) -GPEMMOCTS1807(1000J08203FF10051797)FROM OAKMOOR EAST TAXI RANK LOAD, TURN RIGHT INTO PRETORIA ROAD, PROCEED AND TURN LEFT INTO R25 PROCEED UNTIL T-JUNCTION TURN RIGHT INTO R50 ALONG THE ROUTE DROP OFF AND LOAD, PROCEED UNTIL BAPSFONTEIN CORNER R25 AND R50, TURN LEFT INTO R25 PROCEED STRAIGHT ALONG THE ROUTE DROP OFF AND LOAD, PROCEED AND TURN RIGHT INTO N4, PROCEED AND OFF RAMP LEFT AT WITBANK , TURN LEFT INTO EADIE STREET , TURN RIGHT INTO TALJAARD STREET PROCEED TO JOIN WITBANK MAIN TAXI RANK DROP OFF AND LOAD AND RETURN BACK SAME ROUTE TO OAKMOOR EAST TAXI RANK .
- 7.1.1.8. OAKMOOR EAST TAXI RANK (Origin), BAPSFONTEIN CORNER M44 AND R50 NEXT TO BP GARAGE (Destination) -

GPEMMOCTS1805(1000J01000P100051798)FROM OAKMOOR EAST TAXI RANK LOAD, TURN RIGHT INTO PRETORIA ROAD, PROCEED AND TURN LEFT INTO R25 PROCEED UNTIL T-JUNCTION TURN RIGHT INTO R50 ALONG THE ROUTE DROP OFF AND LOAD, PROCEED UNTIL BAPSFONTEIN CORNER M44 AND R50 NEXT TO BP GARAGE DROP OFF AND LOAD AND RETURN BACK THE SAME ROUTE TO OAKMOOR EAST TAXI RANK.

- 7.1.1.9. OAKMOOR EAST TAXI RANK (Origin), DAVEYTON MAIN TAXI RANK (Destination) -GPEMMOCTS1804A1(1000J01001K000051799)FROM OAKMOOR EAST TAXI RANK LOAD, TURN RIGHT INTO PRETORIA ROAD, PROCEED AND JOIN R23 PROCEED AND CROSS R21, TURN LEFT AND JOIN 3RD AVENUE, PROCEED AND JOIN ELM STREET, PROCEED AND JOIN BIRCH STREET, PROCEED STRAIGHT UNTIL T-JUNCTION TURN LEFT INTO ZESTFONTEIN STREET AND PROCEED TO PRETORIA ROAD DROP OFF ANDTURN RIGHT INTO R51 GELDENHUIS STREET, PROCEED UNTIL FOURWAY STOP AND TURN RIGHT INTO DURANDT STREET DROP OFF, PROCEED INTO KINGSWAY STREET TURN LEFT INTO HEALD STREET, DROP OFF, PROCEED AND JOIN EISELEN STREET,TURN LEFT INTO MBUSWENI STREET INTO DAVEYTON TAXI RANK DROP OFF AND LOAD AND RETURN BACK THE SAME ROUTE TO OAKMOOR EAST TAXI RANK.
- 7.1.1.1 OAKMOOR EAST TAXI RANK (Origin), KEMPTON PARK MAIN TAXI RANK (Destination) -GPEMMOCTS1801(1000J01001K600051800)FROM OAKMOOR EAST TAXI RANK LOAD, TURN RIGHT INTO PRETORIA ROAD, ALONG THE ROUTE DROP OFF AND LOAD, PROCEED STRAIGHT AND TURN LEFT INTO KRAAYENBRINK INTO KEMPTON PARK MAIN TAXI RANK DROP OFF AND LOAD AND RETURN BACK THE SAME ROUTE TO OAKMOOR EAST TAXI RANK.
- 7.1.1.1 OAKMOOR EAST TAXI RANK (Origin), KEMPTON PARK MAIN TAXI RANK (Destination) -GPEMMOCTS1801A1(1000J01001K600051801)FROM OAKMOOR EAST TAXI RANK LOAD, TURN RIGHT INTO PRETORIA ROAD DROP OFF AND LOAD, TURN LEFT INTO VLEI STREET DROP OFF AND LOAD, PROCEED INTO VELD STREET DROP OFF AND LOAD, TURN RIGHT INTO DANN ROAD DROP OFF AND LOAD, PROCEED AND TURN RIGHT INTO MONUMENT ROAD DROP OFF AND LOAD, TURN RIGHT INTO CENTRAL ROAD, TURN RIGHT INTO PRETORIA ROAD ALONG THE ROUTE DROP OFF AND LOAD, TURN LEFT INTO KRAAYENBRINK INTO KEMPTON PARK TAXI RANK, DROP OFF AND LOAD AND RETURN BACK THE SAME ROUTE TO OAKMOOR EAST TAXI RANK.
- 7.1.1.1 BIRCHLEIGH STATION(LAY-BEY) (Origin), CORNER QUININE STREET & MONUMENT STREET (KEMPTON PARK) (Destination) - GPEMMOCTS1802A1(1000JD1000JD00051802)FROM BIRCHEIGH STATION (LAY-BEY) LOAD, TURN LEFT INTO PRETORIA ROAD, PROCEED AND TURN RIGHT INTO VLEI STREET DROP OFF AND LOAD, TURN LEFT INTO VELD STREET DROP OFF AND LOAD, PROCEED INTO QUININE STREET OR BRAAMBOS STREET DROP OFF AND LOAD, TURN RIGHT INTO MONUMENT STREET DROP OFF AND LOAD PROCEED TO CORNER QUININE STREET & MONUMENT STREET DROP OFF AND LOAD, U-TURN, PROCEED ON MONUMENT STREET DROP OFF AND LOAD PROCEED AND TURN RIGHT INTO RIETFONTEIN ROAD, PROCEED STRAIGHT AND TURN LEFT BEUKES STREET DROP OFF AND LOAD, TURN RIGHT INTO PRETORIA ROAD DROP OFF AND LOAD, TURN LEFT INTO BIRCHLEIGH STATION (LAY-BEY).
- 7.1.1.1 BIRCHLEIGH TAXI RANK (Origin), VILLAGE CORNER ZUURFONTEIN ROAD AND ORANGE RIVER ROAD TEMPORARY ALLOCATED TAXI RANK (Destination) - GPEMM(MATA)1602A1(1001TC1001TB00054563)FROM BIRCHLEIGH TAXI RANK LOAD, TURN LEFT INTO MATUMI STREET, TURN RIGHT INTO VOSLOO STREET DROP OFF AND LOAD, PROCEED TURN LEFT OLIENHOUT STREET DROP OFF AND LOAD, TURN RIGHT INTO ELGIN ROAD DROP OFF AND LOAD, PROCEED STRAIGHT AND TURN RIGHT AT DE WIEKUS STREET DROP OFF AND LOAD, PROCEED AND JOIN KWARTEL STREET DROP OFF AND LOAD, TURN RIGHT MEEU STREET DROP OFF AND LOAD, TURN RIGHT INTO MARABU STREET DROP OFF AND LOAD, TURN RIGHT MEEU STREET DROP OFF AND LOAD, TURN RIGHT INTO MARABU STREET DROP OFF AND LOAD PROCEED AND TURN LEFT INTO MOOI RIVER ROAD DROP OFF AND LOAD, TURN LEFT INTO PONGOLA STREET DROP OFF AND LOAD, TURN LEFT INTO KWARTEL STREET DROP OFF AND LOAD, TURN LEFT INTO ORANGE RIVER ROAD DROP OFF AND LOAD, TURN LEFT INTO VILLAGE CORNER ZUURFONTEIN ROAD AND ORANJE RIVER ROAD TEMPORARY ALLOCATED TAXI RANK DROP OFF AND LOAD, RETURN BACK THE SAME ROUTE TO BIRCHLEIGH TAXI RANK.
- 7.1.1.1 BIRCHLEIGH TAXI RANK (Origin), VILLAGE CORNER ZUURFONTEIN ROAD AND ORANGE RIVER ROAD TEMPORARY ALLOCATED TAXI RANK (Destination) - GPEMM(MATA)1602(1001TC1001TB00054565)FROM BIRCHLEIGH TAXI RANK LOAD, TURN RIGHT INTO MATUMI STREET, TURN LEFT INTO UITSTERHOUT STREET, PROCEED STRAIGHT AND TURN LEFT INTO P91 DROP OFF AND LOAD, TURN RIGHT INTO MOOIRIVER STREET DROP OFF AND LOAD, PROCEED STRAIGHT AND TURN LEFT INTO PONGOLA DRIVE DROP OFF AND LOAD, TURN RIGHT INTO NAMAKWADUIF STREET DROP OFF AND LOAD, TURN LEFT INTO KROMBERG STREET DROP OFF AND LOAD, TURN RIGHT INTO WATERTRAPER STREET DROP OFF AND LOAD, TURN RIGHT INTO PIET MEVROU STREET DROP OFF AND LOAD, PROCEED AND TURN RIGHT INTO IKIKALO STREET DROP OFF AND LOAD, TURN LEFT INTO EBONY STREET DROP OFF AND LOAD, PROCEED AND TURN LEFT BAXWOOD STREET DROP OFF AND LOAD, TURN RIGHT INTO ISIMOK STREET DROP OFF AND LOAD, RETURN BACK THE SAME ROUTE UNTIL PIET MEVROU STREET, PROCEED AND TURN RIGHT INTO GERANUIM STREET DROP OFF AND LOAD, TURN LEFT INTO KWARTEL STREET DROP OFF AND LOAD, PROCEED AND TURN RIGHT INTO BERGRIVIER STREET DROP OFF AND LOAD, TURN LEFT INTO ORANGE RIVER ROAD PROCEED TO VILLAGE CORNER ZUURFONTEIN ROAD AND ORANGE ROAD TEMPORARY ALLOCATED TAXI RANK.

- 7.1.1.1 NORKEM PARK SHOPPING CENTRE TEMPORARY ALLOCATD TAXI RANK (Origin), KEMPTON PARK TEMPORARY ALLOCATED TAXI RANK (Destination) - GPEMM(MATA)1603(1001TD1001NH00054566)FROM NORKEM PARK SHOPPING CENTRE TEMPORARY ALLOCATED TAXI RANK LOAD, PROCEED INTO JAMES STREET, TURN RIGHT INTO QUINTUS VAN DER WALT STREET, TURN RIGHT INTO TENKWA STREET TURN LEFT MOOI FONTEIN ROAD DROP OFF AND LOAD, TURN RIGHT INTO STRYDOM ROAD, JOIN EMBREN STREET, TURN RIGHT INTO GETRUDE STREET, TURN LEFT INTO HERNOU STREET, TURN RIGHT INTO EMBEREN STREET TURN RIGHT INTO PONGOLA ROAD, TURN RIGHT INTO TOTAL DAVE, PROCEED STRAIGHT TO KROMBERG STREET, TURN RIGHT INTO WATER TRAPPEL STREET DROP OFF AND LOAD TURN RIGHT INTO PIET MY VROU TURN RIGHT INTO BAXWOOD STREET LEFT INTO EBONY STREET TURN LEFT INTO ISKHALI TURN RIGHT INTO ISIMUKU STREET AND RETURN BACK THE SAME ROUTE TO PIET MY VROU TURN RIGHT INTO GERANIUM STREET TURN LEFT INTO KWARTEL STREET, PROCEED TO JOIN DE WIEKUS ROAD PROCEED TO JOIN DUVENHUGE TURN LEFT INTO CR. SWART DRIVE TURN RIGHT TO OLD PRETORIA ROAD RETURN BACK THE SAME ROUTE TO KEMPTON CITY TEMPORARY ALLOCATED TAXI RANK.
- 7.1.1.1 BIRCHLEIGH TAXI RANK (Origin), VILLAGE CORNER ZUURFONTEIN ROAD AND ORANGE RIVER ROAD TEMPORARY ALLOCATED TAXI RANK (Destination) - GPEMM(MATA)1602A2(1001TC1001TB00054569)FROM BIRCHLEIGH TAXI RANK LOAD, TURN RIGHT INTÓ MATUMI STREET, TURN LEFT INTO UITSTERHOUT STREET, PROCEED STRAIGHT AND TURN LEFT INTO P91 DROP OFF AND LOAD, TURN RIGHT INTO MOOIRIVER STREET DROP OFF AND LOAD TURN RIGHT INTO JAMESWRIGHT STREET DROP OFF AND LOAD, TURN RIGHT INTO QUEENTAS VAN DER WALT STREET DROP OFF AND LOAD. PROCEED AND TURN RIGHT INTO TENKWA STREET DROP OFF AND LOAD, TURN LEFT INTO MOOIFONTEIN STREET DROP OFF AND LOAD, TURN RIGHT INTO STRYDOM STREET DROP OFF AND LOAD, TURN RIGHT INTO GETRUDE STREET DROP OFF AND LOAD, TURN LEFT INTO LYDIA STREET DROP OFF AND LOAD, TURN LEFT INTO HERMO STREET DROP OFF AND LOAD, TURN RIGHT INTO EMBRAN STREET DROP OFF AND LOAD, TURN RIGHT INTO PONGOLA RIVER STREET DROP OFF AND LOAD, TURN RIGHT INTO TOTALDAUIF STREET DROP OFF AND LOAD, PROCEED AND JOIN KROMBERG STREET DROP OFF AND LOAD, TURN RIGHT INTO PONGOLA STREET DROP OFF AND LOAD, TURN LEFT INTO KWARTEL STREET DROP OFF AND LOAD TURN RIGHT INTO BERGRIVER STREET DROP OFF AND LOAD, TURN LEFT INTO ORANGE RIVER ROAD DROP OFF AND LOAD, TURN LEFT INTO VILLAGE CORNER ZUURFONTEIN ROAD AND ORANGER RIVER ROAD TEMPORARY ALLOCATED TAXI RANK DROP OFF AND LOAD, RETURN BACK THE SAME ROUTE TO BIRCHLEIGH TAXI RANK.
- 7.1.1.1 VILLAGE CORNER ZUURFONTEIN ROAD AND ORANGE RIVER ROAD TEMPORARY ALLOCATED TAXI RANK (Origin), KAALFONTEIN RAILWAY STATION TEMPORARY ALLOCATED TAXI RANK (Destination) -GPEMM(MATA)1606(1001TB1001TG00054572)FROM VILLAGE CORNER ZUURFONTEIN ROAD AND ORANGE RIVER ROAD TEMPORARY ALLOCATED TAXI RANK LOAD, TURN RIGHT INTO ORANGE RIVIER TURN RIGHT INTO KWARTEL STREET TURN LEFT TO P91, PROCEED STRAIGHT INTO PRETORIA ROAD TURN LEFT INTO SAM MULELE PROCEED INTO ESSELLEN PARK DROP OFF AND LOAD RETURN SAME ROUTE TO VILLAGE, JOIN PRETORIA ROAD TURN RIGHT INTO KAALFONTEIN RAILWAY STATION TEMPORARY ALLOCATED TAXI RANK DROP OFF AND LOAD RETURN BACK THE SAME ROUTE TO VILLAGE, CORNER ZUURFONTEIN ROAD AND ORANGE RIVER ROAD TEMPORARY ALLOCATED TAXI RANK.
- 7.1.1.1 VILLAGE CORNER ZUURFONTEIN ROAD AND ORANGE RIVER ROAD TEMPORARY ALLOCATED TAXI RANK (Origin), BIRCHLEIGH TAXI RANK (Destination) - GPEMM(MATA)1601(1001TB1001TC00054573)FROM VILLAGE CORNER ZUURFONTEIN ROAD AND ORANGE RIVER ROAD TEMPORARY ALLOCATED TAXI RANK LOAD, JOIN ORANGE RIVER ROAD DROP OFF AND LOAD PROCEED STRAIGHT AND TURN RIGHT INTO BERGRIVER ROAD DROP OFF AND LOAD, PROCEED AND JOIN KWARTEL STREET DROP OFF AND LOAD, PROCEED STRAIGHT AND TURN RIGHT INTO PONGOLA STREET DROP OFF AND LOAD, PROCEED TURN LEFT INTO KROMBEK STREET DROP OFF AND LOAD, PROCEED AND TURN RIGHT INTO NAMAKWADUIF STREET DROP OFF AND LOAD, PROCEED AND TURN LEFT INTO KAKETOE STREET DROP OFF AND LOAD, TURN LEFT INTO STORM STREET DROP OFF AND LOAD TURN RIGHT CALEDON STREET DROP OFF AND LOAD. TURN LEFT INTO CROCODILE STREET DROP OFF AND LOAD, PROCEED AND TURN RIGHT INTO TOTALDAVE STREET DROP OFF AND LOAD PROCEED AND JOIN PONGOLA RIVER DROP OFF AND LOAD, PROCEED AND TURN LEFT INTO EMBRAN STREET DROP OFF AND LOAD, PROCEED AND JOIN STRYDOM STREET DROP OFF AND LOAD TURN RIGHT AND JOIN PONGOLA RIVER DROP OFF AND LOAD, TURN LEFT MOOIFONTEIN STREET DROP OFF AND LOAD TURN RIGHT INTO P91, TURN LEFT UITSTER ROAD DROP OFF AND LOAD TURN RIGHT INTO MATUMI STREET DROP OFF AND LOAD TURN LEFT INTO BIRCHLEIGH TAXI RANK DROP OFF AND LOAD. RETURN BACK THE SAME ROUTE TO VILLAGE CORNER ZUURFONTEIN ROAD AND ORANGE RIVER ROAD TEMPORARY ALLOCATED TAXI RANK.
- 7.1.1.1 VAN RIEBEECK(STATION ) TEMPORARY ALLOCATED TAXI RANK (Origin), VILLAGE CORNER ZUURFONTEIN ROAD AND ORANGE RIVER ROAD TEMPORARY ALLOCATED TAXI RANK (Destination) -GPEMM(MATA)1604(1001TF1001TB00054570)FROM VAN RIEBEECK PARK STATION TEMPORARY ALLOCATED TAXI RANK LOAD, TURN RIGHT INTO PANORAMA ROAD PROCEED AND JOIN SOUT PANS BERG TURN LEFT INTO DRAKENSBERG STREET, TURN RIGHT INTO DE WIEKUS STREET TURN LEFT INTO BONTEBOK ROAD TURN RIGHT INTO STERGMAN STREET TURN LEFT INTO ORANGE RIVIER PROCEED STRAIGHT TO VILLAGE TAXI RANK RETURN SAME ROUTE

- 7.1.1.2 VAN RIEBEECK(STATION ) TEMPORARY ALLOCATED TAXI RANK (Origin), VILLAGE CORNER ZUURFONTEIN ROAD AND ORANGE RIVER ROAD TEMPORARY ALLOCATED TAXI RANK (Destination) -GPEMM(MATA)1604A1(1001TF1001TB00054571)FROM VAN RIEBEECK PARK STATION TEMPORARY ALLOCATED TAXI RANK LOAD, TURN RIGHT INTO PANORAMA ROAD TURN LEFT TO JOIN GREEN AVENUE DROP OFF AND LOAD TURN RIGHT OKKERNETT STREET DROP OFF AND LOAD TURN LEFT TO RIENET DROP OFF AND LOAD STREET PROCEED STRAIGHT TO FAMILY PICK N PAY DROP OFF AND LOAD RETURN BACK TO RIENET STREET PROCEED STRAIGHT TURN RIGHT TO P91 TURN LEFT TO BONTEBOK TURN RIGHT TO STEGMAN STREET TURN LEFT TO ORANGE RIVIER DROP OFF AND LOAD AND PROCEED STRAIGHT TO VILLAGE TAXI RANK RETURN SAME ROUTE .
- 7.1.1.2 VILLAGE CORNER ZUURFONTEIN ROAD AND ORANGE RIVER ROAD TEMPORARY ALLOCATED TAXI RANK (Origin), ESSELEN PARK TEMPORARY ALLOCATED TAXI RANK (Destination) -GPEMM(MATA)1607(1001TB1001TH00054575)FROM VILLAGE CORNER ZUURFONTEIN ROAD AND ORANGE RIVER ROAD TEMPORARY ALLOCATED TAXI RANK LOAD, TURN RIGHT INTO ORANGE RIVER TURN RIGHT INTO BERG RIVER TURN LEFT INTO KWARTEL DROP OFF AND LOAD TURN RIGHT INTO PONGOLA STREET DROP OFF AND LOAD, TURN LEFT INTO KWARTEL DROP OFF AND LOAD AND JOIN TORTEL DUIF DRIVE TURN LEFT AND JOIN PONGOLA STREET, TURN LEFT INTO EMBEREN STREET, TURN LEFT INTO DE WALD STREET DROP OFF AND LOAD PROCEED TO LYDIA STREET, PROCEED STRAIGHT TO ESSELEN PARK TEMPORARY ALLOCATED TAXI RANK, DROP OFF AND LOAD RETURN BACK THE SAME ROUTE TO VILLAGE, CORNER ZUURFONTEIN ROAD AND ORANGE RIVER ROAD TEMPORARY ALLOCATED TAXI RANK.
- 7.1.1.2 VILLAGE CORNER ZUURFONTEIN ROAD AND ORANGE RIVER ROAD TEMPORARY ALLOCATED TAXI RANK (Origin), KEMPTON CITY TEMPORARY ALLOCATED TAXI RANK (Destination) -GPEMM(MATA)1605(1001TB1001TE00054997)FROM VILLAGE ZUURFONTEIN ROAD AND ORANGE RIVER ROAD TEMPORARY ALLOCATED TAXI RANK LOAD, JOIN ORANGE RIVER TURN RIGHT INTO BERG RIVIER TURN RIGHT INTO KWARTEL STREET TURN LEFT INTO P91, TURN RIGHT INTO SOUT PANS BERG PROCEED STRAIGHT AND JOIN KELVIN ROAD PROCEED STRAIGHT INTO FESTIVAL MALL DROP OFF AND LOAD, TURN RIGHT INTO C.R. SWART TURN RIGHT INTO OLD PRETORIA ROAD PROCEED STRAIGHT TO KEMPTON CITY TEMPORARY ALLOCATED TAXI RANK DROP OFF AND LOAD, RETURN BACK THE SAME ROUTE TO VILLAGE, CORNER ZUURFONTEIN ROAD AND ORANGE RIVER ROAD TEMPORARY ALLOCATED TAXI RANK
- 7.1.1.2 ZUURFONTEIN (M18) (Kempton Park Other) (Origin), ESSELEN PARK TEMPORARY ALLOCATED TAXI RANK (Destination) GPEMM(MATA)1607A1(1368XJ1001TH00173331)FROM VILLAGE CORNER ZUURFONTEIN ROAD AND ORANGE RIVER ROAD TEMPORARY ALLOCATED TAXI RANK LOAD, TURN RIGHT INTO ORANGE RIVER TURN RIGHT INTO BERG RIVER TURN LEFT INTO KWARTEL DROP OFF AND LOAD TURN RIGHT INTO PONGOLA STREET DROP OFF AND LOAD, TURN LEFT INTO KROMBERG DROP OFF AND LOAD AND JOIN TORTEL DUIF DRIVE TURN LEFT AND JOIN PONGOLA STREET, TURN LEFT INTO EMBEREN STREET, TURN LEFT INTO DE WALD STREET DROP OFF AND LOAD PROCEED TO LYDIA STREET, PROCEED STRAIGHT TO ESSELEN PARK TEMPORARY ALLOCATED TAXI RANK, DROP OFF AND LOAD RETURN BACK THE SAME ROUTE TO VILLAGE, CORNER ZUURFONTEIN ROAD AND ORANGE RIVER ROAD TEMPORARY ALLOCATED TAXI RANK.
- 7.1.1.2 KAALFONTEIN STATION MAIN TAXI RANK (Origin), Polokwane Indian Centre Taxi rank (Destination) -GPEMM(MATA)1611(1001QS50023G10171935)KAALFONTEIN STATION TURN LEFT INTO P91 RD, LEFT INTO PRETORIA RD/M57 RD, AT THE ROBOT TURN RIGHT INTO R25, TURN LEFT INTO R21, PROCEED STRAIGHT INTO N1 HIGHWAY, PROCEED STRAIGHT AND TURN LEFT INTO MOOKGOPHONG ON R101 RD, PROCEED STRAIGHT ON R101 INTO THABO MBEKI DRIVE (MOKOPANE), PROCEED STRAIGHT INTO GROBLER STREET (POLOKWANE) TURN LEFT INTO MARKET STREET, PRROCEED TO INDIAN CENTER TAXI RANK. B. KAALFONTEIN STATION TURN LEFT INTO P91 RD, LEFT INTO PRETORIA RD/M57 RD, AT THE ROBOT TURN RIGHT INTO R25, TURN LEFT INTO R21, PROCEED STRAIGHT INTO N1 HIGHWAY, TURN RIGHT INTO R37, TURN LEFT INTO TO GA- MAJA/ GA-CHUENE, PROCEED STRAIGHT TO BOYNE TAXI RANK. RETURN BACK THE ROUTE
- 7.1.1.2 KAALFONTEIN STATION MAIN TAXI RANK (Origin), Giyani Taxi Rank (Destination) -GPEMM(MATA)1610(1001QS5001EP10171938)KAALFONTEIN STATION TURN LEFT INTO P91 RD, LEFT INTO PRETORIA RD/M57 RD, AT THE ROBOT TURN RIGHT INTO R25, TURN LEFT INTO R21, PROCEED STRAIGHT INTO N1 HIGHWAY, PROCEED STRAIGHT AND TURN LEFT INTO MOOKGOPHONG ON R101 RD, PROCEED STRAIGHT ON R101 INTO THABO MBEKI DRIVE (MOKOPANE), PROCEED STRAIGHT INTO GROBLER STREET (POLOKWANE), TURN LEFT INTO N1 AND PROCEED STRAIGHT TO GIYANI, MALAMULELE. LOAD AND OFFLOAD.

RETURN BACK THE SAME ROUTE

7.1.1.2 ZUURFONTEIN (M18) (Kempton Park Other) (Origin), KAALFONTEIN STATION MAIN TAXI RANK (Destination) -GPEMM(MATA(1606(1368XJ1001QS00173329)VILLAGE CORNER ZUURFONTEIN ROAD AND ORANGE RIVER ROAD TEMPORARY ALLOCATED TAXI RANK KAALFONTEIN RAILWAY STATION TEMPORARY ALLOCATED TAXI RANK FROM VILLAGE CORNER ZUURFONTEIN ROAD AND ORANGE RIVER ROAD TEMPORARY ALLOCATED TAXI RANK LOAD, TURN RIGHT INTO ORANGE RIVIER TURN RIGHT INTO KWARTEL STREET TURN LEFT TO P91, PROCEED STRAIGHT INTO PRETORIA ROAD TURN LEFT INTO SAM MULELE PROCEED INTO ESSELLEN 236

This gazette is also available free online at www.gpwonline.co.za

PARK DROP OFF AND LOAD RETURN SAME ROUTE TO VILLAGE, JOIN PRETORIA ROAD TURN RIGHT INTO KAALFONTEIN RAILWAY STATION TEMPORARY ALLOCATED TAXI RANK DROP OFF AND LOAD RETURN BACK THE SAME ROUTE TO VILLAGE, CORNER ZUURFONTEIN ROAD AND ORANGE RIVER ROAD TEMPORARY ALLOCATED TAXI RANK.

7.1.1.2 KAALFONTEIN STATION MAIN TAXI RANK (Origin), Bochum (Blouberg Rural) (Destination) -GPEMM(MATA)1608(1001QS52085Z10173338)KAALFONTEIN STATION TURN LEFT INTO P91 RD, LEFT INTO PRETORIA RD/M57 RD, AT THE ROBOT TURN RIGHT INTO R25, TURN LEFT INTO R21, PROCEED STRAIGHT INTO N1 HIGHWAY, PROCEED STRAIGHT AND TURN LEFT INTO MOOKGOPHONG ON R101 RD, PROCEED STRAIGHT ON R101, TURN LEFT INTO STERKRIVIER RD, PROCEED INTO R518 (MARKEN) TURN RIGHT AND TURN LEFT INTO MAPELA, MOSESETSANE, BAKENBERG, PHAFOLA, RAOWELE, TURN LEFT INTO N11 PROCEED STRAIGHT ON N11 UNTIL TURN RIGHT TO SALTLAKE OFFRAMP TO MOHLOPING, MANGKGODI, DIEPLOOT, LETSWATA, ACHIBALD, GIDEON, WEGDRAAI, ELDORADO. DROP OFF AND LOAD.

RETURN ROUTE: SAME UNTIL KAALFONTEIN STATION.

7.1.1.2 KAALFONTEIN STATION MAIN TAXI RANK (Origin), Bochum (Blouberg Rural) (Destination) -GPEMM(MATA)1608A1(1001QS52085Z10173341)KAALFONTEIN STATION TURN LEFT INTO P91 RD, LEFT INTO PRETORIA RD/M57 RD, AT THE ROBOT TURN RIGHT INTO R25, TURN LEFT INTO R21, PROCEED STRAIGHT INTO N1 HIGHWAY, PROCEED STRAIGHT AND TURN LEFT INTO MOOKGOPHONG ON R101 RD, PROCEED STRAIGHT ON R101 INTO THABO MBEKI DRIVE, TURN LEFT INTO NELSON MANDELA DRIVE/N11. DRIVE ON N11 UNTIL GROBLER'S BRIDGE. DROP OFF AND LOAD

RETURN ROUTE: SAME UNTIL KAALFONTEIN STATION

7.1.1.2 KAALFONTEIN STATION MAIN TAXI RANK (Origin), Bochum (Blouberg Rural) (Destination) -GPEMM(MATA)1608A2(1001QS52085Z10173342)KAALFONTEIN STATION TURN LEFT INTO P91 RD, LEFT INTO PRETORIA RD/M57 RD, AT THE ROBOT TURN RIGHT INTO R25, TURN LEFT INTO R21, PROCEED STRAIGHT INTO N1 HIGHWAY, NYL PLAZA TURN LEFT INTO MODIMOLLE, VAALWATER, TURN RIGHT INTO MELKRIVIER, TURN LEFT INTO R518(MARKEN) TO BALTIMORE AND TURN LEFT INTO N11, TURN RIGHT TO TOLWE, MOTADI, GIDEON TAXI RANK. DROP OFF AND LOAD

RETURN ROUTE: SAME UNTIL KAALFONTEIN STATION

7.1.1.3 KAALFONTEIN STATION MAIN TAXI RANK (Origin), Bochum (Blouberg Rural) (Destination) -GPEMM(MATA)1608A3(1001QS52085Z10173345)KAALFONTEIN STATION TURN LEFT INTO P91 RD, LEFT INTO PRETORIA RD/M57 RD, AT THE ROBOT TURN RIGHT INTO R25, TURN LEFT INTO R21, PROCEED STRAIGHT INTO N1 HIGHWAY, PROCEED STRAIGHT AND TURN LEFT INTO MOOKGOPHONG ON R101 RD, PROCEED STRAIGHT ON R101 INTO THABO MBEKI DRIVE (MOKOPANE), PROCEED STRAIGHT INTO GROBLER STREET (POLOKWANE) TURN LEFT INTO MARKET STREET, PROCEED UNTIL THE SPLIT INTO R527, PROCEED TO DENDRON, BOCHUM, ALLDAYS AND RETURN. DROP OFF AND LOAD

RETURN ROUTE: SAME UNTIL KAALFONTEIN STATION

- 7.1.1.3 Birch Acres (Kempton Park/Tembisa) (Origin), BOSMAN (Daspoort) (Destination) -GPEMM(MATA)1607A(1205LR136USR10173335)BIRCH ACRES MALL TAXI RANK, TURN RIGHT INTO ISIMUKU STR, TURN RIGHT INTO RESTSTINKWOOD STR, TURN LEFT INTO MUNII STR, PROCEED STRAIGHT ON MUNII STR, TURN LEFT INTO KROMBEK STR, JOIN TORTELDUIF STR, AND PROCEED STRAIGHT WITH TORTELDUIF STR, STOP STREET TURN LEFT INTO PONGOLA RIVIER DRIVE, TURN RIGHT INTO MOOIFONTEIN RD, AT ROBOT TURN LEFT INTO P91 RD, TURN LEFT INTO PRETORIA RD/M57 RD, TURN RIGHT INTO R25, TURN LEFT INTO R21, PROCEED AND JOIN VADERWALDT STREET, PROCEED AND JOIT PRISLOO STREET OFFLOAD AND LOAD AT ANDRIES AND BOSMAN STRRET.
- 7.1.1.3 Birch Acres (Kempton Park/Tembisa) (Origin), Bochum (Blouberg Rural) (Destination) -GPEMM(MATA)1608A4(1205LR52085Z10173347)BIRCH ACRES MALL TAXI RANK TURN RIGHT INTO ISIMUKU STR, TURN RIGHT INTO RESTSTINKWOOD STR, TURN LEFT INTO MUNII STR, PROCEED STRAIGHT ON MUNII STR, TURN LEFT INTO KROMBEK STR, JOIN TORTELDUIF STR, AND PROCEED STRAIGHT WITH TORTELDUIF STR, STOP STREET TURN LEFT INTO PONGOLA RIVIER DRIVE, TURN RIGHT INTO MOOIFONTEIN RD, AT ROBOT TURN LEFT INTO P91 RD, TURN LEFT INTO PRETORIA RD/M57 RD, TURN RIGHT INTO R25, TURN LEFT INTO R21, PROCEED INTO N1 HIGHWAY, DRIVE PAST MOOKGOPHONG ON R101, JOIN THABO MBEKI INTO N1 UNTIL INTO GROBLER STR, TURN LEFT INTO MARKET STR UNTIL INTO R527 THROUGH TO DENDRON, BOCHUM, ENDERMARK, KGOBOKANANG, VIVO, ALLDAYS AND RETUN. DROP OFF AND LOAD

RETURN ROUTE: SAME TO KAALFONTEIN STATION / BIRCH ACRES MALL

7.1.1.3 Birch Acres (Kempton Park/Tembisa) (Origin), NOORD (Johannesburg CBD) (Destination) -GPEMM(MATA)1607B(1205LR135KF810173337)BIRCH ACRES MALL TAXI RANK TURN RIGHT INTO ISIMUKU STR, TURN LEFT INTO ISIKALI STREET, TURN RIGHT INTO EBONY STREET, TURN RIGHT INTO TAMBOKIE STREET, TURN LEFT INTO PIET-MY-VROU AVENUE, PROCEED TO KWARTEL ROAD, TURN RIGHT INTO R25 TOWARDS JOHANNESBURG, TURN LEFT INTO N3, PROCEED AND JOIN R24 WEST TO JOHANNESBURG, PROCEED AND JOIN COMMISSIONER STREET, TURN RIGHT INTO TROYE STREET TO NOORD TAXI RANK AND TURN BACK THE SAME ROUTE.

1) AOGPGP0125457 2) BZ XIMBA 7003025665081	<ol> <li>NO 8 VICTORIA STREET, GERMISITON,</li></ol>
5	EKURHULENI, 1401 Izizwezomsinga Long Distance
<ul><li>4) not available New OL</li><li>6)</li></ul>	Taxi Association 5) 1 x 15 (Seating) Gazette Number: EKU - New App 31 (10 Sep 2018)

7.1.) Proposed List of Routes

7.1.1.) Minibus taxi-type service

- 7.1.1.1. GERMISTON MAIN TAXI RANK (Origin), TUGELA FERRY TAXI RANK (Destination) -
  - GPEMM(ILDTA)1101(1001MM1001Y310056314)FROM GERMISTON MAIN TAXI RANK LOAD, PROCEED STRAIGHT INTO PLANTATION ROAD, TURN RIGHT INTO HIGH ROAD, TURN LEFT INTO PARK ROAD, PROCEED STRAIGHT AND JOIN JACK STREET, PROCEED STRAIGHT INTO M2 SOUTH, OFFRAMP INTO N3 SOUTH, PROCEED STRAIGHT AND PASS HEIDELBERG, OFF RAMP INTO R23, PASS BALFOUR, PROCEED STRAIGHT INTO STANDERTON, TURN RIGHT INTO WALTER SISULU DRIVE, TURN LEFT INTO DR. NELSON MANDELA DRIVE, PROCEED STRAIGHT ON R23, PROCEED STRAIGHT INTO VOLKRAST TOWN PROCEED AND JOIN DAN PINAAR STREET, TURN LEFT INTO JOUBERT STREET, PROCEED STRAIGHT AND TURN RIGHT INTO LANGSNEK STREET, PROCEED STRAIGHT AND JOIN N11, PROCEED STRAIGHT AND JOIN R621, TURN LEFT INTO R68, PROCEED STRAIGHT AND JOIN ANN STREET, TURN LEFT INTO VICTORIA STREET, INTO NUNDEE TAXI RANK DROP OFF, PROCEED STRAIGHT INTO WILSON STREET, TO R23 TO POMEROY, AT POMEROY TAXI RANK DROP OFF, PROCEED STRAIGHT ON R23 DROP OFF, PROCEED STRAIGHT INTO TUGELA FERRY TAXI RANK DROP OFF RETURN BACK TO R23, PROCEED STRAIGHT AT JJUNCTION TURN RIGHT INTO DURBAN ROAD, TURN LEFT INTO BELL STREET, TURN LEFT INTO SURGENT STREET, PROCEED STRAIGHT INTO GREYTOWN TAXI RANK DROP OFF, AND RETURN BACK SAME ROUTE TO TUGELA FERRY TAXI RANK AND LOAD AND RETURN BACK SAME ROUTE TO GERMISTON MAIN TAXI RANK.
- 7.1.1.2. SPRINGS MAIN TAXI RANK (Origin), Tugela (Mandeni Rural) (Destination) -
- GPEMM(ILDTA)1103(1001Y21001Y300056316)1103 FROM SPRINGS KWA THEMA MAJOLA TAXI RANK LOAD, TURN RIGHT INTO GASWANE STREET, TURN LEFT INTO NIGEL ROAD N17, ON RAMP INTO N3, PROCEED STRAIGHT ON N3, TURN LEFT INTO R23, PROCEED STRAIGHT INTO M2 SOUTH, OFFRAMP INTO N3 SOUTH, PROCEED STRAIGHT AND PASS HEIDELBERG, OFF RAMP INTO R23, PASS BALFOUR, PROCEED STRAIGHT INTO STANDERTON DROP OFF, TURN RIGHT INTO WALTER SISULU DRIVE, TURN LEFT INTO DR. NELSON MANDELA DRIVE, PROCEED STRAIGHT ON R23, PROCEED STRAIGHT INTO VOLKRAST TOWN DROP OFF PROCEED AND JOIN DAN PINAAR STREET, TURN LEFT INTO JOUBERT STREET, PROCEED STRAIGHT AND TURN RIGHT INTO LANGSNEK STREET, PROCEED STRAIGHT INTO NEW CASTLE N11, TURN LEFT INTO ALLEN STREET, TURN RIGHT INTO KERKLAND STREET, TURN RIGHT INTO VOORTREKKER STREET AND PROCEED STRAIGHT INTO NEW CASTLE TAXI RANK DROP OFF, RETURN BACK TO ALLEN STREET, AND JOIN N11, PROCEED STRAIGHT AND JOIN R621, TURN LEFT INTO R68, PROCEED STRAIGHT AND JOIN ANN STREET TURN LEFT INTO VICTORIA STREET, INTO DUNDEE TAXI RANK DROP OFF, PROCEED STRAIGHT INTO WILSON STREET, TO R23 TO POMEROY, AT POMEROY TAXI RANK DROP OFF, PROCEED STRAIGHT ON R23 DROP OFF, PROCEED STRAIGHT INTO TUGELA FERRY TAXI RANK DROP OFF RETURN BACK TO R23, PROCEED STRAIGHT AT T-JUNCTION TURN RIGHT INTO DURBAN ROAD, TURN LEFT INTO BELL STREET, TURN LEFT INTO SURGENT STREET, PROCEED STRAIGHT INTO GREYTOWN TAXI RANK DROP OFF, AND RETURN BACK SAME ROUTE TO TUGELA FERRY TAXI RANK AND LOAD AND RETURN BACK SAME ROUTE TO SPRINGS KWA THEMA MAJOLA TAXI RANK.
- 7.1.1.3. MAYE-MAYE JOHANNESBURG TEMPORARY ALLOCATED TAXI RANK (Origin), Tugela (Mandeni Rural) (Destination) - GPCOJ(ILDTA)1102.A1(1001Y22206W810120744)FROM MAYE-MAYE JOHANNESBURG TEMPORARY ALLOCATED TAXI RANK LOAD, TURN LEFT INTO CITY SUBURBAN STREET, TURN RIGHT INTO MARITZBURG STREET TURN LEFT INTO M2 EAST,PROCEED STRAIGHT UNTIL T-JUNCTION, TURN RIGHT INTO REFFINNERY STREET TURN LEFT INTO JACK STREET, PROCEED STRAIGHT AND JOIN PARK ROAD TURN RIGHT INTO RAILWAY STREET,TURN LEFT INTO GERMISTON MAIN TAXI RANK LOAD, PROCEED STRAIGHT INTO PLANTATION ROAD, TURN RIGHT INTO HIGH ROAD, TURN LEFT INTO PARK ROAD,PROCEED STRAIGHT AND JOIN JACK STREET, PROCEED STRAIGHT INTO M2 SOUTH,OFRAMP INTO N3 SOUTH, PROCEED STRAIGHT AND PASS HEIDELBERG, OFF RAMP INTO R23, PASS BALFOUR, PROCEED STRAIGHT INTO STANDERTON, TURN RIGHT INTO WALTER SISULU DRIVE,TURN LEFT INTO DR. NELSON MANDELA DRIVE,PROCEED STRAIGHT ON R23, PROCEED STRAIGHT INTO VOLKRAST TOWN PROCEED AND JOIN DAN PINAAR STREET,TURN LEFT INTO JOUBERT STREET, PROCEED STRAIGHT AND TURN RIGHT INTO LANGSNEK

STREET, PROCEED STRAIGHT AND JOIN N11, PROCEED STRAIGHT AND JOIN R621, TURN LEFT INTO R68, PROCEED STRAIGHT AND JOIN ANN STREET, TURN LEFT INTO VICTORIA STREET, INTO DUNDEE TAXI RANK DROP OFF, PROCEED STRAIGHT INTO WILSON STRRET, TO R23 TO POMEROY, AT POMEROY TAXI RANK DROP OFF, PROCEED STRAIGHT ON R23 DROP OFF, PROCEED STRAIGHT INTO TUGELA FERRY TAXI RANK DROP OFF RETURN BACK TO R23, PROCEED STRAIGHT AT T-JUNCTION TURN RIGHT INTO DURBAN ROAD, TURN LEFT INTO BELL STREET, TURN LEFT INTO SURGENT STREET, PROCEED STRAIGHT INTO GREYTOWN TAXI RANK DROP OFF, AND RETURN BACK SAME ROUTE TO TUGELA FERRY TAXI RANK AND LOAD AND RETURN BACK SAME ROUTE TO TUGELA FERRY TAXI RANK AND LOAD AND RETURN BACK SAME ROUTE TO THOP DEFT AND TURN LEFT INTO MAIN REEF ROAD, TURN LEFT INTO ANDERSON STREET TURN LEFT AND TURN RIGHT INTO FARADAY TAXI RANK DROP OFF, TURN RIGHT INTO VON VILLIEGH STREET DROP OFF, TURN RIGHT INTO SAUR STREET DROP OFF, BREE STREET DROP OFF TURN LEFT INTO MAIN REFT DROP OFF, TURN RIGHT INTO SAUR STREET DROP OFF, BREE STREET DROP OFF TURN LEFT INTO MAYE MAYE JOHANNESBURG TEMPORARY ALLOCATED TAXI RANK.

- 7.1.1.4. MAYE-MAYE JOHANNESBURG TEMPORARY ALLOCATED TAXI RANK (Origin), TUGELA FERRY TAXI RANK (Destination) - GPEMM(ILDTA)1102(1001Y21001Y300056315)FROM MAYE-MAYE JOHANNESBURG TEMPORARY ALLOCATED TAXI RANK LOAD, TURN LEFT INTO CITY SUBURBAN STREET, TURN RIGHT INTO MARITZBURG STREET TURN LEFT INTO M2 EAST, OFF RAMP INTO N3 SOUTH, PROCEED STRAIGHT AND PASS HEIDELBERG, OFF RAMP INTO R23, PASS BALFOUR, PROCEED STRAIGHT INTO STANDERTON, TURN RIGHT INTO WALTER SISULU DRIVE, TURN LEFT INTO DR. NELSON MANDELA DRIVE, PROCEED STRAIGHT ON R23.PROCEED STRAIGHT INTO VOLKRAST TOWN PROCEED AND JOIN DAN PINAAR STREET, TURN LEFT INTO JOUBERT STREET, PROCEED STRAIGHT AND TURN RIGHT INTO LANGSNEK STREET, PROCEED STRAIGHT AND JOIN N11, PROCEED STRAIGHT AND JOIN R621, TURN LEFT INTO R68, PROCEED STRAIGHT AND JOIN ANN STREET, TURN LEFT INTO VICTORIA STREET, INTO DUNDEE TAXI RANK DROP OFF, PROCEED STRAIGHT INTO WILSON STRRET, TO R23 TO POMEROY, AT POMEROY TAXI RANK DROP OFF, PROCEED STRAIGHT ON R23 DROP OFF, PROCEED STRAIGHT INTO TUGELA FERRY TAXI RANK DROP OFF AND LOAD AND RETURN BACK SAME ROUTE UNTIL M2 WEST OFF RAMP BENROSE TURN RIGHT INTO VICKERS ROAD, TURN LEFT INTO MAIN REEF ROAD, TURN LEFT INTO ANDERSON STREET TURN LEFT AND TURN RIGHT INTO FARADAY TAXI RANK DROP OFF, TURN RIGHT INTO VON VILLIEGH STREET DROP OFF, TURN LEFT INTO JEPPE STREET DROP OFF, TURN RIGHT INTO SAUR STREET DROP OFF, BREE STREET DROP OFF TURN LEFT INTO TWIST STREET DROP OFF, TURN RIGHT INTO NOORD STREET DROP OFF AND RETURN BACK TO MAYE MAYE JOHANNESBURG TEMPORARY ALLOCATED TAXI RANK.
- 1) AOGPGP0125460 2) LC MPELE 8909151151085<br/>43) 1842 UMQOALOTHI, CRESCENT, ALBERTON, 1458<br/>Greater Alberton Taxi Association4) not availableNew OL5) 1 x 15 (Seating)6)Gazette Number:EKU New App 31 (10 Sep 2018)
- 7.1.) Proposed List of Routes
- 7.1.1.) Minibus taxi-type service
- 7.1.1.1. THOKOZA TEMPORARY ALLOCATED TAXI RANK (Origin), BRAKENHURST TEMPORARY ALLOCATED TAXI RANK (Destination) - GPEMMGATA0723A1(1001P01001P700051995)FROM THOKOZA TEMPORARY ALLOCATED TAXI RANK LOAD, TURN LEFT INTO KHUMALO STREET, TURN RIGHT INTO YENDE STREET, TURN RIGHT INTO K146 TURN LEFT INTO R556, TURN RIGHT INTO J.G.STRYDOM STREET DROP OFF AND LOAD, TURN LEFT INTO HENNIE ALBERT DROP OFF AND LOAD, TURN RIGHT INTO RAE FRANKEL STREET DROP OFF AND LOAD, PROCEED STRAIGHT AND JOIN PRINCE ALBERT DROP OFF AND LOAD, TURN LEFT INTO VERMOOTEN STREET DROP OFF AND LOAD, TURN RIGHT INTO ABEL MOLLER STREET DROP OFF AND LOAD, PROCEED STRAIGHT AND TURN RIGHT INTO DELPHINIUM STREET DROP OFF AND LOAD, PROCEED STRAIGHT AND TURN RIGHT INTO DE VAAL STREET DROP OFF AND LOAD, PROCEED STRAIGHT AND TURN RIGHT INTO DE VAAL STREET DROP OFF AND LOAD, PROCEED STRAIGHT AND ALLOCATED TAXI RANK.
- 7.1.1.2. THOKOZA TEMPORARY ALLOCATED TAXI RANK (Origin), BRAKENHURST TEMPORARY ALLOCATED TAXI RANK (Destination) - GPEMMGATA0723(1001P01001P700051994)FROM THOKOZA TEMPORARY ALLOCATED TAXI RANK LOAD, TURN LEFT INTO KHUMALO STREET, PROCEED STRAIGHT INTO BOSWORTH STREET, TURN LEFT INTO POTGIETER STREET DROP OFF AND LOAD, PROCEED STRAIGHT AND TURN LEFT INTO SWAARTKOPPIES ROAD, TURN LEFT INTO VERMOOTEN ROAD DROP OFF AND LOAD, TURN LEFT INTO ABEL MOLLER STREET DROP OFF AND LOAD, RETURN BACK TO VERMOOTEN STREET, PROCEED STRAIGHT INTO PRINCE ALBERT STREET DROP OFF AND LOAD, PROCEED STRAIGHT AND JOIN RAE FRANKEL STREET DROP OF AND LOAD, TURN LEFT INTO HENNIE ALBERT STREET DROP OFF AND LOAD, PROCEED STRAIGHT AND TURN RIGHT INTO ANDRIES STREET DROP OFF AND LOAD, TURN RIGHT INTO DE VAAL STREET DROP OFF AND LOAD, PROCEED STRAIGHT AND TURN RIGHT INTO RAE FRANKEL STREET DROP OFF AND LOAD, BACK SAME ROUTE TO THOKOZA TEMPORARY ALLOCATED TAXI RANK.
- 7.1.1.3. PHOLA PARK TAXI RANK(THOKOZA) (Origin), JOHANNESBURG NOORD STREET TEMPORARY ALLOCATED TAXI

RANK (Destination) - GPEMMGATA0722(10010X1001ND10051993)FROM PHOLA PARK TAXI RANK LOAD, TURN RIGHT INTO YENDE STREET, TURN RIGHT INTO K146, PROCEED STRAIGHT AND JOIN R556, PROCEED STRAIGHT AND JOIN J.G.STRYDOM STREET, TURN LEFT INTO HENNIE ALBERT STREET, TURN RIGHT INTO MICHELLE STREET, TURN LEFT AND JOIN R59, TURN RIGHT INTO SOUTH RAND ROAD, PROCEED STRAIGHT AND TURN LEFT INTO HEIDELBURG ROAD, PROCEED STRAIGHT INTO JOE SLOVO DRIVE, TURN LEFT INTO END STREET, TURN LEFT INTO WEMMER JUBILLE STREET, TURN RIGHT INTO VON WILLIEGH DROP OFF, TURN LEFT INTO JEPPE STREET DROP OFF, TURN RIGHT INTO KRUIS STREET DROP OFF, TURN RIGHT INTO BREE STREET DROP OFF, TURN LEFT INTO PLEIN STREET, TURN RIGHT INTO NOORD TEMPORARY ALLOCATED TAXI RANK DROP OFF AND LOAD.

RETURN ROUTE: FROM NOORD RANK TURN RIGHT INTO END STREET, TURN LEFT INTO ROCKEY STREET, TURN RIGHT INTO SIVEWRIGHT STREET, PROCEED STRAIGHT AND JOIN M2, P0ROCEED STRAIGHT AND JOIN HEIDELBURG ROAD BACK TO PHOLA PARK TAXI RANK.

7.1.1.4. PALMRIDGE TEMPORARY ALLOCATED TAXI RANK (Origin), JOHANNESBURG CORNER JOUBERT STREET & BREE STREET TEMPORARY ALLOCATED TAXI RANK (Destination) -GPEMMGATA0719A1(10009X1001NX10051992)FROM PALMRIDGE TEMPORARY ALLOCATED TAXI RANK LOAD, PROCEED STRAIGHT INTO CELTIS STREET, TURN RIGHT INTO TEEBOS LYN, PROCEED STRAIGHT AND JOIN PIETERSON ROAD, TURN RIGHT INTO ABRAHAM STREET, INTO ADEN PARK TAXI RANK LOAD, RETURN BACK TO ABRAHAM STREET AND JOIN PIETERSON STREET, TURN LEFT INOT K146, PROCED STRAIGHT AND TURN RIGHT INTO R556, PROCEED STRAIGHT INTO BOYSENS STREET DROP OFF AND LOAD, TURN RIGHT INTO SAUER STREET DROP OFF, TURN RIGHT INTO BREE STREET DROP OFF AND LOAD,

RETURN ROUTE: FROM BREE AND JOUBERT STREET TAXI RANK, TURN RIGHT INTO JEPPE STREE, TURN LEFT INTO SIMMONDS STREET, PROCEED STRAIGHT AND JOIN BOYSENS STREET, TURN LEFT INTO R556, TURN RIGHT INTO K146, TURN RIGHT INTO K91, AND RETURN BACK SAME ROUTE TO PALMRIDGE TEMPORARY ALLOCATED TAXI RANK.

7.1.1.5. PALMRIDGE TEMPORARY ALLOCATED TAXI RANK (Origin), JOHANNESBURG CORNER JOUBERT STREET & BREE STREET TEMPORARY ALLOCATED TAXI RANK (Destination) -GPEMMGATA0719(10009X1001NX10051991)FROM PALMRIDGE TEMPORARY ALLOCATED TAXI RANK LOAD, PROCEED STRAIGHT INTO CELTIS STREET, TURN RIGHT INTO TEEBOS LYN, PROCEED STRAIGHT AND TURN RIGHT INTO K91, TURN LEFT INTO K146, PROCEED STRAIGHT AND TURN LEFT INTO R556, PROCEED STRAIGHT AND TURN RIGHT INTO BOYSENS ROAD DROP OFF AND LOAD,TURN RIGHT INTO SAUER STREET DROP OFF, TURN RIGHT INTO BREE STREET DROP OFF AND LOAD,

RETURN ROUTE:FROM BREE AND JOUBERT STREET TAXI RANK, TURN RIGHT INTO JEPPE STREET, TURN LEFT INTO SIMMONDS STREET, PROCEED STRAIGHT AND JOIN BOYSENS STREET, TURN LEFT INTO R556, TURN RIGHT INTO K146, TURN RIGHT INTO K91, AND RETURN BACKI SAME ROUTE TO PALMRIDGE TEMPORARY ALLOCATED TAXI RANK.

- 7.1.1.6. THOKOZA TEMPORARY ALLOCATED TAXI RANK (Origin), J.G. STRYDOM STREET & POTGIETER STREET (MAYBERRY PARK) (Destination) - GPEMMGATA0716(1001LN1205BZ00051989)FROM THOKOZA TEMPORARY ALLOCATED TAXI RANK, TURN LEFT INTO KHUMALO STREET, PROCEED STRAIGHT AND JOIN POTGIETER ROAD DROP OFF AND LOAD, TURN LEFT INTO BENTONITE STREET DROP OFF AND LOAD, TURN LEFT INTO FLAMINK STREET DROP OFF AND LOAD, PROCEED STRAIGHT AND TURN RIGHT INTO DELPHINIUM STREET DROP OFF AND, LOAD, TURN RIGHT INTO J.G. STRYDOM STREET DROP OFF AND LOAD AND RETURN BACK SAME ROUTE TO THOKOZA TEMPORARY ALLOCATED TAXI RANK.
- 7.1.1.7. THOKOZA TEMPORARY ALLOCATED TAXI RANK (Origin), CORNER GARFIELD, POTGIETER STREET & SWARTKOPPIES/ALRODE SNACK BAR TEMPORARY ALLOCATED TAXI RANK(ALROD -GPEMMGATA0715(1001LN100AE00051988)FROM THOKOZA TEMPORARY ALLOCATED TAXI RANK LOAD, TURN LEFT INTO KHUMALO STREET, PROCEED STRAIGHT INTO BOSWORTH STREERT, TURN LEFT INTO POT GIETER STREET DROP OFF AND LOAD, PROCEED STRAIGHT AND TURN RIGHT INTO DAN JACOBS STREET DROP OFF AND LOAD, TURN LEFT INTO CHRIS STREET OR ARNOLD STREET DROP OFF AND LOAD, TURN LEFT INTO GARFIELD STREET DROP OFF AND LOAD, TURN LEFT INTO SWARTKOPPIES STREET, TURN LEFT INTO POTGIEER STREET DROP OFF AND LOAD AND RETURN BACK SAME ROUTE TO THOKOZA TEMPORARY ALLOCATED TAXI RANK.
- 7.1.1.8. PALMRIDGE TEMPORARY ALLOCATED TAXI RANK (Origin), VAN RIEBEECK TAXI RANK(ALBERTON) (Destination) - GPEMMGATA0714(10009X1000AR00051987)FROM PALMRIDGE TEMPORARY ALLOCATED TAXI RANK LOAD, TURN RIGHT INTO CELTIS ROAD, TURN RIGHT INTO TEEBOS LANE ROAD, TURN RIGHT INTO K91, TURN LEFT INTO K46, PROCEED STRAIGHT AND TURN RIGHT INTO KLIPRIVIER, TURN LEFT INTO VEREENIGING ROAD, TURN LEFT INTO HEIDELBURG ROAD, TURN RIGHT INTO VOORTREKER ROAD DROP OFF AND LOAD, TURN LEFT INTO PENZANCE STREET, TURN RIGHT INTO CLINTON ROAD, TURN RIGHT INTO REDRUTH STREET, DROP OFF AND LOAD, PROCEED STRAIGHT INTO 7TH AVENUE DROP OFF AND LOAD, TURN RIGHT INTO HENDRICK POTGIETER STREET DROP OF AND LOAD, TURN LEFT INTO PIETER UYS LANE DROP OFF AND

LOAD, PROCEED STRAIGHT INTO RADIO R0AD, PROCEED STRAIGHT INTO VAN RIEBEECK TAXI RANK DROP OFF AND LOAD AND RETURN BACK SAME ROUTE TO PALMRIDGE TEMPORARY ALLOCATED TAXI RANK.

- 7.1.1.9. THOKOZA TEMPORARY ALLOCATED TAXI RANK (Origin), KRITZINGER STREET(VERWOERD PARK) (Destination) -GPEMMGATA0713(1001LN1000AS00051986)FROM THOKOZA TEMPORARY ALLOCATED TAXI RANK LOAD, TURN LEFT INTO KHUMALO STREET, PROCEE3D STRAIGHT INTO BOSWORTH STREET, TURN LEFT INTO VEREENIGING ROAD, PROCEED STRAIGHT AND TURN LEFT INTO HEIDELBURG ROAD, TURN RIGHT INTOI VOORTREKEER STREET, PROCEED STRAIGHT INTO RING ROAD EAST, TURN RIGHT INTO PADSTOW DROP OFF ALONG THE ROAD, TURN RIGHT INTO 2ND AVENUE STREET DROP OFF, PROCEED STRAIGHT INTO KRITZINGER STREET DROP OFF AND LOAD AND RETURN BACK SAME ROUTE TO THOKOZA TEMPORARY ALLOCATED TAXI RANK.
- 7.1.1.1 THOKOZA TEMPORARY ALLOCATED TAXI RANK (Origin), ORANGE FARM TAXI RANK (Destination) -GPEMMGATA0712(1001LN1001BP10051984)FROM THOKOZA TEMPORARY ALLOCATED TAXI RANK LOAD, TURN LEFT INTO KHUMALO STREET, PROCEED STRAIGHT INTO BOSWORTH, TURN LEFT INTO POTGIETER STREET DROP OFF AND LOAD, PROCEED STRAIGHT AND TURN LEFT INTO SWARTKOPPIES ROAD DROP OFF AND LOAD, PROCEED STRAIGHT AND TURN RIGHT INTO R550 VEREENIGING ROAD TURN RIGHT INTO R553 VANDERBIJL ROAD, PROCEED STRAIGHT AND TURN LEFT INTO LINK ROAD, TURN LEFT INTO ORANGE FARM TAXI RANK DROP OFF AND LOAD AND RETURN BACK SAME ROUTE TO THOKOZA TEMPORARY ALLOCATED TAXI RANK.
- 7.1.1.1 THOKOZA TEMPORARY ALLOCATED TAXI RANK NEXT TO COUNCIL ADMINSTRARTION OFFICES (Origin), RESIDENSIA TEMPORARY ALLOCATED TAXI RANK(SHELL GARAGE) (Destination) -GPEMMGATA0703(1001LN1001JK10051973)FROM THOKOZA TEMPORARY ALLOCATED TAXI RANK NEXT TO COUNCIL ADMINISTRATION OFFICES LOAD, PROCEED STRAIGHT INTO KHUMALO STREET, PROCEED AND TURN RIGHT INTO POTGIETER STREET, TURN RIGHT INTO OLD VEREENIGING ROAD, PROCEED STRAIGHT AND TURN RIGHT INTO KLIPRIVIER ROAD DROP OFF NEXT TO NAMPAK INDUSTRIAL AREA, PROCEED STRAIGHT ON KLIPRIVIER ROAD, PROCEED AND JOIN M61 PROCEED STRAIGHT AND JOIN SPRINGBOK ROAD TURN RIGHT INTO R551 (DE DEUR) DROP OFF PROCEED AND TURN RIGHT INTO R82 JOHANNESBURG ROAD, TURN LEFT INTO R551 PROCEED AND TURN LEFT INTO SEBE STREET PROCEED STRAIGHT INTO RESIDENSIA TEMPORARY ALLOCATED TAXI RANK (SHELL GARAGE) DROP OFF AND LOAD, RETURN
- 7.1.1.1 THOKOZA TEMPORARY ALLOCATED TAXI RANK NEXT TO COUNCIL ADMINSTRARTION OFFICES (Origin), VEREENIGING TAXIDO JUCTION TAXI RANK (Destination) - GPEMMGATA0702(1001LN1001I310051972)FROM TEMPORARY ALLOCATED TAXI RANK NEXT TO COUNCIL ADMINSTRATION OFFICES LOAD, PROCEED STRAIGHT INTO KHUMALO STREET, PROCEED AND TURN RIGHT INTO POTGIETER STREET, TURN RIGHT INTO OLD VEREENIGING ROAD, PROCEED AND TURN RIGHT INTO KLIPRIVEIR ROAD DROP OFF NEXT TO NAMPAK INDUSTRIAL AREA, PROCEED AND TURN LEFT INTO R59 PROCEED STRAIGHT AND OFF RAMP INTO VOORTREKKER STREET DROP OFF, TURN LEFT UNION STREET DROP OFF, TURN LEFT INTO BEACONSFIELD STREET DROP OFF, PROCEED STRAIGHT INTO VEREENIGING TAXIDO JUNCTION TAXI RANK DROP OFF AND LOAD. RETURN ROUTE: PROCEED STRAIGHT INTO SENATOR MARKS STREET, TURN RIGHT INTO VOORTREKKER

RETURN ROUTE: PROCEED STRAIGHT INTO SENATOR MARKS STREET, TURN RIGHT INTO VOORTREKKER STREET ON RAMP INTO R59 RETURN BACK THE SAME ROUTE AND DROP OFF ALONG THE ROUTE THOKOZA TEMPORARY ALLOCATED TAXI RANK NEXT TO COUNCIL ADMINSTRATION OFFICES.

- 7.1.1.1 PHOLA PARK TAXI RANK(THOKOZA) (Origin), FARADAY TAXI RANK (Destination) -GPEMMGATA0711(10009Z1001JV00051982)FROM PHOLA PARK TAXI RANK LOAD, TURN RIGHT INO YENDE3 STREET, TURN RIGHT INTO K146, PROCEED STRAIGHT AND JOIN R59, PROCEED STRAIGHT AND JOIN N3/N12, PROCEED STRAIGHT INTO SOUTH RAND ROAD, TURN LEFT INTO HEIDELBURG ROAD, PROCEED STRAIGHT AND JOIN JOE SLOVO DRIVE, TURN LEFT INTO END STREET, TURN LEFT INTO WEMMER JUBILLE STREET, TURN LEFT INTO ELOFF STREET, PROCEED STRAIGHT AND TURN LEFT INTO FARADAY TAXI RANK DROP OFF AND LOAD AND RETURN BACK SAME ROUTE TO THOKOZA TEMPORARY ALLOCATED TAXI RANK.
- 7.1.1.1 THOKOZA TEMPORARY ALLOCATED TAXI RANK NEXT TO COUNCIL ADMINSTRARTION OFFICES (Origin), ALBERTON DU PLESSIS TAXI RANK (Destination) - GPEMMGATA0701A4(1001LN1000AS00051971)FROM THOKOZA TEMPORARY ALLOCATED TAXI RANK NEXT TO COUNCIL ADMNINISTRATION OFFICES LOAD,PROCEED STRAIGHT INTO KHUMALO STREET, PROCEED STRAIGHT INTO BOSWORTH STREET OR TURN LEFT INTO PORTGIETER STREET PROCEED STRAIGHT AND TURN LEFT INTO OLD VEREENIGING ROAD, TURN LEFT INTO HEIDELBURG ROAD ALONG THE ROAD DROP OFF AND LOAD PROCEED STRAIGHT AND TURN RIGHT INTO VOORTREKKER ROAD DROP OFF AND LOAD, PROCEED AND TURN LEFT INTO DU PLESSIS STREET DROP OFF AND PROCEED STRAIGHT AND TURN RIGHT INTO DU PLESSIS TAXI RANK DROP OFF AND LOAD,RETURN BACK SAME ROUTE UNTIL VOORTREKKER ROAD PROCEED AND JOIN SWARTKOPPIES ROAD,TURN LEFT INTO POTGIETER ROAD AND TURN RIGHT INTO KHUMALO STREET DROP OFF AND LOAD AND TURN LEFT INTO NKAKHI STREET DROP OFF AND LOAD, TURN RIGHT INTO YENDE

STREET DROP OFF AND LOAD AND RETURN BACK TO THOKOZA TEMPORARY ALLOCATED TAXI RANK NEXT TO COUNCIL ADMINISTRATION OFFICES DROP OFF AND LOAD.

- 7.1.1.1 THOKOZA TEMPORARY ALLOCATED TAXI RANK NEXT TO COUNCIL ADMINSTRARTION OFFICES (Origin). ALBERTON NORTH TAXI RANK (Destination) - GPEMMGATA0701A3(1001LN1000AS00051970)FROM THOKOZA TEMPORARY ALLOCATED TAXI RANK NEXT TO COUNCIL ADMINSTRATION OFFICES LOAD, PROCEED STRAIGHT INTO KHUMALO STREET TURN LEFT INTO POTGIETER STREET, PROCEED STRAIGHT AND TURN RIGHT INTO SWARTKOPPIES ROAD ALONG THE ROUTE DROP OFF AND LOAD, PROCEED AND JOIN VOORTREKKER ROAD DROP OFF AND LOAD, PROCEED STRAIGHT AND JOIN HEILSTON STREET, AND TURN RIGHT INTO RING ROAD WEST ROAD TURN RIGHT INTO CLINTON ROAD DROP OFF AND LOAD, TURN RIGHT INTO RED RUTH STREET DROP OFF AND LOAD, PROCEED STRAIGHT AND JOIN SEVENTH AVENUE TURN RIGHT INTO HENDRIK POTGIETER STREET, TURN LEFT INTO PIETER UYS AVENUE, TURN LEFT INTO RADIO ROAD ANDTURN RIGHT INTO FIRST AVENUE AND TURN RIGHT INTO ALBERTON STATION ROAD DROP OFF AND LOAD AND RETURN TO ALBERTON NORTH TAXI RANK DROP OFF AND LOAD AND RETURN BACK SAME ROUTE TO THOKOZA TEMPORARY ALLOCATED TAXI RANK NEXT TO COUNCIL ADMINISTRATION OFFICES DROP OFF AND LOAD, PROCEED STRAIGHT INTO KHUMALO STREET DROP OFF AND LOAD AND TURN LEFT INTO NKAKHI STREET DROP OFF AND LOAD, TURN RIGHT INTO YENDE STREET DROP OFF AND LOAD AND RETURN BACK TO THOKOZA TEMPORARY ALLOCATED TAXI RANK NEXT TO COUNCIL ADMINISTRATION OFFICES DROP OFF AND LOAD.
- 7.1.1.1 ALBERTON TAXI RANK (Origin), Jane Furse Taxi rank(Ngwaritsi) (Destination) -GPEMMGATA0707(1000AS5000ZM10051977)FROM ALBERTON ROYAL YORK TAXI RANK LOAD TURN LEFT INTO RING ROAD, TURN RIGHT INTO VOORTREKKER STREET, TURN LEFT INTO N12 WITBANK FREEWAY OFF RAMP INTO R21 PASS JOHANNESBURG INTERNATIONAL AIRPORT, OFF RAMP INTO R21, OFF RAMP AND TURN RIGHT INTO R25, PASS BAPSFONTEIN DROP OFF AND LOAD, WELBEKEND DROP OFF AND LOAD, BRONKHORSPRUIT DROP OFF AND LOAD, PROCEED STRAIGHT INTO VERENA DROP OFF AND LOAD, PROCEED STRAIGHT INTO DINELTON DROP OFF AND LOAD, TURN RIGHT INTO VAN RIEBEECK STREET, AT GROBLESDAL DROP OFF AND LOAD, JOIN STOFBURG ROAD TURN LEFT INTO MOTETEMA ROAD ALONG THE ROUTE DROP OFF AND LOAD, AT TAFELKOP DROP OFF AND LOAD, LUKAU DROP OFF AND LOAD, AT MONSTERLOS DROP OFF AND LOAD, TURN LEFT INTO VLEISBOOM ROAD ALONG THE ROUTE DROP OFF AND LOAD, TURN LEFT INTO VLEISBOOM ROAD ALONG THE ROUTE DROP OFF AND LOAD, GLENCOWIE DROP OFF AND LOAD, TURN RIGHT INTO JANEFURSE TAXI RANK DROP OFF AND LOAD AND RETURN BACK THE SAME ROUTE TO ALBERTON ROYAL YORK TAXI RANK.
- 7.1.1.1 THOKOZA TEMPORARY ALLOCATED TAXI RANK NEXT TO COUNCIL ADMINSTRARTION OFFICES (Origin), RANDHART(CORNER JACQUELINE STREET AND FORE STREET) PENZACE STREET (Destination) -GPEMMGATA0706(1001LN1354CD00051976)FROM THOKOZA TEMPORARY ALLOCATED TAXI RANK NEXT TO COUNCIL ADMINISTRATION OFFICES LOAD PROCEED STRAIGHT INTO KHUMALO STREET PROCEED AND JOIN BOSWORTH STREET, TURN LEFT INTO POTGIETER STREET, TURN RIGHT INTO SWARTKOPPPIES ROAD, TURN LEFT INTO JACQUELINE STREET DROP OFF AND LOAD ALONG THE ROUTE, PROCEED STRAIGHT AND TURN RIGHT INTO GENERAL ALBERT STREET DROP OFF AND LOAD ALONG THE ROUTE, TURN RIGHT INTO FORE STREET DROP OFF AND LOAD AND RETURN BACK SAME ROUTE TO THOKOZA TEMPORARY ALLOCATED TAXI RANK NEXT TO CONCIL ADMINISTRATION OFFICES.
- 7.1.1.1 ALBERTON TAXI RANK (Origin), VOSLOORUS TRANSFER TAXI RANK (Destination) -GPEMMGATA0705(1000AS1001OA00051975)FROM ALBERTON TAXI RANK LOAD, TURN LEFT INTO PADSTOW STREET, TURN LEFT INTO VOORTREKKER STREET, TURN RIGHT INTO RING ROAD EAST, PROCEED STRAIGHT INTO HEIDELBERG ROAD, TURN LEFT INTO N3, OFF RAMP TO LEONDALE ROAD, TURN RIGHT INTO MOAGI ROAD, TURN LEFT INTO NOMBHELA STREET, TURN RIGHT INTO THEKWANE STREET, TURN LEFT INTO RED SQUARE STREET, TURN RIGHT INTO NOMBHELA STREET, PROCEED STRAIGHT TO GOLD SPOT TAXI RANK DROP OFF AND LOAD, PROCEED STRAIGHT INTO SAM SEKOATI AVENUE, TURN; LEFT INTO SITHOHIMELA STREET, TURN LEFT INTO UMKHOMISO STREET, TURN LEFT INTO MAHOODISA STREET, TURN RIGHT INTO MNGANU ROAD, TURN RIGHT INTO MBANDE STREET, PROCEED STRAIGHT INTO KHOZA ROAD, TURN LEFT INTO ROBOTS, PROCEED STRAIGHT TO JOIN M.C. BOTHA DRIVE, PROCEED STRAIGHT INTO BARRY MARAIS ROAD, TURN LEFT INTO M3, TURN LEFT INTO R554, TURN LEFT INTO M61 SOUTH VEREENIGING ROAD, TURN RIGHT INTO TO DAN JACOBS STREET, TURN RIGHT INTO BOSWORTH STREET. TURN RIGHT INTO POTGIETER STREET, TURN RIGHT IN TO SWARTKPOPPIES ROAD, PROCEED STRAIGHT INTO VOORTTREKKER STREET, TURN INTO RING ROAD WEST, KRITZINGER ROAD TURN TO BLOUTULP ROAD. TURN LEFT INTO JACOBA STREET. TURN RIGHT INTO PRINSLOO STREET. TURN LEFT INTO PIETER UYS, TURN RIGHT INTO HENDRICK POTGIETER STREET, TURN LEFT INTO SEVENTH AVENUE, PROCEED STRAIGHT INTO REDRUTH ROAD, TURN LEFT INTO CLINTON ROAD, TURN LEFT INTO HELSTON ROAD, BACK TO VOORTREKKER STREET.
- 7.1.1.1 THOKOZA TEMPORARY ALLOCATED TAXI RANK (Origin), ZONKIZIZWE TAXI RANK (Destination) -GPEMMGATA0704(1001LN1000A200051974)FROM THOKOZA TEMPORARY ALLOCATED TAXI RANK NEXT TO COUNCIL ADMINISTRATION OFFICES LOAD, PROCEED STRAIGHT INTO KHUMALO STREET PROCEED AND

JOIN BOSWORTH STREET, TURN RIGHT INTO POTGIETER STREET, TURN RIGHT INTO OLD VEREENIGING ROAD, PROCEED STRAIGHT AND TURN LEFT INTO HEIDELBERG ROAD DROP OFF AND LOAD, TURN LEFT INTO ZONKIZIZWE TAXI RANK DROP OFF AND LOAD AND RETURN BACK SAME ROUTE TO THOKOZA TEMPORARY ALLOCATED TAXI RANK NEXT TO COUNCIL ADMINISTRATION OFFICES.

- 7.1.1.2 THOKOZA TEMPORARY ALLOCATED TAXI RANK NEXT TO COUNCIL ADMINSTRARTION OFFICES (Origin), ALBERTON PADSTOW TAXI RANK (Destination) - GPEMMGATA0701(1001LN1000AR00051967)FROM THOKOZA TEMPORARY ALLOCATED TAXI RANK NEXT TO COUNCIL ADMNINSTRATION OFFICES LOAD, PROCEED STRAIGHT INTO KHUMULO STREET, PROCEED STRAIGHT INTO BOSWORTH STREET OR TURN LEFT INTO PORTGIETER STREET PROCEED STRAIGHT AND TURN LEFT INTO OLD VEREENIGING ROAD AND TURN LEFT INTO HEIDELBURG ROAD ALONG THE ROAD DROP OFF AND LOAD PROCEED STRAIGHT AND TURN RIGHT INTO VOORTREKKER ROAD DROP OFF AND LOAD, TURN RIGHT INTO PADSTOW STREET,PROCEED STRAIGHT INTO PADSTOW TAXI RANK DROP OFF AND LOAD,AND RETURN BACK SAME ROUTE OR JOIN VOORTREKKER ROAD PROCEED AND JOIN SWARTKOPPIES ROAD,TURN LEFT INTO POTGIETER ROAD AND TURN RIGHT INTO KHUMALO STREET DROP OFF AND LOAD AND TURN LEFT INTO NKAKHI STREET DROP OFF AND LOAD, TURN RIGHT INTO YENDE STREET DROP OFF AND LOAD AND RETURN BACK TO THOKOZA TEMPORARY ALLOCATED TAXI RANK NEXT TO COUNCIL ADMINSTRATION OFFICES DROP OFF AND LOAD.AND RETURN BACK SAME ROUTE TO THOKOZA TEMPORARY ALLOCATED TAXI RANK NEXT TO COUNCIL ADMINISTRATION OFFICES.
- 7.1.1.2 THOKOZA TEMPORARY ALLOCATED TAXI RANK NEXT TO COUNCIL ADMINSTRARTION OFFICES (Origin), ALBERTON NORTH TAXI RANK (Destination) - GPEMMGATA0701A2(1000AG1000AS00051969)FROM THOKOZA TEMPORARY ALLOCATED TAXI RANK NEXT TO COUNCIL ADMINSTRATION OFFICES LOAD, PROCEED STRAIGHT INTO KHUMALO STREET, PROCEED STRAIGHT INTO BOSWORTH STREET OR TURN LEFT INTO PORTGIETER STREET PROCEED STRAIGHT AND TURN LEFT INTO OLD VEREENIGING ROAD AND TURN LEFT INTO HEIDELBURG ROAD ALONG THE ROAD DROP OFF AND LOAD PROCEED STRAIGHT AND TURN RIGHT INTO VOORTREKKER ROAD DROP OFF AND LOAD, PROCEED STRAIGHT AND JOIN HEILSTON STREET, AND TURN RIGHT INTO RING ROAD WEST ROAD, TURN RIGHT INTO CLINTON ROAD DROP OFF AND LOAD, TURN RIGHT INTO RED RUTH STREET DROP OFF AND LOAD, PROCEED STRAIGHT AND JOIN SEVENTH AVENUE TURN RIGHT INTO HENDRIK POTGIETER STREET, TURN LEFT INTO PIETER UYS AVENUE, TURN LEFT INTO RADIO ROAD AND TURN RIGHT INTO FIRST AVENUE AND TURN RIGHT INTO ALBERTON STATION ROAD DROP OFF AND LOAD AND RETURN TO ALBERTON NORTH TAXI RANK DROP OFF AND LOAD AND RETURN BACK SAME ROUTE TO THOKOZA TEMPORARY ALLOCATED TAXI RANK NEXT TO COUNCIL ADMINISTRATION OFFICES DROP OFF AND LOAD, PROCEED STRAIGHT INTO KHUMALO STREET DROP OFF AND LOAD AND TURN LEFT INTO NKAKHI STREET DROP OFF AND LOAD, TURN RIGHT INTO YENDE STREET DROP OFF AND LOAD AND RETURN BACK TO THOKOZA TEMPORARY ALLOCATED TAXI RANK NEXT TO COUNCIL ADMINSTRATION OFFICES DROP OFF AND LOAD.
- 7.1.1.2 THOKOZA TEMPORARY ALLOCATED TAXI RANK NEXT TO COUNCIL ADMINSTRARTION OFFICES (Origin), ALBERTON DU PLESSIS TAXI RANK (Destination) - GPEMMGATA0701A1(1001LN1000AS00051968)FROM THOKOZA TEMPORARY ALLOCATED TAXI RANK NEXT TO COUNCIL ADMNINSTRATION OFFICES LOAD,PROCEED STRAIGHT INTO KHUMALO STREET, PROCEED STRAIGHT INTO BOSWORTH STREET OR TURN LEFT INTO PORTGIETER STREET PROCEED STRAIGHT AND TURN LEFT INTO OLD VEREENIGING ROAD AND TURN LEFT INTO HEIDELBURG ROAD ALONG THE ROAD DROP OFF AND LOAD PROCEED STRAIGHT AND TURN RIGHT INTO VOORTREKKER ROAD DROP OFF AND LOAD, PROCEED AND TURN LEFT INTO DU PLESSIS STREET DROP OFF AND PROCEED STRAIGHT AND TURN RIGHT INTO DU PLESSIS TAXI RANK DROP OFF AND LOAD,AND RETURN BACK SAME ROUTE TO THOKOZA TEMPORARY ALLOCATED TAXI RANK NEXT TO COUNCIL ADMINSTRATION OFFICES.
- 7.1.1.2 THOKOZA TEMPORARY ALLOCATED TAXI RANK NEXT TO COUNCIL ADMINSTRARTION OFFICES (Origin), BARAGWANATH HOSPITAL MAIN TAXI RANK (Destination) - GPEMMGATA0708(1001LN1001GE10051979)FROM THOKOZA TEMPORARY ALLOCATED TAXI RANK NEXT TO COUNCIL ADMINISTRATION OFFICES LOAD TURN LEFT INTO KHUMALO STREET PROCEED STRAIGHT AND JOIN BOSWORTH STREET LOAD, TURN LEFT INTO POTGIETER STREET LOAD, TURN LEFT INTO SWARTKOPPIES ROAD, PROCEED AND TURN RIGHT INTO R59, PROCEED STRAIGHT AND TURN LEFT INTO N12, PROCEED STRAIGHT INTO KLIPRIVIER ROAD DROP OFF AND LOAD, JOIN XAVIER STREET, TURN RIGHT INTO RIFLE RANGE ROAD(ROBERT SAM ) DROP OFF AND LOAD, PROCEED STRAIGHT INTO MANSONCO DROP OFF AND LOAD TURN LEFT AND RIGHT INTO SABAX ROADT TURN RIGHT DROP OFF AND LOAD TURN LEFT INTO AERODROME ROAD DROP OFF AND LOAD, TURN RIGHT INTO SOUTH GATE MALL DROP OFF AND LOAD, TURN LEFT INTO POTCHEFSTROOM ROAD DROP OFF AND LOAD, PROCEED INTO BARAGWANATH HOSPITAL TAXI RANK
- 7.1.1.2 THOKOZA TEMPORARY ALLOCATED TAXI RANK (Origin), DIMAPAINT TAXI RANK (Destination) -GPEMM(GATA)0717(1001P01001P600119764)FROM THOKOZA TEMPORARY ALLOCATED TAXI RANK LOAD, PROCEED STRAIGHT INTO BOSWORTH STREET DROP OFF AND LOAD, TURN RIGHT INTO DAN JACOBS STREET DROP OFF AND LOAD, TURN LEFT INTO OLD VEREENIGING ROAD DROP OFF AND LOAD, TURN LEFT INTO COMBRINK STREET DROP OFF AND LOAD, TURN LEFT INTO GARFIELD STREET DROP OFF AND LOAD

AND RETURN BACK SAME ROUTE TO THOKOZA TEMPORARY ALLOCATED TAXI RANK.

- 1) AOGPGP0125462 2) TL MLINDAZWE 5506245655080<br/>93) 72 NGEMA SECTION, KATLEHONG, GERMISTON,<br/>1431 KATLEHONG PEOPLES TAXI ASSOCIATION4) not availableNew OL5) 1 x 15 (Seating)6)Gazette Number:EKU New App 31 (10 Sep 2018)
- 7.1.) Proposed List of Routes
- 7.1.1.) Minibus taxi-type service
- 7.1.1.1. KATLEHONG KAPTA TAXI RANK (Origin), R543 (Piet Retief) (Destination) -GPEMM(KAPTA)1324(1001OF1001N300137283)FROM NATALSPRUIT TAXI RANK INTO KGOTSO STREET JOIN BLACK REEF ROAD, TURN RIGHT INTO DEKEMA ROAD, TURN LEFT INTO OSBORN ROAD, TURN RIGHT INTO SOUTH RAND FREEWAY N17 EAST PROCEED STRAIGHT TO LEANDRA, KINROSS, TRICHARD, BETHAL, ERMELO, TURN RIGHT INTO N2, SHEEPMOOR, PUANBULT, DRIEFONTEIN, ISWEPE DROP AND LOAD, TO PIET RETIEF DROP AND LOAD, TURN LEFT INTO R543 TO MAHAMBA BOARDER INTO A TEMPORALY ALLOCATED RANK AND RETURN THE SAME ROUE COME BACK SAME ROUTE.
- 7.1.1.2. NATALSPRUIT HOSPITAL TAXI RANK (Origin), GERMISTON STATION MAIN TAXI RANK (Destination) -GPEMM(KAPTA)1302A(1002451001N300147804) FROM NATALSPRUIT HOSPITAL TAXI RANK LOAD, TURN LEFT INTO HOSPITAL STREET,TURN LEFT INTO KGOTSO STREET DROP OFF AND LOAD,PROCEED STRAIGHT INTO MASAKHANE STREET DROP OFF AND LOAD,PROCEED STRAIGHT INTO BLACK REEF ROAD,TURN RIGHT INTO JUNCTION HILL INTO DEKEMA ROAD DROP OFF AND LOAD,TURN LEFT INTO OSBORN ROAD, DROP OFF AND LOAD,PROCEED STRAIGHT INTO WERBER ROAD,PROCEED STRAIGHT IN TO PRESIDENT STREET DROP OFF AND LOAD,TURN RIGHT INTO JACK STREET DROP OFF AND LOAD,PROCEED STRAIGHT AND JOIN PARK ROAD DROP OFF AND LOAD, TURN RIGHT INTO RAILWAY STREET,TURN LEFT INTO GERMISTON STATION TAXI RANK DROP OFF AND LOAD. RETURN ROUTE: FROM THE TAXI RANK TURN RIGHT INTO PLANTATION ROAD,TURN LEFT INTO RAILWAY STREET,TURN RIGHT INTO LINTON JONES,TURN LEFT INTO WERBER STREET AND RETURN BACK SAME ROUTE TO KATLEHONG HOSPITAL TAXI RANK.
- 7.1.1.3. KGOTSO TEMPORARY ALLOCATED TAXI RANK (KATLEHONG) (Origin), GERMISTON STATION MAIN TAXI RANK (Destination) GPEMM(KAPTA)1301A2(1352C11001N300137447)FROM KWESINI TEMPORARY ALLOCATED TAXI RANK LOAD,PROCEED STRAIGHT INTO MASAKHANE STREET DROP OFF AND LOAD,PROCEED STRAIGHT INTO BLACK REEF ROAD,PROCEED STRAIGHT INTO WITS RIFLES DRIVE DROP OFF AND LOAD,PROCEED STRAGHT INTO RUSSEL ROAD DROP OFF AND LOAD,PROCEED STRAIGHT INTO ADD,PROCEED STRAIGHT INTO RUSSEL ROAD DROP OFF AND LOAD,PROCEED STRAIGHT INTO AUXON DROP OFF AND LOAD,PROCEED STRAIGHT INTO JOUBERT STREET DROP OFF AND LOAD,TURN LEFT INTO MEYER STREET DROP OFF AND LOAD,TURN RIGHT INTO PARK STREET DROP OFF AND LOAD,TURN RIGHT INTO RAILWAY STREET DROP OFF AND LOAD,TURN LEFT INTO PARK STREET DROP OFF AND LOAD,TURN RIGHT INTO RAILWAY STREET DROP OFF AND LOAD,TURN LEFT INTO PARK STREET DROP OFF INTO GERMISTON STATION TAXI RANK DROP OFF AND LOAD.

RETURN ROUTE: FROM THE TAXI RANK TURN RIGHT INTO PLANTATION ROAD, TURN RIGHT INTO RAND ROAD, TURN LEFT INTO PARK ROAD, TURN LEFT INTO VICTORIA STREET, TURN RIGHT INTO GEORGE STREET, TURN LEFT INTO JOUBERT STREET AND RETURN BACK SAME ROUTE TO NATALSPRUIT HOSPITAL TAXI RANK.

ALTERNATIVE RETURN ROUTE: FROM THE TAXI RANK TURN RIGHT INTO PLANTATION ROAD, TURN LEFT INTO RAILWAY STREET, TURN RIGHT INTO OOSTHUIZEN STREET OR LINTON JONES STREET, PROCEED STRAIGHT AND JOIN POWER STREET, TURN LEFT INTO JOUBERT STREET AND RETURN BACK SAME ROUTE TO NATALSPRUIT HOSPITAL TAXI RANK.

- 7.1.1.4. GERMISTON STATION MAIN TAXI RANK (Origin), TSAKA TAXI RANK (Destination) -GPEMM(KAPTA)1321(1001N31001MP00137429)FROM GERMISTON TAXI RANK INTO PLANTATION ROAD, TURN RIGHT INTO RAND STREET, TURN LEFT INTO PARK ROAD JOIN JACK STREET, TURN RIGHT INTO MEYER STREET JOIN JOHAN RISSIK ROAD, TURN LEFT INTO SHAMROCK ROAD, TURN RIGHT INTO CHURCHILL ROAD JOIN MAIN ROAD, TURN RIGHT INTO GERMISTON ROAD, TURN RIGHT INTO HERMAN STREET R24 INDUSTRIAL AREA IN MEADOWDALE DROP AND LOAD, TURN LEFT INTO SHELTON AVENUE JOIN HARRIS ROAD, TURN RIGHT INTO VENDA ROAD, DROP OFF ALONG THE ROAD IN SEBENZA INDUSTRIES, TURN LEFT BUWBES STREET, TURN LEFT INTO TERRACE ROAD AND RIGHT INTO TSAKA TAXI RANK AND RETURN SAME ROUTE.
- 7.1.1.5. KGOTSO TEMPORARY ALLOCATED TAXI RANK (KATLEHONG) (Origin), GERMISTON STATION MAIN TAXI RANK (Destination) - GPEMM(KAPTA)1301A3(1351SE1001N300137441)FROM KGOTSO TEMPORARY ALLOCATED TAXI RANK LOAD,PROCEED STRAIGHT INTO MASAKHANE STREET DROP OFF AND LOAD,PROCEED STRAIGHT INTO BLACK REEF ROAD,PROCEED STRAIGHT INTO WITS RIFLES DRIVE DROP OFF AND LOAD,PROCEED

STRAGHT INTO RUSSEL ROAD DROP OFF AND LOAD, PROCEED STRAIGHT INTO LAKE ROAD DROP OFF AND LOAD DROP OFF AND LOAD, PROCEED STRAIGHT INTO JOUBERT STREET DROP OFF AND LOAD, TURN LEFT INTO MEYER STREET DROP OFF AND LOAD, TURN RIGHT INTO PARK STREET DROP OFF AND LOAD, TURN RIGHT INTO RAILWAY STREET DROP OFF AND LOAD, TURN LEFT INTO PLANTATION ROAD DROP OFF INTO GERMISTON STATION TAXI RANK DROP OFF AND LOAD.

RETURN ROUTE: FROM THE TAXI RANK TURN RIGHT INTO PLANTATION ROAD, TURN RIGHT INTO RAND ROAD, TURN LEFT INTO PARK ROAD, TURN LEFT INTO VICTORIA STREET, TURN RIGHT INTO GEORGE STREET, TURN LEFT INTO JOUBERT STREET AND RETURN BACK SAME ROUTE TO NATALSPRUIT HOSPITAL TAXI RANK.

ALTERNATIVE RETURN ROUTE: FROM THE TAXI RANK TURN RIGHT INTO PLANTATION ROAD, TURN LEFT INTO RAILWAY STREET, TURN RIGHT INTO OOSTHUIZEN STREET OR LINTON JONES STREET, PROCEED STRAIGHT AND JOIN POWER STREET, TURN LEFT INTO JOUBERT STREET AND RETURN BACK SAME ROUTE TO NATALSPRUIT HOSPITAL TAXI RANK.

- 7.1.1.6. GERMISTON STATION MAIN TAXI RANK (Origin), Palmridge (Germiston) (Destination) -GPEMM(KAPTA)1318(1001N31205AW00137326)FROM GERMISTON STATION TAXI RANK, INTO PLANTATION STREET TURN RIGHT INTO RAND ROAD TURN LEFT INTO PARK ROAD JOIN JACK STREET, PROCEED STRAIGHT INTO KAHAN ROAD INTO M2 FREEWAY, TURN LEFT INTO N3 SOUTH JOIN N12 WEST, TURN LEFT INTO R26 TO VEREENIGING.TURN LEFT INTO M7 ROAD.PROVINCIAL ROAD, TURN RIGHT INTO OLD RIETFONTEIN ROAD TURN RIGHT INTO PALMRIDGE ROAD TURN LEFT INTO CELTIS ROAD,TURN RIGHT INTO MQANDANE STREET AND TURN LEFT INTO A TEMPORALY ALLOCATED TAXI RANK AT EMAGANDAGANDENI.RETURN SAME ROUTE WITH PICK UP AND DROP OFFS BACK TO GERMISTON STATION TAXI RANK.
- 7.1.1.7. GERMISTON STATION MAIN TAXI RANK (Origin), Palmridge (Germiston) (Destination) -GPEMM(KAPTA)1318A1(1001N31205AW00137421)FROM GERMISTON STATION TAXI RANK, INTO PLANTATION STREET TURN RIGHT INTO RAND ROAD TURN LEFT INTO PARK ROAD JOIN JACK STREET, PROCEED STRAIGHT INTO KAHAN ROAD INTO M2 FREEWAY, TURN LEFT INTO N3 SOUTH JOIN N12 WEST, TURN LEFT INTO R26 TO VEREENIGING.TURN LEFT INTO M7 ROAD, TURN RIGHT INTO SONTONGA ROAD, TURN LEFT INTO CELTIS STREET, PROCEED STRAIGHT AND JOIN NAMHLANJE STREET, INTO SONWABO TEMPORARY ALLOCATED TAXI RANK.
- 7.1.1.8. GERMISTON STATION MAIN TAXI RANK (Origin), Rondebult (Germiston) (Destination) -GPEMM(KAPTA)1310(1001N31205CT00137316)FROM GERMISTON STATION TAXI RANK LOAD, TURN LEFT INTO RAILWAY STREET, TURN RIGHT IMNO LINTON JONES STREET, TURN LEFT INTO VICTORIA ROAD ,PROCEED STRAIGHT INTO ELSBURG ROAD DROP OFF AND LOAD, TURN LEFT INTO VOORTREKKER ROAD DROP OFF AND LOAD, TURN LEFT INTO DRUG STREET DROP OFF AND LOAD, TURN RIGHT INTO HEIDELBURG ROAD DROP OFF AND LOAD,PROCEED STRAIGHT INTO VEGIELAND DROP OFF AND LOAD,TURN RIGHT INTO SOUTH BOUNDARY,TURN LEFT INTO KAOKAO STREET,PROCEED STRAIGHT AND CROSS A LEVEL CROSSING INTO RONDEBULT TEMPORARY ALLOCATED TAXI RANK DROP OFF AND LOAD AND RETURN BACK SAME ROUTE TO GERMISTON STATION TAXI RANK.
- 7.1.1.9. GERMISTON STATION MAIN TAXI RANK (Origin), Rondebult (Germiston) (Destination) -GPEMM(KAPTA)1310A1(1001N31205CT00137320)FROM GERMISTON STATION TAXI RANK LOAD, TURN LEFT INTO RAILWAY STREET, TURN RIGHT INTO LINTON JONES STREET, TURN LEFT INTO VICTORIA ROAD ,PROCEED STRAIGHT INTO ELSBURG ROAD DROP OFF AND LOAD, TURN LEFT INTO VOORTREKKER ROAD DROP OFF AND LOAD, TURN LEFT INTO DRUG STREET DROP OFF AND LOAD, TURN RIGHT INTO HEIDELBURG ROAD DROP OFF AND LOAD, TURN RIGHT INTO VAN DYK ROAD DROP OFF AND LOAD, TURN LEFT INTO LEONDALE ROAD DROP OFF AND LOAD, OR TURN LEFT INTO HEIDELBURG ROAD DROP OFF AND LOAD ,PROCEED STRAIGHT INTO RONDEBULT, TURN LET INTO GRAPEFRUIT STREET, PROCEED STRAIGHT INTO PHELINDABA STREET, TURN RIGHT INTO HIBISCUS STREET INTO RONDEBULT TEMPORARY ALLOCATED TAXI RANK DROP OFF AND LOAD, AND RETURN BACK SAME ROUTE TO GERMISTON STATION TAXI RANK.
- 7.1.1.1 MOLELEKI EXTENTION 2 TEMPORARY ALLOCATED TAXI RANK (Origin), GERMISTON STATION MAIN TAXI RANK (Destination) GPEMM(KAPTA)1303(1359QL1001N300137458)FROM MOLELEKI EXTENSION 2 TAXI RANK LOAD, TURN LEFT INTO KGOTSO STREET, TURN LEFT INTO MERCURY AND VERNUS STREET DROP OFF AND LOAD, PROCEED STRAIGHT INTO BIERMAN STREET, PROCEED STRAIGHT AND JOIN BRICKFIELD STREET DROP OFF AND LOAD, PROCEED STRAIGHT AND JOIN LEONDALE ROAD DROP OFF AND LOAD, PROCEED STRAIGHT AND JOIN OSBORN ROAD, PROCEED STRAIGHT AND JOIN WERBER ROAD DROP OFF AND LOAD, PROCEED STRAIGHT IN TO PRESIDENT STREET DROP OFF AND LOAD, TURN RIGHT INTO JOIN STREET DROP OFF AND LOAD, PROCEED STRAIGHT INTO PRESIDENT STREET DROP OFF AND LOAD, TURN RIGHT INTO JOIN COMPOSED STRAIGHT AND JOIN PARK ROAD DROP OFF AND LOAD, TURN RIGHT INTO RAILWAY STREET.TURN LEFT INTO GERMISTON STATION TAXI RANK DROP OFF AND LOAD.

RETURN ROUTE: FROM THE TAXI RANK TURN RIGHT INTO PLANTATION ROAD, TURN LEFT INTO RAILWAY 245

STREET, TURN RIGHT INTO LINTON JONES, TURN LEFT INTO WERBER STREET, TURN RIGHT INTO OSBORN STREET, PROCEED STRAIGHT AND JOIN LEONDALE ROAD, PROCEED STRAIGHT AND JOIN BRICKFIELD STREET, STREET, TURN RIGHT INTO VERNUS STREET, TURN LEFT INTO MAMPAI STREET INTO MOLELEKI EXTENSION 2 TEMPORARY ALLOCATED TAXI RANK.

7.1.1.1 MOLELEKI EXTENTION 2 TEMPORARY ALLOCATED TAXI RANK (Origin), GERMISTON STATION MAIN TAXI RANK (Destination) - GPEMM(KAPTA)1304(1359QL1001N300137461)FROM MOLELEKI EXTENTION 2 TAXI RANK LOAD,TURN LEFT INTO KGOTSO STREET,TURN LEFT INTO MERCURY AND VERNUS STREET DROP OFF AND LOAD,ROCEED STRAIGHT INTO BIERMAN STREET,PROCEED STRAIGHT AND JOIN BRICKFIELD STREET DROP OFF AND LOAD,PROCEED STRAIGHT INTO BIERMAN STREET,PROCEED STRAIGHT AND JOIN BRICKFIELD STREET DROP OFF AND LOAD,TURN LEFT INTO NEDERVEEN ROAD,TURN RIGHT IN TO BLACK REEF ROAD DROP OFF LOAD,TURN RIGHT INTO DEKEMA ROAD DROP OFF AND LOAD,TURN RIGHT INTO DEKEMA ROAD DROP OFF AND LOAD,TURN RIGHT INTO BLACK REEF ROAD DROP OFF LOAD,TURN RIGHT INTO DEKEMA ROAD DROP OFF AND LOAD,TURN STREET DROP OFF AND LOAD,TURN LEFT INTO GUTHRIE STREET,TURN RIGHT INTO DRUG STREET DROP OFF AND LOAD,TURN LEFT INTO VOORTREKKER STREET,TURN RIGHT INTO ELSBURG ROAD,PROCEED STRAIGHT INTO SIMON BEKKER STREET DROP OFF AND LOAD,TURN LEFT INTO SIMON BEKKER STREET DROP OFF AND LOAD,TURN LEFT INTO SIMON BEKKER STREET DROP OFF AND LOAD,TURN LEFT INTO COLINWADE STREET DROP OFF AND LOAD ALONG THE ROUTE,TURN LEFT INTO LINTON JONES ROAD DROP OFF AND LOAD,TURN LEFT INTO RAILWAY STREET INTO GERMISTON STATION TAXI RANK DROP OFF AND LOAD.

RETURN ROUTE: FROM THE TAXI RANK, TURN LEFT INTO RAILWAY STREET, TURN RIGHT INTO LINTON JONES, TURN RIGHT INTO COLLINWADE STREET, AND RETURN BACK SAME ROUTE TO MOLELEKI EXTENSION 2 TEMPORARY ALLOCATED TAXI RANK.

- 7.1.1.1 NATALSPRUIT HOSPITAL TAXI RANK IN KATLEHONG (Origin), DUDUZA BLUEGUM VIEW TEMPORARY ALLOCATED TAXI RANK (Destination) - GPEMM(KAPTA)1317(10010F10010800137829)FROM NATALSPRUIT HOSPITAL TAXI RANK LOAD, TURN LEFT INTO HOSPITAL ROAD, AND TURN RIGHT INTO SONTONGA ROAD, TURN LEFT INTO THUTONG STREET,TURN LEFT INTO BIERMAN ROAD, PROCEED STRAIGHT AND JOIN SEFOLO STREET, AND PROCEED STRAIGHT AND RIGHT INTO MOKGAKO STREET, TURN LEFT INTO M.C. BOTHA STREET DROP OFF AND LOAD AT LESEDI SHOPPING CENTRE AND TURN RIGHT INTO BARRY MARAIS ROAD, TURN RIGHT INTO GOLD SPOT TEMPORARY ALLOCATED TAXI RANK DROP OFF AND LOAD,TURN LEFT INTO BARRY MARAIS ROAD, TURN RIGHT INTO R103 PROCEED STRAIGHT AND TURN RIGHT INTO DIANA ROAD, PROCEED AND TURN RIGHT INTO R550 ALBERTON ROAD,TURN LEFT INTO SONNERSTRAAL STREET,INTO DUDUZA BLUE GUM VIEW TEMPORARY ALLOCATED TAXI RANK DROP OFF AND LOAD AND RETURN BACK SAME ROUTE TO NATALSPRUIT HOSPITAL TAXI RANK.
- 7.1.1.1 KATLEHONG KAPTA TAXI RANK (Origin), SPRINGS MAIN TAXI RANK (Destination) -GPEMM(KAPTA)1312(10010F10010G00137832)FROM NATALSPRUIT HOSPITAL TAXI RANK LOAD, TURN INTO KGOTSO STREET PROCEED STRAIGHT INTO MASAKHANE STREET, PROCEED STRAIGHT INTO BLACK REEF ROAD,TURN LEFT INTO NEDERVEEN ROAD,TURN LEFT INTO HEIDELBERG ROAD,TURN LEFT INTO VAN DYK ROAD DROP OFF AND LOAD,PROCEED STRAIGHT INTO NORTH BOUNDARY ROAD DROP OFF AND LOAD,PROCEED STRAIGHT INTO BRAKPAN ROAD DROP OFF AND LOAD,PROCEED STRAIGHT INTO CARNIVAL CITY TAXI RANK DROP OFF AND LOAD,PROCEED STRAIGHT AND JOIN SPRINGS ROAD,TURN LEFT INTO INDUSTRIA STREET,TURN RIGHT INTO SOUTH MAIN REEF ROAD,TURN LEFT INTO 1ST STREET,INTO SPRINGS MAIN TAXI RANK DROP OFF AND LOAD AND RETURN BACK SAME ROUTE TO NATALSPRUIT HOSPITAL TAXI RANK.
- 7.1.1.1 GERMISTON STATION MAIN TAXI RANK (Origin), Spruitview (Germiston) (Destination) -GPEMM(KAPTA)1305(1001N31205C300137292)FROM GERMISTON PARK RANK LOAD AND PROCEED TO JACK STREET, KAHAN ROAD INTO M2, TURN LEFT INTO N3 SOUTH, TURN LEFT INTO LEONDALE ROAD TO PHUMULA DROP AND LOAD AT A TEMPORALY ALLOCATED RANK AND COME BACK WITH SAME ROAD TO SPRUITVIEW JOIN BRIECKFIELD ROAD, TURN RIGHT INTO O.P.J.SILUMA STREET, RIGHT INTO O.A.D. MAGAGULA CRESENT, U-TURNAND PROCEED WITH MAGAGULA, TURN LEFT INTO MOAGI STREET INTO SPRUITVIEW RETURN TO SPRUITVIEW SHOPPING CENTRE TAXI RANK DROP AND LOAD AND RETURN BACK SAME ROUTE TO GEMISTON PARK TAXI RANK.
- 7.1.1.1 KATLEHONG KAPTA TAXI RANK (Origin), EDENVALE EASTLEIGH COMMUTERS TAXI RANK (Destination) -GPEMM(KAPTA)1314(1001OF1001MD00137463)FROM NATALSPRUIT HOSPITAL TAXI RANK LOAD, TURN LEFT INTO HOSPITAL STREET, TURN LEFT INTO KGOTSO STREET, PROCEED STRAIGHT INTO MASAKHANE STREET, PROCEED STRAIGHT INTO BLACK REEF ROAD, TURN LEFT INTO OLD HEIDELBURG ROAD, TURN RIGHT INTO N3 NORTH, PROCEED STRAIGHT AND OFF RAMP INTO VAN BUREN STREET, PROCEED STRAIGHT AND TURN LEFT INTO NORTH REEF ROAD DOFF AND LOAD, PROCEED STRAIGHT AND TURN LEFT INTO A.G.DE WITT STREET, PROCEED STRAIGHT INTO VAN RIEBEECK STREET DROP OFF AND LOAD, PROCEED STRAIGHT INTO 9TH STREET, TURN RIGHT INTO ANDRIES POT GIETER STREET DROP OFF AND LOAD, PROCEED STRAIGHT AND TURN LEFT INTO EDENVALE ROAD, INTO EDENVALE EATLEIGH COMMUTERS TAXI RANK DROP OFF AND LOAD.

RETURN ROUTE:FROM TAXI RANK,TURN LEFT INTO MAIN ROAD,TURN RIGHT INTO HORWOOD STREET,TURN LEFT INTO 9TH STREET,TURN RIGHT INTO R24,PROCEED STRAIGHT INTO N3,OFF RAMP INTO OLD HEIDELBURG ROAD,TURN RIGHT INTO BLACK REEF ROAD,PROCEED STRAIGHT AND JOIN MASAKHANE STREET,PROCEED STRAIGHT INTO KGOTSO STREET,INTO NATALSPRUIT HOSPITAL TAXI RANK.

- 7.1.1.1 KATLEHONG KAPTA TAXI RANK (Origin), NGUZA (Vosloorus) (Stopping Point 1), NGUZA (Vosloorus) (Destination) -GPEMM(KAPTA)1328A2(10010F1351CF00137297)FROM ENOCH SONTONGA TAXI RANK LOAD, TURN LEFT INTO SONTONGA ROAD, TURN LEFT INTO M7, TURN LEFT INTO KAUNDA ROAD, PROCEED STRAIGHT INTO MERCURY STREET, TURN RIGHT INTO MAHOADISA STREET DROP OFF AND LOAD, PROCEED TO NGANU ROAD DROP OFF AND LOAD, TURN LEFT INTO MAGODISA STREET, PROCEED TO NGUZA STREET TEMP0RARY ALLOCATED TAXI RANK DROP OFF AND LOAD AND RETURN BACK SAME ROUTE TO KATHLEHONG HOSPITAL T AXI RANK.
- 7.1.1.1 KATLEHONG KAPTA TAXI RANK (Origin), KEMPTON PARK MAIN TAXI RANK (Destination) GPEMM(KAPTA)1326 (10010F1001N700147790)KATLEHONG HOSPITAL TAXI RANK KEMPTON PARK TAXI RANK FROM NATALSPRUIT TAXI RANK LOAD, TO KGOTSO STREET JOIN BLACKREEF ROAD, TURN LEFT INTO HEIDELBERG ROAD AND RIGHT INTO N3 FREE WAY NORTH. TURN RIGHT INTO N12,TAKE R24 FREE WAY, TURN LEFT INTO BARBARA, TURN RIGHT INTO BARBAZON ROAD JOIN ANDRE GREYVENSTEIN ROAD THROUGH SPARTAN DROP, TURN LEFT INTO PRETORIA ROAD AND TURN LEFT INTO KEMPTON PARK TAXI RANK DROP AND LOAD AND RETURN SAME ROUTE.
- 7.1.1.1 GERMISTON MAIN TAXI RANK (Origin), SPRUITVIEW SHOPPING CENTRE (Destination) GPEMM(KAPTA)1320 (1001MM1001US00147797)FROM GERMISTON PARK RANK LOAD, PROCEED TO JACK STREET, KAHAN ROAD INTO M2, TURN LEFT INTO N3 SOUTH, TURN LEFT INTO LEONDALE ROAD TO PHUMULA DROP AND LOAD AT A TEMPORALY ALLOCATED RANK AND COME BACK WITH SAME ROAD TO SPRUITVIEW JOIN BRIECKFIELD ROAD, TURN RIGHT INTO O.P.J.SILUMA STREET, RIGHT INTO O.A.D. MAGAGULA CRESENT, U-TURNAND PROCEED WITH MAGAGULA, TURN LEFT INTO MOAGI STREET INTO SPRUITVIEW RETURN TO SPRUITVIEW SHOPPING CENTRE TAXI RANK DROP AND LOAD AND RETURN BACK SAME ROUTE TO GEMISTON PARK TAXI RANK.
- 7.1.1.1 NATALSPRUIT HOSPITAL TAXI RANK IN KATLEHONG (Origin), EAST-WEST CBD LOOP BRT STATION (NEWTOWN CIRCLE) (Destination) GPEMM(KAPTA)3115(1001L510024310147704)FROM NATALSPRUIT HOSPITAL TAXI RANK LOAD, TURN LEFT INTO HOSPITAL STREET,TURN LEFT INTO KGOTSO STREET,PROCEED STRAIGHT INTO MASAKHANE STREET,PROCEED STRAIGHT INTO BLACK REEF ROAD,TURN LEFT INTO OLD HEIDELBURG ROAD,TURN RIGHT INTO N3 NORTH,PROCEED STRAIGHT AND OFF RAMP INTO VAN BUREN STREET,PROCEED STRAIGHT INTO VAN DE LINDEN ROAD,TURN LEFT INTO SMITH ROAD DROP OFF AND LOAD,TURN RIGHT INTO ANGUS STREET OR TURN LEFT INTO BRADFORD STREET,PROCEED STRAIGHT INTO EAST GATE MALL SHOPPING TAXI RANK DROP OFF AND LOAD,

RETURN ROUTE:FROM TAXI RANK TURN LEFT INTO BRADFORD STREET,PROCEED STRAIGHT INTO R24,PROCEED STRAIGHT INTO N12,ON RAMP INTO N3 SOUTH, OFF RAMP INTO OLD HEIDELBURG ROAD,TURN RIGHT INTO BLACK REEF ROAD,PROCEED STRAIGHT AND JOIN MASAKHANE STREET,PROCEED STRAIGHT INTO KGOTSO STREET,INTO NATALSPRUIT HOSPITAL TAXI RANK.

- 7.1.1.2 NATALSPRUIT HOSPITAL TAXI RANK IN KATLEHONG (Origin), Natalspruit Station (Natalspruit Station) (Destination) -GPEMM(KAPTA)1328A8(1001L51000AL00147788)KATLEHONG/ NATALSPRUIT HOSPITAL TAXI RANK (LOCAL OPERATIONS) FROM NATALSPRUIT TAXI RANK LOAD, TURN LEFT INTO HOSPITAL STREET, TURN LEFT INTO KGOTSO STREET DROP AND LOAD THROUGH THE FOLLOWING SECTIONS; SKHOSANA, MAPHANGA, CREDI,AND NHLAPHO, TURN LEFT INTO TSHABALALA STREET THROUGH MANDELA SECTION TO A TEMPORALY ALLOCATED TAXI RANK AT NATALSPRUIT STATION
- 7.1.1.2 MPHIKE STREET TEMPORARY TAXI RANK (KATLEHONG) (Origin), GERMISTON STATION MAIN TAXI RANK (Destination) - GPEMM(KAPTA)1301.A4(1352C11001N300139601)FROM MPHIKE TEMPORARY ALLOCATED TAXI RANK LOAD,TURN LEFT INTO SONTONGA STREET LOAD,TURN RIGHT INTO MASAKHANE STREET,DROP OFF AND LOAD,PROCEED STRAIGHT INTO BLACK REEF ROAD,PROCEED STRAIGHT INTO WITS RIFLES DRIVE DROP OFF AND LOAD,PROCEED STRAIGHT INTO RUSSEL ROAD DROP OFF AND LOAD,PROCEED STRAIGHT INTO LAKE ROAD DROP OFF AND LOAD DROP OFF AND LOAD,PROCEED STRAIGHT INTO JOUBERT STREET DROP OFF AND LOAD,TURN LEFT INTO MEYER STREET DROP OFF AND LOAD,TURN RIGHT INTO PARK STREET DROP OFF AND LOAD,TURN RIGHT INTO RAILWAY STREET DROP OFF AND LOAD,TURN LEFT INTO PLANTATION ROAD DROP OFF INTO GERMISTON STATION TAXI RANK DROP OFF AND LOAD.

RETURN ROUTE: FROM THE TAXI RANK TURN RIGHT INTO PLANTATION ROAD, TURN RIGHT INTO RAND ROAD, TURN LEFT INTO PARK ROAD, TURN LEFT INTO VICTORIA STREET, TURN RIGHT INTO GEORGE STREET, TURN LEFT INTO JOUBERT STREET AND RETURN BACK SAME ROUTE TO NATALSPRUIT HOSPITAL TAXI RANK.

ALTERNATIVE RETURN ROUTE: FROM THE TAXI RANK TURN RIGHT INTO PLANTATION ROAD, TURN LEFT INTO RAILWAY STREET, TURN RIGHT INTO OOSTHUIZEN STREET OR LINTON JONES STREET, PROCEED STRAIGHT AND JOIN POWER STREET, TURN LEFT INTO JOUBERT STREET AND RETURN BACK SAME ROUTE TO NATALSPRUIT HOSPITAL TAXI RANK.

7.1.1.2 SONTONGA TEMPORARY TAXI RANK (KATLEHONG) CNR. M7 & SONTONGA STR. (Origin), JOHANNESBURG METRO MALL TAXI RANK (Destination) - GPEMM(KAPTA)1313(1002331001RW10147703)FROM SONTONGA MALL TAXI RANK LOAD,TURN RIGHT INTO SONTONGA ROAD, TURN RIGHT INTO VENUS STREET,PROCEED STRAIGHT AND TURN LEFT INTO MERCURY STREET,PROCEED STRAIGHT INTO BRICKFIELD ROAD,PROCEED STRAIGHT INTO LEONDALE ROAD,TURN LEFT INTO N3 NORTH,TURN LEFT INTO M2 WEST,TURN LEFT INTO JOE SLOVO DRIVE,TURN LEFT INTO MOSELEY STREET DROP OFF,TURN RIGHT INTO END STREET DROP OFF,TURN LEFT INTO JEPPE STREET DROP OFF,PROCEED STRAIGHT INTO SAUER STREET DROP OFF,TURN LEFT INTO PIM STREET,INTO BREE TAXI RANK DROP OFF AND LOAD.

RETURN ROUTE:FROM BREE TAXI RANK,PROCEED STRAIGHT INTO PIM STREET,TURN LEFT INTO WEST STREET,TURN LEFT INTO BREE STREET,PROCEED STRAIGHT AND TURN LEFT INTO END ,TURN RIGHT INTO ROCKEY STREET,TURN RIGHT INTO SIVE WRIGHT STREET,PROCEED STRAIGHT INTO M2 EAST ANDN RETURN BACK SAME ROUTE TO SONTONGA MALL TAXI RANK.

- 7.1.1.2 Natalspruit hospital (Kgotso Street) (Origin), Piet Retief (Piet Retief) (Destination) -GPEMM(KAPTA)1324A1(1000AH8201I410139170)FROM NATALSPRUIT TAXI RANK INTO KGOTSO STREET JOIN BLACK REEF ROAD, TURN RIGHT INTO DEKEMA ROAD, TURN LEFT INTO OSBORN ROAD, TURN RIGHT INTO SOUTH RAND FREEWAY N17 EAST PROCEED STRAIGHT TO LEANDRA, KINROSS, TRICHARD, BETHAL, ERMELO, TURN RIGHT INTO R65 TO AMSTERDAM DROP AND LOAD, TURN RIGHT INTO R33 TURN LEFT INTO N2 TO PIET RETIEF DROP AND LOAD, AND RETURN SAME ROUTE TO KATHLEHONG HOSPITAL TAXI RANK.
- 7.1.1.2 NATALSPRUIT HOSPITAL TAXI RANK IN KATLEHONG (Origin), ROETS (Vosloorus) (Destination) -GPEMM(KAPTA)1328A3(1001L51350X100139172)FROM NATALSPRUIT HOSPITAL TAXI RANK LOAD, TURN LEFT INTO HOSPITAL STREET, TURN RIGHT INTO SONTONGA STREET, TURN LEFT INTO VLAKPLAAS ROAD DROP OFF AND LOAD, PROCEED STRAIGHT INTO BARRY MARAIS DRIVE DROP OFF AND LOAD, TURN LEFT INTO MOKGAKWE STREET, TURN RIGHT INTO M.C BOTHA DRIVE, TURN LEFT INTO ROETS DRIVE DROP OFF AND LOAD, TURN LEFT TINTO NGUZA STREET TEMPORARY ALLOCATED TAXI RANK DROP OFF AND LOAD AND RETURN BACK SAME ROUTE TO KATHLEHONG HOSPITAL TAXI RANK.
- 7.1.1.2 DONDONALD TAXI RANK (Origin), Wadeville North (Osborn Road) (Destination) -GPEMM(KAPTA)1308A1(1000HU1000B200139158)FROM GERMISTON JOURBET STREET TEMPORALY ALLOCATED TAXI RANK LOAD, TURN RIGHT INTO PARK ROAD, TURN LEFT INTO VICTORIA ROAD AND PROCEED TO ELSBURG ROAD, TURN LEFT INTO VOORTREKKER ROAD, TURN LEFT INTO BRUG STREET, TURN RIGHT INTO GERMISTON HEIDELBERG ROAD, TURN RIGHT INTO GRACELAND VILLAGE AND WADEVILLE INDUSTRIAL SITE INT A TEMPORALY ALLOCATED RANK
- 7.1.1.2 NATALSPRUIT HOSPITAL TAXI RANK IN KATLEHONG (Origin), SUNWARD PARK PICK' PAY TEMPORARY ALLOCATED TAXI RANK (Destination) - GPEMM(KAPTA)1309(1001L510022U00139166)FROM NATALSPRUIT HOSPITAL TAXI RANK LOAD, TURN LEFT INTO HOSPITAL STREET, TURN LEFT INTO KGOTSO STREET, PROCEED STRAIGHT INTO MASAKHANE STREET DROP OFF AND LOAD, PROCEED STRAIGHT AND JOIN BLACK REEF ROAD DROP OFF AND LOAD, TURN LEFT INTO NEDERVEEN ROAD DROP OFF AND LOAD, PROCEED STRAIGHT INTO VAN DYK ROAD, DROP OFF AND LOAD, TURN LEFT INTO HEIDELBURG ROAD, TURN RIGHT INTO KINGFISHER ROAD, TURN RIGHT INTO SUNWARD PARK PICK N' PAY DROP OFF AND LOAD AND RETRUN BACK SAME ROUTE TO NATALSPRUIT HOSPITAL TAXI RANK.
- 7.1.1.2 Natalspruit hospital (Kgotso Street) (Origin), ALEXANDRA PAN AFRICA TAXI RANK (Destination) -GPEMM(KAPTA)1330(1000AH1001NM10138883)FROM NATALSPRUIT TAXI RANK LOAD, INTO KGOTSO STREET, JOIN MASAKHANE STREET, JOIN BLACK REEF ROAD, TURN LEFT INTO HEIDELBERG ROAD, TURN RIGHT INTO N3 FREEWAY, TURN LEFT INTO MOODERFONTEIN OFF RAMP, TURN RIGHT INTO WORDS ROAD DROP LOAD NEAR EDENVALE HOSPITAL TURN LEFT INTO MAIN ROAD INTO CANNING ROAD JOIN NINTH AVENUE, TURN RIGHT INTO LOUIS BOTHA DRIVE DROP LOAD, TURN RIGHT INTO SECOND AVENUE INTO PAN AFRICAN TAXI RANK AND RETURN SAME ROUTE. (JOINT VENTURE - ATA)
- 7.1.1.2 Natalspruit hospital (Kgotso Street) (Origin), GERMISTON STATION MAIN TAXI RANK (Destination) -GPEMM(KAPTA)1302(1000AH1001N300138893)FROM NATALSPRUIT HOSPITAL TAXI RANK LOAD, TURN LEFT

INTO HOSPITAL STREET, TURN LEFT INTO KGOTSO STREET DROP OFF AND LOAD, PROCEED STRAIGHT INTO MASAKHANE STREET DROP OFF AND LOAD, PROCEED STRAIGHT INTO BLACK REEF ROAD, PROCEED STRAIGHT INTO WITS RIFLES DRIVE DROP OFF AND LOAD, PROCEED STRAGHT INTO RUSSEL ROAD DROP OFF AND LOAD, PROCEED STRAIGHT INTO LAKE ROAD DROP OFF AND LOAD, PROCEED STRAIGHT INTO JOUBERT STREET DROP OFF AND LOAD, TURN LEFT INTO MEYER STREET DROP OFF AND LOAD, TURN RIGHT INTO JACK STREET DROP OFF AND LOAD, TURN RIGHT INTO RAILWAY STREET DROP OFF AND LOAD, TURN LEFT INTO PLANTATION ROAD DROP OFF INTO GERMISTON STATION TAXI RANK DROP OFF AND LOAD.

RETURN ROUTE: FROM THE TAXI RANK TURN RIGHT INTO PLANTATION ROAD, TURN RIGHT INTO RAND ROAD, TURN LEFT INTO PARK ROAD, TURN LEFT INTO VICTORIA STREET, TURN RIGHT INTO GEORGE STREET, TURN LEFT INTO JOUBERT STREET AND RETURN BACK SAME ROUTE TO NATALSPRUIT HOSPITAL TAXI RANK.

7.1.1.2 SONTONGA TEMPORARY TAXI RANK (KATLEHONG) CNR. M7 & SONTONGA STR. (Origin), GERMISTON STATION MAIN TAXI RANK (Destination) - GPEMM(KAPTA)1301A1(134ZRN1001N300138881)FROM SONTONGA TEMPORARY ALLOCATED TAXI RANK CORNER M7 AND SONTONGA STREET,LOAD,PROCEED STRAIGHT INTO SONTONGA SHOPPING MALL LOAD,PROCEED STRAIGHT INTO KATLEHONG RECREATION CENTRE LOAD ALONG THE ROUTE,PROCEED STRAIGHT INTO MASAKHANE STREET,DROP OFF AND LOAD,PROCEED STRAIGHT INTO BLACK REEF ROAD,PROCEED STRAIGHT INTO WITS RIFLES DRIVE DROP OFF AND LOAD,PROCEED STRAIGHT INTO JOUBERT STREET DROP OFF AND LOAD,TURN LEFT INTO MEYER STREET DROP OFF AND LOAD,TURN RIGHT INTO JOUBERT STREET DROP OFF AND LOAD,TURN RIGHT INTO MEYER STREET DROP OFF AND LOAD,TURN RIGHT INTO PLANTATION ROAD DROP OFF INTO GERMISTON STATION TAXI RANK DROP OFF AND LOAD.

RETURN ROUTE: FROM THE TAXI RANK TURN RIGHT INTO PLANTATION ROAD, TURN RIGHT INTO RAND ROAD, TURN LEFT INTO PARK ROAD, TURN LEFT INTO VICTORIA STREET, TURN RIGHT INTO GEORGE STREET, TURN LEFT INTO JOUBERT STREET AND RETURN BACK SAME ROUTE TO NATALSPRUIT HOSPITAL TAXI RANK.

ALTERNATIVE RETURN ROUTE: FROM THE TAXI RANK TURN RIGHT INTO PLANTATION ROAD, TURN LEFT INTO RAILWAY STREET, TURN RIGHT INTO OOSTHUIZEN STREET OR LINTON JONES STREET, PROCEED STRAIGHT AND JOIN POWER STREET, TURN LEFT INTO JOUBERT STREET AND RETURN BACK SAME ROUTE TO NATALSPRUIT HOSPITAL TAXI RANK.

7.1.1.3 PALMRIDGE TEMPORARY ALLOCATED TAXI RANK (Origin), VEREENIGING MAIN TAXI RANK (Destination) -GPEMM(KAPTA)1337(1001P21001GD10138882)FROM PALMRIDGE EXTENSION 1,2,3,4,5,6,7, AND 8 TAXI RANKS INTO MQANDANE STREET, JOIN NAMHLANJE STREET, JOIN CELTIS STREET, TURN RIGHT INTO SONTONGA ROAD,TURN LEFT INTO M7,TURN RIGHT INTO OLD VEREENIGING ROAD,TURN RIGHT INTO N12 FREEWAY, TURN LEFT INTO MEYERTON OFF RAMP, DROP OFF,RETURN BACK TO N12 FREWAY,OFF RAMP INTO VOORTREKKER ROAD, INTO VEREENIGING MAIN TAXI RANK DROP OFF AND LOAD AND RETURN BACK SAME ROUTE.

(THE OPERATION IS A JOINT VENTURE WITH MEYERTON AFRICAN TAXI ASSOCIATION).

- 7.1.1.3 PALMRIDGE TEMPORARY ALLOCATED TAXI RANK (Origin), HENNIE ALBERTS (Meyersdal) (Destination) -GPEMM(KAPTA)1335(1001P21355GH00138839)FROM PALMRIDGE EXTENSION 1, 2,3,4,5,6,7,8. AND TAXI RANK INTO UMQANDANE STREET, NAMHLANJE STREET, UMBULUZI STREET, CELTIS STREET, COBRETOM STREET, PALMRIDGE ROAD, TURN LEFT INTO M7. JOIN KLIPRIVIER ROAD, TURN RIGHT INTO ANDRIES ROAD, TURN LEFT INTO DEVAAL STREET, JOIN MATHILDA STREET, PROCEED TO HENNIE ALBERTS STREET, CONTINUE TO MEYERSDAL TEMPORARY ALLOCATED TAXI RANK DROP OFF AND LOAD AND RETURN BACK SAME ROUTE.
- 7.1.1.3 PALMRIDGE TEMPORARY ALLOCATED TAXI RANK (Origin), ALBERTON DU PLESSIS TAXI RANK (Destination) -GPEMM(KAPTA)1334(1001P21001OQ00138840)FROM PALMRIDGE EXTENSION 1, 2, 3, 4, 5, 6, 7, AND 8 ANY OTHER NEW DEVELOPMENTS INTO THE FOLLOWING STREETS: UMQANDANE STREET, NAMHLANJE STREET, UMBULUZI STREET, CELTIS STREET, COMBRETUM STREET, PALMRIDGE ROAD, SONTONGA ROAD, TURN LEFT INTO M7 JOIN OLD VEREENIGING ROAD INTO OLD HEIDELBURG ROAD TURN RIGHT INTO RING ROAD WEST, PROCEED AND JOIN RING ROAD EAST, TURN RIGHT INTO DU PLESSIS STREET, TURN LEFT INTO DU PLESSIS TAXI RANK DROP OFF AND LOAD AND RETURN.

(THE OPERATION IS A JOINT VENTURE BETWEEN G.A.T.A. AND KAPTA).

7.1.1.3 PALMRIDGE TEMPORARY ALLOCATED TAXI RANK (Origin), NATALSPRUIT HOSPITAL TAXI RANK IN KATLEHONG (Destination) - GPEMM(KAPTA)1331(10009X1000AH00138837)FROM PALMRIDGE EXTENTION 6/7 (EMABHODINI) AT CORNER ESONTWENI STREETAND NAMHLANJE STREET, JOIN NAMHLANJE STREET, JOIN CELTIS STREET, TURN RIGHT INTO SONTONGA ROAD, TURN LEFT INTO M7 ROAD, TURN RIGHT INTO MPHIKE STREET DROP AND LOAD, VIA RAMOKONOPI WEST POLICE STATION THROUGH THE FOLLOWING SECTIONS: MONISE, MOKOENA, NDLANZI, HLONGWANE, TSOLO AND HLAHATSI DROP AND LOAD, TURN RIGHT INTO

KGOTSO STREET, TURN LEFT INTO NATALSPRUIT HOSPITAL TAXI RANK DROP OFFF AND LOAD AND RETURN BACK SAME ROUTE.

- 7.1.1.3 PALMRIDGE TEMPORARY ALLOCATED TAXI RANK (Origin), NATALSPRUIT HOSPITAL TAXI RANK IN KATLEHONG (Destination) - GPEMM(KAPTA)1331A1(1001P21001L500138838)FROM PALMRIDGE EXTENTION 6 AT CORNER UMQANDANE AND SONTONGA TAXI RANK TURN LEFT INTO UMQANDANE STREET, TURN LEFT INTO UDENGE STREET, TURN LEFT INTO UMBULUZI STREET, TURN RIGHT INTO SEFOKOBELEA STREET, TURN LEFT INTO CELTIS STREET, TURN RIGHT INTO COMPRETUM DRIVE, TURN RIGHT INTO CELTIS STREET, TURN LEFT INTO PALMRIDGE ROAD, JOIN MASAKHANE ROAD, TURN LEFT INTO VENUS STREET, TURN RIGHT INTO KGOTSO STREET DROP/LOAD, TURN LEFT INTO NATALSPRUIT HOSPITAL TAXI RANK DROP AND LOAD RETURN SAME ROUTE.
- 7.1.1.3 Zonkesizwe (Zonkesizwe) (Origin), Natalspruit Station (Natalspruit Station) (Destination) -GPEMM(KAPTA)1332A1(1000A21000AL00138833)FROM ZONKIZIZWE EXTENSION 1, 2 AND 3 TAXI RANKS INTO FIRST AVENUE, JOIN CHAT STREET, TURRN RIGHT INTO MERCURY STREET, TURN LEFT INTO VENUS STREET, TURN RIGHT INTO SONTONGA ROAD, TURN RIGHT INTO HOSPITAL STREET TO NATALSPRUIT TAXI RANK DROP AND/ OR PROCEED WITH KGOTSO STREET, TURN LEFT INTO TSHABALALA STREET THROUGH MANDELA SECTION TO A TEMPORALY ALLOCATED TAXI RANK AT NATALSPRUIT STATION WITH INTERMEDIATE PICK UPS AND DROP OFFS AND RETURN SAME ROUTE.
- 7.1.1.3 Palmridge (Celtis Street & Palmridge Road) (Origin), JOHANNESBURG METRO MALL TAXI RANK (Destination) -GPEMM(KAPTA)1338(10009X1001RX10138836)FROM PALMRIDGE EXTENTION 6/7 (EMABHODINI) AT CORNER ESONTWENI STREETAND NAMHLANJE STREET, JOIN NAMHLANJE STREET, JOIN CELTIS STREET, TURN RIGHT INTO SONTONGA ROAD, TURN RIGHT INTO M7(K146) TO JOIN N12 NORTH TO STEELDALE. JOIN OLD HEIDELBURG ROAD VIA MARKET INTO M2 WEST. OFF INTO RISSIK ROAD, TURN LEFT INTO JEPPE STREET, TURN RIGHT AT WEST STREET INTO METRO MALL TAXI RANK DROP OFF AND LOAD. (JOINT VENTURE BETWEEN K.A.P.T.A. AND FARADAY TAXI ASSOCIATION). Operated by gata
- 7.1.1.3 NATALSPRUIT HOSPITAL TAXI RANK IN KATLEHONG (Origin), NGUZA (Vosloorus) (Destination) -GPEMM(KAPTA)1328A1(1001L51351CF00138831)FROM NATALSPRUIT HOSPITAL TAXI RANK LOAD, TURN LEFT INTO HOSPITAL STREET, TURN RIGHT INTO SONTONGA STREET, TURN LEFT INTO VLAKPLAAS ROAD DROP OFF AND LOAD, PROCEED STRAIGHT AND JOIN BARRY MARAIS ROAD, TURN LEFT INTO MOKGAKO STREET, TURN LEFT INTO HATTINGH DRIVE, TURN LEFT INTO M.C. BOTHA DRIVE DROP OFF AND LOAD, TURN LEFT INTO SAM SEKOATI STREET DROP OFF AND LOAD, PROCEED STRAIGHT AND TURN LEFT INTO SITHOHIMELA STREET DEROP OFF AND LOAD, TURN RIGHT INTO NGUZA STREET TEMPORARY ALLOCATED TAXI RANK DROP OFF AND LOAD AND RETURN BACK SAME ROUTE TO KATHLEHONG HOSPITAL TAXI RANK.
- 7.1.1.3 Natalspruit hospital (Kgotso Street) (Origin), OAKMORE STATION TAXI RANK (Destination) -GPEMM(KAPTA)1327(1000AH1001K400138832)FROM NATALSPRUIT TAXI RANK INTO KGOTSO STREET JOIN BLACK REEF ROAD, TURN LEFT HEIDELBERG ROAD, TUN RIGHT INTO N3 NORTH FREEWAY, TURN RIGHT INTO N12 FREEWAY, AND TURN LEFT INTO R24 FREEWAY. TURN LEFT INTO BARBARA ROAD, TURN RIGHT INTO BARBAZON ROAD JOIN ANDRE GREYVENSTEIN ROAD, TURN LEFT INTO PREATORIA ROAD PROCEED THROUGH KEMPTON PARK ALONG PRETORIA ROAD M57, TURN LEFT INTO SAM MOLELE DRIVE SOUTH, TURN RIGHT INTO SAM MOLELE DRIVE EAST, TURN RIGHT INTO BRIAN MAZIBUKO DRIVE EAST AND TURN RIGHT INTO OAKMOOR STATION AND RETURN.
- 7.1.1.3 SONTONGA TEMPORARY TAXI RANK (KATLEHONG) CNR. M7 & SONTONGA STR. (Origin), ELS PARK TEMP. ALLOCATEDTAXI RANK (Destination) - GPEMM(KAPTA)1309A1(13502710022U00138108)FROM SONTONGA STREET TEMPORARY ALLOCATED TAXI RANK CORNER M7 AND SONTONGA STREET LOAD, TURN LEFT INTO HOSPITAL STREET, TURN LEFT INTO KGOTSO STREET, PROCEED STRAIGHT INTO MASAKHANE STREET WITH DROP OFFS AND PICK UPS , PROCEED STRAIGHT AND JOIN BLACK REEF ROADTURN LEFT AT NEDERVEEN ROAD DROP OFF AND PICK UP , PROCEED STRAIGHT INTO VAN DYK ROAD , DROP OFF AND PICK UP, TURN LEFT INTO HIEDELBURG ROAD, TURN RIGHT INTO KING FISHER ROAD, TURN RIGHT INTO SUNWARD PARK PICK N' PAY DROP OFF AND LOAD AND RETURN THE SAME ROUTETO NATAL SPRUIT HOSPITAL TAXI RANK.
- 7.1.1.4 NATALSPRUIT HOSPITAL TAXI RANK IN KATLEHONG (Origin), LEONDALE (Spruitview) (Destination) -GPEMM(KAPTA)1328A7(1001L51350ZG00138830)FROM NATALSPRUIT HOSPITAL TAXI RANK LOAD, TURN LEFT INTO HOSPITAL STREET,TURN RIGHT INTO SONTONGA ROAD DROP LOAD THROUGH THE FOLLOWING SECTIONS; MOTSAMAI, MOPEDI, PHAKE, PHOKO, PHADIMA, TURN LEFT INTO VLAKPLAAS ROAD, TURN LEFT INTO BRICKFIELD ROAD, TURN LEFT INTO TSAKA STREET, TURN RIGHT INTO O.A.D. MAGAGULA STREET, PROCEED STRAIGHT WITH MAGAGULA DROP OFF AND LOAD TO SPRUITVIEW GARDENS U-TURN AND TURN LEFT INTO O.P.J. SILUMA DRIVE PROCEED AND JOIN MOAGI STREET, PROCEED STRAIGHT INTO LEONDALE 250

SHOPPING COMPLEX DROP OFF AND LOAD, TURN RIGHT NTO BRICKFIELD ROAD, JOIN LEONDALE ROAD, DROP OFF AND LOAD, TURN RIGHT INTO NOLUTANDO STREET, DROP AND LOAD, PROCEED TO MARBLETON INTO A TEMPORARY ALLOCATED TAXI RANK DROP OFF AND LOAD AND RETURN BACK SAME ROUTE TO KATLEHONG HOSPITAL TAXI RANK.

- 7.1.1.4 ZONKIZIZWE TAXI RANK (Origin), GERMISTON STATION MAIN TAXI RANK (Destination) -GPEMM(KAPTA)1336(1001OT1001N300138101)FROM ZONKEZIZWE EXTENSION 1,2,3 TAXI RANKS THROUGH THE FOLLOWING STREETS:CHAT STREET, FIRST AVENUE STREET INTO M7(K146), TURN RIGHT INTO MERCURY STREET. PROCEED STRAIGHT TO BRICKFIELD ROAD, LEONDALE ROAD, INTO MEYER STREET AND TURN RIGHT INTO PARK ROAD, TURN RIGHT INTO RAILWAY STREET INTO GERMISTON STATION TAXI RANK DROP OFF AND LOAD AND RETURN BACK SAME ROUTE.
- 7.1.1.4 SPRUITVIEW SHOPPING CENTRE (Origin), Eastgate Mall Rank (Bradford Weg) (Destination) -GPEMM(KAPTA)1315A1(1001US1000HQ00138104)FROM SPRUITVIEW SHOPPING MALL TAXI RANK LOAD,TURN RIGHT INTO MOAGI STREET,TURN RIGHT INTO BRICKFIELD ROAD,PROCEED STRAIGHT INTO LEONDALE ROAD,TURN RIGHT INTO N3 NORTH,PROCEED STRAIGHT AND OFF RAMP INTO VAN BUREN STREET,PROCEED STRAIGHT INTO VAN DE LINDEN ROAD,TURN LEFT INTO SMITH ROAD DROP OFF AND LOAD,TURN RIGHT INTO ANGUS STREET OR TURN LEFT INTO BRADFORD STREET,PROCEED STRAIGHT INTO EAST GATE MALL SHOPPING TAXI RANK DROP OFF AND LOAD RETURN SAME ROUTE UNTIL N3,OFF RAMP INTO LEONDALE ROAD,PROCEED STRAIGHT INTO BRICKFIELD ,TURN RIGHT INTO O.J. SILUMA STREET,TURN RIGHT INTO O.A.D MAGAGULA CRESCENT,U-TURN AND PROCEED TO MAGAGULA,TURN LEFT INTO BRICKFIELD STREET,TURN RIGHT INTO MOAGI STREET INTO SPRUITVIEW SHOPPING MALL TAXI RANK DROP OFF AND LOAD.
- 7.1.1.4 Zonkesizwe (Zonkesizwe) (Origin), Natalspruit Station (Natalspruit Station) (Destination) -GPEMM(KAPTA)1332(1000A21000AL00138085)FROM ZONKIZIZWE EXTENSION 1, 2 AND 3 TAXI RANKS INTO FIRST AVENUE, JOIN CHAT STREET, TURRN RIGHT INTO MERCURY STREET, TURN LEFT INTO VENUS STREET, TURN RIGHT INTO SONTONGA ROAD, TURN RIGHT INTO HOSPITAL STREET TO NATALSPRUIT TAXI RANK DROP AND/ OR PROCEED WITH KGOTSO STREET, TURN LEFT INTO TSHABALALA STREET THROUGH MANDELA SECTION TO A TEMPORALY ALLOCATED TAXI RANK AT NATALSPRUIT STATION WITH INTERMEDIATE PICK UPS AND DROP OFFS AND RETURN SAME ROUTE.
- 7.1.1.4 Sunrise(Katlehong) (Sunrise(Katlehong)) (Origin), JOHANNESBURG METRO MALL TAXI RANK (Destination) -GPEMM(KAPTA)1313A1(1000B31001RW10138093)FROM ZONKIZIZWE EXT.2 TEMPORARY ALLOCATED TAXI RANK(SUNRISE) LOAD, PROCEED STRAIGHT AND JOIN KGOTSO STREET,TURN RIGHT INTO MERCURY STREET DROP OFF AND LOAD CORNER MERCURY AND VERNUS STREET,PROCEED STRAIGHT AND JOIN BRICKFIELD STREET,PROCEED STRAIGHT INTO LEONDALE ROAD,PROCEED STRAIGHT INTO M2 EAST,OFF RAMP INTO RISSIK STREET DROP OFF,TURN LEFT INTO JEPPE STREET,PROCEED STRAIGHT INTO SAUER STREET DROP OFF,TURN LEFT INTO PIM STREET,INTO BREE TAXI RANK DROP OFF AND LOAD.

RETURN ROUTE:FROM BREE TAXI RANK,PROCEED STRAIGHT INTO PIM STREET,TURN LEFT INTO WEST STREET,TURN LEFT INTO BREE STREET,PROCEED STRAIGHT AND TURN LEFT INTO END ,TURN RIGHT INTO ROCKEY STREET,TURN RIGHT INTO SIVE WRIGHT STREET,PROCEED STRAIGHT INTO M2 EAST AND RETURN BACK SAME ROUTE TO SONTONGA MALL TAXI RANK.

7.1.1.4 ZONKIZIZWE EXTENTION 2 (SUNRISE) TEMPORARY ALLOCATED TAXI RANK (Origin), GERMISTON STATION MAIN TAXI RANK (Destination) - GPEMM\*KAPTA)1303A1(1000B31001N300138079)FROM ZONKIZIZWE EXTENSION 2(SUNRISE) TEMPORARY ALLOCATED TAXI RANK LOAD,PROCEED STRAIGHT INTO KHOTSO STREET,TURN LEFT INTO MERCURY STREET AND VERNUS STREET DROP OFF AND LOAD,PROCEED STRAIGHT INTO BIERMAN STREET,PROCEED STRAIGHT AND JOIN BRICKFIELD ROAD,PROCEED STRAIGHT AND JOIN LEONDALE ROAD DROP OFF AND LOAD,PROCEED STRAIGHT AND JOIN OSBORN ROAD DROP OFF AND LOAD,TURN RIGHT INTO OLIVIER ROAD,PROCEED STRAIGHT INTO VOORTREKKER STREET,TURN LEFT INTO ELSBURG ROAD DROP OFF AND LOAD,PROCEED STRAIGHT INTO MEYER STREET DROP OFF AND LOAD,TURN RIGHT INTO JACK STREET DROP OFF AND LOAD,PROCEED STRAIGHT AND JOIN PARK,TURN RIGHT INTO RAILWAY STREET TURN LEFT INTO GERMISTON STATION TAXI RANK DROP OFF AND LOAD.

RETURN ROUTE: FROM THE TAXI RANK TURN RIGHT INTO PLANTATION ROAD, TURN LEFT INTO RAILWAY STREET, TURN RIGHT INTO LINTON JONES, TURN LEFT INTO VICTORIA STREET, TURN LEFT INTO ELSBURG AND RETURN BACK THE SAME ROUTE TO KATLEHONG HOSPITAL TAXI RANK.

7.1.1.4 ZONKIZIZWE EXTENTION 2 (SUNRISE) TEMPORARY ALLOCATED TAXI RANK (Origin), GERMISTON STATION MAIN TAXI RANK (Destination) - GPEMM(KAPTA)1307(1000B31001N300138081)FROM ZONKIZIZWE EXTENSION 2 (SUNRISE) KATLEHONG SOUTH LOAD,TURN RIGHT INTO MERCURY STREET DROP OFF AND LOAD CORNER OF VERNUS STREET AND MERCURY STREET,PROCEED STRAIGHT INTO BRICKFIELD STREET,TURN LEFT 251 INTO N3,OFF RAMP INTO M2 EAST,TURN LEFT INTO REFINERY STREET,TURN LEFT INTO SHALAND STREET DROP OFF AND LOAD,RETURN BACK TO REFINERY STREET,TURN LEFT INTO JACK STREET,PROCEED STRAIGHT INTO PARK STREET,TURN RIGHT INTO RAILWAY STREET,TURN RIGHT INTO PLANTATION STREET INTO GERMISTON STATION TAXI RANK DROP OFF AND LOAD.

RETURN ROUTE: FROM THE TAXI RANK TURN RIGHT INTO PLANTATION ROAD, TURN RIGHT INTO RAND ROAD, TURN LEFT INTO PARK ROAD, PROCEED STRAIGHT INTO JACK STREET, PROCEED STRAIGHT INTO M2 WEST, PROCED STRAIGHT INTO N3 SOUTH AND RETURN BACK SAME ROUTE TO ZONKIZIZWE EXTENSION 2 (SUNRISE)KATLEHONG SOUTH.

- 7.1.1.4 NATALSPRUIT HOSPITAL TAXI RANK IN KATLEHONG (Origin), ZONE 7 / SILUMA TEMP. ALLOCATED TAXI RANK (Destination) - GPEMM(KAPTA)1328A6(1001OF134ZRN00137889)FROM NATALSPRUIT HOSPITAL TAXI RANK LOAD, TURN LEFT INTO HOSPITAL STREET, TURN RIGHT INTO SONTONGA ROAD DROP LOAD THROUGH THE FOLLOWING SECTIONS; MOTSAMAI, MOPEDI, PHAKE, PHOKO, PHADIMA, MOSELIKI, MOFOKENG, MOKOENA, MONISE, RAMOKOPI EAST, RAMOKONOPI WEST, DIKOLE, MOLELEKI, AP KHUMALO, SILUMA, KATLEHONG GARDENS, DROP AND LOAD INTO A TEMPORARY ALLOCATED TAXI RANK AND RETURN SAME ROUTE.
- 7.1.1.4 ZONKIZIZWE EXTENTION 2 (SUNRISE) TEMPORARY ALLOCATED TAXI RANK (Origin), GERMISTON STATION MAIN TAXI RANK (Destination) - GPEMM(KAPTA)1304A1(1000B31001N300138073)FROM ZONKIZIZWE EXTENSION 2(SUNRISE) TEMPORARY ALLOCATED TAXI RANK LOAD,PROCEED STRAIGHT INTO KHOTSO STREET,TURN RIGHT INTO MERCURY STREET AND VERNUS STREET DROP OFF AND LOAD,PROCEED STRAIGHT INTO BIERMAN STREET,PROCEED STRAIGHT AND JOIN BRICKFIELD STREET DROP OFF AND LOAD,PROCEED STRAIGHT AND JOIN LEONDALE ROAD DROP OFF AND LOAD,TURN LEFT INTO HEIDELBURG ROAD,TURN LEFT INTO NEDERVEEN ROAD,TURN RIGHT IN TO BLACK REEF ROAD DROP OFF LOAD,TURN RIGHT INTO DEKEMA ROAD DROP OFF AND LOAD,TURN LEFT INTO SHEFFIELD STREET DROP OFF AND LOAD,TURN LEFT INTO GUTHRIE STREET,TURN RIGHT INTO DRUG STREET DROP OFF AND LOAD,TURN LEFT INTO STREET,TURN RIGHT INTO ELSBURG ROAD,PROCEED STRAIGHT INTO SIMON BEKKER STREET DROP OFF AND LOAD,TURN LEFT INTO COLINWADE STREET DROP OFF AND LOAD ALONG THE ROUTE,TURN LEFT INTO LINTON JONES ROAD DROP OFF AND LOAD,TURN LEFT INTO RAILWAY STREET INTO GERMISTON STATION TAXI RANK DROP OFF AND LOAD.

RETURN ROUTE: FROM THE TAXI RANK, TURN LEFT INTO RAILWAY STREET, TURN RIGHT INTO LINTON JONES, TURN RIGHT INTO COLLINWADE STREET, AND RETURN BACK SAME ROUTE TO MOLELEKI EXTENSION 2 TEMPORARY ALLOCATED TAXI RANK.

7.1.1.4 NATALSPRUIT HOSPITAL TAXI RANK IN KATLEHONG (Origin), GERMISTON STATION MAIN TAXI RANK (Destination) - GPEMM(KAPTA)1301(1001OF1001N300137880)FROM NATALSPRUIT HOSPITAL TAXI RANK LOAD, TURN LEFT INTO HOSPITAL STREET,TURN LEFT INTO KGOTSO STREET DROP OFF AND LOAD,PROCEED STRAIGHT INTO MASAKHANE STREET DROP OFF AND LOAD,PROCEED STRAIGHT INTO BLACK REEF ROAD, PROCEED STRAIGHT INTO WITS RIFLES DRIVE DROP OFF AND LOAD,PROCEED STRAGHT INTO RUSSEL ROAD DROP OFF AND LOAD,PROCEED STRAIGHT INTO LOAD,PROCEED STRAIGHT INTO RUSSEL STRAIGHT INTO JOUBERT STREET DROP OFF AND LOAD,TURN LEFT INTO MEYER STREET DROP OFF AND LOAD,TURN RIGHT INTO JACK STREET DROP OFF AND LOAD,TURN RIGHT INTO RAILWAY STREET DROP OFF AND LOAD,TURN LEFT INTO PLANTATION ROAD DROP OFF INTO GERMISTON STATION TAXI RANK DROP OFF AND LOAD.

RETURN ROUTE: FROM THE TAXI RANK TURN RIGHT INTO PLANTATION ROAD, TURN RIGHT INTO RAND ROAD, TURN LEFT INTO PARK ROAD, TURN LEFT INTO VICTORIA STREET, TURN RIGHT INTO GEORGE STREET, TURN LEFT INTO JOUBERT STREET AND RETURN BACK SAME ROUTE TO NATALSPRUIT HOSPITAL TAXI RANK.

ALTERNATIVE RETURN ROUTE: FROM THE TAXI RANK TURN RIGHT INTO PLANTATION ROAD, TURN LEFT INTO RAILWAY STREET, TURN RIGHT INTO OOSTHUIZEN STREET OR LINTON JONES STREET, PROCEED STRAIGHT AND JOIN POWER STREET, TURN LEFT INTO JOUBERT STREET AND RETURN BACK SAME ROUTE TO NATALSPRUIT HOSPITAL TAXI RANK.

- 7.1.1.5 KATLEHONG KAPTA TAXI RANK (Origin), MASAKHANE (Katlehong & Tokoza) (Destination) -GPEMM(KAPTA)1328(1001OF1352C100137887)FROM NATALSPRUIT HOSPITAL TAXI RANK LOAD, TURN LEFT INTO HOSPITAL STREET, TURN RIGHT INTO MASAKHANE ROAD DROP AND LOAD THROUGH THE FOLLOWING SECTIONS; THWALA, NGEMA, GOBA, NCALA, MAVIMBELA, ZUMA, RADEBE, SALI AND MNGADI AND PROCEED TO KWESINE TEMPORALY ALLOCATED RANK AND RETURN SAME ROUTE
- 7.1.1.5 KATLEHONG KAPTA TAXI RANK (Origin), EAST RAND STATION TAXI RANK (Destination) -GPEMM(KAPTA)1319(1001OF100101037858)FROM NATALSPRUIT HOSPITAL TAXI RANK LOAD, JOIN KGOTSO STREET, JOIN MASAKHANE STREET, PROCEED WITH BLACK REEF ROAD, TURN RIGHT INTO DEKEMA ROAD, JOIN SAREL HATTING DROP AND LOAD, TURN LEFT INTO HIEDELBERG ROAD, TURN LEFT INTO BOKSBURG ROAD, TURN RIGHT INRO BUTCH JANTJIES STREET DROP AND LOAD, TURN LEFT INTO ELSBURG STREET,

TURN LEFT INTO LEON FERREIRA STREET AND TURN LEFT INTO EAST RAND TAXI RANK AND RETURN THE SAME ROUTE.

- 7.1.1.5 NATALSPRUIT HOSPITAL TAXI RANK IN KATLEHONG (Origin), PALMRIDGE TEMPORARY ALLOCATED TAXI RANK (Destination) - GPEMM(KAPTA)1328A4(1001OF10009X00137862)FROM NATALSPRUIT HOSPITAL TAXI RANK LOAD, TURN LEFT INTO HOSPITAL STREET, TURN RIGHT INTO KGOTSO STREET DROP AND LOAD THROUGH THE FOLLOWING SECTIONS THWALA, NCALA, MAVIMBELA, RADEBE, MNGADI AND BUYAFUTHI HOSTEL, TURN LEFT INTO VENUS STREET, TURN RIGHT INTO MASAKHANE ROAD, JOIN PALMRIDGE ROAD, TURN RIGHT INTO CELTIS STREET AND TURN RIGHT INTO PALMRIDGE TAXI RANK DROP AND LOAD AND RETURN THE SAME ROUTE.
- 7.1.1.5 NATALSPRUIT HOSPITAL TAXI RANK IN KATLEHONG (Origin), ZONE 4 KATLEHONG GARDENS (Destination) -GPEMM(KAPTA)1328A5(1001OF134ZYQ00137848)FROM NATALSPRUIT HOSPITAL TAXI RANK LOAD TURN LEFT INTO HOSPITAL STREET, TURN RIGHT INTO MPHIKE STREET THROUGH THE FOLLOWING SECTIONS; HLAHATSI, PHAKE, TSOLO, AROUND KATLEHONG HIGH SCHOOL CIRCLE, DROP AND LOAD, HLONGWANE, MOSELIKI,NDLANZI, MOKOENA. MONISI, RAMOKONOPI WEST, POLICE STATION DROP LOAD, DIKOLE, SILUMAVIEW AND KATLEHONG GARDENS INTO A TEMPORALY ALLOCATED RANK AND RETURN THE SAME ROUTE.
- 7.1.1.5 NATALSPRUIT HOSPITAL TAXI RANK IN KATLEHONG (Origin), ELANDSFONTEIN STATION TAXI RANK (Destination) - GPEMM(KAPTA)1316(10010F1000IP00137856)FROM NATALSPRUIT HOSPITAL TAXI RANK LOAD, IO KGOTSO STREET, BLACK REEF ROAD, PROCEED THROUGH DINWIDDLE INTO WITS RIFLES DRIVE INTO RUSSEL ROAD INTO LAKE ROAD, PROCEED INTO JOUBERT STREET, TURN LEFT AT PRESIDENT STREET, TURN LEFT INTO JOHAN RISSIK ROAD DROP AND LOAD, JOIN MAY DEE STREET, JOIN SHAMROCK TURN RIGHT INTO PRETORIA ROAD JOIN KRAFT STREET AND TURN LEFRT INTO ELANDSFONTEIN TAXI RANK DROP AND LOAD RETURN THE SAME ROUTE.
- 7.1.1.5 KATLEHONG KAPTA TAXI RANK (Origin), MAJOLA TAXI RANK(KWA THEMA) (Destination) -GPEMM(KAPTA)1312A1(1001OF1000OL00137837)FROM NATALSPRUIT HOSPITAL TAXI RANK LOAD, TURN INTO KGOTSO STREET PROCEED STRAIGHT INTO MASAKHANE STREET, PROCEED STRAIGHT INTO BLACK REEF ROAD,TURN LEFT INTO NEDERVEEN ROAD,TURN LEFT INTO HEIDELBERG ROAD,TURN LEFT INTO VAN DYK ROAD DROP OFF AND LOAD,PROCEED STRAIGHT INTO NORTH BOUNDARY ROAD DROP OFF AND LOAD,PROCEED STRAIGHT INTO BRAKPAN ROAD DROP OFF AND LOAD,PROCEED STRAIGHT AND JOIN SPRINGS ROAD,TURN RIGHT INTO KWA THEMA ROAD,PROCEED STRAIGHT INTO MAJOLA TAXI RANK DROP OFF AND LOAD AND RETURN BACK SAME ROUTE TO NATALSPRUIT HOSPITAL TAXI RANK.
- 7.1.1.5 NATALSPRUIT HOSPITAL TAXI RANK IN KATLEHONG (Origin), MAIN REEF (Primrose) (Destination) -GPEMM(KAPTA)1311(10010F136FX700137842)FROM NATALSPRUIT HOSPITAL TAXI RANK LOAD, TURN LEFT INTO KGOTSO STREET, PROCEED STRAIGHT INTO MASAKHANE STREET PROCEED STRAIGHT INTO BLACK REEF ROAD,PROCEED STRAIGHT INTO WITS RIFLES DRIVE,PROCEED STRAIGHT INTO RUSSEL ROAD,TURN LEFT INTO RAND AIRPORT ROAD DROP OFF AND LOAD,TURN RIGHT INTO POWER STREET DROP OFF AND LOAD,TURN LEFT INTO LAKE ROAD DROP OFF AND LOAD,PROCEED STRAIGHT INTO REFINERY ROAD,TURN LEFT INTO BARLOW STREET,DROP OFF AND LOAD,PROCEED STRAIGHT INTO NASMITH AVENUE DROP OFF AND LOAD,PROCEED STRAIGHT INTO JUPITER STREET, TURN RIGHT INTO LOWER GERMISTON ROAD DROP OFF AND LOAD,TURN LEFT INTO MAIN REEF ROAD DROP OFF AND LOAD,TURN RIGHT INTO CLEVELAND ROAD DRO OFF ADN LOAD,TURN RIGHT INTO JULES STREET,PROCEED STRAIGHT INTO GELDENHUIS ROAD,PROCEED STRAIGHT INTO CYDONIA ROAD DROP OFF AND LOAD,RETURN BACK SAME ROUTE UNTIL MAIN REEF ROAD TEMPORARY ALLOCATED TAXI RANK DROP OFF AND LOAD AND RETURN BACK SAME ROUTE TO NATALSPSRUIT HOSPITAL TAXI RANK.
- 7.1.1.5 GERMISTON STATION MAIN TAXI RANK (Origin), THITENG TAXI RANK (Destination) -GPEMM(KAPTA)1323(1001N31001SD00137312)FROM GERMISTON STATION TAXI RANK INTO PLANTATION STREET, TURN RIGHT INTO RAND ROAD, TURN LEFT INTO PARK ROAD JOIN JACK STREET, TURN RIGHT INTO MEYER STREET PROCEED STRAIGHT JOIN JOHAN RISSIK ROAD, TURN LEFT INTO SHAMROCK ROAD, TURN LEFT INTO CHURCHILL STREET JOIN MAIN STREET, TURN RIGHT INTO MAIN STREET JOIN GERMISTON/ EDENVALE STREET, TURN RIGHT INTO HERMAN STREET, TURN LEFT INTO SHALTON STREET, TURN RIGHT INTO SANDVALE JOIN BRABAZON ROAD, TURN LEFT TO ISANDO ROAD INTO ZUURFONTEIN ROAD PROCEED STRAIHGT TO TEMBISA SANGWENI TAXI AND RETURN.
- 7.1.1.5 KATLEHONG HOSPITAL TAXI RANK (Origin), Nqutu Taxi Rank (Destination) -GPEMM(KAPTA)1325A.(1002462001A010266758)FROM KATLEHONG HOSPITAL TAXI RANK LOAD, INTO KGOTSO STREET JOIN BLACK REEF ROAD, TURN LEFT INTO HEIDELBERG ROAD PICK UP POINTS AT MORENA BRIDGE RETURN WITH SAME ROAD (HEIDELBERG ROAD) ONTO N3 SOUTH FREEWAY ROAD, TURN LEFT INTO R23 BALFOUR ROAD, GREYLINGSTAD, STANDERTON, VOLKSRUST, TURN RIGHT INTO N11, TURN LEFT R34 TO NEWCASTLE TOWN DROP OFF AT NEWCASTLE TAXI RANK, U TURN AND CONTINUE VIA R34 AND JOIN

UTRECHT ROAD PROCEED TO BLOOD RIVER, THROUGH NTABEBOMVU DROP AT KWA-GRACE PROCEED TO NQUTU TAXI RANK DROP OFF AND LOAD RETURN SAME ROUTE.

- 7.1.1.5 Katlehong & Tokoza (Germiston) (Origin), ALBERTON DU PLESSIS TAXI RANK (Destination) -GPEMM(KAPTA)1306(1205B01001OQ00137288)FROM CORNER VERNUS AND MERCURY STREET TEMPORARY ALLOCATED TAXI RANK(KATLEHONG SOUTH) LOAD,TURN LEFT INTO MERCURY STREET,PROCEED STRAIGHT INTO BRICKFIELD STREET DROP OFF AND LOAD,PROCEED STRAIGHT INTO LEONDALE ROAD,TURN LEFT INTO N3 NORTH,OFF RAMP INTO GRAY AVENUE,TURN LEFT INTO KRITZINGER ROAD,TURN LEFT INTO PIETER UYS STREET,TURN RIGHT INTO DU PLESSIS STREET,INTO ALBERTON DU PLESSIS TAXI RANK DROP OFF AND LOAD AND RETURN BACK SAME ROUTE TO CORNER VERNUS AND MERCURY STREET TEMPORARY ALLOCATED TAXI RANK(KATLEHONG SOUTH)
- 7.1.1.6 Katlehong & Tokoza (Germiston) (Origin), KATLEHONG KAPTA TAXI RANK (Destination) -GPEMM(KAPTA)1333(1205B01001OF00137453)FROM MAGAGULA HEIGHTS TAXI RANK INTO S. RINGANE STREET, TURN LEFT INTO M7(K146), TURN RIGHT INTO PALMRIDGE AVENUE THROUGH KWANELE TOWNSHIP, TURN LEFT INTO VENUS STREET, TURN RIGHT INTO KGOTSO STREET DROP/LOAD, TURN LEFT INTO NATALSPRUIT TAXI RANK DROP OFF AND LOAD AND RETURN BACK SAME ROUTE.
- 7.1.1.6 JOUBERT (Germiston) (Origin), Eastrand Station (Commissioner Street) (Destination) -GPEMM(Kapta)1308(134ZOK1000BU00137305)FROM GERMISTON JOUBERT STREET TEMPORARY ALLOCATED TAXI RANK LOAD, TURN RIGHT INTO PARK ROAD, TURN LEFT INTO VICTORIA STREET AND PROCEED TO ELSBURG ROAD, TURN LEFT INTO VOORTREKKER ROAD, TURN LEFT INTO BRUG STREET PROCEED TO BOKSBURG ROAD, ENTER RAMAPHOSA STREET DROP OFF, TURN LEFT INTO ST. ANTHONY'S STREET, TURN LEFT INTO LEON FERREIRA TO EAST RAND STATION DROP OFF AND LOAD AND RETURN BACK SAME ROUTE TO GERMISTON JOUBERT STREET TEMPORARY ALLOCATED TAXI RANK.
- 7.1.1.6 Sunriseview (Germiston) (Origin), JOHANNESBURG METRO MALL TAXI RANK (Destination) -GPEMM(KAPTA)1313A2(1205CM1001RX10137471)FROM MOLELEKI EXTENSION 2 TEMPORARY ALLOCATED TAXI RANK(KATLEHONG SOUTH)LOAD, TURN LEFT INTO KGOTSO STREET,TURN LEFT INTO MERCURY STREET,DROP OFF AND LOAD AT CORNER VERNUS STREET, PROCEED STRAIGHT AND JOIN BRICKFIELD STREET,PROCEED STRAIGHT INTO LEONDALE ROAD,PROCEED STRAIGHT INTO M2 EAST,OFF RAMP INTO RISSIK STREET DROP OFF,TURN LEFT INTO JEPPE STREET,PROCEED STRAIGHT INTO SAUER STREET DROP OFF,TURN LEFT INTO PIM STREET,INTO BREE TAXI RANK DROP OFF AND LOAD.

RETURN ROUTE:FROM BREE TAXI RANK,PROCEED STRAIGHT INTO PIM STREET,TURN LEFT INTO WEST STREET,TURN LEFT INTO BREE STREET,PROCEED STRAIGHT AND TURN LEFT INTO END ,TURN RIGHT INTO ROCKEY STREET,TURN RIGHT INTO SIVE WRIGHT STREET,PROCEED STRAIGHT INTO M2 EAST AND RETURN BACK SAME ROUTE TO SONTONGA MALL TAXI RANK. (Once operated)

1) AOGPGP0125469	2) TSHIFHIWA MUKONDELELI 6812155492087	<ol> <li>129 XAXA SECTION, TEMBISA, KEMPTON PARK, 1632 KEMPTON PARK TAXI ASSOCIATION</li> </ol>	
<ul><li>4) not available</li><li>6)</li></ul>	New OL	5) 1 x 15 (Seating) Gazette Number: EKU - New App 31 (10 Sep 2018)	

7.1.) Proposed List of Routes

- 7.1.1.) Minibus taxi-type service
- 7.1.1.1. KEMPTON PARK MAIN TAXI RANK (Origin), Schoemansdal (Nkomazi Rural) (Destination) -GPEMMKPTA1426-INP(1001N78207AA10186168)FROM KEMPTON PARK MAIN TAXI RANK, PRETORIA ROAD TO SCHOEMANSDAL JUNCTION SHOPPING PLAZA TAXI RANK IN MPUMALANGA PROVINCE.

FROM KEMPTON PARK MAIN TAXI RANK PRETORIA ROAD, TURN RIGHT CENTRAL AVE AND JOIN R21 FREE WAY OFF RAMP INTO ATLAS ROAD, PROCEED STRAIGHT AND TURN LEFT INTO N12 WITBANK FREE WAY, PROCEED STRAIGHT INTO N4 MIDDLEBURG TOLL ROUTE PROCEED STRAIGHT AND PASS MACHADO TOLL GATE INTO N4 ROUTE AND PASS NELSPRUIT CBD, CROSS OVER R40 INTO SAMORA MICHEL DRIVE, PROCEED INTO N4 PASS KANYAMAZANE AND MATSULA OFF RAMP INTO KHOMAZI TOLL PLAZA GATE STRAIGHT WITH N4 PASS MALELANA AIR STREET AND DROP OFF PROCEED AND TURN LEFT INTO JEPPES REEF R570, PROCEED STRAIGHT TO SCHOEMANSDAL JUNCTION SHOPPING PLAZA TAXI RANK, DROP OFF AND LOAD AS PER ARRANGEMENT AND RETURN WITH THE SAME ROUTE TO KEMPTON PARK TAXI RANK.

7.1.1.2. KEMPTON PARK MAIN TAXI RANK (Origin), Thohoyandou (Thohayandou) (Destination) -GPEMMKPTA1426-IV(1001N75209HL10186308)VENDA TAXI RANK (MVUSULUDZO) DESCRIPTION: FROM KEMPTON PARK TAXI RANK JOIN PRETORIA ROAD TURN LEFT JOIN R21,

TURN RIGHT INTO N1 PROCEED STRAIGHT INTO KRANSKOP TOLL GATE PROCEED STRAIGHT INTO GROBLER STREET TURN LEFT INTO MARKS STREET PROCEED STRAIGHT AND JOIN LANDROS MARE TURN RIGHT INTO N1 PASS BOTLOKWA TAXI RANK DROP OFF AND PROCEED STRAIGHT ON N1 TO MAKHADO TAXI RANK DOP OFF TURN RIGHT AND JOIN R524 TO THOHOYANDOU TURN LEFT INTO MAIN ROAD TURN RIGHT INTO THE DEPARTMENT OF LABOUR TURN LEFT INTO MVUSULUDZO TAXI RANK DROP OFF AND LOAD RETURN BACK THE SAME ROUTE TO OAKMOOR WEST TAXI

7.1.1.3. KEMPTON PARK MAIN TAXI RANK (Origin), Schoemansdal (Nkomazi Rural) (Destination) -GPEMMKPTA1426INP(1001N78207AA10186167)FROM KEMPTON PARK MAIN TAXI RANK, PRETORIA ROAD TO SCHOEMANSDAL JUNCTION SHOPPING PLAZA TAXI RANK IN MPUMALANGA PROVINCE.

FROM KEMPTON PARK MAIN TAXI RANK PRETORIA ROAD, TURN RIGHT CENTRAL AVE AND JOIN R21 FREE WAY OFF RAMP INTO ATLAS ROAD, PROCEED STRAIGHT AND TURN LEFT INTO N12 WITBANK FREE WAY, PROCEED STRAIGHT INTO N4 MIDDLEBURG TOLL ROUTE PROCEED STRAIGHT AND PASS MACHADO TOLL GATE INTO N4 ROUTE AND PASS NELSPRUIT CBD, CROSS OVER R40 INTO SAMORA MICHEL DRIVE, PROCEED INTO N4 PASS KANYAMAZANE AND MATSULA OFF RAMP INTO KHOMAZI TOLL PLAZA GATE STRAIGHT WITH N4 PASS MALELANA AIR STREET AND DROP OFF PROCEED AND TURN LEFT INTO JEPPES REEF R570, PROCEED STRAIGHT TO SCHOEMANSDAL JUNCTION SHOPPING PLAZA TAXI RANK, DROP OFF AND LOAD AS PER ARRANGEMENT AND RETURN WITH THE SAME ROUTE TO KEMPTON PARK TAXI RANK.

- 7.1.1.4. KEMPTON PARK HOLDING AREA TEMPORARY ALLOCATED TAXI RANK (Origin), PIETERSBURG RSA TAXI RANK (Destination) - GPEMMKPTA1424INP(1001TJ50022Y10184576)FROM KEMPTON PARK HOLDING AREA TURN RIGHT TO CENTRAL AVENUE STRAIGHT TO JOIN R21, PROCEED STRAIGHT TO MOKOPANE, PROCEED STRAIGHT TO NABOOM SPRUIT AND PROCEED STRAIGHT TO POTGIETERSRUS PROCEED STRAIGHT TO PIETERSBURG PICK N PAY TAXI RANK AND RETURN THE THE SAME ROUTE.
- 7.1.1.5. KEMPTON PARK HOLDING AREA TEMPORARY ALLOCATED TAXI RANK (Origin), Bushbuckridge (Bushbuckridge Rural) (Destination) GPEMMKPTA1422INP(1001TJ820AMP10184574)FROM KEMPTON PARK HOLDING AREA TURN RIGHT TO CENTRAL AVENUE STRAIGHT TO JOIN R21 PROCEED STRAIGHT TURN RIGHT TO M87 PROCEED STRAIGHT AND TURN RIGHT TO R50 BAPSFONTEIN TURN LEFT R25 PROCEED STRAIGHT TO WITBANK AND PROCEED STRAIGHT TO BRONKHORSPRUIT TURN RIGHT TO JOIN N4 HIGH WAY PROCEED STRAIGHT TO WITBANK AND PROCEED STRAIGHT TO BELFAST PROCEED STRAIGHT TO NELSPRUIT AND TURN LEFT TO R40 STRAIGHT TO HAZEYVIEW AND STRAIGHT TO BUSHBUCKRIDGE PROCEED STRAIGHT TO ACORNHOEK TAXI RANK AND RETURN THE SAME ROUTE.
- 7.1.1.6. KEMPTON PARK HOLDING AREA TEMPORARY ALLOCATED TAXI RANK (Origin), Acornhoek (Bushbuckridge Rural) (Destination) - GPEMMKPTA1423INP(1001TJ8209C110184575)FROM KEMPTON PARK HOLDING AREA TURN RIGHT TO CENTRAL AVENUE STRAIGHT TO JOIN R21 TURN RIGHT ATLAS ROAD AND TURN LEFT TO JOIN N12 HIGHWAY STRAIGHT TO WITBANK AND STRAIGHT TO BELFAST AND TURN LEFT TO R33 AND TURN RIGHT TO R540 DULLSTROOM AND TURN LEFT TO MASHISHI VOORTREKKER STREET TURN RIGHT TO DECLERO STREET AND PROCEED STRAIGHT TO LYDENBURG AND PROCEED STRAIGHT TO R36 OHRIGSTAD TURN RIGHT TO R53 STRAIGHT TO ACORNHOEK TAXI RANK AND RETURN THE SAME ROUTE.
- 7.1.1.7. KEMPTON PARK HOLDING AREA TEMPORARY ALLOCATED TAXI RANK (Origin), Witbank (Witbank) (Destination) -GPEMMKPTA1410INP(1001TJ8203FF10178431)FROM KEMPTON PARK HOLDING AREA TURN RIGHT TO CENTRAL AVENUE TRAIGHT TO JOIN R21 AND PROCEED STRAIGHT TURN RIGHT TO JOIN M87 PROCEED STRAIGHT TO TURN RIGHT TO R50 TURN LEFT TO BAPSFONTEIN R25 PROCEED TO BRONKHORSPRUIT TURN RIGHT TO JOIN N4 HIGHWAY, PROCEED AND JOIN MAIN STREET, PROCEED STRAIGHT TO WITBANK TAXI RANK AND RETURN TO THE SAME ROUTE. B.FROM KEMPTON PARK HOLDING AREA TURN RIGHT TO CENTRAL AVENUE STRAIGHT TO JOIN R21 TURN RIGHT TO JOIN ATLAS ROAD TURN LEFT TO JOIN N12 TURN HIGH WAY PROCEED STRAIGHT TO WITBANK RIGHT TO JOIN ATLAS ROAD TURN LEFT TO JOIN N12 TURN HIGH WAY PROCEED STRAIGHT TO WITBANK RANK AND RETURN TO THE SAME.
- 7.1.1.8. KEMPTON PARK MAIN TAXI RANK (Origin), Moletlane Village (Lepelle-Nkumpi Rural) (Destination) -GPEMMKPTA1412A(1001N7520AKX10184123)FROM KEMPTON PARK HOLDING AREA TURN RIGHT TO CENTRAL AVENUE

STRAIGHT TO JOIN R21PROCEED STRAIGHT TURN OFF TO JOIN N1 HIGHWAY PROCEED STRAIGHT TURN RIGHT TO SETLERS ROAD TURN LEFT TO CRECY R516 TURN LEFT TO RPEDTAN R516 PROCEED STRAIGHT TO MOLETLANE VILLAGE DISCO RANK AND PROCEED

- 7.1.1.9. KEMPTON PARK HOLDING AREA TEMPORARY ALLOCATED TAXI RANK (Origin), Kwamhlanga NU (Kwamahlanga) (Destination) - GPEMMNKPTA1420INP(1001TJ8201D510184572)FROM KEMPTON PARK HOLDING AREA TURN RIGHT TO CENTRAL AVENUE STRAIGHT TO JOIN R21 PROCEED STRAIGHT TURN RIGHT TO JOIN N1 HIGHWAY PROCEED STRAIGHT TURN RIGHT TO ZAMBESI DRIVE AND TURN LEFT TO JOIN MOLOTO ROAD AND PROCEED STRAIGHT TO KWA-MHLANGA TAXI RANK AND RETURN THE SAME ROUTE.
- 7.1.1.1 KEMPTON PARK HOLDING AREA TEMPORARY ALLOCATED TAXI RANK (Origin), Lebowakgomo (Lepelle-Nkumpi Rural) (Destination) - GPEMMKPTA1421INP(1001TJ52097V10184573)FROM KEMPTON PARK HOLDING AREA TURN RIGHT TO CENTRAL AVENUE STRAIGHT TO JOIN R21 PROCEED STRAIGHT TURN RIGHT TO M87 PROCEED STRAIGHT AND TURN RIGHT TO R50 BAPSFONTEIN TURN LEFT R25 PROCEED STRAIGHT TURN LEFT TO R568 ENKANDUSTRIA PROCEED STRAIGHT TO KWA-MHLANGA TURN RIGHT TO JOIN MOLOTO ROAD PROCEED STRAIGHT TO MARBLE HULL TURN LEFT YO R518 PROCEED STRAIGHT TO MOLETLANE VILLAGE DISCO RANK, PROCEED STRAIGHT TURN RIGHT TO LEBOWAKGOMO AND STRAIGHT TO PODINGWANE 1&2 AND RETURN TO THE SAME ROUTE.
- 7.1.1.1 KEMPTON PARK HOLDING AREA TEMPORARY ALLOCATED TAXI RANK (Origin), Witbank (Witbank) (Destination) -GPEMMKPTA1410A1INP(1001TJ8203FF10184570) FROM KEMPTON PARK HOLDING AREA TURN RIGHT TO CENTRAL AVENUE STRAIGHT TO JOIN R21 TURN RIGHT TO JOIN ATLAS ROAD TURN LEFT TO JOIN N12, PROCEED AND OFFRAMP INTO R555, TURN RIGHT INTO MAIN STREET AND PROCEED STRAIGHT TO WITBANK TAXI RANK AND RETURN TO THE SAME.
- 7.1.1.1 KEMPTON PARK HOLDING AREA TEMPORARY ALLOCATED TAXI RANK (Origin), Kwamhlanga (Kwamahlanga) (Destination) GPEMMKPTA1419INP(1001TJ8201D610184571)

FROM KEMPTON PARK HOLDING AREA TURN RIGHT TO CENTRAL AVENUE STRAIGHT TO JOIN R21 PROCEED STRAIGHT TURN RIGHT TO M87 PROCEED STRAIGHT TURN RIGHT R50 BAPSFONTEIN TURN LEFT TO R568 TURN RIGHT TO JOIN ATLAS ROAD TURN LEFT TO JOIN N25 PROCEED STRAIGHT TURN LEFT TO R568 EKANDUSTRIA PROCEED STRAIGHT TO KWA-MHLANGA TURN RIGHT TO JOIN MOLOTO ROAD PROCEED STRAIGHT TO SIYABUSWA TAXI RANK RETURN THE SAME ROUTE.

- 7.1.1.1 KEMPTON PARK HOLDING AREA TEMPORARY ALLOCATED TAXI RANK (Origin), POMONA CORNER HIGH STREET AND THOMAS STREET TEMPORARY ALLOCATED TAXI RANK (Destination) -GPEMMKPTA1410(1001TJ1001TR00054650)FROM KEMPTON PARK HOLDING TEMPORARY ALLOCATED TAXI RANK LOAD TURN RIGHT INTO PRETORIA ROAD TURN LEFT INTO PARK STREET TURN RUGHT LANGENHOVEN STREET TURN LEFT INTO ALBATROS PROCEED STRAIGHT TO POMONA ROAD DROP OFF AND LOAD PROCEED STRAIGHT TO 3RD AVENUE PROCEED STRAIGHT TO ELM ROAD TURN RIGHT INTO GLEN GORIE STREET PROCEED TO BENONI TURN RIGHT INTO QUEENSBERY STREET DROP OFF AND LOAD, PROCEED AND TURN LEFT AT THOMAS DROP OFF AND LOAD TURN RIGHT OR LEFT INTO HIGH ROAD DROP OFF AND LOAD PROCEED ON LEFT ON HIGH ROAD TURN RIGHT INTO GREAT NORTH TURN LEFT INTO POMONA ROAD TO JOIN ALBATROS TURN RIGHT CIPRESS STREET AND TURN LEFT TO JOIN PARK STREET OR TURN RIGHT INTO GLADIATOR AND TURN LEFT TO JOIN PARK TURN RIGHT AT PRETORUIS STREET AND LEFT INTO KEMPTON PARK HOLDING AREA.
- 7.1.1.1 KEMPTON PARK HOLDING AREA TEMPORARY ALLOCATED TAXI RANK (Origin), DAVEYTON SQUARE TAXI RANK (Destination) - GPEMMKPTA1416(1001TJ1001TP00054651)FROM KEMPTON PARK HOLDING AREA TEMPORARY ALLOCATED TAXI RANK LOAD TURN RIGHT INTO PRETORIA ROAD TURN LEFT INTO PARKS ROAD (3 OPTIONS) GLADIATOR, CYPRESS AND LANGENHOVEN TURN RIGHT INTO ALBATROS PROCEED STRAIGHT INTO POMONA ROAD PROCEED TO 3RD AVENUE PROCEED STRAIGHT INTO ELM ROAD PROCEED STRAIGHT INTO BIRCH ROAD TURN LEFT INTO ZESFONTEIN ROAD TURN RIGHT INTO GELDENHUIS ROAD TURN RIGHT INTO KERK STREET TURN LEFT INTO LURIE STREET PROCEED STRAIGHT TO JOIN TURTON PROCEED STRAIGHT TO ESSELEN TURN RIGHT INTO EMBUSWENI TO JOIN DAVEYTON SQUARE TAXI RANK DROP OFF AND LOAD, AND RETURN BACK SAME ROUTE TO ISANDO/CROWN CORK TAXI RANK AT FOUNDARY ROAD.
- 7.1.1.1 KEMPTON PARK HOLDING AREA TEMPORARY ALLOCATED TAXI RANK (Origin), ALEXANDRA (WYNBERG) CORNER 4TH STREET AND NORTH STREET (Destination) - GPEMMKPTA1414(1001TJ1001TT10054652)FROM KEMPTON PARK HOLDING AREA TEMPORARY ALLOCATED TAXI RANK LOAD TURN RIGHT INTO PRETORIA TURN RIGHT INTO PLEIN ST6REET TURN RIGHT INTO ZUURFONTEIN ROAD LEFT INTO PARKLAND ROAD LEFT INTO MODDERFONTEIN PROCEED STRAIGHTDROP OFF AND LOAD RIGHT INTO WORDS WORTH PROCEED TO MAIN ROAD PROCEED STRAIGHT INTO CUNNING ROAD DROP OFF AND LOAD PROCEDE STRAIGHT TURN LEFT INTO WYNBERG/ LONDON ROAD PROCEED STRAIGHT TO ARKWRIGHT TURN RIGHT INTO 3RD STREET TURN L EFT DROP OFF AND LOAD AND TURN RIGHT INTO 4TH STREET PROCEED TO ALEXANDRA

(WYNBERG) CORNER 4TH STREET AND NORTH STREET.

ALTERNATIVE ROUTE:

FROM CUNNING ROAD PROCEED STRAIGHT TO 13TH AVENUE DROP OFFR AND LOAD TURN LEFT INTO ROOSEVELDT DROP OFF ALONG THE ROUTE, TURN RIGHT INTO 1ST AVENUE TURN LEFT INTO 2ND STREET TURN LEFT AND TURN RIGHT INTO 4TH STREET AT THE TAXI RANK DROP OFF AND LOAD RETURN SAME ROUTE.

- 7.1.1.1 KEMPTON PARK HOLDING AREA TEMPORARY ALLOCATED TAXI RANK (Origin), BOKSBURG DUNSWART TAXI RANK (Destination) - GPEMMKPTA1412(1001TJ1001TN00054654)FROM KEMPTON PARK HOLDING AREA TEMPORARY ALLOCATED TAXI RANK LOAD TURN LEFT INTO PRETORIA ROAD TURN RIGHT INTO CENTRAL AVENUE TO JOIN VOORTREKKER ROAD, JOIN R21 PROCEED STRAIGHT TO JOIN RIETFONTEIN DROP OFF AND LOAD AT EAST RAND MALL PROCEED STRAIGHT AND DROP OFF ALONG THE ROAD TURN LEFT INTO CARSON STREET TO JOIN MAIN REEF ROAD INTO THE DUNSWART TAXI RANK, RETURN ON R21 TURN LEFT INTO GRIFFITHS STREET DROP OFF TURN RIGHT INTO PRETORIA ROAD DROP OFF PROCEED TO YORK STREET PROCEED STRAIGHT TO PRETORIA ROAD TURN LEFT INTO A HOLDING AREA.
- 7.1.1.1 KEMPTON PARK HOLDING AREA TEMPORARY ALLOCATED TAXI RANK (Origin), BRAKPAN TAXI RANK (Destination) GPEMMKPTA1413(1001TJ10010700054653)FROM KEMPTON PARK HOLDING AREA TEMPORARY ALLOCATED TAXI RANK LOAD TURN LEFT INTO PRETORIA ROAD ,TURN RIGHT INTO CENTRAL AVENUE JOIN VOORTREKKER STREET JOIN R21 PROCEED STRAIGHT TO JOIN N2 TURN LEFT INTO N12 PROCEED STRAIGHT TURN RIGHT INTO SNAKE ROAD,TURN LEFT INTO M46 ROAD PROCEED STRAIGHT DROP OFF AND LOAD ALONG THE ROUTE TURN LEFT INTO BRAKPAN ROAD PROCEED STRAIGHT TO STATION ROAD DROP OFF AND LOAD AT BRAKPAN TAXI RANK AND RETURN BACK SAME ROUTE.
- 7.1.1.1 KEMPTON PARK HOLDING AREA TEMPORARY ALLOCATED TAXI RANK (Origin), BOKSBURG DUNSWART TAXI RANK (Destination) - GPEMMKPTA1412A1(1001TJ1001TN00054655)FROM KEMPTON PARK HOLDING AREA TEMPORARY ALLOCATED TAXI RANK LOAD TURN RIGHT INTO PRETORIA ROAD TURN LEFT INTO PARK STREET, TURN RIGHT INTO GLADIATOR STREET/ CYPRESS/ LANGENHOVEN STREET TURN RIGHT INTO ALBATROS STREET DROP OFF AND LOAD ALONG THE ROUTE PROCEED STRAIGHT AND TURN AND RIGHT INTO GREAT NORTH TURN RIGHT INTO ATLAS ROAD DROP OFF AND LOAD PROCEED STRAIGHT AND TURN LEFT AND RIGHT INTO MAIN REEF ROAD INTO DUNSWART DROP OFF AND LOAD.
- 7.1.1.1 TEMBISA HOSPITAL TAXI RANK(MAIN LINE) (Origin), CROYDON TAXI RANK (Destination) -GPEMMKPTA1418A1(1001SE1001TQ00054674)FROM TEMBISA HOSPITAL LOAD TURN RIGHT INTO SAMORA MARCHEL TURN RIGHT INTO REVEREND NAMANI (3 OPTIONS) MAINLINE, STRAGHT LINE & RABASOTHO LINE TURN LEFT,OR TURN RIGHT OR PROCEED STRAIGHT INTO ANDREW MAPHETHO DRIVE PROCEED AND JOIN ZUURFONTEIN ROAD TO JOIN ISANDO ROAD TURN RIGHT INTO SERENA STREET DROP OFF AND LOAD ALONG THE ROUTE,TURN RIGHT INTO JACOB LOOTS PROCEED STRAIGHT INTO MAJOR MILLER, MAKE A U-TURN RETURN SAME ROUTE TILL TURN RIGHT INTO ISANDO ROAD TURN RIGHT INTO BRABAZON TO JOIN CROYDON TAXI RANK DROP OFF AND LOAD AND RETURN BACK SAME ROUTE TO TEMBISA HOSPITAL TAXI RANK.
- 7.1.1.2 TEMBISA HOSPITAL TAXI RANK(MAIN LINE) (Origin), SPARTAN INDUSTRIAL AREA CORNER FITTER AND GREEN ROAD (Destination) - GPEMMKPTA1408(1001SE1001TL00054672)FROM TEMBISA HOSPITAL LOAD TURN RIGHT INTO SAMORA MARCHEL TURN RIGHT INTO REVEREND NAMANI (3 OPTIONS) MAINLINE, STRAGHT LINE & RABASOTHO LINE TURN LEFT AND RIGHT INTO ANDREW MAPHETHO DRIVE PROCEED AND JOIN ZUURFONTEIN ROAD TURN RIGHT INTO PLEIN STREET DROP OF AND LOAD TURN LEFT INTO LOVATO STREET TURN RIGHT INTO FOREMAN DROP OFF AND LOAD TURN LEFT INTO VUURSLAG STREET DROP OFF AND LOAD BACK INTO FOREMAN PROCEED UNTIL JOIN PLEIN ROAD DROP OFF AND LOAD TURN RIGHT INTO CHESTNUT STREET DROP OFF AND LOAD OR PROCEED TO NEWTON STREET DROP OFF AND LOAD OR TURN INTO KELVIN ROAD DROP OFF AND LOADS TO JOIN CORNER FITTER ROAD AND CHESTNUT DROP OFF AND LOAD.
- 7.1.1.2 KEMPTON PARK MAIN TAXI RANK (Origin), TEMBISA HOSPITAL TAXI RANK(MAIN LINE) (Destination) -GPEMMKPTA1402(1001N71001SE00054670)FROM KEMPTON PARK MAIN TAXI RANK LOAD, TURN LEFT INTO PRETORIA ROAD PROCEED AND TURN LEFT INTO C.R SWART, PROCEED STRAIGHT AND JOIN ZUURFONTEIN ROAD ALONG THE ROUTE DROP OFF AND LOAD, PROCEED STRAIGHT AND JOIN ANDREW MAPHETHU DRIVE DROP OFF AND LOAD, PROCEED ON ANDREW MAPHETHU ALONG THE ROUTE PASS THE FOLLOWING PLACES: MTHAMBEKA, SANGWENI, THITENG, LEKANENG, MPHO, ISIVANA, ISIZIBA, ENDULWENI ALONG THE ROUTE DROP OFF AND LOAD, PROCEED AND TURN RIGHT INTO HLAHLANDLELA STREET DROP OFF, PROCEED AND TURN RIGHT INTO SAM MOLELE STREET DROP OFF, PROCEED AND TURN RIGHT INTO BRIAN MAZIBUKO DRIVE DROP OFF, PROCEED STRAIGHT UNTIL T-JUNCTION TURN RIGHT INTO REV RTJ NAMANE DRIVE DROP OFF AND LOAD, PROCEED TURN LEFT INTO RUTH FIRST STREET DROP OFF AND LOAD, PROCEED TURN RIGHT INTO ZEPH MOTHOPENG STREET DROP OFF AND LOAD, PROCEED AND JOIN GRIFFITHS MXENGE STREET DROP OFF AND LOAD, PROCEED AND TURN RIGHT INTO FLINT MAZIBUKO STREET DROP OFF AND LOAD, PROCEED INTO TEMBISA HOSPITAL TAXI RANK AT CORNER FLINT MAZIBUKO STREET AND SAMORA MACHEL STREET DROP OFF AND LOAD. IN RETURN: FROM TEMBISA HOSPITAL TAXI RANK AT CORNER FLINT MAZIBUKO AND SAMORA MACHEL

STREET, TURN RIGHT INTO REV RTJ NAMANE AND RETURN BACK THE SAME ROUTE TO KEMPTON PARK MAIN TAXI RANK.

- 7.1.1.2 KEMPTON PARK MAIN TAXI RANK (Origin), RABIE RIDGE TAXI RANK (Destination) -GPEMMKPTA1401(1001N71001TI00054669)FROM KEMPTON PARK MAIN TAXI RANK LOAD, TURN LEFT INTO PRETORIA ROAD PROCEED AND TURN LEFT INTO C.R SWART, PROCEED STRAIGHT AND JOIN ZUURFONTEIN ROAD ALONG THE ROUTE DROP OFF AND LOAD, PROCEED STRAIGHT AND TURN LEFT INTO MODDERFONTEIN ROAD DROP OFF, PROCEED AND TURN RIGHT INTO RIETDUIKER ROAD DROP OFF, TURN LEFT KRAAI STREET DROP OFF, TURN LEFT INTO RABIE RIDGE TAXI RANK, DROP OFF AND LOAD RETURN BACK THE SAME ROUTE TO KEMPTON PARK MAIN TAXI RANK.
- 7.1.1.2 KEMPTON PARK MAIN TAXI RANK (Origin), MIDRAND MAIN TAXI RANK (Destination) -GPEMMKPTA1411(1001N71001KO10054671)FROM KEMPTON PARK MAIN TAXI RANK LOAWD TURN RIGHT INTO KRAAYENBRINK TURN LEFT INTO PRETORIA OLD TURN LEFT INTO C.R.SWART PROCEED STRAIGHT IN TO ZUURFONTEIN TURN LEFT INTO ALLANDALE ROAD TURN RIGHT INTO R101 TURN LEFT INTO SUTTIE ROAD PROCEED STRAGHT TO JOIN JAMES STREET TURN RIGHT INTO OLD PRETORIA ROAD DROP OFF AND LOAQD PROCEED STRAIGHT AND TURN RIGHT INTO SOUTH STREET AND TURN LEFT INTO MARKET STREET TO MIDRAND TAXI RANK RETURN BACK SAME ROUTE.
- 7.1.1.2 KEMPTON PARK MAIN TAXI RANK (Origin), TEMBISA HOSPITAL TAXI RANK(MAIN LINE) (Destination) -GPEMMKPTA1402A1(1001N71001SE00054660)FROM KEMPTON PARK MAIN TAXI RANK LOAD, INTO KRAAYENBRINK STREET, TURN LEFT INTO PRETORIA ROAD, PROCEED ALONG THE ROUTE DROP OFF AND LOAD, PROCEED STRAIGHT AND TURN LEFT INTO TEMBISA NEW ROAD ALONG THE ROUTE DROP OFF AND LOAD, PROCEED AND JOIN RUTH FIRST DROP OFF AND LOAD, TURN RIGHT INTO ZEPH MOTHOPENG ALONG THE ROUTE DROP OFF AND LOAD, PROCEED AND JOIN GRIFFITHS MXENGE STREET DROP OFF AND LOAD, PROCEED AND JOIN GRIFFITHS MXENGE STREET DROP OFF AND LOAD, PROCEED AND TURN RIGHT INTO FLINT MAZIBUKO STREET DROP OFF AND LOAD, PROCEED INTO TEMBISA HOSPITAL TAXI RANK AT CORNER FLINT MAZIBUKO STREET DROP OFF AND LOAD.

RETURN ROUTE : FROM TEMBISA HOSPITAL TAXI RANK AT CORNER FLINT MAZIBUKO AND SAMORA MACHEL STREET, JOIN SAMORA MACHEL, TURN RIGHT INTO REV RTJ NAMANE STREET ALONG THE ROUTE DROP OFF AND LOAD, RETURN BACK THE SAME ROUTE TO KEMPTON PARK MAIN TAXI RANK.

- 7.1.1.2 KEMPTON PARK HOLDING AREA TEMPORARY ALLOCATED TAXI RANK (Origin), IMPALA TEMPORARY ALLOCATED TAXI RANK (Destination) - GPEMMKPTA1405(1001TJ1001TK00054657)FROM KEMPTON PARK HOLDING AREA TEMPORARY ALLOCATED TAXI RANK LOAD, TURN LEFT INTO PRETORIA ROAD, PROCEED AND TURN RIGHT CENTRAL AVENUE, PROCEED AND JOIN VOORTREKKER ROAD, PROCEED AND TURN LEFT TO JOIN R21, PROCEED STRAIGHT AND TURN LEFT AND TURN RIGHT INTO ATLAS ROAD DROP OFF AND LOAD, TURN RIGHT AND PROCEED STRAIGHT AND TURN RIGHT INTO BONAERO DRIVE, TURN RIGHT AND MAKE A U- TURN , DROP OFF AND LOAD AT SAFAIR FACTORY TURN RIGHT AT JMB HERTZOG PROCEED STRAIGHT AND JOIN TEMPEL HOF SOUTH AND TURN RIGHT INTO ALTLAS TURN RIGHT INTO DENEL AVIATION ,TURN RIGHT INTO ATLAS ROAD ,TURN LEFT INTO FINCH ROAD DROP OFF AND LOAD ,TURN RIGHT INTO REIER ROAD DROP OFF AND LOAD, PROCEED TO JOIN MERCURY STREET, TURN RIGHT INTO ATLAS DROP OFF AND LOAD AT IMPALA TEMPORARY ALLOCATED TAXI RANK RETURN BACK TO JOIN ATLAS ROAD,TURN RIGHT AND TURN LEFT INTO GREAT NORTH PROCEED STRAIGHT AND TURN LEFT TO JOIN POMONA ROAD PROCEED AND JOIN ALBATROS TURN RIGHT CIPRESS STREET AND TURN LEFT TO JOIN PARK STREET OR TURN RIGHT INTO GLADIATOR AND TURN LEFT TO JOIN PARK TURN RIGHT AT PRETORUIS STREET AND LEFT INTO KEMPTON PARK HOLDING AREA TEMPORARY ALLOCATED.
- 7.1.1.2 KEMPTON PARK HOLDING AREA TEMPORARY ALLOCATED TAXI RANK (Origin), JOHANNESBURG CORNER DE VILLIERS STREET AND CLAIM STREET TEMPORARY ALLOCATED TAXI RANK (Destination) GPEMMKPTA1404(1001TJ1001TS10054659)FROM KEMPTON PARK HOLDING AREA TEMPORARY ALLOCATED TAXI RANK LOAD, TURN LEFT INTO PRETORIA ROAD, PROCEED AND TURN RIGHT CENTRAL ROAD, PROCEED AND JOIN VOORTREKKER ROAD, PROCEED AND TURN RIGHT INTO R21, PROCEED STRAIGHT AND JOIN R24, PROCEED AND JOIN N12, PROCEED AND JOIN BROADWAY ROAD DROP OFF, PROCEED AND JOIN KITCHENER AVENUE DROP OFF, PROCEED AND JOIN BEZEDUINHOUT ROAD DROP OFF, PROCEED AND JOIN KITCHENER AVENUE DROP OFF, PROCEED AND JOIN BEZEDUINHOUT ROAD DROP OFF, PROCEED AND JOIN COMMISSIONER STREET DROP OFF, AND TURN RIGHT INTO TROYE STREET DROP OFF, PROCEED AND JOIN TWIST STREET DROP OFF, TURN RIGHT INTO NOORD STREET DROP OFF, TURN RIGHT INTO JOHANNESBURG CORNER DE VILLIERS STREET AND CLAIM STREET TEMPORARY ALLOCATED TAXI RANK DROP OFF AND LOAD.
  IN RETURN: FROM JOHANNESBURG CORNER DE VILLIERS STREET AND CLAIM STREET TEMPORARY ALLOCATED TAXI RANK, PROCEED AND INTO CLAIM STREET AND TURN LEFT INTO MARKET STREET, RETURN BACK THE SAME ROUTE TO KEMPTON PARK HOLDING AREA TEMPORARY ALLOCATED TAXI RANK.
- 7.1.1.2 ISANDO CROWN CORK TAXI RANK (Origin), KEMPTON PARK HOLDING AREA TEMPORARY ALLOCATED TAXI RANK (Destination) - GPEMMKPTA1417(1001TM1001TJ00054658)FROM KEMPTON PARK HOLDING AREA TEMPORARY ALLOCATED TAXI RANK LOAD, TURN LEFT INTO PRETORIA ROAD, PROCEED AND TURN RIGHT 258

This gazette is also available free online at www.gpwonline.co.za

CENTRAL AVENUE, PROCEED AND JOIN VOORTREKKER ROAD, PROCEED AND TURN RIGHT INTO R21, PROCEED STRAIGHT AND JOIN R24, PROCEED AND JOIN N12, PROCEED AND JOIN BROADWAY ROAD DROP OFF, PROCEED AND JOIN KITCHENER AVENUE DROP OFF, PROCEED AND JOIN BEZEDUINHOUT ROAD DROP OFF, PROCEED AND JOIN COMMISSIONER STREET DROP OFF, AND TURN RIGHT INTO TROYE STREET DROP OFF, PROCEED AND JOIN TWIST STREET DROP OFF, TURN RIGHT INTO NOORD STREET DROP OFF, TURN RIGHT INTO JOHANNESBURG CORNER DE VILLIERS STREET AND CLAIM STREET TEMPORARY ALLOCATED TAXI RANK DROP OFF AND LOAD.

RETURN: FROM JOHANNESBURG CORNER DE VILLIERS STREET AND CLAIM STREET TEMPORARY ALLOCATED TAXI RANK, PROCEED AND INTO CLAIM STREET AND TURN LEFT INTO MARKET STREET,

RETURN BACK THE SAME ROUTE UNTIL R24, TURN LEFT INTO BARBARA ROAD, TURN BARBARA ZONE ROAD DROP OFF AND LOAD, PROCEED AND JOIN ANDRE GREYVENSTEIN STREET DROP OFF AND LOAD, TURN LEFT INTO YORK STREET DROP OFF AND LOAD PROCEED AND JOIN PRETORIA ROAD DROP OFF AND LOAD, TURN LEFT INTO KEMPTON PARK HOLDING AREA TEMPORARY ALLOCATED TAXI RANK.

7.1.1.2 KEMPTON PARK HOLDING AREA TEMPORARY ALLOCATED TAXI RANK (Origin), JOHANNESBURG CORNER DE VILLIERS STREET AND CLAIM STREET TEMPORARY ALLOCATED TAXI RANK (Destination) - GPEMMKPTA1404A1(1001TJ1001TS10054656)FROM KEMPTON PARK HOLDING AREA TEMPORARY ALLOCATED TAXI RANK LOAD, TURN LEFT INTO PRETORIA ROAD, PROCEED AND TURN RIGHT CENTRAL AVENUE, PROCEED AND JOIN VOORTREKKER ROAD, PROCEED AND TURN RIGHT INTO R21, PROCEED STRAIGHT AND JOIN R24, PROCEED AND JOIN N12, PROCEED AND JOIN BROADWAY ROAD DROP OFF, PROCEED AND JOIN KITCHENER AVENUE DROP OFF, PROCEED AND JOIN BEZEDUINHOUT ROAD DROP OFF, PROCEED AND JOIN COMMISSIONER STREET DROP OFF, AND TURN RIGHT INTO TROYE STREET DROP OFF, PROCEED AND JOIN TWIST STREET DROP OFF, TURN RIGHT INTO NOORD STREET DROP OFF, TURN RIGHT INTO JOHANNESBURG CORNER DE VILLIERS STREET AND CLAIM STREET TEMPORARY ALLOCATED TAXI RANK DROP OFF AND LOAD.

RETURN: FROM JOHANNESBURG CORNER DE VILLIERS STREET AND CLAIM STREET TEMPORARY ALLOCATED TAXI RANK, PROCEED AND INTO CLAIM STREET AND TURN LEFT INTO MARKET STREET, RETURN BACK THE SAME ROUTE UNTIL R24, TURN LEFT INTO BARBARA ROAD, TURN BARBARA ZONE ROAD DROP OFF AND LOAD, PROCEED AND JOIN ANDRE GREYVENSTEIN STREET DROP OFF AND LOAD, TURN LEFT INTO YORK STREET DROP OFF AND LOAD PROCEED AND JOIN PRETORIA ROAD DROP OFF AND LOAD, TURN LEFT INTO KEMPTON PARK HOLDING AREA TEMPORARY ALLOCATED TAXI RANK.

- 7.1.1.2 KEMPTON PARK MAIN TAXI RANK (Origin), PHOMOLONG TAXI RANK (Destination) -GPEMMKPTA1406(1001N71001MS00054678)KEMPTON PARK MAIN TAXI RANK LOAD TURN LEFT INTO PRETORIA ROAD PROCEED STRAIGHT AND TURN RIGHT INTO C.R. SWART DRIVE, TO JOIN ZUURFONTEIN ROAD ALONG THE ROUTE DROP OFF AND LOAD PROCEED STRAIGHT TO ANDREW MAPHETO ALONG THE ROUTE DROP OFF AND LOAD ,TURN LEFT INTO S.M. SONGO ROAD DROP OFF AND LOAD ALONG THE ROUTE , TURN LEFT INTO MADUNA DRIVE , TURN RIGHT INTO EDWARD AVENUE TURN LEFT TO PHOMOLONG TAXI RANK RETURN BACK TURN RIGHT INOT EDWARD ROAD TURN RIGHT INTO MADUNA, TURN LEFT INTO S.M.SONGO ,TURN RIGHT INTO ANDREW MAPHETHO TO KEMPTON PARK MAIN TAXI RANK.
- 7.1.1.3 KEMPTON PARK HOLDING AREA TEMPORARY ALLOCATED TAXI RANK (Origin), GERMISTON MAIN TAXI RANK (Destination) GPEMMKPTA1407(1001TJ1001MM00054677)kempKEMPTON PARK HOLDING AREA TEMPORARY ALLOCATED TAXI RANK LOAD TURN RIGHT INTO PRETOTRIA ROAD PROCEED STRAIGHT TO JOIN YORK STREET PROCEED STRAIGHT TO JET PARK ROAD DROP OFF AND LOAD ALONG THE ROUTE TURN RIGHT INTO NORTH REEF, TURN LEFT INTO KRAFT STREET PROCEED STRAIGHT TO ACACIA STREET PROCEED STRAIGHT TO HOMESTEAD STREET TURN RIGHT INTO MAIN REEF ROAD DROP OFF AND LOAD ALONG THE ROUTE TURN LEFT INTO STANLEY STREET DROP OFF AND LOAD ALONG THE ROUTE TURN LEFT INTO STANLEY STREET DROP OFF AND LOAD ALONG THE ROUTE TURN RIGHT INTO KESWICK ROAD PROCEED STRAIGHT TO JOIN VICTORIA ROAD TURN LEFT INTO JACK STREET PROCEED STRAIGHT TO PARK, TURN RIGHT INTO RAILWAY STREET TURN LEFT INTO PLANTATION ROAD TURN RIGHT INTO THE GERMISTON MAIN TAXI RANK.
- 7.1.1.3 TEMBISA HOSPITAL TAXI RANK(MAIN LINE) (Origin), CROYDON TAXI RANK (Destination) -GPEMMKPTA1418(1001SE1001TQ00054676)FROM TEMBISA HOSPITAL LOAD TURN RIGHT INTO SAMORA MARCHEL TURN RIGHT INTO REVEREND NAMANI (3 OPTIONS) MAINLINE, STRAIGHT LINE & RABASOTHO LINE TURN LEFT, OR RIGHT OR STRAIGHT INTO ANDREW MAPHETHO DRIVE PROCEED AND JOIN ZUURFONTEIN ROAD TO JOIN ISANDO ROAD TURN RIGHT INTO BRABAZON INTO CROYDON TAXI RANK DDROP OFF AND LOAD AND RETURN SAME ROUTE TO TEMBISA HOSPITAL TAXI RANK.
- 7.1.1.3 TEMBISA HOSPITAL TAXI RANK(MAIN LINE) (Origin), ELANDSFONTEIN TEMPORARY ALLOCATED TAXI RANK (Destination) - GPEMMKPTA1415(1001SE1001TO00054673)FROM TEMBISA HOSPITAL LOAD TURN RIGHT INTO SAMORA MARCHEL TURN RIGHT INTO REVEREND NAMANI (3 OPTIONS) MAINLINE, STRAGHT LINE & RABASOTHO LINE TURN LEFT, OR RIGHT OR STRAIGHT INTO ANDREW MAPHETHO DRIVE PROCEED AND JOIN ZUURFONTEIN ROAD TO JOIN ISANDO ROAD PROCEED STRAIGHT DROP OFF AND LOAD TURN LEFT INTO DIESEL STREET TURN RIGHT INTO HATTINGH STREET PROCEED STRAIGHT INTO PROCEED STRAIGHT INTO CORNER KRAFT AND AMBER STREET ALONG THE ROUTE DROP OFF AND LOAD AND RETURN SAME ROUTE.

7.1.1.3 TEMBISA HOSPITAL TAXI RANK(MAIN LINE) (Origin), ISANDO CROWN CORK TAXI RANK (Destination) -GPEMMKPTA1409(1001SE1001TM00054675)FROM TEMBISA HOSPITAL LOAD TURN RIGHT INTO SAMORA MARCHEL TURN RIGHT INTO REVEREND NAMANI (3 OPTIONS) MAINLINE, STRAIGHT LINE & RABASOTHO LINE TURN LEFT, OR RIGHT OR STRAIGHT INTO ANDREW MAPHETHO DRIVE PROCEED AND JOIN ZUURFONTEIN ROAD TO JOIN ISANDO ROAD TURN LEFT INTO BREWERY STREET TURN RIGHT INTO MONTEER STREET DROP OFF AND LOAD TURN RIGHT INTO FONDARY ROAD DROP OFF AND LOAD TO CROWNCORK ISANDO TAXI RANK AND RETURN BACK SAME ROUTE.

1) AOGPGP0125476 2) MLANDENI SIMON NDWANDWE		3) 26788 NORRICO STREET, KWA THEMA EXT3,
5	6606295410086	SPRINGS, 1575 SPRINGS TAXI ASSOCIATION
<ol><li>not available</li></ol>	New OL	5) 1 x 15 (Seating)
6)		Gazette Number: EKU - New App 31 (10 Sep 2018)

7.1.) Proposed List of Routes

7.1.1.) Minibus taxi-type service

- 7.1.1.1. SPRINGS MAIN TAXI RANK (Origin), IMPUMELELO ROAD TEMPORARY ALLOCATED TAXI RANK(DEVON) (Destination) - GPEMM(STA)2221(1001OG1001VA00056020)FROM SPRINGS MAIN TAXI RANK LOAD, TURN LEFT INTO FIRST STREET, TURN RIGHT INTO FIRST AVENUE, PROCEED AND JOIN 3RD STREET, TUTRN LEFT ITNO ERMELO ROAD R29, PROCEED STRAIGHT AND PASS ENDICOTT DROP OFF AND LOAD, PROCEED STRAIGHT AND PASS DEVON DROP OFF AND LOAD AND RETURN BACK SAME ROUTE TO SPRINGS MAIN TAXI RANK.
- 7.1.1.2. SPRINGS MAIN TAXI RANK (Origin), NKOSI MAJOLA STREET (KWA THEMA) (Destination) -GPEMM(STA)2222(1001OG1001VB00056021)FROM SPRINGS MAIN TAXI RANK LOAD, TURN RIGHT AT FIRST STREET, TURN RIGHT AT MAIN REEF ROAD DROP OFF AND LOAD, PROCEED STRAIGHT AND TURN LEFT INTO PLANTATION ROAD DROP OFF AND LOAD, TURN RIGHT INTO WEST ROAD DROP OFF AND LOAD, TURN LEFT INTO THEMA ROAD DROP OFF AND LOAD, TURN LEFT INTO JOB MASEKO DROP OFF AND LOAD, TURN RIGHT INTO NKOSI STREET DROP OFF AND LOAD, TURN LEFT INTO THEMA ROAD DROP OFF AND LOAD, TURN RIGHT INTO MAJOLA STREET DROP OFF AND LOAD, TURN LEFT INTO THEMA ROAD DROP OFF AND LOAD, TURN LEFT INTO MAJOLA STREET DROP OFF AND LOAD, TURN LEFT INTO KGASOANE STREET, DROP OFF AND LOAD, TURN RIGHT AT HLABANE DROP OFF AND LOAD, TURN LEFT INTO SHABANGU STREET DROP OFF AND LOAD, TURN RIGHT AT HLABANE DROP OFF AND LOAD, TURN RIGHT INTO JOB MASEKO DROP OFF AND LOAD, TURN LEFT INTO NKOSI STREET DROP OFF AND LOAD, TURN RIGHT INTO JOB MASEKO DROP OFF AND LOAD, TURN LEFT INTO THEMA ROAD DROP OFF AND LOAD, TURN RIGHT INTO JOB MASEKO DROP OFF AND LOAD, TURN LEFT INTO VLAKFONTEIN ROAD, DROP OFF AND LOAD, TURN RIGHT INTO SPRINGS WEST ROAD DROP OFF AND LOAD, TURN LEFT INTO INDUSTRY ROAD DROP OFF AND LOAD, TURN RIGHT INTO SOUTH MAIN REEF ROAD DROP OFF AND LOAD, TURN LEFT INTO FIRST STREET DROP OFF AND LOAD, TURN LEFT INTO SPRINGS MAIN TAXI RANK DROP OFF AND LOAD.
- 7.1.1.3. MAJOLA TAXI RANK(KWA THEMA) (Origin), NATALSPRUIT HOSPITAL TAXI RANK IN KATLEHONG (Destination) -GPEMM(STA)2218(10000L1001L500056018)FROM MAJOLA TAXI RANK LOAD,TURN LEFT INTO MAJOLA STREET,TURN LEFT INTO THEMA ROAD,TURN LEFT INTO WEST ROAD,PROCEED STRAIGHT AND JOIN ALBERTON ROAD,TURN LEFT INTO TSWELOPELE,TURN RIGHT INTO KGOTSO PROCEED STRAIGHT AND TURN LEFT INTO NATALSPRUIT HOSPITAL TAXI RANK DROP OFF AND LOAD AND RETURN BACK SAME ROUTE TO SPRINGS MAIN TAXI RANK.
- 7.1.1.4. SPRINGS MAIN TAXI RANK (Origin), DAVEYTON MAIN TAXI RANK (Destination) -GPEMM(STA)2219(1001OG1001K000056019)FROM SPRINGS MAIN TAXI RANK LOAD, TURN LEFT INTO FIRST STREET, TURN RIGHT TO FIRST AVENUE, TURN LEFT INTO FOURTH AVENUE, TURN RIGHT INTO PAUL KRUGER ROAD, TURN RIGHT INTO HEILD STREET, TURN LEFT INTO EISELEN STREET, DROP OFF, PROCEED STRAIGHT INTO DAVEYTON TAXI RANK DROP OFF AND LOAD AND RETURN BACK SAME ROUTE TO SPRINGS MAIN TAXI RANK.
- 7.1.1.5. SPRINGS MAIN TAXI RANK (Origin), LAS VEGAS TAXI RANK (ETWATWA) (Destination) -GPEMM(STA)2215(1001OG1001K800056016)FROM SPRINGS MAIN TAXI RANK LOAD, TURN LEFT INTO FIRST STREET, TURN RIGHT TO FIRST AVENUE, TURN LEFT INTO SECOND STREET, TURN RIGHT WELGEDAGT ROAD (R555,) TURN RIGHT INTO N12 WITBANK ROAD, PROCEED STRAIGHT AND JOIN HOLLFONTEIN ROAD, TURN LEFT INTO EISELEN STREET, PROCEED STRAIGHT UNTIL LASVEGAS TEMPORARY ALLOCATED TAXI RANK DROP OFF AND LOAD AND RETURN BACK SAME ROUTE TO SPRINGS MAIN TAXI RANK.
- 7.1.1.6. SPRINGS MAIN TAXI RANK (Origin), BRAKPAN TAXI RANK (Destination) -GPEMM(STA)2216(1001OG10010700056017)FROM SPRINGS MAIN TAXI RANK LOAD, TURN RIGHT AT FIRST STREET, TURN RIGHT AT MAIN REEF ROAD DROP OFF AND LOAD, PROCEED STRAIGHT INTO TRAFFIC CIRCLE AND JOIN OLYMPIA, TURN RIGHT INTO PRICE GEORGE STREET M46, TURN LEFT INTO THOMAS STREET, TURN RIGHT INTO TWEEDY STREET, PROCEED STRAIGHT AND JOIN STATION ROAD INTO BRAKPAN STATION TAXI RANK DROP OFF AND LOAD AND RETURN BACK SAME ROUTE TO SPRINGS MAIN TAXI RANK.
- 7.1.1.7. SPRINGS MAIN TAXI RANK (Origin), BENONI STATION TAXI RANK (Destination) -

GPEMM(STA)2207.A1(10010G1000P100056014)FROM SPRINGS MAIN TAXI RANK LOAD, TURN LEFT INTO FIRST STREET, TURN RIGHT INTO FIRST AVENUE, TURN LEFT INTO FOURTH AVENUE, TURN RIGHT INTO PAUL KRUGER ROAD, TURN LEFT INTO MAIN REEF ROAD R29, TURN LEFT INTO RANGE VIEW ROAD, TURN RIGHT INTO VOORTREKKER ROAD, TURN RIGHT INTO LAKESIDE MALL TAXI RANK DROP OFF, TURN LEFT INTO VOORTREKKER STREET, PROCEED STRAIGHT INTO AMPTHILL STREET, TURN RIGHT INTO HARPUR STREET, TURN LEFT INTO LIVERPOOL STREET, TURN RIGHT INTO LUTON STREET, INTO BENONI STATION TAXI RANK DROP OFF.

RETURN ROUTE: FROM TAXI RANK TURN LEFT INTO LUTON STREET, TURNLEFT INTO LIVERPOOL STREET, TURN RIGHT INTO HARPUR STREET, TURN RIGHT INTO RANGE VIEW ROAD, TURN LEFT INTO RANGE VIEW ROAD, TURN RIGHT INTO MAIN REEF ROAD AND RETURN BACK SAME ROUTE TO SPRINGS MAIN TAXI RANK.

- 7.1.1.8. SPRINGS MAIN TAXI RANK (Origin), JOHANNESBURG PARK CITY MAIN TAXI RANK (Destination) -GPEMM(STA)2211(10010G1001S010056015)FROM SPRINGS MAIN TAXI RANK LOAD, TURN RIGHT INTO FIRST STREET RIGHT, TURN RIGHT INTO MAIN REEF ROAD, TURN LEFT INTO PLANTATION ROAD, TURN RIGHT INTO WEST ROAD R554, TURN LEFT INTO TONK METER ROAD, TURN RIGHT INTO N17, PROCEED STRAIGHT AND OFF RAMP INTO WEMMER PAN ROAD, TURN LEFT INTO FRINNEL ROAD, TURN RIGHT INTO ROSSETTENVILLE ROAD, PROCEED STRAIGHT AND JOIN VON WILLIEGH, TURN RIGHT INTO KLEIN STREET, TURN LEFT INTO PLEIN STREET, TURN LEFT INTO PLEIN STREET, TURN RIGHT INTO RISSIK STREET, TURN RIGHT INTO DE VILLERS STREET, TURN LEFT INTO WANDERERS STREET, TURN LEFT INTO JOHANNEBURG PARK CITY TAXI RANK DROP OFF AND LOAD AND RETURN BACK SAME ROUTE TO SPRINGS MAIN TAXI RANK.
- 7.1.1.9. SPRINGS MAIN TAXI RANK (Origin), TUGELA -FERRY TAXI RANK (Destination) -GPEMM(STA)2206(1001OG1001YG00056428)FROM SPRINGS MAIN TAXI RANK LOAD, TURN LEFT INTO FIRST STREET, TURN RIGHT INTO FIRST AVENUE, TURN LEWFT INTO ERMELO ROAD R29, TURN RIGHT INTO WIT ROAD , PROCEED STRAIGHT INTO NIGEL ROAR R51, PROCEED STRAIGHT AND JOIN R42, TURN LEFT INTO HARRYSMITH N3, OFF RAMP INTO NELSON MANDELA DRIVE , PROCEED STRAIGHT AND JOIN VOLRUST ROAD R23.PROCEED STRAIGHT INTO DAN PIENAAR STREET.TURN LEFT INTO JOUBERT STREET.TURN RIGHT INTO LANGSNEK STREET, TURN, LEFT INTO VOLKRUST TAXI RANK DROP OFF, TURN LEFT INTO ALLEN STREET, TURN RIGHT INTO KERKLAND STREET, TURN RIGHT INTO VOORTREKKER STREET, PROCEED STRAIGHT INTO NEW CASTLE ROAD N11./ R34, PROCEED STRAIGHT WITH VOORTREKKER STREET INTO NEW CASTLE TAXI RANK DROP OFF, PROCEED STRAIGHT WITH VOORTREKKER STREET, INTO KERKLAND STREET, TURN RIGHT INTO ALLEN STREET, PROCEED STRAIGHT INTO LADYSMITH ROAD N11,TURN LEFT INTO R68 DUNDEE ROAD, PROCEED STRAIGHT INTO KARREL LANDMAN STREET, PROCEED STRAIGHT INTO VICTORIA STREET, PROCEED STRAIGHT INTO DUNDEE MAIN TAXI RANK DROP OFF, TURN RIGHT INTO WILSON STREET, PROCEED STRAIGHT INTO GREYTOWN ROAD R33, PROCEED STRAIGHT INTO POMEROY STREET, TURN LEFT INTO POMEROY TAXI RANK DROP OFF, RETURN BACK TO POMEROY ROAD R33, PROCEED STRAIGHT INTO CHIEFS SKRAAL DROP OFF ALONG THE ROUTE, PROCEED STRAIGHT INTO NGIDI STORE DROP OFF, PROCEED STRAIGHT INTO TUGELA FERRY MAIN STREET, TURN LEFT INTO INKANYEZI CASH & CARRY COMPLEX, INTO TUGELA FERRY TAXI RANK DROP OFF AND LOAD AND RETURN BACK SAME ROUTE TO SPRINGS TAXI RANK.
- 7.1.1.1 SPRINGS MAIN TAXI RANK (Origin), DUDUZA NALA TAXI RANK (Destination) -GPEMM(STA)2225.A1(1001OG1001O600056032)FROM SPRINGS MAIN TAXI RANK LOAD, TURN RIGHT AT FIRST STREET, TURN RIGHT AT SOUTH MAIN REEF ROAD DROP OFF AND LOAD, TURN LEFT INTO PLANTATION ROAD DROP OFF AND LOAD, TURN RIGHT INTO SPRINGS WEST ROAD DROP OFF AND LOAD, TURN LEFT INTO TONKMETER ROAD DROP OFF AND LOAD, PROCEED STRAIGHT INTO SONNEKRAAL STREET DROP OFF, TURN LEFT INTO NDUDULA STREET DROP OFF, TURN LEFT INTO NALA STREET DROP OFF, TURN LEFT INTO DUDUZA NALA TAXI RANK DROP OFF AND LOAD AND RETURN BACK SAME ROUTE TO SPRINGS MAIN TAXI RANK.
- 7.1.1.1 SPRINGS MAIN TAXI RANK (Origin), ENSTRA TEMPORARY ALLOCATED TAXI RANK NEXT TO CARLETON PAPER AT 3RD STREET (Destination) - GPEMM(STA)2224(1001OG1001VJ00056030)FROM SPRINGS MAIN TAXI RANK LOAD, TURN LEFT INTO FIRST STREET, TURN LEFT INTO 1ST AVENUE, TURN LEFT INTO 4TH AVENUE, PROCEED STRAIGHT AND TURNN RIGHT INTO 3RD STREET, PROCEED STRAIGHT AND TURN RIGHT INTO ENSTRA TEMPORARAY ALLOCATED TAXI RANK INTO AT 3RD STREET DROP OFF AND LOAD AND RETURN BACK SAME ROUTE TO SPRINGS MAIN TAXI RANK.
- 7.1.1.1 SPRINGS MAIN TAXI RANK (Origin), DUDUZA NALA TAXI RANK (Destination) -GPEMM(STA)2225(1001OG1001O600056031)FROM SPRINGS MAIN TAXI RANK LOAD, TURN RIGHT INTO FIRST STREET, TURN LEFT INTO FIFTH AVENUE, TURN RIGHT INTO THIRD STREET PROCEED THEN JOIN NIGEL ROAD PROCEED, PASS DUNNOTAR TAXI RANK, DROP OFF, TURN RIGHT TO VLAKFONTEIN ROAD DROP OFF, TURN LEFT INTO SONNERKRAAL ROAD, TURN LEFT INTO NDUDULA STREET,TURN LEFT INTO NALA STREET, TURN LEFT INTO DUDUZA NALA TAXI RANK DROP OFF AND LOAD AND RETURN BACK SAME ROUTE TO SPRINGS MAIN TAXI RANK.
- 7.1.1.1 SPRINGS MAIN TAXI RANK (Origin), SELCOURT TAXI RANK (Destination) -GPEMM(STA)2223(10010G1001VI00056028)FROM SPRINGS MAIN TAXI RANK LOAD, TURN RIGHT AT FIRST STREET, TURN LEFT INTO 5TH AVENUE, TURN RIGHT AT THIRD STREET PROCEED STRAIGHT AND JOIN NIGEL

ROAD, DROP OFF AND LOAD, TURN LEFT INTO CHARTERLAND AVENUE, TURN RIGHT INTO SELCOURT TAXI RANK DROP OFF AND LOAD.

- 7.1.1.1 SPRINGS MAIN TAXI RANK (Origin), SELCOURT TAXI RANK (Destination) -GPEMM(STA)2223.A1(1001OG1001VI00056029)FROM SPRINGS MAIN TAXI RANK LOAD, TURN RIGHT INTO FIRST STREET, TURN LEFT INTO 5TH AVENUE, TURN RIGHT AT THIRD STREET PROCEED STRAIGHT AND JOIN NIGEL ROAD, DROP OFF AND LOAD, TURN LEFT INTO DAVIS DRIVE DROP OFF AND LOAD, TURN LEFT INTO JAN SMUTS STREET DROP OFF AND LOAD, TURN RIGHT INTO WIT ROAD DROP OFF AND LOAD, TURN LEFT INTO JANSEN ROAD DROP OFF AND LOAD, TURN RIGHT INTO HASSETT ROAD DROP OFF AND LOAD, TURN RIGHT INTO COWAN ROAD DROP OFF AND LOAD, TURN RIGHT INTO BUTLER STREET, DROP OFF AND LOAD, TURN LEFT INTO WIT STREET DROP OFF AND LOAD, TURN RIGHT INTO CHARTERLAND AVENUE, DROP OFF AND LOAD, TURN LEFT INTO SELCOURT TAXI RANK DROP OFF AND LOAD.
- 7.1.1.1 SPRINGS MAIN TAXI RANK (Origin), EXTENSION 2 &4 (KWA THEMA) (Destination) -GPEMM(STA)2222.A5(1001OG1001VG00056026)FROM SPRINGS MAIN TAXI RANK LOAD, TURN RIGHT AT FIRST STREET, TURN RIGHT AT SOUTH MAIN REEF ROAD DROP OFF AND LOAD, TURN LEFT INTO PLANTATION ROAD DROP OFF AND LOAD, TURN RIGHT INTO SPRINGS WEST ROAD DROP OFF AND LOAD, TURN LEFT INTO TONKMETER ROAD DROP OFF AND LOAD, TURN RIGHT INTO RIETFONTEIN ROAD DROP OFF AND LOAD, TURN LEFT INTO TONKMETER ROAD DROP OFF AND LOAD, TURN RIGHT INTO RIETFONTEIN ROAD DROP OFF AND LOAD, TURN LEFT INTO JOE MZAMANE STREET DROP OFF AND LOAD , TURN LEFT INTO SAM NGEMA DRIVE DROP OFF AND LOAD, TURN LEFT INTO KGASOANE STREET, DROP OFF AND LOAD , TURN RIGHT INTO MASEBENI STREET DROP OFF AND LOAD, TURN LEFT INTO MOJELA STREET DROP OFF AND LOAD AND RETURN BACK SAME ROUTE TO SPRINGS MAIN TAXI RANK DROP OFF AND LOAD.
- 7.1.1.1 SPRINGS MAIN TAXI RANK (Origin), EXTENSION 3(KWA THEMA) (Destination) -GPEMM(STA)2222.A6(1001OG1001VH00056027)FROM SPRINGS MAIN TAXI RANK LOAD, TURN RIGHT AT FIRST STREET, TURN RIGHT AT SOUTH MAIN REEF ROAD DROP OFF AND LOAD, TURN LEFT INTO PLANTATION ROAD DROP OFF AND LOAD, TURN RIGHT INTO SPRINGS WEST ROAD DROP OFF AND LOAD, TURN LEFT INTO TONKMETER ROAD DROP OFF AND LOAD, TURN RIGHT INTO KGASOANE STREET DROP OFF AND LOAD, TURN LEFT INTO MASEBENI STREET DROP OFF AND LOAD, TURN RIGHT INTO SEPTEMBER STREET DROP OFF AND LOAD, TURN LEFT INTO MARULE STREET DROP OFF AND LOAD, TURN RIGHT INTO KGASOANE STREET DROP OFF AND LOAD, TURN LEFT INTO JOE MZAMANE STREET DROP OFF AND LOAD AND RETURN BACK SAME ROUTE TO SPRINGS MAIN TAXI RANK.
- 7.1.1.1 SPRINGS MAIN TAXI RANK (Origin), HLALA -BADUZA STREET (KWA THEMA) (Destination) -GPEMM(STA)2222.A3(1001OG1001VE00056024)FROM SPRINGS MAIN TAXI RANK LOAD, TURN RIGHT AT FIRST STREET, TURN RIGHT AT SOUTH MAIN REEF ROAD DROP OFF AND LOAD, PROCEED STRAIGHT AND TURN LEFT INTO INDUSTRY ROAD DROP OFF AND LOAD, PROCEED STRAIGHT AND TURN RIGHT INTO WEST ROAD DROP OFF AND LOAD, TURN RIGHT INTO EPSTEIN ROAD DROP OFF AND LOAD, TURN LEFT INTO MEYER DRIVE DROP OFF AND LOAD, TURN RIGHT INTO PRINCE GEORGE STREET DROP OFF AND LOAD, TURN LEFT INTO FALCRUM ROAD DROP OFF AND LOAD, TURN RIGHT INTO SAN SALVADOR AVENUE. DROP OFF AND LOAD. PROCEED STRAIGHT AND TURN RIGHT INTO FALKRUM ROAD DROP OFF AND LOAD. PROCEED STRAIGHT INTO THEMA ROAD DROP OFF AND LOAD, TURN LEFT INTO HABEDI STREET DROP OFF AND LOAD, TURN RIGHT INTO MOHLALA STREET DROP OFF AND LOAD, TURN LEFT INTO BADUZA STREET, TURN LEFT INTO SAM NGEMA DRIVE DROP OFF AND LOAD, TURN RIGHT INTO MONARENG STREET DROP OFF AND LOAD, TURN RIGHT INTO SHABANGU STREET, DROP OFFN AND LOAD, TURN LEFT INTO NYAWENI STREET DROP OFF AND LOAD, TURN LEFT INTO PHOSWAYO STREET DROP OFF AND LOAD, TURN LEFT INTO RAMOTHIBE STREET DROP OFF AND LOAD TURN LEFT INTO KGASOANE STREET DROP OFF AND LOAD TURN RIGHT INTO NCWADI STREET DROP OFF AND LOAD, TURN RIGHT INTO THEMA ROAD DROP OFF AND LOAD, PROCEED STRAIGHT INTO FALCRUM STREET DROP OFF AND LOAD, TURN RIGHT INTO PRINCE GEORGE STREET DROP OFF AND LOAD, TURN LEFT INTO MEYER DRIVE DROP OFF AND LOAD, TURN RIGHT INTO OFF ROAD DROP OF AND LOAD, TURN LEFT INTO SPRINGS WEST ROAD DROP OFF AND LOAD, TURN LEFT INTO INDUSTRIA ROAD DROP OFF AND LOAD, TURN LEFT INTO GOLD ROAD DROP OFF AND LOAD, PROCEED STRAIGHT INTO MAIN AVENUE DROP OFF AND LOAD, TURN RIGHT INTO SOUTH MAIN REEF ROAD DROP OFF AND LOAD T URN LEFT INTO 1ST STREET DROP OFF AND LOAD TURN LEFT INTO SPRINGS MAIN TAXI RANK.
- 7.1.1.1 SPRINGS MAIN TAXI RANK (Origin), EXTENSION 2 (KWA THEMA) (Destination) -GPEMM(STA)2222.A4(1001OG1001VF00056025)FROM SPRINGS MAIN TAXI RANK LOAD, TURN RIGHT AT FIRST STREET, TURN RIGHT AT SOUTH MAIN REEF ROAD DROP OFF AND LOAD, TURN LEFT INTO PLANTATION ROAD DROP OFF AND LOAD, TURN RIGHT INTO SPRINGS WEST ROAD DROP OFF AND LOAD, TURN LEFT INTO VLAKFONTEIN ROAD DROP OFF AND LOAD, PROCEED STRAIGHT AND JOIN JOE MZAMANE DRIVE DROP OFF AND LOAD, TURN LEFT INTO SAM NGEMA DRIVE DROP OFF AND LOAD, TURN RIGHT INTO KGASOANE STREET DROP OFF AND LOAD, TURN LEFT INTO SAM NGEMA DRIVE DROP OFF AND LOAD, TURN RIGHT INTO MARULE STREET DROP OFF AND LOAD, TURN LEFT INTO SEPTEMBER STREET DROP OFF AND LOAD, TURN LEFT INTO MASEBENI STREET DROP OFF AND LOAD, TURN RIGHT INTO KGASOANE STREET DROP OFF AND LOAD, TURN LEFT INTO MASEBENI STREET DROP OFF AND LOAD, TURN RIGHT INTO KGASOANE STREET DROP OFF AND LOAD, TURN LEFT INTO MASEBENI STREET DROP OFF AND LOAD, TURN RIGHT INTO KGASOANE STREET DROP OFF AND LOAD, TURN LEFT INTO MASEBENI STREET DROP OFF AND LOAD, TURN RIGHT INTO SPRINGS WEST ROAD DROP OFF AND LOAD, TURN LEFT INTO PLANTATION ROAD DROP OFF AND LOAD, TURN RIGHT INTO SOUTH MAIN REEF ROAD, TURN LEFT INTO 1ST STREET, TURN LEFT INTO SPRINGS MAIN TAXI RANK.

- 7.1.1.1 SPRINGS MAIN TAXI RANK (Origin), KGASOANE STREET (KWA THEMA) (Destination) -GPEMM(STA)2222.A1(1001OG1001VC00056022)FROM SPRINGS MAIN TAXI RANK LOAD,TURN RIGHT AT FIRST STREET,TURN RIGHT AT MAIN REEF ROAD DROP OFF AND LOAD,PROCEED STRAIGHT AND TURN LEFT INTO PLANTATION ROAD DROP OFF AND LOAD,TURN RIGHT INTO WEST ROAD DROP OFF AND LOAD,TURN LEFT INTO THEMA ROAD DROP OFF AND LOAD,TURN RIGHT INTO JOB MASEKO DROP OFF AND LOAD, TURN LEFT INTO NKOSI STREET, DROP OFF AND LOAD,TURN RIGHT INTO SHABANGU STREET DROP OFF AND LOAD,TURN RIGHT INTO HLABANE STREET, DROP OFF AND LOAD .TURN LEFT INTO KGASOANE STREET DROP OFF AND LOA D,PROCEED STRAIGHT INTO RHOKANA STREET DROP OFF AND LOAD,TURN LEFT INTO NIGEL ROAD DROP OF AND LOAD, PROCEED STRAIGHT INTO 2ND STREET DROP OFF, TURN LEFT INTO SPRINGS MAIN TAXI RANK DROP OFF AND LOAD.
- 7.1.1.2 SPRINGS MAIN TAXI RANK (Origin), REST IN PEACE SECTION (KWA THEMA) (Destination) -GPEMM(STA)2222.A2(1001OG1001VD00056023)FROM SPRINGS MAIN TAXI RANK LOAD,TURN RIGHT AT FIRST STREET,TURN RIGHT AT SOUTH MAIN REEF ROAD DROP OFF AND LOAD,TURN LEFT INTO PLANTATION ROAD DROP OFF AND LOAD,TURN RIGHT INTO SPRINGS WEST ROAD DROP OFF AND LOAD, TURN LEFT INTO VLAKFONTEIN ROAD DROP OFF AND LOAD, PROCEED STRAIGHT AND JOIN JOE MZAMANE DRIVE DROP OFF AND LOAD.TURN RIGHT INTO KGASOANE STREET DROP OFF AND LOAD,TURN LEFT INTO MOTLAPING STREET DROP OFF AND LOAD,TURN RIGHT INTO HUMA STREET DROP OFF AND LOAD,TURN LEFT INTO MARULE STREET DROP OFF AND LOAD,TURN RIGHT INTO BLOSSE STREET DROP OFF AND LOAD,TURN LEFT INTO RAMPELE STREET DROP OFF AND LOAD,TURN RIGHT INTO BLOSSE STREET DROP OFF AND LOAD,PROCEED STRAIGHT AND TURN RIGHT INTO NKOSI STREET DROP OFF AND LOAD,TURN LEFT INTO JOB MASEKO STREET DROP OFF AND LOAD,TURN RIGHT INTO THEMA ROAD DROP OFF AND LOAD,TURN RIGHT INTO SPRINGS WEST ROAD R554(WITPOORT) DROP OFF AND LOAD,PROCEED STRAIGHT AND TURN LEFT INTO 2ND STREET DROP OFF AND LOAD,TURN LEFT INTO 2ND AVENUE DROP OFF AND LOAD,TURN RIGHT INTO 1ST STREET,TURN LEFT INTO SPRINGS MAIN TAXI RANK DROP OFF AND LOAD.
- 7.1.1.2 SPRINGS MAIN TAXI RANK (Origin), BENONI STATION TAXI RANK (Destination) -GPEMM(STA)2207(1001OG1000P100056013)FROM SPRINGS MAIN TAXI RANK LOAD, TURN LEFT INTO FIRST STREET, TURN RIGHT INTO FIRST AVENUE, TURN LEFT INTO FOURTH AVENUE, TURN RIGHT INTO PAUL KRUGER ROAD, TURN LEFT INTO MAIN REEF ROAD R29, TURN LEFT INTO RANGE VIEW ROAD, TURN RIGHT INTO VOORTREKKEER ROAD, TURN LEFT INTO UPPER AVENUE, TURN LEFT INTO LIVERPOOL ROAD, TURN RIGHT INTO LUTON ROAD, PROCEED STRAIGHT INTO BENONI STATION TAXI RANK DROP OFF AND LOAD AND RETURN BACK SAME ROUTE TO SPRINGS MAIN TAXI RANK.

1) AOGPGP0125481 2) B.F MJOBI 7508036093081	<ol> <li>15755 LUBISI STREET, DAVEYTON/BENONI,</li></ol>
0	EKURHULENI, 1520 Benoni Taxi Association
4) not available New OL	5) 1 x 15 (Seating)
6)	Gazette Number: EKU - New App 31 (10 Sep 2018)

7.1.) Proposed List of Routes

7.1.1.) Minibus taxi-type service

- 7.1.1.1 DAVEYTON CENTRAL TAXI RANK (Origin), ETWATWA EAST LASVEGAS TAXI RANK (Destination) -GPEMMBTA0158(1000P61001JI00051307)FROM DAVEYTON MAIN TAXI RANK LOAD, TURN LEFT INTO EISELEN STREET,TURN RIGHT INTO EISELEN STREET,TURN LEFT INTO KOPPIE MOTIBANG STREET DROP OFF AND LOAD,PROCEED STRAIGHT INTO LONDON CITY STREET DROP OFF AND LOAD,TURN LEFT INTO NGUNGUNYANE STREET DROP OFF AND LOD,TURN RIGHT ITO EMPILWENI STREET DROP OFF AND LOAD,PROCEED STRAIGHT INTO STATION STREET DROP OFF AND LOAD,TURN LEFT INTO EISELEN STREET DROP OFF AND LOAD,TURN LEFT INTO CHRIS HANI DRIVE DROP OFF AND LOAD, TURN RIGHT INTO MADIKIZELA ROAD DROP OFF AND LOAD,TURN RIGHT INTO GUINEA FOUL STREET DROP OFF AND LOAD,PROCEED STRAIGHT INTO MAIN STREET DROP OFF AND LOAD,TURN LEFT INTO EISELEN STREET DROP OFF AND LOAD TURN RIGHT INTO MAIN STREET DROP OFF AND LOAD,TURN LEFT INTO EISELEN STREET DROP OFF AND LOAD TURN RIGHT INTO ETWATWA EAST (LASVEGAS) TAXI RANK DROP OFF AND LOAD AND RETURN BACK SAME ROUTE TO DAVEYTON MAIN TAXI RANK.
- 7.1.1.2. DAVEYTON MAIN TAXI RANK (Origin), PRETORIA LONG DISTANCE TAX RANK (Destination) -GPEMMBTA0156(1000P81001FJ10051306)FROM DAVEYTON TAXI RANK LOAD,PROCEED STRAIGHT INTO EISELEN STREET,TURN LEFT INTO TURTON STREET,PROCEED STRAIGHT INTO LURRIE ROAD,TURN RIGHT INTO KERK STREET,TURN LEFT INTO GELDENHUIS STREET R32,PROCEED STRAIGHT INTO BIRCH ROAD,PROCEED STRAIGHT AND JOIN ELMA ROAD,PROCEED STRAIGHT AND JOIN THIRD STREET,TURN RIGHT INTO R23,TURN RIGHT INTO R21,PROCEED STRAIGHT INTO MANDELA DRIVE,TURN LEFT INTO BOSMAN STREET,PROCEED STRAIGHT INTO PRETORIA LONG DISTANCE TAXI RANK DROP OFF AND LOAD,AND RETURN BACK SAME ROUTE TO DAVEYTON TAXI RANK.
- 7.1.1.3. ACTONVILLE CIRCLE TAXI RANK (Origin), KINGSWAY TAXI RANK (Destination) -GPEMMBTA0153(1000BW1000P500051303)FROM ACTONVILLE CIRCLE TAXI RANK LOAD, PROCEED STRAIGHT

INTO READING ROAD, TURN LEFT INTO LANCASTER ROAD, TURN LEFT INTO R23, TURN RTGHT INTO MAIN REEF ROAD, TURN LOEFT INTO R29, TURN LEFT INTO R51, DROP OFF AND LOAD, TURN LEFT INTO KINGSWAY TAXI RANK DROP OFF AND LOAD AND RETURN BACK SAME ROUTE TO ACTONVILLE CIRCLE TAXI RANK.

- 7.1.1.4. DUNSWART STATION TAXI RANK (Origin), KINGSWAY TAXI RANK (Destination) -GPEMMBTA0151(1000J31000P500051302)FROM DUNSWART STATION TAXI RANK LOAD, TURN LEFT INTO LINCOLN STREET, TURN RIGHT INTO BENLEY STREET, TURN LEFT INTO READING ROAD, TURN LEFT INTO LANCASTER STREET, TURN LEFT INTO R23, TURN RIGHT INTO MAIN REEF ROAD, TURN LEFT INTO R29, TURN LEFT INTO R51, DROP OFF AND LOAD, TURN LEFT INTO KINGSWAY TAXI RANK DROP OFF LOAD AND RETURN BACK SAME ROUTE TO DUNSWART STATION TAXI RANK.
- 7.1.1.5. BARCELONA TAXI RANK (Origin), RYNFIELD TEMPORARY ALLOCATED TAXI RANK (Destination) -GPEMMBTA0155(1000PD1203E900051305)FROM BARCELONA TAXI RANK LOAD, PROCEED STRAIGHT INTO MORGAN MTEBATEBA ROAD, PROCEED STRAIGHT INTO DURANT ROAD, PROCEED STRAIGHT INTO SPRINGS ROAD DROP OFF AND LOAD, TURN LEFT INTO PRETORIA ROAD DROP OFF AND LOAD, PROCEED STRAIGHT INTO HASSIE PARK IN RYNFIELD DROP OFF AND LOAD AND RETURN BACK SAME ROUTE TO BARCELONA TAXI RANK.
- 7.1.1.6. MAHAMBA TAXI RANK (Origin), KINGSWAY TAXI RANK (Destination) -GPEMMBTA0154(1000BX1000P500051304)FROM APEX INDUSTRIAL TEMPORARY ALLOCATED TAXI RANK LOAD, PROCEED STRAIGHT INTO APEX STREET, TURN RIGHT INTO DE TROIT ROAD, PROCEED STRAIGHT INTO APEX ROAD, TURN LEFT INTO MAIN REEF ROAD, TURN RIGHT INTO R29, TURN LEFT INTO R51 DROP OFF AND LOAD, TURN LEFT INTO KINGSWAY TAXI RANK DROP OFF AND LOAD AND RETURN BACK SAME ROUTE TO APEX INDUSTRIAL TEMPORARY ALLOCATED TAXI RANK.,
- 7.1.1.7. LAKESIDE TAXI RANK (Lake Side Mall) (Origin), FOURWAY STOP BP GARAGE TEMPORARY ALLOCATED TAXI RANK (BAPSFONTEIN) (Destination) - GPEMMBTA0110(1000P21000P800051282)FROM BENONI LAKESIDE TAXI RANK LOAD, TURN RIGHT INTO VOORTREKKER STREET, PROCEED AND JOIN SEVENTH STREET, TURN RIGHT INTO FIFTH STREET, TURN LEFT INTO PRETORIA ROAD, PROCEED STRAIGHT INTO BAPSFONTEIN FOURWAY STOP BP GARAGE TEMPORARY ALLOCATED TAXI RANK DROP OFF AND LOAD AND RETURN BACK SAME ROUTE TO BENONI LAKESIDE TAXI RANK.
- 7.1.1.8. LAKESIDE TAXI RANK (Lake Side Mall) (Origin), NORTHMEAD TAXI RANK (Destination) -GPEMMBTA0109(1000P21000J400051281)FROM BENONI LAKESIDE TAXI RANK LOAD, PROCEED STRAIGHT INTO KEMPSTON STREET, TURN RIGHT INTO VOORTREKKER STREET, PROCEED STRAIGHT AND JOIN SEVENTH STREET, TURN RIGHT INTO WEBB STREET, PROCEED STRAIGHT AND JOIN HANNEKOM STREET, TURN LEFT INTO OAK STREET, PROCEED STRAIGHT AND JOIN BENONI ROAD, TURN RIGHT INTO QUEENSBERRY STREET DROP OFF AND LOAD, TURN LEFT AND TURN RIGHT INTO HIGH ROAD, PROCEED STRAIGHT INTO GREAT NORTH ROAD DROP OFF AND LOAD, TURN RIGHT INTO BAILEY STREET DROP OFF AND LOAD, PROCEED STRAIGHT INTO STOCKROSS STREET, PROCEED STRAIGHT INTO SOUTHY STREET DROP OFF AND LOAD, PROCEED STRAIGHT INTO MAIN ROAD, PROCEED STRAIGHT INTO NORTHMEAD TAXI RANK DROP OFF AND LOAD AND RETURN BACK SAME ROUTE BACK TO BENONI LAKESIDE TAXI RANK.
- 7.1.1.9. ETWATWA WEST TAXI RANK (Origin), BENONI TRAFFIC CIRCLE CORNER OF LIVERPOOL, BIRNMINGHAM & READING STREET (Destination) GPEMMBTA0116A2(1001JI1000XP00051289)FROM BARCELONA TAXI RANK LOAD,PROCEED STRAIGHT INTO ETWATWA WEST TAXI RANK LOAD,PROCEED STRAIGHT INTO KOPIE MOTEBANG AVENUE,TURN RIGHT INTO HOLLFONTEIN ROAD,TURN RIGHT INTO N12,OFF RAMP INTO SNAKE ROAD,TURN RIGHT INTO NEW MODDER ROAD,PROCEED STRAIGHT AND JOIN AMPHILL ROAD DROP OFF AND LOAD, TURN LEFT INTO KIMBOLTON ROAD DROP OFF AND LOAD,PROCEED STRAIGHT AND JOIN LIVERPOOL ROAD,TURN RIGHT INTO LURTON ROAD DROP OFF AND LOAD,TURN LEFT INTO BIRMINGHAM ROAD DROP OFF AND LOAD,PROCEED STRAIGHT INTO BIRMINGHAM ROAD DROP OFF AND LOAD,PROCEED STRAIGHT INTO TRAFFIC CIRCLE AT BIRMINGHAM,LIVERPOOL AND READING STREET DROP OFF AND LOAD AND RETURN BACK SAME ROUTE TO ETWATWA WEST TAXI RANK.
- 7.1.1.1 ETWATWA WEST TAXI RANK (Origin), BENONI TRAFFIC CIRCLE CORNER OF LIVERPOOL, BIRNMINGHAM & READING STREET (Destination) GPEMMBTA0116A1(1001JI1000XP00051288)FROM BARCELONA TAXI RANK LOAD,PROCEED STRAIGHT INTO ETWATWA WEST TAXI RANK LOAD,PROCEED STRAIGHT INTO KOPIE MOTEBANG AVENUE,TURN RIGHT INTO HOLLFONTEIN ROAD,TURN RIGHT INTO N12,OFF RAMP INTO TOM JONES,TURN RIGHT INTO HARPUR STREET DROP OFF AND LOAD,TURN LEFT INTO LIVERPOOL STREET DROP OFF AND LOAD ,TURN LEFT INTO BIRMINGHAM ROAD DROP OFF AND LOAD,PROCEED STRAIGHT INTO BIRMINGHAM ROAD DROP OFF AND LOAD,PROCEED STRAIGHT INTO TRAFFIC CIRCLE AT BIRMINGHAM,LIVERPOOL AND READING STREET DROP OFF AND LOAD AND RETURN BACK SAME ROUTE TO ETWATWA WEST TAXI RANK.
- 7.1.1.1 DAVEYTON MAIN TAXI RANK (Origin), MAMELODI DENNEBOOM TAXI RANK (Destination) -GPEMMBTA0136(1000P81000PM10051299)FROM DAVEYTON MAIN TAXI RANK LOAD,TURN LEFT INTO EISELEN STREET,TURN LEFT INTO TURTON STREET PROCEED STRAIGHT AND JOIN LURRIE ROAD,TURN RIGHT INTO KERK STREET,TURN LEFT INTO GELDENHUIS ROAD,TURN RIGHT INTO R25 BAPSFONTEIN ROAD,TURN LEFT INTO WAPADRAND LYNWOOD ROAD,PROCEED STRAIGHT INTO SIMON VERMOOD ROAD,TURN RIGHT INTO 264

WATLOO ROAD TURN RIGHT INTO TSAMAYA ROAD, TURN RIGHT INTO MAMELODI DENNEBOOM TAXI RANK DROP 0FF AND LOAD AND RETURN BACK SAME TO DAVEYTON MAIN TAXI RANK.

- 7.1.1.1 LAS VEGAS TAXI RANK (ETWATWA) (Origin), ATLAS TAXI RANK (Destination) -GPEMMBTA0135(1000PE1205LI00051298)FROM LASVEGAS TAXI RANK(ETWATWA) LOAD, TURN LEFT INTO EISELEN STREET, TURN RIGHT INTO MADIKIZELA STREET, TURN RIGHT INTO HOLLFONTEIN ROAD, TURN RIGHT INTO N12, OFF RAMP AND TURN RIGHT INTO ATLAS ROAD DROP OFF AND LOAD, TURN RIGHT INTO FINCH ROAD, TURN LEFT INTO FINCH ROADAT ATLAS TAXI RANK DROP OFF AND LOAD AND RETURN BACK SAME ROUTE TO LASVEGAS TAXI RANK(ETWATWA).
- 7.1.1.1 DAVEYTON MAIN TAXI RANK (Origin), SPRINGS STATION MAIN TAXI RANK (Destination) -GPEMMBTA0142(1000P81000OS00051301)FROM DAVEYTON STATION TAXI RANK LOAD,TURN RIGHT INTO EISELEN STREET, PROCEED STRAIGHT INTO HEALD ROAD,TURN RIGHT INTO KINGSWAY ROAD,TURN LEFT INTO R51 PAUL KRUGER ROAD,TURN LEFT INTO FOURTH AVENUE DROP OFF AND LOAD,TURN RIGHT INTO FIRST AVENUE DROP OFF AND LOAD,TURN LEFT INTO FIRST STREET DROP OFF AND LOAD,PROCEED STRAIGHT INTO SPRINGS STATION TAXI RANK DROP OFF AND LOAD AND RETURN BACK SAME ROUTE TO DAVEYTON MAIN TAXI RANK.
- 7.1.1.1 NORTHMEAD MALL TAXI RANK (Origin), DAVEYTON MAIN TAXI RANK (Destination) -GPEMMBTA0139(1000J41000P800051300)FROM NORTHMEAD MALL TAXI RANK LOAD, PROCEED STRAIGHT INTO SECOND STREET TURN LEFT INTO FIFTH STREET TURN RIGHT INTO SNAKE ROAD TURN LEFT INTO N12. OFF-RAMP AND TURN LEFT INTO R51 PAUL KRUGER ROAD, TURN RIGHT INTO KINGSWAY ROAD, TURN LEFT INTO HEALD ROAD DROP OFF AND LOAD, TURN LEFT INTO PASWANE STREET DROP OFF AND LOAD, TURN LEFT INTO NGOMANE STREET DROP OFF AND LOAD, TURN RIGHT INTO SEHOKO STREET DROP OFF AND LOAD, PROCEED STRAIGHT INTO SIGALO STREET DROP OFF AND LOAD ALONG THE ROUTE, PROCEED STRAIGHT INTO TONGA STREET DROP 0FF ALONG THE ROUTE , PROCEED STRAIGHT INTO RAMZA STREET DROP OFF AND LOAD ALONG THE ROUTE PROCEED STRAIGHT INTO DUNGENI STREET DROP OFF AND LOAD ALONG THE ROUTE, TURN RIGHT INTO GUMEDE STREETDROP OFF AND LOAD ALONG THE ROUTE, PROCEED STRAIGHT INTO TURTON STREET DROP OFF AND LOAD, PROCEED STRAIGHT INTO MOCKE STREET DROP OFF AND LOAD ALONG THE ROUTE, PROCEED STRAIGHT INTO EISELEN STREET DROP OFF AND LOAD, TURN RIGHT INTO SEVISO STREET DROP OFF AND LOAD, TURN RIGHT INTO MOLOKO STREET DROP OFF AND LOAD, TURN RIGHT INTO INAMA STREET DROP OFF AND LOAD, TURN LEFT INTO EISELEN STREET DROP OFF AND LOAD ALONG THE ROUTE, PROCEED STRAIGHT INTO DAVEYTON MAIN TAXI RANK DROP OFF AND LOAD AND RETURN BACK SAME ROUTE TO NORTHMEAD MALL TAXI RANK.
- 7.1.1.1 LAKESIDE TAXI RANK (Lake Side Mall) (Origin), SEYISO & EISELEN STREET TEMPORARY ALLOCATED TAXI RANK (DAVEYTON) (Destination) - GPEMMBTA0103A4(1000P21000P800051271)FROM TEMPORARY ALLOCATED TAXI RANK NEXT TO LAKESIDE MALL LOAD, TURN LEFT INTO VOORTREKKER STREET, TURN LEFT INTO KEMPSTON STREET, TURN RIGHT INTO WILLSTEAD STREET, TURN LEFT INTO PRINCESS STREET, PROCEED STRAIGHT AND JOIN NEW MODDE ROAD, TURN LEFT INTO DAVEYTON ROAD, PROCEED STRAIGHT INTO HEALD STREET DROP OFF AND LOAD, PROCEED STRAIGHT AND JOIN EISELEN STREET, TURN LEFT INTO MOCKE STREET DROP OFF AND LOAD, PROCEED STRAIGHT AND TURN LEFT INTO EISELEN STREET, PROCEED STRAIGHT INTO SEYISO AND EISELEN TEMPORARY ALLOCATED TAXI RANK DROP OFF AND LOAD, AND RETURN BACK SAME ROUTE TO LAKESIDE TAXI RANK.
- 7.1.1.1 LAKESIDE TAXI RANK (Lake Side Mall) (Origin), SEYISO & EISELEN STREET TEMPORARY ALLOCATED TAXI RANK (DAVEYTON) (Destination) - GPEMMBTA0103A3(1000P21000P800051269)FROM TEMPORARY ALLOCATED TAXI RANK NEXT TO LAKESIDE MALL IN BENONI LOAD,TURN LEFT INTO VOORTREKKER STREET,TURN LEFT INTO KEMPSTON STREET,TURN RIGHT INTO WILLSTEAD STREET,TURN LEFT INTO PRINCESS STREET,PROCEED STRAIGHT AND JOIN NEW MODDER ROAD,TURN LEFT INTO DAVEYTON ROAD,PROCEED STRAIGHT INTO HEALD STREET DROP OFF AND LOAD,TURN LEFT INTO NGOMANI STREET DROP OFF AND LOAD,TUN RIGHT INTO SIGALO STREET DROP OFF AND LOAD,TURN RIGHT INTI GIJA STREET DROP-OFF AND LOAD,PROCEED STRAIGHT INTO HLAKWANE STREET DROP OFF AND LOAD,PROCEED STRAIGHT AND TURN LEFT INTO TUTON STREET DROP-OFF AND LOAD,PROCEED STRAIGHT AND TURN COFF AND LOAD,PROCEED STRAIGHT INTO SEYISO AND EISELEN STREET TEMPORARY ALLCATED TAXI RANK DROP OFF AND LOAD AND RETURN BACK SAME ROUTE TO LAKESIDE MALL TAXI RANK(BENONI).
- 7.1.1.1 LAKESIDE TAXI RANK (Lake Side Mall) (Origin), SEYISO & EISELEN STREET TEMPORARY ALLOCATED TAXI RANK (DAVEYTON) (Destination) - GPEMMBTA0103A5(1000P21000P800051272)FROM TEMPORARY ALLOCATED TAXI RANK NEXT TO LAKESIDE MALL IN BENONI LOAD,TURN RIGHT INTO VOORTREKKER STREET,PROCEED STRAIGHT AND JOIN 7TH STREET,TURN RIGHT INTO 5TH STREET,TURN LEFT INTO 2ND STREET DROP OFF AND LOAD,TURN RIGHT INTO ELEVENTH STREET DROP OFF AND LOAD,TURN LEFT INTO PRETORIA ROAD DROP OFF AND LOAD,TURN RIGHT INTO SPRINGS ROAD R51 DROP OFF AND LOAD,TURN RIGHT INTO CONCOURT STREET/SENTRAST STREET DROP OFF AND LOAD,TURN LEFT INTO TOTIUS STREET DROP OFF AND LOAD,TURN RIGHT AND JOIN SPRINGS ROAD DROP OFFAND LOAD,TURN RIGHT INTO KINGS WAY ROAD DROP OFF AND LOAD,TURN LEFT INTO HEALD STREET, DROP OFF AND LOAD,TURN RIGHT INTO KINGSWAY ROAD DROP OFF AND LOAD,TURN LEFT INTO HEALD STREET, DROP OFF AND LOAD AND PROCEED STRAIGHT INTO VARIOUS ALTERNATIVES,DROP OFF AND LOAD AND RETURN BACK TO LAKESIDE TAXI RANK.
- 7.1.1.1 LAKESIDE TAXI RANK (Lake Side Mall) (Origin), SEYISO & EISELEN STREET TEMPORARY ALLOCATED TAXI 265

RANK (DAVEYTON) (Destination) - GPEMMBTA0103A2(1000P21000P800051268)FROM TEMPORARY ALLOCATED TAXI RANK NEXT TO LAKESIDE MALL IN BENONI LOAD, TURN LEFT INTO VOORTREKKER STREET, TURN LEFT INTO KEMPSTON STREET, TURN RIGHT INTO WILLSTEAD STREET, TURN LEFT INTO PRINCESS STREET, PROCEED STRAIGHT AND JOIN NEW MODDER ROAD, TURN LEFT INTO DAVEYTON ROAD, PROCEED STRAIGHT INTO HEALD STREET DROP OFF AND LOAD, PROCEED STRAIGHT INTO MATHEWSON STREET DROP OFF AND LOAD, TURN LEFT INTO SEHOKO STREET DROP OFF AND LOAD, PROCEED STRAIGHT AND TURN RIGHT INTO SEHOKO STREET DROP OFF AND LOAD, PROCEED STRAIGHT AND TURN RIGHT INTO SEHOKO STREET DROP OFF AND LOAD, PROCEED STRAIGHT AND TURN RIGHT INTO SEHOKO STREET DROP OFF AND LOAD, PROCEED STRAIGHT AND TURN RIGHT INTO GUMEDE STREET DROP- OFF AND LOAD, TURN LEFT INTO PHASWAS STREET DROP OFF AND LOAD, PROCEED STRAIGHT AND TURN RIGHT INTO GUMEDE STREET DROP- OFF AND LOAD, PROCEED STRAIGHT AND TURN RIGHT INTO GUMEDE STREET DROP- OFF AND LOAD, TURN LEFT INTO DISELEN STREET DROP- OFF AND LOAD, TURN LEFT INTO EISELEN STREET DROP- OFF AND LOAD, PROCEED STRAIGHT INTO EISELEN STREET DROP-OFF AND LOAD, PROCEED STRAIGHT INTO EISELEN STREET TEMPORARY ALLOCATED TAXI RANK DROP OFF AND LOAD AND RETURN BACK SAME ROUTE TO LAKESIDE MALL TAXI RANK(BENONI).

- 7.1.1.1 BENONI STATION TAXI RANK (Origin), OAKMORE STATION TAXI RANK (Destination) -GPEMMBTA0129(1000P81000OS00051007)FROM BENONI STATION TAXI RANK LOAD, TURN LEFT INTO LURTON ROAD, TURN LEFT INTO LIVERPOOL ROAD, TURN RIGHT INTO HARPUR AVENUE, TURN LEFT INTO BUNYAN STREET, PROCEED STRAIGHT INTO GREAT NORTH ROAD, TURN RIGHT INTO HIGH ROAD, PROCEED STRAIGHT INTO R23, TURN RIGHT INTO WORTHS STREET, TURN LEFT INTO OAKMORE STATION TAXI RANK DROP OFF AND LOAD AND RETURN BACK SAME ROUTE TO BENONI STATION TAXI RANK.
- 7.1.1.2 LAKESIDE TAXI RANK (Lake Side Mall) (Origin), SEYISO & EISELEN STREET TEMPORARY ALLOCATED TAXI RANK (DAVEYTON) (Destination) - GPEMMBTA0103A1(1000P21000P800051265)FROM TEMPORARY ALLOCATED TAXI RANK NEXT TO LAKESIDE MALL IN BENONI LOAD,TURN LEFT INTO VOORTREKKER STREET,TURN LEFT INTO KEMPSTON STREET,TURN RIGHT INTO WILLSTEAD STREET,TURN LEFT INTO PRINCESS STREET,PROCEED STRAIGHT AND JOIN NEW MODDER ROAD,TURN LEFT INTO DAVEYTON ROAD,PROCEED STRAIGHT INTO HEALD STREET DROP OFF AND LOAD ,PROCEED STRAIGHT INTO MATHEWSON STREET DROP OFF AND LOAD,PROCEED STRAIGHT INTO BRITS STREET DROP OFF AND LOAD,U-TURN AT MATHEWSON STREET,TURN LEFT INTO SEHOKO STREET DROP OFF AND LOAD,PROCEED STRAIGHT INTO THONGA STREET DROP OFF AND LOAD, TURN LEFT INTO DUNGENI STREET DROP OFF AND LOAD,U-TURN AT DUNGENI STREET, INTO EISELEN STREET TEMPORARY ALLOCATED TAXI RANK DROP OFF AND LOAD,U-TURN AT DUNGENI STREET, INTO EISELEN STREET TEMPORARY ALLOCATED TAXI RANK DROP OFF AND LOAD AND RETURN BACK SAME ROUTE TO LAKESIDE TAXI RANK.
- 7.1.1.2 DAVEYTON MAIN TAXI RANK (Origin), APEX-INDUSTRIES TAXI RANK (Destination) -GPEMMBTA0130(1000J11000P500051009)FROM DAVEYTON TAXI RANK LOAD, TURN RIGHT INTO EISELEN STREET, PROCEED STRAIGHT INTO HEALD STREET, PROCEED STRAIGHT INTO DAVEYTON ROAD, TURN LEFT INTO MAIN REEF ROAD, TURN RIGHT INTO APEX ROAD DROP OFF AND LOAD, TURN LEFT INTO DE TROIT ROAD, TURN RIGHT INTO APEX STREET, IN APEX INDUSTRIES DROP OFF AND LOAD AND RETURN BACK SAME ROUTE TO DAVEYTON TAXI RANK.
- 7.1.1.2 BENONI STATION TAXI RANK (Origin), KEMPTON PARK STATION TAXI RANK (Destination) -GPEMMBTA0128(1000J41000P800051006)FROM BENONI STATION TAXI RANK LOAD,TURN LEFT INTO LURTON ROAD,TURN LEFT INTO LIVERPOOL ROAD,TURN RIGHT INTO HAPUR AVENUE,TURN LEFT INTO BUNYAN STREET ,PROCEED STRAIGHT INTO GREAT NORTH ROAD, POMONA M32,TURN LEFT INTO ALBERTROSS ROAD,TURN RIGHT INTO LANGHOVEN STREET,TURN LEFT INTO CENTRAL AVENUE, TURN LEFT INTO PRETORIA ROAD,TURN RIGHT INTO KEPMTON PARK STATION TAXI RANK DROP OFF AND LOAD AND RETURN BACK SAME ROUTE TO BENONI STATION TAXI RANK.
- 7.1.1.2 LAS VEGAS TAXI RANK (ETWATWA) (Origin), ATLASVILLE TAXI RANK (Destination) -GPEMMBTA0126(1000PE1205LI00051004)FROM LASVEGAS TAXI RANK(ETWATWA) LOAD, TURN LEFT INTO EISELEN STREET, TURN RIGHT INTO MADIKIZELA STREET, TURN RIGHT INTO HOLLFONTEIN ROAD, TURN RIGHT INTO N12, OFF RAMP AND TURN RIGHT INTO ATLAS ROAD DROP OFF AND LOAD, TURN RIGHT INTO FINCH ROAD, TURN LEFT INTO FINCH ROAD DROP OFF AND LOAD AND RETURN BACK SAME ROUTE TO ETWATWA TAXI RANK (ETWATWA).
- 7.1.1.2 DAVEYTON CENTRAL TAXI RANK (Origin), ATLASVILLE TAXI RANK (Destination) -GPEMMBTA0125(1000P81205LI00051002)FROM DAVEYTON CENTRAL TAXI RANK LOAD, PROCEED STRAIGHT INTO TURTON STREET, PROCEED STRAIGHT AND JOIN LURRIE ROAD, TURN LEFT INTO KERK STREET, TURN LEFT INTO R51 PAUL KRUGER ROAD, DROP OFF AND LOAD, TURN RIGHT INTO BEDFONTEIN ROAD DROP OFF AND LOAD, TURN RIGHT INTO N12, OFF RAMP AND TURN RIGHT INTO ATLAS ROAD DROP OFF AND LOAD ALONG THE ROUTE, TURN RIGHT INTO FINCH ROAD, TURN LEFT INTO ATLAS TAXI RANK DROP OFF AND LOAD AND RETURN BACK SAME ROUTE TO DAVEYTON CENTRAL TAXI RANK.
- 7.1.1.2 BENONI STATION TAXI RANK (Origin), BARCELONA TAXI RANK (Destination) -GPEMMBTA0127(1000P81000PM10051005)FROM BENONI STATION TAXI RANK LOAD,TURN LEFT INTO LURTON ROAD,TURN LEFT INTO LIVERPOOL ROAD,TURN RIGHT INTO HAPUR AVENUE,TURN LEFT INTO BUNYAN STREET,TURN RIGHT INTO N12, OFF-RAMP AND TURN LEFT INTO PUTFONTEIN ROAD DROP OFF AND LOAD,TURN LEFT INTO R51 DROP OFF AND LOAD,PROCEED STRAIGHT INTO DURANT ROAD DROP OFF AND LOAD,PROCEED STRAIGHT INTO MORGAN TEBATABA ROAD DROP OFF AND LOAD,PROCEED STRAIGHT INTO BARCELONA TAXI RANK DROP OFF AND LOAD AND RETURN BACK SAME ROUTE TO BENONI STATION TAXI 266

RANK,

- 7.1.1.2 ETWATWA EAST LASVEGAS TAXI RANK (Origin), HOSPITAL ROAD TAXI RANK (FARAMEYER) (Destination) -GPEMMBTA0105(1001JI1000KP00051274)FROM ETWATWA EAST LASVEGAS TAXI RANK LOAD,PROCEED STRAIGHT EISELEN STREET,TURN RIGHT INTO MADIKIZELA STREET ,PROCEED STRAIGHT AND TURN RIGHT INTO HOLLFONTEIN ROAD,TURN RIGHT INTO N12,OFF RAMP INTO TOM JONES,TURN RIGHT INTO GREAT NORTH ROAD,TURN LEFT INTO MAIN STREET,TURN RIGHT INTO BAYLEY STREET,PROCEED STRAIGHT INTO SOUTH STREET,PROCEED STRAIGHT INTO KEI ROAD,TURN LEFT INTO HOSPITAL ROAD TAXI RANK DROP OFF AND LOAD AND RETURN BACK SAME ROUTE TO THWATHWA EAST LASVEGAS TAXI RANK.
- 7.1.1.2 SEYISO & EISELEN STREET TEMPORARY ALLOCATED TAXI RANK (DAVEYTON) (Origin), BENONI TRAFFIC CIRCLE CORNER OF LIVERPOOL, BIRNMINGHAM & READING STREET (Destination) GPEMMBTA0104(1000P81000XP00051273)FROM SEYISO & EISELEN TEMPORARY ALLOCATED TAXI RANK LOAD, TURN RIGHT INTO MOCKE STREET, TURN RIGHT5 INTO EISELEN STREET, PROCEED STRAIGHT INTO HEALD STREET, PROCEED STRAIGHT INTO DAVEYTON ROAD, TURN RIGHT INTO NEW MODDER ROAD, TURN RIGHT INTO AMPHILL AVENUE DROP OFF AND LOAD ALONG THE ROUTE, PROCEED STRAIGHT INTO KIMBOLTON ROAD DROP OFF AND LOAD ALONG THE ROUTE, PROCEED STRAIGHT INTO LIVERPOOL ROAD, TURN RIGHT INTO LUTON ROAD DROP OFF AND LOAD ALONG THE ROUTE, PROCEED STRAIGHT AND TURN LEFT INTO BIRMINGHAM ROAD DROP OFF AND LOAD ALONG THE ROUTE, PROCEED STRAIGHT AND TURN LEFT INTO BIRMINGHAM ROAD DROP OFF AND LOAD ALONG THE ROUTE ORDUTE, PROCEED STRAIGHT AND TURN LEFT INTO BIRMINGHSAM AND READING STREET DROP OFF AND LOAD AND RETRUN BACK SAME ROUTE TO SEYISO & EISELEN TEMPORARY ALLOCATED TAXI RANK. ORIGIN & DESTINATION VISA VERSA????????
- 7.1.1.2 ETWATWA EAST LASVEGAS TAXI RANK (Origin), HOSPITAL ROAD TAXI RANK (NORTHMEAD) (Destination) -GPEMMBTA0106(1001JI1000KP00051276)FROM ETWATWA EAST LASVEGAS TAXI RANK LOAD,PROCEED STRAIGHT INTO EISELEN STREET, TURN RIGHT INTO MADIKIZELA STREET,TURN RIGHT INTO HOLLFONTEIN ROAD TURN RIGHT INTO N12,OFF RAMP INTO SNAKE ROAD ,TURN RIGHT INTO PRETORIA ROAD,TURN LEFT INTO 11TH STREET,TURN RIGHT INTO O'LLEYMEIL STREET DROP- OFF AND LOAD,PROCEED STRAIGHT INTO STOCKROS STREET,DROP OFF AND LOAD,PROCEED STRAIGHT INTO HANNEKOM STREET DROP OFF AND LOAD ALONG THE ROUTE,PROCEED STRAIGHT INTO OAKS STREET DROP OFF AND LOAD ALONG THE ROUTE,PROCEED STRAIGHT INTO GREAT NORTH ROAD DROP OFF ALONG THE ROUTE,PROCEED STRAIGHT INTO HOSPITAL ROAD DROP OFF,PROCEED STRAIGHT INTO WEBB STREET DROP OFF,PROCEED STRAIGHT INTO HOSPITAL ROAD TAXI RANK DROP OFF AND LOAD AND RETURN BACK SAME ROUTE TO ETWATWA EAST LASVEGAS TAXI RANK.
- 7.1.1.2 BARCELONA TAXI RANK & ETWATWA WEST TAXI RANK (Origin), HOSPITAL ROAD TAXI RANK (FARAMEYER) (Destination) - GPEMMBTA0105A1(1000PD1000KP00051275)FROM BARCELONA TAXI RANK LOAD,PROCEED STRAIGHT INTO ETWATWA WEST TAXI RANK LOAD,PROCEED STRAIGHT INTO KOPIE MOTEBANG AVENUE,TURN RIGHT INTO HOLLFONTEIN ROAD,TURN RIGHT INTO N12,OFF RAMP INTO TOM JONES,TURN RIGHT INTO GREAT NORTH ROAD,TURN LEFT INTO MAIN STREET,TURN RIGHT INTO BAYLEY STREET,PROCEED STRAIGHT INTO SOUTHY STREET,PROCEED STRAIGHT INTO KEI ROAD,TURN LEFT INTO HOSPITAL ROAD TAXI RANK DROP OFF AND LOAD AND RETURN BACK SAME ROUTE TO THWATHWA EAST LASVEGAS TAXI RANK.
- 7.1.1.3 ETWATWA EAST LASVEGAS TAXI RANK (Origin), DUNSWART STATION TAXI RANK (Destination) -GPEMMBTA0107(1001JI1000J200051278)FROM ETWATWA EAST LASVEGAS TAXI RANK LOAD,PROCEED STRAIGHT INTO EISELEN STREET,TURN RIGHT INTO MADIKIZELA STREET ,PROCEED STRAIGHT AND TURN RIGHT INTO HOLLFONTEIN ROAD,TURN RIGHT INTO N12,OFF RAMP INTO ATLAS ROAD,TURN RIGHT INTO COMMISIONER STREET,PROCEED STRAIGHT INTO DUNSWARD STATION TAXI RANK DROP OFF AND LOAD AND RETURN BACK SAME ROUTE TO THWATHWA EAST LASVEGAS TAXI RANK.
- 7.1.1.3 ETWATWA WEST TAXI RANK (Origin), HOSPITAL ROAD TAXI RANK (NORTHMEAD) (Destination) -GPEMMBTA0106A1(1001JI1000KP00051277)FROM BARCELONA TAXI RANK LOAD, PROCEED STRAIGHT INTO ETWATWA WEST TAXI RANK LOAD, PROCEED STRAIGHT INTO KOPIE MOTEBANG AVENUE, TURN RIGHT INTO HOLLFONTEIN ROAD, TURN RIGHT INTO N12, OFF RAMP INTO SNAKE ROAD, TURN RIGHT INTO PRETORIA ROAD, TURN LEFT INTO 11TH STREET, TURN RIGHT INTO O'LLERYMEIL STREET DROP- OFF AND LOAD, PROCEED STRAIGHT INTO STOCKROS STREET, DROP OFF AND LOAD, PROCEED STRAIGHT INTO HANNEKOM STREET DROP OFF AND LOAD ALONG THE ROUTE, PROCEED STRAIGHT INTO OAKS STREET DROP OFF AND LOAD ALONG THE ROUTE, PROCEED STRAIGHT INTO OAKS STREET STREET DROP OFF, PROCEED STRAIGHT INTO HOSPITAL ROAD DROP OFF, PROCEED STRAIGHT INTO WEBB STREET DROP OFF, PROCEED STRAIGHT INTO HOSPITAL ROAD TAXI RANK DROP OFF AND LOAD AND RETURN BACK SAME ROUTE TO ETWATWA WEST TAXI RANK.
- 7.1.1.3 DAVEYTON CENTRAL TAXI RANK (Origin), FARAMEYER HOSPITAL ROAD TAXI RANK (Destination) -GPEMMBTA0108(1000P81000KP00051280)FROM DAVEYTON CENTRAL TAXI RANK LOAD,PROCEED STRAIGHT INTO TURTON STREET,PROCEED STRAIGHT AND JOIN LURRIE ROAD,TURN LEFT INTO KERK STREET,PROCEED STRAIGHT INTO KINGSWAY ROAD, TURN RIGHT INTO PUTFONTEIN, PROCEED STRAIGHT INTO N12,TURN LEFT INTO TOM JONES STREET,TURN RIGHT INTO GREAT NORTH ROAD,TURN LEFT INTO MAIN ROAD,TURN RIGHT INTO BAILEY ROAD,PROCEED STRAIGHT AND JOIN MERCURY STREET,TURN RIGHT 267

INTO SOUTHY STREET, PROCEED STRAIGHT INTO KEI STREET, PROCEED STRAIGHT INTO HOSPITAL ROAD TURN LEFT INTO HOSPITAL TAXI RANK DROP OFF AND LOAD AND RETURN BACK SAME ROUTE TO DAVEYTON CENTRAL TAXI RANK.

- 7.1.1.3 ETWATWA WEST TAXI RANK (Origin), DUNSWART STATION TAXI RANK (Destination) -GPEMMBTA0107A1(1001JI1000J300051279)FROM BARCELONA TAXI RANK LOAD,PROCEED STRAIGHT INTO TWATWA WEST TAXI RANK LOAD,PROCEED STRAIGHT INTO KOPIE MOTEBANG AVENUE,TURN RIGHT INTO HOLLFONTEIN ROAD,TURN RIGHT INTO N12,OFF RAMP INTO ATLAS ROAD, TURN RIGHT INTO COMMISIONER STREET,PROCEED STRAIGHT INTO DUNSWARD STATION TAXI RANK DROP OFF AND LOAD AND RETURN BACK SAME ROUTE TO TWATWA WEST TAXI RANK.
- 7.1.1.3 DAVEYTON CENTRAL TAXI RANK (Origin), ATLASVILLE TAXI RANK (Destination) -GPEMMBTA0134(1000P81000P700050995)FROM DAVEYTON CENTRAL TAXI RANK LOAD, PROCEED STRAIGHT INTO TURTON STREET, PROCEED STRAIGHT AND JOIN LURRIE ROAD, TURN LEFT INTO KERK STREET, TURN LEFT INTO R51 PAUL KRUGER ROAD, DROP OFF AND LOAD, TURN RIGHT INTO BEDFONTEIN ROAD DROP OFF AND LOAD, TURN RIGHT INTO N12, OFF RAMP AND TURN RIGHT INTO ATLAS ROAD DROP OFF AND LOAD ALONG THE ROUTE, TURN RIGHT INTO FINCH ROAD, TURN LEFT INTO ATLAS TAXI RANK DROP OFF AND LOAD AND RETURN BACK SAME ROUTE TO DAVEYTON CENTRAL TAXI RANK.
- 7.1.1.3 LAS VEGAS TAXI RANK (ETWATWA) (Origin), SPRINGS STATION MAIN TAXI RANK (Destination) -GPEMMBTA0132(1000BX1000P500050993)FROM LASVEGAS TAXI RANK (ETWATWA) LOAD,TURN LEFT INTO EISELEN STREET,TURN RIGHT INTO R555, PROCEED STRAIGHT INTO PANSY STREET,PROCEED STRAIGHT INTO MAIN WELGEDACHT DROP OFF AND LOAD,TURN LEFT INTO R29 SPRINGS ROAD DROP OFF AND LOAD,TURN RIGHT INTO SECOND STREET DROP OFF AND LOAD,PROCEED STRAIGHT INTO SPRINGS STATION TAXI RANK DROP OFF AND LOAD AND RETURN BACK SAME ROUTE TO LASVEGAS TAXI RANK(ETWATWA).
- 7.1.1.3 BENONI STATION TAXI RANK (Origin), BARCELONA TAXI RANK (Destination) -GPEMMBTA0119(1000P11000PD00050981)FROM BENONI STATION TAXI RANK LOAD, TURN LEFT INTO LURTON ROAD, TURN LEFT INTO LIVERPOOL ROAD, TURN RIGHT INTO HAPUR AVENUE, TURN LEFT INTO BUNYAN STREET, TURN RIGHT INTO N12, OFF-RAMP AND TURN LEFT INTO PUTFONTEIN ROAD DROP OFF AND LOAD, TURN LEFT INTO R51 DROP OFF AND LOAD, PROCEED STRAIGHT INTO DURANT ROAD DROP OFF AND LOAD, PROCEED STRAIGHT INTO MORGAN TEBATABA ROAD DROP OFF AND LOAD, PROCEED STRAIGHT INTO BARCELONA TAXI RANK DROP OFF AND LOAD AND RETURN BACK SAME ROUTE TO BENONI STATION TAXI RANK,
- 7.1.1.3 DAVEYTON MAIN TAXI RANK (Origin), OAKMORE STATION TAXI RANK (Destination) -GPEMMBTA0118(1000J21000J300050980)FROM DAVEYTON MAIN TAXI RANK LOAD, TURN RIGHT INTO EISELEN STREET, PROCEED STRAIGHT INTO HEALD STREET, TURN RIGHT INTO KINGSWAY ROAD, TURN RIGHT INTO R51, TURN LEFT INTO SPRINGS ROAD, PROCEED STRAIGHT AND TURN RIGHT INTO PRETORIA ROAD, TURN LEFT INTO PUTFONTEIN ROAD, TURN RIGHT INTO R23, TURN RIGHT INTO OLD PRETORIA ROAD, TURN LEFT INTO OAKMOOR STATION TAXI RANK DROP OFF AND LOAD AND RETURN BACK SAME ROUTE TO DAVEYTON MAIN TAXI RANK.
- 7.1.1.3 LAKESIDE TAXI RANK (Lake Side Mall) (Origin), DUNGENI (Daveyton) (Destination) -GPEMMBTA0102(1000P21383T900050992)FROM LAKESIDE MALL TAXI RANK LOAD, TURN LEFT INTO VOORTREKKER STREET, TURN LEFT INTO KEMPSTON STREET, TURN RIGHT INTO WILLSTEAD STREET, TURN LEFT INTO PRINCESS STREET, PROCEED STRAIGHT AND JOIN NEW MODDE ROAD, TURN LEFT INTO DAVEYTON ROAD, PROCEED STRAIGHT INTO HEALD STREET DROP OFF AND LOAD, PROCEED STRAIGHT INTO MATHEWSON STREET DROP OFF AND LOAD, PROCEED STRAIGHT INTO BRITS STREET DROP OFF AND LOAD, U-TURN AT MATHEWSON STREET, TURN LEFT INTO SEHOKO STREET DROP OFF AND LOAD, PROCEED STRAIGHT INTO THONGA STREET DROP OFF AND LOAD, TURN LEFT INTO DUNGENI STREET DROP OFF AND LOAD, U-TURN AT DUNGENI STREET, INTO EISELEN STREET DROP OFF AND LOAD AND RETURN BACK SAME ROUTE TO LAKESIDE TAXI RANK.
- 7.1.1.3 LAS VEGAS TAXI RANK (ETWATWA) (Origin), SPRINGS STATION MAIN TAXI RANK (Destination) -GPEMMBTA0124(1000PE1000OS00051000)FROM LASVEGAS TAXI RANK (ETHWATHWA) LOAD, TURN LEFT INTO EISELEN STREET, TURN RIGHT INTO R555, PROCEED STRAIGHT INTO PANSY STREET, PROCEED STRAIGHT INTO MAIN WELGEDACHT DROP OFF AND LOAD, TURN LEFT INTO R29 SPRINGS ROAD DROP OFF AND LOAD, TURN RIGHT INTO SECOND STREET DROP OFF AND LOAD, PROCEED STRAIGHT INTO SPRINGS STATION TAXI RANK DROP OFF AND LOAD AND RETURN BACK SAME ROUTE TO LASVEGAS TAXI RANK(ETHWATHWA).
- 7.1.1.4 DUNSWART STATION TAXI RANK (Origin), ATLAS TAXI RANK (Destination) -GPEMMBTA0123(1000P81000J400050998)FROM DUNSWART STATION TAXI RANK LOAD, TURN LEFT INTO COMMISIONER STREET, TURN RIGHT INTO MAIN REEF ROAD, TURN LEFT INTO EDWARD STREET DROP OFF AND LOAD, TURN RIGHT INTO SUNNYSIDE STREET DROP OFF AND LOAD, TURN RIGHT INTO LAKEFIELD ROAD DROP OFF AND LOAD, PROCEED STRAIGHT INTO MAIN REEF ROAD DROP OFF AND LOAD, TURN LEFT INTO FUELED STREET DROP OFF AND LOAD, PROCEED STRAIGHT INTO MERCURY STREET DROP OFF AND

LOAD, PROCEED STRAIGHT INTO ATLAS TAXI RANK DROP OFF AND LOAD AND RETURN BACK SAME ROUTE TO DUNSWART STATION TAXI RANK.

- 7.1.1.4 BENONI STATION TAXI RANK (Origin), OAKMOOR A (OAKMOOR STATION) (Destination) -GPEMMBTA0121(1000P11000J000050997)FROM BENONI STATION TAXI RANK LOAD, TURN LEFT INTO LURTON ROAD, TURN LEFT INTO LIVERPOOL ROAD, TURN RIGHT INTO HARPUR AVENUE, TURN LEFT INTO BUNYAN STREET, PROCEED STRAIGHT INTO GREAT NORTH ROAD, TURN RIGHT INTO HIGH ROAD, PROCEED STRAIGHT INTO R23, TURN RIGHT INTO WORTHS STREET, TURN LEFT INTO OAKMORE STATION TAXI RANK DROP OFF AND LOAD AND RETURN BACK SAME ROUTE TO BENONI STATION TAXI RANK.
- 7.1.1.4 BARCELONA TAXI RANK (Origin), RYNFIELD TEMPORARY ALLOCATED TAXI RANK (Destination) -GPEMMBTA0133(1000PD1203E900050994)FROM BARCELONA TAXI RANK LOAD, PROCEED STRAIGHT INTO MORGAN MTEBATEBA ROAD, PROCEED STRAIGHT INTO DURANT ROAD, PROCEED STRAIGHT INTO SPRINGS ROAD DROP OFF AND LOAD, TURN LEFT INTO PRETORIA ROAD DROP OFF AND LOAD, PROCEED STRAIGHT INTO HASSIE PARK IN RYNFIELD DROP OFF AND LOAD AND RETURN BACK SAME ROUTE TO BARCELONA TAXI RANK.
- 7.1.1.4 LAKESIDE TAXI RANK (Lake Side Mall) (Origin), SEYISO & EISELEN STREET TEMPORARY ALLOCATED TAXI RANK (DAVEYTON) (Destination) - GPEMMBTA0103(1384361A2UYM00050996)FROM TEMPORARY ALLOCATED TAXI RANK NEXT TO LAKESIDE MALL IN BENONI LOAD, TURN LEFT INTO VOORTREKKER STREET, TURN LEFT INTO KEMPSTON STREET, TURN RIGHT INTO WILLSTEAD STREET, TURN LEFT INTO PRINCESS STREET, PROCEED STRAIGHT AND JOIN NEW MODDER ROAD, TURN LEFT INTO DAVEYTON ROAD, PROCEED STRAIGHT INTO HEALD STREET DROP OFF AND LOAD, PROCEED STRAIGHT INTO MATHEWSON STREET DROP OFF AND LOAD, PROCEED STRAIGHT INTO PHASWANA STREET DROP OFF AND LOAD, PROCEED STREET INTO NGOMANE STREET DROP OFF AND LOAD.PROCEED STRAIGHT INTO MPISANE STREET DROP OFF AND LOAD, PROCEED STRAIGHT INTO TRAFFIC CIRCLE DROP OFF AND LOAD, PROCEED STRAIGHT INTO EISELEN STREEET DROP OFF AND LOAD, PROCEED STRAIGHT INTO DAVEYTON MALL TAXI RANK DROP OFF AND LOAD.PROCEED STRAIGHT INTO EISELEN AND DUNGENI STREET DROP OFF AND LOAD.PROCEED STRAIGHT INTO WESLEY, PROCEED STRAIGHT INTO GUMEDE STREET, PROCEED STRAIGHT INTO THITHA THEATRE DROP OFF AND LOAD, PROCEED STRAIGHT INTO TUTON STREET DROP OFF AND LOAD, PROCEED STRAIGHT INTO CATHOLIC CHURCH DROP OFF AND LOAD, PROCEED STRAIGHT INTO GUMBI STREET DROP OFF AND LOAD, PROCEEED STRAIGHT INTO KWA KHUMALO SHOP DROP OFF AND LOAD, PROCEED STRAIGHT INTO POLONY PASSAGE DROP OFF AND LOAD , PROCEED STRAIGHT INTO NKABINDE STREET DROP OFF AND LOAD.PROCEED STRAIGHT INTO BHEKUZULU AND EISELEN STREET DROP OFF AND LOAD.PROCEED STRAIGHT INTO INAMA STREET DROP OFF AND LOAD.PROCEED STRAIGHT INTO SEYISO AND EISELEN TEMPORARY ALLOCATED TAXI RANK DROP- OFF AND LOAD AND RETURN BACK SAME ROUTE TO LAKESIDE TAXI RANK.
- 7.1.1.4 ETWATWA EAST LASVEGAS TAXI RANK (Origin), BENONI TRAFFIC CIRCLE CORNER OF LIVERPOOL, BIRNMINGHAM & READING STREET (Destination) - GPEMMBTA0116(1000P81000XP00050977)FROM ETWATWA EAST LASVEGAS TAXI RANK LOAD,INTO EISELEN STREET,PROCEED STRAIGHT AND JOIN N12, OFF RAMP INTO MADIKIZELA STREET,TURN RIGHT INTO HOLLFONTEIN PROCEED STRAIGHT AND JOIN N12, OFF RAMP INTO SNAKE ROAD TURN RIGHT INTO NEW MODDER ROAD,PROCEED STRAIGHT AND JOIN MAPHILL ROAD DROP OFF AND LOAD, TURN LEFT INTO TOM JONES STREET DROP OFF AND LOAD,TURN RIGHT INTO HAPUR AVENUE DROP OFF AND LOAD, TURN LEFT INTO LIVERPOOL ROAD,TURN RIGHT INTO LURTON ROAD DROP OFF AND LOAD,TURN LEFT INTO BIRMINGHAM ROAD DROP OFF AND LOAD,PROCEED STRAIGHT INTO TRAFFIC CIRCLE AT BIRMINGHAM,LIVERPOOL AND READING DROP OFF AND LOAD AND RETURN BACK SAME ROUTE TO ETWATWA EAST LASVEGAS TAXI RANK.
- 7.1.1.4 DAVEYTON MAIN TAXI RANK (Origin), NORTHMEAD TAXI RANK (Destination) -GPEMMBTA0131(1205LB1000P500050976)FROM DAVEYTON TAXI RANK LOAD, PROCEED STRAIGHT INTO TURTON STREET, PROCEED STRAIGHT INTO LURRIE ROAD, TURN LEFT INTO KERK STREET, TURN LEFT INTO R51, TURN RIGHT INTO PUTFONTEIN ROAD, TURN RIGHT INTO N12, OFF RAMP INTO SNAKE ROAD, TURN RIGHT INTO PRETORIA ROAD, TURN LEFT INTO ELEVENTH STREET, TURN RIGHT INTO O'LERRYMEIL STREET, PROCEED STRAIGHT INTO STOCKROSS STREET, PROCEED STRAIGHT AND JOIN HANNEKOM STREET, PROCEED STRAIGHT INTO WEBB STREET DROP OFF AND LOAD, TURN RIGHT INTO GREAT NBORTH ROAD DROP OFF AND LOAD, TURN LEFT INTO HOSPITAL ROAD DROP OFF AND LOAD, TURN LEFT INTO NORTHMEAD TAXI RANK DROP OFF AND LOAD AND RETURN BACK SAME ROUTE TO DAVEYTON TAXI RANK.
- 7.1.1.4 BENONI STATION TAXI RANK (Origin), PRETORIA BOSMAN STATION TAXI RANK (Destination) -GPEMMBTA0114(1000P71000L810050975)FROM BENONI STATION TAXI RANK LOAD, PROCEED STRAIGHT INTO LURTON ROAD, TURN LEFT INTO LIVERPOOL STREET, TURN RIGHT INTO HARPUR AVENUE, TURN LEFT INTO BUNYAN STREET, PROCEED STRAIGHT AND JOIN GREAT NORTH ROAD, TURN RIGHT INTO HIGH ROAD, PROCEED STRAIGHT AND JOIN R25 (OLIFANTS ROAD) TURN RIGHT INTO FREEWAY R21, PROCEED STRAIGHT INTO MANDELA DRIVE, TURN LEFT INTO BOSMAN STREET, PROCEED STRAIGHT INTO BOSMAN STATION TAXI RANK DROP OFF AND LOAD AND RETURN BACK SAME ROUTE TO BENONI TAXI RANK.
- 7.1.1.4 DAVEYTON MAIN TAXI RANK (Origin), DUNSWART STATION TAXI RANK (Destination) -GPEMMBTA0112(1000XP1000P800050972)FROM DAVEYTON MAIN TAXI RANK LOAD, PROCEED STRAIGHT INTO

EISELEN STREET, PROCEED STRAIGHT AND JOIN HEALD STREET, PROCEED STRAIGHT INTO DAVEYTON ROAD, TURN RIGHT INTO NEW MODDER ROAD, PROCEED STRAIGHT AND JOIN AMPHILL AVENUE, PROCEED STRAIGHT AND JOIN MAIN REEF ROAD, TURN LEFT INTO COMMISSIONER STREET, TURN RIGHT INTO DUNSWART TAXI RANK DROP OFF AND LOAD AND RETURN BACK SAME ROUTE TO DAVEYTON MAIN TAXI RANK.

- 7.1.1.4 BENONI STATION TAXI RANK (Origin), DAVEYTON MAIN TAXI RANK (Destination) -GPEMMBTA0113(1000XP1001FJ10050974)FROM BENONI STATION TAXI RANK LOAD, TURN LEFT INTO LIVERPOOL ROAD, TURN RIGHT INTO HARPER AVENUE, TURN RIGHT INTO VOORTREKKER STREET, TURN LEFT INTO SNAKE ROAD, TURN RIGHT INTO MAIN REEF ROAD, TURN LEFT INTO DAVEYTON ROAD, PROCEED STRAIGHT AND JOIN HEALD STREET, PROCEED STRAIGHT INTO PHASWANE STREET DROP OFF AND LOAD, PROCEED STRAIGHT INTO NGOMANE STREET DROP OFF AND LOAD, PROCEED STRAIGHT INTO DUNGENI STREET DROP OFF AND LOAD, PROCEED STRAIGHT INTO SEHOKO STREET DROP OFF AND LOAD, PROCEED STRAIGHT INTO MOCKE STREET DROP OFF AND LOAD, PROCEED STRAIGHT INTO RAMZA STREET DROP OFF AND LOAD, PROCEED STRAIGHT INTO SEHOKO STREET DROP OFF AND LOAD, PROCEED STRAIGHT INTO MOCKE STREET DROP OFF AND LOAD, PROCEED STRAIGHT INTO RAMZA STREET DROP OFF AND LOAD, PROCEED STRAIGHT INTO ITHONGA STREET DROP OFF AND LOAD, PROCEED STRAIGHT INTO ISIGALO STREET DROP OFF AND LOAD, PROCEED STRAIGHT INTO GUMEDE STREET DROP OFF AND LOAD, PROCEED STRAIGHT INTO TURTON STREET DROP OFF AND LOAD, PROCEED STRAIGHT INTO MOLOKO STREET DROP OFF AND LOAD, PROCEED STRAIGHT INTO EISELEN STREET DROP OFF AND LOAD, TURN LEFT INTO SEYISO STREET, TURN RIGHT INTO MOLOKO STREET, TURN RIGHT INTO INAMA STREET, TURN LEFT INTO EISELEN STREET, PROCEED STRAIGHT INTO DAVEYTON MAIN TAXI RANK DROP OFF AND LOAD AND RETURN BACK SAME ROUTE TO BENONI STATION TAXI RANK.
- 7.1.1.4 BENONI MARKET TAXI RANK (Origin), MAMKELI STREET TEMPORARY ALLOCATED TAXI RANK (WATTVILLE) (Destination) - GPEMMBTA0115(1000XP1000P100050973)FROM BENONI MARKET TAXI RANK LOAD,TURN RIGHT INTO LURTON ROAD,TURN LEFT INTO BIRMINGHAM ROAD, TURN RIGHT INTO READING ROAD,PROCEED STRAIGHT AND JOIN MABUYA STREET DROP OFF AND LOAD,TURN LEFT INTO DUBE STREET DROP OFF AND LOAD,PROCEED STRAIGHT AND TURN RIGHT INTO XABA STREET DROP OFF AND LOAD,PROCEED STRAIGHT INTO MAMKELI STREET DROP OFF AND LOAD AND RETURN BACK SAME ROUTE TO BENONI MARKET TAXI RANK.
- 7.1.1.5 BARCELONA TAXI RANK (Origin), DUNSWART STATION TAXI RANK (Destination) -GPEMMBTA0111(1000P81000J100050971)FROM BARCELONA TAXI RANK LOAD, PROCEED STRAIGHT INTO ETWATWA WEST TAXI RANK LOAD,PROCEED STRAIGHT INTO KOPIE MOTEBANG AVENUE,TURN RIGHT INTO HOLLFONTEIN ROAD,TURN RIGHT INTO N12,OFF RAMP INTO ATLAS ROAD, TURN RIGHT INTO COMMISIONER STREET,PROCEED STRAIGHT INTO DUNSWARD STATION TAXI RANK DROP OFF AND LOAD AND RETURN BACK SAME ROUTE TO BARCELONA TAXI RANK.
- 7.1.1.5 BENONI STATION TAXI RANK (Origin), Kwamhlanga (Kwamahlanga) (Destination) -GPEMM(BTALD)0101(1000P18201D610198778)FROM BENONI STATION TAXI RANK LOAD,PROCEED STRAIGHT INTO LUTON ROAD,TURN LEFT INTO LIVERPOOL ROAD,TURN RIGHT INTO HARPUR AVENUE,TURN RIGHT INTO VOORTREKKER STREET,TURN LEFT INTO RANGEVIEW ROAD,PROCEED STRAIGHT AND JOIN SNAKE ROAD,PROCEED STRAIGHT AND JOIN PRETORIA ROAD,PROCEED STRAIGHT AND JOIN R25,BAPSFONTEIN ROAD,TURN LEFT INTO R568,PROCEED STRAIGHT INTO EKANGALA DROP OFF ALONG THE ROUTE,PROCEED STRAIGHT INTO KWAMHLANGA DROP OFF ALONG THE ROUTE, PROCEED STRAIGHT AND TURN RIGHT INTO KWA MHLANGA TAXI RANK DROP OFF AND LOAD AND RETURN BACK SAME ROUTE TO BENONI STATION TAXI RANK.
- 7.1.1.5 Daveyton Central (Daveyton Central) (Origin), Umtata Main Rank (Destination) -GPEMM(BTALD)0120(1000P830014B10198779)FROM DAVEYTON CBD TAXI RANK LOAD, TURN RIGHT INTO EISELEN STREET, PROCEED STRAIGHT INTO HEALD STREET, TURN RIGHT INTO KINGSWAY ROAD, TURN LEFT INTO PAUL KRUGER ROAD R51, TURN RIGHT INTO N12, TURN LEFT INTO N1, TURN RIGHT INTO 12, PROCEED STRAIGHT AND PASS THE FOLLOWING TOWNS SASOL, KROONSTAD, VENTERSBURG, WYNBURG, BLOEMFONTEIN, RIEDERSBURG, SMITHFIELD, ROUXVILLE, PROCEED STRAIGHT INTO ALIWAL NORTH, DROP OFF, PROCEED STRAIGHT INTO JAMESTOWN DROP OFF, PROCEED STRAIGHT INTO DODRECHT DROP OFF, PROCEED STRAIGHT INTO INDWE DROP OFF, PROCEED STRAIGHT INTO ELLIOT DROP OFF, PROCEED STRAIGHT INTO CALA DROP OFF, PROCEED STRAIGHT INTO ENGCOBO, DROP OFF, PROCEED STRAIGHT INTO UMTATA EAGLES TEMPORARY ALLOCATED TAXI RANK, DROP OFF AND LOD AND RETURN BACK SAME ROUTE TO DAVEYTON CBD TAXI RANK.
- 7.1.1.5 BENONI STATION TAXI RANK (Origin), Polokwane Indian Centre Taxi rank (Destination) -GPEMM(BTA-LD)0137(1000P150023G10198710)BENONI STATION TAXI RANK TO POLOKWANE TAXI RANK FROM BENONI STATION TAXI RANK LOAD,TURN RIGHT INTO LUTON ROAD,TURN LEFT INTO LIVERPOOL STREET,TURN RIGHT INTO HARPUR STREET,TURN LEFT INTO BUNYAN STREET,PROCEED STRAIGHT AND JOIN GREAT NORTH,TURN RIGHT INTO HIGH ROAD,PROCEED STRAIGHT AND JOIN R23,TURN RIGHT INTO R21,OFF RAMP INTO NI NORTH,TURN LEFT INTO R101,PROCEED STRAIGHT AND PASS NABOOMSPRUIT,POTGIETERRUS,PROCEED STRAIGHT WITH R101, PROCEED STRAIGHT INTO POLOKWANE TOWNLANDS,TURN RIGHT INTO POLOKWANE TAXI RANK DROP OFF AND LOAD AND RETURN BACK SAME ROUTE TO BENONI STATION TAXI RANK.

- 7.1.1.5 Benoni Taxi Rank (Origin), Leporogong(Lebowakgomo) (Lepelle-Nkumpi Rural) (Destination) -GPEMM(BTALD)0138B(1000XP520ALB10198777)FROM BENONI STATION TAXI RANK LOAD,ITURN LEFT INTO LUTON ROAD,TURN LEFT INTO LIVERPOOL ROAD, TURN RIGHT INTO HAPUR AVENUE,TURN LEFT INTO BUNYAN STREET,PROCEED STRAIGHT AND JOIN GREAT NORTH, TURN RIGHT INTO HIGH ROAD,TURN RIGHT INTO R21,OFF-RAMP AND TURN RIGHT INTO N1, OFF-RAMP AND TURN RIGHT INTO SETTLERS, PROCEED STRAIGHT AND PASS ROADTAN, ZEBEDIELA, GROOTHOEK, TURN RIGHT TO LEBOWA-KGOMO, HABAKUK CHIKOANE TAXI RANK DROP OFF AND LOAD AND RETURN BACK SAME ROUTE TO BENONI STATION TAXI RANK.
- 7.1.1.5 Daveyton Central (Daveyton Central) (Origin), Umtata Main Rank (Destination) -GPEMM(BTALD)0120A1(1000P830014B10198780)FROM DAVEYTON CBD TAXI RANK LOAD, TURN RIGHT INTO EISELEN STREET, PROCEED STRAIGHT INTO HEADLD STREET, TURN RIGHT INTO KINGSWAY ROAD, TURN LEFT INTO PAUL KRUGER ROAD R51, TURN RIGHT INTO N12, PROCEED STRAIGHT AND PASS HEIDELBURG, VILLIERS, WARDEN, HARRY SMITH, ESCOURT, MOOI RIVER, HOWICK, OFF RAMP INTO R99, TURN RIGHT INTO PIETERMARITZBURG, PROCEED STRAIGHT AMND PASS THE FOLLWING TOWNS RICHMOND, IXOPO, DROP OFF, PROCEED STRAIGHT AINOT UM, ZIMKHULU TAXI RANK DROP OFF, PROCEED STRAIGHT INTO KOKSTAD, DROP OFF, PROCEED STRAIGHT INTO MOUNT AYLIFF, DROP OFF, PROCEED STRAIGHT INTO MOUNT FRERE, DROP OFF, PROCEED STRAIGHT INTO QUMBU DROP OFF, PROCEED STRAIGHT INTO TSOLO DROP OFF, PROCEED STRAIGHT AND TURN RIGHT INTO MADEIRA STREET INTO EAGLES STREET TEMPORARY ALLOCATED TAXI RANK AND RETUIRN BACK SAME ROUTE TO DAVEYTTON CBD TAXI RANK.
- 7.1.1.5 Daveyton Central (Daveyton Central) (Origin), Bushbuckridge (Bushbuckridge Rural) (Destination) -GPEMM(BTALD)0144(1000P8820AMP10198781)FROM DAVEYTON CBD TAXI RANK LOAD ,TURN RIGHT INTO EISELEN STREET,PROCEED STRAIGHT AND JOIN HEALD STREET, TURN RIGHT INTO KINGSWAY STREET, TURN LEFT INTO PAUL KRUGER ROAD R51, TURN LEFT INTO N12 WITBANK, PROCEED STRAIGHT AND JOIN N4,TURN LEFT INTO R40 WHITE RIVER,DROP OFF ALONG THE ROUTE,PROCEED STRAIGHT WITH R40 TO HAZYVIEW DROP OFF,PROCEED STRAIGHT INTO PAULIAN DRO OFF,PROCEED STRAIGHT WITH R40 TO BUSHBUCKRIDGE TAXI RANK DROP OFF AND LOAD AND RETURN BACK SAME ROUTE TO DAVEYTON CBD TAXI RANK.
- 7.1.1.5 DAVEYTON CENTRAL TAXI RANK (Origin), KING WILLIAMSTOWN TAXI RANK (Destination) -GPEMM(BTALD)1121(1001JU10024Q00198871)FROM DAVEYTON CBD TAXI RANK LOAD,TURN RIGHT INTO EISELEN STREET, PROCEED STRAIGHT INTO HEADLD STREET,TURN RIGHT INTO KINGSWAY ROAD,TURN LEFT INTO PAUL KRUGER ROAD R51, TURN LEFT INTO N1, TURN RIGHT INTO 12, PROCEED STRAIGHT AND PASS THE FOLLOWING TOWNS :SASOL, KROONSTAD, VENTERSBURG,WYNBURG,BLOEMFONTEIN, RIEDERSBURG,SMITHFIELD,ROUXVILLE,PROCEED STRAIGHT INTO ALIWAL NORTH, DROP OFF,PROCEED STRAIGHT INTO JAMESTOWN DROP OFF,PROCEED STRAIGHT INTO QUEENSTOWN DROP OFF,PROCEED STRAIGHT INTO CATHCART DROP OFF,PROCEED STRAIGHT INTO STUTTERHEIM DROP OFF,PROCEED STRAIGHT AND TURN RIGHT INTO R46,PROCEED STRAIGHT INTO KING WILLIAM STOWN, INTO KING WILLIAMSTOWN TAXI RANK DROP OFF AND LOAD AND RETURN BACK SAME ROUTE TO DAVEYTON CBD TAXI RANK.
- 7.1.1.5 DAVEYTON MAIN TAXI RANK (Origin), Graskop (Graskop) (Destination) -GPEMM(BTALD)0159(1001K08200XO10225148)FROM DAVEYTON TAXI RANK TO MATIBIDI TAXI RANK.

## FORWARD JOURNEY:

FROM DAVEYTON MAIN TAXI RANK, DAVEYTON, DISTRICT BENONI IN EKURHULENI METROPOLITAN MUNICIPALITY AT GAUTENG PROVINCE, PROCEED TO HEALD STREET, TURN LEFT INTO KINGSWAY AND CONTINUE WITH KINGSWAY TO THE R22 ON-RAMP. PROCEED ALONG THE R22 TO WITBANK WHERE THE R22 BECOMES THE N4. CONTINUE ON THE N4 VIA MIDDLEBURG TO BELFAST. AT BELFAST TURN ONTO THE R540 TO LYDENBURG AT LYDENBURG TURN ONTO THE R36 AND TRAVEL VIA OHRIGSTAD TO MOGABA WHERETHE VEHILCE WILL TURN ONTO R532 AND TRAVEL TO 96 MATIBIDI LOCATION, SITUATED ON ELANDSFONTEIN 435, DISTRUCT PLIGRIMS REST IN MPUMALANGA PROVINCE.

## **RETURN JOURNEY:**

FROM 96 MATIBIDI LOCATION, SITUATED ON ELANDSFONTEIN 435 DISTRICT PILGRIMS REST, THE VEHICLE WILL TRAVEL ALONG R532 TO MOGABA AND THEN TURN ONTO THE R36 AND TRAVEL VIA OHRIGSTAD TO LYDENBURG AT LYDENBURG THE VEHICLE WILL TURN ONTO THE R540 AND TRAVEL TO BELFAST AT BELFAST CONTINUE ON THE N4 VIA MIDDLEBURG PROCEED ALONG N4 TO WITBANK WHERE THE N4 BECOMES THE R22 TAKE THE R22 OFF-RAMP AND TRAVEL TO KINGSWAY AND CONTINUE WITH KINGSWAY TURNING RIGHT INTO HEALD STREET AND PROCEED TO DAVEYTON MAIN TAXI RANK, DAVEYTON DISTRICT BENONI AT EKURHULENI METROPOLITAN MUNICIPALITY IN GAUTENG PROVINCE.

7.1.1.5 BENONI STATION TAXI RANK (Origin), Piet Retief (Piet Retief) (Destination) -GPEMM(BTALD)0141(1000P18201I410198861)FROM BENONI STATION TAXI RANK LOAD, TURN LEFT INTO LUTON ROAD, TURN RIGHT INTO LIVERPOOL ROAD, TURN LEFT INTO LANCASTER ROAD,TURN LEFT INTO R23,TURN RIGHT INTO MAIN REEF ROAD, TURN RIGHT INTO R51,TURN LEFT INTO FOURTH STREET,TURN LEFT INTO R29,ERMELO ROAD,PROCEED STRAIGHT AND PASS BETHAL N17,PROCEED STRAIGHT INTO ERMELLO R29,PROCEED STRAIGHT AND TURN RIGHT INTO PIET RETIEF, TURN RIGHT INTO VOORTREKKER STREET INTO PIET RETIEF TAXI RANK DROP OFF AND LOAD AND RETURN BACK SAME ROUTE TO BENONI STATION TAXI RANK.

- 7.1.1.6 DUNSWART STATION TAXI RANK (Origin), Dennilton (Greater Groblersdal Rural) (Destination) -GPEMM(BTALD)0145(1001JS5200UX10198863)FROM DUNSWART STATION TAXI RANK LOAD, TURN LEFT INTO COMMISIONER STREET,TURN RIGHT INTO MAIN REEF,PROCEED STRAIGHT INTO PRINCESS, PROCEED STRAIGHT AND JOIN NEW MODDER ROAD,TURN LEFT INTO SNAKE ROAD,INTO PRETORIA ROAD, PROCEED STRAIGHT INTO R25 (BAPSFONTEIN),PROCEED STRAIGHT AND PASS BRONKHORSTPRUIT,PROCEED STRAIGHT AND PASS VERENA DROP OFF ALONG THE ROUTE,PROCEED STRAIGHT INTO DENNILTON, TURN RIGHT INTO DENNILTON TAXI RANK DROP OFF AND LOAD AND RETURN SAME ROUTE TO DUNSWART STATION AXI RANK.
- 7.1.1.6 BENONI STATION TAXI RANK (Origin), Jane Furse Taxi rank(Ngwaritsi) (Destination) -GPEMM(BTALD)0143(1000P15000ZM10198782)FROM BENONI STATION RAXI RANK LOAD TURN LEFT INOT LUTON ROAD TURN RIGHT INTO LIVERPOOL ROAD TURN LEFT IOHARPUR STREET TURN RIGHT INO VOORTREEKEER TURN LEFT IO SNAKE ROAD PROCEED STRAIGHT ADNJOIN PRETORIA ROAD PROCEED STRAIGHT INO BAPSFONTEIN R25 PROCEED STRAIGHT INTO BRONKHORSTSPRUIT PROCEES INO DENNILTON PROCEED STRAIGHT INO GROBLESDAL PROCEED INTO STRAIGHT INO MOTETEMA PROCEED STRAIGHT INO TEFELKOP PROCEED STRAIGHT INTO MOSTERLOOS PROCEED STRAIGHT INO VLEISBOOM (MALAITA) PROCEED STRAIGHT INO NEBO PROCEED STRAIGHT INO GLENCOWIE PROCEED STRAIGHT INTO JANE FURSE TAXI RANK DROP OFF AND LOAD AND RETURN BACK SME ROUTE TO BENONI STATION TAXI RANK. KRUGER ROAD R51 TURN LEFT INTO N12 WITBANK PROCEED STRAIGHT AND JOIN N4 TURN LEFT INTO R40 WHIT RIVER DROP OFF ALONG THE ROUTE PROCEED STRAIGHT WITH R40 TO HAZYVIEW DROP OFF PROCEED STRAIGHT INO PAULIAN DROP OFF PROCEED STRAIGHT WITH R40 TO RETURN BACK SAME ROUTE TO DAVEYTON CBD TAXI RANK.
- 7.1.1.6 Daveyton Central (Daveyton Central) (Origin), Burgersfort Taxi Rank (Destination) -GPEMM(BTALD)0147(1000P85000ZA10198850)FROM DAVEYTON CBD TAXI RANK LOAD ,TURN RIGHT INTO EISELEN STREET,PROCEED STRAIGHT AND JOIN HEALD STREET, TURN RIGHT INTO KINGSWAY STREET, TURN LEFT INTO PAUL KRUGER ROAD R51, TURN LEFT INTO N12 WITBANK, PROCEED STRAIGHT AND JOIN N4,PROCEED STRAIGHT AND PASS TOLL GATE,TURN LEFT INTO VAN DYKSDRIFT,TURN RIGHT INTO HOSPITAL ROAD,PROCEED STRAIGHT INTO CHURCH STREET,TURN RIGHT INTO COWAN NTULI STREET,TURN LEFT INTO MEYER STREET,PROCEED STRAIGHT INTO R555,PROCEED STRAIGHT AND PASS STEELPOORT, TURN RIGHT INTO R555,TURN LEFT INTO BURGESFORT TAXI RANK DROP OFF AND LOAD AND RETURN BACK SAME ROUTE TO DAVEYTON CBD TAXI RANK.
- 7.1.1.6 DUNSWART STATION TAXI RANK (Origin), SIYABUSWA TAXI RANK (Destination) -GPEMM(BTALD)0166(1001JS10024O10198864)FROM DUNSWART STATION TAXI RANK LOAD, TURN LEFT COMMISSIONER STREET, TURN RIGHT INTO MAIN REEF ROAD PROCEED STRAIGHT AND JOIN PRINCESS AVENUE, PROCEED STRAIGHT AND JOIN NEW MODDER ROAD,TURN LEFT INTO SNAKE ROAD,PROCEED STRAIGHT AND JOIN PRETORIA ROAD, PROCEED STRAIGHT AND JOIN BAPSFONTAIN R25, TURN LEFT INTO EKANDUSTRIA R568,PROCEED STRAIGHT AND PASS KWA-MHLANGA, PROCEED STRAIGHT AND PASS VAALBANK TURN RIGHT INTO MAPHOHLA INTO SIYABUSWA TAXI RANK DROP OFF AND LOAD AND RETURN BACK SAME ROUTE TO DUNSWART STATION TAXI RANK.
- 7.1.1.6 BENONI STATION TAXI RANK (Origin), Groblersdal (Groblersdal) (Destination) -GPEMM(BTALD)0169(1000P15201NM10198865)FROM BENONI STATION TAXI RANK LOAD, TURN LEFT INTO LUTON ROAD, TURN LEFT INTO LIVERPOOL ROAD, TURN RIGHT INTO HARPUR AVENUE, TURN RIGHT INTO VOORTREKKER STREET, TURN LEFT INTO R23, PROCEED STRAIGHT AND JOIN SNAKE ROAD, PROCEED STRAIGHT AND JOIN PRETORIA ROAD R25 (BAPSFONTEIN), PROCEED STRAIGHT AND PASS BRONKHORSPRUIT, PAS VERENA, PROCEED STRAIGHT AND PASS DENNILTON .TURNRIGHTITNO R25, PROCEED STRAIGHT AND JOIN VAN RIEBEECK STREET, TURN RIGHT INTO VOORTREKKER STREET, TURN LEFT INTO KLIP STREET INTO GROBLERSDAL TAXI RANK DROP OFF AND LOAD AND RETURN BACK SAME ROUTE TO BENONI STATION TAXI RANK.
- 7.1.1.6 BENONI STATION TAXI RANK (Origin), Vryheid Taxi Rank (Destination) -GPEMM(BTALD)1133(1000P12001A410198868)BENONI STATION TAXI RANK VRYHEID TAXI RANK FROM BENONI STATION TAXI RANK LOAD,TURN RIGHT INTO LUTON ROAD, TURN RIGHT INTO LIVERPOOL STREET,

TURN LEFT INTO LANCASTER ROAD, TURN RIGHT INTO R23 HEIDELBURG ROAD, TURN LEFT INTO N3, TURN LEFT INTO R23, PROCEED STRAIGHT INTO BALFOUR ROAD, PROCEED STRAIGHT INTO STANDERTON, TURN RIGHT INTO WALTER SISULU DRIVE, TURN LEFT INTO DR. NELSON MANDELA DRIVE, RETURN BACK TO R23, PROCEED STRAIGHT INTO DAN PIENAAR STREET IN VOLKRUST, TURN LEFT INTO JOUBERT STREET, TURN RIGHT INTO LAINGSNEK STREET, PROCEED STRAIGHT INTO N11, PROCEED STRAIGHT AND TURN RIGHT INTO ALLEN STREET IN NEW CASTLE, INTO NEWCASTLE TAXI RANK DROP OFF, TURN LEFT INTO ALLEN STREET, PROCEED STRAIGHT AND JOIN N11, PROCEED STRAIGHT AND TURN LEFT INTO R621, PROCEED STRAIGHT INTO KARREL LANDMAN STREET, TURN LEFT INTO VICTORIA STREET, INTO R621, PROCEED STRAIGHT INTO KARREL LANDMAN STREET, TURN LEFT INTO VICTORIA STREET, INTO MARTEL TAXI RANK DROP OFF, PROCEED STRAIGHT INTO KARREL LANDMAN STREET, TURN LEFT INTO VICTORIA STREET, INTO MARTINIC MARK DROP OFF, PROCEED STRAIGHT INTO CHURH STREET, TURNLEFT INTO VICTORIA STREET, NTO STRAIGHT INTO CHURH STREET, TURNLEFT INTO VRYHEID TAXI RANK DROP OFF, AND LOAD AND RETURN BACK SAME ROUTE TO BENONI STATION TAXI RANK.

7.1.1.6 DAVEYTON CENTRAL TAXI RANK (Origin), Ermelo (Ermelo) (Destination) -GPEMM(BTALD)0140(1001JU82026010198869)FROM DAVEYTON CBD TAXI RANK LOAD,TURN RIGHT INTO EISELEN STREET,PROCEED STRAIGHT AND JOIN HEALD STREET, TURN RIGHT KINGSWAY ROAD, TURN LEFT INTO PAUL KRUGER ROAD R51,TURN LEFT INTO FOURTH STREET, TURN LEFT INTO ERMELO ROAD R29 ,PROCEED STRAIGHT AND PASS BETHAL N17 ,PROCEED STRAIGHT AND TURN RIGHT INTO ERMELO TAXI RANK DROP OFF AND LOAD AND RETURN BACK SAME ROUTE TO DAVEYTON CBD TAXI RANK.

1) AOGPGP0125482 2) SIPHIWE EUNICE MTHETHWA 7 7509190314081	3) 2889 TITANIUM EXTENSION 21 N, CLAYVILLE, OLIFANTFONTEIN, 1666 BIRCHLEIGH OAKMOOR TAXI ASSOCIATION
<ul><li>4) not available New OL</li><li>6)</li></ul>	5) 1 x 15 (Seating) Gazette Number: EKU - New App 31 (10 Sep 2018)

7.1.) Proposed List of Routes

7.1.1.) Minibus taxi-type service

7.1.1.1. OAKMOOR EAST TAXI RANK (Origin), BENONI STATION TAXI RANK (Destination) -GPEMMOCTS1803A1(1001K41000P100051794)FROM OAKMOOR EAST TAXI RANK LOAD, TURN RIGHT INTO PRETORIA ROAD, PROCEED AND TURN RIGHT INTO R23 PASS WILLOWPARK DROP OFF AND LOAD, PROCEED STRAIGHT AND JOIN HIGH ROAD,AND TURN LEFT INTO GREAT NORTH ROAD DROP OFF AND LOAD, PROCEED STRAIGHT UNTIL TOM JONES STREET ALONG THE ROUTE DROP OFF AND LOAD, PROCEED AND TURN RIGHT INTO HARPUR STREET DROP OFF AND LOAD, TURN LEFT INTO LIVERPOOL STREET DROP OFF AND LOAD, TURN RIGHT INTO LUTOL STREET DROP OFF AND LOAD, TURN RIGHT INTO BENONI TAXI RANK DROP OFF AND LOAD.

IN RETURN: FROM BENONI TAXI RANK, TURN LEFT INTO LUTOL STREET, TURN LEFT INTO LIVERPOOL STREET, TURN RIGHT INTO HARPUR AVENUE, TURN LEFT INTO BUNYAN STREET, PROCEED AND JOIN GREAT NORTH ALONG THE ROUTE LOAD PROCEED STRAIGHT AND JOIN DANN ROAD DROP OFF AND LOAD, PROCEED AND TURN LEFT INTO VELD STREET,TURN RIGHT INTO VLEI STREET ALONG THE ROUTE DROP OFF AND LOAD, TURN RIGHT INTO PRETORIA ROAD DROP OFF AND LOAD, PROCEED STRAIGHT INTO OAKMOOR EAST TAXI RANK.

- 7.1.1.2. OAKMOOR EAST TAXI RANK (Origin), ACCONHOEK TAXI RANK (MPUMALANGA) (Destination) -GPEMMOCTS1806(1000J01000PZ10051792)FROM OAKMOOR EAST TAXI RANK LOAD, TURN RIGHT INTO PRETORIA ROAD, PROCEED AND TURN LEFT INTO R25 PROCEED UNTIL T-JUNCTION TURN RIGHT INTO R50 ALONG THE ROUTE DROP OFF AND LOAD, PROCEED UNTIL BAPSFONTEIN CORNER R25 AND R50, TURN LEFT INTO R25 PROCEED STRAIGHT ALONG THE ROUTE DROP OFF AND LOAD, PROCEED UNTIL FOURWAYS STOP AND TURN LEFT CHURCH STREET TURN RIGHT INTO LANHAM PROCEED AND TURN LEFT INTO KORT STREET INTO BRONKHOURSPRUIT TAXI RANK DROP OFF AND LOAD AND RETURN BACK THE SAME ROUTE TO OAKMOOR EAST TAXI RANK.
- 7.1.1.3. BIRCHLEIGH TAXI RANK (Origin), VILLAGE CORNER ZUURFONTEIN ROAD AND ORANGE RIVER ROAD TEMPORARY ALLOCATED TAXI RANK (Destination) - GPEMM(MATA)1602A2(1001TC1001TB00054569)FROM BIRCHLEIGH TAXI RANK LOAD, TURN RIGHT INTO MATUMI STREET, TURN LEFT INTO UITSTERHOUT STREET, PROCEED STRAIGHT AND TURN LEFT INTO P91 DROP OFF AND LOAD, TURN RIGHT INTO MOOIRIVER STREET DROP OFF AND LOAD TURN RIGHT INTO JAMESWRIGHT STREET DROP OFF AND LOAD, TURN RIGHT INTO QUEENTAS VAN DER WALT STREET DROP OFF AND LOAD, PROCEED AND TURN RIGHT INTO TENKWA STREET DROP OFF AND LOAD, TURN LEFT INTO MOOIFONTEIN STREET DROP OFF AND LOAD, TURN RIGHT INTO STRYDOM STREET DROP OFF AND LOAD, TURN RIGHT INTO GETRUDE STREET DROP OFF AND LOAD, TURN LEFT INTO LYDIA STREET DROP OFF AND LOAD, TURN LEFT INTO HERMO STREET DROP OFF AND LOAD, TURN RIGHT INTO EMBRAN STREET DROP OFF AND LOAD, TURN RIGHT INTO PONGOLA RIVER STREET DROP OFF AND LOAD, TURN RIGHT INTO TOTALDAUIF STREET DROP OFF AND LOAD, PROCEED AND

JOIN KROMBERG STREET DROP OFF AND LOAD, TURN RIGHT INTO PONGOLA STREET DROP OFF AND LOAD, TURN LEFT INTO KWARTEL STREET DROP OFF AND LOAD TURN RIGHT INTO BERGRIVER STREET DROP OFF AND LOAD, TURN LEFT INTO ORANGE RIVER ROAD DROP OFF AND LOAD, TURN LEFT INTO VILLAGE CORNER ZUURFONTEIN ROAD AND ORANGER RIVER ROAD TEMPORARY ALLOCATED TAXI RANK DROP OFF AND LOAD, RETURN BACK THE SAME ROUTE TO BIRCHLEIGH TAXI RANK.

- 7.1.1.4. BIRCHLEIGH TAXI RANK (Origin), VILLAGE CORNER ZUURFONTEIN ROAD AND ORANGE RIVER ROAD TEMPORARY ALLOCATED TAXI RANK (Destination) - GPEMM(MATA)1602(1001TC1001TB00054565)FROM BIRCHLEIGH TAXI RANK LOAD, TURN RIGHT INTO MATUMI STREET, TURN LEFT INTO UITSTERHOUT STREET, PROCEED STRAIGHT AND TURN LEFT INTO P91 DROP OFF AND LOAD, TURN RIGHT INTO MOOIRIVER STREET DROP OFF AND LOAD, PROCEED STRAIGHT AND TURN LEFT INTO PONGOLA DRIVE DROP OFF AND LOAD, TURN RIGHT INTO NAMAKWADUIF STREET DROP OFF AND LOAD, TURN LEFT INTO KROMBERG STREET DROP OFF AND LOAD, TURN RIGHT INTO WATERTRAPER STREET DROP OFF AND LOAD, TURN RIGHT INTO PIET MEVROU STREET DROP OFF AND LOAD, PROCEED AND TURN RIGHT INTO PIET MEVROU STREET DROP OFF AND LOAD, PROCEED AND TURN RIGHT INTO STREET DROP OFF AND LOAD, TURN RIGHT INTO ISIMOK STREET DROP OFF AND LOAD, RETURN BACK THE SAME ROUTE UNTIL PIET MEVROU STREET, PROCEED AND TURN RIGHT INTO GERANUIM STREET DROP OFF AND LOAD, TURN LEFT INTO KWARTEL STREET DROP OFF AND LOAD, PROCEED AND TURN RIGHT INTO BERGRIVIER STREET DROP OFF AND LOAD, TURN LEFT INTO GERANUIM STREET DROP OFF AND LOAD, TURN LEFT INTO KWARTEL STREET DROP OFF AND LOAD, PROCEED AND TURN RIGHT INTO BERGRIVIER STREET DROP OFF AND LOAD, TURN LEFT INTO ORANGE RIVER ROAD PROCEED TO VILLAGE CORNER ZUURFONTEIN ROAD AND ORANGE ROAD TEMPORARY ALLOCATED TAXI RANK.
- 7.1.1.5. NORKEM PARK SHOPPING CENTRE TEMPORARY ALLOCATD TAXI RANK (Origin), KEMPTON PARK TEMPORARY ALLOCATED TAXI RANK (Destination) GPEMM(MATA)1603(1001TD1001NH00054566)FROM NORKEM PARK SHOPPING CENTRE TEMPORARY ALLOCATED TAXI RANK LOAD, PROCEED INTO JAMES STREET, TURN RIGHT INTO QUINTUS VAN DER WALT STREET, TURN RIGHT INTO TENKWA STREET TURN LEFT MOOI FONTEIN ROAD DROP OFF AND LOAD, TURN RIGHT INTO STRYDOM ROAD, JOIN EMBREN STREET, TURN RIGHT INTO GETRUDE STREET, TURN LEFT INTO HERNOU STREET, TURN RIGHT INTO EMBEREN STREET TURN RIGHT INTO PONGOLA ROAD, TURN RIGHT INTO TOTAL DAVE,PROCEED STRIGHT TO KROMBERG STREET, TURN RIGHT INTO PONGOLA ROAD, TURN RIGHT INTO TOTAL DAVE,PROCEED STRIGHT INTO PIET MY VROU TURN RIGHT INTO BAXWOOD STREET LEFT INTO TOTAL DAVE,PROCEED STRIGHT INTO PIET MY VROU TURN RIGHT INTO BAXWOOD STREET LEFT INTO EBONY STREET TURN LEFT INTO ISKHALI TURN RIGHT INTO BAXWOOD STREET LEFT INTO EBONY STREET TO PIET MY VROU TURN RIGHT INTO BAXWOOD STREET LEFT INTO EBONY STREET TO PIET MY VROU TURN RIGHT INTO BAXWOOD STREET LEFT INTO EBONY STREET TO PIET MY VROU TURN RIGHT INTO BAXWOOD STREET LEFT INTO EBONY STREET TO PIET MY VROU TURN RIGHT INTO GERANIUM STREET AND RETURN BACK THE SAME ROUTE TO PIET MY VROU TURN RIGHT INTO C.R. SWART DRIVE TURN RIGHT TO OLD PRETORIA ROAD RETURN BACK THE SAME ROUTE TO KEMPTON CITY TEMPORARY ALLOCATED TAXI RANK.
- 7.1.1.6. VAN RIEBEECK(STATION) TEMPORARY ALLOCATED TAXI RANK (Origin), VILLAGE CORNER ZUURFONTEIN ROAD AND ORANGE RIVER ROAD TEMPORARY ALLOCATED TAXI RANK (Destination) -GPEMM(MATA)1604(1001TF1001TB00054570)FROM VAN RIEBEECK PARK STATION TEMPORARY ALLOCATED TAXI RANK LOAD, TURN RIGHT INTO PANORAMA ROAD PROCEED AND JOIN SOUT PANS BERG TURN LEFT INTO DRAKENSBERG STREET, TURN RIGHT INTO DE WIEKUS STREET TURN LEFT INTO BONTEBOK ROAD TURN RIGHT INTO STERGMAN STREET TURN LEFT INTO ORANGE RIVIER PROCEED STRAIGHT TO VILLAGE TAXI RANK RETURN SAME ROUTE
- 7.1.1.7. BIRCHLEIGH STATION(LAY-BEY) (Origin), CORNER QUININE STREET & MONUMENT STREET (KEMPTON PARK) (Destination) - GPEMMOCTS1802A1(1000JD1000JD00051802)FROM BIRCHEIGH STATION (LAY-BEY) LOAD, TURN LEFT INTO PRETORIA ROAD, PROCEED AND TURN RIGHT INTO VLEI STREET DROP OFF AND LOAD, TURN LEFT INTO VELD STREET DROP OFF AND LOAD, PROCEED INTO QUININE STREET OR BRAAMBOS STREET DROP OFF AND LOAD, TURN RIGHT INTO MONUMENT STREET DROP OFF AND LOAD PROCEED TO CORNER QUININE STREET & MONUMENT STREET DROP OFF AND LOAD, U-TURN, PROCEED ON MONUMENT STREET DROP OFF AND LOAD PROCEED AND TURN RIGHT INTO RIETFONTEIN ROAD, PROCEED STRAIGHT AND TURN LEFT BEUKES STREET DROP OFF AND LOAD, TURN RIGHT INTO PRETORIA ROAD DROP OFF AND LOAD, TURN LEFT INTO BIRCHLEIGH STATION (LAY-BEY).
- 7.1.1.8. OAKMOOR EAST TAXI RANK (Origin), KEMPTON PARK MAIN TAXI RANK (Destination) -GPEMMOCTS1801(1000J01001K600051800)FROM OAKMOOR EAST TAXI RANK LOAD, TURN RIGHT INTO PRETORIA ROAD, ALONG THE ROUTE DROP OFF AND LOAD, PROCEED STRAIGHT AND TURN LEFT INTO KRAAYENBRINK INTO KEMPTON PARK MAIN TAXI RANK DROP OFF AND LOAD AND RETURN BACK THE SAME ROUTE TO OAKMOOR EAST TAXI RANK.
- 7.1.1.9. OAKMOOR EAST TAXI RANK (Origin), Witbank (Witbank) (Destination) -GPEMMOCTS1807(1000J08203FF10051797)FROM OAKMOOR EAST TAXI RANK LOAD, TURN RIGHT INTO PRETORIA ROAD, PROCEED AND TURN LEFT INTO R25 PROCEED UNTIL T-JUNCTION TURN RIGHT INTO R50 ALONG THE ROUTE DROP OFF AND LOAD, PROCEED UNTIL BAPSFONTEIN CORNER R25 AND R50, TURN LEFT INTO R25 PROCEED STRAIGHT ALONG THE ROUTE DROP OFF AND LOAD, PROCEED AND TURN RIGHT INTO N4, PROCEED AND OFF RAMP LEFT AT WITBANK , TURN LEFT INTO EADIE STREET , TURN RIGHT INTO TALJAARD STREET PROCEED TO JOIN WITBANK MAIN TAXI RANK DROP OFF AND LOAD AND RETURN BACK

SAME ROUTE TO OAKMOOR EAST TAXI RANK .

- 7.1.1.1 OAKMOOR EAST TAXI RANK (Origin), DAVEYTON MAIN TAXI RANK (Destination) -GPEMMOCTS1804A1(1000J01001K000051799)FROM OAKMOOR EAST TAXI RANK LOAD, TURN RIGHT INTO PRETORIA ROAD, PROCEED AND JOIN R23 PROCEED AND CROSS R21, TURN LEFT AND JOIN 3RD AVENUE, PROCEED AND JOIN ELM STREET, PROCEED AND JOIN BIRCH STREET, PROCEED STRAIGHT UNTIL T-JUNCTION TURN LEFT INTO ZESTFONTEIN STREET AND PROCEED TO PRETORIA ROAD DROP OFF ANDTURN RIGHT INTO R51 GELDENHUIS STREET, PROCEED UNTIL FOURWAY STOP AND TURN RIGHT INTO DURANDT STREET DROP OFF, PROCEED INTO KINGSWAY STREET TURN LEFT INTO HEALD STREET, DROP OFF, PROCEED AND JOIN EISELEN STREET, TURN LEFT INTO MBUSWENI STREET INTO DAVEYTON TAXI RANK DROP OFF AND LOAD AND RETURN BACK THE SAME ROUTE TO OAKMOOR EAST TAXI RANK.
- 7.1.1.1 OAKMOOR EAST TAXI RANK (Origin), BAPSFONTEIN CORNER M44 AND R50 NEXT TO BP GARAGE (Destination) -GPEMMOCTS1805(1000J01000P100051798)FROM OAKMOOR EAST TAXI RANK LOAD, TURN RIGHT INTO PRETORIA ROAD, PROCEED AND TURN LEFT INTO R25 PROCEED UNTIL T-JUNCTION TURN RIGHT INTO R50 ALONG THE ROUTE DROP OFF AND LOAD, PROCEED UNTIL BAPSFONTEIN CORNER M44 AND R50 NEXT TO BP GARAGE DROP OFF AND LOAD AND RETURN BACK THE SAME ROUTE TO OAKMOOR EAST TAXI RANK.
- 7.1.1.1 OAKMOOR EAST TAXI RANK (Origin), DAVEYTON MAIN TAXI RANK (Destination) -GPEMMOCTS1804(1000J01001K000051793)FROM OAKMOOR EAST TAXI RANK LOAD, TURN RIGHT INTO PRETORIA ROAD, PROCEED STRAIGHT AND JOIN R23 PROCEED AND CROSS R21, TURN LEFT AND JOIN 3RD AVENUE, PROCEED AND JOIN ELM STREET, PROCEED AND JOIN BIRCH STREET, PROCEED STRAIGHT UNTIL T-JUNCTION, TURN RIGHT INTO ZESFONTEIN ROAD, PROCEED AND JOIN PRETORIA ROAD, TURN LEFT INTO SPRINGS ROAD PROCEED AND TURN RIGHT INTO R51, TURN LEFT INTO KERK STREET DROP OFF, PROCEED INTO LURIE STREET DROP OFF, PROCEED AND JOIN TURTON STREET,TURN RIGHT INTO EISELEN STREET ,PROCEED STRAIGHT AND TURN RIGHT INTO MBUSWENI STREET INTO DAVEYTON MAIN TAXI RANK DROP OFF AND LOAD AND RETURN BACK THE SAME ROUTE TO OAKMOOR EAST TAXI RANK.
- 7.1.1.1 OAKMOOR EAST TAXI RANK (Origin), BENONI STATION TAXI RANK (Destination) -GPEMMOCTS1803(1000J01000P100051795)FROM OAKMOOR EAST TAXI RANK LOAD, TURN RIGHT INTO PRETORIA ROAD, PROCEED AND TURN RIGHT INTO R23 PASS WILLOWPARK DROP OFF AND LOAD, PROCEED STRAIGHT AND JOIN HIGH ROAD, PROCEED STRAIGHT AND TURN LEFT INTO GREAT NORTH ROAD DROP OFF AND LOAD, PROCEED STRAIGHT UNTIL TOM JONES STREET ALONG THE ROUTE DROP OFF AND LOAD, PROCEED AND TURN RIGHT INTO HARPUR STREET DROP OFF AND LOAD, TURN LEFT INTO LIVERPOOL STREET DROP OFF AND LOAD, TURN RIGHT INTO LUTOL STREET DROP OFF AND LOAD, TURN RIGHT INTO BENONI TAXI RANK DROP OFF AND LOAD.

IN RETURN: FROM BENONI TAXI RANK, TURN LEFT INTO LUTOL STREET, TURN LEFT INTO LIVERPOOL STREET, TURN RIGHT INTO HARPUR AVENUE, TURN LEFT INTO BUNYAN STREET, PROCEED AND JOIN GREAT NORTH ALONG THE ROUTE LOAD, RETURN BACK THE SAME ROUTE TO OAKMOOR EAST TAXI RANK.

- 7.1.1.1 OAKMOOR EAST TAXI RANK (Origin), DAVEYTON MAIN TAXI RANK (Destination) -GPEMMOCTS1804A2(1000J01001K000051796)FROM OAKMOOR EAST TAXI RANK LOAD, TURN RIGHT INTO PRETORIA ROAD, PROCEED AND TURN LEFT INTO R25, PROCEED UNTIL T-JUNCTION TURN RIGHT INTO R50, TURN RIGHT INTO R555, PROCEED AND TURN RIGHT INTO EISELEN STREET DROP OFF, PROCEED AND TURN RIGHT INTO EMBUSWENI STREET INTO DAVEYTON TAXI RANK DROP OFF AND LOAD AND RETURN BACK THE SAME ROUTE TO OAKMOOR EAST TAXI RANK.
- 7.1.1.1 OAKMOOR EAST TAXI RANK (Origin), KEMPTON PARK MAIN TAXI RANK (Destination) -GPEMMOCTS1801A1(1000J01001K600051801)FROM OAKMOOR EAST TAXI RANK LOAD, TURN RIGHT INTO PRETORIA ROAD DROP OFF AND LOAD, TURN LEFT INTO VLEI STREET DROP OFF AND LOAD, PROCEED INTO VELD STREET DROP OFF AND LOAD, TURN RIGHT INTO DANN ROAD DROP OFF AND LOAD, PROCEED AND TURN RIGHT INTO MONUMENT ROAD DROP OFF AND LOAD, TURN RIGHT INTO CENTRAL ROAD, TURN RIGHT INTO PRETORIA ROAD ALONG THE ROUTE DROP OFF AND LOAD, TURN LEFT INTO KRAAYENBRINK INTO KEMPTON PARK TAXI RANK, DROP OFF AND LOAD AND RETURN BACK THE SAME ROUTE TO OAKMOOR EAST TAXI RANK.
- 7.1.1.1 BIRCHLEIGH STATION(LAY-BEY) (Origin), CORNER QUININE STREET & MONUMENT STREET (KEMPTON PARK) (Destination) - GPEMMOCTS1802(1000JD1000JD00051803)FROM BIRCHLEIGH STATION (LAY-BEY) LOAD, TURN LEFT INTO PRETORIA ROAD, PROCEED AND TURN RIGHT INTO VLEI STREET DROP OFF AND LOAD, TURN LEFT INTO VELD STREET DROP OFF AND LOAD, PROCEED INTO QUININE STREET OR BRAAMBOS STREET DROP OFF AND LOAD, TURN RIGHT INTO MONUMENT STREET DROP OFF AND LOAD PROCEED TO CORNER QUININE STREET & MONUMENT STREET DROP OFF AND LOAD, U-TURN, PROCEED ON MONUMENT STREET DROP OFF AND LOAD PROCEED AND TURN RIGHT INTO RIETFONTEIN ROAD/ TURN LEFT INTO VLEI STREET DROP OFF AND LOAD, PROCEED AND TURN RIGHT INTO RIETFONTEIN ROAD/ TURN LEFT INTO VLEI STREET DROP OFF AND LOAD, PROCEED AND TURN RIGHT INTO POORT STREET DROP OFF AND LOAD, PROCEED

AND JOIN VELD STREET DROP OFF AND LOAD, TURN LEFT INTO VLEI STREET DROP OFF AND LOAD, TURN LEFT INTO PRETORIA ROAD DROP OFF AND LOAD, TURN RIGHT INTO BIRCHLEIGH STATION (LAY-BEY).

- 7.1.1.1 BIRCHLEIGH TAXI RANK (Origin), VILLAGE CORNER ZUURFONTEIN ROAD AND ORANGE RIVER ROAD TEMPORARY ALLOCATED TAXI RANK (Destination) - GPEMM(MATA)1602A1(1001TC1001TB00054563)FROM BIRCHLEIGH TAXI RANK LOAD, TURN LEFT INTO MATUMI STREET, TURN RIGHT INTO VOSLOO STREET DROP OFF AND LOAD, PROCEED TURN LEFT OLIENHOUT STREET DROP OFF AND LOAD, TURN RIGHT INTO ELGIN ROAD DROP OFF AND LOAD, PROCEED STRAIGHT AND TURN RIGHT AT DE WIEKUS STREET DROP OFF AND LOAD, PROCEED AND JOIN KWARTEL STREET DROP OFF AND LOAD, TURN RIGHT MEEU STREET DROP OFF AND LOAD, TURN RIGHT INTO MARABU STREET DROP OFF AND LOAD, TURN RIGHT MEEU STREET DROP OFF AND LOAD, TURN RIGHT INTO MARABU STREET DROP OFF AND LOAD PROCEED AND TURN LEFT INTO MOOI RIVER ROAD DROP OFF AND LOAD, TURN LEFT INTO PONGOLA STREET DROP OFF AND LOAD, TURN LEFT INTO KWARTEL STREET DROP OFF AND LOAD, TURN LEFT INTO PONGOLA STREET DROP OFF AND LOAD, TURN LEFT INTO VILLAGE CORNER ZUURFONTEIN ROAD AND ORANJE RIVER ROAD TEMPORARY ALLOCATED TAXI RANK DROP OFF AND LOAD, RETURN BACK THE SAME ROUTE TO BIRCHLEIGH TAXI RANK.
- 7.1.1.1 VAN RIEBEECK(STATION ) TEMPORARY ALLOCATED TAXI RANK (Origin), VILLAGE CORNER ZUURFONTEIN ROAD AND ORANGE RIVER ROAD TEMPORARY ALLOCATED TAXI RANK (Destination) -GPEMM(MATA)1604A1(1001TF1001TB00054571)FROM VAN RIEBEECK PARK STATION TEMPORARY ALLOCATED TAXI RANK LOAD, TURN RIGHT INTO PANORAMA ROAD TURN LEFT TO JOIN GREEN AVENUE DROP OFF AND LOAD TURN RIGHT OKKERNETT STREET DROP OFF AND LOAD TURN LEFT TO RIENET DROP OFF AND LOAD STREET PROCEED STRAIGHT TO FAMILY PICK N PAY DROP OFF AND LOAD RETURN BACK TO RIENET STREET PROCEED STRAIGHT TURN RIGHT TO P91 TURN LEFT TO BONTEBOK TURN RIGHT TO STEGMAN STREET TURN LEFT TO ORANGE RIVIER DROP OFF AND LOAD AND PROCEED STRAIGHT TO VILLAGE TAXI RANK RETURN SAME ROUTE .
- 7.1.1.1 VILLAGE CORNER ZUURFONTEIN ROAD AND ORANGE RIVER ROAD TEMPORARY ALLOCATED TAXI RANK (Origin), BIRCHLEIGH TAXI RANK (Destination) - GPEMM(MATA)1601(1001TB1001TC00054573)FROM VILLAGE CORNER ZUURFONTEIN ROAD AND ORANGE RIVER ROAD TEMPORARY ALLOCATED TAXI RANK LOAD, JOIN ORANGE RIVER ROAD DROP OFF AND LOAD PROCEED STRAIGHT AND TURN RIGHT INTO BERGRIVER ROAD DROP OFF AND LOAD, PROCEED AND JOIN KWARTEL STREET DROP OFF AND LOAD, PROCEED STRAIGHT AND TURN RIGHT INTO PONGOLA STREET DROP OFF AND LOAD, PROCEED TURN LEFT INTO KROMBEK STREET DROP OFF AND LOAD, PROCEED AND TURN RIGHT INTO NAMAKWADUIF STREET DROP OFF AND LOAD, PROCEED AND TURN LEFT INTO KAKETOE STREET DROP OFF AND LOAD, TURN LEFT INTO STORM STREET DROP OFF AND LOAD TURN RIGHT CALEDON STREET DROP OFF AND LOAD, TURN LEFT INTO CROCODILE STREET DROP OFF AND LOAD, PROCEED AND TURN RIGHT INTO TOTALDAVE STREET DROP OFF AND LOAD PROCEED AND JOIN PONGOLA RIVER DROP OFF AND LOAD, PROCEED AND TURN LEFT INTO EMBRAN STREET DROP OFF AND LOAD, PROCEED AND JOIN STRYDOM STREET DROP OFF AND LOAD TURN RIGHT AND JOIN PONGOLA RIVER DROP OFF AND LOAD, TURN LEFT MOOIFONTEIN STREET DROP OFF AND LOAD TURN RIGHT INTO P91, TURN LEFT UITSTER ROAD DROP OFF AND LOAD TURN RIGHT INTO MATUMI STREET DROP OFF AND LOAD TURN LEFT INTO BIRCHLEIGH TAXI RANK DROP OFF AND LOAD, RETURN BACK THE SAME ROUTE TO VILLAGE CORNER ZUURFONTEIN ROAD AND ORANGE RIVER ROAD TEMPORARY ALLOCATED TAXI RANK.
- 7.1.1.2 VILLAGE CORNER ZUURFONTEIN ROAD AND ORANGE RIVER ROAD TEMPORARY ALLOCATED TAXI RANK (Origin), KAALFONTEIN RAILWAY STATION TEMPORARY ALLOCATED TAXI RANK (Destination) -GPEMM(MATA)1606(1001TB1001TG00054572)FROM VILLAGE CORNER ZUURFONTEIN ROAD AND ORANGE RIVER ROAD TEMPORARY ALLOCATED TAXI RANK LOAD, TURN RIGHT INTO ORANGE RIVIER TURN RIGHT INTO KWARTEL STREET TURN LEFT TO P91, PROCEED STRAIGHT INTO PRETORIA ROAD TURN LEFT INTO SAM MULELE PROCEED INTO ESSELLEN PARK DROP OFF AND LOAD RETURN SAME ROUTE TO VILLAGE, JOIN PRETORIA ROAD TURN RIGHT INTO KAALFONTEIN RAILWAY STATION TEMPORARY ALLOCATED TAXI RANK DROP OFF AND LOAD RETURN BACK THE SAME ROUTE TO VILLAGE, CORNER ZUURFONTEIN ROAD AND ORANGE RIVER ROAD TEMPORARY ALLOCATED TAXI RANK.
- 7.1.1.2 VILLAGE CORNER ZUURFONTEIN ROAD AND ORANGE RIVER ROAD TEMPORARY ALLOCATED TAXI RANK (Origin), ESSELEN PARK TEMPORARY ALLOCATED TAXI RANK (Destination) -GPEMM(MATA)1607(1001TB1001TH00054575)FROM VILLAGE CORNER ZUURFONTEIN ROAD AND ORANGE RIVER ROAD TEMPORARY ALLOCATED TAXI RANK LOAD, TURN RIGHT INTO ORANGE RIVER TURN RIGHT INTO BERG RIVER TURN LEFT INTO KWARTEL DROP OFF AND LOAD TURN RIGHT INTO PONGOLA STREET DROP OFF AND LOAD, TURN LEFT INTO KWARTEL DROP OFF AND LOAD AND JOIN TORTEL DUIF DRIVE TURN LEFT AND JOIN PONGOLA STREET, TURN LEFT INTO EMBEREN STREET, TURN LEFT INTO DE WALD STREET DROP OFF AND LOAD PROCEED TO LYDIA STREET, PROCEED STRAIGHT TO ESSELEN PARK TEMPORARY ALLOCATED TAXI RANK, DROP OFF AND LOAD RETURN BACK THE SAME ROUTE TO VILLAGE, CORNER ZUURFONTEIN ROAD AND ORANGE RIVER ROAD TEMPORARY ALLOCATED TAXI RANK.
- 7.1.1.2 VILLAGE CORNER ZUURFONTEIN ROAD AND ORANGE RIVER ROAD TEMPORARY ALLOCATED TAXI RANK (Origin), KEMPTON CITY TEMPORARY ALLOCATED TAXI RANK (Destination) -GPEMM(MATA)1605(1001TB1001TE00054997)FROM VILLAGE ZUURFONTEIN ROAD AND ORANGE RIVER ROAD TEMPORARY ALLOCATED TAXI RANK LOAD, JOIN ORANGE RIVER TURN RIGHT INTO BERG RIVIER TURN

RIGHT INTO KWARTEL STREET TURN LEFT INTO P91, TURN RIGHT INTO SOUT PANS BERG PROCEED STRAIGHT AND JOIN KELVIN ROAD PROCEED STRAIGHT INTO FESTIVAL MALL DROP OFF AND LOAD, TURN RIGHT INTO C.R. SWART TURN RIGHT INTO OLD PRETORIA ROAD PROCEED STRAIGHT TO KEMPTON CITY TEMPORARY ALLOCATED TAXI RANK DROP OFF AND LOAD, RETURN BACK THE SAME ROUTE TO VILLAGE, CORNER ZUURFONTEIN ROAD AND ORANGE RIVER ROAD TEMPORARY ALLOCATED TAXI RANK

7.1.1.2 KAALFONTEIN STATION MAIN TAXI RANK (Origin), Bochum (Blouberg Rural) (Destination) -GPEMM(MATA)1608(1001QS52085Z10173338)KAALFONTEIN STATION TURN LEFT INTO P91 RD, LEFT INTO PRETORIA RD/M57 RD, AT THE ROBOT TURN RIGHT INTO R25, TURN LEFT INTO R21, PROCEED STRAIGHT INTO N1 HIGHWAY, PROCEED STRAIGHT AND TURN LEFT INTO MOOKGOPHONG ON R101 RD, PROCEED STRAIGHT ON R101, TURN LEFT INTO STERKRIVIER RD, PROCEED INTO R518 (MARKEN) TURN RIGHT AND TURN LEFT INTO MAPELA, MOSESETSANE, BAKENBERG, PHAFOLA, RAOWELE, TURN LEFT INTO N11 PROCEED STRAIGHT ON N11 UNTIL TURN RIGHT TO SALTLAKE OFFRAMP TO MOHLOPING, MANGKGODI, DIEPLOOT, LETSWATA, ACHIBALD, GIDEON, WEGDRAAI, ELDORADO. DROP OFF AND LOAD.

RETURN ROUTE: SAME UNTIL KAALFONTEIN STATION.

- 7.1.1.2 ZUURFONTEIN (M18) (Kempton Park Other) (Origin), ESSELEN PARK TEMPORARY ALLOCATED TAXI RANK (Destination) GPEMM(MATA)1607A1(1368XJ1001TH00173331)FROM VILLAGE CORNER ZUURFONTEIN ROAD AND ORANGE RIVER ROAD TEMPORARY ALLOCATED TAXI RANK LOAD, TURN RIGHT INTO ORANGE RIVER TURN RIGHT INTO BERG RIVER TURN LEFT INTO KWARTEL DROP OFF AND LOAD TURN RIGHT INTO PONGOLA STREET DROP OFF AND LOAD, TURN LEFT INTO KROMBERG DROP OFF AND LOAD AND JOIN TORTEL DUIF DRIVE TURN LEFT AND JOIN PONGOLA STREET, TURN LEFT INTO EMBEREN STREET, TURN LEFT INTO DE WALD STREET DROP OFF AND LOAD PROCEED TO LYDIA STREET, PROCEED STRAIGHT TO ESSELEN PARK TEMPORARY ALLOCATED TAXI RANK, DROP OFF AND LOAD RETURN BACK THE SAME ROUTE TO VILLAGE, CORNER ZUURFONTEIN ROAD AND ORANGE RIVER ROAD TEMPORARY ALLOCATED TAXI RANK.
- 7.1.1.2 KAALFONTEIN STATION MAIN TAXI RANK (Origin), Polokwane Indian Centre Taxi rank (Destination) -GPEMM(MATA)1611(1001QS50023G10171935)KAALFONTEIN STATION TURN LEFT INTO P91 RD, LEFT INTO PRETORIA RD/M57 RD, AT THE ROBOT TURN RIGHT INTO R25, TURN LEFT INTO R21, PROCEED STRAIGHT INTO N1 HIGHWAY, PROCEED STRAIGHT AND TURN LEFT INTO MOOKGOPHONG ON R101 RD, PROCEED STRAIGHT ON R101 INTO THABO MBEKI DRIVE (MOKOPANE), PROCEED STRAIGHT INTO GROBLER STREET (POLOKWANE) TURN LEFT INTO MARKET STREET, PRROCEED TO INDIAN CENTER TAXI RANK. B. KAALFONTEIN STATION TURN LEFT INTO P91 RD, LEFT INTO PRETORIA RD/M57 RD, AT THE ROBOT TURN RIGHT INTO R25, TURN LEFT INTO R21, PROCEED STRAIGHT INTO N1 HIGHWAY, TURN RIGHT INTO R37, TURN LEFT INTO TO GA- MAJA/ GA-CHUENE, PROCEED STRAIGHT TO BOYNE TAXI RANK. RETURN BACK THE ROUTE
- 7.1.1.2 KAALFONTEIN STATION MAIN TAXI RANK (Origin), Giyani Taxi Rank (Destination) -GPEMM(MATA)1610(1001QS5001EP10171938)KAALFONTEIN STATION TURN LEFT INTO P91 RD, LEFT INTO PRETORIA RD/M57 RD, AT THE ROBOT TURN RIGHT INTO R25, TURN LEFT INTO R21, PROCEED STRAIGHT INTO N1 HIGHWAY, PROCEED STRAIGHT AND TURN LEFT INTO MOOKGOPHONG ON R101 RD, PROCEED STRAIGHT ON R101 INTO THABO MBEKI DRIVE (MOKOPANE), PROCEED STRAIGHT INTO GROBLER STREET (POLOKWANE), TURN LEFT INTO N1 AND PROCEED STRAIGHT TO GIYANI, MALAMULELE. LOAD AND OFFLOAD.
  - RETURN BACK THE SAME ROUTE
- 7.1.1.2 ZUURFONTEIN (M18) (Kempton Park Other) (Origin), KAALFONTEIN STATION MAIN TAXI RANK (Destination) -GPEMM(MATA(1606(1368XJ1001QS00173329)VILLAGE CORNER ZUURFONTEIN ROAD AND ORANGE RIVER ROAD TEMPORARY ALLOCATED TAXI RANK KAALFONTEIN RAILWAY STATION TEMPORARY ALLOCATED TAX RANK FROM VILLAGE CORNER ZUURFONTEIN ROAD AND ORANGE RIVER ROAD TEMPORARY ALLOCATED TAXI RANK LOAD, TURN RIGHT INTO ORANGE RIVIER TURN RIGHT INTO KWARTEL STREET TURN LEFT TO P91, PROCEED STRAIGHT INTO PRETORIA ROAD TURN LEFT INTO SAM MULELE PROCEED INTO ESSELLEN PARK DROP OFF AND LOAD RETURN SAME ROUTE TO VILLAGE, JOIN PRETORIA ROAD TURN RIGHT INTO KAALFONTEIN RAILWAY STATION TEMPORARY ALLOCATED TAXI RANK DROP OFF AND LOAD RETURN SAME ROUTE TO VILLAGE, JOIN PRETORIA ROAD TURN RIGHT INTO KAALFONTEIN RAILWAY STATION TEMPORARY ALLOCATED TAXI RANK DROP OFF AND LOAD RETURN BACK THE SAME ROUTE TO VILLAGE, CORNER ZUURFONTEIN ROAD AND ORANGE RIVER ROAD TEMPORARY ALLOCATED TAXI RANK.
- 7.1.1.2 KAALFONTEIN STATION MAIN TAXI RANK (Origin), Bochum (Blouberg Rural) (Destination) -GPEMM(MATA)1608A3(1001QS52085Z10173345)KAALFONTEIN STATION TURN LEFT INTO P91 RD, LEFT INTO PRETORIA RD/M57 RD, AT THE ROBOT TURN RIGHT INTO R25, TURN LEFT INTO R21, PROCEED STRAIGHT INTO N1 HIGHWAY, PROCEED STRAIGHT AND TURN LEFT INTO MOOKGOPHONG ON R101 RD, PROCEED STRAIGHT ON R101 INTO THABO MBEKI DRIVE (MOKOPANE), PROCEED STRAIGHT INTO GROBLER STREET (POLOKWANE) TURN LEFT INTO MARKET STREET, PROCEED UNTIL THE SPLIT INTO R527, PROCEED TO DENDRON, BOCHUM, ALLDAYS AND RETURN. DROP OFF AND LOAD

RETURN ROUTE: SAME UNTIL KAALFONTEIN STATION

7.1.1.2 KAALFONTEIN STATION MAIN TAXI RANK (Origin), Bochum (Blouberg Rural) (Destination) -GPEMM(MATA)1608A1(1001QS52085Z10173341)KAALFONTEIN STATION TURN LEFT INTO P91 RD, LEFT INTO PRETORIA RD/M57 RD, AT THE ROBOT TURN RIGHT INTO R25, TURN LEFT INTO R21, PROCEED STRAIGHT INTO N1 HIGHWAY, PROCEED STRAIGHT AND TURN LEFT INTO MOOKGOPHONG ON R101 RD, PROCEED STRAIGHT ON R101 INTO THABO MBEKI DRIVE, TURN LEFT INTO NELSON MANDELA DRIVE/N11. DRIVE ON N11 UNTIL GROBLER'S BRIDGE. DROP OFF AND LOAD

RETURN ROUTE: SAME UNTIL KAALFONTEIN STATION

7.1.1.3 KAALFONTEIN STATION MAIN TAXI RANK (Origin), Bochum (Blouberg Rural) (Destination) -GPEMM(MATA)1608A2(1001QS52085Z10173342)KAALFONTEIN STATION TURN LEFT INTO P91 RD, LEFT INTO PRETORIA RD/M57 RD, AT THE ROBOT TURN RIGHT INTO R25, TURN LEFT INTO R21, PROCEED STRAIGHT INTO N1 HIGHWAY, NYL PLAZA TURN LEFT INTO MODIMOLLE, VAALWATER, TURN RIGHT INTO MELKRIVIER, TURN LEFT INTO R518(MARKEN) TO BALTIMORE AND TURN LEFT INTO N11, TURN RIGHT TO TOLWE, MOTADI, GIDEON TAXI RANK. DROP OFF AND LOAD

RETURN ROUTE: SAME UNTIL KAALFONTEIN STATION

- 7.1.1.3 Birch Acres (Kempton Park/Tembisa) (Origin), BOSMAN (Daspoort) (Destination) -GPEMM(MATA)1607A(1205LR136USR10173335)BIRCH ACRES MALL TAXI RANK, TURN RIGHT INTO ISIMUKU STR, TURN RIGHT INTO RESTSTINKWOOD STR, TURN LEFT INTO MUNII STR, PROCEED STRAIGHT ON MUNII STR, TURN LEFT INTO KROMBEK STR, JOIN TORTELDUIF STR, AND PROCEED STRAIGHT WITH TORTELDUIF STR, STOP STREET TURN LEFT INTO PONGOLA RIVIER DRIVE, TURN RIGHT INTO MOOIFONTEIN RD, AT ROBOT TURN LEFT INTO P91 RD, TURN LEFT INTO PRETORIA RD/M57 RD, TURN RIGHT INTO R25, TURN LEFT INTO R21, PROCEED AND JOIN VADERWALDT STREET, PROCEED AND JOIT PRISLOO STREET OFFLOAD AND LOAD AT ANDRIES AND BOSMAN STRRET.
- 7.1.1.3 Birch Acres (Kempton Park/Tembisa) (Origin), NOORD (Johannesburg CBD) (Destination) -GPEMM(MATA)1607B(1205LR135KF810173337)BIRCH ACRES MALL TAXI RANK TÚRN RIGHT INTO ISIMUKU STR, TURN LEFT INTO ISIKALI STREET, TURN RIGHT INTO EBONY STREET, TURN RIGHT INTO TAMBOKIE STREET, TURN LEFT INTO PIET-MY-VROU AVENUE, PROCEED TO KWARTEL ROAD, TURN RIGHT INTO R25 TOWARDS JOHANNESBURG, TURN LEFT INTO N3, PROCEED AND JOIN R24 WEST TO JOHANNESBURG, PROCEED AND JOIN COMMISSIONER STREET, TURN RIGHT INTO TROYE STREET TO NOORD TAXI RANK AND TURN BACK THE SAME ROUTE.
- 7.1.1.3 Birch Acres (Kempton Park/Tembisa) (Origin), Bochum (Blouberg Rural) (Destination) -GPEMM(MATA)1608A4(1205LR52085Z10173347)BIRCH ACRES MALL TAXI RANK TURN RIGHT INTO ISIMUKU STR. TURN RIGHT INTO RESTSTINKWOOD STR. TURN LEFT INTO MUNII STR. PROCEED STRAIGHT ON MUNII STR, TURN LEFT INTO KROMBEK STR, JOIN TORTELDUIF STR, AND PROCEED STRAIGHT WITH TORTELDUIF STR, STOP STREET TURN LEFT INTO PONGOLA RIVIER DRIVE, TURN RIGHT INTO MOOIFONTEIN RD, AT ROBOT TURN LEFT INTO P91 RD, TURN LEFT INTO PRETORIA RD/M57 RD, TURN RIGHT INTO R25, TURN LEFT INTO R21, PROCEED INTO N1 HIGHWAY, DRIVE PAST MOOKGOPHONG ON R101, JOIN THABO MBEKI INTO N1 UNTIL INTO GROBLER STR, TURN LEFT INTO MARKET STR UNTIL INTO R527 THROUGH TO DENDRON, BOCHUM, ENDERMARK, KGOBOKANANG, VIVO, ALLDAYS AND RETUN. DROP OFF AND LOAD

RETURN ROUTE: SAME TO KAALFONTEIN STATION / BIRCH ACRES MALL

1) AOGPGP0125482 2) IL MAHLANGU 6906225580085 8	3) PO BOX 7512, PETIT, BABSFONTEIN, 1512 BIRCHLEIGH OAKMOOR TAXI ASSOCIATION
4) not available New OL	5) 1 x 15 (Seating)
6)	Gazette Number: EKU - New App 31 (10 Sep 2018)

7.1.) Proposed List of Routes

7.1.1.) Minibus taxi-type service

7.1.1.1. VILLAGE CORNER ZUURFONTEIN ROAD AND ORANGE RIVER ROAD TEMPORARY ALLOCATED TAXI RANK (Origin), KAALFONTEIN RAILWAY STATION TEMPORARY ALLOCATED TAXI RANK (Destination) -GPEMM(MATA)1606(1001TB1001TG00054572)FROM VILLAGE CORNER ZUURFONTEIN ROAD AND ORANGE RIVER ROAD TEMPORARY ALLOCATED TAXI RANK LOAD, TURN RIGHT INTO ORANGE RIVIER TURN RIGHT INTO KWARTEL STREET TURN LEFT TO P91, PROCEED STRAIGHT INTO PRETORIA ROAD TURN LEFT INTO SAM MULELE PROCEED INTO ESSELLEN PARK DROP OFF AND LOAD RETURN SAME ROUTE TO VILLAGE. JOIN PRETORIA ROAD TURN RIGHT INTO KAALFONTEIN RAILWAY STATION TEMPORARY ALLOCATED TAXI

RANK DROP OFF AND LOAD RETURN BACK THE SAME ROUTE TO VILLAGE, CORNER ZUURFONTEIN ROAD AND ORANGE RIVER ROAD TEMPORARY ALLOCATED TAXI RANK.

- 7.1.1.2. VILLAGE CORNER ZUURFONTEIN ROAD AND ORANGE RIVER ROAD TEMPORARY ALLOCATED TAXI RANK (Origin), BIRCHLEIGH TAXI RANK (Destination) - GPEMM(MATA)1601(1001TB1001TC00054573)FROM VILLAGE CORNER ZUURFONTEIN ROAD AND ORANGE RIVER ROAD TEMPORARY ALLOCATED TAXI RANK LOAD, JOIN ORANGE RIVER ROAD DROP OFF AND LOAD PROCEED STRAIGHT AND TURN RIGHT INTO BERGRIVER ROAD DROP OFF AND LOAD, PROCEED AND JOIN KWARTEL STREET DROP OFF AND LOAD, PROCEED STRAIGHT AND TURN RIGHT INTO PONGOLA STREET DROP OFF AND LOAD, PROCEED TURN LEFT INTO KROMBEK STREET DROP OFF AND LOAD, PROCEED AND TURN RIGHT INTO NAMAKWADUIF STREET DROP OFF AND LOAD, PROCEED AND TURN LEFT INTO KAKETOE STREET DROP OFF AND LOAD, TURN LEFT INTO STORM STREET DROP OFF AND LOAD TURN RIGHT CALEDON STREET DROP OFF AND LOAD, TURN LEFT INTO CROCODILE STREET DROP OFF AND LOAD, PROCEED AND TURN RIGHT INTO TOTALDAVE STREET DROP OFF AND LOAD PROCEED AND JOIN PONGOLA RIVER DROP OFF AND LOAD, PROCEED AND TURN LEFT INTO EMBRAN STREET DROP OFF AND LOAD, PROCEED AND JOIN STRYDOM STREET DROP OFF AND LOAD TURN RIGHT AND JOIN PONGOLA RIVER DROP OFF AND LOAD, TURN LEFT MOOIFONTEIN STREET DROP OFF AND LOAD TURN RIGHT INTO P91, TURN LEFT UITSTER ROAD DROP OFF AND LOAD TURN RIGHT INTO MATUMI STREET DROP OFF AND LOAD TURN LEFT INTO BIRCHLEIGH TAXI RANK DROP OFF AND LOAD, RETURN BACK THE SAME ROUTE TO VILLAGE CORNER ZUURFONTEIN ROAD AND ORANGE RIVER ROAD TEMPORARY ALLOCATED TAXI RANK.
- 7.1.1.3. VAN RIEBEECK(STATION ) TEMPORARY ALLOCATED TAXI RANK (Origin), VILLAGE CORNER ZUURFONTEIN ROAD AND ORANGE RIVER ROAD TEMPORARY ALLOCATED TAXI RANK (Destination) -GPEMM(MATA)1604A1(1001TF1001TB00054571)FROM VAN RIEBEECK PARK STATION TEMPORARY ALLOCATED TAXI RANK LOAD, TURN RIGHT INTO PANORAMA ROAD TURN LEFT TO JOIN GREEN AVENUE DROP OFF AND LOAD TURN RIGHT OKKERNETT STREET DROP OFF AND LOAD TURN LEFT TO RIENET DROP OFF AND LOAD STREET PROCEED STRAIGHT TO FAMILY PICK N PAY DROP OFF AND LOAD RETURN BACK TO RIENET STREET PROCEED STRAIGHT TURN RIGHT TO P91 TURN LEFT TO BONTEBOK TURN RIGHT TO STEGMAN STREET TURN LEFT TO ORANGE RIVIER DROP OFF AND LOAD AND PROCEED STRAIGHT TO VILLAGE TAXI RANK RETURN SAME ROUTE .
- 7.1.1.4. BIRCHLEIGH TAXI RANK (Origin), VILLAGE CORNER ZUURFONTEIN ROAD AND ORANGE RIVER ROAD TEMPORARY ALLOCATED TAXI RANK (Destination) - GPEMM(MATA)1602A1(1001TC1001TB00054563)FROM BIRCHLEIGH TAXI RANK LOAD, TURN LEFT INTO MATUMI STREET, TURN RIGHT INTO VOSLOO STREET DROP OFF AND LOAD, PROCEED TURN LEFT OLIENHOUT STREET DROP OFF AND LOAD, TURN RIGHT INTO ELGIN ROAD DROP OFF AND LOAD, PROCEED STRAIGHT AND TURN RIGHT AT DE WIEKUS STREET DROP OFF AND LOAD, PROCEED AND JOIN KWARTEL STREET DROP OFF AND LOAD, TURN RIGHT MEEU STREET DROP OFF AND LOAD, TURN RIGHT INTO MARABU STREET DROP OFF AND LOAD, TURN RIGHT MEEU STREET DROP OFF AND LOAD, TURN RIGHT INTO MARABU STREET DROP OFF AND LOAD PROCEED AND TURN LEFT INTO MOOI RIVER ROAD DROP OFF AND LOAD, TURN LEFT INTO PONGOLA STREET DROP OFF AND LOAD, TURN LEFT INTO KWARTEL STREET DROP OFF AND LOAD, TURN LEFT INTO ORANGE RIVER ROAD DROP OFF AND LOAD, TURN LEFT INTO VILLAGE CORNER ZUURFONTEIN ROAD AND ORANJE RIVER ROAD TEMPORARY ALLOCATED TAXI RANK DROP OFF AND LOAD, RETURN BACK THE SAME ROUTE TO BIRCHLEIGH TAXI RANK.
- 7.1.1.5. OAKMOOR EAST TAXI RANK (Origin), ACCONHOEK TAXI RANK (MPUMALANGA) (Destination) -GPEMMOCTS1806(1000J01000PZ10051792)FROM OAKMOOR EAST TAXI RANK LOAD, TURN RIGHT INTO PRETORIA ROAD, PROCEED AND TURN LEFT INTO R25 PROCEED UNTIL T-JUNCTION TURN RIGHT INTO R50 ALONG THE ROUTE DROP OFF AND LOAD, PROCEED UNTIL BAPSFONTEIN CORNER R25 AND R50, TURN LEFT INTO R25 PROCEED STRAIGHT ALONG THE ROUTE DROP OFF AND LOAD, PROCEED UNTIL FOURWAYS STOP AND TURN LEFT CHURCH STREET TURN RIGHT INTO LANHAM PROCEED AND TURN LEFT INTO KORT STREET INTO BRONKHOURSPRUIT TAXI RANK DROP OFF AND LOAD AND RETURN BACK THE SAME ROUTE TO OAKMOOR EAST TAXI RANK.
- 7.1.1.6. OAKMOOR EAST TAXI RANK (Origin), DAVEYTON MAIN TAXI RANK (Destination) -GPEMMOCTS1804(1000J01001K000051793)FROM OAKMOOR EAST TAXI RANK LOAD, TURN RIGHT INTO PRETORIA ROAD, PROCEED STRAIGHT AND JOIN R23 PROCEED AND CROSS R21, TURN LEFT AND JOIN 3RD AVENUE, PROCEED AND JOIN ELM STREET, PROCEED AND JOIN BIRCH STREET, PROCEED STRAIGHT UNTIL T-JUNCTION, TURN RIGHT INTO ZESFONTEIN ROAD, PROCEED AND JOIN PRETORIA ROAD, TURN LEFT INTO SPRINGS ROAD PROCEED AND TURN RIGHT INTO R51, TURN LEFT INTO KERK STREET DROP OFF, PROCEED INTO LURIE STREET DROP OFF, PROCEED AND JOIN TURTON STREET, TURN RIGHT INTO EISELEN STREET ,PROCEED STRAIGHT AND TURN RIGHT INTO MBUSWENI STREET INTO DAVEYTON MAIN TAXI RANK DROP OFF AND LOAD AND RETURN BACK THE SAME ROUTE TO OAKMOOR EAST TAXI RANK.
- 7.1.1.7. OAKMOOR EAST TAXI RANK (Origin), BENONI STATION TAXI RANK (Destination) -GPEMMOCTS1803A1(1001K41000P100051794)FROM OAKMOOR EAST TAXI RANK LOAD, TURN RIGHT INTO PRETORIA ROAD, PROCEED AND TURN RIGHT INTO R23 PASS WILLOWPARK DROP OFF AND LOAD, PROCEED STRAIGHT AND JOIN HIGH ROAD,AND TURN LEFT INTO GREAT NORTH ROAD DROP OFF AND LOAD, PROCEED STRAIGHT UNTIL TOM JONES STREET ALONG THE ROUTE DROP OFF AND LOAD, PROCEED AND TURN RIGHT INTO HARPUR STREET DROP OFF AND LOAD, TURN LEFT INTO LIVERPOOL STREET DROP OFF

AND LOAD, TURN RIGHT INTO LUTOL STREET DROP OFF AND LOAD, TURN RIGHT INTO BENONI TAXI RANK DROP OFF AND LOAD.

IN RETURN: FROM BENONI TAXI RANK, TURN LEFT INTO LUTOL STREET, TURN LEFT INTO LIVERPOOL STREET, TURN RIGHT INTO HARPUR AVENUE, TURN LEFT INTO BUNYAN STREET, PROCEED AND JOIN GREAT NORTH ALONG THE ROUTE LOAD PROCEED STRAIGHT AND JOIN DANN ROAD DROP OFF AND LOAD, PROCEED AND TURN LEFT INTO VELD STREET, TURN RIGHT INTO VLEI STREET ALONG THE ROUTE DROP OFF AND LOAD, TURN RIGHT INTO PRETORIA ROAD DROP OFF AND LOAD, PROCEED STRAIGHT INTO OAKMOOR EAST TAXI RANK.

7.1.1.8. OAKMOOR EAST TAXI RANK (Origin), BENONI STATION TAXI RANK (Destination) -GPEMMOCTS1803(1000J01000P100051795)FROM OAKMOOR EAST TAXI RANK LOAD, TURN RIGHT INTO PRETORIA ROAD, PROCEED AND TURN RIGHT INTO R23 PASS WILLOWPARK DROP OFF AND LOAD, PROCEED STRAIGHT AND JOIN HIGH ROAD, PROCEED STRAIGHT AND TURN LEFT INTO GREAT NORTH ROAD DROP OFF AND LOAD, PROCEED STRAIGHT UNTIL TOM JONES STREET ALONG THE ROUTE DROP OFF AND LOAD, PROCEED AND TURN RIGHT INTO HARPUR STREET DROP OFF AND LOAD, TURN LEFT INTO LIVERPOOL STREET DROP OFF AND LOAD, TURN RIGHT INTO LUTOL STREET DROP OFF AND LOAD, TURN RIGHT INTO BENONI TAXI RANK DROP OFF AND LOAD.

IN RETURN: FROM BENONI TAXI RANK, TURN LEFT INTO LUTOL STREET, TURN LEFT INTO LIVERPOOL STREET, TURN RIGHT INTO HARPUR AVENUE, TURN LEFT INTO BUNYAN STREET, PROCEED AND JOIN GREAT NORTH ALONG THE ROUTE LOAD, RETURN BACK THE SAME ROUTE TO OAKMOOR EAST TAXI RANK.

- 7.1.1.9. OAKMOOR EAST TAXI RANK (Origin), DAVEYTON MAIN TAXI RANK (Destination) -GPEMMOCTS1804A2(1000J01001K000051796)FROM OAKMOOR EAST TAXI RANK LOAD, TURN RIGHT INTO PRETORIA ROAD, PROCEED AND TURN LEFT INTO R25, PROCEED UNTIL T-JUNCTION TURN RIGHT INTO R50, TURN RIGHT INTO R555, PROCEED AND TURN RIGHT INTO EISELEN STREET DROP OFF, PROCEED AND TURN RIGHT INTO EMBUSWENI STREET INTO DAVEYTON TAXI RANK DROP OFF AND LOAD AND RETURN BACK THE SAME ROUTE TO OAKMOOR EAST TAXI RANK.
- 7.1.1.1 OAKMOOR EAST TAXI RANK (Origin), Witbank (Witbank) (Destination) -GPEMMOCTS1807(1000J08203FF10051797)FROM OAKMOOR EAST TAXI RANK LOAD, TURN RIGHT INTO PRETORIA ROAD, PROCEED AND TURN LEFT INTO R25 PROCEED UNTIL T-JUNCTION TURN RIGHT INTO R50 ALONG THE ROUTE DROP OFF AND LOAD, PROCEED UNTIL BAPSFONTEIN CORNER R25 AND R50, TURN LEFT INTO R25 PROCEED STRAIGHT ALONG THE ROUTE DROP OFF AND LOAD, PROCEED AND TURN RIGHT INTO N4, PROCEED AND OFF RAMP LEFT AT WITBANK, TURN LEFT INTO EADIE STREET, TURN RIGHT INTO TALJAARD STREET PROCEED TO JOIN WITBANK MAIN TAXI RANK DROP OFF AND LOAD AND RETURN BACK SAME ROUTE TO OAKMOOR EAST TAXI RANK.
- 7.1.1.1 OAKMOOR EAST TAXI RANK (Origin), BAPSFONTEIN CORNER M44 AND R50 NEXT TO BP GARAGE (Destination) -GPEMMOCTS1805(1000J01000P100051798)FROM OAKMOOR EAST TAXI RANK LOAD, TURN RIGHT INTO PRETORIA ROAD, PROCEED AND TURN LEFT INTO R25 PROCEED UNTIL T-JUNCTION TURN RIGHT INTO R50 ALONG THE ROUTE DROP OFF AND LOAD, PROCEED UNTIL BAPSFONTEIN CORNER M44 AND R50 NEXT TO BP GARAGE DROP OFF AND LOAD AND RETURN BACK THE SAME ROUTE TO OAKMOOR EAST TAXI RANK.
- 7.1.1.1 OAKMOOR EAST TAXI RANK (Origin), DAVEYTON MAIN TAXI RANK (Destination) -GPEMMOCTS1804A1(1000J01001K000051799)FROM OAKMOOR EAST TAXI RANK LOAD, TURN RIGHT INTO PRETORIA ROAD, PROCEED AND JOIN R23 PROCEED AND CROSS R21, TURN LEFT AND JOIN 3RD AVENUE, PROCEED AND JOIN ELM STREET, PROCEED AND JOIN BIRCH STREET, PROCEED STRAIGHT UNTIL T-JUNCTION TURN LEFT INTO ZESTFONTEIN STREET AND PROCEED TO PRETORIA ROAD DROP OFF ANDTURN RIGHT INTO R51 GELDENHUIS STREET, PROCEED UNTIL FOURWAY STOP AND TURN RIGHT INTO DURANDT STREET DROP OFF, PROCEED INTO KINGSWAY STREET TURN LEFT INTO HEALD STREET, DROP OFF, PROCEED AND JOIN EISELEN STREET, TURN LEFT INTO MBUSWENI STREET INTO DAVEYTON TAXI RANK DROP OFF AND LOAD AND RETURN BACK THE SAME ROUTE TO OAKMOOR EAST TAXI RANK.
- 7.1.1.1 OAKMOOR EAST TAXI RANK (Origin), KEMPTON PARK MAIN TAXI RANK (Destination) -GPEMMOCTS1801(1000J01001K600051800)FROM OAKMOOR EAST TAXI RANK LOAD, TURN RIGHT INTO PRETORIA ROAD, ALONG THE ROUTE DROP OFF AND LOAD, PROCEED STRAIGHT AND TURN LEFT INTO KRAAYENBRINK INTO KEMPTON PARK MAIN TAXI RANK DROP OFF AND LOAD AND RETURN BACK THE SAME ROUTE TO OAKMOOR EAST TAXI RANK.
- 7.1.1.1 OAKMOOR EAST TAXI RANK (Origin), KEMPTON PARK MAIN TAXI RANK (Destination) -GPEMMOCTS1801A1(1000J01001K600051801)FROM OAKMOOR EAST TAXI RANK LOAD, TURN RIGHT INTO PRETORIA ROAD DROP OFF AND LOAD, TURN LEFT INTO VLEI STREET DROP OFF AND LOAD, PROCEED INTO 280

This gazette is also available free online at www.gpwonline.co.za

VELD STREET DROP OFF AND LOAD, TURN RIGHT INTO DANN ROAD DROP OFF AND LOAD, PROCEED AND TURN RIGHT INTO MONUMENT ROAD DROP OFF AND LOAD, TURN RIGHT INTO CENTRAL ROAD, TURN RIGHT INTO PRETORIA ROAD ALONG THE ROUTE DROP OFF AND LOAD, TURN LEFT INTO KRAAYENBRINK INTO KEMPTON PARK TAXI RANK, DROP OFF AND LOAD AND RETURN BACK THE SAME ROUTE TO OAKMOOR EAST TAXI RANK.

- 7.1.1.1 BIRCHLEIGH STATION(LAY-BEY) (Origin), CORNER QUININE STREET & MONUMENT STREET (KEMPTON PARK) (Destination) - GPEMMOCTS1802A1(1000JD1000JD00051802)FROM BIRCHEIGH STATION (LAY-BEY) LOAD, TURN LEFT INTO PRETORIA ROAD, PROCEED AND TURN RIGHT INTO VLEI STREET DROP OFF AND LOAD, TURN LEFT INTO VELD STREET DROP OFF AND LOAD, PROCEED INTO QUININE STREET OR BRAAMBOS STREET DROP OFF AND LOAD, TURN RIGHT INTO MONUMENT STREET DROP OFF AND LOAD PROCEED TO CORNER QUININE STREET & MONUMENT STREET DROP OFF AND LOAD, U-TURN, PROCEED ON MONUMENT STREET DROP OFF AND LOAD PROCEED AND TURN RIGHT INTO RIETFONTEIN ROAD, PROCEED STRAIGHT AND TURN LEFT BEUKES STREET DROP OFF AND LOAD, TURN RIGHT INTO PRETORIA ROAD DROP OFF AND LOAD, TURN LEFT INTO BIRCHLEIGH STATION (LAY-BEY).
- 7.1.1.1 BIRCHLEIGH STATION(LAY-BEY) (Origin), CORNER QUININE STREET & MONUMENT STREET (KEMPTON PARK) (Destination) GPEMMOCTS1802(1000JD1000JD00051803)FROM BIRCHLEIGH STATION (LAY-BEY) LOAD, TURN LEFT INTO PRETORIA ROAD, PROCEED AND TURN RIGHT INTO VLEI STREET DROP OFF AND LOAD, TURN LEFT INTO VELD STREET DROP OFF AND LOAD, PROCEED INTO QUININE STREET OR BRAAMBOS STREET DROP OFF AND LOAD, TURN RIGHT INTO MONUMENT STREET DROP OFF AND LOAD, TURN RIGHT INTO MONUMENT STREET DROP OFF AND LOAD, PROCEED TO CORNER QUININE STREET & MONUMENT STREET DROP OFF AND LOAD, PROCEED AND TURN RIGHT INTO RIETFONTEIN ROAD/ TURN, LEFT INTO VLEI STREET DROP OFF AND LOAD, PROCEED AND TURN RIGHT INTO RIETFONTEIN ROAD/ TURN LEFT INTO VLEI STREET DROP OFF AND LOAD, PROCEED AND TURN RIGHT INTO POORT STREET DROP OFF AND LOAD, PROCEED AND TURN RIGHT INTO POORT STREET DROP OFF AND LOAD, PROCEED AND TURN RIGHT INTO POORT STREET DROP OFF AND LOAD, TURN LEFT INTO VLEI STREET DROP OFF AND LOAD, PROCEED AND TURN RIGHT INTO POORT STREET DROP OFF AND LOAD, TURN LEFT INTO VLEI STREET DROP OFF AND LOAD, PROCEED AND TURN RIGHT INTO POORT STREET DROP OFF AND LOAD, TURN LEFT INTO VLEI STREET DROP OFF AND LOAD, TURN LEFT INTO VLEI STREET DROP OFF AND LOAD, TURN LEFT INTO PRETORIA ROAD DROP OFF AND LOAD, TURN RIGHT INTO BIRCHLEIGH STATION (LAY-BEY).
- 7.1.1.1 VAN RIEBEECK(STATION ) TEMPORARY ALLOCATED TAXI RANK (Origin), VILLAGE CORNER ZUURFONTEIN ROAD AND ORANGE RIVER ROAD TEMPORARY ALLOCATED TAXI RANK (Destination) -GPEMM(MATA)1604(1001TF1001TB00054570)FROM VAN RIEBEECK PARK STATION TEMPORARY ALLOCATED TAXI RANK LOAD, TURN RIGHT INTO PANORAMA ROAD PROCEED AND JOIN SOUT PANS BERG TURN LEFT INTO DRAKENSBERG STREET ,TURN RIGHT INTO DE WIEKUS STREET TURN LEFT INTO BONTEBOK ROAD TURN RIGHT INTO STERGMAN STREET TURN LEFT INTO ORANGE RIVIER PROCEED STRAIGHT TO VILLAGE TAXI RANK RETURN SAME ROUTE
- 7.1.1.1 NORKEM PARK SHOPPING CENTRE TEMPORARY ALLOCATD TAXI RANK (Origin), KEMPTON PARK TEMPORARY ALLOCATED TAXI RANK (Destination) - GPEMM(MATA)1603(1001TD1001NH00054566)FROM NORKEM PARK SHOPPING CENTRE TEMPORARY ALLOCATED TAXI RANK LOAD, PROCEED INTO JAMES STREET, TURN RIGHT INTO QUINTUS VAN DER WALT STREET, TURN RIGHT INTO TENKWA STREET TURN LEFT MOOI FONTEIN ROAD DROP OFF AND LOAD ,TURN RIGHT INTO STRYDOM ROAD,JOIN EMBREN STREET, TURN RIGHT INTO GETRUDE STREET, TURN LEFT INTO HERNOU STREET, TURN RIGHT INTO EMBEREN STREET TURN RIGHT INTO PONGOLA ROAD, TURN RIGHT INTO TOTAL DAVE,PROCEED STRAIGHT TO KROMBERG STREET ,TURN RIGHT INTO WATER TRAPPEL STREET DROP OFF AND LOAD TURN RIGHT INTO PIET MY VROU TURN RIGHT INTO BAXWOOD STREET LEFT INTO EBONY STREET TURN LEFT INTO ISKHALI TURN RIGHT INTO ISIMUKU STREET AND RETURN BACK THE SAME ROUTE TO PIET MY VROU TURN RIGHT INTO GERANIUM STREET TURN LEFT INTO KWARTEL STREET ,PROCEED TO JOIN DE WIEKUS ROAD PROCEED TO JOIN DUVENHUGE TURN LEFT INTO C.R. SWART DRIVE TURN RIGHT TO OLD PRETORIA ROAD RETURN BACK THE SAME ROUTE TO KEMPTON CITY TEMPORARY ALLOCATED TAXI RANK.
- 7.1.1.1 BIRCHLEIGH TAXI RANK (Origin), VILLAGE CORNER ZUURFONTEIN ROAD AND ORANGE RIVER ROAD TEMPORARY ALLOCATED TAXI RANK (Destination) - GPEMM(MATA)1602(1001TC1001TB00054565)FROM BIRCHLEIGH TAXI RANK LOAD, TURN RIGHT INTO MATUMI STREET, TURN LEFT INTO UITSTERHOUT STREET, PROCEED STRAIGHT AND TURN LEFT INTO P91 DROP OFF AND LOAD, TURN RIGHT INTO MOOIRIVER STREET DROP OFF AND LOAD, PROCEED STRAIGHT AND TURN LEFT INTO PONGOLA DRIVE DROP OFF AND LOAD, TURN RIGHT INTO NAMAKWADUIF STREET DROP OFF AND LOAD, TURN LEFT INTO KROMBERG STREET DROP OFF AND LOAD, TURN RIGHT INTO WATERTRAPER STREET DROP OFF AND LOAD, TURN RIGHT INTO PIET MEVROU STREET DROP OFF AND LOAD, PROCEED AND TURN RIGHT INTO PIET MEVROU STREET DROP OFF AND LOAD, PROCEED AND TURN LEFT BAXWOOD STREET DROP OFF AND LOAD, TURN RIGHT INTO ISIMOK STREET DROP OFF AND LOAD, RETURN BACK THE SAME ROUTE UNTIL PIET MEVROU STREET, PROCEED AND TURN RIGHT INTO GERANUIM STREET DROP OFF AND LOAD, TURN LEFT INTO KWARTEL STREET DROP OFF AND LOAD, PROCEED AND TURN RIGHT INTO BERGRIVIER STREET DROP OFF AND LOAD, TURN RIGHT INTO GERANUIM STREET DROP OFF AND LOAD, TURN LEFT INTO KWARTEL STREET DROP OFF AND LOAD, PROCEED AND TURN RIGHT INTO BERGRIVIER STREET DROP OFF AND LOAD, TURN LEFT INTO ORANGE RIVER ROAD PROCEED TO VILLAGE CORNER ZUURFONTEIN ROAD AND ORANGE ROAD TEMPORARY ALLOCATED TAXI RANK.
- 7.1.1.2 BIRCHLEIGH TAXI RANK (Origin), VILLAGE CORNER ZUURFONTEIN ROAD AND ORANGE RIVER ROAD TEMPORARY ALLOCATED TAXI RANK (Destination) - GPEMM(MATA)1602A2(1001TC1001TB00054569)FROM

BIRCHLEIGH TAXI RANK LOAD, TURN RIGHT INTO MATUMI STREET, TURN LEFT INTO UITSTERHOUT STREET, PROCEED STRAIGHT AND TURN LEFT INTO P91 DROP OFF AND LOAD, TURN RIGHT INTO MOOIRIVER STREET DROP OFF AND LOAD TURN RIGHT INTO JAMESWRIGHT STREET DROP OFF AND LOAD, TURN RIGHT INTO QUEENTAS VAN DER WALT STREET DROP OFF AND LOAD, PROCEED AND TURN RIGHT INTO TENKWA STREET DROP OFF AND LOAD, TURN LEFT INTO MOOIFONTEIN STREET DROP OFF AND LOAD, TURN RIGHT INTO STRYDOM STREET DROP OFF AND LOAD, TURN RIGHT INTO GETRUDE STREET DROP OFF AND LOAD, TURN RIGHT INTO STRYDOM STREET DROP OFF AND LOAD, TURN RIGHT INTO GETRUDE STREET DROP OFF AND LOAD, TURN LEFT INTO LYDIA STREET DROP OFF AND LOAD, TURN LEFT INTO HERMO STREET DROP OFF AND LOAD, TURN RIGHT INTO PONGOLA RIVER STREET DROP OFF AND LOAD, TURN RIGHT INTO TOTALDAUIF STREET DROP OFF AND LOAD, PROCEED AND JOIN KROMBERG STREET DROP OFF AND LOAD, TURN RIGHT INTO PONGOLA STREET DROP OFF AND LOAD, TURN LEFT INTO KWARTEL STREET DROP OFF AND LOAD TURN RIGHT INTO PONGOLA STREET DROP OFF AND LOAD, TURN LEFT INTO KWARTEL STREET DROP OFF AND LOAD TURN RIGHT INTO PONGOLA STREET DROP OFF AND LOAD, TURN LEFT INTO WILAGE CORNER ZUURFONTEIN ROAD AND ORANGER RIVER ROAD DROP OFF AND LOAD, TURN LEFT INTO VILLAGE CORNER ZUURFONTEIN ROAD AND ORANGER RIVER ROAD TEMPORARY ALLOCATED TAXI RANK DROP OFF AND LOAD, RETURN BACK THE SAME ROUTE TO BIRCHLEIGH TAXI RANK.

- 7.1.1.2 KAALFONTEIN STATION MAIN TAXI RANK (Origin), Polokwane Indian Centre Taxi rank (Destination) -GPEMM(MATA)1611(1001QS50023G10171935)KAALFONTEIN STATION TURN LEFT INTO P91 RD, LEFT INTO PRETORIA RD/M57 RD, AT THE ROBOT TURN RIGHT INTO R25, TURN LEFT INTO R21, PROCEED STRAIGHT INTO N1 HIGHWAY, PROCEED STRAIGHT AND TURN LEFT INTO MOOKGOPHONG ON R101 RD, PROCEED STRAIGHT ON R101 INTO THABO MBEKI DRIVE (MOKOPANE), PROCEED STRAIGHT INTO GROBLER STREET (POLOKWANE) TURN LEFT INTO MARKET STREET, PRROCEED TO INDIAN CENTER TAXI RANK. B. KAALFONTEIN STATION TURN LEFT INTO P91 RD, LEFT INTO PRETORIA RD/M57 RD, AT THE ROBOT TURN RIGHT INTO R25, TURN LEFT INTO R21, PROCEED STRAIGHT INTO N1 HIGHWAY, TURN RIGHT INTO R37, TURN LEFT INTO TO GA- MAJA/ GA-CHUENE, PROCEED STRAIGHT TO BOYNE TAXI RANK. RETURN BACK THE ROUTE
- 7.1.1.2 KAALFONTEIN STATION MAIN TAXI RANK (Origin), Giyani Taxi Rank (Destination) -GPEMM(MATA)1610(1001QS5001EP10171938)KAALFONTEIN STATION TURN LEFT INTO P91 RD, LEFT INTO PRETORIA RD/M57 RD, AT THE ROBOT TURN RIGHT INTO R25, TURN LEFT INTO R21, PROCEED STRAIGHT INTO N1 HIGHWAY, PROCEED STRAIGHT AND TURN LEFT INTO MOOKGOPHONG ON R101 RD, PROCEED STRAIGHT ON R101 INTO THABO MBEKI DRIVE (MOKOPANE), PROCEED STRAIGHT INTO GROBLER STREET (POLOKWANE), TURN LEFT INTO N1 AND PROCEED STRAIGHT TO GIYANI, MALAMULELE. LOAD AND OFFLOAD. RETURN BACK THE SAME ROUTE
- 7.1.1.2 ZUURFONTEIN (M18) (Kempton Park Other) (Origin), KAALFONTEIN STATION MAIN TAXI RANK (Destination) -GPEMM(MATA(1606(1368XJ1001QS00173329)VILLAGE CORNER ZUURFONTEIN ROAD AND ORANGE RIVER ROAD TEMPORARY ALLOCATED TAXI RANK KAALFONTEIN RAILWAY STATION TEMPORARY ALLOCATED TAX RANK FROM VILLAGE CORNER ZUURFONTEIN ROAD AND ORANGE RIVER ROAD TEMPORARY ALLOCATED TAXI RANK LOAD, TURN RIGHT INTO ORANGE RIVIER TURN RIGHT INTO KWARTEL STREET TURN LEFT TO P91, PROCEED STRAIGHT INTO PRETORIA ROAD TURN LEFT INTO SAM MULELE PROCEED INTO ESSELLEN PARK DROP OFF AND LOAD RETURN SAME ROUTE TO VILLAGE, JOIN PRETORIA ROAD TURN RIGHT INTO KAALFONTEIN RAILWAY STATION TEMPORARY ALLOCATED TAXI RANK DROP OFF AND LOAD RETURN BACK THE SAME ROUTE TO VILLAGE, CORNER ZUURFONTEIN ROAD AND ORANGE RIVER ROAD TEMPORARY ALLOCATED TAXI RANK.
- 7.1.1.2 ZUURFONTEIN (M18) (Kempton Park Other) (Origin), ESSELEN PARK TEMPORARY ALLOCATED TAXI RANK (Destination) - GPEMM(MATA)1607A1(1368XJ1001TH00173331)FROM VILLAGE CORNER ZUURFONTEIN ROAD AND ORANGE RIVER ROAD TEMPORARY ALLOCATED TAXI RANK LOAD, TURN RIGHT INTO ORANGE RIVER TURN RIGHT INTO BERG RIVER TURN LEFT INTO KWARTEL DROP OFF AND LOAD TURN RIGHT INTO PONGOLA STREET DROP OFF AND LOAD, TURN LEFT INTO KROMBERG DROP OFF AND LOAD AND JOIN TORTEL DUIF DRIVE TURN LEFT AND JOIN PONGOLA STREET, TURN LEFT INTO EMBEREN STREET, TURN LEFT INTO DE WALD STREET DROP OFF AND LOAD PROCEED TO LYDIA STREET, PROCEED STRAIGHT TO ESSELEN PARK TEMPORARY ALLOCATED TAXI RANK, DROP OFF AND LOAD RETURN BACK THE SAME ROUTE TO VILLAGE, CORNER ZUURFONTEIN ROAD AND ORANGE RIVER ROAD TEMPORARY ALLOCATED TAXI RANK.
- 7.1.1.2 KAALFONTEIN STATION MAIN TAXI RANK (Origin), Bochum (Blouberg Rural) (Destination) -GPEMM(MATA)1608(1001QS52085Z10173338)KAALFONTEIN STATION TURN LEFT INTO P91 RD, LEFT INTO PRETORIA RD/M57 RD, AT THE ROBOT TURN RIGHT INTO R25, TURN LEFT INTO R21, PROCEED STRAIGHT INTO N1 HIGHWAY, PROCEED STRAIGHT AND TURN LEFT INTO MOOKGOPHONG ON R101 RD, PROCEED STRAIGHT ON R101, TURN LEFT INTO STERKRIVIER RD, PROCEED INTO R518 (MARKEN) TURN RIGHT AND TURN LEFT INTO MAPELA, MOSESETSANE, BAKENBERG, PHAFOLA, RAOWELE, TURN LEFT INTO N11 PROCEED STRAIGHT ON N11 UNTIL TURN RIGHT TO SALTLAKE OFFRAMP TO MOHLOPING, MANGKGODI, DIEPLOOT, LETSWATA, ACHIBALD, GIDEON, WEGDRAAI, ELDORADO. DROP OFF AND LOAD.

RETURN ROUTE: SAME UNTIL KAALFONTEIN STATION.

7.1.1.2 KAALFONTEIN STATION MAIN TAXI RANK (Origin), Bochum (Blouberg Rural) (Destination) -GPEMM(MATA)1608A1(1001QS52085Z10173341)KAALFONTEIN STATION TURN LEFT INTO P91 RD, LEFT INTO PRETORIA RD/M57 RD, AT THE ROBOT TURN RIGHT INTO R25, TURN LEFT INTO R21, PROCEED STRAIGHT INTO N1 HIGHWAY, PROCEED STRAIGHT AND TURN LEFT INTO MOOKGOPHONG ON R101 RD, PROCEED STRAIGHT ON R101 INTO THABO MBEKI DRIVE, TURN LEFT INTO NELSON MANDELA DRIVE/N11. DRIVE ON N11 UNTIL GROBLER'S BRIDGE. DROP OFF AND LOAD

RETURN ROUTE: SAME UNTIL KAALFONTEIN STATION

- 7.1.1.2 VILLAGE CORNER ZUURFONTEIN ROAD AND ORANGE RIVER ROAD TEMPORARY ALLOCATED TAXI RANK (Origin), KEMPTON CITY TEMPORARY ALLOCATED TAXI RANK (Destination) -GPEMM(MATA)1605(1001TB1001TE00054997)FROM VILLAGE ZUURFONTEIN ROAD AND ORANGE RIVER ROAD TEMPORARY ALLOCATED TAXI RANK LOAD, JOIN ORANGE RIVER TURN RIGHT INTO BERG RIVIER TURN RIGHT INTO KWARTEL STREET TURN LEFT INTO P91, TURN RIGHT INTO SOUT PANS BERG PROCEED STRAIGHT AND JOIN KELVIN ROAD PROCEED STRAIGHT INTO FESTIVAL MALL DROP OFF AND LOAD, TURN RIGHT INTO C.R. SWART TURN RIGHT INTO OLD PRETORIA ROAD PROCEED STRAIGHT TO KEMPTON CITY TEMPORARY ALLOCATED TAXI RANK DROP OFF AND LOAD, RETURN BACK THE SAME ROUTE TO VILLAGE, CORNER ZUURFONTEIN ROAD AND ORANGE RIVER ROAD TEMPORARY ALLOCATED TAXI RANK
- 7.1.1.2 VILLAGE CORNER ZUURFONTEIN ROAD AND ORANGE RIVER ROAD TEMPORARY ALLOCATED TAXI RANK (Origin), ESSELEN PARK TEMPORARY ALLOCATED TAXI RANK (Destination) -GPEMM(MATA)1607(1001TB1001TH00054575)FROM VILLAGE CORNER ZUURFONTEIN ROAD AND ORANGE RIVER ROAD TEMPORARY ALLOCATED TAXI RANK LOAD, TURN RIGHT INTO ORANGE RIVER TURN RIGHT INTO BERG RIVER TURN LEFT INTO KWARTEL DROP OFF AND LOAD TURN RIGHT INTO PONGOLA STREET DROP OFF AND LOAD, TURN LEFT INTO KROMBERG DROP OFF AND LOAD AND JOIN TORTEL DUIF DRIVE TURN LEFT AND JOIN PONGOLA STREET, TURN LEFT INTO EMBEREN STREET, TURN LEFT INTO DE WALD STREET DROP OFF AND LOAD PROCEED TO LYDIA STREET, PROCEED STRAIGHT TO ESSELEN PARK TEMPORARY ALLOCATED TAXI RANK, DROP OFF AND LOAD RETURN BACK THE SAME ROUTE TO VILLAGE, CORNER ZUURFONTEIN ROAD AND ORANGE RIVER ROAD TEMPORARY ALLOCATED TAXI RANK.
- 7.1.1.2 KAALFONTEIN STATION MAIN TAXI RANK (Origin), Bochum (Blouberg Rural) (Destination) -GPEMM(MATA)1608A2(1001QS52085Z10173342)KAALFONTEIN STATION TURN LEFT INTO P91 RD, LEFT INTO PRETORIA RD/M57 RD, AT THE ROBOT TURN RIGHT INTO R25, TURN LEFT INTO R21, PROCEED STRAIGHT INTO N1 HIGHWAY, NYL PLAZA TURN LEFT INTO MODIMOLLE, VAALWATER, TURN RIGHT INTO MELKRIVIER, TURN LEFT INTO R518(MARKEN) TO BALTIMORE AND TURN LEFT INTO N11, TURN RIGHT TO TOLWE, MOTADI, GIDEON TAXI RANK. DROP OFF AND LOAD

RETURN ROUTE: SAME UNTIL KAALFONTEIN STATION

7.1.1.3 KAALFONTEIN STATION MAIN TAXI RANK (Origin), Bochum (Blouberg Rural) (Destination) -GPEMM(MATA)1608A3(1001QS52085Z10173345)KAALFONTEIN STATION TURN LEFT INTO P91 RD, LEFT INTO PRETORIA RD/M57 RD, AT THE ROBOT TURN RIGHT INTO R25, TURN LEFT INTO R21, PROCEED STRAIGHT INTO N1 HIGHWAY, PROCEED STRAIGHT AND TURN LEFT INTO MOOKGOPHONG ON R101 RD, PROCEED STRAIGHT ON R101 INTO THABO MBEKI DRIVE (MOKOPANE), PROCEED STRAIGHT INTO GROBLER STREET (POLOKWANE) TURN LEFT INTO MARKET STREET, PROCEED UNTIL THE SPLIT INTO R527, PROCEED TO DENDRON, BOCHUM, ALLDAYS AND RETURN. DROP OFF AND LOAD

RETURN ROUTE: SAME UNTIL KAALFONTEIN STATION

- 7.1.1.3 Birch Acres (Kempton Park/Tembisa) (Origin), BOSMAN (Daspoort) (Destination) -GPEMM(MATA)1607A(1205LR136USR10173335)BIRCH ACRES MALL TAXI RANK, TURN RIGHT INTO ISIMUKU STR, TURN RIGHT INTO RESTSTINKWOOD STR, TURN LEFT INTO MUNII STR, PROCEED STRAIGHT ON MUNII STR, TURN LEFT INTO KROMBEK STR, JOIN TORTELDUIF STR, AND PROCEED STRAIGHT WITH TORTELDUIF STR, STOP STREET TURN LEFT INTO PONGOLA RIVIER DRIVE, TURN RIGHT INTO MOOIFONTEIN RD, AT ROBOT TURN LEFT INTO P91 RD, TURN LEFT INTO PRETORIA RD/M57 RD, TURN RIGHT INTO R25, TURN LEFT INTO R21, PROCEED AND JOIN VADERWALDT STREET, PROCEED AND JOIT PRISLOO STREET OFFLOAD AND LOAD AT ANDRIES AND BOSMAN STRRET.
- 7.1.1.3 Birch Acres (Kempton Park/Tembisa) (Origin), NOORD (Johannesburg CBD) (Destination) -GPEMM(MATA)1607B(1205LR135KF810173337)BIRCH ACRES MALL TAXI RANK TURN RIGHT INTO ISIMUKU STR, TURN LEFT INTO ISIKALI STREET, TURN RIGHT INTO EBONY STREET, TURN RIGHT INTO TAMBOKIE STREET, TURN LEFT INTO PIET-MY-VROU AVENUE, PROCEED TO KWARTEL ROAD, TURN RIGHT INTO R25 TOWARDS JOHANNESBURG, TURN LEFT INTO N3, PROCEED AND JOIN R24 WEST TO JOHANNESBURG, PROCEED AND JOIN COMMISSIONER STREET, TURN RIGHT INTO TROYE STREET TO NOORD TAXI RANK AND TURN BACK THE SAME ROUTE.

7.1.1.3 Birch Acres (Kempton Park/Tembisa) (Origin), Bochum (Blouberg Rural) (Destination) -

GPEMM(MATA)1608A4(1205LR52085Z10173347)BIRCH ACRES MALL TAXI RANK TURN RIGHT INTO ISIMUKU STR, TURN RIGHT INTO RESTSTINKWOOD STR, TURN LEFT INTO MUNII STR, PROCEED STRAIGHT ON MUNII STR, TURN LEFT INTO KROMBEK STR, JOIN TORTELDUIF STR, AND PROCEED STRAIGHT WITH TORTELDUIF STR, STOP STREET TURN LEFT INTO PONGOLA RIVIER DRIVE, TURN RIGHT INTO MOOIFONTEIN RD, AT ROBOT TURN LEFT INTO P91 RD, TURN LEFT INTO PRETORIA RD/M57 RD, TURN RIGHT INTO R25, TURN LEFT INTO R21, PROCEED INTO N1 HIGHWAY, DRIVE PAST MOOKGOPHONG ON R101, JOIN THABO MBEKI INTO N1 UNTIL INTO GROBLER STR, TURN LEFT INTO MARKET STR UNTIL INTO R527 THROUGH TO DENDRON, BOCHUM, ENDERMARK, KGOBOKANANG, VIVO, ALLDAYS AND RETUN. DROP OFF AND LOAD

RETURN ROUTE: SAME TO KAALFONTEIN STATION / BIRCH ACRES MALL

1) AOGPGP0125482 2) IL MAHLANGU 6906225580085	3) PO BOX 7512, PETIT, BABSFONTEIN, 1512
9	BIRCHLEIGH OAKMOOR TAXI ASSOCIATION
4) not available New OL	5) 1 x 15 (Seating)
6)	Gazette Number: EKU - New App 31 (10 Sep 2018)

- 7.1.) Proposed List of Routes
- 7.1.1.) Minibus taxi-type service
- 7.1.1.1. BIRCHLEIGH TAXI RANK (Origin), VILLAGE CORNER ZUURFONTEIN ROAD AND ORANGE RIVER ROAD TEMPORARY ALLOCATED TAXI RANK (Destination) - GPEMM(MATA)1602A2(1001TC1001TB00054569)FROM BIRCHLEIGH TAXI RANK LOAD, TURN RIGHT INTO MATUMI STREET, TURN LEFT INTO UITSTERHOUT STREET, PROCEED STRAIGHT AND TURN LEFT INTO P91 DROP OFF AND LOAD, TURN RIGHT INTO MOOIRIVER STREET DROP OFF AND LOAD TURN RIGHT INTO JAMESWRIGHT STREET DROP OFF AND LOAD, TURN RIGHT INTO QUEENTAS VAN DER WALT STREET DROP OFF AND LOAD, PROCEED AND TURN RIGHT INTO TENKWA STREET DROP OFF AND LOAD, TURN LEFT INTO MOOIFONTEIN STREET DROP OFF AND LOAD, TURN RIGHT INTO STRYDOM STREET DROP OFF AND LOAD, TURN RIGHT INTO GETRUDE STREET DROP OFF AND LOAD, TURN LEFT INTO LYDIA STREET DROP OFF AND LOAD, TURN LEFT INTO HERMO STREET DROP OFF AND LOAD, TURN RIGHT INTO EMBRAN STREET DROP OFF AND LOAD, TURN RIGHT INTO PONGOLA RIVER STREET DROP OFF AND LOAD, TURN RIGHT INTO TOTALDAUIF STREET DROP OFF AND LOAD, PROCEED AND JOIN KROMBERG STREET DROP OFF AND LOAD, TURN RIGHT INTO PONGOLA STREET DROP OFF AND LOAD, TURN LEFT INTO KWARTEL STREET DROP OFF AND LOAD TURN RIGHT INTO BERGRIVER STREET DROP OFF AND LOAD, TURN LEFT INTO ORANGE RIVER ROAD DROP OFF AND LOAD, TURN LEFT INTO VILLAGE CORNER ZUURFONTEIN ROAD AND ORANGER RIVER ROAD TEMPORARY ALLOCATED TAXI RANK DROP OFF AND LOAD. RETURN BACK THE SAME ROUTE TO BIRCHLEIGH TAXI RANK.
- 7.1.1.2. VAN RIEBEECK(STATION ) TEMPORARY ALLOCATED TAXI RANK (Origin), VILLAGE CORNER ZUURFONTEIN ROAD AND ORANGE RIVER ROAD TEMPORARY ALLOCATED TAXI RANK (Destination) -GPEMM(MATA)1604(1001TF1001TB00054570)FROM VAN RIEBEECK PARK STATION TEMPORARY ALLOCATED TAXI RANK LOAD, TURN RIGHT INTO PANORAMA ROAD PROCEED AND JOIN SOUT PANS BERG TURN LEFT INTO DRAKENSBERG STREET ,TURN RIGHT INTO DE WIEKUS STREET TURN LEFT INTO BONTEBOK ROAD TURN RIGHT INTO STERGMAN STREET TURN LEFT INTO ORANGE RIVIER PROCEED STRAIGHT TO VILLAGE TAXI RANK RETURN SAME ROUTE
- 7.1.1.3. BIRCHLEIGH TAXI RANK (Origin), VILLAGE CORNER ZUURFONTEIN ROAD AND ORANGE RIVER ROAD TEMPORARY ALLOCATED TAXI RANK (Destination) - GPEMM(MATA)1602(1001TC1001TB00054565)FROM BIRCHLEIGH TAXI RANK LOAD, TURN RIGHT INTO MATUMI STREET, TURN LEFT INTO UITSTERHOUT STREET, PROCEED STRAIGHT AND TURN LEFT INTO P91 DROP OFF AND LOAD, TURN RIGHT INTO MOOIRIVER STREET DROP OFF AND LOAD, PROCEED STRAIGHT AND TURN LEFT INTO PONGOLA DRIVE DROP OFF AND LOAD, TURN RIGHT INTO NAMAKWADUIF STREET DROP OFF AND LOAD, TURN LEFT INTO KROMBERG STREET DROP OFF AND LOAD, TURN RIGHT INTO WATERTRAPER STREET DROP OFF AND LOAD, TURN RIGHT INTO PIET MEVROU STREET DROP OFF AND LOAD, PROCEED AND TURN RIGHT INTO STREET DROP OFF AND LOAD, TURN RIGHT INTO EBONY STREET DROP OFF AND LOAD, PROCEED AND TURN LEFT BAXWOOD STREET DROP OFF AND LOAD, TURN RIGHT INTO ISIMOK STREET DROP OFF AND LOAD, RETURN BACK THE SAME ROUTE UNTIL PIET MEVROU STREET, PROCEED AND TURN RIGHT INTO GERANUIM STREET DROP OFF AND LOAD, TURN LEFT INTO KWARTEL STREET DROP OFF AND LOAD, PROCEED AND TURN RIGHT INTO BERGRIVIER STREET DROP OFF AND LOAD, TURN LEFT INTO ORANGE RIVER ROAD PROCEED TO VILLAGE CORNER ZUURFONTEIN ROAD AND ORANGE ROAD TEMPORARY ALLOCATED TAXI RANK.
- 7.1.1.4. NORKEM PARK SHOPPING CENTRE TEMPORARY ALLOCATD TAXI RANK (Origin), KEMPTON PARK TEMPORARY ALLOCATED TAXI RANK (Destination) - GPEMM(MATA)1603(1001TD1001NH00054566)FROM NORKEM PARK SHOPPING CENTRE TEMPORARY ALLOCATED TAXI RANK LOAD, PROCEED INTO JAMES STREET, TURN

RIGHT INTO QUINTUS VAN DER WALT STREET, TURN RIGHT INTO TENKWA STREET TURN LEFT MOOI FONTEIN ROAD DROP OFF AND LOAD ,TURN RIGHT INTO STRYDOM ROAD,JOIN EMBREN STREET, TURN RIGHT INTO GETRUDE STREET, TURN LEFT INTO HERNOU STREET ,TURN RIGHT INTO EMBREN STREET TURN RIGHT INTO PONGOLA ROAD , TURN RIGHT INTO TOTAL DAVE,PROCEED STRAIGHT TO KROMBERG STREET ,TURN RIGHT INTO WATER TRAPPEL STREET DROP OFF AND LOAD TURN RIGHT INTO PIET MY VROU TURN RIGHT INTO BAXWOOD STREET LEFT INTO EBONY STREET TURN LEFT INTO ISKHALI TURN RIGHT INTO ISIMUKU STREET AND RETURN BACK THE SAME ROUTE TO PIET MY VROU TURN RIGHT INTO GERANIUM STREET TURN LEFT INTO KWARTEL STREET ,PROCEED TO JOIN DE WIEKUS ROAD PROCEED TO JOIN DUVENHUGE TURN LEFT INTO C.R. SWART DRIVE TURN RIGHT TO OLD PRETORIA ROAD RETURN BACK THE SAME ROUTE TO KEMPTON CITY TEMPORARY ALLOCATED TAXI RANK.

- 7.1.1.5. BIRCHLEIGH STATION(LAY-BEY) (Origin), CORNER QUININE STREET & MONUMENT STREET (KEMPTON PARK) (Destination) - GPEMMOCTS1802(1000JD1000JD00051803)FROM BIRCHLEIGH STATION (LAY-BEY) LOAD, TURN LEFT INTO PRETORIA ROAD, PROCEED AND TURN RIGHT INTO VLEI STREET DROP OFF AND LOAD, TURN LEFT INTO VELD STREET DROP OFF AND LOAD, PROCEED INTO QUININE STREET OR BRAAMBOS STREET DROP OFF AND LOAD, TURN RIGHT INTO MONUMENT STREET DROP OFF AND LOAD PROCEED TO CORNER QUININE STREET & MONUMENT STREET DROP OFF AND LOAD, U-TURN, PROCEED ON MONUMENT STREET DROP OFF AND LOAD PROCEED AND TURN RIGHT INTO RIETFONTEIN ROAD/ TURN LEFT INTO VLEI STREET DROP OFF AND LOAD, PROCEED AND TURN RIGHT INTO RIETFONTEIN ROAD/ TURN LEFT INTO VLEI STREET DROP OFF AND LOAD, PROCEED AND TURN RIGHT INTO POORT STREET DROP OFF AND LOAD, PROCEED AND JOIN VELD STREET DROP OFF AND LOAD, TURN LEFT INTO VLEI STREET DROP OFF AND LOAD, PROCEED AND JOIN VELD STREET DROP OFF AND LOAD, TURN RIGHT INTO BIRCHLEIGH STATION (LAY-BEY).
- 7.1.1.6. OAKMOOR EAST TAXI RANK (Origin), KEMPTON PARK MAIN TAXI RANK (Destination) -GPEMMOCTS1801A1(1000J01001K600051801)FROM OAKMOOR EAST TAXI RANK LOAD, TURN RIGHT INTO PRETORIA ROAD DROP OFF AND LOAD, TURN LEFT INTO VLEI STREET DROP OFF AND LOAD, PROCEED INTO VELD STREET DROP OFF AND LOAD, TURN RIGHT INTO DANN ROAD DROP OFF AND LOAD, PROCEED AND TURN RIGHT INTO MONUMENT ROAD DROP OFF AND LOAD, TURN RIGHT INTO CENTRAL ROAD, TURN RIGHT INTO PRETORIA ROAD ALONG THE ROUTE DROP OFF AND LOAD, TURN LEFT INTO KRAAYENBRINK INTO KEMPTON PARK TAXI RANK, DROP OFF AND LOAD AND RETURN BACK THE SAME ROUTE TO OAKMOOR EAST TAXI RANK.
- 7.1.1.7. BIRCHLEIGH STATION(LAY-BEY) (Origin), CORNER QUININE STREET & MONUMENT STREET (KEMPTON PARK) (Destination) - GPEMMOCTS1802A1(1000JD1000JD00051802)FROM BIRCHEIGH STATION (LAY-BEY) LOAD, TURN LEFT INTO PRETORIA ROAD, PROCEED AND TURN RIGHT INTO VLEI STREET DROP OFF AND LOAD, TURN LEFT INTO VELD STREET DROP OFF AND LOAD, PROCEED INTO QUININE STREET OR BRAAMBOS STREET DROP OFF AND LOAD, TURN RIGHT INTO MONUMENT STREET DROP OFF AND LOAD PROCEED TO CORNER QUININE STREET & MONUMENT STREET DROP OFF AND LOAD, U-TURN, PROCEED ON MONUMENT STREET DROP OFF AND LOAD PROCEED AND TURN RIGHT INTO RIETFONTEIN ROAD, PROCEED STRAIGHT AND TURN LEFT BEUKES STREET DROP OFF AND LOAD, TURN RIGHT INTO PRETORIA ROAD DROP OFF AND LOAD, TURN LEFT INTO BIRCHLEIGH STATION (LAY-BEY).
- 7.1.1.8. OAKMOOR EAST TAXI RANK (Origin), DAVEYTON MAIN TAXI RANK (Destination) -GPEMMOCTS1804A1(1000J01001K000051799)FROM OAKMOOR EAST TAXI RANK LOAD, TURN RIGHT INTO PRETORIA ROAD, PROCEED AND JOIN R23 PROCEED AND CROSS R21, TURN LEFT AND JOIN 3RD AVENUE, PROCEED AND JOIN ELM STREET, PROCEED AND JOIN BIRCH STREET, PROCEED STRAIGHT UNTIL T-JUNCTION TURN LEFT INTO ZESTFONTEIN STREET AND PROCEED TO PRETORIA ROAD DROP OFF ANDTURN RIGHT INTO R51 GELDENHUIS STREET, PROCEED UNTIL FOURWAY STOP AND TURN RIGHT INTO DURANDT STREET DROP OFF, PROCEED INTO KINGSWAY STREET TURN LEFT INTO HEALD STREET, DROP OFF, PROCEED AND JOIN EISELEN STREET,TURN LEFT INTO MBUSWENI STREET INTO DAVEYTON TAXI RANK DROP OFF AND LOAD AND RETURN BACK THE SAME ROUTE TO OAKMOOR EAST TAXI RANK.
- 7.1.1.9. OAKMOOR EAST TAXI RANK (Origin), KEMPTON PARK MAIN TAXI RANK (Destination) -GPEMMOCTS1801(1000J01001K600051800)FROM OAKMOOR EAST TAXI RANK LOAD, TURN RIGHT INTO PRETORIA ROAD, ALONG THE ROUTE DROP OFF AND LOAD, PROCEED STRAIGHT AND TURN LEFT INTO KRAAYENBRINK INTO KEMPTON PARK MAIN TAXI RANK DROP OFF AND LOAD AND RETURN BACK THE SAME ROUTE TO OAKMOOR EAST TAXI RANK.
- 7.1.1.1 OAKMOOR EAST TAXI RANK (Origin), Witbank (Witbank) (Destination) -GPEMMOCTS1807(1000J08203FF10051797)FROM OAKMOOR EAST TAXI RANK LOAD, TURN RIGHT INTO PRETORIA ROAD, PROCEED AND TURN LEFT INTO R25 PROCEED UNTIL T-JUNCTION TURN RIGHT INTO R50 ALONG THE ROUTE DROP OFF AND LOAD, PROCEED UNTIL BAPSFONTEIN CORNER R25 AND R50, TURN LEFT INTO R25 PROCEED STRAIGHT ALONG THE ROUTE DROP OFF AND LOAD, PROCEED AND TURN RIGHT INTO N4, PROCEED AND OFF RAMP LEFT AT WITBANK, TURN LEFT INTO EADIE STREET, TURN RIGHT INTO TALJAARD STREET PROCEED TO JOIN WITBANK MAIN TAXI RANK DROP OFF AND LOAD AND RETURN BACK SAME ROUTE TO OAKMOOR EAST TAXI RANK.

- 7.1.1.1 OAKMOOR EAST TAXI RANK (Origin), BAPSFONTEIN CORNER M44 AND R50 NEXT TO BP GARAGE (Destination) -GPEMMOCTS1805(1000J01000P100051798)FROM OAKMOOR EAST TAXI RANK LOAD, TURN RIGHT INTO PRETORIA ROAD, PROCEED AND TURN LEFT INTO R25 PROCEED UNTIL T-JUNCTION TURN RIGHT INTO R50 ALONG THE ROUTE DROP OFF AND LOAD, PROCEED UNTIL BAPSFONTEIN CORNER M44 AND R50 NEXT TO BP GARAGE DROP OFF AND LOAD AND RETURN BACK THE SAME ROUTE TO OAKMOOR EAST TAXI RANK.
- 7.1.1.1 OAKMOOR EAST TAXI RANK (Origin), BENONI STATION TAXI RANK (Destination) -GPEMMOCTS1803(1000J01000P100051795)FROM OAKMOOR EAST TAXI RANK LOAD, TURN RIGHT INTO PRETORIA ROAD, PROCEED AND TURN RIGHT INTO R23 PASS WILLOWPARK DROP OFF AND LOAD, PROCEED STRAIGHT AND JOIN HIGH ROAD, PROCEED STRAIGHT AND TURN LEFT INTO GREAT NORTH ROAD DROP OFF AND LOAD, PROCEED STRAIGHT UNTIL TOM JONES STREET ALONG THE ROUTE DROP OFF AND LOAD, PROCEED AND TURN RIGHT INTO HARPUR STREET DROP OFF AND LOAD, TURN LEFT INTO LIVERPOOL STREET DROP OFF AND LOAD, TURN RIGHT INTO LUTOL STREET DROP OFF AND LOAD, TURN RIGHT INTO BENONI TAXI RANK DROP OFF AND LOAD.

IN RETURN: FROM BENONI TAXI RANK, TURN LEFT INTO LUTOL STREET, TURN LEFT INTO LIVERPOOL STREET, TURN RIGHT INTO HARPUR AVENUE, TURN LEFT INTO BUNYAN STREET, PROCEED AND JOIN GREAT NORTH ALONG THE ROUTE LOAD, RETURN BACK THE SAME ROUTE TO OAKMOOR EAST TAXI RANK.

- 7.1.1.1 OAKMOOR EAST TAXI RANK (Origin), DAVEYTON MAIN TAXI RANK (Destination) -GPEMMOCTS1804(1000J01001K000051793)FROM OAKMOOR EAST TAXI RANK LOAD, TURN RIGHT INTO PRETORIA ROAD, PROCEED STRAIGHT AND JOIN R23 PROCEED AND CROSS R21, TURN LEFT AND JOIN 3RD AVENUE, PROCEED AND JOIN ELM STREET, PROCEED AND JOIN BIRCH STREET, PROCEED STRAIGHT UNTIL T-JUNCTION, TURN RIGHT INTO ZESFONTEIN ROAD, PROCEED AND JOIN PRETORIA ROAD, TURN LEFT INTO SPRINGS ROAD PROCEED AND TURN RIGHT INTO R51, TURN LEFT INTO KERK STREET DROP OFF, PROCEED INTO LURIE STREET DROP OFF, PROCEED AND JOIN TURTON STREET,TURN RIGHT INTO EISELEN STREET ,PROCEED STRAIGHT AND TURN RIGHT INTO MBUSWENI STREET INTO DAVEYTON MAIN TAXI RANK DROP OFF AND LOAD AND RETURN BACK THE SAME ROUTE TO OAKMOOR EAST TAXI RANK.
- 7.1.1.1 OAKMOOR EAST TAXI RANK (Origin), DAVEYTON MAIN TAXI RANK (Destination) -GPEMMOCTS1804A2(1000J01001K000051796)FROM OAKMOOR EAST TAXI RANK LOAD, TURN RIGHT INTO PRETORIA ROAD, PROCEED AND TURN LEFT INTO R25, PROCEED UNTIL T-JUNCTION TURN RIGHT INTO R50, TURN RIGHT INTO R555, PROCEED AND TURN RIGHT INTO EISELEN STREET DROP OFF, PROCEED AND TURN RIGHT INTO EMBUSWENI STREET INTO DAVEYTON TAXI RANK DROP OFF AND LOAD AND RETURN BACK THE SAME ROUTE TO OAKMOOR EAST TAXI RANK.
- 7.1.1.1 BIRCHLEIGH TAXI RANK (Origin), VILLAGE CORNER ZUURFONTEIN ROAD AND ORANGE RIVER ROAD TEMPORARY ALLOCATED TAXI RANK (Destination) - GPEMM(MATA)1602A1(1001TC1001TB00054563)FROM BIRCHLEIGH TAXI RANK LOAD, TURN LEFT INTO MATUMI STREET, TURN RIGHT INTO VOSLOO STREET DROP OFF AND LOAD, PROCEED TURN LEFT OLIENHOUT STREET DROP OFF AND LOAD, TURN RIGHT INTO ELGIN ROAD DROP OFF AND LOAD, PROCEED STRAIGHT AND TURN RIGHT AT DE WIEKUS STREET DROP OFF AND LOAD, PROCEED AND JOIN KWARTEL STREET DROP OFF AND LOAD, TURN RIGHT MEEU STREET DROP OFF AND LOAD, TURN RIGHT INTO MARABU STREET DROP OFF AND LOAD, TURN RIGHT MEEU STREET DROP OFF AND LOAD, TURN RIGHT INTO MARABU STREET DROP OFF AND LOAD PROCEED AND TURN LEFT INTO MOOI RIVER ROAD DROP OFF AND LOAD, TURN LEFT INTO PONGOLA STREET DROP OFF AND LOAD, TURN LEFT INTO KWARTEL STREET DROP OFF AND LOAD, TURN LEFT INTO ORANGE RIVER ROAD DROP OFF AND LOAD, TURN LEFT INTO VILLAGE CORNER ZUURFONTEIN ROAD AND ORANJE RIVER ROAD TEMPORARY ALLOCATED TAXI RANK DROP OFF AND LOAD, RETURN BACK THE SAME ROUTE TO BIRCHLEIGH TAXI RANK.
- 7.1.1.1 OAKMOOR EAST TAXI RANK (Origin), ACCONHOEK TAXI RANK (MPUMALANGA) (Destination) -GPEMMOCTS1806(1000J01000PZ10051792)FROM OAKMOOR EAST TAXI RANK LOAD, TURN RIGHT INTO PRETORIA ROAD, PROCEED AND TURN LEFT INTO R25 PROCEED UNTIL T-JUNCTION TURN RIGHT INTO R50 ALONG THE ROUTE DROP OFF AND LOAD, PROCEED UNTIL BAPSFONTEIN CORNER R25 AND R50, TURN LEFT INTO R25 PROCEED STRAIGHT ALONG THE ROUTE DROP OFF AND LOAD, PROCEED UNTIL FOURWAYS STOP AND TURN LEFT CHURCH STREET TURN RIGHT INTO LANHAM PROCEED AND TURN LEFT INTO KORT STREET INTO BRONKHOURSPRUIT TAXI RANK DROP OFF AND LOAD AND RETURN BACK THE SAME ROUTE TO OAKMOOR EAST TAXI RANK.
- 7.1.1.1 OAKMOOR EAST TAXI RANK (Origin), BENONI STATION TAXI RANK (Destination) -GPEMMOCTS1803A1(1001K41000P100051794)FROM OAKMOOR EAST TAXI RANK LOAD, TURN RIGHT INTO PRETORIA ROAD, PROCEED AND TURN RIGHT INTO R23 PASS WILLOWPARK DROP OFF AND LOAD, PROCEED STRAIGHT AND JOIN HIGH ROAD,AND TURN LEFT INTO GREAT NORTH ROAD DROP OFF AND LOAD, PROCEED STRAIGHT UNTIL TOM JONES STREET ALONG THE ROUTE DROP OFF AND LOAD, PROCEED AND TURN RIGHT INTO HARPUR STREET DROP OFF AND LOAD, TURN LEFT INTO LIVERPOOL STREET DROP OFF AND LOAD, TURN RIGHT INTO LUTOL STREET DROP OFF AND LOAD, TURN RIGHT INTO BENONI TAXI RANK DROP OFF AND LOAD.

IN RETURN: FROM BENONI TAXI RANK, TURN LEFT INTO LUTOL STREET, TURN LEFT INTO LIVERPOOL STREET, TURN RIGHT INTO HARPUR AVENUE, TURN LEFT INTO BUNYAN STREET, PROCEED AND JOIN GREAT NORTH ALONG THE ROUTE LOAD PROCEED STRAIGHT AND JOIN DANN ROAD DROP OFF AND LOAD, PROCEED AND TURN LEFT INTO VELD STREET,TURN RIGHT INTO VLEI STREET ALONG THE ROUTE DROP OFF AND LOAD, TURN RIGHT INTO PRETORIA ROAD DROP OFF AND LOAD, PROCEED STRAIGHT INTO OAKMOOR EAST TAXI RANK.

- 7.1.1.1 VAN RIEBEECK(STATION ) TEMPORARY ALLOCATED TAXI RANK (Origin), VILLAGE CORNER ZUURFONTEIN ROAD AND ORANGE RIVER ROAD TEMPORARY ALLOCATED TAXI RANK (Destination) -GPEMM(MATA)1604A1(1001TF1001TB00054571)FROM VAN RIEBEECK PARK STATION TEMPORARY ALLOCATED TAXI RANK LOAD, TURN RIGHT INTO PANORAMA ROAD TURN LEFT TO JOIN GREEN AVENUE DROP OFF AND LOAD TURN RIGHT OKKERNETT STREET DROP OFF AND LOAD TURN LEFT TO RIENET DROP OFF AND LOAD STREET PROCEED STRAIGHT TO FAMILY PICK N PAY DROP OFF AND LOAD RETURN BACK TO RIENET STREET PROCEED STRAIGHT TURN RIGHT TO P91 TURN LEFT TO BONTEBOK TURN RIGHT TO STEGMAN STREET TURN LEFT TO ORANGE RIVIER DROP OFF AND LOAD AND PROCEED STRAIGHT TO VILLAGE TAXI RANK RETURN SAME ROUTE .
- 7.1.1.1 VILLAGE CORNER ZUURFONTEIN ROAD AND ORANGE RIVER ROAD TEMPORARY ALLOCATED TAXI RANK (Origin), KAALFONTEIN RAILWAY STATION TEMPORARY ALLOCATED TAXI RANK (Destination) -GPEMM(MATA)1606(1001TB1001TG00054572)FROM VILLAGE CORNER ZUURFONTEIN ROAD AND ORANGE RIVER ROAD TEMPORARY ALLOCATED TAXI RANK LOAD, TURN RIGHT INTO ORANGE RIVIER TURN RIGHT INTO KWARTEL STREET TURN LEFT TO P91, PROCEED STRAIGHT INTO PRETORIA ROAD TURN LEFT INTO SAM MULELE PROCEED INTO ESSELLEN PARK DROP OFF AND LOAD RETURN SAME ROUTE TO VILLAGE, JOIN PRETORIA ROAD TURN RIGHT INTO KAALFONTEIN RAILWAY STATION TEMPORARY ALLOCATED TAXI RANK DROP OFF AND LOAD RETURN BACK THE SAME ROUTE TO VILLAGE, CORNER ZUURFONTEIN ROAD AND ORANGE RIVER ROAD TEMPORARY ALLOCATED TAXI RANK.
- 7.1.1.2 VILLAGE CORNER ZUURFONTEIN ROAD AND ORANGE RIVER ROAD TEMPORARY ALLOCATED TAXI RANK (Origin), BIRCHLEIGH TAXI RANK (Destination) - GPEMM(MATA)1601(1001TB1001TC00054573)FROM VILLAGE COŘNÉR ZUURFONTEIN ROAD AND ORANGE RIVER ROAD TEMPORARY ALLOCATED TAXÍ RANK LOAD, JOIN ORANGE RIVER ROAD DROP OFF AND LOAD PROCEED STRAIGHT AND TURN RIGHT INTO BERGRIVER ROAD DROP OFF AND LOAD, PROCEED AND JOIN KWARTEL STREET DROP OFF AND LOAD, PROCEED STRAIGHT AND TURN RIGHT INTO PONGOLA STREET DROP OFF AND LOAD, PROCEED TURN LEFT INTO KROMBEK STREET DROP OFF AND LOAD, PROCEED AND TURN RIGHT INTO NAMAKWADUIF STREET DROP OFF AND LOAD, PROCEED AND TURN LEFT INTO KAKETOE STREET DROP OFF AND LOAD, TURN LEFT INTO STORM STREET DROP OFF AND LOAD TURN RIGHT CALEDON STREET DROP OFF AND LOAD, TURN LEFT INTO CROCODILE STREET DROP OFF AND LOAD, PROCEED AND TURN RIGHT INTO TOTALDAVE STREET DROP OFF AND LOAD PROCEED AND JOIN PONGOLA RIVER DROP OFF AND LOAD, PROCEED AND TURN LEFT INTO EMBRAN STREET DROP OFF AND LOAD, PROCEED AND JOIN STRYDOM STREET DROP OFF AND LOAD TURN RIGHT AND JOIN PONGOLA RIVER DROP OFF AND LOAD, TURN LEFT MOOIFONTEIN STREET DROP OFF AND LOAD TURN RIGHT INTO P91, TURN LEFT UITSTER ROAD DROP OFF AND LOAD TURN RIGHT INTO MATUMI STREET DROP OFF AND LOAD TURN LEFT INTO BIRCHLEIGH TAXI RANK DROP OFF AND LOAD. RETURN BACK THE SAME ROUTE TO VILLAGE CORNER ZUURFONTEIN ROAD AND ORANGE RIVER ROAD TEMPORARY ALLOCATED TAXI RANK.
- 7.1.1.2 VILLAGE CORNER ZUURFONTEIN ROAD AND ORANGE RIVER ROAD TEMPORARY ALLOCATED TAXI RANK (Origin), ESSELEN PARK TEMPORARY ALLOCATED TAXI RANK (Destination) -GPEMM(MATA)1607(1001TB1001TH00054575)FROM VILLAGE CORNER ZUURFONTEIN ROAD AND ORANGE RIVER ROAD TEMPORARY ALLOCATED TAXI RANK LOAD, TURN RIGHT INTO ORANGE RIVER TURN RIGHT INTO BERG RIVER TURN LEFT INTO KWARTEL DROP OFF AND LOAD TURN RIGHT INTO PONGOLA STREET DROP OFF AND LOAD, TURN LEFT INTO KROMBERG DROP OFF AND LOAD AND JOIN TORTEL DUIF DRIVE TURN LEFT AND JOIN PONGOLA STREET, TURN LEFT INTO EMBEREN STREET, TURN LEFT INTO DE WALD STREET DROP OFF AND LOAD PROCEED TO LYDIA STREET, PROCEED STRAIGHT TO ESSELEN PARK TEMPORARY ALLOCATED TAXI RANK, DROP OFF AND LOAD RETURN BACK THE SAME ROUTE TO VILLAGE, CORNER ZUURFONTEIN ROAD AND ORANGE RIVER ROAD TEMPORARY ALLOCATED TAXI RANK.
- 7.1.1.2 VILLAGE CORNER ZUURFONTEIN ROAD AND ORANGE RIVER ROAD TEMPORARY ALLOCATED TAXI RANK (Origin), KEMPTON CITY TEMPORARY ALLOCATED TAXI RANK (Destination) -GPEMM(MATA)1605(1001TB1001TE00054997)FROM VILLAGE ZUURFONTEIN ROAD AND ORANGE RIVER ROAD TEMPORARY ALLOCATED TAXI RANK LOAD, JOIN ORANGE RIVER TURN RIGHT INTO BERG RIVIER TURN RIGHT INTO KWARTEL STREET TURN LEFT INTO P91, TURN RIGHT INTO SOUT PANS BERG PROCEED STRAIGHT AND JOIN KELVIN ROAD PROCEED STRAIGHT INTO FESTIVAL MALL DROP OFF AND LOAD, TURN RIGHT INTO C.R. SWART TURN RIGHT INTO OLD PRETORIA ROAD PROCEED STRAIGHT TO KEMPTON CITY TEMPORARY ALLOCATED TAXI RANK DROP OFF AND LOAD, RETURN BACK THE SAME ROUTE TO VILLAGE, CORNER ZUURFONTEIN ROAD AND ORANGE RIVER ROAD TEMPORARY ALLOCATED TAXI RANK
- 7.1.1.2 KAALFONTEIN STATION MAIN TAXI RANK (Origin), Bochum (Blouberg Rural) (Destination) -

GPEMM(MATA)1608(1001QS52085Z10173338)KAALFONTEIN STATION TURN LEFT INTO P91 RD, LEFT INTO PRETORIA RD/M57 RD, AT THE ROBOT TURN RIGHT INTO R25, TURN LEFT INTO R21, PROCEED STRAIGHT INTO N1 HIGHWAY, PROCEED STRAIGHT AND TURN LEFT INTO MOOKGOPHONG ON R101 RD, PROCEED STRAIGHT ON R101, TURN LEFT INTO STERKRIVIER RD, PROCEED INTO R518 (MARKEN) TURN RIGHT AND TURN LEFT INTO MAPELA, MOSESETSANE, BAKENBERG, PHAFOLA, RAOWELE, TURN LEFT INTO N11 PROCEED STRAIGHT ON N11 UNTIL TURN RIGHT TO SALTLAKE OFFRAMP TO MOHLOPING, MANGKGODI, DIEPLOOT, LETSWATA, ACHIBALD, GIDEON, WEGDRAAI, ELDORADO. DROP OFF AND LOAD.

RETURN ROUTE: SAME UNTIL KAALFONTEIN STATION.

- 7.1.1.2 ZUURFONTEIN (M18) (Kempton Park Other) (Origin), ESSELEN PARK TEMPORARY ALLOCATED TAXI RANK (Destination) - GPEMM(MATA)1607A1(1368XJ1001TH00173331)FROM VILLAGE CORNER ZUURFONTEIN ROAD AND ORANGE RIVER ROAD TEMPORARY ALLOCATED TAXI RANK LOAD, TURN RIGHT INTO ORANGE RIVER TURN RIGHT INTO BERG RIVER TURN LEFT INTO KWARTEL DROP OFF AND LOAD TURN RIGHT INTO PONGOLA STREET DROP OFF AND LOAD, TURN LEFT INTO KROMBERG DROP OFF AND LOAD AND JOIN TORTEL DUIF DRIVE TURN LEFT AND JOIN PONGOLA STREET, TURN LEFT INTO EMBEREN STREET, TURN LEFT INTO DE WALD STREET DROP OFF AND LOAD PROCEED TO LYDIA STREET, PROCEED STRAIGHT TO ESSELEN PARK TEMPORARY ALLOCATED TAXI RANK, DROP OFF AND LOAD RETURN BACK THE SAME ROUTE TO VILLAGE, CORNER ZUURFONTEIN ROAD AND ORANGE RIVER ROAD TEMPORARY ALLOCATED TAXI RANK.
- 7.1.1.2 ZUURFONTEIN (M18) (Kempton Park Other) (Origin), KAALFONTEIN STATION MAIN TAXI RANK (Destination) -GPEMM(MATA(1606(1368XJ1001QS00173329)VILLAGE CORNER ZUURFONTEIN ROAD AND ORANGE RIVER ROAD TEMPORARY ALLOCATED TAXI RANK KAALFONTEIN RAILWAY STATION TEMPORARY ALLOCATED TAX RANK FROM VILLAGE CORNER ZUURFONTEIN ROAD AND ORANGE RIVER ROAD TEMPORARY ALLOCATED TAXI RANK LOAD, TURN RIGHT INTO ORANGE RIVIER TURN RIGHT INTO KWARTEL STREET TURN LEFT TO P91, PROCEED STRAIGHT INTO PRETORIA ROAD TURN LEFT INTO SAM MULELE PROCEED INTO ESSELLEN PARK DROP OFF AND LOAD RETURN SAME ROUTE TO VILLAGE, JOIN PRETORIA ROAD TURN RIGHT INTO KAALFONTEIN RAILWAY STATION TEMPORARY ALLOCATED TAXI RANK DROP OFF AND LOAD RETURN BACK THE SAME ROUTE TO VILLAGE, CORNER ZUURFONTEIN ROAD AND ORANGE RIVER ROAD TEMPORARY ALLOCATED TAXI RANK.
- 7.1.1.2 KAALFONTEIN STATION MAIN TAXI RANK (Origin), Giyani Taxi Rank (Destination) -GPEMM(MATA)1610(1001QS5001EP10171938)KAALFONTEIN STATION TURN LEFT INTO P91 RD, LEFT INTO PRETORIA RD/M57 RD, AT THE ROBOT TURN RIGHT INTO R25, TURN LEFT INTO R21, PROCEED STRAIGHT INTO N1 HIGHWAY, PROCEED STRAIGHT AND TURN LEFT INTO MOOKGOPHONG ON R101 RD, PROCEED STRAIGHT ON R101 INTO THABO MBEKI DRIVE (MOKOPANE), PROCEED STRAIGHT INTO GROBLER STREET (POLOKWANE), TURN LEFT INTO N1 AND PROCEED STRAIGHT TO GIYANI, MALAMULELE. LOAD AND OFFLOAD.

RETURN BACK THE SAME ROUTE

- 7.1.1.2 KAALFONTEIN STATION MAIN TAXI RANK (Origin), Polokwane Indian Centre Taxi rank (Destination) -GPEMM(MATA)1611(1001QS50023G10171935)KAALFONTEIN STATION TURN LEFT INTO P91 RD, LEFT INTO PRETORIA RD/M57 RD, AT THE ROBOT TURN RIGHT INTO R25, TURN LEFT INTO R21, PROCEED STRAIGHT INTO N1 HIGHWAY, PROCEED STRAIGHT AND TURN LEFT INTO MOOKGOPHONG ON R101 RD, PROCEED STRAIGHT ON R101 INTO THABO MBEKI DRIVE (MOKOPANE), PROCEED STRAIGHT INTO GROBLER STREET (POLOKWANE) TURN LEFT INTO MARKET STREET, PRROCEED TO INDIAN CENTER TAXI RANK. B. KAALFONTEIN STATION TURN LEFT INTO P91 RD, LEFT INTO PRETORIA RD/M57 RD, AT THE ROBOT TURN RIGHT INTO R25, TURN LEFT INTO R21, PROCEED STRAIGHT INTO N1 HIGHWAY, TURN RIGHT INTO R37, TURN LEFT INTO TO GA- MAJA/ GA-CHUENE, PROCEED STRAIGHT TO BOYNE TAXI RANK. RETURN BACK THE ROUTE
- 7.1.1.2 KAALFONTEIN STATION MAIN TAXI RANK (Origin), Bochum (Blouberg Rural) (Destination) -GPEMM(MATA)1608A3(1001QS52085Z10173345)KAALFONTEIN STATION TURN LEFT INTO P91 RD, LEFT INTO PRETORIA RD/M57 RD, AT THE ROBOT TURN RIGHT INTO R25, TURN LEFT INTO R21, PROCEED STRAIGHT INTO N1 HIGHWAY, PROCEED STRAIGHT AND TURN LEFT INTO MOOKGOPHONG ON R101 RD, PROCEED STRAIGHT ON R101 INTO THABO MBEKI DRIVE (MOKOPANE), PROCEED STRAIGHT INTO GROBLER STREET (POLOKWANE) TURN LEFT INTO MARKET STREET, PROCEED UNTIL THE SPLIT INTO R527, PROCEED TO DENDRON, BOCHUM, ALLDAYS AND RETURN. DROP OFF AND LOAD

RETURN ROUTE: SAME UNTIL KAALFONTEIN STATION

7.1.1.2 KAALFONTEIN STATION MAIN TAXI RANK (Origin), Bochum (Blouberg Rural) (Destination) -GPEMM(MATA)1608A1(1001QS52085Z10173341)KAALFONTEIN STATION TURN LEFT INTO P91 RD, LEFT INTO PRETORIA RD/M57 RD, AT THE ROBOT TURN RIGHT INTO R25, TURN LEFT INTO R21, PROCEED STRAIGHT INTO N1 HIGHWAY, PROCEED STRAIGHT AND TURN LEFT INTO MOOKGOPHONG ON R101 RD, PROCEED STRAIGHT ON R101 INTO THABO MBEKI DRIVE, TURN LEFT INTO NELSON MANDELA DRIVE/N11. DRIVE ON N11 UNTIL GROBLER'S BRIDGE.

DROP OFF AND LOAD

RETURN ROUTE: SAME UNTIL KAALFONTEIN STATION

7.1.1.3 KAALFONTEIN STATION MAIN TAXI RANK (Origin), Bochum (Blouberg Rural) (Destination) -GPEMM(MATA)1608A2(1001QS52085Z10173342)KAALFONTEIN STATION TURN LEFT INTO P91 RD, LEFT INTO PRETORIA RD/M57 RD, AT THE ROBOT TURN RIGHT INTO R25, TURN LEFT INTO R21, PROCEED STRAIGHT INTO N1 HIGHWAY, NYL PLAZA TURN LEFT INTO MODIMOLLE, VAALWATER, TURN RIGHT INTO MELKRIVIER, TURN LEFT INTO R518(MARKEN) TO BALTIMORE AND TURN LEFT INTO N11, TURN RIGHT TO TOLWE, MOTADI, GIDEON TAXI RANK. DROP OFF AND LOAD

RETURN ROUTE: SAME UNTIL KAALFONTEIN STATION

7.1.1.3 Birch Acres (Kempton Park/Tembisa) (Origin), Bochum (Blouberg Rural) (Destination) -GPEMM(MATA)1608A4(1205LR52085Z10173347)BIRCH ACRES MALL TAXI RANK TURN RIGHT INTO ISIMUKU STR, TURN RIGHT INTO RESTSTINKWOOD STR, TURN LEFT INTO MUNII STR, PROCEED STRAIGHT ON MUNII STR, TURN LEFT INTO KROMBEK STR, JOIN TORTELDUIF STR, AND PROCEED STRAIGHT WITH TORTELDUIF STR, STOP STREET TURN LEFT INTO PONGOLA RIVIER DRIVE, TURN RIGHT INTO MOOIFONTEIN RD, AT ROBOT TURN LEFT INTO P91 RD, TURN LEFT INTO PRETORIA RD/M57 RD, TURN RIGHT INTO R25, TURN LEFT INTO R21, PROCEED INTO N1 HIGHWAY, DRIVE PAST MOOKGOPHONG ON R101, JOIN THABO MBEKI INTO N1 UNTIL INTO GROBLER STR, TURN LEFT INTO MARKET STR UNTIL INTO R527 THROUGH TO DENDRON, BOCHUM, ENDERMARK, KGOBOKANANG, VIVO, ALLDAYS AND RETUN. DROP OFF AND LOAD

RETURN ROUTE: SAME TO KAALFONTEIN STATION / BIRCH ACRES MALL

- 7.1.1.3 Birch Acres (Kempton Park/Tembisa) (Origin), NOORD (Johannesburg CBD) (Destination) -GPEMM(MATA)1607B(1205LR135KF810173337)BIRCH ACRES MALL TAXI RANK TURN RIGHT INTO ISIMUKU STR, TURN LEFT INTO ISIKALI STREET, TURN RIGHT INTO EBONY STREET, TURN RIGHT INTO TAMBOKIE STREET, TURN LEFT INTO PIET-MY-VROU AVENUE, PROCEED TO KWARTEL ROAD, TURN RIGHT INTO R25 TOWARDS JOHANNESBURG, TURN LEFT INTO N3, PROCEED AND JOIN R24 WEST TO JOHANNESBURG, PROCEED AND JOIN COMMISSIONER STREET, TURN RIGHT INTO TROYE STREET TO NOORD TAXI RANK AND TURN BACK THE SAME ROUTE.
- 7.1.1.3 Birch Acres (Kempton Park/Tembisa) (Origin), BOSMAN (Daspoort) (Destination) -GPEMM(MATA)1607A(1205LR136USR10173335)BIRCH ACRES MALL TAXI RANK, TURN RIGHT INTO ISIMUKU STR, TURN RIGHT INTO RESTSTINKWOOD STR, TURN LEFT INTO MUNII STR, PROCEED STRAIGHT ON MUNII STR, TURN LEFT INTO KROMBEK STR, JOIN TORTELDUIF STR, AND PROCEED STRAIGHT WITH TORTELDUIF STR, STOP STREET TURN LEFT INTO PONGOLA RIVIER DRIVE, TURN RIGHT INTO MOOIFONTEIN RD, AT ROBOT TURN LEFT INTO P91 RD, TURN LEFT INTO PRETORIA RD/M57 RD, TURN RIGHT INTO R25, TURN LEFT INTO R21, PROCEED AND JOIN VADERWALDT STREET, PROCEED AND JOIT PRISLOO STREET OFFLOAD AND LOAD AT ANDRIES AND BOSMAN STRRET.

1) AOGPGP0125489 2) EN BUTHELEZI 7112075326088 8	<ol> <li>1316 MATLASANE STREET, VOSLORUS, EKURHULENI, 1475 Vosloorus &amp; Boksburg District</li> </ol>		
4) not available New OL	Taxi Association 5) 1 x 15 (Seating)		
6)	Gazette Number: EKU - New App 31 (10 Sep 2018)		

- 7.1.) Proposed List of Routes
- 7.1.1.) Minibus taxi-type service
- 7.1.1.1. VOSLOORUS TRANSFER TAXI RANK (Origin), Nongoma Taxi Rank (Destination) -GPEMM(VBDTA)3144.INP(10010V20019H10119242)FROM VOSLOORUS TRANSFER TAXI RANK LOAD, TURN RIGHT INTO BARRY MARAIS ROAD, TURN LEFT INTO N3, PASS HEIDELBURG,TURN LEFT INTO R23, PASS BALFOUR, GREYLINGSTAD, STANDERTON, BOMBARD STREET, HANDEL STREET, BOTHA ROAD, STANDERTON TOWN, VOLKRAST, JUBERT LAINGSNER VOLKRAST TOWNPROCEED STRAIGHT AND JOIN N11, TURN LEFT INTO R34, PASS UTRECHT ROAD, TURN LEFT INTO BLOOD RIVER, PROCEED STRAIGHT INTO VRYHEID TOWN, TURN LEFT INTO HLOBANE R69, PASS ALFA, PASS NGOME, TURN RIGHT INTO R618,
- PROCEED STRAIGHT INTO NONGOMA TAXI RANK DROP OFF AND LOAD AND RETURN BACK SAME ROUTE TO VOSLOORUS TRANSFER TAXI RANK.
- 7.1.1.2. VOSLOORUS TRANSFER TAXI RANK (Origin), Babanango Taxi Rank (Destination) -GPEMM(VBDTA)3142.INP(1001OV20019R10119240)FROM VOSLOORUS TRANSFER TAXI RANK LOAD TURN

RIGHT INTO BARRY MARAIS ROAD, TURN LEFT INTO N3, PASS HEIDELBURG, TURN LEFT INTO R23, PASS BALFOUR, GREYLINGSTAD, STANDERTON, VOLKRAST, PROCEED STRAIGHT AND JOIN N11, TURN LEFT INTO UTRECHT R34, PROCEED STRAIGHT INTO BLOOD RIVER, PROCEED STRAIGHT INTO NQUTHU TAXI RANK, PROCEED STRAIGHT INTO BABANANGO TAXI RANK DROP OFF AND LOAD AND RETURN BACK SAME ROUTE TO VOSLOORUS TRANSFER TAXI RANK.

- 7.1.1.3. VOSLOORUS TRANSFER TAXI RANK (Origin), Dundee Taxi Rank (Destination) -GPEMM(VBDTA)3143.INP(10010V2001AT10119241)FROM VOSLOORUS TRANSFER TAXI RANK LOAD,TURN RIGHT INTO BARRY MARAIS ROAD,TURN LEFT INTO N3, PASS HEIDELBURG,TURN LEFT INTO R23, PASS BALFOUR, GREYLINGSTAD, STANDERTON, VOLKRAST, PROCEED STRAIGHT AND JOIN N11, PASS NEW CASTLE, TURN LEFT INTO DUNHOUSER R621, TURN LEFT INTO DUNDEE TAXI RANK DROP OFF AND LOAD AND RETURN BACK SAME ROUTE TO VOSLOORUS TRANSFER TAXI RANK.
- 7.1.1.4. VOSLOORUS TRANSFER TAXI RANK (Origin), Dennilton (Greater Groblersdal Rural) (Destination) -GPEMM(VBDTA)3137.INP(10010V8200UX10119236)FROM DUNSWARTSTATION TAXI RANK LOAD, PROCEED STRAIGHT INTO ATLAS ROAD, TURN RIGHT INTO N12 FREEWAY OFF-RAMP, PROCEED STRAIGHT INTO OLD PRETORIA ROAD R25, PROCEED STRAIGHT INTO BAPSFONTEIN DROP OFF, PROCEED STRAIGHT INTO BRONKHORSPRUIT DROP OFF, PROCEED STRAIGHT INTO VERENA DROP OFF, PROCEED STRAIGHT INTO DENNILTON TAXI RANK DROP OFF AND LOAD, AND RETURN BACK THE SAME ROUTE TO VOSLOORUS TRAN SFER TAXI RANK.
- 7.1.1.5. VOSLOORUS TRANSFER TAXI RANK (Origin), Nkandla Taxi Rank (Destination) -GPEMM(VBDTA)3141.INP(10010V20019Z10119238)FROM VOSLOORUS TRANSFER TAXI RANK LOAD, TURN RIGHT INTO BARRY MARAIS ROAD, TURN LEFT INTO N3, PASS HEIDELBURG, PROCEED STRAIGHT AND OFF RAMP INTO R23, PROCEED STRAIGHT INTO BALFOUR, PROCEED STRAIGHT AND PASS STANDERTON, TURN RIGHT INTO N11, TURN LEFT INTO R34, PROCEED STRAIGHT INTO UTRECHT, PROCEED STRAIGHT AND PASS BLOOD RIVER, PROCEED STRAIGHT AND PASS NQUTHU, PROCEED STRAIGHT AND TURN RIGHT INTO P50/3 ROAD, PROCEED STRAIGHT INTO FORTRUIS SHOP, DROP OFF, PROCEED STRAIGHT INTO NKANDLA, TURN RIGHT INTO NKANDLA TAXI RANK DROP OFF AND LOAD AND RETURN BACK SAME ROUTE TO VOSLOORUS TRANSFER TAXI RANK.
- 7.1.1.6. VOSLOORUS TRANSFER TAXI RANK (Origin), Nqutu Taxi Rank (Destination) -GPEMM(VBDTA)3126.INP(10010V2001A010119233)FROM VOSLOORUS TRANSFER TAXI RANK LOAD, TURN RIGHT INTO BARRY MARAIS ROAD, TURN LEFT INTO N3 FREEWAY, PASS HEIDELBURG AND TURN LEFT INTO R23, PASS THE FOLLOWING TOWNS :BALFOUR, GREYLINGSTAD, STANDERTON, VOLKSRAST, PROCEED STRAIGHT AND JOIN N11, PASS NEWCASTLE, TURN LEFT INTO DUNNOUSER, TURN LEFT INTO R621, DUNDEE ROAD, TURN LEFT INTO DUNDEE TAXI RANK DROP OFF, RETURN BACK TO R621, TURN LEFT INTO R68, PROCEED STRAIGHT INTO NQUTU TAXI RANK DROP OFF AND LOAD AND RETURN BACK SAME ROUTE TO VOSLOORUS TRANSFER TAXI RANK. ALTERNATIVE RETURN ROUTE: FROM NQUTHU TAXI RANK TURN RIGHT INTO R34, PROCEED STRAIGHT INTO BLOOD RIVER, PROCEEED STRAIGHT INTO UTRECHT, PROCEED STRAIGHT AND JOIN N11, BACK SAME ROUTE TO VOSLOORUS TRANSFER TAXI RANK.
- 7.1.1.7. VOSLOORUS TRANSFER TAXI RANK (Origin), Newcastle Taxi Rank (Destination) -GPEMM(VBDTA)3133.INP(10010V20018Z10119234)FROM VOSLOORUS TRANSFER TAXI RANK LOAD, TURN RIGHT INTO BARRY MARAIS ROAD,TURN LEFT INTO N3 FREEWAY, PASS HEIDELBURG AND TURN LEFT INTO R23, PASS THE FOLLOWING TOWNS: BALFOUR, GREYLINGSTAD, STANDERTON, VOLKSRAST, PROCEED STRAIGHT AND JOIN N11, PROCEED STRAIGHT INTO NEWCASTLE TAXI RANK DROP OFF AND LOAD AND RETURN BACK SAME ROUTE TO VOSLOORUS TRANSFER TAXI RANK.
- 7.1.1.8. VOSLOORUS TRANSFER TAXI RANK (Origin), BENONI STATION-LAKESIDE MAIN TAXI RANK (Destination) -GPEMM(VBDTA)3132A1(10010V1001SY00057250)FROM VOSLOORUS TRANSFER TAXI RANK LOAD,TURN RIGHT INTO BARRY MARAIS STREET,PROCEED STRAIGHT AND JOIN VAN DYK STREET,TURN RIGHT INTI JUBILLEE STREET,PROCEED STRAIGHT INTO CARNIVAL MALL DROP OFF AND LOAD,TURN LEFT INTO HEIDELBURG ROAD, PROCEED STRAIGHT ANDN TURN LEFT INTO ACTOVILLE,TURN RIGHT INTO LUTON STREET,INTO BENONI STATION TAXI RANK DROP OFF AND LOAD,PROCEED STRAIGHT INTO LIVERPOOL STREET,TURN RIGHT INTO HARPUR STREET,TURN LEFT INTO VOORTREKKER STREET,PROCEED STRAIGHT INTO NORTHMEAD,PROCEED STRAIGHT INTO SOUTH AND MAIN STREET DROP OFF AND LOAD,PROCEED STRAIGHT INTO LAKESIDE MALL TAXI RANK DROP OFF AND LOAD.

RETURN ROUTE: FROM LAKESIDE MALL TAXI RANK, TURN LEFT INTO WILLSTEAD STREET, TURN LEFT INTO VOORTREKKER STREET, TURN RIGHT INTO TOM JONES STREET, INTO HEIDELBURG ROAD INTO VOSLOORUS TRANFER TAXI RANK.

7.1.1.9. EAST RAND MALL TEMPORARY ALLOCATED TAXI RANK (Origin), DAVEYTON MAIN TAXI RANK (Destination) -GPEMM(VBDTA)3134(1001001001K000057251)FROM EAST RAND MALL ALLOCATED TAXI RANK LOAD, TURN RIGHT INTO NORTH RAND ROAD DROP OFF AND LOAD,TURN LEFT INTO ATLAS ROAD DROP OFF LOAD,PROCEED STRAIGHT AND JOIN N12,OFF RAMP INTO HEALD ROAD,TURN RIGHT INTO R51 DROP OFF AND LOAD,PROCEED STRAIGHT INTO DAVEYTON TAXI RANK DROP OFF AND LOAD AND RETURN BACK SAME ROUTE TO EAST RAND MALL TEMPORARY ALLOCATED TAXI RANK.

ALTERNATIVE RETURN ROUTE: FROM THE TAXI RANK, TURN LEFT INTO EISELEN STREET, TURN RIGHT INTO HEALD ROAD, PROCEED STRAIGHT AND JOIN HARRY GWALA, PROCEED STRAIGHT INTO CLOVERDEAN, TURN LEFT INTO PUTFONTEIN ROAD, PROCEED STRAIGHT AND TURN RIGHT INTO N12, TURN LEFT INTO RIETFONTEIN ROAD, INTO EAST RAND MALL TEMPORARY ALLOCATED TAXI RANK.

- 7.1.1.1 BOKSBURG TOWN MARKET TAXI RANK (Origin), BENONI STATION TAXI RANK (Destination) -GPEMM(VBDTA)3131(1001NW1000P100057248)3131 FROM BOKSBURG TAXI RANK LOAD, PROCEED STRAIGHT INTO LEEUWPOORT STREET DROP OFF AND LOAD, PROCEED STRAIGHT INTO COMMISSIONER STREET DROP OFF AND LOAD, TURN RIGHT INTO LINCOLN ROAD DROP OFF AND LOAD, TURN RIGHT INTO BIRMINGHAM STREET DROP OFF AND LOAD, TURN LEFT INTO LUTON ROAD INTO BENONI STATION TAXI RANK DROP OFF AND LOAD AND RETURN BACK SAME ROUTE TO BOSBURG TAXI RANK.
- 7.1.1.1 VOSLOORUS TRANSFER TAXI RANK (Origin), BENONI STATION-LAKESIDE MAIN TAXI RANK (Destination) -GPEMM(VBDTA)3132(10010V1001SY00057249)FROM VOSLOORUS TRANSFER TAXI RANK LOAD, TURN RIGHT INTO BARRY MARAIS STREET, TURN RIGHT INTO VAN DYK STREET, TURN RIGHT INTO BRAKPAN ROAD, DROP OFF AT CARNIVAL CITY, TURN LEFT INTO HEIDELBURG ROAD, PROCEED STRAIGHT ANDN TURN LEFT INTO ACTOVILLE, TURN RIGHT INTO LUTON STREET, INTO BENONI STATION TAXI RANK DROP OFF AND LOAD, PROCEED STRAIGHT INTO LIVERPOOL STREET, TURN RIGHT INTO HARPUR STREET, TURN LEFT INTO VOORTREKKER STREET, PROCEED STRAIGHT INTO NORTHMEAD, PROCEED STRAIGHT INTO SOUTH AND MAIN STREET DROP OFF AND LOAD, PROCEED STRAIGHT INTO LAKEIDE MALL TAXI RANK DROP OFF AND LOAD.

RETURN ROUTE: FROM LAKESIDE MALL TAXI RANK,TURN LEFT INTO WILLSTEAD STREET ,TURN LEFT INTO VOORTREKKER STREET,TURN RIGHT INTO TOM JONES STREET, INTO HEIDELBURG ROAD INTO VOSLOORUS TRANFER TAXI RANK.

7.1.1.1 DUNSWART STATION TAXI RANK (Origin), JOHANNESBURG JACK MINCER TAXI RANK (Destination) -GPEMM(VBDTA)3129(1001JS1001YI10057246)FROM DUNSWART TAXI RAN LOAD,TURN LEFT INTO MIAN REEF ROAD,PROCEED STRAIGHT INTO CASON ROAD DROP OFF AND LOAD,TURN RIGHT INTO RIETFONTEIN ROAD,TURN RIGHT INTO BENTEL ROAD DROP OFF AND LOAD,PROCEED STRAIGHT INTO EAST RAND MALL DROP OFF AND LOAD,RETURN BACK TO BENTEL ROAD,TURN RIGHT INTO RIETFONTEIN ROAD,PROCEED STRAIGHT INTO R21,OFF RAMP INTO N12 TO WEST,PROCEED STRAIGHT AND OFF RAMP INTO R29,PROCEED STRAIGHT INTO BROADWAY ROAD,PROCEED STRAIGHT INTO KISHENER STREET,PROCEED STRAIGHT INTO BEZUIDENHOUT DROP OFF AND LOAD,PROCEED STRAIGHT INTO COMMISSIONER STREET,TURN RIGHT INTO TROY STREET,PROCEED STRAIGHT INTO TWIST STREET,TURN LEFT INTO PLEIN STREET INTO JOHANNEBURG JACK MINCER TAXI RANK DROP OFF AND LOAD.

RETURN ROUTE: FROM TAXI RANK, TURN LEFT INTO TWIST STREET, PROCEED STRAIGHT INTO SMITH STREET, TURN LEFT INTO BEZUIDENHOUT STREET ANDN RETURN BACK SAME ROUTE TO DUNSWART TAXI RANK.

- 7.1.1.1 BOKSBURG TOWN MARKET TAXI RANK (Origin), GERMISTON STATION MAIN TAXI RANK (Destination) -GPEMM(VBDTA)3130(1001NW1001N300057247)ROM BOKSBURG TAXI RANK LOAD,TURN LEFT INTO LEEWPOORT STREET, TURN RIGHT INTO RONDEBULT ROAD, OFF RAMP INTO M46, TURN LEFT INTO COMMISSIONER STREET, PROCEED STRAIGHT INTO EAST RAND STATION DROP OFF AND LOAD, PROCEED STRAIGHT INTO LINTON JONES STREET DROP OFF AND LOAD,PROCEED STRAIGHT INTO RAMOPHOSA SQUATTER CAMP DROP OFF AND LOAD,PROCEED STRAIGHT INTO DELMO GARDENS,PROCEED STRAIGHT INTO DELMO PARK DROP OFF AND LOAD,PROCEED STRAIGHT INTO ANGELO HOSTEL, TURN RIGHT INTO RAILWAY STREET,TURN RIGHT INTO PLANTATION STREET INTO GERMISTON STATION TAXI RANK DROP OFF AND LOAD AND RETURN BACK SAME ROUTE TO DUNSWART STATION TAXI RANK.
- 7.1.1.1 DUNSWART STATION TAXI RANK (Origin), KINGFISHER (Freeway Park) (Destination) -GPEMM(VBDTA)3127(1001JS1001N300057244)FROM DUNSWART TAXI RANK LOAD,TURN RIGHT INTO MAIN REEF ROAD,TURN LEFT INTO COMMISSIONER TREET,TURN LEFT INTO ATLAS ROAD,PROCEED STRAIGHT INTO VAN DYK ROAD,TURN RIGHT INJTO MIMOSA STREET,PROCEED STRAIGHT INTO PARK RAND SHOPPING COMPLEX DROP OFF AND LOAD,PROCEED STRAIGHT INTO VAN WYK RYLAAN,TURN LEFT INTO OPPERMAN STREET DROP OFF AND LOAD,TURN LEFT INTO SLATTER STREET DROP OFF AND LOAD,TURN RIGHT INTO KIRSCH STREET DROP OFF AND LOAD,TURN LEFT INTO TRICHARD TREET DROP OFF AND LOAD,PROCEED STRAIGHT INTO PARK RAND DROP OFF AND LOAD,TURN RIGHT INTO KING FISHER AVENUE DROP OFF AND LOAD,PROCEED STRAIGHT AND TURN LEFT INTO MORGENSTER ROAD DROP OFF AND LOAD,TURN LEFT INTO RONDEBULT ROAD,TURN RIGHT INTO KING FISHER AVENUE DROP OFF AND LOAD,TURN BACK SAME ROUTE TO DUNSWART TAXI RANK.

- 7.1.1.1 DUNSWART STATION TAXI RANK (Origin), GERMISTON STATION MAIN TAXI RANK (Destination) -GPEMM(VBDTA)3128(1001JS1001N300057245)FROM DUNSWART STATION TAXI RANK LOAD, PROCEED STRAIGHT INTO ATLAS ROAD,TURN RIGHT INTO MAIN REEF ROAD, TURN RIGHT INTO COMMISSIONER STREET,PROCEED STRAIGHT INTO LEEUPORT, PROCEED STRAIGHT AND PASS BOKSBURG TAXI RANK DROP OFF AND LOAD, PROCEED STRAIGHT AND TURN RIGHT INTO RONDEBULT ROAD,OFF RAMP INTO M46, TURN LEFT INTO COMMISSIONER STREET, PROCEED STRAIGHT INTO EAST RAND STATION DROP OFF AND LOAD, PROCEED STRAIGHT INTO LINTON JONES STREET DROP OFF AND LOAD,PROCEED STRAIGHT INTO RAMAPHOSA SQUATTER CAMP DROP OFF AND LOAD,PROCEED STRAIGHT INTO DELMO GARDENS,PROCEED STRAIGHT INTO DELMO PARK DROP OFF AND LOAD,PROCEED STRAIGHT INTO ANGELO HOSTEL, TURN RIGHT INTO RAILWAY STREET,TURN RIGHT INTO PLANTATION STREET INTO GERMISTON STATION TAXI RANK DROP OFF AND LOAD AND RETURN BACK SAME ROUTE TO DUNSWART STATION TAXI RANK.
- 7.1.1.1 VOSLOORUS TRANSFER TAXI RANK (Origin), Ulundi Plaza Taxi Rank (Destination) -GPEMM(VBDTA)3112..A1.INP(10010V20019I10119230)FROM VOSLOORUS TRANSFER TAXI RANK LOAD TURN RIGHT INTO BARRY MARAIS, TURN LEFT INTO N3, TURN LEFT INTO R23 BALFOUR ROAD, PROCEED STRAIGHT INTO MPUMALANGA, PROCEED STRAIGHT INTO R23, PROCEED STRAIGHT INTO STANDERTON TAXI RANK DROP OFF RETURN BACK TO R23, TURN RIGHT INTO ROMBARD STREET, TURN LEFT INTO HANDEL STREET, PROCEED STRAIGHT INTO VOLKRUST TAXI RANK DROP OFF, PROCEED STRAIGHT INTO N11, TURN LEFT INTO R34, PASS UTRECHT R33, TURN LEFT INTO R34, PROCEED STRAIGHT INTO VRYHEID ROAD, INTO VRYHEID TAXI RANK DROP OFF, PASS BABANANGO, PROCEED STRAIGHT INTO R34 MELMOTH ROAD, PROCEED STRAIGHT INTO MELMOTH TAXI RANK DROP OFF, TURN RIGHT INTO PRINCESS MAGOGO STREET, PROCEED STRAIGHT INTO R66 MAHLABATHINI, TURN LEFT INTO R244 NTLAZATSHE ROAD, TURN LEFT INTO R700 DLEBE ROAD, PROCEED STRAIGHT INTO ULUNDI TAXI RANK DROP OFF AND LOAD AND RETURN BACK SAME ROUTE TO VOSLOORUS TRANSFER TAXI RANK.
- 7.1.1.1 VOSLOORUS TRANSFER TAXI RANK (Origin), Vryheid Taxi Rank (Destination) -GPEMM(VBDTA)3124.INP(10010V2001A410119231)FROM VOSLOORUS TRANSFER TAXI RANK LOAD, TURN RIGHT INTO BARRY MARAIS, TURN LEFT INTO N3, TURN LEFT INTO R23 BALFOUR ROAD, PROCEED STRAIGHT INTO MPUMALANGA, PROCEED STRAIGHT INTO R23, PROCEED STRAIGHT INTO STANDERTON TAXI RANK DROP OFF RETURN BACK TO R23, TURN RIGHT INTO ROMBARD STREET, TURN LEFT INTO HANDEL STREET, PROCEED STRAIGHT INTO VOLKRUST TAXI RANK DROP OFF, TURN LEFT INTO N11, TURN LEFT INTO R34 UTRECHT, PROCEED STRAIGHT AND TURN LEFT INTO VRYHEID TOWN INTO VRYHEID TAXI RANK DROP OFF, PROCEED STRAIGHT INTO MONDLO TAXI RANK DROP OFF AND LOAD AND RETURN BACK SAME ROUTE TO VOSLOORUS TRANSFER TAXI RANK.
- 7.1.1.1 VOSLOORUS TRANSFER TAXI RANK (Origin), Pietersburg Central (Pietersburg) (Destination) -GPEMM(VBDTA)3110.INP(10010V52090G10119227)FROM VOSLOORUS TRANSFER TAXI RANK, TURN RIGHT INTO BARRY MARAIS ROAD, TURN LEFT INTO M43, TURN LEFT INTO RIETFONTEIN ROAD, PROCCED STRAIGHT AND JOIN R21, AND PASS JOHANNESBURG INTERNATIONAL AIRPORT, PROCEED AND TURN LEFT ON THE OFF RAMP JOINING N1, PROCEED STRAIGHT INTO PIETERSBURG FREEWAY AND INTO PIETERSBURG STATION DROP OFF AND LOAD AND RETURN BACK SAME ROUTE TO VOSLOORUS TRANSFER TAXI RANK.
- 7.1.1.1 VOSLOORUS TRANSFER TAXI RANK (Origin), Ulundi Plaza Taxi Rank (Destination) -GPEMM(VBDTA)3112.INP(10010V20019I10119229)FROM VOSLOORUS TRANSFER TAXI RANK LOAD TURN RIGHT INTO BARRY MARAIS, TURN LEFT INTO N3, TURN LEFT INTO R23 BALFOUR ROAD, PROCEED STRAIGHT INTO MPUMALANGA, PROCEED STRAIGHT INTO R23, PROCEED STRAIGHT INTO STANDERTON TAXI RANK DROP OFF RETURN BACK TO R23, TURN RIGHT INTO ROMBARD STREET, TURN LEFT INTO HANDEL STREET, PROCEED STRAIGHT INTO VOLKRUST TAXI RANK DROP OFF, PROCEED STRAIGHT INTO N11, TURN LEFT INTO R34, PASS UTRECHT R33, TURN LEFT INTO R34, PROCEED STRAIGHT INTO VRYHEID ROAD, INTO VRYHEID TAXI RANK DROP OFF, PASS BABANANGO, PROCEED STRAIGHT INTO R34 MELMOTH ROAD, PROCEED STRAIGHT INTO MELMOTH TAXI RANK DROP OFF, TURN RIGHT INTO PRINCESS MAGOGO STREET, PROCEED STRAIGHT INTO R66 MAHLABATHINI, TURN RIGHT INTO MKABAYI STREET, PROCEED STRAIGHT INTO ULUNDI TAXI RANK DROP OFF AND LOAD AND RETURN BACK SAME ROUTE TO VOSLOORUS TRANSFER TAXI RANK.
- 7.1.1.2 VOSLOORUS TRANSFER TAXI RANK (Origin), JOHANNESBURG JACK MINCER TAXI RANK (Destination) -GPEMM(VBDTA)3101(10010V1001YI10057213)FROM VOSLOORUS TRANSFER TAXI RANK LOAD, PROCEED STRAIGHT INTO N3, PROCEED STRAIGHT INTO M2 WEST PROCEED OFF RAMP LEFT INTO CLEVELAND DROP OFF, RETURN BACK TO M2 WEST OFF RAMP LEFT INTO BENROSE DROP OFF, RETURN BACK TO M2 WEST PROCEED STRAIGHT AND OFF RAMP INTO JOE SLOVO DRIVE PROCEED AND TURN LEFT INTO MOSELEY STREET DROP OFF TURN RIGHT INTO END STREET DROP OFF, TURN LEFT INTO JEPPE STREET DROP OFF PROCEED STRAIGHT AND TURN RIGHT INTO KRUIS STREET DROP OFF, TURN RIGHT INTO BREE STREET DROP OFF AND TURN LEFT INTO WANDERERS STREET DROP OFF, TURN RIGHT INTO PLEIN STREET DROP OFF PROCEED STRAIGHT INTO JOHANNESBURG JACK MINCER TAXI RANK DROP OFF AND LOAD. IN RETURN TURN RIGHT INTO PLEIN STREET, TURN RIGHT INTO BANKET STREET, TURN LEFT INTO BREE

STREET, TURN LEFT INTO END STREET, TURN RIGHT INTO ROCKEY STREET, TURN RIGHT INTO SIVERWRIGHT AVENUE M2 EAST, RETURN BACK THE SAME ROUTE TO VOSLOORUS TRANSFER TAXI RANK.

- 7.1.1.2 DUNSWART STATION TAXI RANK (Origin), Pongola Taxi Rank (Destination) -GPEMM(VBDTA)3108.INP(1001JS20019F10119225)FROM DUNSWART STATION TAXI RANK LOAD, TURN RIGHT INTO MAIN REEF ROAD, TURN RIGHT INTO VAN DYK, TURN LEFT INTO JUBILEE ROAD, TURN RIGHT INTO HEIDELBERG ROAD AND TURN LEFT INTO N17 FREEWAY TO LEANDRA, TURN RIGHT INTO N2 ROAD, PROCEED STRAIGHT INTO KINROSS DROP OFF, PASS THE FOLLOWING TOWNS: TRICHARDT DROP OFF, BETHAL DROP OFF, ERMELO DROP OFF, PIET RETIEF TAXI RANK DROP OFF, PROCEED STRAIGHT INTO PONGOLA TAXI RANK DROP OFF AND LOAD AND RETURN BACK SAME ROUTE TO DUNSWART STATION TAXI RANK.
- 7.1.1.2 VOSLOORUS TRANSFER TAXI RANK (Origin), Pietermaritzburg Taxi Rank (Destination) -GPEMM(VBDTA)3109.INP(10010V20018310119226)FROM VOSLOORUS TRANSFER TAXI RANK LOAD, TURN RIGHT INTO BARRY MARAIS ROAD, TURN LEFT INTO N3, PROCEED STRAIGHT INTO HEIDELBERG, PASS THE FOLLOWING TOWNS: VILLIERS, WARDEN, HARRYSMITH, DROP OFF, VAN REENEN, PROCEED STRAIGHT INTO LADYSMITH TAXI RANK DROP OFF, PROCEED STRAIGHT INTO COLENZO, ESCOURT, MOOI RIVER INTO PIETERMARITZBURG TAXI RANK DROP OFF ONLY AND RETURN BACK SAME ROUTE TO LADYSMITH TAXI RANK LOAD AND RETURN BACK SAME ROUTE TO VOSLOORUS TRANSFER TAXI RANK.
- 7.1.1.2 VALELISA TEMPORARY ALLOCATED TAXI RANK(DAWN PARK) (Origin), GERMISTON STATION MAIN TAXI RANK (Destination) - GPEMM(VBDTA)3123(10022T1001N300057242)FROM VALELISA TEMPORARY ALLOCATED TAXI RANK LOAD,PROCEED STRAIGHT INTO LAMA STREET,TURN RIGHT INTO WATERBUCK STREET,TURN RIGHT INTO ELEPHANT STREET,TURN LEFT INTO PATRIDGE STREET,PROCEED STRAIGHT INTO DAWN PARK TAXI RANK LOAD,RETURN BACK TO PATRIDGE STREET,TURN LEFT INTO BARRY MARAIS STREET,PROCEED STRAIGHT AND PASS HOLOMISA,TURN LEFT INTO EAST CENTRAL ROAD,PRO CEED STRAIGHT AND PASS WINDMILL PARK,TURN RIGHT INTO RONDEBULT ROAD,TURN LEFT INTO VAN DYK ROAD, PROCEED STRAIGHT AND TURN RIGHT INTO OLD HEIDELBURG ROAD,PROCEED STRAIGHT INTO ELSPARK PICK'N PAY DROP OFF AND LOAD,PROCEED STRAIGHT INTO GRACELAND DROP OFF AND LOAD,PROCEED STRAIGHT AND TURN LEFT INTO BURG ROAD,TURN RIGHT INTO VOORTREKKER STREET,TURN RIGHT INTO VOORTREKKER STREET,PROCEED STRAIGHT AND PASS ELISBURG STATION DROP OFF AND LOAD,TURN LEFT INTO ELSBURG ROAD,PROCEED STRAIGHT AND PASS PARK HILL,PROCEED STRAIGHT AND JOIN PRESIDENT STREET,PROCEED STRAIGHT AND PASS FOR HILL,PROCEED STRAIGHT AND JOIN PRESIDENT STREET,PROCEED STRAIGHT AND PASS PARK HILL,PROCEED STRAIGHT AND JOIN PRESIDENT STREET,PROCEED STRAIGHT AND PASS PARK HILL,PROCEED STRAIGHT AND JOIN PRESIDENT STREET,PROCEED STRAIGHT AND PASS PARK HILL,PROCEED STRAIGHT AND JOIN PRESIDENT STREET,PROCEED STRAIGHT AND PASS PARK HILL,PROCEED STRAIGHT AND JOIN PRESIDENT STREET,PROCEED STRAIGHT AND PASS PARK HILL,PROCEED STRAIGHT AND JOIN STREET INTO GERMISTON STATION TAXI RANK DROP OFF AND LOAD.

RETURN ROUTE: FROM THE TAXI RANK, TURN LEFT INTO RAILWAY STREET, TURN LEFT INTO LINTON JONES STREET, PROCEED STRAIGHT AND JOIN LOWER STREET, TURN RIGHT INTO ELBURG ROAD, TURN LEFT INTO HEIDELBURG ROAD, TURN LEFT INTO WEST CENTRAL, PROCEED STRAIGHT INTO SOUTH BOUNDARY, TURN RIGHT INTO EAST CENTRAL , AND RETURN BACK ROUTE TO VALELISA TEMPORARY ALLOCATED TAXI RANK(DAWN PARK)

7.1.1.2 SUNWARD PARK PICK' PAY TEMPORARY ALLOCATED TAXI RANK (Origin), GERMISTON STATION MAIN TAXI RANK (Destination) - GPEMM(VBDTA)3125(10022U1001N300057243)FROM SUNWARD PARK PICK 'N PAY TAXI RANK LOAD,PROCEED STRAIGHT INTO KING FISHER STREET, PROCEED STRAIGHT INTO FREEWAY PARK,TURN RIGHT INTO HEIDELBURG ROAD,PROCEED STRAIGHT INTO GRACELAND DROP OFF AND LOAD,PROCEED STRAIGHT AND TURN LEFT INTO BRUG STREET,TURN RIGHT INTO VOORTREKKER STREET DROP OFF AND LOAD,TURN LEFT INTO ELSBURG ROAD,PROCEED STRAIGHT INTO PRESIDENT STREET DROP OFF AND LOAD, PROCEED STRAIGHT AND JOIN MEYER STREET DROP OFF AND LOAD,PROCEED STRAIGHT AND JOIN JACK STREET DROP OFF, TURN RIGHT INTO RAILWAY STREET,TURN LEFT INTO PLANTATION STREET INTO GERMISTON STATION TAXI RANK DROP OFF AND LOAD.

RETURN ROUTE: FROM THE TAXI RANK, TURN LEFT INT0 RAILWAY STREET, TURN LEFT INTO LINTON JONES STREET, PROCEED STRAIGHT AND JOIN LOWER STREET, TURN RIGHT INTO ELSBURG ROAD, TURN LEFT INTO HEIDELBURG ROAD, PROCEED STRAIGHT INTO KING FISHER STREET, AND RETURN BACK SAME ROUTE TO SUNWARD PARK PICK' PAY TEMPORARY ALLOCATED TAXI RANK.

7.1.1.2 DUNSWART STATION TAXI RANK (Origin), Malandela(Tsakane) (Malandela) (Destination) -GPEMM(VBDTA)3122(1001JS1000O900057240)FROM DUNSWART STATION TAXI RANK LOAD, TURNN RIGHT INTO MAINREEF ROAD, TURN LEFT INTO COMMISSIONER STREE, TURN LEFT INTO ATLAS STREET, PROCEED STRAIGHT INTO VAN DYK ROAD, TURN LEFT INTO JUBILLEE ROAD, PROCEED STRAIGHT INTO LOUW STREET, PROCEED STRAIGHT INTO R554 BRAKPAN ROAD, PROCEED STRAIGHT INTO CARNIVAL CITY DROP OFF AND LOAD, TURN RIGHT INTO HEIDELBURG ROAD, PROCEED STRAIGHT AND PASS DALPARK EXT.1 DROP OFF AND LOAD, PROCEED STRAIGHT INTO HEIDELBURG ROAD, TURN LEFT INTO GELUKSDAL ROAD DROP OFF AND LOAD, TURN RIGHT INTO 12TH STREET, PROCEED STRAIGHT AND JOIN ZULU STREET, TURN LEFT INTO MALANDELA STREET, TURN LEFT INTO MHLAMBE STREET, INTO MALANDELA TAXI RANK DROP OFF AND

## **CONTINUES ON PAGE 514 - PART 5**

This gazette is also available free online at www.gpwonline.co.za



## Government Gazette Staatskoerant REPUBLIC OF SOUTH AFRICA REPUBLIEK VAN SUID AFRIKA

	Vol. 639		ember ember <sup>201</sup>	8	No. 41911	
		Part 5 (	OF 9			
		<b>.</b>		ISSN 1682-58		1911
Q	N.B. The Government not be held responsib "Hard Copies" or " submitted for publi	le for the quality Electronic Files"	of	771682 5		
	S HELPLINE: (	800-0123				

LOAD AND RETURN BACK SAME ROUTE TO DUNSWART TAXI RANK.

7.1.1.2 DUNSWART STATION TAXI RANK (Origin), DUDUZA TAXI RANK BAY NO.803 (Destination) -GPEMM(VBDTA)3122A1(1001JS1001V800057241)FROM DUNSWART STATION TAXI RANK LOAD, TURN RIGHT INTO MAIN REEF ROAD, TURN LEFT INTO COMMISSIONER STREE, TURN LEFT INTO ATLAS STREET, PROCEED STRAIGHT INTO VAN DYK ROAD, TURN LEFT INTO JUBILLEE ROAD, PROCEED STRAIGHT AND PASS CARNIVAL MALL DROP OFF AND LOAD, TURN RIGHT INTO HEIDELBURG ROAD, ,TURN LEFT INTO GELUKSDAL ROAD DROP OFF AND LOAD, TURN RIGHT INTO 12TH STREET, PROCEED STRAIGHT AND JOIN ZULU STREET, TURN LEFT INTO MALANDELA STREET DROP OFF AND LOAD, TURN LEFT INTO NDABEZITHA STRAIGHT DROP OFF AND LOAD, PROCEED STRAIGHT INTO DUDUZA TAXI RANJK DROP OFF AND LOAD. RETURN ROUTE: FROM TAXI RANK TURN LEFT INTO VLAKFONTEIN ROAD, PROCEED STRAIGHT INTO 12TH STREET, PROCEED STRAIGHT AND TURN LEFT INTO EGO STREET, TURN LEFT INTO SPRINGS ROAD, TURN RIGHT INTO R23 BENONI, TURN LEFT INTO JUBILEE STREET AND RETURN SAME ROUTE TO DUNSWART TAXI RANK.

- 7.1.1.2 SPRUITVIEW SHOPPING CENTRE (Origin), GERMISTON STATION MAIN TAXI RANK (Destination) -GPEMM(VBDTA)3120(1001US1001N300057238)FROM SPRUITVIEW SHOPPING COMPLEX TAXI RANK LOAD,TURN RIGHT INTO MOAGI STREET,TURN RIGHT INTO BRICKFIELD STREET,PROCEED STRAIGHT INTO LEONDALE ROAD,PROCEED STRAIGHT AND PASS PHUMULA, PROCEED STRAIGHT INTO OSBORN ROAD, PROCEED STRAIGHT INTO OLIVIER STREET,PROCEED STRAIGHT INTO VOORTREKKER STREET,PROCEED STRAIGHT INTO TURN LEFT INTO ELSBURG ROAD,PROCEED STRAIGHT AND PASS PARK HILL,PROCEED STRAIGHT AND JOIN PRESIDENT STREET,PROCEED STRAIGHT AND JOIN MEYER STREET DROP OFF AND LOAD,PROCEED STRAIGHT AND JOIN JACK STREET DROP OFF,TURN RIGHT INTO RAILWAY STREET,TURN LEFT INTO PLANTATION STREET INTO GERMISTON STATION TAXI RANK DROP OFF AND LOAD. RETURN ROUTE: FROM THE TAXI RANK,TURN LEFT INTO RAILWAY STREET,TURN LEFT INTO LINTON JONES STREET,PROCEED STRAIGHT AND JOIN LOWER STREET,TURN RIGHT INTO ELBURG ROAD, TURN LEFT INTO HEIDELBURG ROAD AND RETURN BACK AME ROUTE TO SPRUITVIEW SHOPPING COMPLEX TAXI RANK.
- 7.1.1.2 PHUMULA TEMPORARY ALLOCATED TAXI RANK (Origin), JOHANNESBURG JACK MINCER TAXI RANK (Destination) - GPEMM(VBDTA)3121(10022S1001YI10057239)FROM PHUMULA TEMPORARY ALLOCATED TAXI RANK LOAD,TURN LEFT INTO OLD HEIDELBURG ROAD,PROCEED STRAIGHT AND PASS ROODEKOP DROP OFF,PROCEED STRAIGHT AND TURN RIGHT INTO N3,PROCEED STRAIGHT INTO M2 WEST,TURN LOEFT INTO JOE SLOVO DRIVE,TURN LEFT INTO SIMMET STREET DROP OFF,PROCEED STRAIGHT INTO JEPPE STREET DROP OFF,TURN RIGHT INTO KRUIS STREET DROP OFF,TURN RIGHT INTO WANDERERS STREET DROP OFF,TURN RIGHT INTO PLEIN STREET DROP OFF,TURN RIGHT INTO KLEIN STREET DROP OFF,TURN LEFT INTO BREE STREET DROP OFF,TURN RIGHT INTO JACK MINCER TAXI RANK DROP OFF AND LOAD AND RETURN BACK SAME ROUTE TO PHUMULA TEMPORARY ALLOCATED TAXI RANK.
- 7.1.1.2 MAILULA TAXI RANK(VOSLOORUS) (Origin), GERMISTON STATION MAIN TAXI RANK (Destination) -GPEMM(VBDTA)3118(10022Q1001N300057236)FROM MAILULA TAXI RANK LOAD, TURN LEFT INTO MAHOOADISA ROAD, TURN RIGHT INTO BIERMAN STREET, PROCEEED STRAIGHT INTO BRINKFIELD STREET, PROCEED STRAIGHT INTO LEONDALE ROAD, PROCEED STRAIGHT AND TURN LEFT INTO OLD HEIDELBURG ROAD, TURN RIGHT INTO VAN DYK ROAD, TURN LEFT INTO OSBORN ROAD, PROCEED STRAIGHT INTO OLIVER STREET DROP OFF, PROCEED STRAIGHT INTO VOORTREKKER STREET, TURN LEFT INTO ELIBURG ROAD, PROCEED STRAIGHT INTO PRESIDENT STREET, TURN LEFT INTO MEYER STREET DROP OFF, TURN RIGHT INTO JACK STREET, TURN RIGHT INTO PAILWAY STREET, TURN LEFT INTO PLANTATION STREET INTO GERMISTON STATION TAXI RANK DROP OFF AND LOAD AND RETURN BACK SAME ROUTE TO MAILULA TAXI RANK.
- 7.1.1.3 VOSLOORUS LESEDI TAXI RANK (Origin), GERMISTON STATION MAIN TAXI RANK (Destination) -GPEMM(VBDTA)3119(10022O1001N300057237)FROM VOSLOORUS LESEDI TAXI RANK LOAD, TURN RIGHT INTO M.C BOTHA ROAD, PROCEED STRAIGHT AND JOIN BARRY MARAIS, TURN LEFT INTO OLD HEIDELBERG ROAD, PROCEED STRAIGHT AND TURN RIGHT TO VAN DYK ROAD, TURN LEFT INTO OSBORN STREET, PROCEED STRAIGHT INTO OLIVER STREET DROP OFF, PROCEED STRAIGHT INTO VOORTREKKER STREET, TURN LEFT INTO ELISBURG ROAD, PROCEED STRAIGHT INTO PRESIDENT STREET, TURN LEFT INTO MEYER STREET DROP OFF, TURN RIGHT INTO JACK STREET, TURN RIGHT INTO RAILWAY STREET, TURN LEFT INTO PLANTATION STREET INTO GERMISTON STATION TAXI RANK DROP OFF AND LOAD AND RETURN BACK SAME ROUTE TO VOSLOORUS LESEDI TAXI RANK.
- 7.1.1.3 VOSLOORUS TRANSFER TAXI RANK (Origin), ALBERTON TAXI RANK (Destination) GPEMM(VBDTA)3116 A1(10010V10010U00057234)FROM VOSLOORUS TRANSFER TAXI RANK LOAD, PROCEED STRAIGHT INTO N3,OFF RAMP INTO HEIDELBURG ROAD,TURN RIGHT INTO HEIDELBURG ROAD ,TURN LEFT INTO VEREENIGING ROAD,TURN RIGHT INTO ANDRE MARIUS STREET,PROCEED STRAIGHT AND JOIN BOSWORTH STREET DROP OFF AND LOAD,TURN RIGHT INTO POT GIETER STREET DROP OFF AND LOAD,TURN RIGHT INTO DAN JACOBS STREET,TURN LEFT INTO VEREENIGING ROAD,TURN LEFT INTO HEIDELBURGB

ROAD, TURN RIGHT INTO VOORTREKKER STREET, TURN RIGHT INTO RING ROAD EAST, INTO ALBERTON TAXI RANK DROP OFF AND LOAD AND RETURN BACK SAME ROUTE TO VOSLOORUS TRANSFER TAXI RANK.

ALTERNATIVE RETURN ROUTE: FROM TAXI RANK TURN LEFT INTO PADSTOW STREET, TURN LEFT INTO VOORTREKKER STREET, TURN RIGHT INTO RING ROAD EAS, TURN LEFT INTO HEIDELBURG ROAD, PROCEED STRAIGHT AND PASS LEONDALE, ROODEKOP, TURN RIGHT INTO OLD HEIDELBURG ROAD, TURN RIGHT INTO LEONDALE ROAD, TURN RIGHT INTO BRINKFIELD STREET, TURN LEFT INTO MOAGI STREET, INTO SPRUITVIEW SHOPPING COMPLEX DROP OFF AND LOAD, TURN LEFT INTO NOMBHELA DRIVE, PROCEED STRAIGHT AND TURN LEFT INTO M.C. BOTHA DRIVE INTO VOSLOORUS TRANSFRER TAXI RANK DROP OFF AND LOAD.

7.1.1.3 VOSLOORUS TRANSFER TAXI RANK (Origin), GERMISTON STATION MAIN TAXI RANK (Destination) -GPEMM(VBDTA)3117(10010V1001N300057235)FROM VOSLOORUS TRANSFER TAXI RANK LOAD, TURN RIGHT INTO BARRY MARAIS STREET, TURN RIGHT INTO OLD HEIDELBURG ROAD, TURN LEFT INTO HEIDELBURG ROAD, PROCEEED STRAIGHT INTO PLANTATION FARM DROP OFF AND LOAD, PROCEED STRAIGHT AND PASS RONDEBULT SCHOOL DROP OFF AND LOAD, PROCEED STRAIGHT INTO VEGIELAND DROP OFF AND LOAD, PROCEED STRAIGHT INTO ELSPARK PICK'N PAY DROP OFF AND LOAD, PROCEED STRAIGHT INTO GRACELAND DROP OFF AND LOAD, PROCEED STRAIGHT AND TURN LEFT INTO BURG ROAD, TURN RIGHT INTO VOORTREKKER STREET, TURN RIGHT INTO VOORTRELKKER STREET, PROCEED STRAIGHT AND PASS ELISBSURG STATION DROP OFF AND LOAD, TURN LEFT INTO ELSBURG ROAD, PROCEED STRAIGHT AND PASS PARK HILL, PROCEED STRAIGHT AND JOIN PRESIDENT STREET, PROCEED STRAIGHT AND JOIN MEYER STREET DROP OFF AND LOAD, PROCEED STRAIGHT AND JOIN JACK STREET DROP OFF, TURN RIGHT INTO RAILWAY STREET, TURN LEFT INTO PLANTATION STREET INTO GERMISTON STATION TAXI RANK DROP OFF AND LOAD.

RETURN ROUTE: FROM THE TAXI RANK, TURN LEFT INTO RAILWAY STREET, TURN LEFT INTO LINTON JONES STREET, PROCEED STRAIGHT AND JOIN LOWER STREET, TURN RIGHT INTO ELBURG ROAD, TURN LEFT INTO HEIDELBURG ROAD AND RETURN BACK SAME ROUTE TO VOSLOORUS TRANSFER TAXI RANK.

7.1.1.3 ZONKIZIZWE EXTENSION 2 (SUNRISE) (Origin), GERMISTON STATION MAIN TAXI RANK (Destination) -GPEMM(VBDTA)3115(10022R1001N300057232)FROM ZONKIZIZWE EXTENSION 2(SUNRISE) TEMPORARY ALLOCATED TAXI RANK LOAD,PROCEED STRAIGHT INTO KHOTSO STREET,TURN LEFT INTO MERCURY STREET AND VERNUS STREET DROP OFF AND LOAD,PROCEED STRAIGHT INTO BIERMAN STREET,PROCEED STRAIGHT AND JOIN BRICKFIELD ROAD,PROCEED STRAIGHT AND JOIN LEONDALE ROAD DROP OFF AND LOAD,PROCEED STRAIGHT AND JOIN OSBORN ROAD DROP OFF AND LOAD,TURN LEFT INTO ROSSOUW STREET,PROCEED STRAIGHT AND JOIN WADEVILLE ROAD,TURN LEFT INTO DAVIDSON STREET,PRPOCEED STRAIGHT AND TURN LEFT INTO DEKEMA STREET,PROCEED STRAIGHT AND TURN LEFT INTO OSBORN STREET,PROCEED STRAIGHT AND JOIN OLIVIER ROAD,PROCEED STRAIGHT INTO VOORTREKKER STREET,TURN LEFT INTO ELSBURG ROAD DROP OFF AND LOAD,PROCEED STRAIGHT INTO MEYER STREET DROP OFF AND LOAD,TURN RIGHT INTO JACK STREET DROP OFF AND LOAD,PROCEED STRAIGHT AND JOIN PARK,TURN RIGHT INTO RAILWAY STREET TURN LEFT INTO GERMISTON STATION TAXI RANK DROP OFF AND LOAD.

RETURN ROUTE: FROM THE TAXI RANK TURN RIGHT INTO PLANTATION ROAD, TURN LEFT INTO RAILWAY STREET,TURN RIGHT INTO LINTON JONES,TURN LEFT INTO VICTORIA STREET,TURN LEFT INTO ELSBURG AND RETURN BACK THE SAME ROUTE TO ZONKIZIZWE EXTENION 2 (SUNRISE) TEMPORARY ALLOCATED TAXI RANK.

7.1.1.3 VOSLOORUS TRANSFER TAXI RANK (Origin), ALBERTON TAXI RANK (Destination) -

GPEMM(VBDTA)3116(10010V10010U00057233)FROM VOSLOORUS TRANSFER TAXI RANK LOAD, PROCEED STRAIGHT INTO N3,PROCEED STRAIGHT AND OFF RAMP INTO GREY AVENUE,TURN LEFT INTO KRITZINGER ROAD,PROCEED STRAIGHT AND TURN RIGHT INTO KRITZINGER ROAD DROP OFF AND LOAD,TURN RIGHT INTO BLOWTALP STREET,PROCEED STRAIGHT AND TURN LEFT INTO RADIO ROAD DROP OFF AND LOAD,TURN RIGHT INTO ANDRIES PRETORIUS ROAD DROP OFF AND LOAD,TURN LEFT INTO 2ND AVENUE DROP OFF AND LOAD,TURN RIGHT INTO HENDRICK POT GIETER DROP OFF AND LOAD,TURN LEFT INTO 7TH STREET,PROCEED STRAIGHT AND JOIN REDRUTHN STREET DROP OFF AND LOAD,TURN LEFT INTO CLINTON ROAD,PROCEED STRAIGHT INTO SHOPRITE DROP OFF AND LOAD,TURN LEFT INTO CLINTON ROAD,PROCEED STRAIGHT INTO SHOPRITE DROP OFF AND LOAD,TURN RIGHT INTO VOORTREKKER STREET,TURN LEFT INTO RING ROAD EAST INTO ALBERTON TAXI RANK DROP OFF AND LOAD.

RETURN ROUTE: FROM TAXI RANK TURN LEFT INTO PADSTOW STREET, TURN LEFT INTO VOORTREKKER STREET, TURN RIGHT INTO RING ROAD EAST, TURN LEFT INTO HEIDELBURG ROAD, PROCEED STRAIGHT AND OFF RAMP INTO N3, OFF RAMP INTO VOSLOORUS, TURN RIGHT INTO BARRY MARAIS DRIVE INTO VOSLOORUS TRANSFER TAXI RANK.

ALTERNATIVE RETURN ROUTE:FROM TAXI RANK RETURN UNTIL BARRY MARAIS DRIVE,TURN RIGHT INTO M.C. BOTHA DRIVE, TURN LEFT INTO SAM SEKOATI DRIVE, TURN RIGHT INTO MASIANOKE STREET,PROCEED STRAIGHT AND PASS KINGDOM HALL,PROCEED TRAIGHT AND TURN LEFT INTO MOAGI STREET,PROCEED STRAIGHT AND TURN RIGHT INTO ROETS DRIVE DROP OFF AND LOAD,PROCEED STRAIGHT AND TURN RIGHT INTO DIBETSO STREET DROP OFF AND LOAD,TURN LEFT INTO MOAGI STREET,TURN RIGHT INTO HATTINGH DRIVE, TURN LEFT INTO M.C.BOTHA DRIVE INTO VOSLOORUS TRANSFER TAXI RANK DROP OFF AND LOAD.

7.1.1.3 VOSLOORUS TRANSFER TAXI RANK (Origin), DUNSWART STATION TAXI RANK (Destination) - GPEMM (VBDTA)3113 A1(10010V1001JS00057230)FROM VOSLOORUS TRANSFER TAXI RANK LOAD,PROCEED STRAIGHT INTO BARRY MARAIS ROAD,PROCEED STRAIGHT INTO OLD HEIDELBURG ROAD DROP OFF AND LOAD,PROCEED STRAIGHT WITH BARRY MARAIS DRIVE,TO VILLA LIZA DROP OFF AND LOAD,PROCEED STRAIGHT INTO DAWN PARK DROPOFF AND LOAD,PROCEED STRAIGHT INTO HOLOMISA DROP OFF AND LOAD,PROCEED STRAIGHT INTO BOKSBURG PRISON DROP OFF AND LOAD,PROCEED STRAIGHT INTO VAN DYK ROAD, TURN LEFT INTO BAKPAN ROAD,TURN RIGHT INTO COMMISSIONER STREET INTO LEVER BROTHERS DROP OFF AND LOAD,PASS COLGATE PALMOLIVE,PROCEED STRAIGHT AND TURN LEFT INTO MAIN REEF ROAD INTO DUNSWART STATION TAXI RANK DROP OFF AND LOAD AND RETURN BACK SAME ROUTE TO VOSLOORUS TRANSFER TAXI RANK.

7.1.1.3 DUNSWART STATION TAXI RANK (Origin), KEMPTON PARK STATION TAXI RANK (Destination) -GPEMM(VBDTA)3114(1001JS1001K600057231)FROM DUNSWART TAXI RANK LOAD,TURN LEFT INTO MAIN REEFR ROAD,PROCEED STRAIGHT INTO CASON ROAD,PROCEED STRAIGHT AN DTUR RIGHT INTO RIETFONTEIN ROAD,PROCFEED TRAIGHT INTO R21,OFF RAMP INTO GRIFFITHS ROAD,TURNN RIGHT INTO GRIFFITHS ROAD,TURN LEFT INTO JONES ROAD,PROCEED STRAIGHT AND PASS EMPERORS PALACE DROP OFF AND LOAD,TURN RIGHT INTO PRETORIA ROAD, PROCEED STRAIGHT INTO RHODES FIELD DROP OFF AND LOAD,TURN LEFT INTO KEMPTON PARK STATION TAXI RANK DROP OFF AND LOAD AND RETURN BACK SAME ROUTE TO DUNSWART TAXI RANK.

ALTERNATIVE RETURN ROUTE: FROM TAXI RANK TURN LEFT INTO PRETORIA ROAD, TURN RIGHT INTO CENTRAL AVENUE, TURN RIGHT INTO LANGENHOVEN ROAD, TURN LEFT INTO ALBETROS STREET, PROCEED STRAIGHT AND OFF RAMP INTO R23 BENONI ROAD, TURN RIGHT INTO ATLAS ROAD, PROCEED STRAIGHT INTO M43, TURN LEFT INTO COMMISSIONER STREET, TURN RIGHT INTO MAIN REEF ROAD INTO DUNSWART TAXI RANK.

- 7.1.1.3 VOSLOORUS TRANSFER TAXI RANK (Origin), BOKSBURG TOWN MARKET TAXI RANK (Destination) GPEMM (VBDTA)3111 A1(10010V1001NW00057228)FROM VOSLOORUS TRANSFER TAXI RANK LOAD,PROCEED STRAIGHT INTO BARRY MARAIS DRIVE,TURN LEFT INTO VILLA LIZA DROP OFF AND LOAD ALONG THE ROUTE,PROCEED STRAIGHT INTO DAWN PARK DROP OFF AND LOAD ALONG THE ROUTE,TURN LEFT INTO RONDEBULT,TURN RIGHT INTO KING FISHER STREET,PROCEED STRAIGHT AND PASS SUNWARD PARK HOSPITAL DROP OFF AND LOAD ALONG THE ROUTE ,TURN LEFT INTO TRICHART STREET, PROCEED STRAIGHT AND PASS PARK RAND DROP OFF AND LOAD,TURN LEFT INTO ADDERLEY ROAD INTO BOKSBURG TAXI RANK DROP OFF AND LOAD AND RETURN BACK SAME ROUTE TO VOSLOORUS TAXI RANK.
- 7.1.1.3 VOSLOORUS TRANSFER TAXI RANK (Origin), DUNSWART STATION TAXI RANK (Destination) GPEMM (VBDTA)3113(10010V1001JS00057229)FROM VOSLOORUS TRANSFER TAXI RANK LOAD,PROCEED STRAIGHT INTO BARRY MARAIS ROAD,PROCEED STRAIGHT INTO OLD HEIDELBURG ROAD DROP OFF AND LOAD,PROCEED STRAIGHT WITH BARRY MARAIS DRIVE,TO VILLA LIZA DROP OFF AND LOAD,PROCEED STRAIGHT INTO DAWN PARK DROP OFF AND LOAD,PROCEED STRAIGHT INTO HOLOMISA DROP OFF AND LOAD,PROCEED STRAIGHT INTO BOKSBURG PRISON DROP OFF AND LOAD,PROCEED STRAIGHT INTO VAN DYK ROAD,PROCEED STRAIGHT INTO ATLAS ROAD,PROCEED STRAIGHT INTO PAUL SMITH ROAD,PROCEED STRAIGHT INTO INDUSTRIAL SITE DROP OFF AND LOAD,TURN LEFT INTO 14TH AVENUE,TURN LEFT INTO MAIN REEF ROAD,INTO DUNSWART STATION TAXI RANK DROP OFF AND LOAD.
- 7.1.1.3 DUNSWART STATION TAXI RANK (Origin), ELANDSFONTEIN STATION TAXI RANK (Destination) GPEMM (VBDTA)3107A1(1001JS1000IP00057226)FROM DUNSWART TAXI RANK LOAD, TURN LEFT INTO MAIN REEF ROAD,PROCEED STRAIGHT INTO CASON ROAD,TURN RIGHT INTO PRETORIA ROAD, PROCEED STRAIGHT INTO JET PARK ROAD,TURN RIGHT INTO JET PARK ROAD,TURN LEFT INTO JET PARK ROAD,INTO ELANDSFONTEIN TAXI RANK DROP OFF AND LOAD,AND RETURN BACK SAME ROUTE TO DUNSWART TAXI RANK.
- 7.1.1.4 MAILULA TAXI RANK(VOSLOORUS) (Origin), BOKSBURG TOWN MARKET TAXI RANK (Destination) GPEMM (VBDTA)3111(10022Q1001NW00057227)FROM VOSLOORUS MAILULA TAXI RANK LOAD, TURN RIGHT INTO ROETS DRIVE, TURN LEFT INTO MOAGI STREET,TURN RIGHT INTO GAMPU STREET,TURN RIGHT INTO MABASO STREET,PROCEED STRAIGHT AND JOIN M.C. BOTHA DRIVE,PROCEED STRAIGHT AND JOIN BARRY MARAIS DRIVE,TURN RIGHT INTO OLD HEIDELBURG ROAD,TURN LEFT INTO HEIDELBURG ROAD,PROCEED STRAIGHT AND PASS VEGIELAND DROP OFF AND LOAD, TURN RIGHT INTO NORTH BOUNDARY ROAD,TURN RIGHT INTO AGULHAAS STREET,PASS GROENEVALE AND KLIPOORTJIE DROP OFF AND LOAD,TURN LEFT INTO RONDEBULT DROP OFF AND LOAD, PROCEED STRAIGHT AND OFF RAMP INTO M46,TURN LEFT INTO COMMISSIONER STREET INTO EAST RAND STATION DROP OFF AND LOAD,RETURN BACK TO COMMISSIONER STREET,INTO RISIS STREET,PROCEED STRAIGHT AND TURN LEFT INTO RONDEBULT ROAD,PROCEED STRAIGHT AND TURN LEFT INTO RONDEBULT ROAD,PROCEED STRAIGHT AND TURN LEFT INTO RONDEBULT ROAD,PROCEED STRAIGHT INTO COMFT ROAD,PROCED STRAIGHT AND TURN LEFT INTO RONDEBULT ROAD,PROCEED STRAIGHT INTO COMFT ROAD,PROCED STRAIGHT AND TURN RIGHT INTO RONDEBULT ROAD,PROCEED STRAIGHT AND TURN LEFT INTO RISTONTEIN DROP OFF AND LOAD,PROCEED STRAIGHT AND TURN LEFT INTO RISTONTEIN DROP OFF AND LOAD,PROCEED STRAIGHT AND TURN LEFT INTO RISTONTEIN DROP OFF AND LOAD,PROCEED STRAIGHT AND TURN LEFT INTO RISTONTEIN DROP OFF AND LOAD,PROCEED STRAIGHT AND TURN LEFT INTO RISTONTEIN DROP OFF AND LOAD,PROCEED STRAIGHT AND TURN LEFT INTO RISTONTEIN DROP OFF AND LOAD,PROCEED STRAIGHT INTO EAST RAND MALL DROP OFF AND LOAD,TURN 296

RIGHT INTO NORTH RAND ROAD, PROCEED STRAIGHT AND TURN RIGHT INTO PRITCHARD STREET, PROCEED STRAIGHT AND TURN RIUGHT INTO LEEWPOORT STREET, TURN LEFT INTO PRETORIA ROAD, TURN LEFT INTO ADDERLEY ROAD INTO BOKSBURG TAXI RANK DROP OFF AND LOAD AND RETURN BACK SAME ROUTE TO MAILULA TAXI RANK (VOSLOORUS).

7.1.1.4 DUNSWART STATION TAXI RANK (Origin), ELANDSFONTEIN STATION TAXI RANK (Destination) -GPEMM(VBDTA)3107(1001JS1000IP00057224)FROM DUNSWART TAXI RANK LOAD,TURN LEFT INTO MAIN REEF ROAD,PROCEED STRAIGHT INTO CASON ROAD, PROCEED STRAIGHT AND PASS ANGELO AND LILLIANTON,PROCEED STRAIGHT INTO KNIGHTS HOSPITAL DROP OFF AND LOAD,TURN LEFT INTO MAIN STREET,PROCEED STRAIGHT AND PASS WITFIELD INDUSTRIA,PROCEED STRAIGHT INTO N12,TURN LEFT INTO JET PARK ROAD,TURN RIGHT INTO JET PARK ROAD,PROCEED STRAIGHT INTO ELANDSFONTEIN TAXI RANK DROP OFF AND LOAD AND RETURN BACK SAME ROUTE TO DUNSWART TAXI RANK.

ALTERNATIVE RETURN ROUTE:FROM ELANDSFONTEIN TAXI RANK,PROCEED STRAIGHT INTO J.P.ROAD,TURN RIGHT INTO GRIFFITHS ROAD,TURN LEFT INTO JONES ROAD,PROCEED STRAIGHT AND PASS E MPERORS PALACE DROP OFF AND LOAD,RETURN BACK TO JONES ROAD,TURN RIGHT INTO JONES ROAD,TURN LEFT INTO SPRINGBOK ROAD DROP OFF A AND LOAD,TURN LEFT INTO YALDWYN ROAD DROP OFF AND LOAD,PROCEED STRAIGHT INTO RICH ROAD,TUR LEFT INTO ATLAS ROAD,TURN RIGHT IN TO MERCURY STREET,PASS FINCH STREET,PROCEED STRAIGHT AN D TURN LEFT INTO VERNUS STREET,TURN LEFT INTO REIER STREET DROP OFF AND LOAD,TURN RIGHT INTO ATLAS VILLE TAXI RANK DROP OFF AND LOAD,TURN RIGHT INTO FINCH STREET.PROCEED STRAIGHT INTO ELIZABETH ROAD,PROCEED STRAIGHT INTO BARTLET ROAD,PASS THE FOLLOWING TOWNS: BEYERS PARK,IMPALA PARK,TURN LEFT INTO DOMEHL ROAD,PROCEED STRAIGHT AND TURN RIGHT INTO SKEW ROAD,TURN LEFT INTO PAUL SMITH ROAD,TURN RIGHT INTO ATLAS ROAD,TURN LEFT INTO COMMISIONER STREET,TURN RIGHT INTO CASON STREET INTO MAIN REEF ROAD INTO DUNSWART TAXI RANK.

- 7.1.1.4 DUNSWART STATION TAXI RANK (Origin), ELANDSFONTEIN STATION TAXI RANK (Destination) GPEMM (VBDTA)3107(1001JS1000IP00057225)FROM DUNSWART TAXI RANK LOAD,TURN LEFT INTO MAIN REEF ROAD,PROCEED STRAIGHT INTO CASON ROAD,TURN RIGHT INTO PRETORIA ROAD, PROCEED STRAIGHT INTO JET PARK ROAD,TURN RIGHT INTO JET PARK ROAD,TURN LEFT INTO JET PARK ROAD,INTO ELANDSFONTEIN TAXI RANK DROP OFF AND LOAD,AND RETURN BACK SAME ROUTE TO DUNSWART TAXI RANK.
- 7.1.1.4 VOSLOORUS PHASE 1 NGANU STREET TEMPORARY ALLOCATED TAXI RANK (Origin), JOHANNESBURG JACK MINCER TAXI RANK (Destination) - GPEMM(VBDTA)3105A1(10022P1001YI10057222)FROM VOSLOORUS PHASE 1 NGANU STREET TEMPORARY ALLOCATED TAXI RANK LOAD, , TURN RIGHT INTO NGUNU STREET PROCEED AND TURN RIGHT INTO KHOZA STREET, TURN LEFT INTO ROETS DRIVE PROCEED AND TURN RIGHT INTO MCOZE BOTHA STREET, TURN LEFT INTO MOAGI STREET PROCEED AND JOIN T.P SILUMA DRIVE AND TURN RIGHT INTO BRICKFIELD ROAD AND TURN LEFT INTO N3 WEST PROCEED STRAIGHT INTO M2 WEST PROCEED OFF RAMP LEFT INTO CLEVELAND DROP OFF, RETURN BACK TO M2 WEST OFF RAMP LEFT INTO BENROSE DROP OFF, RETURN BACK TO M2 WEST PROCEED STRAIGHT AND OFF RAMP LEFT INTO JOE SLOVO DRIVE PROCEED AND TURN LEFT, PROCEED STRAIGHT AND OFF RAMP LEFT INTO JOE SLOVO DRIVE PROCEED AND TURN LEFT, PROCEED STRAIGHT AND OFF RAMP LEFT INTO JOE SLOVO DRIVE PROCEED AND TURN LEFT INTO ANDERSON STREET DROP OFF, TURN RIGHT INTO TROYE STREET DROP OFF, TURN LEFT INTO JEPPE STREET DROP OFF, TURN RIGHT INTO KRUIS STREET DROP OFF, TURN RIGHT INTO BREE STREET DROP OFF AND TURN LEFT INTO WANDERERS STREET DROP OFF, TURN RIGHT INTO PLEIN STREET DROP OFF PROCEED STRAIGHT INTO JOHANNESBURG JACK MINCER TAXI RANK DROP OFF AND LOAD.

IN RETURN TURN RIGHT INTO PLEIN STREET, TURN RIGHT INTO BANKET STREET, TURN LEFT INTO BREE STREET, TURN LEFT INTO END STREET, TURN RIGHT INTO ROCKEY STREET, TURN RIGHT INTO SIVERWRIGHT AVENUE M2 EAST, RETURN BACK THE SAME ROUTE TO VOSLOORUS PHASE 1 NGANU STREET TEMPORARY ALLOCATED TAXI RANK.

7.1.1.4 VOSLOORUS TRANSFER TAXI RANK (Origin), JOHANNESBURG JACK MINCER TAXI RANK (Destination) -GPEMM(VBDTA)3106(10010V1001YI10057223)FROM VOSLOORUS TRANSFER TAXI RANK LOAD,PROCEED STRAIGHT INTO N3,PROCEED STRAIGHT AND JOIN M2,PROCEED STRAIGHT AND TURN RIGHT INTO REFINERY ROAD,TURN LEFT INTO PARK STREET,PROCEED STRAIGHT INTO JACK STREET,PROCEED STRAIGHT AND TURN RIGHT INTO RAILWAY STREET,TURN LEFT INTO PLANTATION STREET DROP OFF AND LOAD.

RETURN ROUTE: FROM TAXI RANK PROCEED STRAIGHT INTO PLANTATION STREET, TURN RIGHT INTO PARK ROAD, PROCEED STRAIGHT INTO JACK STREET AND RETURN BACK SAME ROUTE TO VOSLOORUS TRANSFER TAXI RANK.

7.1.1.4 VOSLOORUS LESEDI TAXI RANK (Origin), JOHANNESBURG JACK MINCER TAXI RANK (Destination) -GPEMM(VBDTA)3104A1(10022O1001YI10057220)FROM VOSLOORUS LESEDI TAXI RANK LOAD, TURN RIGHT

INTO MC BOTHA STREET, TURN LEFT INTO MOAGI STREET PROCEED AND JOIN T.P. SILUMA DRIVE AND TURN RIGHT INTO BRICKFIELD ROAD AND TURN LEFT INTO N3 WEST PROCEED STRAIGHT INTO M2 WEST PROCEED OFF RAMP LEFT INTO CLEVELAND DROP OFF, RETURN BACK TO M2 WEST OFF RAMP LEFT INTO BENROSE DROP OFF, RETURN BACK TO M2 WEST PROCEED STRAIGHT AND OFF RAMP LEFT INTO JOE SLOVO DRIVE PROCEED AND TURN LEFT, PROCEED STRAIGHT AND OFF RAMP LEFT INTO JOE SLOVO DRIVE PROCEED AND TURN LEFT, PROCEED STRAIGHT AND OFF RAMP LEFT INTO JOE SLOVO DRIVE PROCEED AND TURN LEFT, PROCEED STRAIGHT AND OFF RAMP LEFT INTO JOE SLOVO DRIVE PROCEED AND TURN LEFT INTO ANDERSON STREET DROP OFF, TURN RIGHT INTO TROYE STREET DROP OFF, TURN LEFT INTO JOEMS STREET DROP OFF, TURN RIGHT INTO JOEMS STREET DROP OFF, TURN RIGHT INTO BREE STREET DROP OFF AND TURN LEFT INTO WANDERERS STREET DROP OFF, TURN RIGHT INTO PLEIN STREET DROP OFF PROCEED STRAIGHT INTO JOHANNESBURG JACK MINCER TAXI RANK DROP OFF AND LOAD.

IN RETURN TURN RIGHT INTO PLEIN STREET, TURN RIGHT INTO BANKET STREET, TURN LEFT INTO BREE STREET, TURN LEFT INTO END STREET, TURN RIGHT INTO ROCKEY STREET, TURN RIGHT INTO SIVERWRIGHT AVENUE M2 EAST, RETURN BACK THE SAME ROUTE TO VOSLOORUS LESEDI TAXI RANK.

7.1.1.4 VOSLOORUS PHASE 1 NGANU STREET TEMPORARY ALLOCATED TAXI RANK (Origin), JOHANNESBURG JACK MINCER TAXI RANK (Destination) - GPEMM(VBDTA)3105(10022P1001YI10057221)FROM VOSLOORUS PHASE 1 NGANU STREET TEMPORARY ALLOCATED TAXI RANK LOAD, TURN RIGHT INTO NGUNU STREET PROCEED AND TURN RIGHT INTO KHOZA STREET, TURN LEFT INTO ROETS DRIVE PROCEED AND TURN RIGHT INTO KHOZA STREET, TURN LEFT INTO ROETS DRIVE PROCEED AND TURN RIGHT INTO MOAGI STREET PROCEED AND JOIN T.P SILUMA DRIVE AND TURN RIGHT INTO BRICKFIELD ROAD AND TURN LEFT INTO N3 WEST PROCEED STRAIGHT INTO M2 WEST PROCEED OFF RAMP LEFT INTO CLEVELAND DROP OFF, RETURN BACK TO M2 WEST OFF RAMP LEFT INTO BENROSE DROP OFF, RETURN BACK TO M2 WEST PROCEED STRAIGHT AND OFF RAMP LEFT INTO JOE SLOVO DRIVE PROCEED AND TURN LEFT, PROCEED STRAIGHT AND OFF RAMP LEFT INTO JOE SLOVO DRIVE PROCEED AND TURN LEFT, PROCEED STRAIGHT AND OFF RAMP LEFT INTO JOE SLOVO DRIVE PROCEED AND TURN LEFT, PROCEED STRAIGHT AND OFF RAMP LEFT INTO JOE SLOVO DRIVE PROCEED AND TURN LEFT, PROCEED STRAIGHT AND OFF RAMP LEFT INTO JOE SLOVO DRIVE PROCEED AND TURN LEFT INTO MOSELEY STREET DROP OFF TURN RIGHT INTO END STREET DROP OFF, TURN LEFT INTO JEPPE STREET DROP OFF PROCEED STRAIGHT AND TURN RIGHT INTO KRUIS STREET DROP OFF, TURN RIGHT INTO BREE STREET DROP OFF AND TURN LEFT INTO WANDERERS STREET DROP OFF, TURN RIGHT INTO PLEIN STREET DROP OFF PROCEED STRAIGHT INTO JOHANNESBURG JACK MINCER TAXI RANK DROP OFF AND LOAD.

IN RETURN TURN RIGHT INTO PLEIN STREET, TURN RIGHT INTO BANKET STREET, TURN LEFT INTO BREE STREET, TURN LEFT INTO END STREET, TURN RIGHT INTO ROCKEY STREET, TURN RIGHT INTO SIVERWRIGHT AVENUE M2 EAST, RETURN BACK THE SAME ROUTE TO VOSLOORUS LESEDI TAXI RANK.

7.1.1.4 VOSLOORUS CORNER MZUKUZA STREET & KUSASA STREET TEMPORARY ALLOCATED TAXI RANK (Origin), JOHANNESBURG JACK MINCER TAXI RANK (Destination) - GPEMM(VBDTA)3103A1(10022N1001Y110057218)FROM VOSLOORUS CORNER MZUKUZA STREET & KUSASA STREET TEMPORARY ALLOCATED TAXI RANK LOAD, TURN LEFT INTO KUSASA STREET, TURN RIGHT INTO NGUZA STREET, OR PROCEED STRAIGHT AND JOIN SAM SEKOATI AVENUE, TURN LEFT INTO SITHOHIMELA STREET, TURN RIGHT INTO SAM SEKOATI AVENUE, TURN RIGHT INTO BARRY MARIAS STREET AND TURN LEFT INTO N3, PROCEED STRAIGHT INTO M2 WEST PROCEED OFF RAMP LEFT INTO CLEVELAND DROP OFF, RETURN BACK TO M2 WEST OFF RAMP LEFT INTO BENROSE DROP OFF, RETURN BACK TO M2 WEST PROCEED STRAIGHT AND OFF RAMP LEFT INTO JOE SLOVO DRIVE PROCEED AND TURN LEFT, PROCEED STRAIGHT AND OFF RAMP LEFT INTO JOE SLOVO DRIVE PROCEED AND TURN LEFT, PROCEED STRAIGHT AND OFF RAMP LEFT INTO JOE SLOVO DRIVE PROCEED AND TURN LEFT INTO MOSELEY STREET DROP OFF TURN RIGHT INTO END STREET DROP OFF, TURN LEFT INTO JEPPE STREET DROP OFF PROCEED STRAIGHT AND TURN RIGHT INTO KRUIS STREET DROP OFF, TURN RIGHT INTO BREE STREET DROP OFF AND TURN LEFT INTO WANDERERS STREET DROP OFF, TURN RIGHT INTO PLEIN STREET DROP OFF PROCEED STRAIGHT INTO JOHANNESBURG JACK MINCER TAXI RANK DROP OFF AND LOAD.

IN RETURN TURN RIGHT INTO PLEIN STREET, TURN RIGHT INTO BANKET STREET, TURN LEFT INTO BREE STREET, TURN LEFT INTO END STREET, TURN RIGHT INTO ROCKEY STREET, TURN RIGHT INTO SIVERWRIGHT AVENUE M2 EAST, RETURN BACK THE SAME ROUTE TO VOSLOORUS TRANSFER TAXI RANK.

7.1.1.4 VOSLOORUS LESEDI TAXI RANK (Origin), JOHANNESBURG JACK MINCER TAXI RANK (Destination) -GPEMM(VBDTA)3104(1002201001YI10057219)FROM VOSLOORUS LESEDI TAXI RANK LOAD, TURN RIGHT INTO MC BOTHA STREET, TURN LEFT INTO MOAGI STREET PROCEED AND JOIN T.P SILUMA DRIVE AND TURN RIGHT INTO BRICKFIELD ROAD AND TURN LEFT INTO N3 WEST PROCEED STRAIGHT INTO M2 WEST PROCEED OFF RAMP LEFT INTO CLEVELAND DROP OFF, RETURN BACK TO M2 WEST OFF RAMP LEFT INTO BENROSE DROP OFF, RETURN BACK TO M2 WEST PROCEED STRAIGHT AND OFF RAMP LEFT INTO JOE SLOVO DRIVE PROCEED AND TURN LEFT, PROCEED STRAIGHT AND OFF RAMP LEFT INTO JOE SLOVO DRIVE PROCEED AND TURN LEFT, PROCEED STRAIGHT AND OFF RAMP LEFT INTO JOE SLOVO DRIVE PROCEED AND TURN LEFT INTO MOSELEY STREET DROP OFF TURN RIGHT INTO END STREET DROP OFF, TURN LEFT INTO JEPPE STREET DROP OFF PROCEED STRAIGHT AND TURN RIGHT INTO KRUIS STREET DROP OFF, TURN RIGHT INTO BREE STREET DROP OFF AND TURN LEFT INTO WANDERERS STREET DROP OFF, TURN RIGHT INTO PLEIN STREET DROP OFF PROCEED STRAIGHT INTO JOHANNESBURG JACK MINCER TAXI RANK DROP OFF AND LOAD.

IN RETURN TURN RIGHT INTO PLEIN STREET, TURN RIGHT INTO BANKET STREET, TURN LEFT INTO BREE STREET, TURN LEFT INTO END STREET, TURN RIGHT INTO ROCKEY STREET, TURN RIGHT INTO SIVERWRIGHT AVENUE M2 EAST, RETURN BACK THE SAME ROUTE TO VOSLOORUS LESEDI TAXI RANK.

7.1.1.4 Vosloorus Taxi Rank (Origin), JOHANNESBURG JACK MINCER TAXI RANK (Destination) -

GPEMM(VBDTA)3102A1(10017V1001YI10057216)FROM SEBENZA TAXI RANK LOAD, TURN RIGHT INTO SAM SEKOATI STREET, TURN RIGHT INTO BARRY MARIAS STREET AND TURN LEFT INTO N3, PROCEED STRAIGHT INTO M2 WEST PROCEED OFF RAMP LEFT INTO CLEVELAND DROP OFF, RETURN BACK TO M2 WEST OFF RAMP LEFT INTO BENROSE DROP OFF, RETURN BACK TO M2 WEST PROCEED STRAIGHT AND OFF RAMP LEFT INTO JOE SLOVO DRIVE PROCEED AND TURN LEFT INTO ANDERSON STREET DROP OFF, TURN RIGHT INTO TROYE STREET DROP OFF, TURN LEFT INTO JEPPE STREET DROP OFF, TURN RIGHT INTO KRUIS STREET DROP OFF, TURN RIGHT INTO BREE STREET DROP OFF AND TURN LEFT INTO WANDERERS STREET DROP OFF, TURN RIGHT INTO PLEIN STREET DROP OFF PROCEED STRAIGHT INTO JOHANNESBURG JACK MINCER TAXI RANK DROP OFF AND LOAD.

IN RETURN TURN RIGHT INTO PLEIN STREET, TURN RIGHT INTO BANKET STREET, TURN LEFT INTO BREE STREET, TURN LEFT INTO END STREET, TURN RIGHT INTO ROCKEY STREET, TURN RIGHT INTO SIVERWRIGHT AVENUE M2 EAST, RETURN BACK THE SAME ROUTE TO VOSLOORUS TRANSFER TAXI RANK.

- 7.1.1.5 VOSLOORUS CORNER MZUKUZA STREET & KUSASA STREET TEMPORARY ALLOCATED TAXI RANK (Origin), JOHANNESBURG JACK MINCER TAXI RANK (Destination) - GPEMM(VBDTA)3103(10022N1001YI10057217)FROM VOSLOORUS CORNER MZUKUZA STREET & KUSASA STREET TEMPORARY ALLOCATED TAXI RANK LÓAD, TURN LEFT INTO KUSASA STREET, TURN RIGHT INTO NGUZA STREET, OR PROCEED AND JOIN SAM SEKOATI AVENUE, TURN LEFT SITHOHIMELA STREET, TURN RIGHT INTO SAM SEKOATI AVENUE, TURN RIGHT INTO BARRY MARIAS STREET AND TURN LEFT INTO N3, PROCEED STRAIGHT INTO M2 WEST PROCEED OFF RAMP LEFT INTO CLEVELAND DROP OFF, RETURN BACK TO M2 WEST OFF RAMP LEFT INTO BENROSE DROP OFF. RETURN BACK TO M2 WEST PROCEED STRAIGHT AND OFF RAMP LEFT INTO JOE SLOVO DRIVE PROCEED AND TURN LEFT INTO ANDERSON STREET DROP OFF, TURN RIGHT INTO TROYE STREET DROP OFF, TURN LEFT INTO JEPPE STREET DROP OFF, TURN RIGHT INTO KRUIS STREET DROP OFF, TURN RIGHT INTO BREE STREET DROP OFF AND TURN LEFT INTO WANDERERS STREET DROP OFF, TURN RIGHT INTO PLEIN STREET DROP OFF PROCEED STRAIGHT INTO JOHANNESBURG JACK MINCER TAXI RANK DROP OFF AND LOAD. IN RETURN TURN RIGHT INTO PLEIN STREET, TURN RIGHT INTO BANKET STREET, TURN LEFT INTO BREE STREET, TURN LEFT INTO END STREET, TURN RIGHT INTO ROCKEY STREET, TURN RIGHT INTO SIVERWRIGHT AVENUE M2 EAST, RETURN BACK THE SAME ROUTE TO VOSLOORUS CORNER MZUKUZA STREET & KUSASA STREET TEMPORARY ALLOCATED TAXI RANK.
- 7.1.1.5 VOSLOORUS TRANSFER TAXI RANK (Origin), JOHANNESBURG JACK MINCER TAXI RANK (Destination) -GPEMM(VBDTA)3101A1(10010V1001YI10057214)FROM VOSLOORUS TRANSFER TAXI RANK LOAD, PROCEED STRAIGHT INTO N3, PROCEED STRAIGHT INTO M2 WEST PROCEED OFF RAMP LEFT INTO CLEVELAND DROP OFF, RETURN BACK TO M2 WEST OFF RAMP LEFT INTO BENROSE DROP OFF, RETURN BACK TO M2 WEST PROCEED STRAIGHT AND OFF RAMP LEFT INTO JOE SLOVO DRIVE PROCEED AND TURN LEFT INTO ANDERSON STREET DROP OFF, TURN RIGHT INTO TROYE STREET DROP OFF, TURN LEFT INTO JEPPE STREET DROP OFF, TURN RIGHT INTO KRUIS STREET DROP OFF, TURN RIGHT INTO BREE STREET DROP OFF AND TURN LEFT INTO WANDERERS STREET DROP OFF, TURN RIGHT INTO BREE STREET DROP OFF PROCEED STRAIGHT INTO JOHANNESBURG JACK MINCER TAXI RANK DROP OFF AND LOAD. IN RETURN TURN RIGHT INTO PLEIN STREET, TURN RIGHT INTO BANKET STREET, TURN LEFT INTO BREE STREET, TURN LEFT INTO PLEIN STREET, TURN RIGHT INTO BANKET STREET, TURN LEFT INTO BREE STREET, TURN LEFT INTO END STREET, TURN RIGHT INTO BANKET STREET, TURN LEFT INTO BREE STREET, TURN LEFT INTO END STREET, TURN RIGHT INTO BANKET STREET, TURN RIGHT INTO SIVERWRIGHT AVENUE M2 EAST, RETURN BACK THE SAME ROUTE TO VOSLOORUS TRANSFER TAXI RANK.
- 7.1.1.5 Vosloorus Taxi Rank (Origin), JOHANNESBURG JACK MINCER TAXI RANK (Destination) -GPEMM(VBDTA)3102(10017V1001YI10057215)FROM VOSLOORUS SEBENZA TAXI RANK LOAD, TURN RIGHT INTO SAM SEKOATI STREET, TURN RIGHT INTO BARRY MARIAS STREET AND TURN LEFT INTO N3 , PROCEED STRAIGHT INTO M2 WEST PROCEED OFF RAMP LEFT INTO CLEVELAND DROP OFF, RETURN BACK TO M2 WEST OFF RAMP LEFT INTO BENROSE DROP OFF, RETURN BACK TO M2 WEST PROCEED STRAIGHT AND OFF RAMP LEFT INTO JOE SLOVO DRIVE PROCEED AND TURN LEFT INTO MOSELEY STREET DROP OFF TURN RIGHT INTO END STREET DROP OFF, TURN LEFT INTO JEPPE STREET DROP OFF PROCEED STRAIGHT AND TURN RIGHT INTO KRUIS STREET DROP OFF, TURN RIGHT INTO BREE STREET DROP OFF AND TURN LEFT INTO WANDERERS STREET DROP OFF, TURN RIGHT INTO PLEIN STREET DROP OFF PROCEED STRAIGHT INTO JOHANNESBURG JACK MINCER TAXI RANK DROP OFF AND LOAD. IN RETURN TURN RIGHT INTO PLEIN STREET, TURN RIGHT INTO BANKET STREET, TURN LEFT INTO BREE STREET, TURN LEFT INTO PLEIN STREET, TURN RIGHT INTO ROCKEY STREET, TURN RIGHT INTO SIVERWRIGHT AVENUE M2 EAST, RETURN BACK THE SAME ROUTE TO VOSLOORUS TRANSFER TAXI RANK.

3) 3661 TSWELOPELE SECTION, TEMBISA, KEMPTON PARK, 1632 KEMPTON PARK TAXI ASSOCIATION
5) 1 x 15 (Seating)
Gazette Number: EKU - New App 31 (10 Sep 2018)

- 7.1.) Proposed List of Routes
- 7.1.1.) Minibus taxi-type service
- 7.1.1.1. KEMPTON PARK MAIN TAXI RANK (Origin), Moletlane Village (Lepelle-Nkumpi Rural) (Destination) -GPEMMKPTA1412A(1001N7520AKX10184123)FROM KEMPTON PARK HOLDING AREA TURN RIGHT TO CENTRAL AVENUE

<sup>1)</sup> AOGPGP0125491 2) SC MASEHLELA 7908145582083

<sup>8</sup> 

<sup>4)</sup> not available New OL

<sup>6)</sup> 

STRAIGHT TO JOIN R21PROCEED STRAIGHT TURN OFF TO JOIN N1 HIGHWAY PROCEED STRAIGHT TURN RIGHT TO SETLERS ROAD TURN LEFT TO CRECY R516 TURN LEFT TO RPEDTAN R516 PROCEED STRAIGHT TO MOLETLANE VILLAGE DISCO RANK AND PROCEED

- 7.1.1.2. KEMPTON PARK HOLDING AREA TEMPORARY ALLOCATED TAXI RANK (Origin), Witbank (Witbank) (Destination) -GPEMMKPTA1410A1INP(1001TJ8203FF10184570) FROM KEMPTON PARK HOLDING AREA TURN RIGHT TO CENTRAL AVENUE STRAIGHT TO JOIN R21 TURN RIGHT TO JOIN ATLAS ROAD TURN LEFT TO JOIN N12, PROCEED AND OFFRAMP INTO R555, TURN RIGHT INTO MAIN STREET AND PROCEED STRAIGHT TO WITBANK TAXI RANK AND RETURN TO THE SAME.
- 7.1.1.3. KEMPTON PARK HOLDING AREA TEMPORARY ALLOCATED TAXI RANK (Origin), Kwamhlanga (Kwamahlanga) (Destination) GPEMMKPTA1419INP(1001TJ8201D610184571)

FROM KEMPTON PARK HOLDING AREA TURN RIGHT TO CENTRAL AVENUE STRAIGHT TO JOIN R21 PROCEED STRAIGHT TURN RIGHT TO M87 PROCEED STRAIGHT TURN RIGHT R50 BAPSFONTEIN TURN LEFT TO R568 TURN RIGHT TO JOIN ATLAS ROAD TURN LEFT TO JOIN N25 PROCEED STRAIGHT TURN LEFT TO R568 EKANDUSTRIA PROCEED STRAIGHT TO KWA-MHLANGA TURN RIGHT TO JOIN MOLOTO ROAD PROCEED STRAIGHT TO SIYABUSWA TAXI RANK RETURN THE SAME ROUTE.

- 7.1.1.4. KEMPTON PARK HOLDING AREA TEMPORARY ALLOCATED TAXI RANK (Origin), Kwamhlanga NU (Kwamahlanga) (Destination) - GPEMMNKPTA1420INP(1001TJ8201D510184572)FROM KEMPTON PARK HOLDING AREA TURN RIGHT TO CENTRAL AVENUE STRAIGHT TO JOIN R21 PROCEED STRAIGHT TURN RIGHT TO JOIN N1 HIGHWAY PROCEED STRAIGHT TURN RIGHT TO ZAMBESI DRIVE AND TURN LEFT TO JOIN MOLOTO ROAD AND PROCEED STRAIGHT TO KWA-MHLANGA TAXI RANK AND RETURN THE SAME ROUTE.
- 7.1.1.5. KEMPTON PARK HOLDING AREA TEMPORARY ALLOCATED TAXI RANK (Origin), Witbank (Witbank) (Destination) -GPEMMKPTA1410INP(1001TJ8203FF10178431)FROM KEMPTON PARK HOLDING AREA TURN RIGHT TO CENTRAL AVENUE TRAIGHT TO JOIN R21 AND PROCEED STRAIGHT TURN RIGHT TO JOIN M87 PROCEED STRAIGHT TO TURN RIGHT TO R50 TURN LEFT TO BAPSFONTEIN R25 PROCEED TO BRONKHORSPRUIT TURN RIGHT TO JOIN N4 HIGHWAY, PROCEED AND JOIN MAIN STREET, PROCEED STRAIGHT TO WITBANK TAXI RANK AND RETURN TO THE SAME ROUTE. B.FROM KEMPTON PARK HOLDING AREA TURN RIGHT TO CENTRAL AVENUE STRAIGHT TO JOIN R21 TURN RIGHT TO JOIN ATLAS ROAD TURN LEFT TO JOIN N12 TURN HIGH WAY PROCEED STRAIGHT TO WITBANK RIGHT TO JOIN ATLAS ROAD TURN LEFT TO JOIN N12 TURN HIGH WAY PROCEED STRAIGHT TO WITBANK RANK AND RETURN TO THE SAME.
- 7.1.1.6. KEMPTON PARK HOLDING AREA TEMPORARY ALLOCATED TAXI RANK (Origin), GERMISTON MAIN TAXI RANK (Destination) GPEMMKPTA1407(1001TJ1001MM00054677)kempKEMPTON PARK HOLDING AREA TEMPORARY ALLOCATED TAXI RANK LOAD TURN RIGHT INTO PRETOTRIA ROAD PROCEED STRAIGHT TO JOIN YORK STREET PROCEED STRAIGHT TO JET PARK ROAD DROP OFF AND LOAD ALONG THE ROUTE TURN RIGHT INTO NORTH REEF, TURN LEFT INTO KRAFT STREET PROCEED STRAIGHT TURN LEFT TO ACACIA STREET PROCEED STRAIGHT TO HOMESTEAD STREET TURN RIGHT INTO MAIN REEF ROAD DROP OFF AND LOAD ALONG THE ROUTE TURN ALONG THE ROUTE TURN LEFT INTO STANLEY STREET DROP OFF AND LOAD ALONG THE ROUTE TURN RIGHT INTO KESWICK ROAD PROCEED STRAIGHT TO JOIN VICTORIA ROAD TURN LEFT INTO JACK STREET PROCEED STRAIGHT TO PLANTATION ROAD TURN RIGHT INTO THE GERMISTON MAIN TAXI RANK.
- 7.1.1.7. KEMPTON PARK MAIN TAXI RANK (Origin), PHOMOLONG TAXI RANK (Destination) -GPEMMKPTA1406(1001N71001MS00054678)KEMPTON PARK MAIN TAXI RANK LOAD TURN LEFT INTO PRETORIA ROAD PROCEED STRAIGHT AND TURN RIGHT INTO C.R. SWART DRIVE, TO JOIN ZUURFONTEIN ROAD ALONG THE ROUTE DROP OFF AND LOAD PROCEED STRAIGHT TO ANDREW MAPHETO ALONG THE ROUTE DROP OFF AND LOAD ,TURN LEFT INTO S.M. SONGO ROAD DROP OFF AND LOAD ALONG THE ROUTE , TURN LEFT INTO MADUNA DRIVE , TURN RIGHT INTO EDWARD AVENUE TURN LEFT TO PHOMOLONG TAXI RANK RETURN BACK TURN RIGHT INOT EDWARD ROAD TURN RIGHT INTO MADUNA, TURN LEFT INTO S.M.SONGO ,TURN RIGHT INTO ANDREW MAPHETHO TO KEMPTON PARK MAIN TAXI RANK.
- 7.1.1.8. TEMBISA HOSPITAL TAXI RANK(MAIN LINE) (Origin), ISANDO CROWN CORK TAXI RANK (Destination) -GPEMMKPTA1409(1001SE1001TM00054675)FROM TEMBISA HOSPITAL LOAD TURN RIGHT INTO SAMORA MARCHEL TURN RIGHT INTO REVEREND NAMANI (3 OPTIONS) MAINLINE, STRAIGHT LINE & RABASOTHO LINE TURN LEFT, OR RIGHT OR STRAIGHT INTO ANDREW MAPHETHO DRIVE PROCEED AND JOIN ZUURFONTEIN ROAD TO JOIN ISANDO ROAD TURN LEFT INTO BREWERY STREET TURN RIGHT INTO MONTEER STREET DROP OFF AND LOAD TURN RIGHT INTO FONDARY ROAD DROP OFF AND LOAD TO CROWNCORK ISANDO 300

TAXI RANK AND RETURN BACK SAME ROUTE.

- 7.1.1.9. TEMBISA HOSPITAL TAXI RANK(MAIN LINE) (Origin), ELANDSFONTEIN TEMPORARY ALLOCATED TAXI RANK (Destination) - GPEMMKPTA1415(1001SE1001TO00054673)FROM TEMBISA HOSPITAL LOAD TURN RIGHT INTO SAMORA MARCHEL TURN RIGHT INTO REVEREND NAMANI (3 OPTIONS) MAINLINE, STRAGHT LINE & RABASOTHO LINE TURN LEFT, OR RIGHT OR STRAIGHT INTO ANDREW MAPHETHO DRIVE PROCEED AND JOIN ZUURFONTEIN ROAD TO JOIN ISANDO ROAD PROCEED STRAIGHT DROP OFF AND LOAD TURN LEFT INTO DIESEL STREET TURN RIGHT INTO HATTINGH STREET PROCEED STRAIGHT INTO PROCEED STRAIGHT INTO CORNER KRAFT AND AMBER STREET ALONG THE ROUTE DROP OFF AND LOAD AND RETURN SAME ROUTE.
- 7.1.1.1 TEMBISA HOSPITAL TAXI RANK(MAIN LINE) (Origin), CROYDON TAXI RANK (Destination) -GPEMMKPTA1418(1001SE1001TQ00054676)FROM TEMBISA HOSPITAL LOAD TURN RIGHT INTO SAMORA MARCHEL TURN RIGHT INTO REVEREND NAMANI (3 OPTIONS) MAINLINE, STRAIGHT LINE & RABASOTHO LINE TURN LEFT, OR RIGHT OR STRAIGHT INTO ANDREW MAPHETHO DRIVE PROCEED AND JOIN ZUURFONTEIN ROAD TO JOIN ISANDO ROAD TURN RIGHT INTO BRABAZON INTO CROYDON TAXI RANK DDROP OFF AND LOAD AND RETURN SAME ROUTE TO TEMBISA HOSPITAL TAXI RANK.
- 7.1.1.1 KEMPTON PARK HOLDING AREA TEMPORARY ALLOCATED TAXI RANK (Origin), POMONA CORNER HIGH STREET AND THOMAS STREET TEMPORARY ALLOCATED TAXI RANK (Destination) -GPEMMKPTA1410(1001TJ1001TR00054650)FROM KEMPTON PARK HOLDING TEMPORARY ALLOCATED TAXI RANK LOAD TURN RIGHT INTO PRETORIA ROAD TURN LEFT INTO PARK STREET TURN RUGHT LANGENHOVEN STREET TURN LEFT INTO ALBATROS PROCEED STRAIGHT TO POMONA ROAD DROP OFF AND LOAD PROCEED STRAIGHT TO 3RD AVENUE PROCEED STRAIGHT TO ELM ROAD TURN RIGHT INTO GLEN GORIE STREET PROCEED TO BENONI TURN RIGHT INTO QUEENSBERY STREET DROP OFF AND LOAD, PROCEED AND TURN LEFT AT THOMAS DROP OFF AND LOAD TURN RIGHT OR LEFT INTO HIGH ROAD DROP OFF AND LOAD PROCEED ON LEFT ON HIGH ROAD TURN RIGHT INTO GREAT NORTH TURN LEFT INTO POMONA ROAD TO JOIN ALBATROS TURN RIGHT CIPRESS STREET AND TURN LEFT TO JOIN PARK STREET OR TURN RIGHT INTO GLADIATOR AND TURN LEFT TO JOIN PARK TURN RIGHT AT PRETORUIS STREET AND LEFT INTO KEMPTON PARK HOLDING AREA.
- 7.1.1.1 KEMPTON PARK HOLDING AREA TEMPORARY ALLOCATED TAXI RANK (Origin), DAVEYTON SQUARE TAXI RANK (Destination) - GPEMMKPTA1416(1001TJ1001TP00054651)FROM KEMPTON PARK HOLDING AREA TEMPORARY ALLOCATED TAXI RANK LOAD TURN RIGHT INTO PRETORIA ROAD TURN LEFT INTO PARKS ROAD (3 OPTIONS) GLADIATOR, CYPRESS AND LANGENHOVEN TURN RIGHT INTO ALBATROS PROCEED STRAIGHT INTO POMONA ROAD PROCEED TO 3RD AVENUE PROCEED STRAIGHT INTO ELM ROAD PROCEED STRAIGHT INTO BIRCH ROAD TURN LEFT INTO ZESFONTEIN ROAD TURN RIGHT INTO GELDENHUIS ROAD TURN RIGHT INTO KERK STREET TURN LEFT INTO LURIE STREET PROCEED STRAIGHT TO JOIN TURTON PROCEED STRAIGHT TO ESSELEN TURN RIGHT INTO EMBUSWENI TO JOIN DAVEYTON SQUARE TAXI RANK DROP OFF AND LOAD, AND RETURN BACK SAME ROUTE TO ISANDO/CROWN CORK TAXI RANK AT FOUNDARY ROAD.
- 7.1.1.1 KEMPTON PARK HOLDING AREA TEMPORARY ALLOCATED TAXI RANK (Origin), ALEXANDRA (WYNBERG) CORNER 4TH STREET AND NORTH STREET (Destination) - GPEMMKPTA1414(1001TJ1001TT10054652)FROM KEMPTON PARK HOLDING AREA TEMPORARY ALLOCATED TAXI RANK LOAD TURN RIGHT INTO PRETORIA TURN RIGHT INTO PLEIN ST6REET TURN RIGHT INTO ZUURFONTEIN ROAD LEFT INTO PARKLAND ROAD LEFT INTO MODDERFONTEIN PROCEED STRAIGHTDROP OFF AND LOAD RIGHT INTO WORDS WORTH PROCEED TO MAIN ROAD PROCEED STRAIGHT INTO CUNNING ROAD DROP OFF AND LOAD PROCEDE STRAIGHT TURN LEFT INTO WYNBERG/ LONDON ROAD PROCEED STRAIGHT TO ARKWRIGHT TURN RIGHT INTO 3RD STREET TURN L EFT DROP OFF AND LOAD AND TURN RIGHT INTO 4TH STREET PROCEED TO ALEXANDRA (WYNBERG) CORNER 4TH STREET AND NORTH STREET.

## ALTERNATIVE ROUTE:

FROM CUNNING ROAD PROCEED STRAIGHT TO 13TH AVENUE DROP OFFR AND LOAD TURN LEFT INTO ROOSEVELDT DROP OFF ALONG THE ROUTE, TURN RIGHT INTO 1ST AVENUE TURN LEFT INTO 2ND STREET TURN LEFT AND TURN RIGHT INTO 4TH STREET AT THE TAXI RANK DROP OFF AND LOAD RETURN SAME ROUTE.

- 7.1.1.1 KEMPTON PARK HOLDING AREA TEMPORARY ALLOCATED TAXI RANK (Origin), BOKSBURG DUNSWART TAXI RANK (Destination) - GPEMMKPTA1412A1(1001TJ1001TN00054655)FROM KEMPTON PARK HOLDING AREA TEMPORARY ALLOCATED TAXI RANK LOAD TURN RIGHT INTO PRETORIA ROAD TURN LEFT INTO PARK STREET, TURN RIGHT INTO GLADIATOR STREET/ CYPRESS/ LANGENHOVEN STREET TURN RIGHT INTO ALBATROS STREET DROP OFF AND LOAD ALONG THE ROUTE PROCEED STRAIGHT AND TURN AND RIGHT INTO GREAT NORTH TURN RIGHT INTO ATLAS ROAD DROP OFF AND LOAD PROCEED STRAIGHT AND TURN LEFT AND RIGHT INTO MAIN REEF ROAD INTO DUNSWART DROP OFF AND LOAD.
- 7.1.1.1 KEMPTON PARK HOLDING AREA TEMPORARY ALLOCATED TAXI RANK (Origin), BRAKPAN TAXI RANK (Destination) GPEMMKPTA1413(1001TJ10010700054653)FROM KEMPTON PARK HOLDING AREA TEMPORARY ALLOCATED TAXI RANK LOAD TURN LEFT INTO PRETORIA ROAD, TURN RIGHT INTO CENTRAL AVENUE JOIN

VOORTREKKER STREET JOIN R21 PROCEED STRAIGHT TO JOIN N2 TURN LEFT INTO N12 PROCEED STRAIGHT TURN RIGHT INTO SNAKE ROAD, TURN LEFT INTO M46 ROAD PROCEED STRAIGHT DROP OFF AND LOAD ALONG THE ROUTE TURN LEFT INTO BRAKPAN ROAD PROCEED STRAIGHT TO STATION ROAD DROP OFF AND LOAD AT BRAKPAN TAXI RANK AND RETURN BACK SAME ROUTE.

- 7.1.1.1 KEMPTON PARK HOLDING AREA TEMPORARY ALLOCATED TAXI RANK (Origin), BOKSBURG DUNSWART TAXI RANK (Destination) - GPEMMKPTA1412(1001TJ1001TN00054654)FROM KEMPTON PARK HOLDING AREA TEMPORARY ALLOCATED TAXI RANK LOAD TURN LEFT INTO PRETORIA ROAD TURN RIGHT INTO CENTRAL AVENUE TO JOIN VOORTREKKER ROAD, JOIN R21 PROCEED STRAIGHT TO JOIN RIETFONTEIN DROP OFF AND LOAD AT EAST RAND MALL PROCEED STRAIGHT AND DROP OFF ALONG THE ROAD TURN LEFT INTO CARSON STREET TO JOIN MAIN REEF ROAD INTO THE DUNSWART TAXI RANK, RETURN ON R21 TURN LEFT INTO GRIFFITHS STREET DROP OFF TURN RIGHT INTO PRETORIA ROAD DROP OFF PROCEED TO YORK STREET PROCEED STRAIGHT TO PRETORIA ROAD TURN LEFT INTO A HOLDING AREA.
- 7.1.1.1 KEMPTON PARK HOLDING AREA TEMPORARY ALLOCATED TAXI RANK (Origin), JOHANNESBURG CORNER DE VILLIERS STREET AND CLAIM STREET TEMPORARY ALLOCATED TAXI RANK (Destination) GPEMMKPTA1404A1(1001TJ1001TS10054656)FROM KEMPTON PARK HOLDING AREA TEMPORARY ALLOCATED TAXI RANK LOAD, TURN LEFT INTO PRETORIA ROAD, PROCEED AND TURN RIGHT CENTRAL AVENUE, PROCEED AND JOIN VOORTREKKER ROAD, PROCEED AND TURN RIGHT INTO R21, PROCEED STRAIGHT AND JOIN R24, PROCEED AND JOIN N12, PROCEED AND JOIN BROADWAY ROAD DROP OFF, PROCEED AND JOIN KITCHENER AVENUE DROP OFF, PROCEED AND JOIN BEZEDUINHOUT ROAD DROP OFF, PROCEED AND JOIN COMMISSIONER STREET DROP OFF, AND TURN RIGHT INTO TROYE STREET DROP OFF, PROCEED AND JOIN TWIST STREET DROP OFF, TURN RIGHT INTO NOORD STREET DROP OFF, TURN RIGHT INTO JOHANNESBURG CORNER DE VILLIERS STREET AND CLAIM STREET TEMPORARY ALLOCATED TAXI RANK DROP OFF AND LOAD.

RETURN: FROM JOHANNESBURG CORNER DE VILLIERS STREET AND CLAIM STREET TEMPORARY ALLOCATED TAXI RANK, PROCEED AND INTO CLAIM STREET AND TURN LEFT INTO MARKET STREET, RETURN BACK THE SAME ROUTE UNTIL R24, TURN LEFT INTO BARBARA ROAD, TURN BARBARA ZONE ROAD DROP OFF AND LOAD, PROCEED AND JOIN ANDRE GREYVENSTEIN STREET DROP OFF AND LOAD, TURN LEFT INTO YORK STREET DROP OFF AND LOAD PROCEED AND JOIN PRETORIA ROAD DROP OFF AND LOAD, TURN LEFT INTO KEMPTON PARK HOLDING AREA TEMPORARY ALLOCATED TAXI RANK.

7.1.1.1 ISANDO CROWN CORK TAXI RANK (Origin), KEMPTON PARK HOLDING AREA TEMPORARY ALLOCATED TAXI RANK (Destination) - GPEMMKPTA1417(1001TM1001TJ00054658)FROM KEMPTON PARK HOLDING AREA TEMPORARY ALLOCATED TAXI RANK LOAD, TURN LEFT INTO PRETORIA ROAD, PROCEED AND TURN RIGHT CENTRAL AVENUE, PROCEED AND JOIN VOORTREKKER ROAD, PROCEED AND TURN RIGHT INTO R21, PROCEED STRAIGHT AND JOIN R24, PROCEED AND JOIN N12, PROCEED AND JOIN BROADWAY ROAD DROP OFF, PROCEED AND JOIN KITCHENER AVENUE DROP OFF, PROCEED AND JOIN BEZEDUINHOUT ROAD DROP OFF, PROCEED AND JOIN COMMISSIONER STREET DROP OFF, AND TURN RIGHT INTO TROYE STREET DROP OFF, PROCEED AND JOIN TWIST STREET DROP OFF, TURN RIGHT INTO NOORD STREET DROP OFF, TURN RIGHT INTO JOHANNESBURG CORNER DE VILLIERS STREET AND CLAIM STREET TEMPORARY ALLOCATED TAXI RANK DROP OFF AND LOAD.

RETURN: FROM JOHANNESBURG CORNER DE VILLIERS STREET AND CLAIM STREET TEMPORARY ALLOCATED TAXI RANK, PROCEED AND INTO CLAIM STREET AND TURN LEFT INTO MARKET STREET,

RETURN BACK THE SAME ROUTE UNTIL R24, TURN LEFT INTO BARBARA ROAD, TURN BARBARA ZONE ROAD DROP OFF AND LOAD, PROCEED AND JOIN ANDRE GREYVENSTEIN STREET DROP OFF AND LOAD, TURN LEFT INTO YORK STREET DROP OFF AND LOAD PROCEED AND JOIN PRETORIA ROAD DROP OFF AND LOAD, TURN LEFT INTO KEMPTON PARK HOLDING AREA TEMPORARY ALLOCATED TAXI RANK.

7.1.1.1 KEMPTON PARK HOLDING AREA TEMPORARY ALLOCATED TAXI RANK (Origin), JOHANNESBURG CORNER DE VILLIERS STREET AND CLAIM STREET TEMPORARY ALLOCATED TAXI RANK (Destination) - GPEMMKPTA1404(1001TJ1001TS10054659)FROM KEMPTON PARK HOLDING AREA TEMPORARY ALLOCATED TAXI RANK LOAD, TURN LEFT INTO PRETORIA ROAD, PROCEED AND TURN RIGHT CENTRAL ROAD, PROCEED AND JOIN VOORTREKKER ROAD, PROCEED AND TURN RIGHT INTO R21, PROCEED AND JOIN N12, PROCEED AND JOIN BROADWAY ROAD DROP OFF, PROCEED AND JOIN KITCHENER AVENUE DROP OFF, PROCEED AND JOIN BEZEDUINHOUT ROAD DROP OFF, PROCEED AND JOIN KITCHENER AVENUE DROP OFF, PROCEED AND TURN RIGHT INTO TROYE STREET DROP OFF, PROCEED AND JOIN TURN RIGHT INTO TROYE STREET DROP OFF, PROCEED AND JOIN TWIST STREET DROP OFF, TURN RIGHT INTO NOORD STREET DROP OFF, TURN RIGHT INTO JOHANNESBURG CORNER DE VILLIERS STREET AND CLAIM STREET TEMPORARY ALLOCATED TAXI RANK DROP OFF AND LOAD.

ALLOCATED TAXI RANK, PROCEED AND INTO CLAIM STREET AND TURN LEFT INTO MARKET STREET, RETURN BACK THE SAME ROUTE TO KEMPTON PARK HOLDING AREA TEMPORARY ALLOCATED TAXI RANK.

7.1.1.2 KEMPTON PARK HOLDING AREA TEMPORARY ALLOCATED TAXI RANK (Origin), IMPALA TEMPORARY ALLOCATED TAXI RANK (Destination) - GPEMMKPTA1405(1001TJ1001TK00054657)FROM KEMPTON PARK

HOLDING AREA TEMPORARY ALLOCATED TAXI RANK LOAD, TURN LEFT INTO PRETORIA ROAD, PROCEED AND TURN RIGHT CENTRAL AVENUE, PROCEED AND JOIN VOORTREKKER ROAD, PROCEED AND TURN LEFT TO JOIN R21, PROCEED STRAIGHT AND TURN LEFT AND TURN RIGHT INTO ATLAS ROAD DROP OFF AND LOAD,TURN RIGHT AND PROCEED STRAIGHT AND TURN RIGHT INTO BONAERO DRIVE, TURN RIGHT AND MAKE A U- TURN , DROP OFF AND LOAD AT SAFAIR FACTORY TURN RIGHT AT JMB HERTZOG PROCEED STRAIGHT AND JOIN TEMPEL HOF SOUTH AND TURN RIGHT INTO ALTLAS TURN RIGHT INTO DENEL AVIATION ,TURN RIGHT INTO ATLAS ROAD ,TURN LEFT INTO FINCH ROAD DROP OFF AND LOAD ,TURN RIGHT INTO REIER ROAD DROP OFF AND LOAD, PROCEED TO JOIN MERCURY STREET, TURN RIGHT INTO ATLAS DROP OFF AND LOAD AT IMPALA TEMPORARY ALLOCATED TAXI RANK RETURN BACK TO JOIN ATLAS ROAD,TURN RIGHT AND TURN LEFT INTO GREAT NORTH PROCEED STRAIGHT AND TURN LEFT TO JOIN POMONA ROAD PROCEED AND JOIN ALBATROS TURN RIGHT CIPRESS STREET AND TURN RIGHT AT PRETORUIS STREET OR TURN RIGHT INTO GLADIATOR AND TURN LEFT TO JOIN PARK TURN RIGHT AT PRETORUIS STREET AND LEFT INTO KEMPTON PARK HOLDING AREA TEMPORARY ALLOCATED.

7.1.1.2 KEMPTON PARK MAIN TAXI RANK (Origin), TEMBISA HOSPITAL TAXI RANK(MAIN LINE) (Destination) -GPEMMKPTA1402A1(1001N71001SE00054660)FROM KEMPTON PARK MAIN TAXI RANK LOAD, INTO KRAAYENBRINK STREET, TURN LEFT INTO PRETORIA ROAD, PROCEED ALONG THE ROUTE DROP OFF AND LOAD, PROCEED STRAIGHT AND TURN LEFT INTO TEMBISA NEW ROAD ALONG THE ROUTE DROP OFF AND LOAD, PROCEED AND JOIN RUTH FIRST DROP OFF AND LOAD, TURN RIGHT INTO ZEPH MOTHOPENG ALONG THE ROUTE DROP OFF AND LOAD, PROCEED AND JOIN GRIFFITHS MXENGE STREET DROP OFF AND LOAD, PROCEED AND JOIN GRIFFITHS MXENGE STREET DROP OFF AND LOAD, PROCEED AND TURN RIGHT INTO FLINT MAZIBUKO STREET DROP OFF AND LOAD, PROCEED INTO TEMBISA HOSPITAL TAXI RANK AT CORNER FLINT MAZIBUKO STREET DROP OFF AND LOAD.

RETURN ROUTE : FROM TEMBISA HOSPITAL TAXI RANK AT CORNER FLINT MAZIBUKO AND SAMORA MACHEL STREET, JOIN SAMORA MACHEL, TURN RIGHT INTO REV RTJ NAMANE STREET ALONG THE ROUTE DROP OFF AND LOAD, RETURN BACK THE SAME ROUTE TO KEMPTON PARK MAIN TAXI RANK.

- 7.1.1.2 KEMPTON PARK MAIN TAXI RANK (Origin), MIDRAND MAIN TAXI RANK (Destination) -GPEMMKPTA1411(1001N71001KO10054671)FROM KEMPTON PARK MAIN TAXI RANK LOAWD TURN RIGHT INTO KRAAYENBRINK TURN LEFT INTO PRETORIA OLD TURN LEFT INTO C.R.SWART PROCEED STRAIGHT IN TO ZUURFONTEIN TURN LEFT INTO ALLANDALE ROAD TURN RIGHT INTO R101 TURN LEFT INTO SUTTIE ROAD PROCEED STRAGHT TO JOIN JAMES STREET TURN RIGHT INTO OLD PRETORIA ROAD DROP OFF AND LOAQD PROCEED STRAIGHT AND TURN RIGHT INTO SOUTH STREET AND TURN LEFT INTO MARKET STREET TO MIDRAND TAXI RANK RETURN BACK SAME ROUTE.
- 7.1.1.2 KEMPTON PARK MAIN TAXI RANK (Origin), RABIE RIDGE TAXI RANK (Destination) -GPEMMKPTA1401(1001N71001TI00054669)FROM KEMPTON PARK MAIN TAXI RANK LOAD, TURN LEFT INTO PRETORIA ROAD PROCEED AND TURN LEFT INTO C.R SWART, PROCEED STRAIGHT AND JOIN ZUURFONTEIN ROAD ALONG THE ROUTE DROP OFF AND LOAD, PROCEED STRAIGHT AND TURN LEFT INTO MODDERFONTEIN ROAD DROP OFF, PROCEED AND TURN RIGHT INTO RIETDUIKER ROAD DROP OFF, TURN LEFT KRAAI STREET DROP OFF, TURN LEFT INTO RABIE RIDGE TAXI RANK, DROP OFF AND LOAD RETURN BACK THE SAME ROUTE TO KEMPTON PARK MAIN TAXI RANK.
- 7.1.1.2 KEMPTON PARK MAIN TAXI RANK (Origin), TEMBISA HOSPITAL TAXI RANK(MAIN LINE) (Destination) -GPEMMKPTA1402(1001N71001SE00054670)FROM KEMPTON PARK MAIN TAXI RANK LOAD, TURN LEFT INTO PRETORIA ROAD PROCEED AND TURN LEFT INTO C.R SWART, PROCEED STRAIGHT AND JOIN ZUURFONTEIN ROAD ALONG THE ROUTE DROP OFF AND LOAD, PROCEED STRAIGHT AND JOIN ANDREW MAPHETHU DRIVE DROP OFF AND LOAD, PROCEED ON ANDREW MAPHETHU ALONG THE ROUTE PASS THE FOLLOWING PLACES: MTHAMBEKA, SANGWENI, THITENG, LEKANENG, MPHO, ISIVANA, ISIZIBA, ENDULWENI ALONG THE ROUTE DROP OFF AND LOAD, PROCEED AND TURN RIGHT INTO HLAHLANDLELA STREET DROP OFF PROCEED AND TURN RIGHT INTO SAM MOLELE STREET DROP OFF, PROCEED AND TURN RIGHT INTO BRIAN MAZIBUKO DRIVE DROP OFF, PROCEED STRAIGHT UNTIL T-JUNCTION TURN RIGHT INTO REV RTJ NAMANE DRIVE DROP OFF AND LOAD, PROCEED TURN LEFT INTO RUTH FIRST STREET DROP OFF AND LOAD. PROCEED TURN RIGHT INTO ZEPH MOTHOPENG STREET DROP OFF AND LOAD. PROCEED AND JOIN GRIFFITHS MXENGE STREET DROP OFF AND LOAD, PROCEED AND TURN RIGHT INTO FLINT MAZIBUKO STREET DROP OFF AND LOAD, PROCEED INTO TEMBISA HOSPITAL TAXI RANK AT CORNER FLINT MAZIBUKO STREET AND SAMORA MACHEL STREET DROP OFF AND LOAD. IN RETURN: FROM TEMBISA HOSPITAL TAXI RANK AT CORNER FLINT MAZIBUKO AND SAMORA MACHEL STREET, TURN RIGHT INTO REV RTJ NAMANE AND RETURN BACK THE SAME ROUTE TO KEMPTON PARK MAIN TAXI RANK.
- 7.1.1.2 TEMBISA HOSPITAL TAXI RANK(MAIN LINE) (Origin), SPARTAN INDUSTRIAL AREA CORNER FITTER AND GREEN ROAD (Destination) - GPEMMKPTA1408(1001SE1001TL00054672)FROM TEMBISA HOSPITAL LOAD TURN RIGHT INTO SAMORA MARCHEL TURN RIGHT INTO REVEREND NAMANI (3 OPTIONS) MAINLINE, STRAGHT LINE & RABASOTHO LINE TURN LEFT AND RIGHT INTO ANDREW MAPHETHO DRIVE PROCEED AND JOIN ZUURFONTEIN ROAD TURN RIGHT INTO PLEIN STREET DROP OF AND LOAD TURN LEFT INTO LOVATO STREET TURN RIGHT INTO FOREMAN DROP OFF AND LOAD TURN LEFT INTO VUURSLAG STREET DROP OFF

AND LOAD BACK INTO FOREMAN PROCEED UNTIL JOIN PLEIN ROAD DROP OFF AND LOAD TURN RIGHT INTO CHESTNUT STREET DROP OFF AND LOAD OR PROCEED TO NEWTON STREET DROP OFF AND LOAD OR TURN INTO KELVIN ROAD DROP OFF AND LOADS TO JOIN CORNER FITTER ROAD AND CHESTNUT DROP OFF AND LOAD.

- 7.1.1.2 TEMBISA HOSPITAL TAXI RANK(MAIN LINE) (Origin), CROYDON TAXI RANK (Destination) -GPEMMKPTA1418A1(1001SE1001TQ00054674)FROM TEMBISA HOSPITAL LOAD TURN RIGHT INTO SAMORA MARCHEL TURN RIGHT INTO REVEREND NAMANI (3 OPTIONS) MAINLINE, STRAGHT LINE & RABASOTHO LINE TURN LEFT,OR TURN RIGHT OR PROCEED STRAIGHT INTO ANDREW MAPHETHO DRIVE PROCEED AND JOIN ZUURFONTEIN ROAD TO JOIN ISANDO ROAD TURN RIGHT INTO SERENA STREET DROP OFF AND LOAD ALONG THE ROUTE,TURN RIGHT INTO JACOB LOOTS PROCEED STRAIGHT INTO MAJOR MILLER, MAKE A U-TURN RETURN SAME ROUTE TILL TURN RIGHT INTO ISANDO ROAD TURN RIGHT INTO BRABAZON TO JOIN CROYDON TAXI RANK DROP OFF AND LOAD AND RETURN BACK SAME ROUTE TO TEMBISA HOSPITAL TAXI RANK.
- 7.1.1.2 KEMPTON PARK MAIN TAXI RANK (Origin), Thohoyandou (Thohayandou) (Destination) -GPEMMKPTA1426-IV(1001N75209HL10186308)VENDA TAXI RANK (MVUSULUDZO) DESCRIPTION: FROM KEMPTON PARK TAXI RANK JOIN PRETORIA ROAD TURN LEFT JOIN R21, TURN RIGHT INTO N1 PROCEED STRAIGHT INTO KRANSKOP TOLL GATE PROCEED STRAIGHT INTO GROBLER STREET TURN LEFT INTO MARKS STREET PROCEED STRAIGHT AND JOIN LANDROS MARE TURN RIGHT INTO N1 PASS BOTLOKWA TAXI RANK DROP OFF AND PROCEED STRAIGHT ON N1 TO MAKHADO TAXI RANK DOP OFF TURN RIGHT AND JOIN R524 TO THOHOYANDOU TURN LEFT INTO MAIN ROAD TURN RIGHT INTO THE DEPARTMENT OF LABOUR TURN LEFT INTO MVUSULUDZO TAXI RANK DROP OFF AND LOAD RETURN BACK THE SAME ROUTE TO OAKMOOR WEST TAXI
- 7.1.1.2 KEMPTON PARK HOLDING AREA TEMPORARY ALLOCATED TAXI RANK (Origin), Lebowakgomo (Lepelle-Nkumpi Rural) (Destination) - GPEMMKPTA1421INP(1001TJ52097V10184573)FROM KEMPTON PARK HOLDING AREA TURN RIGHT TO CENTRAL AVENUE STRAIGHT TO JOIN R21 PROCEED STRAIGHT TURN RIGHT TO M87 PROCEED STRAIGHT AND TURN RIGHT TO R50 BAPSFONTEIN TURN LEFT R25 PROCEED STRAIGHT TURN LEFT TO R568 ENKANDUSTRIA PROCEED STRAIGHT TO KWA-MHLANGA TURN RIGHT TO JOIN MOLOTO ROAD PROCEED STRAIGHT TO MARBLE HULL TURN LEFT YO R518 PROCEED STRAIGHT TO MOLETLANE VILLAGE DISCO RANK, PROCEED STRAIGHT TURN RIGHT TO LEBOWAKGOMO AND STRAIGHT TO PODINGWANE 1&2 AND RETURN TO THE SAME ROUTE.
- 7.1.1.2 KEMPTON PARK HOLDING AREA TEMPORARY ALLOCATED TAXI RANK (Origin), Bushbuckridge (Bushbuckridge Rural) (Destination) GPEMMKPTA1422INP(1001TJ820AMP10184574)FROM KEMPTON PARK HOLDING AREA TURN RIGHT TO CENTRAL AVENUE STRAIGHT TO JOIN R21 PROCEED STRAIGHT TURN RIGHT TO M87 PROCEED STRAIGHT AND TURN RIGHT TO R50 BAPSFONTEIN TURN LEFT R25 PROCEED STRAIGHT TO WITBANK AND PROCEED STRAIGHT TO BRONKHORSPRUIT TURN RIGHT TO JOIN N4 HIGH WAY PROCEED STRAIGHT TO WITBANK AND PROCEED STRAIGHT TO BELFAST PROCEED STRAIGHT TO NELSPRUIT AND TURN LEFT TO R40 STRAIGHT TO HAZEYVIEW AND STRAIGHT TO BUSHBUCKRIDGE PROCEED STRAIGHT TO ACORNHOEK TAXI RANK AND RETURN THE SAME ROUTE.
- 7.1.1.3 KEMPTON PARK HOLDING AREA TEMPORARY ALLOCATED TAXI RANK (Origin), Acornhoek (Bushbuckridge Rural) (Destination) - GPEMMKPTA1423INP(1001TJ8209C110184575)FROM KEMPTON PARK HOLDING AREA TURN RIGHT TO CENTRAL AVENUE STRAIGHT TO JOIN R21 TURN RIGHT ATLAS ROAD AND TURN LEFT TO JOIN N12 HIGHWAY STRAIGHT TO WITBANK AND STRAIGHT TO BELFAST AND TURN LEFT TO R33 AND TURN RIGHT TO R540 DULLSTROOM AND TURN LEFT TO MASHISHI VOORTREKKER STREET TURN RIGHT TO DECLERO STREET AND PROCEED STRAIGHT TO LYDENBURG AND PROCEED STRAIGHT TO R36 OHRIGSTAD TURN RIGHT TO R53 STRAIGHT TO ACORNHOEK TAXI RANK AND RETURN THE SAME ROUTE.
- 7.1.1.3 KEMPTON PARK HOLDING AREA TEMPORARY ALLOCATED TAXI RANK (Origin), PIETERSBURG RSA TAXI RANK (Destination) - GPEMMKPTA1424INP(1001TJ50022Y10184576)FROM KEMPTON PARK HOLDING AREA TURN RIGHT TO CENTRAL AVENUE STRAIGHT TO JOIN R21, PROCEED STRAIGHT TO MOKOPANE, PROCEED STRAIGHT TO NABOOM SPRUIT AND PROCEED STRAIGHT TO POTGIETERSRUS PROCEED STRAIGHT TO PIETERSBURG PICK N PAY TAXI RANK AND RETURN THE THE SAME ROUTE.
- 7.1.1.3 KEMPTON PARK MAIN TAXI RANK (Origin), Schoemansdal (Nkomazi Rural) (Destination) -GPEMMKPTA1426INP(1001N78207AA10186167)FROM KEMPTON PARK MAIN TAXI RANK, PRETORIA ROAD TO SCHOEMANSDAL JUNCTION SHOPPING PLAZA TAXI RANK IN MPUMALANGA PROVINCE.

FROM KEMPTON PARK MAIN TAXI RANK PRETORIA ROAD, TURN RIGHT CENTRAL AVE AND JOIN R21 FREE WAY OFF RAMP INTO ATLAS ROAD, PROCEED STRAIGHT AND TURN LEFT INTO N12 WITBANK FREE WAY, PROCEED STRAIGHT INTO N4 MIDDLEBURG TOLL ROUTE PROCEED STRAIGHT AND PASS MACHADO TOLL GATE INTO N4 ROUTE AND PASS NELSPRUIT CBD, CROSS OVER R40 INTO SAMORA MICHEL DRIVE, PROCEED INTO N4 PASS KANYAMAZANE AND MATSULA OFF RAMP INTO KHOMAZI TOLL PLAZA GATE STRAIGHT WITH N4 PASS MALELANA AIR STREET AND DROP OFF PROCEED AND TURN LEFT INTO JEPPES REEF R570, PROCEED STRAIGHT TO SCHOEMANSDAL JUNCTION SHOPPING PLAZA TAXI RANK, DROP OFF AND LOAD AS PER ARRANGEMENT AND RETURN WITH THE SAME ROUTE TO KEMPTON PARK TAXI RANK.

7.1.1.3 KEMPTON PARK MAIN TAXI RANK (Origin), Schoemansdal (Nkomazi Rural) (Destination) -GPEMMKPTA1426-INP(1001N78207AA10186168)FROM KEMPTON PARK MAIN TAXI RANK, PRETORIA ROAD TO SCHOEMANSDAL JUNCTION SHOPPING PLAZA TAXI RANK IN MPUMALANGA PROVINCE.

FROM KEMPTON PARK MAIN TAXI RANK PRETORIA ROAD, TURN RIGHT CENTRAL AVE AND JOIN R21 FREE WAY OFF RAMP INTO ATLAS ROAD, PROCEED STRAIGHT AND TURN LEFT INTO N12 WITBANK FREE WAY, PROCEED STRAIGHT INTO N4 MIDDLEBURG TOLL ROUTE PROCEED STRAIGHT AND PASS MACHADO TOLL GATE INTO N4 ROUTE AND PASS NELSPRUIT CBD, CROSS OVER R40 INTO SAMORA MICHEL DRIVE, PROCEED INTO N4 PASS KANYAMAZANE AND MATSULA OFF RAMP INTO KHOMAZI TOLL PLAZA GATE STRAIGHT WITH N4 PASS MALELANA AIR STREET AND DROP OFF PROCEED AND TURN LEFT INTO JEPPES REEF R570, PROCEED STRAIGHT TO SCHOEMANSDAL JUNCTION SHOPPING PLAZA TAXI RANK, DROP OFF AND LOAD AS PER ARRANGEMENT AND RETURN WITH THE SAME ROUTE TO KEMPTON PARK TAXI RANK.

1) AOGPGP0125492 2) M A NKOSI 6007125307081 2	3) 2625 NGWANE STREET, TSAKANE, BRAKPAN, 1550 GREATER BRAKPAN TAXI ASSOCIATION			
4) not available New OL	5) 1 x 15 (Seating)			
6)	Gazette Number: EKU - New App 31 (10 Sep 2018)			

7.1.) Proposed List of Routes

7.1.1.) Minibus taxi-type service

7.1.1.1. GELUKSDAL BLUE TAXI RANK (Origin), BRAKPAN STATION TAXI RANK (Destination) -GPEMM(GBTA)0804A2(1001ZW1001ZV00056516)FROM GELUKSDAL BLUE TAXI RANK TAXI LOAD, PROCEED STRAIGHT INTO UITTOG AVENUE, TURN RIGHT INTO RUTH FIRST STREET,TURN RIGHT INTI KENNETH WILLIAMS DRIVE,TUTRN LEFT INTO RHEUMANELLA DRIVE,TURN LEFT INTO GELUKSDAL ROAD,TURN RIGHT INTO HEIDELBERG ROAD,TURN RIGHT INTO KOOT STREET DROP OFF AND LOAD,PROCEED STRAIGHT AND JOIN DENNER ROAD,DROP OFF AND LOAD,PROCED STRAIGHT AND JOIN GOODS ROAD, TURN RIGHT INTO STOFFBERG AVENUE DROP OFF AND LOAD ALONG THE ROUTE, PROCEED STRAIGHT AND TURN LEFT INTO CAVENDISH AVENUE ROP OFF AND LOAD,TURN LEFT INTO VOORTREKKER STREET DROP OFF AND LOAD,PROCEED STRAIGHT AND TURN LEFT INTO STATION ROAD DROP OFF AND LOAD,PROCEED STRAIGHT INTO BRAKPAN STATION TAXI RANK DROP OFF AND LOAD AND RETURN BACK SAME ROUTE TO GELUKSDAL BLUE TAXI RANK.

- 7.1.1.2. GELUKSDAL BLUE TAXI RANK (Origin), CARNIVAL CITY TAXI RANK (Destination) -GPEMM(GBTA)0805(1001ZW1001ZX00056517)FROM GELUKSDAL BLUE TAXI RANK TAXI LOAD,PROCEED STRAIGHT INTO UITTOG AVENUE,TURN LEFT INTO GELUKSDAL ROAD,PROCEED STRAIGHT AND TURN RIGHT INTO HEIDELBURG ROAD,TURN LEFT INTO AIRPORT ROAD DROP OFF,PROCEED STRAIGHT AND TURN LEFT INTO ELSBURG ROAD,TURN RIGHT INTO CARNIVAL CITY TAXI RANK DROP OFF AND LOAD AND RETURN BACK SAME ROUTE TO GELUKSDAL BLUE TAXI RANK.
- 7.1.1.3. MALANDELA TAXI RANK (Origin), DUNSWART STATION TAXI RANK (Destination) -GPEMM(GBTA)0817A1(1002061001JS00056529)FROM MALANDELA TAXI RANK LOAD, TURN LEFT INTO ZULU, PROCEED STRAIGHT INTO 12TH ROAD, TURN LEFT INTO GELUKSDAL ROAD, TURN RIGHT INTO HEIDELBURG ROAD, TURN LEFT INTO ELSBURG ROAD, PROCEED STRAIGHT INTO CARNIVAL CITY DROP OFF, TURN RIGHT INTO VAN DYK ROAD, TURN LEFT INTO AIRPORT ROAD, TURN RIGHT INTO BARRY MARAIS ROAD, PROCEED STRAIGHT AND JOIN COMMISSIONER DROP OFF AND LOAD, TURN LEFT INTO MAIN REEF ROAD, TURN LEFT INTO DUNSWART TAXI RANK DROP OFF AN DLOAD AND RETURN BACK SAME ROUTE TO MALANDELA TAXI RANK.
- 7.1.1.4. TSAKANE MAIN TAXI RANK (Origin), VOSLOORUS TRANSFER TAXI RANK (Destination) -GPEMM(GBTA)0819(1001ZZ10010V00056530)FROM TSAKANE MAIN TAXI RANK LOAD, TURN LEFT INTO VLAKFONTEIN ROAD, TURN LEFT INTO 12TH ROAD, TURN RIGHT INTO GELUKSDAL ROAD, TURN LEFT INTO HEIDELBERG ROAD, TURN RIGHT INTO R550, TURN RIGHT INTO DIANA ROAD, TURN RIGHT INTO R103, TUR N LEFT INTO BARRY MARAIS ROAD, TURN LET INTO VOSLOORUS TRANSFER TAXI RANLK DROP OFF AND LOAD AND RETURN BACK SAME ROUTE TO TSAKANE MAIN TAXI RANK.

- 7.1.1.5. TSAKANE MAIN TAXI RANK (Origin), VOSLOORUS TRANSFER TAXI RANK (Destination) -GPEMM(GBTA)0819A1(1001ZZ1001OV00056531)FROM TSAKANE MAIN TAXI RANK LOAD, TURN LEFT INTO VLAKFONTEIN ROAD, TURN RIGHT INTO 12TH ROAD, TURN LEFT INTO ERGO ROAD, TURN LEFT INTO SPRINGS ROAD, PROCEED STRAIGHT AND JOIN R554, TURN LEFT INTO BARRY MARAIS ROAD, TURN LEFT INTO VOSLOORUS TRANSFER TAXI RANK DROP OFF AND LOAD AND RETURN BACK SAME ROUTE TO TSAKANE MAIN TAXI RANK.
- 7.1.1.6. MALANDELA TAXI RANK (Origin), DUNSWART STATION TAXI RANK (Destination) -GPEMM(GBTA)0817(1002061001JS00056528)FROM MALANDELA TAXI RANK LOAD, TURN LEFT INTO ZULU, PROCEED STRAIGHT INTO 12TH ROAD, TURN LEFT INTO GELUKSDAL ROAD, TURN RIGHT INTO HEIDELBURG ROAD, TURN LEFT INTO AIRPORT ROAD, TURN RIGHT INTO BARRY MARAIS ROAD, PROCEED STRAIGHT AND JOIN COMMISSIONER DROP OFF AND LOAD, TURN LEFT INTO MAIN REEF ROAD, TURN LEFT INTO DUNSWART TAXI RANK DROP OFF AN DLOAD AND RETURN BACK SAME ROUTE TO MALANDELA TAXI RANK.
- 7.1.1.7. GELUKSDAL BLUE TAXI RANK (Origin), BRAKPAN STATION TAXI RANK (Destination) -GPEMM(GBTA)0804(1001ZW1001ZV00056514)FROM GELUKSDAL BLUE TAXI RANK LOAD, PROCEED STRAIGHT INTO UITTOG AVENUE, TURN RIGHT GELUKSDAL ROAD, TURN LEFT INTO 12TH ROAD DROP OFF AND LOAD ALONG THE ROUTE, TURN LEFT INTO ERGO ROAD DROP OFF AND LOAD ALONG THE ROUTE, PROCEED STRAIGHT AND JOIN LEMMER ROAD DROP OFF AND LOAD ALONG THE ROUTE, TURN RIGHT INTO GOODS ROAD DROP OFF AND LOAD ALONG THE ROUTE ,TURN RIGHT INTO STOFFBERG AVENUE DROP OFF AND LOAD ALONG THE ROUTE, PROCEED STRAIGHT AND TURN LEFT INTO CAVENDISH AVENUE ROP OFF AND LOAD, TURN LEFT INTO VOORTREKKER STREET DROP OFF AND LOAD,PROCEED STRIAGHT AND TURN LEFT INTO STATION ROAD DROP OFF AND LOAD,PROCEED STRAIGHT INTO BRAKPAN STATION TAXI RANK DROP OFF AND LOAD AND RETURN BACK SAME ROUTE TO GELUKSDAL BLUE TAXI RANK.
- 7.1.1.8. GELUKSDAL BLUE TAXI RANK (Origin), BRAKPAN STATION TAXI RANK (Destination) -GPEMM(GBTA)0804A1(1001ZW1001ZV00056515)FROM GELUKSDAL BLUE TAXI RANK TAXI LOAD, PROCEED STRAIGHT INTO UITTOG AVENUE, TURN RIGHT INTO RHEUMANELLA DRIVE,TURN LEFT INTO GELUKSDAL ROAD,TURN RIGHT INTO HEIDELBERG ROAD,TURN RIGHT INTO KOOT STREET DROP OFF AND LOAD,PROCEED STRAIGHT AND JOIN DENNER ROAD,DROP OFF AND LOAD,PROCED STRAIGHT AND JOIN GOODS ROAD, TURN RIGHT INTO STOFFBERG AVENUE DROP OFF AND LOAD ALONG THE ROUTE ,PROCEED STRAIGHT AND TURN LEFT INTO CAVENDISH AVENUE ROP OFF AND LOAD, TURN LEFT INTO VOORTREKKER STREET DROP OFF AND LOAD,PROCEED STRAIGHT AND JOIN DENNER ROAD,TURN LEFT INTO STATION ROAD DROP OFF AND LOAD,PROCEED STRAIGHT INTO BRAKPAN STATION TAXI RANK DROP OFF AND LOAD AND RETURN BACK SAME ROUTE TO GELUKSDAL BLUE TAXI RANK.

В

- 7.1.1.9. BRAKPAN STATION TAXI RANK (Origin), GERMISTON MAIN TAXI RANK (Destination) -GPEMM(GBTA)0815(1001ZV1001MM00056526)FROM GREATER BRAKPAN STATION TAXI RANK LOAD,TURN LEFT INTO STATION ROAD,TURN LEFT INTO VOORTREKKER, TURN LEFT INTO VAN DER WALT STREET,TURN RIGHT INTO HENDRICK POTGIETER,PROCEED STRAIGHT INTO ATHLONE SDTREET,PROCEED STRAIGHT INTO AIRPORT ROAD DROP OFF AND LOAD,PROCEED STRAIGHT INTO JUBILEE STREET, TURN LEFT INTO LEEUWKOP ROAD ,TURN ROIGHT INTO M46 WEST,TURN RIGHT INTO RAILWAY STREET,TURN RIGHT INTO GERMISTON STATION TAXI RANK DROP OFF AND LOAD AND RETURN BACK SAME ROUTE TO GREATER BRAKPAN STATION TAXI RANK.
- 7.1.1.1 CARNIVAL CITY TAXI RANK (Origin), JOHANNERSBURG CNR.WANDERERS STREET & NOORD STREET TEMPORARY ALLOCATED TAXI RANK (Destination) - GPEMM(GBTA)0816(1001ZX10020510056527)FROM CARNIVAL CASINO TAXI RANK LOAD,TURN LEFT INTO R554,TURN LEFT INTO R23,TURN LEFT N17, OFF RAMP,TURN LEFT INTO PRETORIA ROAD,TURN LEFT INTO M2,TURN LEFT JOE SLOVO DRIVE,TURN LEFT INTO ANDERSON STREET,TURN RIGHT INTO TROYE STREET DROP OFF,TURN LEFT INTO COMMISSIONER STREET DROP OFF, TURN RIGHT INTO VON WEILLEIGH STREET DROP OFF, KLEIN STREET DROP OFF,TURN LEFT PLEIN DROP OFF, TURN RIGHT INTO WANDERERS STREET DROP OFF AND LOAD IN CORNER WANDERERS AND NOORD STREET AND RETURN BACK SAME ROUTE TO CARNIVAL CITY CASINO TAXI RANK.
- 7.1.1.1 TSAKANE MAIN TAXI RANK (Origin), BRAKPAN STATION TAXI RANK (Destination) -GPEMM(GBTA)0812(1001ZZ1001ZV00056524)FROM TSAKANE TOWNSHIP PROCEED STRAIGHT INTO BLACK ROAD,TURN LEFT INTO VLAKFONTEIN DROP OFF AND LOAD, TURN RIGHT INTO 12TH ROAD DROP OFF AND LOAD,TURN LEFT INTO ERGO ROAD DROP OFF AND LOAD, TURN LEFT INTO LEMMER ROAD DROP OFF AND LOAD,TURN RIGHT INTO GOODS ROAD DROP OFF AND LOAD,TURN RIGHT INTO STOFBERG ROAD,TURN LEFT INTO CAVENDISH ROAD DROP OFF AND LOAD,TURN LEFT INTO VOORTREKKER DROP OFF,TURN LEFT INTOO STATION ROAD DROP OFF,PROCEED STRAIGHT INTO BRAKPAN STATION TAXI RANK DROP OFF AND LOD AND RETURN BACK SAME ROUTE TO TSAKANE TOWNSHIP.
- 7.1.1.1 TSAKANE MAIN TAXI RANK (Origin), BRAKPAN STATION TAXI RANK (Destination) -GPEMM(GBTA)0812A1(1001ZZ1001ZV00056525)FROM TSAKANE TOWNSHIP PROCEED STRAIGHT INTO BLACK ROAD, TURN LEFT INTO VLAKFONTEIN DROP OFF AND LOAD, ,TURN RIGHT INTO 12TH ROAD DROP OFF AND

LOAD, TURN RIGHT INTO KWA THEMA ROAD, PROCEED STRAIGHT AND JOIN RIETVILLE, TURNN LEFT INTO PRINCE GEORGE STREET DROP OFF AND LOAD, TURN LEFT INTO STOFFBERG STREET, TURN RIGHT INTO STATION ROAD, PROCEED STRAIGHT INTO BRAKPAN STATION TAXI RANK DROP OFF AND LOAD AND RETURN BACK SAME ROUTE TO TSAKANE TOWNSHIP..

- 7.1.1.1 BRAKPAN STATION TAXI RANK (Origin), PRETORIA PUTLA TAXI RANK (Destination) -GPEMM(GBTA)0810A1(1001ZV10020410056522)FROM BRAKPAN STATION TAXI RANK LOAD,TURN LEFT STATION ROAD,PROCEED STRAIGHT INTO MAIN REEF ROAD,TURN RIGHT INTO SNAKE ROAD,TURN LEFT INTO PRETORIA ROAD,TURN RIGHT INTO GREAT NORTH ROAD,PROCEED STRAIGHT AND TURN RIGHT INTO BRAND WOOD PARK,TURN RIGHT INTO R23,PROCEED STRAIGHT AND TURN RIGHT INTO PRETORIA ROAD,DROP OFF AT OAKMOOR EAST TAXI RANK,PROCEED STRAIGHT AND TURN RIGHT INTO OLIFANTSFONTEIN ROAD,ON RAMP INTO R21,PROCEED STRAIGHT AND JOIN VAN DER WALT STREET, TURN RIGHT INTO BOOM STREET,TURN LEFT INTO H.F. VERWOERD ROAD,TURN RIGHT INTO PUTLA TAXI RANK DROP OFF AND LOAD AND RETURN BACK SAME ROUTE TO BRAKPAN STATION TAXI RANK.
- 7.1.1.1 TSAKANE MAIN TAXI RANK (Origin), MEYERTON TAXI RANK (MEYERTON) (Destination) -GPEMM(GBTA)0811(1001ZZ10002J10056523)FROM TSAKANE MAIN TAXI RANK TURN RIGHT INTO BLACK ROAD,TURN RIGHT INTO NDABA STREET,PROCEED STRAIGHT INTO 12TH ROAD,TURN LEFT INTO GELUKSDAL ROAD,TURN LEFT INTO HEIDELBURG ROAD,PROCEED STRAIGHT AND TURN RIGHT INTO R550,TURN LEFT INTO M6,PROCEED STRAIGHT INTO DALESIDE DROP OFF,PROCEED STRAIGHT INTO MEYERTON TAXI RANK DROP OFF AND LOAD AND RETURN BACK SAME ROUTE TO TSAKANE MAIN TAXI RANK.
- 7.1.1.1 BRAKPAN STATION TAXI RANK (Origin), BOSMAN STATION MAIN TAXI RANK (Destination) -GPEMM(GBTA)0809(1001ZV1001RS10056520)FROM BRAKPAN STATION TAXI RANK LOAD, TURN LEFT INTO STATION ROAD, PROCEED STRAIGHT INTO MAIN REEF ROAD, TURN RIGHT INTO SNAKE ROAD, TURN LEFT INTO PRETORIA ROAD, TURN RIGHT INTO GREAT NORTH ROAD ,PROCEED STRAIGHT AND TURN RIGHT INTO BRAND WOOD PARK, TURN RIGHT INTO R21,PROCEED STRAIGHT AND JOIN VAN DER WALT STREET, TURN LEFT INTO RAILWAY STREET, TURN RIGHT INTO BOSMAN STREET,PROCEED STRAIGHT INTO PRETORIA STATION BOSMAN TAXI RANK DROP OFF AND LOAD AND RETURN BACK SAME ROUTE TO BRAKPAN STATION TAXI RANK.
- 7.1.1.1 BRAKPAN STATION TAXI RANK (Origin), PRETORIA PUTLA TAXI RANK (Destination) -GPEMM(GBTA)0810(1001ZV10020410056521)FROM BRAKPAN STATION TAXI RANK LOAD,TURN LEFT STATION ROAD,PROCEED STRAIGHT INTO MAIN REEF ROAD,TURN RIGHT INTO SNAKE ROAD,TURN LEFT INTO PRETORIA ROAD,TURN RIGHT INTO GREAT NORTH ROAD ,PROCEED STRAIGHT AND TURN RIGHT INTO BRAND WOOD PARK,TURN RIGHT INTO R21,PROCEED STRAIGHT AND JOIN VAN DER WALT STREET, TURN RIGHT INTO BOOM STREET,TURN LEFT INTO H.F. VERWOERD ROAD ,TURN RIGHT INTO PUTLA TAXI RANK DROP OFF AND LOAD AND RETURN BACK SAME ROUTE TO BRAKPAN STATION TAXI RANK
- 7.1.1.1 GELUKSDAL BLUE TAXI RANK (Origin), DUNSWART STATION TAXI RANK (Destination) -GPEMM(GBTA)0806(1001ZW1001JS00056518)FROM GELUKSDAL BLUE TAXI RANK TAXI LOAD,PROCEED STRAIGHT INTO UITTOG AVENUE,TURN LEFT INTO GELUKSDAL ROAD,TURN RIGHT INTO HEILDELBURG ROAD PROCEED STRAIGHT AND TURN LEFT INTO AIRPORT ROAD DROP OFF AND LOAD,TURN RIGHT INTO VAN DYK ROAD,PROCEED STRAIGHT INTO BARRY MARAIS DRIVE ,TURN RIGHT COMMISSIONER STREET DROP OFF,TURN LEFT INTO MAIN REEF ROAD TURN LEFT INTO DUNSWART STATION TAXI RANK DROP OFF AND LOAD AND RETURN BACK SAME ROUTE TO GELUKSDAL BLUE TAXI RANK.
- 7.1.1.1 TSAKANE MAIN TAXI RANK (Origin), HEIDELBERG TAXI RANK\* (Destination) -GPEMM(GBTA)0808(1001ZZ1001WM10056519)FROM TSAKANE TAXI RANK LOAD,PROCEED STRAIGHT AND JOIN GELUKSDAL ROAD,TURN LEFT INTO R23,TURN LEFT INTO LOUW STREET,TURN RIGHT INTO JACOBS STREET,TURN LEFT INTO VOORTREKKER STREET,PROCEED STRAIGHT INTO HEIDELBERG TAXI RANK DROP OFF AND LOAD AND RETURN BACK SAME ROUTE TO TSAKANE TAXI RANK.
- 7.1.1.1 TSAKANE MAIN TAXI RANK (Origin), KEMPTON PARK STATION TAXI RANK (Destination) -GPEMM(GBTA)0833(1001ZZ1001K600056547)FROM TSAKANE MAIN TAXI RANK LOAD, TURN LEFT INTO VLAKFONTEIN ROAD, TURN RIGHT INTO 12TH ROAD, TURN LEFT INTO ERGO ROAD, TURN LEFT INTO SPRINGS ROAD, TURN RIGHT INTO M45, TURN RIGHT INTO R23, PROCEED STRAIGHT INTO O.RELLY MERRY STREET, TURN RIGHT INTO GREAT NORTH STREET, PROCEED STRAIGHT INTO NORTH ROAD, PROCEED STRAIGHT AND JOIN PRETORIA ROAD, PROCEED STRAIGHT INTO V.R SWART DROP OFF, PROCEED STRAIGHT AND JOIN ZUURFONTEIN ROAD, PROCEED STRAIGHT INTO KEMPTON PARK STATION TAXI RANK DROP OFF AND LOAD AND RETURN BACK SAME ROUTE TO TSAKANE MAIN TAXI RANK.
- 7.1.1.2 Geluksdal (Geluksdal Rank) (Origin), SPRINGS STATION MAIN TAXI RANK (Destination) -GPEMM(GBTA)0834(1000OE1001K900056548)FROM GELUKSDAL TEMPORARY ALLOCATED TAXI RANK LOAD, TURN LEFT INTO GELUKSDAL ROAD, TURN LEFT INTO 12TH ROAD, TURN RIGHT INTO KWA-THEMA

ROAD, TURN RIGHT INTO SPRINGS WEST ROAD, TURN LEFT INTO 2ND STREET, TURN LEFT INTO 2ND AVENUE, TURN RIGHT INTO 1ST STREET, TURN LEFT INTO SPRING STATION TAXI RANK DROP OFF AND LOAD AND RETURN BACK SAME ROUTE TO GELUKSDAL TEMPORARY ALLOCATED TAXI RANK.

- 7.1.1.2 BRAKPAN STATION TAXI RANK (Origin), BENONI MARKET TAXI RANK (Destination) -GPEMM(GBTA)0831(1001ZV1001K200056545)FROMB RAKPAN STATION TAXI RANK LOAD, TURN LEFT INTO STATION ROAD, TURN RIGHT INTO VOORTREKKER STREET, PROCEED STRAIGHT AND TURN LEFT PRINCE GEORGE, PROCEED STRAIGHT AND JOIN MAIN REEF ROAD, PROCEED STRAIGHT INOT NEW MODDER ROAD, TURN LEFT INTO AMPTHILL AVENUE, TURN LEFT INTO KIMBLETON AVENUE, PROCEED STRAIGHT AND JOIN LIVERPOOL ROAD, TURN RIGHT INTO LUTON, INTO BENONI MARKET TAXI RANK DROP OFF AND LOAD AND RETURN BACK SAME ROUTE TO BRAKPAN STATION TAXI RANK.
- 7.1.1.2 BRAKPAN STATION TAXI RANK (Origin), DAVEYTON CENTRAL TAXI RANK (Destination) -GPEMM(GBTA)0832(1001ZV1001JU00056546)FROM BRAKPAN STATION TAXI RANK LOAD, TURN LEFT INTO STATION ROAD, TURN RIGHT INTO VOORTREKKER STREET, TURN RIGHT INTO HOSPITAL STREET, TURN RIGHT INTO MAINREEF ROAD, TURN LEFT INTO KINGSWAY STREET, TURN RIGHT INTO HERALD STREET, PROCEED STRAIGGHT AND TURN LEFT INTO ESSELEN TURN LEFT INTO DAVEYTON CIVIC TAXI RANK DROP OFF AND LOAD AND RETURN BACK SAME ROUTE TO BRAKPAN STATION TAXI RANK.
- 7.1.1.2 TSAKANE MAIN TAXI RANK (Origin), DAVEYTON CENTRAL TAXI RANK (Destination) -GPEMM(GBTA)0829(1001ZZ1001JU00056542)FROM TSAKANE PHOLOSONG TAXI RANK LOAD, TURN RIGHT INTO NDABA STREET, TURN RIGHT INTO 12TH ROAD, TURN LEFT INTO GELUKSDAL ROAD, TURN LETF INTO RHEUMANELLA CRESENT, PROCEED STRAIGHT INTO UITTOG AVENUE, TURN LEFTINTO GELUKSDAL ROAD, TURN RIGHT INTO HEIDELBURG ROAD, TURN RIGHT INTO MODDER ROAD, TURN LEFT INTO MAIN REEF ROAD, PROCEED STRAIGHT INTO EISELLEN STREET, PROCEED STRAIGHT INTO DAVEYTON CIVIC RANK DROP OFF AND LOAD AND RETURN BACK SAME ROUTE TO TSAKANE PHOLOSONG TAXI RANK.
- 7.1.1.2 BRAKPAN STATION TAXI RANK (Origin), Duduza (Duduza) (Destination) -GPEMM(GBTA)0830(1001ZV1000OA00056543)FROM BRAKPAN STATION TAXI RANK LOAD, TURN RIGHT INTO STATION ROAD, TURN RIGHT INTO STOFFBERG ROAD, PROCEED STRAIGHTAND TURTN LEFT INTO GOODS ROAD, TURN LEFT INTO LEMMER ROAD, TURN RIGHT ERGO ROAD, TURN RIGHT INTO 12TH ROAD, TURN LEFT INTO VLAKFONTEIN ROAD, TURN RIGHT INTO SONNERSTRAL ROAD, TURN LEFT INTO NDUDULA STREET DROP OFF, TURN LEFT INTO NALA STREET DROP OFF ,TURN RIGHT INTO LEKOPE STREET DROP OFF, PROCEED STRAIGHT INTO JACOBS STREET DROP OFF AND RETURN BACK SAME ROUTE TO BRAKPAN STATION TAXI RANK.
- 7.1.1.2 BRAKPAN STATION TAXI RANK (Origin), BENONI STATION TAXI RANK (Destination) -GPEMM(GBTA)0827A1(1001ZV1000P100056540)FROM BRAKPAN STATION TAXI RANK LOAD, TURN LEFT INTO STATION ROAD, TURN RIGHT INTO VOORTREKKER STREET, TURN LEFT INTO PRINCE GEORGE AVENUE, PROCEED STRAIGHT AND JOIN MAIN REEF ROAD, TURN LEFT INTO AMPHILL ROAD DROP OFF, TURN LEFT INTO LIVERPOOL STREET, TURN RIGHT INTO LUTON ROAD, INTO BENONI TAXI RANK DROP OFF AND LOAD AND RETURN BACK SAME ROUTE TO BRAKPAN STATION TAXI RANK.
- 7.1.1.2 TSAKANE MAIN TAXI RANK (Origin), DAVEYTON MAIN TAXI RANK (Destination) -GPEMM(GBTA)0828(1001ZZ1001K000056541)FROM TSAKANE MAIN TAXI RANK LOAD, TURN LEFT INTO VLAKFONTEIN ROAD, TURN RIGHT INTO 12TH ROAD, TURN RIGHT INTO KWATHEMA ROAD, TURN RIGHT INTO SPRINGS WEST ROAD, TURN LEFT INTO PRINCE GEORGE, TURN LEFT INTO PRINCE GEORGE AVENUE, PROCEED STRAIGHT INTO M545, TURN RIGHT INTO HERALD STREET, TURN LEFT INTO ESSELEN STREET, TURN LEFT INTO DAVEYTON CIVIC TAXI RANK DROP OFF AND LOAD AND RETURN BACK SAME ROUTE TO TSAKANE MAIN TAXI RANK.
- 7.1.1.2 CARNIVAL CITY TAXI RANK (Origin), BENONI STATION TAXI RANK (Destination) -GPEMM(GBTA)0826(1001ZX1000P100056538)FROM CARNIVAL CITY TAXI RANK LOAD,TURN LEFT INTO R554, TURN LEFT INTO R23,(RANGE VIEW ROAD),TURN LEFT INTO LANCASTER STREET,TURN RIGHT INTO DAGENHAM STREET,TURN RIGHT INTO LUTON ROAD INTO BENONI STATION TAXI RANK DROP OFF AND LOAD AND RETURN BACK SAME ROUTE TO CARNIVAL CITY TAXI RANK.
- 7.1.1.2 BRAKPAN STATION TAXI RANK (Origin), BENONI STATION TAXI RANK (Destination) -GPEMM(GBTA)0827(1001ZV1000P100056539)FROM BRAKPAN STATION TAXI RANK LOAD,TURN LEFT INTO STATION ROAD,TURN LEFT INTO M56,TURN RIGHT INTO R23,TURN LEFT INTO LANCASTER ROAD,TURN RIGHT INTO DAGENHAM STREET,TURN RIGHT INTO BOLTON, TURN RIGHT INTO LUTON STREET,PROCEED STRAIGHT INTO BENONI STATION TAXI RANK DROP OFF AND LOAD AND RETURN BACK SAME ROUTE TO BRAKPAN STATION TAXI RANK.
- 7.1.1.2 TSAKANE MAIN TAXI RANK (Origin), EDENVALE TAXI RANK (Destination) -GPEMM(GBTA)0823(1001ZZ1001NK00056536)FROM TSAKANE MAIN TAXI RANK LOAD, TURN LEFT INTO VLAKFONTEIN ROAD, TURN RIGHT INTO 12TH ROAD, TURN LEFT INTO ERGO ROAD, TURN LEFT INTO SPRINGS ROAD, TURN RIGHT INTO R23 HEIDELBERG, TURN LEFT INTO N12, OFF RAMP INTO EDENVALE, 308

ROAD.TURN RIGHT INTO VAN HENDRICK STREET.TURN RIGHT INTO 2ND AVENUE. TURN LEFT INTO VOORTREKKER ROAD, TURN RIGHT INTO HENDRICK POTGIETER STREET, PROCEED STRAIGHT TO EDENVALE WEST ROAD, TURN RIGHT INTO EDENVALE MAIN TAXI RANK DROP OFF AND LOAD AND RETURN BACK SAME ROUTE TO TSAKANE MAIN TAXI RANK.

- 7.1.1.3 BRAKPAN STATION TAXI RANK (Origin), SPRINGS STATION MAIN TAXI RANK (Destination) -GPEMM(GBTA)0824(1001ZV1001K900056537)FROM BRAKPAN STATION TAXI RANK LOAD TURN LEFT INTO STATION ROAD, TURN LEFT INTO STOFFBERG AVENUE, TURN RIGHT INTO PRINCE GEORGE AVENUE, TURN LEFT INTO MAIN REEF ROAD, TURN LEFT INTO 1ST STREET DROP OFF, TURN LEFT INTO SPRINGS STATION TAXI RANK DROP OFF AN DLOAD AND RETURN BACK SAME ROUTE TO BRAKPAN STATION TAXI RANK .
- 7.1.1.3 TSAKANE MAIN TAXI RANK (Origin), GERMISTON STATION MAIN TAXI RANK (Destination) -GPEMM(GBTA)0822(1001ZZ1001N300056534)FROM TSAKANE MAIN TAXOI RANK LOAD, TURN LEFT INTO VLAKFONTEIN ROAD, TURN RIGHT INTO 12TH ROAD, TURN LEFT INTO ERGO ROAD, TURN LEFT INTO N17, OFF RAMP AND TURN RIGHT INTO OSBORN ROAD, TURN RIGHT OINTO ELSBURG ROAD, TURN RIGHT INTO DUNKIRK ROAD, TURN LEFT INTO RAILWAY STREET DROP OFF, TURN LEFT INTO PLANTATION ROAD PROCEED STRAIGHT INTO GERMISTON STATION TAXI RANK AND RETURN BACK SAME ROUTE TO TSAKANE MAIN TAXI RANK
- 7.1.1.3 TSAKANE MAIN TAXI RANK (Origin), GERMISTON STATION MAIN TAXI RANK (Destination) -GPEMM(GBTA)0822A1(1001ZZ1001N300056535)FROM TSAKANE MAIN TAXI RANK LOAD TURN LEFT INTO VLAKFONTEIN ROAD, TURN RIGHT INTO 12TH ROAD, TURN LEFT INTO ERGO ROAD, TURN LEFT INTO SPRINGS ROAD, TURN RIGHT INTO HEIDELBERG ROAD, TURN LEFT INTO AIRPORT ROAD, PROCEED STRAIGHT AND JOIN JUBILEE ROAD, TURN LEFT INTO LEEWPOORT ROAD DROP OFF, PROCEED STRAIGHT AND TURN LEFT INTO M46 WEST TURN RIGHT INTO RAILWAY STREET DROP OFF TURN RIGHT INTO PLANTATION STREET PROCEED STRAIGHT INTO GERMISTON STATION TAXI RANK AND RETURN BACK SAME ROUTE TO TSAKANE MAIN TAXI RANK.,
- 7.1.1.3 TSAKANE MAIN TAXI RANK (Origin), DUNSWART STATION TAXI RANK (Destination) -GPEMM(GBTA)0820(1001ZZ1001JS00056532)FROM TAXI TSAKANE MAIN RANK LOAD, TURN LEFT INTO VLAKFONTEIN ROAD, TURN RIGHT INTO 12TH ROAD, TURN LEFT INTO ERGO ROAD, TURN LEFT INTO N17, TURN RIGHT INTO HEIDELBURG ROAD, TURN LEFT INTO AIRPORT ROAD, TURN RIGHT INTO BARRY MARAIS ROAD DROP OFF, PROCEED STRAIGHT AND TURN RIGHT INTO COMMISSIONER STREET, TURN LEFT INTO MAIN REEF ROAD, TURN LEFT INTO DUNSWART TAXI RANK DROP OFF AND LOAD AND RETURN BACK SAME ROUTE TO TSAKANE MAIN TAXI RANK.
- 7.1.1.3 BRAKPAN STATION TAXI RANK (Origin), JOHANNESBURG WANDERES MAIN RANK (Destination) -GPEMM(GBTA)0821(1001ZV1001M410056533)FROM BRAKPAN STATION TAXI RANK LOAD, TURN LEFT INTO STATION, TURN LEFT INTO VOORTREKKER ROAD, TURN LEFT INTO VAN DER WALT STREET, TURN RIGHT INTO HENDRICK PORGIETER.PROCEED STRSAIGHT AND JOIN ATHLONE ROAD.PROCEED STRAIGHT AND TURN LEFT INTO HEIDELBURG ROAD, ON RAMP INTO N17, TURN RIGHT INTO WEMMER PAN ROAD, PROCEED STRAIGHT INTO ROSETTEN ROAD DROP OFF ALONG THE ROUTE ,PROCED STRAIGHT AND JOIN VON WEILLEIGH DROP OFF.PROCED STRAIGHT AND JOIN KLEIN STREET DROP OFF.PROCEED STRAIGHT INTO WANDERERS STREET TAXI RANK DROP OFF AND LOAD AND RETURN BACK SAME ROUTE TO BRAKPAN STATION TAXI RANK.
- 7.1.1.3 TSAKANE MAIN TAXI RANK (Origin), BRAKPAN STATION TAXI RANK (Destination) -GPEMM(GBTA)0835(1001ZZ1001ZV00056549)FROM TSAKANE TOWNSHIP LOAD, PROCEED STRAIGHT AND JOIN GELUKSDAL ROAD DROP OFF AND LOAD, TURN RIGHT INTO HEIDELBURG ROAD DROP OFF AND LOAD, PROCEED STRAIGHT INTO DALPARK EXTENSION 1 DROP OFF AND LOAD, PROCEED STRAIGHT INTO MINNERBRON, PROCEED STRAIGHT INTO DALPARK EXTENSION 6 DROP OFF AND LOAD, PROCEED STRAIGHT INTO LACHVILLE DROP OFF AND LOAD, PROCEED STRAIGHT INTO BRENDHEST DROP OFF AND LOAD, PROCEED STRAIGHT INTO STATE MINES DROP OFF AND LOAD, AND RETURN BACK SAME ROUTE TO TSAKANE TOWNSHIP .
- 7.1.1.3 TSAKANE MAIN TAXI RANK (Origin), ALBERTON PADSTOW TAXI RANK (Destination) -GPEMM(GBTA)0836(1001ZZ1001OP00056550)FROM TSAKANE TOWNSHIP LOAD, TURN LEFT INTO ZULU STREET, PROCEED STRAIGHT AND JOIN 12TH ROAD, TURN LEFT INTO GELUKSDAL ROAD, TURN RIGHT INTO HEIDELBURG ROAD, TURN LEFT INTO ELSBURG ROAD R554, TURN LEFT INTO HEIDELBURG ROAD, TURN RIGHT INTO PADSTON STREET, TURN LEFT INTO PADSTONE TAXI RANK DROP OFF AND LOAD AND RETURN BACK SAME ROUTE TO TSAKANE TOWNSHIP.
- 7.1.1.3 CARNIVAL CITY TAXI RANK (Origin), ALBERTON PADSTOW TAXI RANK (Destination) -GPEMM(GBTA)0837(1001ZX1001OP00056551)FROM CARNIVAL CITY CASINO TAXI RANK, TURN RIGHT INTO R554, TURN LEFT INTO HEIDELBURG ROAD, TURN RIGHT INTO PADSTONE STREET, TU RN LEFT INTO PADSTON TAXI RANK DROP OFF AND LOAD AND RETURN BACK SAME ROUTE TO TSAKANE TOWNSHIP.

Taxi Association 5) 1 x 15 (Seating)

3) BOX 20155, CRYSTAL PARK, BENONI, 1515 Benoni

Gazette Number: EKU - New App 31 (10 Sep 2018)

1) AOGPGP0125492 2) GZ Mathebula 6906025575087

4) not available New OL

6)

3

- 7.1.) Proposed List of Routes
- 7.1.1.) Minibus taxi-type service
- 7.1.1.1. DAVEYTON MAIN TAXI RANK (Origin), PRETORIA LONG DISTANCE TAX RANK (Destination) -GPEMMBTA0156(1000P81001FJ10051306)FROM DAVEYTON TAXI RANK LOAD,PROCEED STRAIGHT INTO EISELEN STREET,TURN LEFT INTO TURTON STREET,PROCEED STRAIGHT INTO LURRIE ROAD,TURN RIGHT INTO KERK STREET,TURN LEFT INTO GELDENHUIS STREET R32,PROCEED STRAIGHT INTO BIRCH ROAD,PROCEED STRAIGHT AND JOIN ELMA ROAD,PROCEED STRAIGHT AND JOIN THIRD STREET,TURN RIGHT INTO R23,TURN RIGHT INTO R21,PROCEED STRAIGHT INTO MANDELA DRIVE,TURN LEFT INTO BOSMAN STREET,PROCEED STRAIGHT INTO PRETORIA LONG DISTANCE TAXI RANK DROP OFF AND LOAD,AND RETURN BACK SAME ROUTE TO DAVEYTON TAXI RANK.
- 7.1.1.2. DAVEYTON CENTRAL TAXI RANK (Origin), ETWATWA EAST LASVEGAS TAXI RANK (Destination) -GPEMMBTA0158(1000P61001JI00051307)FROM DAVEYTON MAIN TAXI RANK LOAD, TURN LEFT INTO EISELEN STREET,TURN RIGHT INTO EISELEN STREET,TURN LEFT INTO KOPPIE MOTIBANG STREET DROP OFF AND LOAD,PROCEED STRAIGHT INTO LONDON CITY STREET DROP OFF AND LOAD,TURN LEFT INTO NGUNGUNYANE STREET DROP OFF AND LOD,TURN RIGHT ITO EMPILWENI STREET DROP OFF AND LOAD,PROCEED STRAIGHT INTO STATION STREET DROP OFF AND LOAD,TURN LEFT INTO EISELEN STREET DROP OFF AND LOAD,TURN LEFT INTO CHRIS HANI DRIVE DROP OFF AND LOAD, TURN RIGHT INTO MADIKIZELA ROAD DROP OFF AND LOAD,TURN RIGHT INTO GUINEA FOUL STREET DROP OFF AND LOAD,PROCEED STRAIGHT INTO MAIN STREET DROP OFF AND LOAD,TURN LEFT INTO EISELEN STREET DROP OFF AND LOAD TURN RIGHT INTO MAIN STREET DROP OFF AND LOAD,TURN LEFT INTO EISELEN STREET DROP OFF AND LOAD TURN RIGHT INTO MAIN STREET DROP OFF AND LOAD,TURN LEFT INTO EISELEN STREET DROP OFF AND LOAD TURN RIGHT INTO MAIN STREET DROP OFF AND LOAD,TURN LEFT INTO EISELEN STREET DROP OFF AND LOAD TURN RIGHT INTO MAIN STREET DROP OFF AND LOAD,TURN LEFT INTO EISELEN STREET DROP OFF AND LOAD TURN RIGHT INTO EIXATWA EAST (LASVEGAS) TAXI RANK DROP OFF AND LOAD AND RETURN BACK SAME ROUTE TO DAVEYTON MAIN TAXI RANK.
- 7.1.1.3. MAHAMBA TAXI RANK (Origin), KINGSWAY TAXI RANK (Destination) -GPEMMBTA0154(1000BX1000P500051304)FROM APEX INDUSTRIAL TEMPORARY ALLOCATED TAXI RANK LOAD, PROCEED STRAIGHT INTO APEX STREET, TURN RIGHT INTO DE TROIT ROAD, PROCEED STRAIGHT INTO APEX ROAD, TURN LEFT INTO MAIN REEF ROAD, TURN RIGHT INTO R29, TURN LEFT INTO R51 DROP OFF AND LOAD, TURN LEFT INTO KINGSWAY TAXI RANK DROP OFF AND LOAD AND RETURN BACK SAME ROUTE TO APEX INDUSTRIAL TEMPORARY ALLOCATED TAXI RANK.,
- 7.1.1.4. BARCELONA TAXI RANK (Origin), RYNFIELD TEMPORARY ALLOCATED TAXI RANK (Destination) -GPEMMBTA0155(1000PD1203E900051305)FROM BARCELONA TAXI RANK LOAD,PROCEED STRAIGHT INTO MORGAN MTEBATEBA ROAD,PROCEED STRAIGHT INTO DURANT ROAD, PROCEED STRAIGHT INTO SPRINGS ROAD DROP OFF AND LOAD,TURN LEFT INTO PRETORIA ROAD DROP OFF AND LOAD,PROCEED STRAIGHT INTO HASSIE PARK IN RYNFIELD DROP OFF AND LOAD AND RETURN BACK SAME ROUTE TO BARCELONA TAXI RANK.
- 7.1.1.5. DUNSWART STATION TAXI RANK (Origin), KINGSWAY TAXI RANK (Destination) -GPEMMBTA0151(1000J31000P500051302)FROM DUNSWART STATION TAXI RANK LOAD, TURN LEFT INTO LINCOLN STREET, TURN RIGHT INTO BENLEY STREET, TURN LEFT INTO READING ROAD, TURN LEFT INTO LANCASTER STREET, TURN LEFT INTO R23, TURN RIGHT INTO MAIN REEF ROAD, TURN LEFT INTO R29, TURN LEFT INTO R51, DROP OFF AND LOAD, TURN LEFT INTO KINGSWAY TAXI RANK DROP OFF LOAD AND RETURN BACK SAME ROUTE TO DUNSWART STATION TAXI RANK.
- 7.1.1.6. ACTONVILLE CIRCLE TAXI RANK (Origin), KINGSWAY TAXI RANK (Destination) -GPEMMBTA0153(1000BW1000P500051303)FROM ACTONVILLE CIRCLE TAXI RANK LOAD, PROCEED STRAIGHT INTO READING ROAD, TURN LEFT INTO LANCASTER ROAD, TURN LEFT INTO R23, TURN RTGHT INTO MAIN REEF ROAD, TURN LOEFT INTO R29, TURN LEFT INTO R51, DROP OFF AND LOAD, TURN LEFT INTO KINGSWAY TAXI RANK DROP OFF AND LOAD AND RETURN BACK SAME ROUTE TO ACTONVILLE CIRCLE TAXI RANK.
- 7.1.1.7. NORTHMEAD MALL TAXI RANK (Origin), DAVEYTON MAIN TAXI RANK (Destination) -GPEMMBTA0139(1000J41000P800051300)FROM NORTHMEAD MALL TAXI RANK LOAD, PROCEED STRAIGHT INTO SECOND STREET, TURN LEFT INTO FIFTH STREET, TURN RIGHT INTO SNAKE ROAD, TURN LEFT INTO N12, OFF-RAMP AND TURN LEFT INTO R51 PAUL KRUGER ROAD, TURN RIGHT INTO KINGSWAY ROAD, TURN LEFT INTO HEALD ROAD DROP OFF AND LOAD, TURN LEFT INTO PASWANE STREET DROP OFF AND LOAD, TURN LEFT INTO NGOMANE STREET DROP OFF AND LOAD, TURN RIGHT INTO SEHOKO STREET DROP OFF AND LOAD, PROCEED STRAIGHT INTO SIGALO STREET DROP OFF AND LOAD ALONG THE ROUTE, PROCEED STRAIGHT INTO TONGA STREET DROP OFF ALONG THE ROUTE , PROCEED STRAIGHT INTO RAMZA STREET

DROP OFF AND LOAD ALONG THE ROUTE.PROCEED STRAIGHT INTO DUNGENI STREET DROP OFF AND LOAD ALONG THE ROUTE, TURN RIGHT INTO GUMEDE STREETDROP OFF AND LOAD ALONG THE ROUTE, PROCEED STRAIGHT INTO TURTON STREET DROP OFF AND LOAD, PROCEED STRAIGHT INTO MOCKE STREET DROP OFF AND LOAD ALONG THE ROUTE.PROCEED STRAIGHT INTO EISELEN STREET DROP OFF AND LOAD.TURN RIGHT INTO SEVISO STREET DROP OFF AND LOAD, TURN RIGHT INTO MOLOKO STREET DROP OFF AND LOAD, TURN RIGHT INTO INAMA STREET DROP OFF AND LOAD, TURN LEFT INTO EISELEN STREET DROP OFF AND LOAD ALONG THE ROUTE, PROCEED STRAIGHT INTO DAVEYTON MAIN TAXI RANK DROP OFF AND LOAD AND RETURN BACK SAME ROUTE TO NORTHMEAD MALL TAXI RANK.

- 7.1.1.8. DAVEYTON MAIN TAXI RANK (Origin), SPRINGS STATION MAIN TAXI RANK (Destination) -GPEMMBTA0142(1000P81000OS00051301)FROM DAVEYTON STATION TAXI RANK LOAD, TURN RIGHT INTO EISELEN STREET, PROCEED STRAIGHT INTO HEALD ROAD, TURN RIGHT INTO KINGSWAY ROAD, TURN LEFT INTO R51 PAUL KRUGER ROAD TURN LEFT INTO FOURTH AVENUE DROP OFF AND LOAD TURN RIGHT INTO FIRST AVENUE DROP OFF AND LOAD, TURN LEFT INTO FIRST STREET DROP OFF AND LOAD, PROCEED STRAIGHT INTO SPRINGS STATION TAXI RANK DROP OFF AND LOAD AND RETURN BACK SAME ROUTE TO DAVEYTON MAIN TAXI RANK.
- 7.1.1.9. LAS VEGAS TAXI RANK (ETWATWA) (Origin), ATLAS TAXI RANK (Destination) -GPEMMBTA0135(1000PE1205LI00051298)FROM LASVEGAS TAXI RANK(ETWATWA) LOAD, TURN LEFT INTO EISELEN STREET, TURN RIGHT INTO MADIKIZELA STREET, TURN RIGHT INTO HOLLFONTEIN ROAD, TURN RIGHT INTO N12.0FF RAMP AND TURN RIGHT INTO ATLAS ROAD DROP OFF AND LOAD.TURN RIGHT INTO FINCH ROAD, TURN LEFT INTO FINCH ROADAT ATLAS TAXI RANK DROP OFF AND LOAD AND RETURN BACK SAME ROUTE TO LASVEGAS TAXI RANK(ETWATWA).
- 7.1.1.1 DAVEYTON MAIN TAXI RANK (Origin), MAMELODI DENNEBOOM TAXI RANK (Destination) -GPEMMBTA0136(1000P81000PM10051299)FROM DAVEYTON MAIN TAXI RANK LOAD, TURN LEFT INTO EISELEN STREET TURN LEFT INTO TURTON STREET PROCEED STRAIGHT AND JOIN LURRIE ROAD TURN RIGHT INTO KERK STREET, TURN LEFT INTO GELDENHUIS ROAD, TURN RIGHT INTO R25 BAPSFONTEIN ROAD, TURN LEFT INTO WAPADRAND LYNWOOD ROAD, PROCEED STRAIGHT INTO SIMON VERMOOD ROAD, TURN RIGHT INTO WATLOO ROAD TURN RIGHT INTO TSAMAYA ROAD, TURN RIGHT INTO MAMELODI DENNEBOOM TAXI RANK DROP OFF AND LOAD AND RETURN BACK SAME TO DAVEYTON MAIN TAXI RANK.
- 7.1.1.1 ETWATWA WEST TAXI RANK (Origin), BENONI TRAFFIC CIRCLE CORNER OF LIVERPOOL, BIRNMINGHAM & READING STREET (Destination) - GPEMMBTA0116A1(1001JI1000XP00051288)FROM BARCELONA TAXI RANK LOAD, PROCEED STRAIGHT INTO ETWATWA WEST TAXI RANK LOAD, PROCEED STRAIGHT INTO KOPIE MOTEBANG AVENUE, TURN RIGHT INTO HOLLFONTEIN ROAD, TURN RIGHT INTO N12, OFF RAMP INTO TOM JONES, TURN RIGHT INTO HARPUR STREET DROP OFF AND LOAD, TURN LEFT INTO LIVERPOOL STREET DROP OFF AND LOAD , TURN LEFT INTO LURTON ROAD DROP OFF AND LOAD , TURN LEFT INTO BIRMINGHAM ROAD DROP OFF AND LOAD PROCEED STRAIGHT INTO TRAFFIC CIRCLE AT BIRMINGHAM, LIVERPOOL AND READING STREET DROP OFF AND LOAD AND RETURN BACK SAME ROUTE TO ETWATWA WEST TAXI RANK.
- 7.1.1.1 ETWATWA WEST TAXI RANK (Origin), BENONI TRAFFIC CIRCLE CORNER OF LIVERPOOL, BIRNMINGHAM & READING STREET (Destination) - GPEMMBTA0116A2(1001JI1000XP00051289)FROM BARCELONA TAXI RANK LOAD, PROCEED STRAIGHT INTO ETWATWA WEST TAXI RANK LOAD, PROCEED STRAIGHT INTO KOPIE MOTEBANG AVENUE, TURN RIGHT INTO HOLLFONTEIN ROAD, TURN RIGHT INTO N12, OFF RAMP INTO SNAKE ROAD, TURN RIGHT INTO NEW MODDER ROAD, PROCEED STRAIGHT AND JOIN AMPHILL ROAD DROP OFF AND LOAD, TURN LEFT INTO KIMBOLTON ROAD DROP OFF AND LOAD, PROCEED STRAIGHT AND JOIN LIVERPOOL ROAD, TURN RIGHT INTO LURTON ROAD DROP OFF AND LOAD, TURN LEFT INTO BIRMINGHAM ROAD DROP OFF AND LOAD, PROCEED STRAIGHT INTO TRAFFIC CIRCLE AT BIRMINGHAM, LIVERPOOL AND READING STREET DROP OFF AND LOAD AND RETURN BACK SAME ROUTE TO ETWATWA WEST TAXI RANK.
- 7.1.1.1 LAKESIDE TAXI RANK (Lake Side Mall) (Origin), NORTHMEAD TAXI RANK (Destination) -GPEMMBTA0109(1000P21000J400051281) FROM BENONI LAKESIDE TAXI RANK LOAD, PROCEED STRAIGHT INTO KEMPSTON STREET, TURN RIGHT INTO VOORTREKKER STREET, PROCEED STRAIGHT AND JOIN SEVENTH STREET, TURN RIGHT INTO WEBB STREET, PROCEED STRAIGHT AND JOIN HANNEKOM STREET, TURN LEFT INTO OAK STREET, PROCEED STRAIGHT AND JOIN BENONI ROAD, TURN RIGHT INTO QUEENSBERRY STREET DROP OFF AND LOAD, TURN LEFT AND TURN RIGHT INTO HIGH ROAD, PROCEED STRAIGHT INTO GREAT NORTH ROAD DROP OFF AND LOAD TURN RIGHT INTO BAILEY STREET DROP OFF AND LOAD, PROCEED STRAIGHT INTO STOCKROSS STREET, PROCEED STRAIGHT INTO SOUTHY STREET DROP OFF AND LOAD, PROCEED STRAIGHT INTO MAIN ROAD , PROCEED STRAIGHT INTO NORTHMEAD TAXI RANK DROP OFF AND LOAD AND RETURN BACK SAME ROUTE BACK TO BENONI LAKESIDE TAXI RANK.
- 7.1.1.1 LAKESIDE TAXI RANK (Lake Side Mall) (Origin), FOURWAY STOP BP GARAGE TEMPORARY ALLOCATED TAXI RANK (BAPSFONTEIN) (Destination) - GPEMMBTA0110(1000P21000P800051282)FROM BENONI LAKESIDE TAXI RANK LOAD, TURN RIGHT INTO VOORTREKKER STREET, PROCEED AND JOIN SEVENTH STREET, TURN RIGHT INTO FIFTH STREET.TURN LEFT INTO PRETORIA ROAD PROCEED STRAIGHT INTO BAPSFONTEIN FOURWAY 311

STOP BP GARAGE TEMPORARY ALLOCATED TAXI RANK DROP OFF AND LOAD AND RETURN BACK SAME ROUTE TO BENONI LAKESIDE TAXI RANK.

- 7.1.1.1 ETWATWA WEST TAXI RANK (Origin), DUNSWART STATION TAXI RANK (Destination) -GPEMMBTA0107A1(1001JI1000J300051279)FROM BARCELONA TAXI RANK LOAD,PROCEED STRAIGHT INTO TWATWA WEST TAXI RANK LOAD,PROCEED STRAIGHT INTO KOPIE MOTEBANG AVENUE,TURN RIGHT INTO HOLLFONTEIN ROAD,TURN RIGHT INTO N12,OFF RAMP INTO ATLAS ROAD, TURN RIGHT INTO COMMISIONER STREET,PROCEED STRAIGHT INTO DUNSWARD STATION TAXI RANK DROP OFF AND LOAD AND RETURN BACK SAME ROUTE TO TWATWA WEST TAXI RANK.
- 7.1.1.1 DAVEYTON CENTRAL TAXI RANK (Origin), FARAMEYER HOSPITAL ROAD TAXI RANK (Destination) -GPEMMBTA0108(1000P81000KP00051280)FROM DAVEYTON CENTRAL TAXI RANK LOAD, PROCEED STRAIGHT INTO TURTON STREET, PROCEED STRAIGHT AND JOIN LURRIE ROAD, TURN LEFT INTO KERK STREET, PROCEED STRAIGHT INTO KINGSWAY ROAD, TURN RIGHT INTO PUTFONTEIN, PROCEED STRAIGHT INTO N12, TURN LEFT INTO TOM JONES STREET, TURN RIGHT INTO GREAT NORTH ROAD, TURN LEFT INTO MAIN ROAD, TURN RIGHT INTO BAILEY ROAD, PROCEED STRAIGHT AND JOIN MERCURY STREET, TURN RIGHT INTO SOUTHY STREET, PROCEED STRAIGHT INTO KEI STREET, PROCEED STRAIGHT INTO HOSPITAL ROAD TURN LEFT INTO HOSPITAL TAXI RANK DROP OFF AND LOAD AND RETURN BACK SAME ROUTE TO DAVEYTON CENTRAL TAXI RANK.
- 7.1.1.1 ETWATWA WEST TAXI RANK (Origin), HOSPITAL ROAD TAXI RANK (NORTHMEAD) (Destination) -GPEMMBTA0106A1(1001JI1000KP00051277)FROM BARCELONA TAXI RANK LOAD,PROCEED STRAIGHT INTO ETWATWA WEST TAXI RANK LOAD,PROCEED STRAIGHT INTO KOPIE MOTEBANG AVENUE,TURN RIGHT INTO HOLLFONTEIN ROAD,TURN RIGHT INTO N12,OFF RAMP INTO SNAKE ROAD,TURN RIGHT INTO PRETORIA ROAD,TURN LEFT INTO 11TH STREET,TURN RIGHT INTO O'LLERYMEIL STREET DROP- OFF AND LOAD,PROCEED STRAIGHT INTO STOCKROS STREET,DROP OFF AND LOAD,PROCEED STRAIGHT INTO HANNEKOM STREET DROP OFF AND LOAD ALONG THE ROUTE,PROCEED STRAIGHT INTO OAKS STREET DROP OFF AND LOAD ALONG THE ROUTE,PROCEED STRAIGHT INTO OAKS STREET DROP OFF AND LOAD ALONG THE ROUTE,PROCEED STRAIGHT INTO WEBB STREET DROP OFF,PROCEED STRAIGHT INTO HOSPITAL ROAD DROP OFF, AND LOAD AND RETURN BACK SAME ROUTE TO ETWATWA WEST TAXI RANK.
- 7.1.1.1 ETWATWA EAST LASVEGAS TAXI RANK (Origin), DUNSWART STATION TAXI RANK (Destination) -GPEMMBTA0107(1001JI1000J200051278)FROM ETWATWA EAST LASVEGAS TAXI RANK LOAD,PROCEED STRAIGHT INTO EISELEN STREET,TURN RIGHT INTO MADIKIZELA STREET ,PROCEED STRAIGHT AND TURN RIGHT INTO HOLLFONTEIN ROAD,TURN RIGHT INTO N12,OFF RAMP INTO ATLAS ROAD,TURN RIGHT INTO COMMISIONER STREET,PROCEED STRAIGHT INTO DUNSWARD STATION TAXI RANK DROP OFF AND LOAD AND RETURN BACK SAME ROUTE TO THWATHWA EAST LASVEGAS TAXI RANK.
- 7.1.1.1 BARCELONA TAXI RANK & ETWATWA WEST TAXI RANK (Origin), HOSPITAL ROAD TAXI RANK (FARAMEYER) (Destination) - GPEMMBTA0105A1(1000PD1000KP00051275)FROM BARCELONA TAXI RANK LOAD,PROCEED STRAIGHT INTO ETWATWA WEST TAXI RANK LOAD,PROCEED STRAIGHT INTO KOPIE MOTEBANG AVENUE,TURN RIGHT INTO HOLLFONTEIN ROAD,TURN RIGHT INTO N12,OFF RAMP INTO TOM JONES,TURN RIGHT INTO GREAT NORTH ROAD,TURN LEFT INTO MAIN STREET,TURN RIGHT INTO BAYLEY STREET,PROCEED STRAIGHT INTO SOUTHY STREET,PROCEED STRAIGHT INTO KEI ROAD,TURN LEFT INTO HOSPITAL ROAD TAXI RANK DROP OFF AND LOAD AND RETURN BACK SAME ROUTE TO THWATHWA EAST LASVEGAS TAXI RANK.
- 7.1.1.2 ETWATWA EAST LASVEGAS TAXI RANK (Origin), HOSPITAL ROAD TAXI RANK (NORTHMEAD) (Destination) -GPEMMBTA0106(1001JI1000KP00051276)FROM ETWATWA EAST LASVEGAS TAXI RANK LOAD,PROCEED STRAIGHT INTO EISELEN STREET, TURN RIGHT INTO MADIKIZELA STREET,TURN RIGHT INTO HOLLFONTEIN ROAD TURN RIGHT INTO N12,OFF RAMP INTO SNAKE ROAD,TURN RIGHT INTO PRETORIA ROAD,TURN LEFT INTO 11TH STREET,TURN RIGHT INTO O'LLERYMEIL STREET DROP- OFF AND LOAD,PROCEED STRAIGHT INTO STOCKROS STREET,DROP OFF AND LOAD,PROCEED STRAIGHT INTO HANNEKOM STREET DROP OFF AND LOAD ALONG THE ROUTE,PROCEED STRAIGHT INTO OAKS STREET DROP OFF AND LOAD ALONG THE ROUTE,PROCEED STRAIGHT INTO GREAT NORTH ROAD DROP OFF ALONG THE ROUTE,PROCEED STRAIGHT INTO HOSPITAL ROAD DROP OFF,PROCEED STRAIGHT INTO WEBB STREET DROP OFF,PROCEED STRAIGHT INTO HOSPITAL ROAD TAXI RANK DROP OFF AND LOAD AND RETURN BACK SAME ROUTE TO ETWATWA EAST LASVEGAS TAXI RANK.
- 7.1.1.2 SEYISO & EISELEN STREET TEMPORARY ALLOCATED TAXI RANK (DAVEYTON) (Origin), BENONI TRAFFIC CIRCLE CORNER OF LIVERPOOL, BIRNMINGHAM & READING STREET (Destination) GPEMMBTA0104(1000P81000XP00051273)FROM SEYISO & EISELEN TEMPORARY ALLOCATED TAXI RANK LOAD, TURN RIGHT INTO MOCKE STREET, TURN RIGHT5 INTO EISELEN STREET, PROCEED STRAIGHT INTO HEALD STREET, PROCEED STRAIGHT INTO DAVEYTON ROAD, TURN RIGHT INTO NEW MODDER ROAD, TURN RIGHT INTO AMPHILL AVENUE DROP OFF AND LOAD ALONG THE ROUTE, PROCEED STRAIGHT INTO KIMBOLTON ROAD DROP OFF ANHD LOAD ALONG THE ROUTE, PROCEED STRAIGHT INTO LIVERPOOL ROAD, TURN RIGHT INTO LUTON ROAD DROP OFF AN DLOAD ALONG THE ROUTE, PROCEED STRAIGHT AND TURN LEFT INTO BIRMINGHAM ROAD DROP OFF AND LOAD, PROCEED STRAIGHT INTO TRAFRIC CIRCLE CORNER OF LIVERPOOL, BIRMINGHSAM AND READING STREET DROP OFF AND LOAD AND RETRUN BACK

SAME ROUTE TO SEYISO & EISELEN TEMPORARY ALLOCATED TAXI RANK. ORIGIN & DESTINATION VISA VERSA???????

- 7.1.1.2 ETWATWA EAST LASVEGAS TAXI RANK (Origin), HOSPITAL ROAD TAXI RANK (FARAMEYER) (Destination) -GPEMMBTA0105(1001JI1000KP00051274)FROM ETWATWA EAST LASVEGAS TAXI RANK LOAD,PROCEED STRAIGHT EISELEN STREET,TURN RIGHT INTO MADIKIZELA STREET ,PROCEED STRAIGHT AND TURN RIGHT INTO HOLLFONTEIN ROAD,TURN RIGHT INTO N12,OFF RAMP INTO TOM JONES,TURN RIGHT INTO GREAT NORTH ROAD,TURN LEFT INTO MAIN STREET,TURN RIGHT INTO BAYLEY STREET,PROCEED STRAIGHT INTO SOUTH STREET,PROCEED STRAIGHT INTO KEI ROAD,TURN LEFT INTO HOSPITAL ROAD TAXI RANK DROP OFF AND LOAD AND RETURN BACK SAME ROUTE TO THWATHWA EAST LASVEGAS TAXI RANK.
- 7.1.1.2 BENONI STATION TAXI RANK (Origin), BARCELONA TAXI RANK (Destination) -GPEMMBTA0127(1000P81000PM10051005)FROM BENONI STATION TAXI RANK LOAD, TURN LEFT INTO LURTON ROAD, TURN LEFT INTO LIVERPOOL ROAD, TURN RIGHT INTO HAPUR AVENUE, TURN LEFT INTO BUNYAN STREET, TURN RIGHT INTO N12, OFF-RAMP AND TURN LEFT INTO PUTFONTEIN ROAD DROP OFF AND LOAD, TURN LEFT INTO R51 DROP OFF AND LOAD, PROCEED STRAIGHT INTO DURANT ROAD DROP OFF AND LOAD, PROCEED STRAIGHT INTO MORGAN TEBATABA ROAD DROP OFF AND LOAD, PROCEED STRAIGHT INTO BARCELONA TAXI RANK DROP OFF AND LOAD AND RETURN BACK SAME ROUTE TO BENONI STATION TAXI RANK,
- 7.1.1.2 DAVEYTON CENTRAL TAXI RANK (Origin), ATLASVILLE TAXI RANK (Destination) -GPEMMBTA0125(1000P81205LI00051002)FROM DAVEYTON CENTRAL TAXI RANK LOAD,PROCEED STRAIGHT INTO TURTON STREET,PROCEED STRAIGHT AND JOIN LURRIE ROAD,TURN LEFT INTO KERK STREET,TURN LEFT INTO R51 PAUL KRUGER ROAD,DROP OFF AND LOAD,TURN RIGHT INTO BEDFONTEIN ROAD DROP OFF AND LOAD,TURN RIGHT INTO N12,OFF RAMP AND TURN RIGHT INTO ATLAS ROAD DROP OFF AND LOAD ALONG THE ROUTE,TURN RIGHT INTO FINCH ROAD,TURN LEFT INTO ATLAS TAXI RANK DROP OFF AND LOAD AND RETURN BACK SAME ROUTE TO DAVEYTON CENTRAL TAXI RANK.
- 7.1.1.2 LAS VEGAS TAXI RANK (ETWATWA) (Origin), ATLASVILLE TAXI RANK (Destination) -GPEMMBTA0126(1000PE1205LI00051004)FROM LASVEGAS TAXI RANK(ETWATWA) LOAD, TURN LEFT INTO EISELEN STREET, TURN RIGHT INTO MADIKIZELA STREET, TURN RIGHT INTO HOLLFONTEIN ROAD, TURN RIGHT INTO N12, OFF RAMP AND TURN RIGHT INTO ATLAS ROAD DROP OFF AND LOAD, TURN RIGHT INTO FINCH ROAD, TURN LEFT INTO FINCH ROAD DROP OFF AND LOAD AND RETURN BACK SAME ROUTE TO ETWATWA TAXI RANK (ETWATWA).
- 7.1.1.2 BENONI STATION TAXI RANK (Origin), KEMPTON PARK STATION TAXI RANK (Destination) -GPEMMBTA0128(1000J41000P800051006)FROM BENONI STATION TAXI RANK LOAD, TURN LEFT INTO LURTON ROAD, TURN LEFT INTO LIVERPOOL ROAD, TURN RIGHT INTO HAPUR AVENUE, TURN LEFT INTO BUNYAN STREET , PROCEED STRAIGHT INTO GREAT NORTH ROAD, POMONA M32, TURN LEFT INTO ALBERTROSS ROAD, TURN RIGHT INTO LANGHOVEN STREET, TURN LEFT INTO CENTRAL AVENUE, TURN LEFT INTO PRETORIA ROAD, TURN RIGHT INTO KEPMTON PARK STATION TAXI RANK DROP OFF AND LOAD AND RETURN BACK SAME ROUTE TO BENONI STATION TAXI RANK.
- 7.1.1.2 DAVEYTON MAIN TAXI RANK (Origin), APEX-INDUSTRIES TAXI RANK (Destination) -GPEMMBTA0130(1000J11000P500051009)FROM DAVEYTON TAXI RANK LOAD, TURN RIGHT INTO EISELEN STREET, PROCEED STRAIGHT INTO HEALD STREET, PROCEED STRAIGHT INTO DAVEYTON ROAD, TURN LEFT INTO MAIN REEF ROAD, TURN RIGHT INTO APEX ROAD DROP OFF AND LOAD, TURN LEFT INTO DE TROIT ROAD, TURN RIGHT INTO APEX STREET, IN APEX INDUSTRIES DROP OFF AND LOAD AND RETURN BACK SAME ROUTE TO DAVEYTON TAXI RANK.
- 7.1.1.2 LAKESIDE TAXI RANK (Lake Side Mall) (Origin), SEYISO & EISELEN STREET TEMPORARY ALLOCATED TAXI RANK (DAVEYTON) (Destination) - GPEMMBTA0103A1(1000P21000P800051265)FROM TEMPORARY ALLOCATED TAXI RANK NEXT TO LAKESIDE MALL IN BENONI LOAD,TURN LEFT INTO VOORTREKKER STREET,TURN LEFT INTO KEMPSTON STREET,TURN RIGHT INTO WILLSTEAD STREET,TURN LEFT INTO PRINCESS STREET,PROCEED STRAIGHT AND JOIN NEW MODDER ROAD,TURN LEFT INTO DAVEYTON ROAD,PROCEED STRAIGHT INTO HEALD STREET DROP OFF AND LOAD ,PROCEED STRAIGHT INTO MATHEWSON STREET DROP OFF AND LOAD,PROCEED STRAIGHT INTO BRITS STREET DROP OFF AND LOAD,U-TURN AT MATHEWSON STREET,TURN LEFT INTO SEHOKO STREET DROP OFF AND LOAD,PROCEED STRAIGHT INTO THONGA STREET DROP OFF AND LOAD, TURN LEFT INTO DUNGENI STREET DROP OFF AND LOAD,U-TURN AT DUNGENI STREET, INTO EISELEN STREET TEMPORARY ALLOCATED TAXI RANK DROP OFF AND LOAD,U-TURN AT RETURN BACK SAME ROUTE TO LAKESIDE TAXI RANK.
- 7.1.1.2 BENONI STATION TAXI RANK (Origin), OAKMORE STATION TAXI RANK (Destination) -GPEMMBTA0129(1000P81000OS00051007)FROM BENONI STATION TAXI RANK LOAD,TURN LEFT INTO LURTON ROAD,TURN LEFT INTO LIVERPOOL ROAD, TURN RIGHT INTO HARPUR AVENUE,TURN LEFT INTO BUNYAN STREET, PROCEED STRAIGHT INTO GREAT NORTH ROAD,TURN RIGHT INTO HIGH ROAD,PROCEED STRAIGHT INTO R23,TURN RIGHT INTO WORTHS STREET,TURN LEFT INTO OAKMORE STATION TAXI RANK DROP OFF AND LOAD AND RETURN BACK SAME ROUTE TO BENONI STATION TAXI RANK.

- 7.1.1.3 LAKESIDE TAXI RANK (Lake Side Mall) (Origin), SEYISO & EISELEN STREET TEMPORARY ALLOCATED TAXI RANK (DAVEYTON) (Destination) - GPEMMBTA0103A2(1000P21000P800051268)FROM TEMPORARY ALLOCATED TAXI RANK NEXT TO LAKESIDE MALL IN BENONI LOAD, TURN LEFT INTO VOORTREKKER STREET, TURN LEFT INTO KEMPSTON STREET, TURN RIGHT INTO WILLSTEAD STREET, TURN LEFT INTO PRINCESS STREET, PROCEED STRAIGHT AND JOIN NEW MODDER ROAD, TURN LEFT INTO DAVEYTON ROAD, PROCEED STRAIGHT INTO HEALD STREET DROP OFF AND LOAD, PROCEED STRAIGHT INTO MATHEWSON STREET DROP OFF AND LOAD, TURN LEFT INTO PHASWANA STREET DROP OFF AND LOAD, PROCEED STRAIGHT AND TURN RIGHT INTO SEHOKO STREET DROP OFF AND LOAD, PROCEED STRAIGHT INTO THONGA STREET, DROP OFF AND LOAD, PROCEED STRAIGHT INTO RHAMZA STREET DROP OFF AND LOAD, PROCEED STRAIGHT AND TURN RIGHT INTO GUMEDE STREET DROP- OFF AND LOAD, TURN LEFT INTO MOCKE STREET DROP OFF AND LOAD, TURN LEFT INTO EISELEN STREET DROP- OFF AND LOAD, PROCEED STRAIGHT AND TURN RIGHT INTO EISELEN STREET DROP-OFF AND LOAD, PROCEED STRAIGHT INTO EISELEN STREET DROP OFF AND LOAD, TURN LEFT INTO PHASWANE STREET DROP OFF AND LOAD, PROCEED STRAIGHT AND TURN RIGHT INTO GUMEDE STREET DROP- OFF AND LOAD, TURN LEFT INTO MOCKE STREET DROP OFF AND LOAD, TURN LEFT INTO EISELEN STREET DROP-OFF AND LOAD, PROCEED STRAIGHT INTO EISELEN STREET TEMPORARY ALLOCATED TAXI RANK DROP OFF AND LOAD AND RETURN BACK SAME ROUTE TO LAKESIDE MALL TAXI RANK(BENONI).
- 7.1.1.3 LAKESIDE TAXI RANK (Lake Side Mall) (Origin), SEYISO & EISELEN STREET TEMPORARY ALLOCATED TAXI RANK (DAVEYTON) (Destination) - GPEMMBTA0103A5(1000P21000P800051272)FROM TEMPORARY ALLOCATED TAXI RANK NEXT TO LAKESIDE MALL IN BENONI LOAD,TURN RIGHT INTO VOORTREKKER STREET,PROCEED STRAIGHT AND JOIN 7TH STREET,TURN RIGHT INTO 5TH STREET,TURN LEFT INTO 2ND STREET DROP OFF AND LOAD,TURN RIGHT INTO ELEVENTH STREET DROP OFF AND LOAD,TURN LEFT INTO PRETORIA ROAD DROP OFF AND LOAD,TURN RIGHT INTO SPRINGS ROAD R51 DROP OFF AND LOAD,TURN RIGHT INTO CONCOURT STREET/SENTRAST STREET DROP OFF AND LOAD,TURN LEFT INTO TOTIUS STREET DROP OFF AND LOAD,TURN RIGHT AND JOIN SPRINGS ROAD DROP OFFAND LOAD,TURN RIGHT INTO KINGSWAY ROAD DROP OFF AND LOAD,TURN LEFT INTO HEALD STREET, DROP OFF AND LOAD,TURN RIGHT INTO KINGSWAY ROAD DROP OFF AND LOAD,TURN LEFT INTO HEALD STREET, DROP OFF AND LOAD AND PROCEED STRAIGHT INTO VARIOUS ALTERNATIVES,DROP OFF AND LOAD AND RETURN BACK TO LAKESIDE TAXI RANK.
- 7.1.1.3 LAKESIDE TAXI RANK (Lake Side Mall) (Origin), SEYISO & EISELEN STREET TEMPORARY ALLOCATED TAXI RANK (DAVEYTON) (Destination) - GPEMMBTA0103A3(1000P21000P800051269)FROM TEMPORARY ALLOCATED TAXI RANK NEXT TO LAKESIDE MALL IN BENONI LOAD,TURN LEFT INTO VOORTREKKER STREET,TURN LEFT INTO KEMPSTON STREET,TURN RIGHT INTO WILLSTEAD STREET,TURN LEFT INTO PRINCESS STREET,PROCEED STRAIGHT AND JOIN NEW MODDER ROAD,TURN LEFT INTO DAVEYTON ROAD,PROCEED STRAIGHT INTO HEALD STREET DROP OFF AND LOAD,TURN LEFT INTO NGOMANI STREET DROP OFF AND LOAD,TUN RIGHT INTO SIGALO STREET DROP OFF AND LOAD,TURN RIGHT INTI GIJA STREET DROP-OFF AND LOAD,PROCEED STRAIGHT INTO HLAKWANE STREET DROP OFF AND LOAD,PROCEED STRAIGHT INTO STREET DROP-OFF AND LOAD,PROCEED STRAIGHT INTO HLAKWANE STREET DROP OFF AND LOAD,PROCEED STRAIGHT NDT URN LEFT INTO TUTON STREET DROP-OFF AND LOAD,PROCEED STRAIGHT INTO EISELEN DROP OFF AND LOAD,PROCEED STRAIGHT INTO SEYISO AND EISELEN STREET TEMPORARY ALLCATED TAXI RANK DROP OFF AND LOAD AND RETURN BACK SAME ROUTE TO LAKESIDE MALL TAXI RANK(BENONI).
- 7.1.1.3 LAKESIDE TAXI RANK (Lake Side Mall) (Origin), SEYISO & EISELEN STREET TEMPORARY ALLOCATED TAXI RANK (DAVEYTON) (Destination) - GPEMMBTA0103A4(1000P21000P800051271)FROM TEMPORARY ALLOCATED TAXI RANK NEXT TO LAKESIDE MALL LOAD, TURN LEFT INTO VOORTREKKER STREET, TURN LEFT INTO KEMPSTON STREET, TURN RIGHT INTO WILLSTEAD STREET, TURN LEFT INTO PRINCESS STREET, PROCEED STRAIGHT AND JOIN NEW MODDE ROAD, TURN LEFT INTO DAVEYTON ROAD, PROCEED STRAIGHT INTO HEALD STREET DROP OFF AND LOAD, PROCEED STRAIGHT AND JOIN EISELEN STREET, TURN LEFT INTO MOCKE STREET DROP OFF AND LOAD, PROCEED STRAIGHT AND TURN LEFT INTO EISELEN STREET, PROCEED STRAIGHT INTO SEYISO AND EISELEN TEMPORARY ALLOCATED TAXI RANK DROP OFF AND LOAD, AND RETURN BACK SAME ROUTE TO LAKESIDE TAXI RANK.
- 7.1.1.3 BARCELONA TAXI RANK (Origin), DUNSWART STATION TAXI RANK (Destination) -GPEMMBTA0111(1000P81000J100050971)FROM BARCELONA TAXI RANK LOAD, PROCEED STRAIGHT INTO ETWATWA WEST TAXI RANK LOAD,PROCEED STRAIGHT INTO KOPIE MOTEBANG AVENUE,TURN RIGHT INTO HOLLFONTEIN ROAD,TURN RIGHT INTO N12,OFF RAMP INTO ATLAS ROAD, TURN RIGHT INTO COMMISIONER STREET,PROCEED STRAIGHT INTO DUNSWARD STATION TAXI RANK DROP OFF AND LOAD AND RETURN BACK SAME ROUTE TO BARCELONA TAXI RANK.
- 7.1.1.3 BENONI MARKET TAXI RANK (Origin), MAMKELI STREET TEMPORARY ALLOCATED TAXI RANK (WATTVILLE) (Destination) - GPEMMBTA0115(1000XP1000P100050973)FROM BENONI MARKET TAXI RANK LOAD, TURN RIGHT INTO LURTON ROAD, TURN LEFT INTO BIRMINGHAM ROAD, TURN RIGHT INTO READING ROAD, PROCEED STRAIGHT AND JOIN MABUYA STREET DROP OFF AND LOAD, TURN LEFT INTO DUBE STREET DROP OFF AND LOAD, PROCEED STRAIGHT AND TURN RIGHT INTO XABA STREET DROP OFF AND LOAD, PROCEED STRAIGHT INTO MAMKELI STREET DROP OFF AND LOAD AND RETURN BACK SAME ROUTE TO BENONI MARKET TAXI RANK.
- 7.1.1.3 DAVEYTON MAIN TAXI RANK (Origin), DUNSWART STATION TAXI RANK (Destination) -GPEMMBTA0112(1000XP1000P800050972)FROM DAVEYTON MAIN TAXI RANK LOAD,PROCEED STRAIGHT INTO EISELEN STREET,PROCEED STRAIGHT AND JOIN HEALD STREET,PROCEED STRAIGHT INTO DAVEYTON ROAD,TURN RIGHT INTO NEW MODDER ROAD,PROCEED STRAIGHT AND JOIN AMPHILL AVENUE,PROCEED STRAIGHT AND JOIN MAIN REEF ROAD,TURN LEFT INTO COMMISSIONER STREET,TURN RIGHT INTO DUNSWART TAXI RANK DROP OFF AND LOAD AND RETURN BACK SAME ROUTE TO DAVEYTON MAIN TAXI RANK.

- 7.1.1.3 BENONI STATION TAXI RANK (Origin), DAVEYTON MAIN TAXI RANK (Destination) -GPEMMBTA0113(1000XP1001FJ10050974)FROM BENONI STATION TAXI RANK LOAD, TURN LEFT INTO LIVERPOOL ROAD, TURN RIGHT INTO HARPER AVENUE, TURN RIGHT INTO VOORTREKKER STREET, TURN LEFT INTO SNAKE ROAD, TURN RIGHT INTO MAIN REEF ROAD, TURN LEFT INTO DAVEYTON ROAD, PROCEED STRAIGHT AND JOIN HEALD STREET, PROCEED STRAIGHT INTO PHASWANE STREET DROP OFF AND LOAD, PROCEED STRAIGHT INTO NGOMANE STREET DROP OFF AND LOAD, PROCEED STRAIGHT INTO DUNGENI STREET DROP OFF AND LOAD, PROCEED STRAIGHT INTO SEHOKO STREET DROP OFF AND LOAD, PROCEED STRAIGHT INTO MOCKE STREET DROP OFF AND LOAD, PROCEED STRAIGHT INTO RAMZA STREET DROP OFF AND LOAD, PROCEED STRAIGHT INTO ITHONGA STREET DROP OFF AND LOAD, PROCEED STRAIGHT INTO ISIGALO STREET DROP OFF AND LOAD, PROCEED STRAIGHT INTO RAMZA STREET DROP OFF AND LOAD, PROCEED STRAIGHT INTO ITHONGA STREET DROP OFF AND LOAD, PROCEED STRAIGHT INTO ISIGALO STREET DROP OFF AND LOAD, PROCEED STRAIGHT INTO MOLOKO STREET DROP OFF AND LOAD, PROCEED STRAIGHT INTO GUMEDE STREET DROP OFF AND LOAD, PROCEED STRAIGHT INTO TURTON STREET DROP OFF AND LOAD, PROCEED STRAIGHT INTO MOLOKO STREET DROP OFF AND LOAD, PROCEED STRAIGHT INTO EISELEN STREET DROP OFF AND LOAD, TURN LEFT INTO SEYISO STREET, TURN RIGHT INTO MOLOKO STREET DROP OFF AND LOAD, TURN LEFT INTO EISELEN STREET, PROCEED STRAIGHT INTO DAVEYTON MAIN TAXI RANK DROP OFF AND LOAD AND RETURN BACK SAME ROUTE TO BENONI STATION TAXI RANK.
- 7.1.1.3 BENONI STATION TAXI RANK (Origin), PRETORIA BOSMAN STATION TAXI RANK (Destination) -GPEMMBTA0114(1000P71000L810050975)FROM BENONI STATION TAXI RANK LOAD, PROCEED STRAIGHT INTO LURTON ROAD, TURN LEFT INTO LIVERPOOL STREET, TURN RIGHT INTO HARPUR AVENUE, TURN LEFT INTO BUNYAN STREET, PROCEED STRAIGHT AND JOIN GREAT NORTH ROAD, TURN RIGHT INTO HIGH ROAD, PROCEED STRAIGHT AND JOIN R25 (OLIFANTS ROAD) TURN RIGHT INTO FREEWAY R21, PROCEED STRAIGHT INTO MANDELA DRIVE, TURN LEFT INTO BOSMAN STREET, PROCEED STRAIGHT INTO BOSMAN STATION TAXI RANK DROP OFF AND LOAD AND RETURN BACK SAME ROUTE TO BENONI TAXI RANK.
- 7.1.1.3 DAVEYTON MAIN TAXI RANK (Origin), NORTHMEAD TAXI RANK (Destination) -GPEMMBTA0131(1205LB1000P500050976)FROM DAVEYTON TAXI RANK LOAD, PROCEED STRAIGHT INTO TURTON STREET, PROCEED STRAIGHT INTO LURRIE ROAD, TURN LEFT INTO KERK STREET, TURN LEFT INTO R51, TURN RIGHT INTO PUTFONTEIN ROAD, TURN RIGHT INTO N12, OFF RAMP INTO SNAKE ROAD, TURN RIGHT INTO PRETORIA ROAD, TURN LEFT INTO ELEVENTH STREET, TURN RIGHT INTO O'LERRYMEIL STREET, PROCEED STRAIGHT INTO STOCKROSS STREET, PROCEED STRAIGHT AND JOIN HANNEKOM STREET, PROCEED STRAIGHT INTO WEBB STREET DROP OFF AND LOAD, TURN RIGHT INTO GREAT NBORTH ROAD DROP OFF AND LOAD, TURN LEFT INTO HOSPITAL ROAD DROP OFF AND LOAD, TURN LEFT INTO NORTHMEAD TAXI RANK DROP OFF AND LOAD AND RETURN BACK SAME ROUTE TO DAVEYTON TAXI RANK.
- 7.1.1.4 ETWATWA EAST LASVEGAS TAXI RANK (Origin), BENONI TRAFFIC CIRCLE CORNER OF LIVERPOOL, BIRNMINGHAM & READING STREET (Destination) - GPEMMBTA0116(1000P81000XP00050977)FROM ETWATWA EAST LASVEGAS TAXI RANK LOAD,INTO EISELEN STREET,PROCEED STRAIGHT AND TURN RIGHT INTO MADIKIZELA STREET,TURN RIGHT INTO HOLLFONTEIN PROCEED STRAIGHT AND JOIN N12, OFF RAMP INTO SNAKE ROAD TURN RIGHT INTO NEW MODDER ROAD,PROCEED STRAIGHT AND JOIN AMPHILL ROAD DROP OFF AND LOAD, TURN LEFT INTO TOM JONES STREET DROP OFF AND LOAD,TURN RIGHT INTO HAPUR AVENUE DROP OFF AND LOAD, TURN LEFT INTO LIVERPOOL ROAD,TURN RIGHT INTO LURTON ROAD DROP OFF AND LOAD,TURN LEFT INTO BIRMINGHAM ROAD DROP OFF AND LOAD,PROCEED STRAIGHT INTO TRAFFIC CIRCLE AT BIRMINGHAM,LIVERPOOL AND READING DROP OFF AND LOAD AND RETURN BACK SAME ROUTE TO ETWATWA EAST LASVEGAS TAXI RANK.
- 7.1.1.4 LAKESIDE TAXI RANK (Lake Side Mall) (Origin), SEYISO & EISELEN STREET TEMPORARY ALLOCATED TAXI RANK (DAVEYTON) (Destination) - GPEMMBTA0103(1384361A2UYM00050996)FROM TEMPORARY ALLOCATED TAXI RANK NEXT TO LAKESIDE MALL IN BENONI LOAD, TURN LEFT INTO VOORTREKKER STREET, TURN LEFT INTO KEMPSTON STREET, TURN RIGHT INTO WILLSTEAD STREET, TURN LEFT INTO PRINCESS STREET, PROCEED STRAIGHT AND JOIN NEW MODDER ROAD, TURN LEFT INTO DAVEYTON ROAD, PROCEED STRAIGHT INTO HEALD STREET DROP OFF AND LOAD, PROCEED STRAIGHT INTO MATHEWSON STREET DROP OFF AND LOAD, PROCEED STRAIGHT INTO PHASWANA STREET DROP OFF AND LOAD, PROCEED STREET INTO NGOMANE STREET DROP OFF AND LOAD, PROCEED STRAIGHT INTO MPISANE STREET DROP OFF AND LOAD, PROCEED STRAIGHT INTO TRAFFIC CIRCLE DROP OFF AND LOAD, PROCEED STRAIGHT INTO EISELEN STREEET DROP OFF AND LOAD, PROCEED STRAIGHT INTO DAVEYTON MALL TAXI RANK DROP OFF AND LOAD, PROCEED STRAIGHT INTO EISELEN AND DUNGENI STREET DROP OFF AND LOAD. PROCEED STRAIGHT INTO WESLEY, PROCEED STRAIGHT INTO GUMEDE STREET, PROCEED STRAIGHT INTO THITHA THEATRE DROP OFF AND LOAD, PROCEED STRAIGHT INTO TUTON STREET DROP OFF AND LOAD, PROCEED STRAIGHT INTO CATHOLIC CHURCH DROP OFF AND LOAD, PROCEED STRAIGHT INTO GUMBI STREET DROP OFF AND LOAD, PROCEEED STRAIGHT INTO KWA KHUMALO SHOP DROP OFF AND LOAD, PROCEED STRAIGHT INTO POLONY PASSAGE DROP OFF AND LOAD , PROCEED STRAIGHT INTO NKABINDE STREET DROP OFF AND LOAD.PROCEED STRAIGHT INTO BHEKUZULU AND EISELEN STREET DROP OFF AND LOAD.PROCEED STRAIGHT INTO INAMA STREET DROP OFF AND LOAD, PROCEED STRAIGHT INTO SEVISO AND EISELEN TEMPORARY ALLOCATED TAXI RANK DROP- OFF AND LOAD AND RETURN BACK SAME ROUTE TO LAKESIDE TAXI RANK.
- 7.1.1.4 BARCELONA TAXI RANK (Origin), RYNFIELD TEMPORARY ALLOCATED TAXI RANK (Destination) -

GPEMMBTA0133(1000PD1203E900050994)FROM BARCELONA TAXI RANK LOAD, PROCEED STRAIGHT INTO MORGAN MTEBATEBA ROAD, PROCEED STRAIGHT INTO DURANT ROAD, PROCEED STRAIGHT INTO SPRINGS ROAD DROP OFF AND LOAD, TURN LEFT INTO PRETORIA ROAD DROP OFF AND LOAD, PROCEED STRAIGHT INTO HASSIE PARK IN RYNFIELD DROP OFF AND LOAD AND RETURN BACK SAME ROUTE TO BARCELONA TAXI RANK.

- 7.1.1.4 BENONI STATION TAXI RANK (Origin), OAKMOOR A (OAKMOOR STATION) (Destination) -GPEMMBTA0121(1000P11000J00050997)FROM BENONI STATION TAXI RANK LOAD,TURN LEFT INTO LURTON ROAD,TURN LEFT INTO LIVERPOOL ROAD, TURN RIGHT INTO HARPUR AVENUE,TURN LEFT INTO BUNYAN STREET, PROCEED STRAIGHT INTO GREAT NORTH ROAD,TURN RIGHT INTO HIGH ROAD,PROCEED STRAIGHT INTO R23,TURN RIGHT INTO WORTHS STREET,TURN LEFT INTO OAKMORE STATION TAXI RANK DROP OFF AND LOAD AND RETURN BACK SAME ROUTE TO BENONI STATION TAXI RANK.
- 7.1.1.4 DUNSWART STATION TAXI RANK (Origin), ATLAS TAXI RANK (Destination) -GPEMMBTA0123(1000P81000J400050998)FROM DUNSWART STATION TAXI RANK LOAD, TURN LEFT INTO COMMISIONER STREET, TURN RIGHT INTO MAIN REEF ROAD, TURN LEFT INTO EDWARD STREET DROP OFF AND LOAD, TURN RIGHT INTO SUNNYSIDE STREET DROP OFF AND LOAD, TURN RIGHT INTO LAKEFIELD ROAD DROP OFF AND LOAD, PROCEED STRAIGHT INTO MAIN REEF ROAD DROP OFF AND LOAD , TURN LEFT INTO FUELED STREET DROP OFF AND LOAD, PROCEED STRAIGHT INTO MAIN REEF ROAD DROP OFF AND LOAD , TURN LEFT INTO FUELED STREET DROP OFF AND LOAD, PROCEED STRAIGHT INTO MERCURY STREET DROP OFF AND LOAD, PROCEED STRAIGHT INTO ATLAS TAXI RANK DROP OFF AND LOAD AND RETURN BACK SAME ROUTE TO DUNSWART STATION TAXI RANK.
- 7.1.1.4 LAS VEGAS TAXI RANK (ETWATWA) (Origin), SPRINGS STATION MAIN TAXI RANK (Destination) -GPEMMBTA0124(1000PE1000OS00051000)FROM LASVEGAS TAXI RANK (ETHWATHWA) LOAD,TURN LEFT INTO EISELEN STREET,TURN RIGHT INTO R555, PROCEED STRAIGHT INTO PANSY STREET,PROCEED STRAIGHT INTO MAIN WELGEDACHT DROP OFF AND LOAD,TURN LEFT INTO R29 SPRINGS ROAD DROP OFF AND LOAD,TURN RIGHT INTO SECOND STREET DROP OFF AND LOAD,PROCEED STRAIGHT INTO SPRINGS STATION TAXI RANK DROP OFF AND LOAD AND RETURN BACK SAME ROUTE TO LASVEGAS TAXI RANK(ETHWATHWA).
- 7.1.1.4 LAKESIDE TAXI RANK (Lake Side Mall) (Origin), DUNGENI (Daveyton) (Destination) -GPEMMBTA0102(1000P21383T900050992)FROM LAKESIDE MALL TAXI RANK LOAD, TURN LEFT INTO VOORTREKKER STREET, TURN LEFT INTO KEMPSTON STREET, TURN RIGHT INTO WILLSTEAD STREET, TURN LEFT INTO PRINCESS STREET, PROCEED STRAIGHT AND JOIN NEW MODDE ROAD, TURN LEFT INTO DAVEYTON ROAD, PROCEED STRAIGHT INTO HEALD STREET DROP OFF AND LOAD , PROCEED STRAIGHT INTO MATHEWSON STREET DROP OFF AND LOAD, PROCEED STRAIGHT INTO BRITS STREET DROP OFF AND LOAD, U-TURN AT MATHEWSON STREET, TURN LEFT INTO SEHOKO STREET DROP OFF AND LOAD, PROCEED STRAIGHT INTO THONGA STREET DROP OFF AND LOAD, TURN LEFT INTO DUNGENI STREET DROP OFF AND LOAD, U-TURN AT DUNGENI STREET, INTO EISELEN STREET DROP OFF AND LOAD AND RETURN BACK SAME ROUTE TO LAKESIDE TAXI RANK.
- 7.1.1.4 DAVEYTON MAIN TAXI RANK (Origin), OAKMORE STATION TAXI RANK (Destination) -GPEMMBTA0118(1000J21000J300050980)FROM DAVEYTON MAIN TAXI RANK LOAD, TURN RIGHT INTO EISELEN STREET, PROCEED STRAIGHT INTO HEALD STREET, TURN RIGHT INTO KINGSWAY ROAD, TURN RIGHT INTO R51, TURN LEFT INTO SPRINGS ROAD, PROCEED STRAIGHT AND TURN RIGHT INTO PRETORIA ROAD, TURN LEFT INTO PUTFONTEIN ROAD, TURN RIGHT INTO R23, TURN RIGHT INTO OLD PRETORIA ROAD, TURN LEFT INTO OAKMOOR STATION TAXI RANK DROP OFF AND LOAD AND RETURN BACK SAME ROUTE TO DAVEYTON MAIN TAXI RANK.
- 7.1.1.4 BENONI STATION TAXI RANK (Origin), BARCELONA TAXI RANK (Destination) -GPEMMBTA0119(1000P11000PD00050981)FROM BENONI STATION TAXI RANK LOAD, TURN LEFT INTO LURTON ROAD, TURN LEFT INTO LIVERPOOL ROAD, TURN RIGHT INTO HAPUR AVENUE, TURN LEFT INTO BUNYAN STREET, TURN RIGHT INTO N12, OFF-RAMP AND TURN LEFT INTO PUTFONTEIN ROAD DROP OFF AND LOAD, TURN LEFT INTO R51 DROP OFF AND LOAD, PROCEED STRAIGHT INTO DURANT ROAD DROP OFF AND LOAD, PROCEED STRAIGHT INTO MORGAN TEBATABA ROAD DROP OFF AND LOAD, PROCEED STRAIGHT INTO BARCELONA TAXI RANK DROP OFF AND LOAD AND RETURN BACK SAME ROUTE TO BENONI STATION TAXI RANK,
- 7.1.1.4 LAS VEGAS TAXI RANK (ETWATWA) (Origin), SPRINGS STATION MAIN TAXI RANK (Destination) -GPEMMBTA0132(1000BX1000P500050993)FROM LASVEGAS TAXI RANK (ETWATWA) LOAD,TURN LEFT INTO EISELEN STREET,TURN RIGHT INTO R555, PROCEED STRAIGHT INTO PANSY STREET,PROCEED STRAIGHT INTO MAIN WELGEDACHT DROP OFF AND LOAD,TURN LEFT INTO R29 SPRINGS ROAD DROP OFF AND LOAD,TURN RIGHT INTO SECOND STREET DROP OFF AND LOAD,PROCEED STRAIGHT INTO SPRINGS STATION TAXI RANK DROP OFF AND LOAD AND RETURN BACK SAME ROUTE TO LASVEGAS TAXI RANK(ETWATWA).
- 7.1.1.5 DAVEYTON CENTRAL TAXI RANK (Origin), ATLASVILLE TAXI RANK (Destination) -GPEMMBTA0134(1000P81000P700050995)FROM DAVEYTON CENTRAL TAXI RANK LOAD, PROCEED STRAIGHT INTO TURTON STREET, PROCEED STRAIGHT AND JOIN LURRIE ROAD, TURN LEFT INTO KERK STREET, TURN

LEFT INTO R51 PAUL KRUGER ROAD, DROP OFF AND LOAD, TURN RIGHT INTO BEDFONTEIN ROAD DROP OFF AND LOAD, TURN RIGHT INTO N12, OFF RAMP AND TURN RIGHT INTO ATLAS ROAD DROP OFF AND LOAD ALONG THE ROUTE, TURN RIGHT INTO FINCH ROAD, TURN LEFT INTO ATLAS TAXI RANK DROP OFF AND LOAD AND RETURN BACK SAME ROUTE TO DAVEYTON CENTRAL TAXI RANK.

- 7.1.1.5 BENONI STATION TAXI RANK (Origin), Polokwane Indian Centre Taxi rank (Destination) -GPEMM(BTA-LD)0137(1000P150023G10198710)BENONI STATION TAXI RANK TO POLOKWANE TAXI RANK FROM BENONI STATION TAXI RANK LOAD,TURN RIGHT INTO LUTON ROAD,TURN LEFT INTO LIVERPOOL STREET,TURN RIGHT INTO HARPUR STREET,TURN LEFT INTO BUNYAN STREET,PROCEED STRAIGHT AND JOIN GREAT NORTH,TURN RIGHT INTO HIGH ROAD,PROCEED STRAIGHT AND JOIN R23,TURN RIGHT INTO R21,OFF RAMP INTO NI NORTH,TURN LEFT INTO R101,PROCEED STRAIGHT AND PASS NABOOMSPRUIT,POTGIETERRUS,PROCEED STRAIGHT WITH R101, PROCEED STRAIGHT INTO POLOKWANE TOWNLANDS,TURN RIGHT INTO POLOKWANE TAXI RANK DROP OFF AND LOAD AND RETURN BACK SAME ROUTE TO BENONI STATION TAXI RANK.
- 7.1.1.5 Benoni Taxi Rank (Origin), Leporogong(Lebowakgomo) (Lepelle-Nkumpi Rural) (Destination) -GPEMM(BTALD)0138B(1000XP520ALB10198777)FROM BENONI STATION TAXI RANK LOAD,ITURN LEFT INTO LUTON ROAD,TURN LEFT INTO LIVERPOOL ROAD, TURN RIGHT INTO HAPUR AVENUE,TURN LEFT INTO BUNYAN STREET,PROCEED STRAIGHT AND JOIN GREAT NORTH, TURN RIGHT INTO HIGH ROAD,TURN RIGHT INTO R21,OFF-RAMP AND TURN RIGHT INTO N1, OFF-RAMP AND TURN RIGHT INTO SETTLERS, PROCEED STRAIGHT AND PASS ROADTAN, ZEBEDIELA, GROOTHOEK, TURN RIGHT TO LEBOWA-KGOMO, HABAKUK CHIKOANE TAXI RANK DROP OFF AND LOAD AND RETURN BACK SAME ROUTE TO BENONI STATION TAXI RANK.
- 7.1.1.5 Daveyton Central (Daveyton Central) (Origin), Bushbuckridge (Bushbuckridge Rural) (Destination) -GPEMM(BTALD)0144(1000P8820AMP10198781)FROM DAVEYTON CBD TAXI RANK LOAD ,TURN RIGHT INTO EISELEN STREET,PROCEED STRAIGHT AND JOIN HEALD STREET, TURN RIGHT INTO KINGSWAY STREET, TURN LEFT INTO PAUL KRUGER ROAD R51, TURN LEFT INTO N12 WITBANK, PROCEED STRAIGHT AND JOIN N4,TURN LEFT INTO R40 WHITE RIVER,DROP OFF ALONG THE ROUTE,PROCEED STRAIGHT WITH R40 TO HAZYVIEW DROP OFF,PROCEED STRAIGHT INTO PAULIAN DRO OFF,PROCEED STRAIGHT WITH R40 TO BUSHBUCKRIDGE TAXI RANK DROP OFF AND LOAD AND RETURN BACK SAME ROUTE TO DAVEYTON CBD TAXI RANK.
- 7.1.1.5 BENONI STATION TAXI RANK (Origin), Kwamhlanga (Kwamahlanga) (Destination) -GPEMM(BTALD)0101(1000P18201D610198778)FROM BENONI STATION TAXI RANK LOAD, PROCEED STRAIGHT INTO LUTON ROAD, TURN LEFT INTO LIVERPOOL ROAD, TURN RIGHT INTO HARPUR AVENUE, TURN RIGHT INTO VOORTREKKER STREET, TURN LEFT INTO RANGEVIEW ROAD, PROCEED STRAIGHT AND JOIN SNAKE ROAD, PROCEED STRAIGHT AND JOIN PRETORIA ROAD, PROCEED STRAIGHT AND JOIN R25, BAPSFONTEIN ROAD, TURN LEFT INTO R568, PROCEED STRAIGHT INTO EKANGALA DROP OFF ALONG THE ROUTE, PROCEED STRAIGHT INTO KWAMHLANGA DROP OFF ALONG THE ROUTE, PROCEED STRAIGHT AND TURN RIGHT INTO KWA MHLANGA TAXI RANK DROP OFF AND LOAD AND RETURN BACK SAME ROUTE TO BENONI STATION TAXI RANK.
- 7.1.1.5 Daveyton Central (Daveyton Central) (Origin), Umtata Main Rank (Destination) -GPEMM(BTALD)0120(1000P830014B10198779)FROM DAVEYTON CBD TAXI RANK LOAD, TURN RIGHT INTO EISELEN STREET, PROCEED STRAIGHT INTO HEALD STREET, TURN RIGHT INTO KINGSWAY ROAD, TURN LEFT INTO PAUL KRUGER ROAD R51, TURN RIGHT INTO N12, TURN LEFT INTO N1, TURN RIGHT INTO 12, PROCEED STRAIGHT AND PASS THE FOLLOWING TOWNS SASOL, KROONSTAD, VENTERSBURG, WYNBURG, BLOEMFONTEIN, RIEDERSBURG, SMITHFIELD, ROUXVILLE, PROCEED STRAIGHT INTO ALIWAL NORTH, DROP OFF, PROCEED STRAIGHT INTO JAMESTOWN DROP OFF, PROCEED STRAIGHT INTO DODRECHT DROP OFF, PROCEED STRAIGHT INTO INDWE DROP OFF, PROCEED STRAIGHT INTO ELLIOT DROP OFF, PROCEED STRAIGHT INTO CALA DROP OFF, PROCEED STRAIGHT INTO ENGCOBO, DROP OFF, PROCEED STRAIGHT INTO UMTATA EAGLES TEMPORARY ALLOCATED TAXI RANK, DROP OFF AND LOD AND RETURN BACK SAME ROUTE TO DAVEYTON CBD TAXI RANK.
- 7.1.1.5 Daveyton Central (Daveyton Central) (Origin), Umtata Main Rank (Destination) -GPEMM(BTALD)0120A1(1000P830014B10198780)FROM DAVEYTON CBD TAXI RANK LOAD,TURN RIGHT INTO EISELEN STREET, PROCEED STRAIGHT INTO HEADLD STREET,TURN RIGHT INTO KINGSWAY ROAD,TURN LEFT INTO PAUL KRUGER ROAD R51,TURN RIGHT INTO N12, PROCEED STRAIGHT AND PASS HEIDELBURG,VILLIERS,WARDEN ,HARRY SMITH,ESCOURT,MOOI RIVER ,HOWICK,OFF RAMP INTO R99, TURN RIGHT INTO PIETERMARITZBURG,PROCEED STRAIGHT AMND PASS THE FOLLWING TOWNS RICHMOND,IXOPO,DROP OFF,PROCEED STRAIGHT AINOT UM,ZIMKHULU TAXI RANK DROP OFF,PROCEED STRAIGHT INTO KOKSTAD, DROP OFF,PROCEED STRAIGHT INTO MOUNT AYLIFF, DROP OFF,PROCEED STRAIGHT INTO MOUNT FRERE, DROP OFF,PROCEED STRAIGHT INTO QUMBU DROP OFF,PROCEED STRAIGHT INTO TSOLO DROP OFF,PROCEED STRAIGHT AND TURN RIGHT INTO MADEIRA STREET INTO EAGLES STREET TEMPORARY ALLOCATED TAXI RANK AND RETUIRN BACK SAME ROUTE TO DAVEYTTON

CBD TAXI RANK.

7.1.1.5 BENONI STATION TAXI RANK (Origin), Jane Furse Taxi rank(Ngwaritsi) (Destination) -

GPEMM(BTALD)0143(1000P15000ŽM10198782)FROM BENONI STATION RAXI RANK LOAD TURN LEFT INOT LUTON ROAD TURN RIGHT INTO LIVERPOOL ROAD TURN LEFT IOHARPUR STREET TURN RIGHT INO VOORTREEKEER TURN LEFT IO SNAKE ROAD PROCEED STRAIGHT ADNJOIN PRETORIA ROAD PROCEED STRAIGHT INO BAPSFONTEIN R25 PROCEED STRAIGHT INTO BRONKHORSTSPRUIT PROCEES INO DENNILTON PROCEED STRAIGHT INO GROBLESDAL PROCEED INTO STRAIGHT INO MOTETEMA PROCEED STRAIGHT INO TEFELKOP PROCEED STRAIGHT INTO MOSTERLOOS PROCEED STRAIGHT INO VLEISBOOM (MALAITA) PROCEED STRAIGHT INO NEBO PROCEED STRAIGHT INO GLENCOWIE PROCEED STRAIGHT INTO JANE FURSE TAXI RANK DROP OFF AND LOAD AND RETURN BACK SME ROUTE TO BENONI STATION TAXI RANK. KRUGER ROAD R51 TURN LEFT INTO N12 WITBANK PROCEED STRAIGHT AND JOIN N4 TURN LEFT INTO R40 WHIT RIVER DROP OFF ALONG THE ROUTE PROCEED STRAIGHT WITH R40 TO RETURN BACK SAME ROUTE TO DAVEYTON CBD TAXI RANK.

- 7.1.1.5 DAVEYTON CENTRAL TAXI RANK (Origin), Ermelo (Ermelo) (Destination) -GPEMM(BTALD)0140(1001JU82026010198869)FROM DAVEYTON CBD TAXI RANK LOAD,TURN RIGHT INTO EISELEN STREET,PROCEED STRAIGHT AND JOIN HEALD STREET, TURN RIGHT KINGSWAY ROAD, TURN LEFT INTO PAUL KRUGER ROAD R51,TURN LEFT INTO FOURTH STREET, TURN LEFT INTO ERMELO ROAD R29 ,PROCEED STRAIGHT AND PASS BETHAL N17 ,PROCEED STRAIGHT AND TURN RIGHT INTO ERMELO TAXI RANK DROP OFF AND LOAD AND RETURN BACK SAME ROUTE TO DAVEYTON CBD TAXI RANK.
- 7.1.1.5 BENONI STATION TAXI RANK (Origin), Groblersdal (Groblersdal) (Destination) -GPEMM(BTALD)0169(1000P15201NM10198865)FROM BENONI STATION TAXI RANK LOAD,TURN LEFT INTO LUTON ROAD,TURN LEFT INTO LIVERPOOL ROAD, TURN RIGHT INTO HARPUR AVENUE, TURN RIGHT INTO VOORTREKKER STREET,TURN LEFT INTO R23, PROCEED STRAIGHT AND JOIN SNAKE ROAD,PROCEED STRAIGHT AND JOIN PRETORIA ROAD R25 (BAPSFONTEIN),PROCEED STRAIGHT AND PASS BRONKHORSPRUIT,PAS VERENA,PROCEED STRAIGHT AND PASS DENNILTON .TURNRIGHTITNO R25,PROCEED STRAIGHT AND JOIN VAN RIEBEECK STREET,TURN RIGHT INTO VOORTREKKER STREET,TURN LEFT INTO KLIP STREET INTO GROBLERSDAL TAXI RANK DROP OFF AND LOAD AND RETURN BACK SAME ROUTE TO BENONI STATION TAXI RANK.
- 7.1.1.6 BENONI STATION TAXI RANK (Origin), Piet Retief (Piet Retief) (Destination) -GPEMM(BTALD)0141(1000P18201I410198861)FROM BENONI STATION TAXI RANK LOAD, TURN LEFT INTO LUTON ROAD, TURN RIGHT INTO LIVERPOOL ROAD, TURN LEFT INTO LANCASTER ROAD,TURN LEFT INTO R23,TURN RIGHT INTO MAIN REEF ROAD, TURN RIGHT INTO R51,TURN LEFT INTO FOURTH STREET,TURN LEFT INTO R29,ERMELO ROAD,PROCEED STRAIGHT AND PASS BETHAL N17,PROCEED STRAIGHT INTO ERMELLO R29,PROCEED STRAIGHT AND TURN RIGHT INTO PIET RETIEF ,TURN RIGHT INTO VOORTREKKER STREET INTO PIET RETIEF TAXI RANK DROP OFF AND LOAD AND RETURN BACK SAME ROUTE TO BENONI STATION TAXI RANK.
- 7.1.1.6 DUNSWART STATION TAXI RANK (Origin), SIYABUSWA TAXI RANK (Destination) -GPEMM(BTALD)0166(1001JS10024O10198864)FROM DUNSWART STATION TAXI RANK LOAD, TURN LEFT COMMISSIONER STREET, TURN RIGHT INTO MAIN REEF ROAD PROCEED STRAIGHT AND JOIN PRINCESS AVENUE, PROCEED STRAIGHT AND JOIN NEW MODDER ROAD,TURN LEFT INTO SNAKE ROAD,PROCEED STRAIGHT AND JOIN PRETORIA ROAD, PROCEED STRAIGHT AND JOIN BAPSFONTAIN R25, TURN LEFT INTO EKANDUSTRIA R568,PROCEED STRAIGHT AND PASS KWA-MHLANGA, PROCEED STRAIGHT AND PASS VAALBANK TURN RIGHT INTO MAPHOHLA INTO SIYABUSWA TAXI RANK DROP OFF AND LOAD AND RETURN BACK SAME ROUTE TO DUNSWART STATION TAXI RANK.
- 7.1.1.6 DUNSWART STATION TAXI RANK (Origin), Dennilton (Greater Groblersdal Rural) (Destination) -GPEMM(BTALD)0145(1001JS5200UX10198863)FROM DUNSWART STATION TAXI RANK LOAD, TURN LEFT INTO COMMISIONER STREET,TURN RIGHT INTO MAIN REEF,PROCEED STRAIGHT INTO PRINCESS, PROCEED STRAIGHT AND JOIN NEW MODDER ROAD,TURN LEFT INTO SNAKE ROAD,INTO PRETORIA ROAD, PROCEED STRAIGHT INTO R25 (BAPSFONTEIN),PROCEED STRAIGHT AND PASS BRONKHORSTPRUIT,PROCEED STRAIGHT AND PASS VERENA DROP OFF ALONG THE ROUTE,PROCEED STRAIGHT INTO DENNILTON, TURN RIGHT INTO DENNILTON TAXI RANK DROP OFF AND LOAD AND RETURN SAME ROUTE TO DUNSWART STATION AXI RANK.
- 7.1.1.6 Daveyton Central (Daveyton Central) (Origin), Burgersfort Taxi Rank (Destination) -GPEMM(BTALD)0147(1000P85000ZA10198850)FROM DAVEYTON CBD TAXI RANK LOAD ,TURN RIGHT INTO EISELEN STREET,PROCEED STRAIGHT AND JOIN HEALD STREET, TURN RIGHT INTO KINGSWAY STREET, TURN LEFT INTO PAUL KRUGER ROAD R51, TURN LEFT INTO N12 WITBANK, PROCEED STRAIGHT AND JOIN

N4,PROCEED STRAIGHT AND PASS TOLL GATE,TURN LEFT INTO VAN DYKSDRIFT,TURN RIGHT INTO HOSPITAL ROAD,PROCEED STRAIGHT INTO CHURCH STREET,TURN RIGHT INTO COWAN NTULI STREET,TURN LEFT INTO MEYER STREET,PROCEED STRAIGHT INTO R555,PROCEED STRAIGHT AND PASS STEELPOORT, TURN RIGHT INTO R555,TURN LEFT INTO BURGESFORT TAXI RANK DROP OFF AND LOAD AND RETURN BACK SAME ROUTE TO DAVEYTON CBD TAXI RANK.

7.1.1.6 DAVEYTON MAIN TAXI RANK (Origin), Graskop (Graskop) (Destination) -GPEMM(BTALD)0159(1001K08200XO10225148)FROM DAVEYTON TAXI RANK TO MATIBIDI TAXI RANK.

## FORWARD JOURNEY:

FROM DAVEYTON MAIN TAXI RANK, DAVEYTON, DISTRICT BENONI IN EKURHULENI METROPOLITAN MUNICIPALITY AT GAUTENG PROVINCE, PROCEED TO HEALD STREET, TURN LEFT INTO KINGSWAY AND CONTINUE WITH KINGSWAY TO THE R22 ON-RAMP. PROCEED ALONG THE R22 TO WITBANK WHERE THE R22 BECOMES THE N4. CONTINUE ON THE N4 VIA MIDDLEBURG TO BELFAST. AT BELFAST TURN ONTO THE R540 TO LYDENBURG AT LYDENBURG TURN ONTO THE R36 AND TRAVEL VIA OHRIGSTAD TO MOGABA WHERETHE VEHILCE WILL TURN ONTO R532 AND TRAVEL TO 96 MATIBIDI LOCATION, SITUATED ON ELANDSFONTEIN 435, DISTRUCT PLIGRIMS REST IN MPUMALANGA PROVINCE.

**RETURN JOURNEY:** 

FROM 96 MATIBIDI LOCATION, SITUATED ON ELANDSFONTEIN 435 DISTRICT PILGRIMS REST, THE VEHICLE WILL TRAVEL ALONG R532 TO MOGABA AND THEN TURN ONTO THE R36 AND TRAVEL VIA OHRIGSTAD TO LYDENBURG AT LYDENBURG THE VEHICLE WILL TURN ONTO THE R540 AND TRAVEL TO BELFAST AT BELFAST CONTINUE ON THE N4 VIA MIDDLEBURG PROCEED ALONG N4 TO WITBANK WHERE THE N4 BECOMES THE R22 TAKE THE R22 OFF-RAMP AND TRAVEL TO KINGSWAY AND CONTINUE WITH KINGSWAY TURNING RIGHT INTO HEALD STREET AND PROCEED TO DAVEYTON MAIN TAXI RANK, DAVEYTON DISTRICT BENONI AT EKURHULENI METROPOLITAN MUNICIPALITY IN GAUTENG PROVINCE.

7.1.1.6 BENONI STATION TAXI RANK (Origin), Vryheid Taxi Rank (Destination) -

GPEMM(BTALD)1133(1000P12001Å410198868)BENONI STATION TAXI RANK VRYHEID TAXI RANK FROM BENONI STATION TAXI RANK LOAD,TURN RIGHT INTO LUTON ROAD, TURN RIGHT INTO LIVERPOOL STREET, TURN LEFT INTO LANCASTER ROAD, TURN RIGHT INTO R23 HEIDELBURG ROAD,TURN LEFT INTO N3,TURN LEFT INTO R23,PROCEED STRAIGHT INTO BALFOUR ROAD,PROCEED STRAIGHT INTO STANDERTON,TURN RIGHT INTO WALTER SISULU DRIVE,TURN LEFT INTO DR. NELSON MANDELA DRIVE,RETURN BACK TO R23,PROCEED STRAIGHT INTO DAN PIENAAR STREET IN VOLKRUST,TURN LEFT INTO JOUBERT STREET, TURN RIGHT INTO LAINGSNEK STREET,PROCEED STRAIGHT INTO N11,PROCEED STRAIGHT AND TURN RIGHT INTO ALLEN STREET IN NEW CASTLE,INTO NEWCASTLE TAXI RANK DROP OFF,TURN LEFT INTO ALLEN STREET, PROCEED STRAIGHT AND JOIN N11, PROCEED STRAIGHT AND TURN LEFT INTO R68,TURN LEFT INTO R621,PROCEED STRAIGHT INTO KARREL LANDMAN STREET,TURN LEFT INTO VICTORIA STREET,INTO DUNDEE TAXI RANK DROP OFF, PROCEED STRAIGHT INTO R34,PROCEED STRAIGHT AND PASS KNGSLEY,BLOODRIVER,PROCEED STRAIGHT INTO CHURH STREET,TURNLEFT INTO VRYHEID TAXI RANK DROP OFF AND LOAD AND RETURN BACK SAME ROUTE TO BENONI STATION TAXI RANK.

7.1.1.6 DAVEYTON CENTRAL TAXI RANK (Origin), KING WILLIAMSTOWN TAXI RANK (Destination) -GPEMM(BTALD)1121(1001JU10024Q00198871)FROM DAVEYTON CBD TAXI RANK LOAD,TURN RIGHT INTO EISELEN STREET, PROCEED STRAIGHT INTO HEADLD STREET,TURN RIGHT INTO KINGSWAY ROAD,TURN LEFT INTO PAUL KRUGER ROAD R51, TURN LEFT INTO N1, TURN RIGHT INTO 12, PROCEED STRAIGHT AND PASS THE FOLLOWING TOWNS :SASOL, KROONSTAD, VENTERSBURG,WYNBURG,BLOEMFONTEIN, RIEDERSBURG,SMITHFIELD,ROUXVILLE,PROCEED STRAIGHT INTO ALIWAL NORTH, DROP OFF,PROCEED STRAIGHT INTO JAMESTOWN DROP OFF,PROCEED STRAIGHT INTO QUEENSTOWN DROP OFF,PROCEED STRAIGHT INTO CATHCART DROP OFF,PROCEED STRAIGHT INTO STUTTERHEIM DROP OFF,PROCEED STRAIGHT AND TURN RIGHT INTO R46,PROCEED STRAIGHT INTO KING WILLIAM STOWN, INTO KING WILLIAMSTOWN TAXI RANK DROP OFF AND LOAD AND RETURN BACK SAME ROUTE TO DAVEYTON CBD TAXI RANK.

1) AOGPGP0125492 2) GZ Mathebula 6906025575087 7	<ol> <li>BOX 20155, CRYSTAL PARK, BENONI, 1515 Benoni Taxi Association</li> </ol>					
<ol> <li>4) not available New OL</li> <li>6)</li> </ol>	5) 1 x 15 (Seating) Gazette Number: EKU - New App 31 (10 Sep 2018)					
7.1.) Proposed List of Routes						

7.1.1.) Minibus taxi-type service

7.1.1.1. DAVEYTON CENTRAL TAXI RANK (Origin), ATLASVILLE TAXI RANK (Destination) -

GPEMMBTA0134(1000P81000P700050995)FROM DAVEYTON CENTRAL TAXI RANK LOAD, PROCEED STRAIGHT

INTO TURTON STREET, PROCEED STRAIGHT AND JOIN LURRIE ROAD, TURN LEFT INTO KERK STREET, TURN LEFT INTO R51 PAUL KRUGER ROAD, DROP OFF AND LOAD, TURN RIGHT INTO BEDFONTEIN ROAD DROP OFF AND LOAD, TURN RIGHT INTO N12, OFF RAMP AND TURN RIGHT INTO ATLAS ROAD DROP OFF AND LOAD ALONG THE ROUTE, TURN RIGHT INTO FINCH ROAD, TURN LEFT INTO ATLAS TAXI RANK DROP OFF AND LOAD AND RETURN BACK SAME ROUTE TO DAVEYTON CENTRAL TAXI RANK.

- 7.1.1.2. LAKESIDE TAXI RANK (Lake Side Mall) (Origin), SEYISO & EISELEN STREET TEMPORARY ALLOCATED TAXI RANK (DAVEYTON) (Destination) - GPEMMBTA0103(1384361A2UYM00050996)FROM TEMPORARY ALLOCATED TAXI RANK NEXT TO LAKESIDE MALL IN BENONI LOAD TURN LEFT INTO VOORTREKKER STREET TURN LEFT INTO KEMPSTON STREET, TURN RIGHT INTO WILLSTEAD STREET, TURN LEFT INTO PRINCESS STREET, PROCEED STRAIGHT AND JOIN NEW MODDER ROAD, TURN LEFT INTO DAVEYTON ROAD, PROCEED STRAIGHT INTO HEALD STREET DROP OFF AND LOAD, PROCEED STRAIGHT INTO MATHEWSON STREET DROP OFF AND LOAD PROCEED STRAIGHT INTO PHASWANA STREET DROP OFF AND LOAD PROCEED STREET INTO NGOMANE STREET DROP OFF AND LOAD, PROCEED STRAIGHT INTO MPISANE STREET DROP OFF AND LOAD, PROCEED STRAIGHT INTO TRAFFIC CIRCLE DROP OFF AND LOAD, PROCEED STRAIGHT INTO EISELEN STREEET DROP OFF AND LOAD, PROCEED STRAIGHT INTO DAVEYTON MALL TAXI RANK DROP OFF AND LOAD, PROCEED STRAIGHT INTO EISELEN AND DUNGENI STREET DROP OFF AND LOAD, PROCEED STRAIGHT INTO WESLEY, PROCEED STRAIGHT INTO GUMEDE STREET, PROCEED STRAIGHT INTO THITHA THEATRE DROP OFF AND LOAD, PROCEED STRAIGHT INTO TUTON STREET DROP OFF AND LOAD, PROCEED STRAIGHT INTO CATHOLIC CHURCH DROP OFF AND LOAD, PROCEED STRAIGHT INTO GUMBI STREET DROP OFF AND LOAD, PROCEEED STRAIGHT INTO KWA KHUMALO SHOP DROP OFF AND LOAD, PROCEED STRAIGHT INTO POLONY PASSAGE DROP OFF AND LOAD. PROCEED STRAIGHT INTO NKABINDE STREET DROP OFF AND LOAD, PROCEED STRAIGHT INTO BHEKUZULU AND EISELEN STREET DROP OFF AND LOAD, PROCEED STRAIGHT INTO INAMA STREET DROP OFF AND LOAD, PROCEED STRAIGHT INTO SEYISO AND EISELEN TEMPORARY ALLOCATED TAXI RANK DROP- OFF AND LOAD AND RETURN BACK SAME ROUTE TO LAKESIDE TAXI RANK.
- 7.1.1.3. LAS VEGAS TAXI RANK (ETWATWA) (Origin), SPRINGS STATION MAIN TAXI RANK (Destination) -GPEMMBTA0132(1000BX1000P500050993)FROM LASVEGAS TAXI RANK (ETWATWA) LOAD, TURN LEFT INTO EISELEN STREET, TURN RIGHT INTO R555, PROCEED STRAIGHT INTO PANSY STREET, PROCEED STRAIGHT INTO MAIN WELGEDACHT DROP OFF AND LOAD, TURN LEFT INTO R29 SPRINGS ROAD DROP OFF AND LOAD, TURN RIGHT INTO SECOND STREET DROP OFF AND LOAD, PROCEED STRAIGHT INTO SPRINGS STATION TAXI RANK DROP OFF AND LOAD AND RETURN BACK SAME ROUTE TO LASVEGAS TAXI RANK(ETWATWA).
- 7.1.1.4. BARCELONA TAXI RANK (Origin), RYNFIELD TEMPORARY ALLOCATED TAXI RANK (Destination) -GPEMMBTA0133(1000PD1203E900050994)FROM BARCELONA TAXI RANK LOAD, PROCEED STRAIGHT INTO MORGAN MTEBATEBA ROAD, PROCEED STRAIGHT INTO DURANT ROAD, PROCEED STRAIGHT INTO SPRINGS ROAD DROP OFF AND LOAD, TURN LEFT INTO PRETORIA ROAD DROP OFF AND LOAD, PROCEED STRAIGHT INTO HASSIE PARK IN RYNFIELD DROP OFF AND LOAD AND RETURN BACK SAME ROUTE TO BARCELONA TAXI RANK.
- 7.1.1.5. BENONI STATION TAXI RANK (Origin), BARCELONA TAXI RANK (Destination) -GPEMMBTA0119(1000P11000PD00050981)FROM BENONI STATION TAXI RANK LOAD, TURN LEFT INTO LURTON ROAD, TURN LEFT INTO LIVERPOOL ROAD, TURN RIGHT INTO HAPUR AVENUE, TURN LEFT INTO BUNYAN STREET, TURN RIGHT INTO N12, OFF-RAMP AND TURN LEFT INTO PUTFONTEIN ROAD DROP OFF AND LOAD, TURN LEFT INTO R51 DROP OFF AND LOAD, PROCEED STRAIGHT INTO DURANT ROAD DROP OFF AND LOAD, PROCEED STRAIGHT INTO MORGAN TEBATABA ROAD DROP OFF AND LOAD, PROCEED STRAIGHT INTO BARCELONA TAXI RANK DROP OFF AND LOAD AND RETURN BACK SAME ROUTE TO BENONI STATION TAXI RANK,
- 7.1.1.6. LAKESIDE TAXI RANK (Lake Side Mall) (Origin), DUNGENI (Daveyton) (Destination) -GPEMMBTA0102(1000P21383T900050992)FROM LAKESIDE MALL TAXI RANK LOAD, TURN LEFT INTO VOORTREKKER STREET, TURN LEFT INTO KEMPSTON STREET, TURN RIGHT INTO WILLSTEAD STREET, TURN LEFT INTO PRINCESS STREET, PROCEED STRAIGHT AND JOIN NEW MODDE ROAD, TURN LEFT INTO DAVEYTON ROAD, PROCEED STRAIGHT INTO HEALD STREET DROP OFF AND LOAD , PROCEED STRAIGHT INTO MATHEWSON STREET DROP OFF AND LOAD, PROCEED STRAIGHT INTO BRITS STREET DROP OFF AND LOAD, U-TURN AT MATHEWSON STREET, TURN LEFT INTO SEHOKO STREET DROP OFF AND LOAD, PROCEED STRAIGHT INTO THONGA STREET DROP OFF AND LOAD, TURN LEFT INTO DUNGENI STREET DROP OFF AND LOAD, U-TURN AT DUNGENI STREET, INTO EISELEN STREET DROP OFF AND LOAD AND RETURN BACK SAME ROUTE TO LAKESIDE TAXI RANK.
- 7.1.1.7. LAS VEGAS TAXI RANK (ETWATWA) (Origin), SPRINGS STATION MAIN TAXI RANK (Destination) -GPEMMBTA0124(1000PE1000OS00051000)FROM LASVEGAS TAXI RANK (ETHWATHWA) LOAD, TURN LEFT INTO EISELEN STREET, TURN RIGHT INTO R555, PROCEED STRAIGHT INTO PANSY STREET, PROCEED STRAIGHT INTO MAIN WELGEDACHT DROP OFF AND LOAD, TURN LEFT INTO R29 SPRINGS ROAD DROP OFF AND LOAD, TURN RIGHT INTO SECOND STREET DROP OFF AND LOAD, PROCEED STRAIGHT INTO SPRINGS STATION TAXI RANK DROP OFF AND LOAD AND RETURN BACK SAME ROUTE TO LASVEGAS TAXI RANK(ETHWATHWA).

- 7.1.1.8. DAVEYTON CENTRAL TAXI RANK (Origin), ATLASVILLE TAXI RANK (Destination) -GPEMMBTA0125(1000P81205LI00051002)FROM DAVEYTON CENTRAL TAXI RANK LOAD,PROCEED STRAIGHT INTO TURTON STREET,PROCEED STRAIGHT AND JOIN LURRIE ROAD,TURN LEFT INTO KERK STREET,TURN LEFT INTO R51 PAUL KRUGER ROAD,DROP OFF AND LOAD,TURN RIGHT INTO BEDFONTEIN ROAD DROP OFF AND LOAD,TURN RIGHT INTO N12,OFF RAMP AND TURN RIGHT INTO ATLAS ROAD DROP OFF AND LOAD ALONG THE ROUTE,TURN RIGHT INTO FINCH ROAD,TURN LEFT INTO ATLAS TAXI RANK DROP OFF AND LOAD AND RETURN BACK SAME ROUTE TO DAVEYTON CENTRAL TAXI RANK.
- 7.1.1.9. BENONI STATION TAXI RANK (Origin), OAKMOOR A (OAKMOOR STATION) (Destination) -GPEMMBTA0121(1000P11000J000050997)FROM BENONI STATION TAXI RANK LOAD,TURN LEFT INTO LURTON ROAD,TURN LEFT INTO LIVERPOOL ROAD, TURN RIGHT INTO HARPUR AVENUE,TURN LEFT INTO BUNYAN STREET, PROCEED STRAIGHT INTO GREAT NORTH ROAD,TURN RIGHT INTO HIGH ROAD,PROCEED STRAIGHT INTO R23,TURN RIGHT INTO WORTHS STREET,TURN LEFT INTO OAKMORE STATION TAXI RANK DROP OFF AND LOAD AND RETURN BACK SAME ROUTE TO BENONI STATION TAXI RANK.
- 7.1.1.1 DUNSWART STATION TAXI RANK (Origin), ATLAS TAXI RANK (Destination) -GPEMMBTA0123(1000P81000J400050998)FROM DUNSWART STATION TAXI RANK LOAD, TURN LEFT INTO COMMISIONER STREET, TURN RIGHT INTO MAIN REEF ROAD, TURN LEFT INTO EDWARD STREET DROP OFF AND LOAD, TURN RIGHT INTO SUNNYSIDE STREET DROP OFF AND LOAD, TURN RIGHT INTO LAKEFIELD ROAD DROP OFF AND LOAD, PROCEED STRAIGHT INTO MAIN REEF ROAD DROP OFF AND LOAD , TURN LEFT INTO FUELED STREET DROP OFF AND LOAD, PROCEED STRAIGHT INTO MERCURY STREET DROP OFF AND LOAD, PROCEED STRAIGHT INTO ATLAS TAXI RANK DROP OFF AND LOAD AND RETURN BACK SAME ROUTE TO DUNSWART STATION TAXI RANK.
- 7.1.1.1 ETWATWA EAST LASVEGAS TAXI RANK (Origin), BENONI TRAFFIC CIRCLE CORNER OF LIVERPOOL, BIRNMINGHAM & READING STREET (Destination) - GPEMMBTA0116(1000P81000XP00050977)FROM ETWATWA EAST LASVEGAS TAXI RANK LOAD,INTO EISELEN STREET,PROCEED STRAIGHT AND TURN RIGHT INTO MADIKIZELA STREET,TURN RIGHT INTO HOLLFONTEIN PROCEED STRAIGHT AND JOIN N12, OFF RAMP INTO SNAKE ROAD TURN RIGHT INTO NEW MODDER ROAD,PROCEED STRAIGHT AND JOIN AMPHILL ROAD DROP OFF AND LOAD, TURN LEFT INTO TOM JONES STREET DROP OFF AND LOAD,TURN RIGHT INTO HAPUR AVENUE DROP OFF AND LOAD, TURN LEFT INTO LIVERPOOL ROAD,TURN RIGHT INTO LURTON ROAD DROP OFF AND LOAD,TURN LEFT INTO BIRMINGHAM ROAD DROP OFF AND LOAD,PROCEED STRAIGHT INTO TRAFFIC CIRCLE AT BIRMINGHAM,LIVERPOOL AND READING DROP OFF AND LOAD AND RETURN BACK SAME ROUTE TO ETWATWA EAST LASVEGAS TAXI RANK.
- 7.1.1.1 DAVEYTON MAIN TAXI RANK (Origin), NORTHMEAD TAXI RANK (Destination) -GPEMMBTA0131(1205LB1000P500050976)FROM DAVEYTON TAXI RANK LOAD, PROCEED STRAIGHT INTO TURTON STREET, PROCEED STRAIGHT INTO LURRIE ROAD, TURN LEFT INTO KERK STREET, TURN LEFT INTO R51, TURN RIGHT INTO PUTFONTEIN ROAD, TURN RIGHT INTO N12, OFF RAMP INTO SNAKE ROAD, TURN RIGHT INTO PRETORIA ROAD, TURN LEFT INTO ELEVENTH STREET, TURN RIGHT INTO O'LERRYMEIL STREET, PROCEED STRAIGHT INTO STOCKROSS STREET, PROCEED STRAIGHT AND JOIN HANNEKOM STREET, PROCEED STRAIGHT INTO WEBB STREET DROP OFF AND LOAD, TURN RIGHT INTO GREAT NBORTH ROAD DROP OFF AND LOAD, TURN LEFT INTO HOSPITAL ROAD DROP OFF AND LOAD, TURN LEFT INTO NORTHMEAD TAXI RANK DROP OFF AND LOAD AND RETURN BACK SAME ROUTE TO DAVEYTON TAXI RANK.
- 7.1.1.1 DAVEYTON MAIN TAXI RANK (Origin), OAKMORE STATION TAXI RANK (Destination) -GPEMMBTA0118(1000J21000J300050980)FROM DAVEYTON MAIN TAXI RANK LOAD, TURN RIGHT INTO EISELEN STREET, PROCEED STRAIGHT INTO HEALD STREET, TURN RIGHT INTO KINGSWAY ROAD, TURN RIGHT INTO R51, TURN LEFT INTO SPRINGS ROAD, PROCEED STRAIGHT AND TURN RIGHT INTO PRETORIA ROAD, TURN LEFT INTO PUTFONTEIN ROAD, TURN RIGHT INTO R23, TURN RIGHT INTO OLD PRETORIA ROAD, TURN LEFT INTO OAKMOOR STATION TAXI RANK DROP OFF AND LOAD AND RETURN BACK SAME ROUTE TO DAVEYTON MAIN TAXI RANK.
- 7.1.1.1 BENONI STATION TAXI RANK (Origin), PRETORIA BOSMAN STATION TAXI RANK (Destination) -GPEMMBTA0114(1000P71000L810050975)FROM BENONI STATION TAXI RANK LOAD,PROCEED STRAIGHT INTO LURTON ROAD, TURN LEFT INTO LIVERPOOL STREET,TURN RIGHT INTO HARPUR AVENUE,TURN LEFT INTO BUNYAN STREET,PROCEED STRAIGHT AND JOIN GREAT NORTH ROAD,TURN RIGHT INTO HIGH ROAD,PROCEED STRAIGHT AND JOIN R25 (OLIFANTS ROAD) TURN RIGHT INTO FREEWAY R21,PROCEED STRAIGHT INTO MANDELA DRIVE ,TURN LEFT INTO BOSMAN STREET, PROCEED STRAIGHT INTO BOSMAN STATION TAXI RANK DROP OFF AND LOAD AND RETURN BACK SAME ROUTE TO BENONI TAXI RANK.
- 7.1.1.1 BENONI STATION TAXI RANK (Origin), DAVEYTON MAIN TAXI RANK (Destination) -GPEMMBTA0113(1000XP1001FJ10050974)FROM BENONI STATION TAXI RANK LOAD, TURN LEFT INTO LIVERPOOL ROAD, TURN RIGHT INTO HARPER AVENUE, TURN RIGHT INTO VOORTREKKER STREET, TURN LEFT INTO SNAKE ROAD, TURN RIGHT INTO MAIN REEF ROAD, TURN LEFT INTO DAVEYTON ROAD, PROCEED STRAIGHT AND JOIN HEALD STREET, PROCEED STRAIGHT INTO PHASWANE STREET DROP OFF AND LOAD, PROCEED STRAIGHT INTO NGOMANE STREET DROP OFF AND LOAD, PROCEED STRAIGHT INTO

DUNGENI STREET DROP OFF AND LOAD, PROCEED STRAIGHT INTO SEHOKO STREET DROP OFF AND LOAD,PROCEED STRAIGHT INTO MOCKE STREET DROP OFF AND LOAD, PROCEED STRAIGHT INTO RAMZA STREET DROP OFF AND LOAD,PROCEED STRAIGHT INTO ITHONGA STREET DROP OFF AND LOAD, PROCEED STRAIGHT INTO ISIGALO STREET DROP OFF AND LOAD, PROCEED STRAIGHT INTO GUMEDE STREET DROP OFF AND LOAD ,PROCEED STRAIGHT INTO TURTON STREET DROP OFF AND LOAD,PROCEED STRAIGHT INTO MOLOKO STREET DROP OFF AND LOAD,PROCEED STRAIGHT INTO EISELEN STREET DROP OFF AND LOAD,TURN LEFT INTO SEYISO STREET,TURN RIGHT INTO MOLOKO STREET ,TURN RIGHT INTO INAMA STREET,TURN LEFT INTO EISELEN STREET,PROCEED STRAIGHT INTO DAVEYTON MAIN TAXI RANK DROP OFF AND LOAD AND RETURN BACK SAME ROUTE TO BENONI STATION TAXI RANK.

- 7.1.1.1 DAVEYTON MAIN TAXI RANK (Origin), DUNSWART STATION TAXI RANK (Destination) -GPEMMBTA0112(1000XP1000P800050972)FROM DAVEYTON MAIN TAXI RANK LOAD,PROCEED STRAIGHT INTO EISELEN STREET,PROCEED STRAIGHT AND JOIN HEALD STREET,PROCEED STRAIGHT INTO DAVEYTON ROAD,TURN RIGHT INTO NEW MODDER ROAD,PROCEED STRAIGHT AND JOIN AMPHILL AVENUE,PROCEED STRAIGHT AND JOIN MAIN REEF ROAD,TURN LEFT INTO COMMISSIONER STREET,TURN RIGHT INTO DUNSWART TAXI RANK DROP OFF AND LOAD AND RETURN BACK SAME ROUTE TO DAVEYTON MAIN TAXI RANK.
- 7.1.1.1 BENONI MARKET TAXI RANK (Origin), MAMKELI STREET TEMPORARY ALLOCATED TAXI RANK (WATTVILLE) (Destination) - GPEMMBTA0115(1000XP1000P100050973)FROM BENONI MARKET TAXI RANK LOAD, TURN RIGHT INTO LURTON ROAD, TURN LEFT INTO BIRMINGHAM ROAD, TURN RIGHT INTO READING ROAD, PROCEED STRAIGHT AND JOIN MABUYA STREET DROP OFF AND LOAD, TURN LEFT INTO DUBE STREET DROP OFF AND LOAD, PROCEED STRAIGHT AND TURN RIGHT INTO XABA STREET DROP OFF AND LOAD, PROCEED STRAIGHT INTO MAMKELI STREET DROP OFF AND LOAD AND RETURN BACK SAME ROUTE TO BENONI MARKET TAXI RANK.
- 7.1.1.1 BARCELONA TAXI RANK (Origin), DUNSWART STATION TAXI RANK (Destination) -GPEMMBTA0111(1000P81000J100050971)FROM BARCELONA TAXI RANK LOAD, PROCEED STRAIGHT INTO ETWATWA WEST TAXI RANK LOAD,PROCEED STRAIGHT INTO KOPIE MOTEBANG AVENUE,TURN RIGHT INTO HOLLFONTEIN ROAD,TURN RIGHT INTO N12,OFF RAMP INTO ATLAS ROAD, TURN RIGHT INTO COMMISIONER STREET,PROCEED STRAIGHT INTO DUNSWARD STATION TAXI RANK DROP OFF AND LOAD AND RETURN BACK SAME ROUTE TO BARCELONA TAXI RANK.
- 7.1.1.1 LAKESIDE TAXI RANK (Lake Side Mall) (Origin), SEYISO & EISELEN STREET TEMPORARY ALLOCATED TAXI RANK (DAVEYTON) (Destination) - GPEMMBTA0103A4(1000P21000P800051271)FROM TEMPORARY ALLOCATED TAXI RANK NEXT TO LAKESIDE MALL LOAD,TURN LEFT INTO VOORTREKKER STREET,TURN LEFT INTO KEMPSTON STREET,TURN RIGHT INTO WILLSTEAD STREET,TURN LEFT INTO PRINCESS STREET,PROCEED STRAIGHT AND JOIN NEW MODDE ROAD,TURN LEFT INTO DAVEYTON ROAD,PROCEED STRAIGHT INTO HEALD STREET DROP OFF AND LOAD,PROCEED STRAIGHT AND JOIN EISELEN STREET,TURN LEFT INTO MOCKE STREET DROP OFF AND LOAD,PROCEED STRAIGHT AND TURN LEFT INTO EISELEN STREET,PROCEED STRAIGHT INTO SEYISO AND EISELEN TEMPORARY ALLOCATED TAXI RANK DROP OFF AND LOAD,AND RETURN BACK SAME ROUTE TO LAKESIDE TAXI RANK.
- 7.1.1.2 LAKESIDE TAXI RANK (Lake Side Mall) (Origin), SEYISO & EISELEN STREET TEMPORARY ALLOCATED TAXI RANK (DAVEYTON) (Destination) - GPEMMBTA0103A5(1000P21000P800051272)FROM TEMPORARY ALLOCATED TAXI RANK NEXT TO LAKESIDE MALL IN BENONI LOAD,TURN RIGHT INTO VOORTREKKER STREET,PROCEED STRAIGHT AND JOIN 7TH STREET,TURN RIGHT INTO 5TH STREEET,TURN LEFT INTO 2ND STREET DROP OFF AND LOAD,TURN RIGHT INTO ELEVENTH STREET DROP OFF AND LOAD,TURN LEFT INTO PRETORIA ROAD DROP OFF AND LOAD,TURN RIGHT INTO SPRINGS ROAD R51 DROP OFF AND LOAD,TURN RIGHT INTO CONCOURT STREET/SENTRAST STREET DROP OFF AND LOAD,TURN LEFT INTO TOTIUS STREET DROP OFF AND LOAD,TURN RIGHT AND JOIN SPRINGS ROAD DROP OFFAND LOAD,TURN RIGHT INTO KINGSWAY ROAD DROP OFF AND LOAD,TURN LEFT INTO HEALD STREET, DROP OFF AND LOAD AND PROCEED STRAIGHT INTO VARIOUS ALTERNATIVES,DROP OFF AND LOAD AND RETURN BACK TO LAKESIDE TAXI RANK.
- 7.1.1.2 LAKESIDE TAXI RANK (Lake Side Mall) (Origin), SEYISO & EISELEN STREET TEMPORARY ALLOCATED TAXI RANK (DAVEYTON) (Destination) - GPEMMBTA0103A2(1000P21000P800051268)FROM TEMPORARY ALLOCATED TAXI RANK NEXT TO LAKESIDE MALL IN BENONI LOAD, TURN LEFT INTO VOORTREKKER STREET, TURN LEFT INTO KEMPSTON STREET, TURN RIGHT INTO WILLSTEAD STREET, TURN LEFT INTO PRINCESS STREET, PROCEED STRAIGHT AND JOIN NEW MODDER ROAD, TURN LEFT INTO DAVEYTON ROAD, PROCEED STRAIGHT INTO HEALD STREET DROP OFF AND LOAD, PROCEED STRAIGHT INTO MATHEWSON STREET DROP OFF AND LOAD, TURN LEFT INTO PHASWANA STREET DROP OFF AND LOAD, PROCEED STRAIGHT AND TURN RIGHT INTO SEHOKO STREET DROP OFF AND LOAD, PROCEED STRAIGHT INTO THONGA STREET, DROP OFF AND LOAD, PROCEED STRAIGHT INTO RHAMZA STREET DROP OFF AND LOAD, PROCEED STRAIGHT AND TURN RIGHT INTO GUMEDE STREET DROP- OFF AND LOAD, TURN LEFT INTO MOCKE STREET DROP OFF AND LOAD, TURN LEFT INTO EISELEN STREET DROP-OFF AND LOAD, PROCEED STRAIGHT AND TURN RIGHT INTO EISELEN STREET DROP-OFF AND LOAD, PROCEED STRAIGHT INTO EISELEN STREET DROP OFF AND LOAD, TURN LEFT INTO PHASWANE STREET DROP OFF AND LOAD, PROCEED STRAIGHT AND TURN RIGHT INTO GUMEDE STREET DROP- OFF AND LOAD, TURN LEFT INTO MOCKE STREET DROP OFF AND LOAD, TURN LEFT INTO EISELEN STREET DROP-OFF AND LOAD, PROCEED STRAIGHT INTO EISELEN STREET TEMPORARY ALLOCATED TAXI RANK DROP OFF AND LOAD AND RETURN BACK SAME ROUTE TO LAKESIDE MALL TAXI RANK(BENONI).
- 7.1.1.2 LAKESIDE TAXI RANK (Lake Side Mall) (Origin), SEYISO & EISELEN STREET TEMPORARY ALLOCATED TAXI 322

RANK (DAVEYTON) (Destination) - GPEMMBTA0103A3(1000P21000P800051269)FROM TEMPORARY ALLOCATED TAXI RANK NEXT TO LAKESIDE MALL IN BENONI LOAD,TURN LEFT INTO VOORTREKKER STREET,TURN LEFT INTO KEMPSTON STREET,TURN RIGHT INTO WILLSTEAD STREET,TURN LEFT INTO PRINCESS STREET,PROCEED STRAIGHT AND JOIN NEW MODDER ROAD,TURN LEFT INTO DAVEYTON ROAD,PROCEED STRAIGHT INTO HEALD STREET DROP OFF AND LOAD,TURN LEFT INTO NGOMANI STREET DROP OFF AND LOAD,TUN RIGHT INTO SIGALO STREET DROP OFF AND LOAD,TURN RIGHT INTI GIJA STREET DROP-OFF AND LOAD,PROCEED STRAIGHT INTO HLAKWANE STREET DROP OFF AND LOAD,PROCEED STRAIGHT AND TURN LEFT INTO TUTON STREET DROP-OFF AND LOAD,PROCEED STRAIGHT INTO EISELEN DROP OFF AND LOAD,PROCEED STRAIGHT INTO EISELEN DROP OFF AND LOAD,PROCEED STRAIGHT INTO STREET DROP-OFF AND LOAD,PROCEED STRAIGHT INTO SEYISO AND EISELEN STREET TEMPORARY ALLCATED TAXI RANK DROP OFF AND LOAD AND RETURN BACK SAME ROUTE TO LAKESIDE MALL TAXI RANK(BENONI).

- 7.1.1.2 DAVEYTON MAIN TAXI RANK (Origin), APEX-INDUSTRIES TAXI RANK (Destination) -GPEMMBTA0130(1000J11000P500051009)FROM DAVEYTON TAXI RANK LOAD, TURN RIGHT INTO EISELEN STREET, PROCEED STRAIGHT INTO HEALD STREET, PROCEED STRAIGHT INTO DAVEYTON ROAD, TURN LEFT INTO MAIN REEF ROAD, TURN RIGHT INTO APEX ROAD DROP OFF AND LOAD, TURN LEFT INTO DE TROIT ROAD, TURN RIGHT INTO APEX STREET, IN APEX INDUSTRIES DROP OFF AND LOAD AND RETURN BACK SAME ROUTE TO DAVEYTON TAXI RANK.
- 7.1.1.2 LAKESIDE TAXI RANK (Lake Side Mall) (Origin), SEYISO & EISELEN STREET TEMPORARY ALLOCATED TAXI RANK (DAVEYTON) (Destination) - GPEMMBTA0103A1(1000P21000P800051265)FROM TEMPORARY ALLOCATED TAXI RANK NEXT TO LAKESIDE MALL IN BENONI LOAD,TURN LEFT INTO VOORTREKKER STREET,TURN LEFT INTO KEMPSTON STREET,TURN RIGHT INTO WILLSTEAD STREET,TURN LEFT INTO PRINCESS STREET,PROCEED STRAIGHT AND JOIN NEW MODDER ROAD,TURN LEFT INTO DAVEYTON ROAD,PROCEED STRAIGHT INTO HEALD STREET DROP OFF AND LOAD ,PROCEED STRAIGHT INTO MATHEWSON STREET DROP OFF AND LOAD,PROCEED STRAIGHT INTO BRITS STREET DROP OFF AND LOAD,U-TURN AT MATHEWSON STREET,TURN LEFT INTO SEHOKO STREET DROP OFF AND LOAD,PROCEED STRAIGHT INTO THONGA STREET DROP OFF AND LOAD, TURN LEFT INTO DUNGENI STREET DROP OFF AND LOAD,U-TURN AT DUNGENI STREET, INTO EISELEN STREET TEMPORARY ALLOCATED TAXI RANK DROP OFF AND LOAD,U-TURN AT DUNGENI STREET, INTO EISELEN STREET TEMPORARY ALLOCATED TAXI RANK DROP OFF AND LOAD AND RETURN BACK SAME ROUTE TO LAKESIDE TAXI RANK.
- 7.1.1.2 BENONI STATION TAXI RANK (Origin), KEMPTON PARK STATION TAXI RANK (Destination) -GPEMMBTA0128(1000J41000P800051006)FROM BENONI STATION TAXI RANK LOAD,TURN LEFT INTO LURTON ROAD,TURN LEFT INTO LIVERPOOL ROAD,TURN RIGHT INTO HAPUR AVENUE,TURN LEFT INTO BUNYAN STREET ,PROCEED STRAIGHT INTO GREAT NORTH ROAD, POMONA M32,TURN LEFT INTO ALBERTROSS ROAD,TURN RIGHT INTO LANGHOVEN STREET,TURN LEFT INTO CENTRAL AVENUE, TURN LEFT INTO PRETORIA ROAD,TURN RIGHT INTO KEPMTON PARK STATION TAXI RANK DROP OFF AND LOAD AND RETURN BACK SAME ROUTE TO BENONI STATION TAXI RANK.
- 7.1.1.2 BENONI STATION TAXI RANK (Origin), OAKMORE STATION TAXI RANK (Destination) -GPEMMBTA0129(1000P81000OS00051007)FROM BENONI STATION TAXI RANK LOAD,TURN LEFT INTO LURTON ROAD,TURN LEFT INTO LIVERPOOL ROAD, TURN RIGHT INTO HARPUR AVENUE,TURN LEFT INTO BUNYAN STREET, PROCEED STRAIGHT INTO GREAT NORTH ROAD,TURN RIGHT INTO HIGH ROAD,PROCEED STRAIGHT INTO R23,TURN RIGHT INTO WORTHS STREET,TURN LEFT INTO OAKMORE STATION TAXI RANK DROP OFF AND LOAD AND RETURN BACK SAME ROUTE TO BENONI STATION TAXI RANK.
- 7.1.1.2 LAS VEGAS TAXI RANK (ETWATWA) (Origin), ATLASVILLE TAXI RANK (Destination) -GPEMMBTA0126(1000PE1205LI00051004)FROM LASVEGAS TAXI RANK(ETWATWA) LOAD,TURN LEFT INTO EISELEN STREET,TURN RIGHT INTO MADIKIZELA STREET,TURN RIGHT INTO HOLLFONTEIN ROAD,TURN RIGHT INTO N12,OFF RAMP AND TURN RIGHT INTO ATLAS ROAD DROP OFF AND LOAD,TURN RIGHT INTO FINCH ROAD,TURN LEFT INTO FINCH ROAD DROP OFF AND LOAD AND RETURN BACK SAME ROUTE TO ETWATWA TAXI RANK (ETWATWA).
- 7.1.1.2 BENONI STATION TAXI RANK (Origin), BARCELONA TAXI RANK (Destination) -GPEMMBTA0127(1000P81000PM10051005)FROM BENONI STATION TAXI RANK LOAD, TURN LEFT INTO LURTON ROAD, TURN LEFT INTO LIVERPOOL ROAD, TURN RIGHT INTO HAPUR AVENUE, TURN LEFT INTO BUNYAN STREET, TURN RIGHT INTO N12, OFF-RAMP AND TURN LEFT INTO PUTFONTEIN ROAD DROP OFF AND LOAD, TURN LEFT INTO R51 DROP OFF AND LOAD, PROCEED STRAIGHT INTO DURANT ROAD DROP OFF AND LOAD, PROCEED STRAIGHT INTO MORGAN TEBATABA ROAD DROP OFF AND LOAD, PROCEED STRAIGHT INTO BARCELONA TAXI RANK DROP OFF AND LOAD AND RETURN BACK SAME ROUTE TO BENONI STATION TAXI RANK,
- 7.1.1.2 SEYISO & EISELEN STREET TEMPORARY ALLOCATED TAXI RANK (DAVEYTON) (Origin), BENONI TRAFFIC CIRCLE CORNER OF LIVERPOOL, BIRNMINGHAM & READING STREET (Destination) GPEMMBTA0104(1000P81000XP00051273)FROM SEYISO & EISELEN TEMPORARY ALLOCATED TAXI RANK LOAD, TURN RIGHT INTO MOCKE STREET, TURN RIGHT5 INTO EISELEN STREET, PROCEED STRAIGHT INTO HEALD STREET, PROCEED STRAIGHT INTO DAVEYTON ROAD, TURN RIGHT INTO NEW MODDER ROAD, TURN RIGHT INTO AMPHILL AVENUE DROP OFF AND LOAD ALONG THE ROUTE, PROCEED STRAIGHT INTO KIMBOLTON ROAD DROP OFF ANHD LOAD ALONG THE ROUTE, PROCEED STRAIGHT INTO LIVERPOOL ROAD, TURN RIGHT INTO LUTON ROAD DROP OFF AN DLOAD ALONG THE ROUTE, PROCEED STRAIGHT AND

TURN LEFT INTO BIRMINGHAM ROAD DROP OFF AND LOAD ,PROCEED STRAIGHT INTO TRAFRIC CIRCLE CORNER OF LIVERPOOL,BIRMINGHSAM AND READING STREET DROP OFF AND LOAD AND RETRUN BACK SAME ROUTE TO SEYISO & EISELEN TEMPORARY ALLOCATED TAXI RANK. ORIGIN & DESTINATION VISA VERSA???????

- 7.1.1.3 ETWATWA EAST LASVEGAS TAXI RANK (Origin), HOSPITAL ROAD TAXI RANK (FARAMEYER) (Destination) -GPEMMBTA0105(1001JI1000KP00051274)FROM ETWATWA EAST LASVEGAS TAXI RANK LOAD,PROCEED STRAIGHT EISELEN STREET,TURN RIGHT INTO MADIKIZELA STREET ,PROCEED STRAIGHT AND TURN RIGHT INTO HOLLFONTEIN ROAD,TURN RIGHT INTO N12,OFF RAMP INTO TOM JONES,TURN RIGHT INTO GREAT NORTH ROAD,TURN LEFT INTO MAIN STREET,TURN RIGHT INTO BAYLEY STREET,PROCEED STRAIGHT INTO SOUTH STREET,PROCEED STRAIGHT INTO KEI ROAD,TURN LEFT INTO HOSPITAL ROAD TAXI RANK DROP OFF AND LOAD AND RETURN BACK SAME ROUTE TO THWATHWA EAST LASVEGAS TAXI RANK.
- 7.1.1.3 BARCELONA TAXI RANK & ETWATWA WEST TAXI RANK (Origin), HOSPITAL ROAD TAXI RANK (FARAMEYER) (Destination) - GPEMMBTA0105A1(1000PD1000KP00051275)FROM BARCELONA TAXI RANK LOAD,PROCEED STRAIGHT INTO ETWATWA WEST TAXI RANK LOAD,PROCEED STRAIGHT INTO KOPIE MOTEBANG AVENUE,TURN RIGHT INTO HOLLFONTEIN ROAD,TURN RIGHT INTO N12,OFF RAMP INTO TOM JONES,TURN RIGHT INTO GREAT NORTH ROAD,TURN LEFT INTO MAIN STREET,TURN RIGHT INTO BAYLEY STREET,PROCEED STRAIGHT INTO SOUTHY STREET,PROCEED STRAIGHT INTO KEI ROAD,TURN LEFT INTO HOSPITAL ROAD TAXI RANK DROP OFF AND LOAD AND RETURN BACK SAME ROUTE TO THWATHWA EAST LASVEGAS TAXI RANK.
- 7.1.1.3 ETWATWA EAST LASVEGAS TAXI RANK (Origin), HOSPITAL ROAD TAXI RANK (NORTHMEAD) (Destination) -GPEMMBTA0106(1001JI1000KP00051276)FROM ETWATWA EAST LASVEGAS TAXI RANK LOAD,PROCEED STRAIGHT INTO EISELEN STREET, TURN RIGHT INTO MADIKIZELA STREET,TURN RIGHT INTO HOLLFONTEIN ROAD TURN RIGHT INTO N12,OFF RAMP INTO SNAKE ROAD ,TURN RIGHT INTO PRETORIA ROAD,TURN LEFT INTO 11TH STREET,TURN RIGHT INTO O'LLERYMEIL STREET DROP- OFF AND LOAD,PROCEED STRAIGHT INTO STOCKROS STREET,DROP OFF AND LOAD,PROCEED STRAIGHT INTO HANNEKOM STREET DROP OFF AND LOAD ALONG THE ROUTE,PROCEED STRAIGHT INTO OAKS STREET DROP OFF AND LOAD ALONG THE ROUTE,PROCEED STRAIGHT INTO GREAT NORTH ROAD DROP OFF ALONG THE ROUTE,PROCEED STRAIGHT INTO HOSPITAL ROAD DROP OFF,PROCEED STRAIGHT INTO WEBB STREET DROP OFF,PROCEED STRAIGHT INTO HOSPITAL ROAD TAXI RANK DROP OFF AND LOAD AND RETURN BACK SAME ROUTE TO ETWATWA EAST LASVEGAS TAXI RANK.
- 7.1.1.3 ETWATWA WEST TAXI RANK (Origin), HOSPITAL ROAD TAXI RANK (NORTHMEAD) (Destination) -GPEMMBTA0106A1(1001JI1000KP00051277)FROM BARCELONA TAXI RANK LOAD,PROCEED STRAIGHT INTO ETWATWA WEST TAXI RANK LOAD,PROCEED STRAIGHT INTO KOPIE MOTEBANG AVENUE,TURN RIGHT INTO HOLLFONTEIN ROAD,TURN RIGHT INTO N12,OFF RAMP INTO SNAKE ROAD,TURN RIGHT INTO PRETORIA ROAD,TURN LEFT INTO 11TH STREET,TURN RIGHT INTO O'LLERYMEIL STREET DROP- OFF AND LOAD,PROCEED STRAIGHT INTO STOCKROS STREET,DROP OFF AND LOAD,PROCEED STRAIGHT INTO HANNEKOM STREET DROP OFF AND LOAD ALONG THE ROUTE,PROCEED STRAIGHT INTO OAKS STREET DROP OFF AND LOAD ALONG THE ROUTE,PROCEED STRAIGHT INTO OAKS STREET ALONG THE ROUTE,PROCEED STRAIGHT INTO HOSPITAL ROAD DROP OFF,PROCEED STRAIGHT INTO WEBB STREET DROP OFF,PROCEED STRAIGHT INTO HOSPITAL ROAD TAXI RANK DROP OFF AND LOAD AND RETURN BACK SAME ROUTE TO ETWATWA WEST TAXI RANK.
- 7.1.1.3 ETWATWA EAST LASVEGAS TAXI RANK (Origin), DUNSWART STATION TAXI RANK (Destination) -GPEMMBTA0107(1001JI1000J200051278)FROM ETWATWA EAST LASVEGAS TAXI RANK LOAD,PROCEED STRAIGHT INTO EISELEN STREET,TURN RIGHT INTO MADIKIZELA STREET ,PROCEED STRAIGHT AND TURN RIGHT INTO HOLLFONTEIN ROAD,TURN RIGHT INTO N12,OFF RAMP INTO ATLAS ROAD,TURN RIGHT INTO COMMISIONER STREET,PROCEED STRAIGHT INTO DUNSWARD STATION TAXI RANK DROP OFF AND LOAD AND RETURN BACK SAME ROUTE TO THWATHWA EAST LASVEGAS TAXI RANK.
- 7.1.1.3 ETWATWA WEST TAXI RANK (Origin), DUNSWART STATION TAXI RANK (Destination) -GPEMMBTA0107A1(1001JI1000J300051279)FROM BARCELONA TAXI RANK LOAD,PROCEED STRAIGHT INTO TWATWA WEST TAXI RANK LOAD,PROCEED STRAIGHT INTO KOPIE MOTEBANG AVENUE,TURN RIGHT INTO HOLLFONTEIN ROAD,TURN RIGHT INTO N12,OFF RAMP INTO ATLAS ROAD, TURN RIGHT INTO COMMISIONER STREET,PROCEED STRAIGHT INTO DUNSWARD STATION TAXI RANK DROP OFF AND LOAD AND RETURN BACK SAME ROUTE TO TWATWA WEST TAXI RANK.
- 7.1.1.3 DAVEYTON CENTRAL TAXI RANK (Origin), FARAMEYER HOSPITAL ROAD TAXI RANK (Destination) -GPEMMBTA0108(1000P81000KP00051280)FROM DAVEYTON CENTRAL TAXI RANK LOAD, PROCEED STRAIGHT INTO TURTON STREET, PROCEED STRAIGHT AND JOIN LURRIE ROAD, TURN LEFT INTO KERK STREET, PROCEED STRAIGHT INTO KINGSWAY ROAD, TURN RIGHT INTO PUTFONTEIN, PROCEED STRAIGHT INTO N12, TURN LEFT INTO TOM JONES STREET, TURN RIGHT INTO GREAT NORTH ROAD, TURN LEFT INTO MAIN ROAD, TURN RIGHT INTO BAILEY ROAD, PROCEED STRAIGHT AND JOIN MERCURY STREET, TURN RIGHT INTO SOUTHY STREET, PROCEED STRAIGHT INTO KEI STREET, PROCEED STRAIGHT INTO HOSPITAL ROAD TURN LEFT INTO HOSPITAL TAXI RANK DROP OFF AND LOAD AND RETURN BACK SAME ROUTE TO DAVEYTON CENTRAL TAXI RANK.

- 7.1.1.3 LAKESIDE TAXI RANK (Lake Side Mall) (Origin), NORTHMEAD TAXI RANK (Destination) -GPEMMBTA0109(1000P21000J400051281)FROM BENONI LAKESIDE TAXI RANK LOAD, PROCEED STRAIGHT INTO KEMPSTON STREET, TURN RIGHT INTO VOORTREKKER STREET, PROCEED STRAIGHT AND JOIN SEVENTH STREET, TURN RIGHT INTO WEBB STREET, PROCEED STRAIGHT AND JOIN HANNEKOM STREET, TURN LEFT INTO OAK STREET, PROCEED STRAIGHT AND JOIN BENONI ROAD, TURN RIGHT INTO QUEENSBERRY STREET DROP OFF AND LOAD, TURN LEFT AND TURN RIGHT INTO HIGH ROAD, PROCEED STRAIGHT INTO GREAT NORTH ROAD DROP OFF AND LOAD, TURN RIGHT INTO BAILEY STREET DROP OFF AND LOAD, PROCEED STRAIGHT INTO STOCKROSS STREET, PROCEED STRAIGHT INTO SOUTHY STREET DROP OFF AND LOAD, PROCEED STRAIGHT INTO MAIN ROAD, PROCEED STRAIGHT INTO NORTHMEAD TAXI RANK DROP OFF AND LOAD AND RETURN BACK SAME ROUTE BACK TO BENONI LAKESIDE TAXI RANK.
- 7.1.1.3 LAKESIDE TAXI RANK (Lake Side Mall) (Origin), FOURWAY STOP BP GARAGE TEMPORARY ALLOCATED TAXI RANK (BAPSFONTEIN) (Destination) - GPEMMBTA0110(1000P21000P800051282)FROM BENONI LAKESIDE TAXI RANK LOAD, TURN RIGHT INTO VOORTREKKER STREET, PROCEED AND JOIN SEVENTH STREET, TURN RIGHT INTO FIFTH STREET, TURN LEFT INTO PRETORIA ROAD, PROCEED STRAIGHT INTO BAPSFONTEIN FOURWAY STOP BP GARAGE TEMPORARY ALLOCATED TAXI RANK DROP OFF AND LOAD AND RETURN BACK SAME ROUTE TO BENONI LAKESIDE TAXI RANK.
- 7.1.1.3 ETWATWA WEST TAXI RANK (Origin), BENONI TRAFFIC CIRCLE CORNER OF LIVERPOOL, BIRNMINGHAM & READING STREET (Destination) GPEMMBTA0116A1(1001JI1000XP00051288)FROM BARCELONA TAXI RANK LOAD,PROCEED STRAIGHT INTO ETWATWA WEST TAXI RANK LOAD,PROCEED STRAIGHT INTO KOPIE MOTEBANG AVENUE,TURN RIGHT INTO HOLLFONTEIN ROAD,TURN RIGHT INTO N12,OFF RAMP INTO TOM JONES,TURN RIGHT INTO HARPUR STREET DROP OFF AND LOAD,TURN LEFT INTO LIVERPOOL STREET DROP OFF AND LOAD ,TURN LEFT INTO BIRMINGHAM ROAD DROP OFF AND LOAD,PROCEED STRAIGHT INTO BIRMINGHAM ROAD DROP OFF AND LOAD,PROCEED STRAIGHT INTO TRAFFIC CIRCLE AT BIRMINGHAM,LIVERPOOL AND READING STREET DROP OFF AND LOAD AND RETURN BACK SAME ROUTE TO ETWATWA WEST TAXI RANK.
- 7.1.1.4 ETWATWA WEST TAXI RANK (Origin), BENONI TRAFFIC CIRCLE CORNER OF LIVERPOOL, BIRNMINGHAM & READING STREET (Destination) GPEMMBTA0116A2(1001JI1000XP00051289)FROM BARCELONA TAXI RANK LOAD,PROCEED STRAIGHT INTO ETWATWA WEST TAXI RANK LOAD,PROCEED STRAIGHT INTO KOPIE MOTEBANG AVENUE,TURN RIGHT INTO HOLLFONTEIN ROAD,TURN RIGHT INTO N12,OFF RAMP INTO SNAKE ROAD,TURN RIGHT INTO NEW MODDER ROAD,PROCEED STRAIGHT AND JOIN AMPHILL ROAD DROP OFF AND LOAD, TURN LEFT INTO KIMBOLTON ROAD DROP OFF AND LOAD,PROCEED STRAIGHT AND JOIN LIVERPOOL ROAD,TURN RIGHT INTO LURTON ROAD DROP OFF AND LOAD,TURN LEFT INTO BIRMINGHAM ROAD DROP OFF AND LOAD,ROCEED STRAIGHT INTO BIRMINGHAM ROAD DROP OFF AND LOAD,ROCEED STRAIGHT INTO BIRMINGHAM ROAD DROP OFF AND LOAD,ROCEED STRAIGHT INTO TRAFFIC CIRCLE AT BIRMINGHAM,LIVERPOOL AND READING STREET DROP OFF AND LOAD AND RETURN BACK SAME ROUTE TO ETWATWA WEST TAXI RANK.
- 7.1.1.4 LAS VEGAS TAXI RANK (ETWATWA) (Origin), ATLAS TAXI RANK (Destination) -GPEMMBTA0135(1000PE1205LI00051298)FROM LASVEGAS TAXI RANK(ETWATWA) LOAD, TURN LEFT INTO EISELEN STREET, TURN RIGHT INTO MADIKIZELA STREET, TURN RIGHT INTO HOLLFONTEIN ROAD, TURN RIGHT INTO N12, OFF RAMP AND TURN RIGHT INTO ATLAS ROAD DROP OFF AND LOAD, TURN RIGHT INTO FINCH ROAD, TURN LEFT INTO FINCH ROADAT ATLAS TAXI RANK DROP OFF AND LOAD AND RETURN BACK SAME ROUTE TO LASVEGAS TAXI RANK(ETWATWA).
- 7.1.1.4 DAVEYTON MAIN TAXI RANK (Origin), MAMELODI DENNEBOOM TAXI RANK (Destination) -GPEMMBTA0136(1000P81000PM10051299)FROM DAVEYTON MAIN TAXI RANK LOAD, TURN LEFT INTO EISELEN STREET, TURN LEFT INTO TURTON STREET PROCEED STRAIGHT AND JOIN LURRIE ROAD, TURN RIGHT INTO KERK STREET, TURN LEFT INTO GELDENHUIS ROAD, TURN RIGHT INTO R25 BAPSFONTEIN ROAD, TURN LEFT INTO WAPADRAND LYNWOOD ROAD, PROCEED STRAIGHT INTO SIMON VERMOOD ROAD, TURN RIGHT INTO WATLOO ROAD TURN RIGHT INTO TSAMAYA ROAD, TURN RIGHT INTO MAMELODI DENNEBOOM TAXI RANK DROP 0FF AND LOAD AND RETURN BACK SAME TO DAVEYTON MAIN TAXI RANK.
- 7.1.1.4 NORTHMEAD MALL TAXI RANK (Origin), DAVEYTON MAIN TAXI RANK (Destination) -GPEMMBTA0139(1000J41000P800051300)FROM NORTHMEAD MALL TAXI RANK LOAD, PROCEED STRAIGHT INTO SECOND STREET, TURN LEFT INTO FIFTH STREET, TURN RIGHT INTO SNAKE ROAD, TURN LEFT INTO N12, OFF-RAMP AND TURN LEFT INTO R51 PAUL KRUGER ROAD, TURN RIGHT INTO KINGSWAY ROAD, TURN LEFT INTO HEALD ROAD DROP OFF AND LOAD, TURN LEFT INTO PASWANE STREET DROP OFF AND LOAD, TURN LEFT INTO NGOMANE STREET DROP OFF AND LOAD TURN RIGHT INTO SEHOKO STREET DROP OFF AND LOAD.PROCEED STRAIGHT INTO SIGALO STREET DROP OFF AND LOAD ALONG THE ROUTE, PROCEED STRAIGHT INTO TONGA STREET DROP 0FF ALONG THE ROUTE , PROCEED STRAIGHT INTO RAMZA STREET DROP OFF AND LOAD ALONG THE ROUTE, PROCEED STRAIGHT INTO DUNGENI STREET DROP OFF AND LOAD ALONG THE ROUTE, TURN RIGHT INTO GUMEDE STREETDROP OFF AND LOAD ALONG THE ROUTE, PROCEED STRAIGHT INTO TURTON STREET DROP OFF AND LOAD, PROCEED STRAIGHT INTO MOCKE STREET DROP OFF AND LOAD ALONG THE ROUTE, PROCEED STRAIGHT INTO EISELEN STREET DROP OFF AND LOAD, TURN RIGHT INTO SEYISO STREET DROP OFF AND LOAD, TURN RIGHT INTO MOLOKO STREET DROP OFF AND LOAD, TURN RIGHT INTO INAMA STREET DROP OFF AND LOAD, TURN LEFT INTO EISELEN STREET DROP OFF AND LOAD ALONG THE ROUTE, PROCEED STRAIGHT INTO DAVEYTON MAIN TAXI RANK DROP OFF AND LOAD 325

AND RETURN BACK SAME ROUTE TO NORTHMEAD MALL TAXI RANK.

- 7.1.1.4 DAVEYTON MAIN TAXI RANK (Origin), SPRINGS STATION MAIN TAXI RANK (Destination) -GPEMMBTA0142(1000P81000OS00051301)FROM DAVEYTON STATION TAXI RANK LOAD,TURN RIGHT INTO EISELEN STREET, PROCEED STRAIGHT INTO HEALD ROAD,TURN RIGHT INTO KINGSWAY ROAD,TURN LEFT INTO R51 PAUL KRUGER ROAD,TURN LEFT INTO FOURTH AVENUE DROP OFF AND LOAD,TURN RIGHT INTO FIRST AVENUE DROP OFF AND LOAD,TURN LEFT INTO FIRST STREET DROP OFF AND LOAD,PROCEED STRAIGHT INTO SPRINGS STATION TAXI RANK DROP OFF AND LOAD AND RETURN BACK SAME ROUTE TO DAVEYTON MAIN TAXI RANK.
- 7.1.1.4 DUNSWART STATION TAXI RANK (Origin), KINGSWAY TAXI RANK (Destination) -GPEMMBTA0151(1000J31000P500051302)FROM DUNSWART STATION TAXI RANK LOAD, TURN LEFT INTO LINCOLN STREET, TURN RIGHT INTO BENLEY STREET, TURN LEFT INTO READING ROAD, TURN LEFT INTO LANCASTER STREET, TURN LEFT INTO R23, TURN RIGHT INTO MAIN REEF ROAD, TURN LEFT INTO R29, TURN LEFT INTO R51, DROP OFF AND LOAD, TURN LEFT INTO KINGSWAY TAXI RANK DROP OFF LOAD AND RETURN BACK SAME ROUTE TO DUNSWART STATION TAXI RANK.
- 7.1.1.4 ACTONVILLE CIRCLE TAXI RANK (Origin), KINGSWAY TAXI RANK (Destination) -GPEMMBTA0153(1000BW1000P500051303)FROM ACTONVILLE CIRCLE TAXI RANK LOAD,PROCEED STRAIGHT INTO READING ROAD,TURN LEFT INTO LANCASTER ROAD,TURN LEFT INTO R23,TURN RTGHT INTO MAIN REEF ROAD,TURN LOEFT INTO R29,TURN LEFT INTO R51, DROP OFF AND LOAD,TURN LEFT INTO KINGSWAY TAXI RANK DROP OFF AND LOAD AND RETURN BACK SAME ROUTE TO ACTONVILLE CIRCLE TAXI RANK.
- 7.1.1.4 MAHAMBA TAXI RANK (Origin), KINGSWAY TAXI RANK (Destination) -GPEMMBTA0154(1000BX1000P500051304)FROM APEX INDUSTRIAL TEMPORARY ALLOCATED TAXI RANK LOAD, PROCEED STRAIGHT INTO APEX STREET, TURN RIGHT INTO DE TROIT ROAD, PROCEED STRAIGHT INTO APEX ROAD, TURN LEFT INTO MAIN REEF ROAD, TURN RIGHT INTO R29, TURN LEFT INTO R51 DROP OFF AND LOAD, TURN LEFT INTO KINGSWAY TAXI RANK DROP OFF AND LOAD AND RETURN BACK SAME ROUTE TO APEX INDUSTRIAL TEMPORARY ALLOCATED TAXI RANK.,
- 7.1.1.4 BARCELONA TAXI RANK (Origin), RYNFIELD TEMPORARY ALLOCATED TAXI RANK (Destination) -GPEMMBTA0155(1000PD1203E900051305)FROM BARCELONA TAXI RANK LOAD,PROCEED STRAIGHT INTO MORGAN MTEBATEBA ROAD,PROCEED STRAIGHT INTO DURANT ROAD, PROCEED STRAIGHT INTO SPRINGS ROAD DROP OFF AND LOAD,TURN LEFT INTO PRETORIA ROAD DROP OFF AND LOAD,PROCEED STRAIGHT INTO HASSIE PARK IN RYNFIELD DROP OFF AND LOAD AND RETURN BACK SAME ROUTE TO BARCELONA TAXI RANK.
- 7.1.1.4 DAVEYTON MAIN TAXI RANK (Origin), PRETORIA LONG DISTANCE TAX RANK (Destination) -GPEMMBTA0156(1000P81001FJ10051306)FROM DAVEYTON TAXI RANK LOAD,PROCEED STRAIGHT INTO EISELEN STREET,TURN LEFT INTO TURTON STREET,PROCEED STRAIGHT INTO LURRIE ROAD,TURN RIGHT INTO KERK STREET,TURN LEFT INTO GELDENHUIS STREET R32,PROCEED STRAIGHT INTO BIRCH ROAD,PROCEED STRAIGHT AND JOIN ELMA ROAD,PROCEED STRAIGHT AND JOIN THIRD STREET,TURN RIGHT INTO R23,TURN RIGHT INTO R21,PROCEED STRAIGHT INTO MANDELA DRIVE,TURN LEFT INTO BOSMAN STREET,PROCEED STRAIGHT INTO PRETORIA LONG DISTANCE TAXI RANK DROP OFF AND LOAD,AND RETURN BACK SAME ROUTE TO DAVEYTON TAXI RANK.
- 7.1.1.5 DAVEYTON CENTRAL TAXI RANK (Origin), ETWATWA EAST LASVEGAS TAXI RANK (Destination) -GPEMMBTA0158(1000P61001JI00051307)FROM DAVEYTON MAIN TAXI RANK LOAD, TURN LEFT INTO EISELEN STREET,TURN RIGHT INTO EISELEN STREET,TURN LEFT INTO KOPPIE MOTIBANG STREET DROP OFF AND LOAD,PROCEED STRAIGHT INTO LONDON CITY STREET DROP OFF AND LOAD,TURN LEFT INTO NGUNGUNYANE STREET DROP OFF AND LOD,TURN RIGHT ITO EMPILWENI STREET DROP OFF AND LOAD,PROCEED STRAIGHT INTO STATION STREET DROP OFF AND LOAD,TURN LEFT INTO EISELEN STREET DROP OFF AND LOAD,TURN LEFT INTO CHRIS HANI DRIVE DROP OFF AND LOAD, TURN RIGHT INTO MADIKIZELA ROAD DROP OFF AND LOAD,TURN RIGHT INTO GUINEA FOUL STREET DROP OFF AND LOAD,PROCEED STRAIGHT INTO MAIN STREET DROP OFF AND LOAD,TURN LEFT INTO EISELEN STREET DROP OFF AND LOAD TURN RIGHT INTO CHRIS HANI DRIVE DROP OFF AND LOAD, TURN RIGHT INTO MADIKIZELA ROAD DROP OFF AND LOAD,TURN RIGHT INTO GUINEA FOUL STREET DROP OFF AND LOAD,PROCEED STRAIGHT INTO MAIN STREET DROP OFF AND LOAD,TURN LEFT INTO EISELEN STREET DROP OFF AND LOAD TURN RIGHT INTO ETWATWA EAST (LASVEGAS) TAXI RANK DROP OFF AND LOAD AND RETURN BACK SAME ROUTE TO DAVEYTON MAIN TAXI RANK.
- 7.1.1.5 Daveyton Central (Daveyton Central) (Origin), Umtata Main Rank (Destination) -GPEMM(BTALD)0120(1000P830014B10198779)FROM DAVEYTON CBD TAXI RANK LOAD, TURN RIGHT INTO EISELEN STREET, PROCEED STRAIGHT INTO HEALD STREET, TURN RIGHT INTO KINGSWAY ROAD, TURN LEFT INTO PAUL KRUGER ROAD R51, TURN RIGHT INTO N12, TURN LEFT INTO N1, TURN RIGHT INTO 12, PROCEED STRAIGHT AND PASS THE FOLLOWING TOWNS SASOL, KROONSTAD, VENTERSBURG,WYNBURG,BLOEMFONTEIN, RIEDERSBURG,SMITHFIELD,ROUXVILLE,PROCEED STRAIGHT INTO ALIWAL NORTH, DROP OFF,PROCEED STRAIGHT INTO JAMESTOWN DROP OFF,PROCEED STRAIGHT INTO DODRECHT DROP OFF,PROCEED STRAIGHT INTO INDWE DROP OFF, PROCEED STRAIGHT INTO ELLIOT DROP OFF, PROCEED STRAIGHT INTO CALA DROP OFF,PROCEED STRIAGHT INTO ENGCOBO, DROP OFF,PROCEED STRAIGHT INTO UMTATA EAGLES TEMPORARY ALLOCATED TAXI RANK, DROP OFF AND LOD 326

# AND RETURN BACK SAME ROUTE TO DAVEYTON CBD TAXI RANK.

- 7.1.1.5 Daveyton Central (Daveyton Central) (Origin), Umtata Main Rank (Destination) -GPEMM(BTALD)0120A1(1000P830014B10198780)FROM DAVEYTON CBD TAXI RANK LOAD, TURN RIGHT INTO EISELEN STREET, PROCEED STRAIGHT INTO HEADLD STREET, TURN RIGHT INTO KINGSWAY ROAD, TURN LEFT INTO PAUL KRUGER ROAD R51, TURN RIGHT INTO N12, PROCEED STRAIGHT AND PASS HEIDELBURG, VILLIERS, WARDEN , HARRY SMITH, ESCOURT, MOOI RIVER , HOWICK, OFF RAMP INTO R99, TURN RIGHT INTO PIETERMARITZBURG, PROCEED STRAIGHT AMND PASS THE FOLLWING TOWNS RICHMOND, IXOPO, DROP OFF, PROCEED STRAIGHT AINOT UM, ZIMKHULU TAXI RANK DROP OFF, PROCEED STRAIGHT INTO KOKSTAD, DROP OFF, PROCEED STRAIGHT INTO MOUNT AYLIFF, DROP OFF, PROCEED STRAIGHT INTO MOUNT FRERE, DROP OFF, PROCEED STRAIGHT INTO QUMBU DROP OFF, PROCEED STRAIGHT INTO TSOLO DROP OFF, PROCEED STRAIGHT AND TURN RIGHT INTO MADEIRA STREET INTO EAGLES STREET TEMPORARY ALLOCATED TAXI RANK AND RETUIRN BACK SAME ROUTE TO DAVEYTTON CBD TAXI RANK.
- 7.1.1.5 Daveyton Central (Daveyton Central) (Origin), Bushbuckridge (Bushbuckridge Rural) (Destination) -GPEMM(BTALD)0144(1000P8820AMP10198781)FROM DAVEYTON CBD TAXI RANK LOAD ,TURN RIGHT INTO EISELEN STREET,PROCEED STRAIGHT AND JOIN HEALD STREET, TURN RIGHT INTO KINGSWAY STREET, TURN LEFT INTO PAUL KRUGER ROAD R51, TURN LEFT INTO N12 WITBANK, PROCEED STRAIGHT AND JOIN N4,TURN LEFT INTO R40 WHITE RIVER,DROP OFF ALONG THE ROUTE,PROCEED STRAIGHT WITH R40 TO HAZYVIEW DROP OFF,PROCEED STRAIGHT INTO PAULIAN DRO OFF,PROCEED STRAIGHT WITH R40 TO BUSHBUCKRIDGE TAXI RANK DROP OFF AND LOAD AND RETURN BACK SAME ROUTE TO DAVEYTON CBD TAXI RANK.
- 7.1.1.5 BENONI STATION TAXI RANK (Origin), Jane Furse Taxi rank(Ngwaritsi) (Destination) -GPEMM(BTALD)0143(1000P15000ZM10198782)FROM BENONI STATION RAXI RANK LOAD TURN LEFT INOT LUTON ROAD TURN RIGHT INTO LIVERPOOL ROAD TURN LEFT IOHARPUR STREET TURN RIGHT INO VOORTREEKEER TURN LEFT IO SNAKE ROAD PROCEED STRAIGHT ADNJOIN PRETORIA ROAD PROCEED STRAIGHT INO BAPSFONTEIN R25 PROCEED STRAIGHT INTO BRONKHORSTSPRUIT PROCEES INO DENNILTON PROCEED STRAIGHT INO GROBLESDAL PROCEED INTO STRAIGHT INO MOTETEMA PROCEED STRAIGHT INO TEFELKOP PROCEED STRAIGHT INTO MOSTERLOOS PROCEED STRAIGHT INO VLEISBOOM (MALAITA) PROCEED STRAIGHT INO NEBO PROCEED STRAIGHT INO GLENCOWIE PROCEED STRAIGHT INTO JANE FURSE TAXI RANK DROP OFF AND LOAD AND RETURN BACK SME ROUTE TO BENONI STATION TAXI RANK. KRUGER ROAD R51 TURN LEFT INTO N12 WITBANK PROCEED STRAIGHT AND JOIN N4 TURN LEFT INTO R40 WHIT RIVER DROP OFF ALONG THE ROUTE PROCEED STRAIGHT WITH R40 TO RETURN BACK SAME ROUTE TO DAVEYTON CBD TAXI RANK.
- 7.1.1.5 Benoni Taxi Rank (Origin), Leporogong(Lebowakgomo) (Lepelle-Nkumpi Rural) (Destination) -GPEMM(BTALD)0138B(1000XP520ALB10198777)FROM BENONI STATION TAXI RANK LOAD,ITURN LEFT INTO LUTON ROAD,TURN LEFT INTO LIVERPOOL ROAD, TURN RIGHT INTO HAPUR AVENUE,TURN LEFT INTO BUNYAN STREET,PROCEED STRAIGHT AND JOIN GREAT NORTH, TURN RIGHT INTO HIGH ROAD,TURN RIGHT INTO R21,OFF-RAMP AND TURN RIGHT INTO N1, OFF-RAMP AND TURN RIGHT INTO SETTLERS, PROCEED STRAIGHT AND PASS ROADTAN, ZEBEDIELA, GROOTHOEK, TURN RIGHT TO LEBOWA-KGOMO, HABAKUK CHIKOANE TAXI RANK DROP OFF AND LOAD AND RETURN BACK SAME ROUTE TO BENONI STATION TAXI RANK.
- 7.1.1.5 BENONI STATION TAXI RANK (Origin), Kwamhlanga (Kwamahlanga) (Destination) -GPEMM(BTALD)0101(1000P18201D610198778)FROM BENONI STATION TAXI RANK LOAD,PROCEED STRAIGHT INTO LUTON ROAD,TURN LEFT INTO LIVERPOOL ROAD,TURN RIGHT INTO HARPUR AVENUE,TURN RIGHT INTO VOORTREKKER STREET,TURN LEFT INTO RANGEVIEW ROAD,PROCEED STRAIGHT AND JOIN SNAKE ROAD,PROCEED STRAIGHT AND JOIN PRETORIA ROAD,PROCEED STRAIGHT AND JOIN R25,BAPSFONTEIN ROAD,TURN LEFT INTO R568,PROCEED STRAIGHT INTO EKANGALA DROP OFF ALONG THE ROUTE,PROCEED STRAIGHT INTO KWAMHLANGA DROP OFF ALONG THE ROUTE, PROCEED STRAIGHT AND TURN RIGHT INTO KWA MHLANGA TAXI RANK DROP OFF AND LOAD AND RETURN BACK SAME ROUTE TO BENONI STATION TAXI RANK.
- 7.1.1.5 BENONI STATION TAXI RANK (Origin), Polokwane Indian Centre Taxi rank (Destination) -GPEMM(BTA-LD)0137(1000P150023G10198710)BENONI STATION TAXI RANK TO POLOKWANE TAXI RANK FROM BENONI STATION TAXI RANK LOAD,TURN RIGHT INTO LUTON ROAD,TURN LEFT INTO LIVERPOOL STREET,TURN RIGHT INTO HARPUR STREET,TURN LEFT INTO BUNYAN STREET,PROCEED STRAIGHT AND JOIN GREAT NORTH,TURN RIGHT INTO HIGH ROAD,PROCEED STRAIGHT AND JOIN R23,TURN RIGHT INTO R21,OFF RAMP INTO NI NORTH,TURN LEFT INTO R101,PROCEED STRAIGHT AND PASS NABOOMSPRUIT,POTGIETERRUS,PROCEED STRAIGHT WITH R101, PROCEED STRAIGHT INTO POLOKWANE TOWNLANDS,TURN RIGHT INTO POLOKWANE TAXI RANK DROP OFF AND LOAD AND RETURN BACK SAME ROUTE TO BENONI STATION TAXI RANK.

7.1.1.5 DAVEYTON MAIN TAXI RANK (Origin), Graskop (Graskop) (Destination) -GPEMM(BTALD)0159(1001K08200XO10225148)FROM DAVEYTON TAXI RANK TO MATIBIDI TAXI RANK.

## FORWARD JOURNEY:

FROM DAVEYTON MAIN TAXI RANK, DAVEYTON, DISTRICT BENONI IN EKURHULENI METROPOLITAN MUNICIPALITY AT GAUTENG PROVINCE, PROCEED TO HEALD STREET, TURN LEFT INTO KINGSWAY AND CONTINUE WITH KINGSWAY TO THE R22 ON-RAMP. PROCEED ALONG THE R22 TO WITBANK WHERE THE R22 BECOMES THE N4. CONTINUE ON THE N4 VIA MIDDLEBURG TO BELFAST. AT BELFAST TURN ONTO THE R540 TO LYDENBURG AT LYDENBURG TURN ONTO THE R36 AND TRAVEL VIA OHRIGSTAD TO MOGABA WHERETHE VEHILCE WILL TURN ONTO R532 AND TRAVEL TO 96 MATIBIDI LOCATION, SITUATED ON ELANDSFONTEIN 435, DISTRUCT PLIGRIMS REST IN MPUMALANGA PROVINCE.

## **RETURN JOURNEY:**

FROM 96 MATIBIDI LOCATION, SITUATED ON ELANDSFONTEIN 435 DISTRICT PILGRIMS REST, THE VEHICLE WILL TRAVEL ALONG R532 TO MOGABA AND THEN TURN ONTO THE R36 AND TRAVEL VIA OHRIGSTAD TO LYDENBURG AT LYDENBURG THE VEHICLE WILL TURN ONTO THE R540 AND TRAVEL TO BELFAST AT BELFAST CONTINUE ON THE N4 VIA MIDDLEBURG PROCEED ALONG N4 TO WITBANK WHERE THE N4 BECOMES THE R22 TAKE THE R22 OFF-RAMP AND TRAVEL TO KINGSWAY AND CONTINUE WITH KINGSWAY TURNING RIGHT INTO HEALD STREET AND PROCEED TO DAVEYTON MAIN TAXI RANK, DAVEYTON DISTRICT BENONI AT EKURHULENI METROPOLITAN MUNICIPALITY IN GAUTENG PROVINCE.

- 7.1.1.5 Daveyton Central (Daveyton Central) (Origin), Burgersfort Taxi Rank (Destination) -GPEMM(BTALD)0147(1000P85000ZA10198850)FROM DAVEYTON CBD TAXI RANK LOAD ,TURN RIGHT INTO EISELEN STREET,PROCEED STRAIGHT AND JOIN HEALD STREET, TURN RIGHT INTO KINGSWAY STREET, TURN LEFT INTO PAUL KRUGER ROAD R51, TURN LEFT INTO N12 WITBANK, PROCEED STRAIGHT AND JOIN N4,PROCEED STRAIGHT AND PASS TOLL GATE,TURN LEFT INTO VAN DYKSDRIFT,TURN RIGHT INTO HOSPITAL ROAD,PROCEED STRAIGHT INTO CHURCH STREET,TURN RIGHT INTO COWAN NTULI STREET,TURN LEFT INTO MEYER STREET,PROCEED STRAIGHT INTO R555,PROCEED STRAIGHT AND PASS STEELPOORT, TURN RIGHT INTO R555,TURN LEFT INTO BURGESFORT TAXI RANK DROP OFF AND LOAD AND RETURN BACK SAME ROUTE TO DAVEYTON CBD TAXI RANK.
- 7.1.1.6 BENONI STATION TAXI RANK (Origin), Piet Retief (Piet Retief) (Destination) -GPEMM(BTALD)0141(1000P18201I410198861)FROM BENONI STATION TAXI RANK LOAD, TURN LEFT INTO LUTON ROAD, TURN RIGHT INTO LIVERPOOL ROAD, TURN LEFT INTO LANCASTER ROAD,TURN LEFT INTO R23,TURN RIGHT INTO MAIN REEF ROAD, TURN RIGHT INTO R51,TURN LEFT INTO FOURTH STREET,TURN LEFT INTO R29,ERMELO ROAD,PROCEED STRAIGHT AND PASS BETHAL N17,PROCEED STRAIGHT INTO ERMELLO R29,PROCEED STRAIGHT AND TURN RIGHT INTO PIET RETIEF ,TURN RIGHT INTO VOORTREKKER STREET INTO PIET RETIEF TAXI RANK DROP OFF AND LOAD AND RETURN BACK SAME ROUTE TO BENONI STATION TAXI RANK.
- 7.1.1.6 DUNSWART STATION TAXI RANK (Origin), Dennilton (Greater Groblersdal Rural) (Destination) -GPEMM(BTALD)0145(1001JS5200UX10198863)FROM DUNSWART STATION TAXI RANK LOAD, TURN LEFT INTO COMMISIONER STREET,TURN RIGHT INTO MAIN REEF,PROCEED STRAIGHT INTO PRINCESS, PROCEED STRAIGHT AND JOIN NEW MODDER ROAD,TURN LEFT INTO SNAKE ROAD,INTO PRETORIA ROAD, PROCEED STRAIGHT INTO R25 (BAPSFONTEIN),PROCEED STRAIGHT AND PASS BRONKHORSTPRUIT,PROCEED STRAIGHT AND PASS VERENA DROP OFF ALONG THE ROUTE,PROCEED STRAIGHT INTO DENNILTON, TURN RIGHT INTO DENNILTON TAXI RANK DROP OFF AND LOAD AND RETURN SAME ROUTE TO DUNSWART STATION AXI RANK.
- 7.1.1.6 DUNSWART STATION TAXI RANK (Origin), SIYABUSWA TAXI RANK (Destination) -GPEMM(BTALD)0166(1001JS10024O10198864)FROM DUNSWART STATION TAXI RANK LOAD, TURN LEFT COMMISSIONER STREET, TURN RIGHT INTO MAIN REEF ROAD PROCEED STRAIGHT AND JOIN PRINCESS AVENUE, PROCEED STRAIGHT AND JOIN NEW MODDER ROAD,TURN LEFT INTO SNAKE ROAD,PROCEED STRAIGHT AND JOIN PRETORIA ROAD, PROCEED STRAIGHT AND JOIN BAPSFONTAIN R25, TURN LEFT INTO EKANDUSTRIA R568,PROCEED STRAIGHT AND PASS KWA-MHLANGA, PROCEED STRAIGHT AND PASS VAALBANK TURN RIGHT INTO MAPHOHLA INTO SIYABUSWA TAXI RANK DROP OFF AND LOAD AND RETURN BACK SAME ROUTE TO DUNSWART STATION TAXI RANK.
- 7.1.1.6 BENONI STATION TAXI RANK (Origin), Groblersdal (Groblersdal) (Destination) -GPEMM(BTALD)0169(1000P15201NM10198865)FROM BENONI STATION TAXI RANK LOAD,TURN LEFT INTO LUTON ROAD,TURN LEFT INTO LIVERPOOL ROAD, TURN RIGHT INTO HARPUR AVENUE, TURN RIGHT INTO VOORTREKKER STREET,TURN LEFT INTO R23, PROCEED STRAIGHT AND JOIN SNAKE ROAD,PROCEED

STRAIGHT AND JOIN PRETORIA ROAD R25 (BAPSFONTEIN), PROCEED STRAIGHT AND PASS BRONKHORSPRUIT, PAS VERENA, PROCEED STRAIGHT AND PAASS DENNILTON . TURNRIGHTITNO R25, PROCEED STRAIGHT AND JOIN VAN RIEBEECK STREET, TURN RIGHT INTO VOORTREKKER STREET, TURN LEFT INTO KLIP STREET INTO GROBLERSDAL TAXI RANK DROP OFF AND LOAD AND RETURN BACK SAME ROUTE TO BENONI STATION TAXI RANK.

- 7.1.1.6 BENONI STATION TAXI RANK (Origin), Vryheid Taxi Rank (Destination) -
  - GPEMM(BTALD)1133(1000P12001A410198868)BENONI STATION TAXI RANK VRYHEID TAXI RANK FROM BENONI STATION TAXI RANK LOAD,TURN RIGHT INTO LUTON ROAD, TURN RIGHT INTO LIVERPOOL STREET, TURN LEFT INTO LANCASTER ROAD, TURN RIGHT INTO R23 HEIDELBURG ROAD,TURN LEFT INTO N3,TURN LEFT INTO R23,PROCEED STRAIGHT INTO BALFOUR ROAD,PROCEED STRAIGHT INTO STANDERTON,TURN RIGHT INTO WALTER SISULU DRIVE,TURN LEFT INTO DR. NELSON MANDELA DRIVE,RETURN BACK TO R23,PROCEED STRAIGHT INTO DAN PIENAAR STREET IN VOLKRUST,TURN LEFT INTO JOUBERT STREET, TURN RIGHT INTO LAINGSNEK STREET,PROCEED STRAIGHT INTO N11,PROCEED STRAIGHT AND TURN RIGHT INTO ALLEN STREET IN NEW CASTLE,INTO NEWCASTLE TAXI RANK DROP OFF,TURN LEFT INTO ALLEN STREET, PROCEED STRAIGHT AND JOIN N11, PROCEED STRAIGHT AND TURN LEFT INTO R621,PROCEED STRAIGHT INTO KARREL LANDMAN STREET,TURN LEFT INTO VICTORIA STREET,INTO DUNDEE TAXI RANK DROP OFF, PROCEED STRAIGHT INTO R34,PROCEED STRAIGHT AND PASS KNGSLEY,BLOODRIVER,PROCEED STRAIGHT INTO CHURH STREET,TURNLEFT INTO VRYHEID TAXI RANK DROP OFF AND LOAD AND RETURN BACK SAME ROUTE TO BENONI STATION TAXI RANK.
- 7.1.1.6 DAVEYTON CENTRAL TAXI RANK (Origin), Ermelo (Ermelo) (Destination) -GPEMM(BTALD)0140(1001JU82026010198869)FROM DAVEYTON CBD TAXI RANK LOAD,TURN RIGHT INTO EISELEN STREET,PROCEED STRAIGHT AND JOIN HEALD STREET, TURN RIGHT KINGSWAY ROAD, TURN LEFT INTO PAUL KRUGER ROAD R51,TURN LEFT INTO FOURTH STREET, TURN LEFT INTO ERMELO ROAD R29 ,PROCEED STRAIGHT AND PASS BETHAL N17 ,PROCEED STRAIGHT AND TURN RIGHT INTO ERMELO TAXI RANK DROP OFF AND LOAD AND RETURN BACK SAME ROUTE TO DAVEYTON CBD TAXI RANK.
- 7.1.1.6 DAVEYTON CENTRAL TAXI RANK (Origin), KING WILLIAMSTOWN TAXI RANK (Destination) -GPEMM(BTALD)1121(1001JU10024Q00198871)FROM DAVEYTON CBD TAXI RANK LOAD, TURN RIGHT INTO EISELEN STREET, PROCEED STRAIGHT INTO HEADLD STREET, TURN RIGHT INTO KINGSWAY ROAD, TURN LEFT INTO PAUL KRUGER ROAD R51, TURN LEFT INTO N1, TURN RIGHT INTO 12, PROCEED STRAIGHT AND PASS THE FOLLOWING TOWNS :SASOL, KROONSTAD, VENTERSBURG, WYNBURG, BLOEMFONTEIN, RIEDERSBURG, SMITHFIELD, ROUXVILLE, PROCEED STRAIGHT INTO ALIWAL NORTH, DROP OFF, PROCEED STRAIGHT INTO JAMESTOWN DROP OFF, PROCEED STRAIGHT INTO QUEENSTOWN DROP OFF, PROCEED STRAIGHT INTO CATHCART DROP OFF, PROCEED STRAIGHT INTO STUTTERHEIM DROP OFF, PROCEED STRAIGHT AND TURN RIGHT INTO R46, PROCEED STRAIGHT INTO KING WILLIAM STOWN, INTO KING WILLIAMSTOWN TAXI RANK DROP OFF AND LOAD AND RETURN BACK SAME ROUTE TO DAVEYTON CBD TAXI RANK.

1) AOGPGP0125492 2) GZ Mathebula 6906025575087	3) BOX 20155, CRYSTAL PARK, BENONI, 1515 Benoni
8	Taxi Association
4) not available New OL	5) 1 x 15 (Seating)
6)	Gazette Number: EKU - New App 31 (10 Sep 2018)

7.1.) Proposed List of Routes

7.1.1.) Minibus taxi-type service

- 7.1.1.1. BARCELONA TAXI RANK (Origin), DUNSWART STATION TAXI RANK (Destination) -GPEMMBTA0111(1000P81000J100050971)FROM BARCELONA TAXI RANK LOAD, PROCEED STRAIGHT INTO ETWATWA WEST TAXI RANK LOAD,PROCEED STRAIGHT INTO KOPIE MOTEBANG AVENUE,TURN RIGHT INTO HOLLFONTEIN ROAD,TURN RIGHT INTO N12,OFF RAMP INTO ATLAS ROAD, TURN RIGHT INTO COMMISIONER STREET,PROCEED STRAIGHT INTO DUNSWARD STATION TAXI RANK DROP OFF AND LOAD AND RETURN BACK SAME ROUTE TO BARCELONA TAXI RANK.
- 7.1.1.2. DAVEYTON MAIN TAXI RANK (Origin), DUNSWART STATION TAXI RANK (Destination) -GPEMMBTA0112(1000XP1000P800050972)FROM DAVEYTON MAIN TAXI RANK LOAD, PROCEED STRAIGHT INTO EISELEN STREET, PROCEED STRAIGHT AND JOIN HEALD STREET, PROCEED STRAIGHT INTO DAVEYTON ROAD, TURN RIGHT INTO NEW MODDER ROAD, PROCEED STRAIGHT AND JOIN AMPHILL AVENUE, PROCEED STRAIGHT AND JOIN MAIN REEF ROAD, TURN LEFT INTO COMMISSIONER STREET, TURN RIGHT INTO DUNSWART TAXI RANK DROP OFF AND LOAD AND RETURN BACK SAME ROUTE TO DAVEYTON MAIN TAXI RANK.
- 7.1.1.3. BENONI MARKET TAXI RANK (Origin), MAMKELI STREET TEMPORARY ALLOCATED TAXI RANK (WATTVILLE) 329

(Destination) - GPEMMBTA0115(1000XP1000P100050973)FROM BENONI MARKET TAXI RANK LOAD, TURN RIGHT INTO LURTON ROAD, TURN LEFT INTO BIRMINGHAM ROAD, TURN RIGHT INTO READING ROAD, PROCEED STRAIGHT AND JOIN MABUYA STREET DROP OFF AND LOAD, TURN LEFT INTO DUBE STREET DROP OFF AND LOAD, PROCEED STRAIGHT AND TURN RIGHT INTO XABA STREET DROP OFF AND LOAD, PROCEED STRAIGHT INTO MAMKELI STREET DROP OFF AND LOAD AND RETURN BACK SAME ROUTE TO BENONI MARKET TAXI RANK.

- 7.1.1.4. BENONI STATION TAXI RANK (Origin), DAVEYTON MAIN TAXI RANK (Destination) -GPEMMBTA0113(1000XP1001FJ10050974)FROM BENONI STATION TAXI RANK LOAD, TURN LEFT INTO LIVERPOOL ROAD, TURN RIGHT INTO HARPER AVENUE, TURN RIGHT INTO VOORTREKKER STREET, TURN LEFT INTO SNAKE ROAD, TURN RIGHT INTO MAIN REEF ROAD, TURN LEFT INTO DAVEYTON ROAD, PROCEED STRAIGHT AND JOIN HEALD STREET, PROCEED STRAIGHT INTO PHASWANE STREET DROP OFF AND LOAD, PROCEED STRAIGHT INTO NGOMANE STREET DROP OFF AND LOAD, PROCEED STRAIGHT INTO NGOMANE STREET DROP OFF AND LOAD, PROCEED STRAIGHT INTO MOCKE STREET DROP OFF AND LOAD, PROCEED STRAIGHT INTO SEHOKO STREET DROP OFF AND LOAD, PROCEED STRAIGHT INTO MOCKE STREET DROP OFF AND LOAD, PROCEED STRAIGHT INTO RAMZA STREET DROP OFF AND LOAD, PROCEED STRAIGHT INTO SEHOKO STREET DROP OFF AND LOAD, PROCEED STRAIGHT INTO ISIGALO STREET DROP OFF AND LOAD, PROCEED STRAIGHT INTO RAMZA STREET DROP OFF AND LOAD, PROCEED STRAIGHT INTO GUMEDE STREET DROP OFF AND LOAD, PROCEED STRAIGHT INTO TURTON STREET DROP OFF AND LOAD, PROCEED STRAIGHT INTO MOLOKO STREET DROP OFF AND LOAD, PROCEED STRAIGHT INTO GUMEDE STREET DROP OFF AND LOAD, PROCEED STRAIGHT INTO TURTON STREET DROP OFF AND LOAD, PROCEED STRAIGHT INTO MOLOKO STREET DROP OFF AND LOAD, PROCEED STRAIGHT INTO EISELEN STREET DROP OFF AND LOAD, TURN LEFT INTO SEYISO STREET, TURN RIGHT INTO MOLOKO STREET , TURN RIGHT INTO INAMA STREET, TURN LEFT INTO EISELEN STREET, PROCEED STRAIGHT INTO DAVEYTON MAIN TAXI RANK DROP OFF AND LOAD AND RETURN BACK SAME ROUTE TO BENONI STATION TAXI RANK.
- 7.1.1.5. BENONI STATION TAXI RANK (Origin), PRETORIA BOSMAN STATION TAXI RANK (Destination) -GPEMMBTA0114(1000P71000L810050975)FROM BENONI STATION TAXI RANK LOAD,PROCEED STRAIGHT INTO LURTON ROAD, TURN LEFT INTO LIVERPOOL STREET,TURN RIGHT INTO HARPUR AVENUE,TURN LEFT INTO BUNYAN STREET,PROCEED STRAIGHT AND JOIN GREAT NORTH ROAD,TURN RIGHT INTO HIGH ROAD,PROCEED STRAIGHT AND JOIN R25 (OLIFANTS ROAD) TURN RIGHT INTO FREEWAY R21,PROCEED STRAIGHT INTO MANDELA DRIVE ,TURN LEFT INTO BOSMAN STREET, PROCEED STRAIGHT INTO BOSMAN STATION TAXI RANK DROP OFF AND LOAD AND RETURN BACK SAME ROUTE TO BENONI TAXI RANK.
- 7.1.1.6. DAVEYTON MAIN TAXI RANK (Origin), NORTHMEAD TAXI RANK (Destination) -GPEMMBTA0131(1205LB1000P500050976)FROM DAVEYTON TAXI RANK LOAD, PROCEED STRAIGHT INTO TURTON STREET, PROCEED STRAIGHT INTO LURRIE ROAD, TURN LEFT INTO KERK STREET, TURN LEFT INTO R51, TURN RIGHT INTO PUTFONTEIN ROAD, TURN RIGHT INTO N12, OFF RAMP INTO SNAKE ROAD, TURN RIGHT INTO PRETORIA ROAD, TURN LEFT INTO ELEVENTH STREET, TURN RIGHT INTO O'LERRYMEIL STREET, PROCEED STRAIGHT INTO STOCKROSS STREET, PROCEED STRAIGHT AND JOIN HANNEKOM STREET, PROCEED STRAIGHT INTO WEBB STREET DROP OFF AND LOAD, TURN RIGHT INTO GREAT NBORTH ROAD DROP OFF AND LOAD, TURN LEFT INTO HOSPITAL ROAD DROP OFF AND LOAD, TURN LEFT INTO NORTHMEAD TAXI RANK DROP OFF AND LOAD AND RETURN BACK SAME ROUTE TO DAVEYTON TAXI RANK.
- 7.1.1.7. ETWATWA EAST LASVEGAS TAXI RANK (Origin), BENONI TRAFFIC CIRCLE CORNER OF LIVERPOOL, BIRNMINGHAM & READING STREET (Destination) - GPEMMBTA0116(1000P81000XP00050977)FROM ETWATWA EAST LASVEGAS TAXI RANK LOAD,INTO EISELEN STREET,PROCEED STRAIGHT AND TURN RIGHT INTO MADIKIZELA STREET,TURN RIGHT INTO HOLLFONTEIN PROCEED STRAIGHT AND JOIN N12, OFF RAMP INTO SNAKE ROAD TURN RIGHT INTO NEW MODDER ROAD,PROCEED STRAIGHT AND JOIN AMPHILL ROAD DROP OFF AND LOAD, TURN LEFT INTO TOM JONES STREET DROP OFF AND LOAD,TURN RIGHT INTO HAPUR AVENUE DROP OFF AND LOAD, TURN LEFT INTO LIVERPOOL ROAD,TURN RIGHT INTO LURTON ROAD DROP OFF AND LOAD,TURN LEFT INTO BIRMINGHAM ROAD DROP OFF AND LOAD,PROCEED STRAIGHT INTO TRAFFIC CIRCLE AT BIRMINGHAM,LIVERPOOL AND READING DROP OFF AND LOAD AND RETURN BACK SAME ROUTE TO ETWATWA EAST LASVEGAS TAXI RANK.
- 7.1.1.8. DAVEYTON MAIN TAXI RANK (Origin), OAKMORE STATION TAXI RANK (Destination) -GPEMMBTA0118(1000J21000J300050980)FROM DAVEYTON MAIN TAXI RANK LOAD, TURN RIGHT INTO EISELEN STREET, PROCEED STRAIGHT INTO HEALD STREET, TURN RIGHT INTO KINGSWAY ROAD, TURN RIGHT INTO R51, TURN LEFT INTO SPRINGS ROAD, PROCEED STRAIGHT AND TURN RIGHT INTO PRETORIA ROAD, TURN LEFT INTO PUTFONTEIN ROAD, TURN RIGHT INTO R23, TURN RIGHT INTO OLD PRETORIA ROAD, TURN LEFT INTO OAKMOOR STATION TAXI RANK DROP OFF AND LOAD AND RETURN BACK SAME ROUTE TO DAVEYTON MAIN TAXI RANK.
- 7.1.1.9. BENONI STATION TAXI RANK (Origin), BARCELONA TAXI RANK (Destination) -GPEMMBTA0119(1000P11000PD00050981)FROM BENONI STATION TAXI RANK LOAD, TURN LEFT INTO LURTON ROAD, TURN LEFT INTO LIVERPOOL ROAD, TURN RIGHT INTO HAPUR AVENUE, TURN LEFT INTO BUNYAN STREET, TURN RIGHT INTO N12, OFF-RAMP AND TURN LEFT INTO PUTFONTEIN ROAD DROP OFF AND LOAD, TURN LEFT INTO R51 DROP OFF AND LOAD, PROCEED STRAIGHT INTO DURANT ROAD DROP OFF AND LOAD, PROCEED STRAIGHT INTO MORGAN TEBATABA ROAD DROP OFF AND LOAD, PROCEED STRAIGHT INTO BARCELONA TAXI RANK DROP OFF AND LOAD AND RETURN BACK SAME ROUTE TO BENONI STATION TAXI RANK,

- 7.1.1.1 LAKESIDE TAXI RANK (Lake Side Mall) (Origin), DUNGENI (Daveyton) (Destination) -GPEMMBTA0102(1000P21383T900050992)FROM LAKESIDE MALL TAXI RANK LOAD, TURN LEFT INTO VOORTREKKER STREET, TURN LEFT INTO KEMPSTON STREET, TURN RIGHT INTO WILLSTEAD STREET, TURN LEFT INTO PRINCESS STREET, PROCEED STRAIGHT AND JOIN NEW MODDE ROAD, TURN LEFT INTO DAVEYTON ROAD, PROCEED STRAIGHT INTO HEALD STREET DROP OFF AND LOAD, PROCEED STRAIGHT INTO MATHEWSON STREET DROP OFF AND LOAD, PROCEED STRAIGHT INTO BRITS STREET DROP OFF AND LOAD, U-TURN AT MATHEWSON STREET, TURN LEFT INTO SEHOKO STREET DROP OFF AND LOAD, PROCEED STRAIGHT INTO THONGA STREET DROP OFF AND LOAD, TURN LEFT INTO DUNGENI STREET DROP OFF AND LOAD, U-TURN AT DUNGENI STREET, INTO EISELEN STREET DROP OFF AND LOAD AND RETURN BACK SAME ROUTE TO LAKESIDE TAXI RANK.
- 7.1.1.1 LAS VEGAS TAXI RANK (ETWATWA) (Origin), SPRINGS STATION MAIN TAXI RANK (Destination) -GPEMMBTA0132(1000BX1000P500050993)FROM LASVEGAS TAXI RANK (ETWATWA) LOAD,TURN LEFT INTO EISELEN STREET,TURN RIGHT INTO R555, PROCEED STRAIGHT INTO PANSY STREET,PROCEED STRAIGHT INTO MAIN WELGEDACHT DROP OFF AND LOAD,TURN LEFT INTO R29 SPRINGS ROAD DROP OFF AND LOAD,TURN RIGHT INTO SECOND STREET DROP OFF AND LOAD,PROCEED STRAIGHT INTO SPRINGS STATION TAXI RANK DROP OFF AND LOAD AND RETURN BACK SAME ROUTE TO LASVEGAS TAXI RANK(ETWATWA).
- 7.1.1.1 BARCELONA TAXI RANK (Origin), RYNFIELD TEMPORARY ALLOCATED TAXI RANK (Destination) -GPEMMBTA0133(1000PD1203E900050994)FROM BARCELONA TAXI RANK LOAD, PROCEED STRAIGHT INTO MORGAN MTEBATEBA ROAD, PROCEED STRAIGHT INTO DURANT ROAD, PROCEED STRAIGHT INTO SPRINGS ROAD DROP OFF AND LOAD, TURN LEFT INTO PRETORIA ROAD DROP OFF AND LOAD, PROCEED STRAIGHT INTO HASSIE PARK IN RYNFIELD DROP OFF AND LOAD AND RETURN BACK SAME ROUTE TO BARCELONA TAXI RANK.
- 7.1.1.1 DAVEYTON CENTRAL TAXI RANK (Origin), ATLASVILLE TAXI RANK (Destination) -GPEMMBTA0134(1000P81000P700050995)FROM DAVEYTON CENTRAL TAXI RANK LOAD, PROCEED STRAIGHT INTO TURTON STREET, PROCEED STRAIGHT AND JOIN LURRIE ROAD, TURN LEFT INTO KERK STREET, TURN LEFT INTO R51 PAUL KRUGER ROAD, DROP OFF AND LOAD, TURN RIGHT INTO BEDFONTEIN ROAD DROP OFF AND LOAD, TURN RIGHT INTO N12, OFF RAMP AND TURN RIGHT INTO ATLAS ROAD DROP OFF AND LOAD ALONG THE ROUTE, TURN RIGHT INTO FINCH ROAD, TURN LEFT INTO ATLAS TAXI RANK DROP OFF AND LOAD AND RETURN BACK SAME ROUTE TO DAVEYTON CENTRAL TAXI RANK.
- 7.1.1.1 LAKESIDE TAXI RANK (Lake Side Mall) (Origin), SEYISO & EISELEN STREET TEMPORARY ALLOCATED TAXI RANK (DAVEYTON) (Destination) - GPEMMBTA0103(1384361A2UYM00050996)FROM TEMPORARY ALLOCATED TAXI RANK NEXT TO LAKESIDE MALL IN BENONI LOAD, TURN LEFT INTO VOORTREKKER STREET, TURN LEFT INTO KEMPSTON STREET, TURN RIGHT INTO WILLSTEAD STREET, TURN LEFT INTO PRINCESS STREET, PROCEED STRAIGHT AND JOIN NEW MODDER ROAD, TURN LEFT INTO DAVEYTON ROAD, PROCEED STRAIGHT INTO HEALD STREET DROP OFF AND LOAD PROCEED STRAIGHT INTO MATHEWSON STREET DROP OFF AND LOAD, PROCEED STRAIGHT INTO PHASWANA STREET DROP OFF AND LOAD, PROCEED STREET INTO NGOMANE STREET DROP OFF AND LOAD, PROCEED STRAIGHT INTO MPISANE STREET DROP OFF AND LOAD, PROCEED STRAIGHT INTO TRAFFIC CIRCLE DROP OFF AND LOAD, PROCEED STRAIGHT INTO EISELEN STREEET DROP OFF AND LOAD, PROCEED STRAIGHT INTO DAVEYTON MALL TAXI RANK DROP OFF AND LOAD, PROCEED STRAIGHT INTO EISELEN AND DUNGENI STREET DROP OFF AND LOAD, PROCEED STRAIGHT INTO WESLEY, PROCEED STRAIGHT INTO GUMEDE STREET, PROCEED STRAIGHT INTO THITHA THEATRE DROP OFF AND LOAD, PROCEED STRAIGHT INTO TUTON STREET DROP OFF AND LOAD, PROCEED STRAIGHT INTO CATHOLIC CHURCH DROP OFF AND LOAD, PROCEED STRAIGHT INTO GUMBI STREET DROP OFF AND LOAD, PROCEEED STRAIGHT INTO KWA KHUMALO SHOP DROP OFF AND LOAD, PROCEED STRAIGHT INTO POLONY PASSAGE DROP OFF AND LOAD , PROCEED STRAIGHT INTO NKABINDE STREET DROP OFF AND LOAD, PROCEED STRAIGHT INTO BHEKUZULU AND EISELEN STREET DROP OFF AND LOAD, PROCEED STRAIGHT INTO INAMA STREET DROP OFF AND LOAD, PROCEED STRAIGHT INTO SEVISO AND EISELEN TEMPORARY ALLOCATED TAXI RANK DROP- OFF AND LOAD AND RETURN BACK SAME ROUTE TO LAKESIDE TAXI RANK.
- 7.1.1.1 BENONI STATION TAXI RANK (Origin), OAKMOOR A (OAKMOOR STATION) (Destination) -GPEMMBTA0121(1000P11000J00050997)FROM BENONI STATION TAXI RANK LOAD, TURN LEFT INTO LURTON ROAD, TURN LEFT INTO LIVERPOOL ROAD, TURN RIGHT INTO HARPUR AVENUE, TURN LEFT INTO BUNYAN STREET, PROCEED STRAIGHT INTO GREAT NORTH ROAD, TURN RIGHT INTO HIGH ROAD, PROCEED STRAIGHT INTO R23, TURN RIGHT INTO WORTHS STREET, TURN LEFT INTO OAKMORE STATION TAXI RANK DROP OFF AND LOAD AND RETURN BACK SAME ROUTE TO BENONI STATION TAXI RANK.
- 7.1.1.1 DUNSWART STATION TAXI RANK (Origin), ATLAS TAXI RANK (Destination) -GPEMMBTA0123(1000P81000J400050998)FROM DUNSWART STATION TAXI RANK LOAD, TURN LEFT INTO COMMISIONER STREET, TURN RIGHT INTO MAIN REEF ROAD, TURN LEFT INTO EDWARD STREET DROP OFF AND LOAD, TURN RIGHT INTO SUNNYSIDE STREET DROP OFF AND LOAD, TURN RIGHT INTO LAKEFIELD ROAD DROP OFF AND LOAD, PROCEED STRAIGHT INTO MAIN REEF ROAD DROP OFF AND LOAD , TURN LEFT INTO FUELED STREET DROP OFF AND LOAD, PROCEED STRAIGHT INTO MAIN REEF ROAD DROP OFF AND LOAD , TURN LEFT INTO FUELED STREET DROP OFF AND LOAD, PROCEED STRAIGHT INTO MERCURY STREET DROP OFF AND LOAD, PROCEED STRAIGHT INTO ATLAS TAXI RANK DROP OFF AND LOAD AND RETURN BACK SAME ROUTE

TO DUNSWART STATION TAXI RANK.

- 7.1.1.1 LAS VEGAS TAXI RANK (ETWATWA) (Origin), SPRINGS STATION MAIN TAXI RANK (Destination) -GPEMMBTA0124(1000PE1000OS00051000)FROM LASVEGAS TAXI RANK (ETHWATHWA) LOAD, TURN LEFT INTO EISELEN STREET, TURN RIGHT INTO R555, PROCEED STRAIGHT INTO PANSY STREET, PROCEED STRAIGHT INTO MAIN WELGEDACHT DROP OFF AND LOAD, TURN LEFT INTO R29 SPRINGS ROAD DROP OFF AND LOAD, TURN RIGHT INTO SECOND STREET DROP OFF AND LOAD, PROCEED STRAIGHT INTO SPRINGS STATION TAXI RANK DROP OFF AND LOAD AND RETURN BACK SAME ROUTE TO LASVEGAS TAXI RANK(ETHWATHWA).
- 7.1.1.1 DAVEYTON CENTRAL TAXI RANK (Origin), ATLASVILLE TAXI RANK (Destination) -GPEMMBTA0125(1000P81205LI00051002)FROM DAVEYTON CENTRAL TAXI RANK LOAD, PROCEED STRAIGHT INTO TURTON STREET, PROCEED STRAIGHT AND JOIN LURRIE ROAD, TURN LEFT INTO KERK STREET, TURN LEFT INTO R51 PAUL KRUGER ROAD, DROP OFF AND LOAD, TURN RIGHT INTO BEDFONTEIN ROAD DROP OFF AND LOAD, TURN RIGHT INTO N12, OFF RAMP AND TURN RIGHT INTO ATLAS ROAD DROP OFF AND LOAD ALONG THE ROUTE, TURN RIGHT INTO FINCH ROAD, TURN LEFT INTO ATLAS TAXI RANK DROP OFF AND LOAD AND RETURN BACK SAME ROUTE TO DAVEYTON CENTRAL TAXI RANK.
- 7.1.1.1 LAS VEGAS TAXI RANK (ETWATWA) (Origin), ATLASVILLE TAXI RANK (Destination) -GPEMMBTA0126(1000PE1205LI00051004)FROM LASVEGAS TAXI RANK(ETWATWA) LOAD,TURN LEFT INTO EISELEN STREET,TURN RIGHT INTO MADIKIZELA STREET,TURN RIGHT INTO HOLLFONTEIN ROAD,TURN RIGHT INTO N12,OFF RAMP AND TURN RIGHT INTO ATLAS ROAD DROP OFF AND LOAD,TURN RIGHT INTO FINCH ROAD,TURN LEFT INTO FINCH ROAD DROP OFF AND LOAD AND RETURN BACK SAME ROUTE TO ETWATWA TAXI RANK (ETWATWA).
- 7.1.1.2 BENONI STATION TAXI RANK (Origin), BARCELONA TAXI RANK (Destination) -GPEMMBTA0127(1000P81000PM10051005)FROM BENONI STATION TAXI RANK LOAD, TURN LEFT INTO LURTON ROAD, TURN LEFT INTO LIVERPOOL ROAD, TURN RIGHT INTO HAPUR AVENUE, TURN LEFT INTO BUNYAN STREET, TURN RIGHT INTO N12, OFF-RAMP AND TURN LEFT INTO PUTFONTEIN ROAD DROP OFF AND LOAD, TURN LEFT INTO R51 DROP OFF AND LOAD, PROCEED STRAIGHT INTO DURANT ROAD DROP OFF AND LOAD, PROCEED STRAIGHT INTO MORGAN TEBATABA ROAD DROP OFF AND LOAD, PROCEED STRAIGHT INTO BARCELONA TAXI RANK DROP OFF AND LOAD AND RETURN BACK SAME ROUTE TO BENONI STATION TAXI RANK,
- 7.1.1.2 BENONI STATION TAXI RANK (Origin), KEMPTON PARK STATION TAXI RANK (Destination) -GPEMMBTA0128(1000J41000P800051006)FROM BENONI STATION TAXI RANK LOAD, TURN LEFT INTO LURTON ROAD, TURN LEFT INTO LIVERPOOL ROAD, TURN RIGHT INTO HAPUR AVENUE, TURN LEFT INTO BUNYAN STREET , PROCEED STRAIGHT INTO GREAT NORTH ROAD, POMONA M32, TURN LEFT INTO ALBERTROSS ROAD, TURN RIGHT INTO LANGHOVEN STREET, TURN LEFT INTO CENTRAL AVENUE, TURN LEFT INTO PRETORIA ROAD, TURN RIGHT INTO KEPMTON PARK STATION TAXI RANK DROP OFF AND LOAD AND RETURN BACK SAME ROUTE TO BENONI STATION TAXI RANK.
- 7.1.1.2 BENONI STATION TAXI RANK (Origin), OAKMORE STATION TAXI RANK (Destination) -GPEMMBTA0129(1000P81000OS00051007)FROM BENONI STATION TAXI RANK LOAD, TURN LEFT INTO LURTON ROAD, TURN LEFT INTO LIVERPOOL ROAD, TURN RIGHT INTO HARPUR AVENUE, TURN LEFT INTO BUNYAN STREET, PROCEED STRAIGHT INTO GREAT NORTH ROAD, TURN RIGHT INTO HIGH ROAD, PROCEED STRAIGHT INTO R23, TURN RIGHT INTO WORTHS STREET, TURN LEFT INTO OAKMORE STATION TAXI RANK DROP OFF AND LOAD AND RETURN BACK SAME ROUTE TO BENONI STATION TAXI RANK.
- 7.1.1.2 DAVEYTON MAIN TAXI RANK (Origin), APEX-INDUSTRIES TAXI RANK (Destination) -GPEMMBTA0130(1000J11000P500051009)FROM DAVEYTON TAXI RANK LOAD, TURN RIGHT INTO EISELEN STREET, PROCEED STRAIGHT INTO HEALD STREET, PROCEED STRAIGHT INTO DAVEYTON ROAD, TURN LEFT INTO MAIN REEF ROAD, TURN RIGHT INTO APEX ROAD DROP OFF AND LOAD, TURN LEFT INTO DE TROIT ROAD, TURN RIGHT INTO APEX STREET, IN APEX INDUSTRIES DROP OFF AND LOAD AND RETURN BACK SAME ROUTE TO DAVEYTON TAXI RANK.
- 7.1.1.2 LAKESIDE TAXI RANK (Lake Side Mall) (Origin), SEYISO & EISELEN STREET TEMPORARY ALLOCATED TAXI RANK (DAVEYTON) (Destination) - GPEMMBTA0103A1(1000P21000P800051265)FROM TEMPORARY ALLOCATED TAXI RANK NEXT TO LAKESIDE MALL IN BENONI LOAD,TURN LEFT INTO VOORTREKKER STREET,TURN LEFT INTO KEMPSTON STREET,TURN RIGHT INTO WILLSTEAD STREET,TURN LEFT INTO PRINCESS STREET,PROCEED STRAIGHT AND JOIN NEW MODDER ROAD,TURN LEFT INTO DAVEYTON ROAD,PROCEED STRAIGHT INTO HEALD STREET DROP OFF AND LOAD ,PROCEED STRAIGHT INTO MATHEWSON STREET DROP OFF AND LOAD,PROCEED STRAIGHT INTO BRITS STREET DROP OFF AND LOAD,U-TURN AT MATHEWSON STREET,TURN LEFT INTO SEHOKO STREET DROP OFF AND LOAD,PROCEED STRAIGHT INTO THONGA STREET DROP OFF AND LOAD, TURN LEFT INTO DUNGENI STREET DROP OFF AND LOAD,U-TURN AT DUNGENI STREET, INTO EISELEN STREET TEMPORARY ALLOCATED TAXI RANK DROP OFF AND LOAD,U-TURN AT DUNGENI STREET, INTO EISELEN STREET TEMPORARY ALLOCATED TAXI RANK DROP OFF AND LOAD AND RETURN BACK SAME ROUTE TO LAKESIDE TAXI RANK.

- 7.1.1.2 LAKESIDE TAXI RANK (Lake Side Mall) (Origin), SEYISO & EISELEN STREET TEMPORARY ALLOCATED TAXI RANK (DAVEYTON) (Destination) - GPEMMBTA0103A2(1000P21000P800051268)FROM TEMPORARY ALLOCATED TAXI RANK NEXT TO LAKESIDE MALL IN BENONI LOAD,TURN LEFT INTO VOORTREKKER STREET,TURN LEFT INTO KEMPSTON STREET,TURN RIGHT INTO WILLSTEAD STREET,TURN LEFT INTO PRINCESS STREET,PROCEED STRAIGHT AND JOIN NEW MODDER ROAD,TURN LEFT INTO DAVEYTON ROAD,PROCEED STRAIGHT INTO HEALD STREET DROP OFF AND LOAD,PROCEED STRAIGHT INTO MATHEWSON STREET DROP OFF AND LOAD,TURN LEFT INTO PHASWANA STREET DROP OFF AND LOAD,PROCEED STRAIGHT AND TURN RIGHT INTO SEHOKO STREET DROP OFF AND LOAD,PROCEED STRAIGHT INTO THONGA STREET,DROP OFF AND LOAD, PROCEED STRAIGHT INTO RHAMZA STREET DROP OFF AND LOAD,PROCEED STRAIGHT AND TURN RIGHT INTO GUMEDE STREET DROP- OFF AND LOAD,TURN LEFT INTO MOCKE STREET DROP OFF AND LOAD, PROCEED STRAIGHT INTO RHAMZA STREET DROP OFF AND LOAD,PROCEED STRAIGHT AND TURN RIGHT INTO GUMEDE STREET DROP- OFF AND LOAD,TURN LEFT INTO MOCKE STREET DROP OFF AND LOAD,TURN LEFT INTO EISELEN STREET DROP-OFF AND LOAD,ROCEED STRAIGHT INTO EISELEN STREET TEMPORARY ALLOCATED TAXI RANK DROP OFF AND LOAD AND RETURN BACK SAME ROUTE TO LAKESIDE MALL TAXI RANK(BENONI).
- 7.1.1.2 LAKESIDE TAXI RANK (Lake Side Mall) (Origin), SEYISO & EISELEN STREET TEMPORARY ALLOCATED TAXI RANK (DAVEYTON) (Destination) - GPEMMBTA0103A3(1000P21000P800051269)FROM TEMPORARY ALLOCATED TAXI RANK NEXT TO LAKESIDE MALL IN BENONI LOAD,TURN LEFT INTO VOORTREKKER STREET,TURN LEFT INTO KEMPSTON STREET,TURN RIGHT INTO WILLSTEAD STREET,TURN LEFT INTO PRINCESS STREET,PROCEED STRAIGHT AND JOIN NEW MODDER ROAD,TURN LEFT INTO DAVEYTON ROAD,PROCEED STRAIGHT INTO HEALD STREET DROP OFF AND LOAD,TURN LEFT INTO NGOMANI STREET DROP OFF AND LOAD,TUN RIGHT INTO SIGALO STREET DROP OFF AND LOAD,TURN RIGHT INTI GJA STREET DROP-OFF AND LOAD,PROCEED STRAIGHT INTO HLAKWANE STREET DROP OFF AND LOAD,PROCEED STRAIGHT AND TURN LEFT INTO TUTON STREET DROP-OFF AND LOAD,PROCEED STRAIGHT AND TURN LOFT INTO TUTON STREET DROP-OFF AND LOAD,PROCEED STRAIGHT INTO EISELEN DROP OFF AND LOAD,PROCEED STRAIGHT INTO SEYISO AND EISELEN STREET TEMPORARY ALLCATED TAXI RANK DROP OFF AND LOAD AND RETURN BACK SAME ROUTE TO LAKESIDE MALL TAXI RANK(BENONI).
- 7.1.1.2 LAKESIDE TAXI RANK (Lake Side Mall) (Origin), SEYISO & EISELEN STREET TEMPORARY ALLOCATED TAXI RANK (DAVEYTON) (Destination) - GPEMMBTA0103A4(1000P21000P800051271)FROM TEMPORARY ALLOCATED TAXI RANK NEXT TO LAKESIDE MALL LOAD, TURN LEFT INTO VOORTREKKER STREET, TURN LEFT INTO KEMPSTON STREET, TURN RIGHT INTO WILLSTEAD STREET, TURN LEFT INTO PRINCESS STREET, PROCEED STRAIGHT AND JOIN NEW MODDE ROAD, TURN LEFT INTO DAVEYTON ROAD, PROCEED STRAIGHT INTO HEALD STREET DROP OFF AND LOAD, PROCEED STRAIGHT AND JOIN EISELEN STREET, TURN LEFT INTO MOCKE STREET DROP OFF AND LOAD, PROCEED STRAIGHT AND TURN LEFT INTO EISELEN STREET, PROCEED STRAIGHT INTO SEYISO AND EISELEN TEMPORARY ALLOCATED TAXI RANK DROP OFF AND LOAD, AND RETURN BACK SAME ROUTE TO LAKESIDE TAXI RANK.
- 7.1.1.2 LAKESIDE TAXI RANK (Lake Side Mall) (Origin), SEYISO & EISELEN STREET TEMPORARY ALLOCATED TAXI RANK (DAVEYTON) (Destination) - GPEMMBTA0103A5(1000P21000P800051272)FROM TEMPORARY ALLOCATED TAXI RANK NEXT TO LAKESIDE MALL IN BENONI LOAD,TURN RIGHT INTO VOORTREKKER STREET,PROCEED STRAIGHT AND JOIN 7TH STREET,TURN RIGHT INTO 5TH STREET,TURN LEFT INTO 2ND STREET DROP OFF AND LOAD,TURN RIGHT INTO ELEVENTH STREET DROP OFF AND LOAD,TURN LEFT INTO PRETORIA ROAD DROP OFF AND LOAD,TURN RIGHT INTO SPRINGS ROAD R51 DROP OFF AND LOAD,TURN RIGHT INTO CONCOURT STREET/SENTRAST STREET DROP OFF AND LOAD,TURN LEFT INTO TOTIUS STREET DROP OFF AND LOAD,TURN RIGHT AND JOIN SPRINGS ROAD DROP OFFAND LOAD,TURN RIGHT INTO KINGSWAY ROAD DROP OFF AND LOAD,TURN LEFT INTO HEALD STREET, DROP OFF AND LOAD AND PROCEED STRAIGHT INTO VARIOUS ALTERNATIVES,DROP OFF AND LOAD AND RETURN BACK TO LAKESIDE TAXI RANK.
- 7.1.1.2 SEYISO & EISELEN STREET TEMPORARY ALLOCATED TAXI RANK (DAVEYTON) (Origin), BENONI TRAFFIC CIRCLE CORNER OF LIVERPOOL, BIRNMINGHAM & READING STREET (Destination) GPEMMBTA0104(1000P81000XP00051273)FROM SEYISO & EISELEN TEMPORARY ALLOCATED TAXI RANK LOAD, TURN RIGHT INTO MOCKE STREET, TURN RIGHT5 INTO EISELEN STREET, PROCEED STRAIGHT INTO HEALD STREET, PROCEED STRAIGHT INTO DAVEYTON ROAD, TURN RIGHT INTO NEW MODDER ROAD, TURN RIGHT INTO AMPHILL AVENUE DROP OFF AND LOAD ALONG THE ROUTE, PROCEED STRAIGHT INTO KIMBOLTON ROAD DROP OFF ANHD LOAD ALONG THE ROUTE, PROCEED STRAIGHT INTO LIVERPOOL ROAD, TURN RIGHT INTO LUTON ROAD DROP OFF AND LOAD ALONG THE ROUTE, PROCEED STRAIGHT AND TURN LEFT INTO BIRMINGHAM ROAD DROP OFF AND LOAD ALONG THE ROUTE PROCEED STRAIGHT AND TURN LEFT INTO BIRMINGHAM ROAD DROP OFF AND LOAD ALONG THE ROUTE OFF AND LOAD AND REFTUN BACK SAME ROUTE TO SEYISO & EISELEN TEMPORARY ALLOCATED TAXI RANK. ORIGIN & DESTINATION VISA VERSA???????
- 7.1.1.3 ETWATWA EAST LASVEGAS TAXI RANK (Origin), HOSPITAL ROAD TAXI RANK (FARAMEYER) (Destination) -GPEMMBTA0105(1001JI1000KP00051274)FROM ETWATWA EAST LASVEGAS TAXI RANK LOAD,PROCEED STRAIGHT EISELEN STREET,TURN RIGHT INTO MADIKIZELA STREET ,PROCEED STRAIGHT AND TURN RIGHT INTO HOLLFONTEIN ROAD,TURN RIGHT INTO N12,OFF RAMP INTO TOM JONES,TURN RIGHT INTO GREAT NORTH ROAD,TURN LEFT INTO MAIN STREET,TURN RIGHT INTO BAYLEY STREET,PROCEED STRAIGHT INTO SOUTH STREET,PROCEED STRAIGHT INTO KEI ROAD,TURN LEFT INTO HOSPITAL ROAD TAXI RANK DROP OFF AND LOAD AND RETURN BACK SAME ROUTE TO THWATHWA EAST LASVEGAS TAXI RANK.
- 7.1.1.3 BARCELONA TAXI RANK & ETWATWA WEST TAXI RANK (Origin), HOSPITAL ROAD TAXI RANK (FARAMEYER) (Destination) - GPEMMBTA0105A1(1000PD1000KP00051275)FROM BARCELONA TAXI RANK LOAD, PROCEED

STRAIGHT INTO ETWATWA WEST TAXI RANK LOAD, PROCEED STRAIGHT INTO KOPIE MOTEBANG AVENUE, TURN RIGHT INTO HOLLFONTEIN ROAD, TURN RIGHT INTO N12, OFF RAMP INTO TOM JONES, TURN RIGHT INTO GREAT NORTH ROAD, TURN LEFT INTO MAIN STREET, TURN RIGHT INTO BAYLEY STREET, PROCEED STRAIGHT INTO SOUTHY STREET, PROCEED STRAIGHT INTO KEI ROAD, TURN LEFT INTO HOSPITAL ROAD TAXI RANK DROP OFF AND LOAD AND RETURN BACK SAME ROUTE TO THWATHWA EAST LASVEGAS TAXI RANK.

- 7.1.1.3 ETWATWA EAST LASVEGAS TAXI RANK (Origin), HOSPITAL ROAD TAXI RANK (NORTHMEAD) (Destination) -GPEMMBTA0106(1001JI1000KP00051276)FROM ETWATWA EAST LASVEGAS TAXI RANK LOAD,PROCEED STRAIGHT INTO EISELEN STREET, TURN RIGHT INTO MADIKIZELA STREET,TURN RIGHT INTO HOLLFONTEIN ROAD TURN RIGHT INTO N12,OFF RAMP INTO SNAKE ROAD,TURN RIGHT INTO PRETORIA ROAD,TURN LEFT INTO 11TH STREET,TURN RIGHT INTO O'LLERYMEIL STREET DROP- OFF AND LOAD,PROCEED STRAIGHT INTO STOCKROS STREET,DROP OFF AND LOAD,PROCEED STRAIGHT INTO HANNEKOM STREET DROP OFF AND LOAD ALONG THE ROUTE,PROCEED STRAIGHT INTO OAKS STREET DROP OFF AND LOAD ALONG THE ROUTE,PROCEED STRAIGHT INTO GREAT NORTH ROAD DROP OFF ALONG THE ROUTE,PROCEED STRAIGHT INTO HOSPITAL ROAD DROP OFF,PROCEED STRAIGHT INTO WEBB STREET DROP OFF,PROCEED STRAIGHT INTO HOSPITAL ROAD TAXI RANK DROP OFF AND LOAD AND RETURN BACK SAME ROUTE TO ETWATWA EAST LASVEGAS TAXI RANK.
- 7.1.1.3 ETWATWA WEST TAXI RANK (Origin), HOSPITAL ROAD TAXI RANK (NORTHMEAD) (Destination) -GPEMMBTA0106A1(1001JI1000KP00051277)FROM BARCELONA TAXI RANK LOAD,PROCEED STRAIGHT INTO ETWATWA WEST TAXI RANK LOAD,PROCEED STRAIGHT INTO KOPIE MOTEBANG AVENUE,TURN RIGHT INTO HOLLFONTEIN ROAD,TURN RIGHT INTO N12,OFF RAMP INTO SNAKE ROAD,TURN RIGHT INTO PRETORIA ROAD,TURN LEFT INTO 11TH STREET,TURN RIGHT INTO O'LLERYMEIL STREET DROP- OFF AND LOAD,PROCEED STRAIGHT INTO STOCKROS STREET,DROP OFF AND LOAD,PROCEED STRAIGHT INTO HANNEKOM STREET DROP OFF AND LOAD ALONG THE ROUTE,PROCEED STRAIGHT INTO OAKS STREET DROP OFF AND LOAD ALONG THE ROUTE,PROCEED STRAIGHT INTO OAKS STREET DROP OFF AND LOAD ALONG THE ROUTE,PROCEED STRAIGHT INTO WEBB STREET DROP OFF,PROCEED STRAIGHT INTO HOSPITAL ROAD DROP OFF, AND LOAD AND RETURN BACK SAME ROUTE TO ETWATWA WEST TAXI RANK.
- 7.1.1.3 ETWATWA EAST LASVEGAS TAXI RANK (Origin), DUNSWART STATION TAXI RANK (Destination) -GPEMMBTA0107(1001JI1000J200051278)FROM ETWATWA EAST LASVEGAS TAXI RANK LOAD,PROCEED STRAIGHT INTO EISELEN STREET,TURN RIGHT INTO MADIKIZELA STREET ,PROCEED STRAIGHT AND TURN RIGHT INTO HOLLFONTEIN ROAD,TURN RIGHT INTO N12,OFF RAMP INTO ATLAS ROAD,TURN RIGHT INTO COMMISIONER STREET,PROCEED STRAIGHT INTO DUNSWARD STATION TAXI RANK DROP OFF AND LOAD AND RETURN BACK SAME ROUTE TO THWATHWA EAST LASVEGAS TAXI RANK.
- 7.1.1.3 ETWATWA WEST TAXI RANK (Origin), DUNSWART STATION TAXI RANK (Destination) -GPEMMBTA0107A1(1001JI1000J300051279)FROM BARCELONA TAXI RANK LOAD,PROCEED STRAIGHT INTO TWATWA WEST TAXI RANK LOAD,PROCEED STRAIGHT INTO KOPIE MOTEBANG AVENUE,TURN RIGHT INTO HOLLFONTEIN ROAD,TURN RIGHT INTO N12,OFF RAMP INTO ATLAS ROAD, TURN RIGHT INTO COMMISIONER STREET,PROCEED STRAIGHT INTO DUNSWARD STATION TAXI RANK DROP OFF AND LOAD AND RETURN BACK SAME ROUTE TO TWATWA WEST TAXI RANK.
- 7.1.1.3 DAVEYTON CENTRAL TAXI RANK (Origin), FARAMEYER HOSPITAL ROAD TAXI RANK (Destination) -GPEMMBTA0108(1000P81000KP00051280)FROM DAVEYTON CENTRAL TAXI RANK LOAD,PROCEED STRAIGHT INTO TURTON STREET,PROCEED STRAIGHT AND JOIN LURRIE ROAD,TURN LEFT INTO KERK STREET,PROCEED STRAIGHT INTO KINGSWAY ROAD, TURN RIGHT INTO PUTFONTEIN, PROCEED STRAIGHT INTO N12,TURN LEFT INTO TOM JONES STREET,TURN RIGHT INTO GREAT NORTH ROAD,TURN LEFT INTO MAIN ROAD,TURN RIGHT INTO BAILEY ROAD,PROCEED STRAIGHT AND JOIN MERCURY STREET,TURN RIGHT INTO SOUTHY STREET,PROCEED STRAIGHT INTO KEI STREET,PROCEED STRAIGHT INTO HOSPITAL ROAD TURN LEFT INTO HOSPITAL TAXI RANK DROP OFF AND LOAD AND RETURN BACK SAME ROUTE TO DAVEYTON CENTRAL TAXI RANK.
- 7.1.1.3 LAKESIDE TAXI RANK (Lake Side Mall) (Origin), NORTHMEAD TAXI RANK (Destination) -GPEMMBTA0109(1000P21000J400051281)FROM BENONI LAKESIDE TAXI RANK LOAD, PROCEED STRAIGHT INTO KEMPSTON STREET, TURN RIGHT INTO VOORTREKKER STREET, PROCEED STRAIGHT AND JOIN SEVENTH STREET, TURN RIGHT INTO WEBB STREET, PROCEED STRAIGHT AND JOIN HANNEKOM STREET, TURN LEFT INTO OAK STREET, PROCEED STRAIGHT AND JOIN BENONI ROAD, TURN RIGHT INTO QUEENSBERRY STREET DROP OFF AND LOAD, TURN LEFT AND TURN RIGHT INTO HIGH ROAD, PROCEED STRAIGHT INTO GREAT NORTH ROAD DROP OFF AND LOAD, TURN RIGHT INTO BAILEY STREET DROP OFF AND LOAD, PROCEED STRAIGHT INTO STOCKROSS STREET, PROCEED STRAIGHT INTO SOUTHY STREET DROP OFF AND LOAD, PROCEED STRAIGHT INTO MAIN ROAD ,PROCEED STRAIGHT INTO NORTHMEAD TAXI RANK DROP OFF AND LOAD AND RETURN BACK SAME ROUTE BACK TO BENONI LAKESIDE TAXI RANK.
- 7.1.1.3 LAKESIDE TAXI RANK (Lake Side Mall) (Origin), FOURWAY STOP BP GARAGE TEMPORARY ALLOCATED TAXI RANK (BAPSFONTEIN) (Destination) - GPEMMBTA0110(1000P21000P800051282)FROM BENONI LAKESIDE TAXI RANK LOAD,TURN RIGHT INTO VOORTREKKER STREET,PROCEED AND JOIN SEVENTH STREET,TURN RIGHT 334

INTO FIFTH STREET, TURN LEFT INTO PRETORIA ROAD, PROCEED STRAIGHT INTO BAPSFONTEIN FOURWAY STOP BP GARAGE TEMPORARY ALLOCATED TAXI RANK DROP OFF AND LOAD AND RETURN BACK SAME ROUTE TO BENONI LAKESIDE TAXI RANK.

- 7.1.1.3 ETWATWA WEST TAXI RANK (Origin), BENONI TRAFFIC CIRCLE CORNER OF LIVERPOOL, BIRNMINGHAM & READING STREET (Destination) GPEMMBTA0116A1(1001JI1000XP00051288)FROM BARCELONA TAXI RANK LOAD,PROCEED STRAIGHT INTO ETWATWA WEST TAXI RANK LOAD,PROCEED STRAIGHT INTO KOPIE MOTEBANG AVENUE,TURN RIGHT INTO HOLLFONTEIN ROAD,TURN RIGHT INTO N12,OFF RAMP INTO TOM JONES,TURN RIGHT INTO HARPUR STREET DROP OFF AND LOAD,TURN LEFT INTO LIVERPOOL STREET DROP OFF AND LOAD ,TURN LEFT INTO BIRMINGHAM ROAD DROP OFF AND LOAD,PROCEED STRAIGHT INTO BIRMINGHAM ROAD DROP OFF AND LOAD,PROCEED STRAIGHT INTO TRAFFIC CIRCLE AT BIRMINGHAM,LIVERPOOL AND READING STREET DROP OFF AND LOAD AND RETURN BACK SAME ROUTE TO ETWATWA WEST TAXI RANK.
- 7.1.1.4 ETWATWA WEST TAXI RANK (Origin), BENONI TRAFFIC CIRCLE CORNER OF LIVERPOOL, BIRNMINGHAM & READING STREET (Destination) GPEMMBTA0116A2(1001JI1000XP00051289)FROM BARCELONA TAXI RANK LOAD,PROCEED STRAIGHT INTO ETWATWA WEST TAXI RANK LOAD,PROCEED STRAIGHT INTO KOPIE MOTEBANG AVENUE,TURN RIGHT INTO HOLLFONTEIN ROAD,TURN RIGHT INTO N12,OFF RAMP INTO SNAKE ROAD,TURN RIGHT INTO NEW MODDER ROAD,PROCEED STRAIGHT AND JOIN AMPHILL ROAD DROP OFF AND LOAD, TURN LEFT INTO KIMBOLTON ROAD DROP OFF AND LOAD,PROCEED STRAIGHT AND JOIN LIVERPOOL ROAD,TURN RIGHT INTO LURTON ROAD DROP OFF AND LOAD,TURN LEFT INTO BIRMINGHAM ROAD DROP OFF AND LOAD,PROCEED STRAIGHT INTO BIRMINGHAM ROAD DROP OFF AND LOAD,ROCEED STRAIGHT INTO TRAFFIC CIRCLE AT BIRMINGHAM,LIVERPOOL AND READING STREET DROP OFF AND LOAD AND RETURN BACK SAME ROUTE TO ETWATWA WEST TAXI RANK.
- 7.1.1.4 LAS VEGAS TAXI RANK (ETWATWA) (Origin), ATLAS TAXI RANK (Destination) -GPEMMBTA0135(1000PE1205LI00051298)FROM LASVEGAS TAXI RANK(ETWATWA) LOAD, TURN LEFT INTO EISELEN STREET, TURN RIGHT INTO MADIKIZELA STREET, TURN RIGHT INTO HOLLFONTEIN ROAD, TURN RIGHT INTO N12, OFF RAMP AND TURN RIGHT INTO ATLAS ROAD DROP OFF AND LOAD, TURN RIGHT INTO FINCH ROAD, TURN LEFT INTO FINCH ROADAT ATLAS TAXI RANK DROP OFF AND LOAD AND RETURN BACK SAME ROUTE TO LASVEGAS TAXI RANK(ETWATWA).
- 7.1.1.4 DAVEYTON MAIN TAXI RANK (Origin), MAMELODI DENNEBOOM TAXI RANK (Destination) -GPEMMBTA0136(1000P81000PM10051299)FROM DAVEYTON MAIN TAXI RANK LOAD, TURN LEFT INTO EISELEN STREET, TURN LEFT INTO TURTON STREET PROCEED STRAIGHT AND JOIN LURRIE ROAD, TURN RIGHT INTO KERK STREET, TURN LEFT INTO GELDENHUIS ROAD, TURN RIGHT INTO R25 BAPSFONTEIN ROAD, TURN LEFT INTO WAPADRAND LYNWOOD ROAD, PROCEED STRAIGHT INTO SIMON VERMOOD ROAD, TURN RIGHT INTO WATLOO ROAD TURN RIGHT INTO TSAMAYA ROAD, TURN RIGHT INTO MAMELODI DENNEBOOM TAXI RANK DROP 0FF AND LOAD AND RETURN BACK SAME TO DAVEYTON MAIN TAXI RANK.
- 7.1.1.4 NORTHMEAD MALL TAXI RANK (Origin), DAVEYTON MAIN TAXI RANK (Destination) -GPEMMBTA0139(1000J41000P800051300)FROM NORTHMEAD MALL TAXI RANK LOAD, PROCEED STRAIGHT INTO SECOND STREET TURN LEFT INTO FIFTH STREET TURN RIGHT INTO SNAKE ROAD TURN LEFT INTO N12. OFF-RAMP AND TURN LEFT INTO R51 PAUL KRUGER ROAD, TURN RIGHT INTO KINGSWAY ROAD, TURN LEFT INTO HEALD ROAD DROP OFF AND LOAD, TURN LEFT INTO PASWANE STREET DROP OFF AND LOAD, TURN LEFT INTO NGOMANE STREET DROP OFF AND LOAD, TURN RIGHT INTO SEHOKO STREET DROP OFF AND LOAD, PROCEED STRAIGHT INTO SIGALO STREET DROP OFF AND LOAD ALONG THE ROUTE, PROCEED STRAIGHT INTO TONGA STREET DROP 0FF ALONG THE ROUTE , PROCEED STRAIGHT INTO RAMZA STREET DROP OFF AND LOAD ALONG THE ROUTE PROCEED STRAIGHT INTO DUNGENI STREET DROP OFF AND LOAD ALONG THE ROUTE, TURN RIGHT INTO GUMEDE STREETDROP OFF AND LOAD ALONG THE ROUTE, PROCEED STRAIGHT INTO TURTON STREET DROP OFF AND LOAD, PROCEED STRAIGHT INTO MOCKE STREET DROP OFF AND LOAD ALONG THE ROUTE, PROCEED STRAIGHT INTO EISELEN STREET DROP OFF AND LOAD, TURN RIGHT INTO SEVISO STREET DROP OFF AND LOAD, TURN RIGHT INTO MOLOKO STREET DROP OFF AND LOAD, TURN RIGHT INTO INAMA STREET DROP OFF AND LOAD, TURN LEFT INTO EISELEN STREET DROP OFF AND LOAD ALONG THE ROUTE, PROCEED STRAIGHT INTO DAVEYTON MAIN TAXI RANK DROP OFF AND LOAD AND RETURN BACK SAME ROUTE TO NORTHMEAD MALL TAXI RANK.
- 7.1.1.4 DAVEYTON MAIN TAXI RANK (Origin), SPRINGS STATION MAIN TAXI RANK (Destination) -GPEMMBTA0142(1000P81000OS00051301)FROM DAVEYTON STATION TAXI RANK LOAD,TURN RIGHT INTO EISELEN STREET, PROCEED STRAIGHT INTO HEALD ROAD,TURN RIGHT INTO KINGSWAY ROAD,TURN LEFT INTO R51 PAUL KRUGER ROAD,TURN LEFT INTO FOURTH AVENUE DROP OFF AND LOAD,TURN RIGHT INTO FIRST AVENUE DROP OFF AND LOAD,TURN LEFT INTO FIRST STREET DROP OFF AND LOAD,PROCEED STRAIGHT INTO SPRINGS STATION TAXI RANK DROP OFF AND LOAD AND RETURN BACK SAME ROUTE TO DAVEYTON MAIN TAXI RANK.
- 7.1.1.4 DUNSWART STATION TAXI RANK (Origin), KINGSWAY TAXI RANK (Destination) -GPEMMBTA0151(1000J31000P500051302)FROM DUNSWART STATION TAXI RANK LOAD, TURN LEFT INTO LINCOLN STREET, TURN RIGHT INTO BENLEY STREET, TURN LEFT INTO READING ROAD, TURN LEFT INTO LANCASTER STREET, TURN LEFT INTO R23, TURN RIGHT INTO MAIN REEF ROAD, TURN LEFT INTO R29, TURN 335

556 No. 41911

LEFT INTO R51, DROP OFF AND LOAD, TURN LEFT INTO KINGSWAY TAXI RANK DROP OFF LOAD AND RETURN BACK SAME ROUTE TO DUNSWART STATION TAXI RANK.

- 7.1.1.4 ACTONVILLE CIRCLE TAXI RANK (Origin), KINGSWAY TAXI RANK (Destination) -GPEMMBTA0153(1000BW1000P500051303)FROM ACTONVILLE CIRCLE TAXI RANK LOAD,PROCEED STRAIGHT INTO READING ROAD,TURN LEFT INTO LANCASTER ROAD,TURN LEFT INTO R23,TURN RTGHT INTO MAIN REEF ROAD,TURN LOEFT INTO R29,TURN LEFT INTO R51, DROP OFF AND LOAD,TURN LEFT INTO KINGSWAY TAXI RANK DROP OFF AND LOAD AND RETURN BACK SAME ROUTE TO ACTONVILLE CIRCLE TAXI RANK.
- 7.1.1.4 MAHAMBA TAXI RANK (Origin), KINGSWAY TAXI RANK (Destination) -GPEMMBTA0154(1000BX1000P500051304)FROM APEX INDUSTRIAL TEMPORARY ALLOCATED TAXI RANK LOAD, PROCEED STRAIGHT INTO APEX STREET, TURN RIGHT INTO DE TROIT ROAD, PROCEED STRAIGHT INTO APEX ROAD, TURN LEFT INTO MAIN REEF ROAD, TURN RIGHT INTO R29, TURN LEFT INTO R51 DROP OFF AND LOAD, TURN LEFT INTO KINGSWAY TAXI RANK DROP OFF AND LOAD AND RETURN BACK SAME ROUTE TO APEX INDUSTRIAL TEMPORARY ALLOCATED TAXI RANK.,
- 7.1.1.4 BARCELONA TAXI RANK (Origin), RYNFIELD TEMPORARY ALLOCATED TAXI RANK (Destination) -GPEMMBTA0155(1000PD1203E900051305)FROM BARCELONA TAXI RANK LOAD, PROCEED STRAIGHT INTO MORGAN MTEBATEBA ROAD, PROCEED STRAIGHT INTO DURANT ROAD, PROCEED STRAIGHT INTO SPRINGS ROAD DROP OFF AND LOAD, TURN LEFT INTO PRETORIA ROAD DROP OFF AND LOAD, PROCEED STRAIGHT INTO HASSIE PARK IN RYNFIELD DROP OFF AND LOAD AND RETURN BACK SAME ROUTE TO BARCELONA TAXI RANK.
- 7.1.1.4 DAVEYTON MAIN TAXI RANK (Origin), PRETORIA LONG DISTANCE TAX RANK (Destination) -GPEMMBTA0156(1000P81001FJ10051306)FROM DAVEYTON TAXI RANK LOAD,PROCEED STRAIGHT INTO EISELEN STREET,TURN LEFT INTO TURTON STREET,PROCEED STRAIGHT INTO LURRIE ROAD,TURN RIGHT INTO KERK STREET,TURN LEFT INTO GELDENHUIS STREET R32,PROCEED STRAIGHT INTO BIRCH ROAD,PROCEED STRAIGHT AND JOIN ELMA ROAD,PROCEED STRAIGHT AND JOIN THIRD STREET,TURN RIGHT INTO R23,TURN RIGHT INTO R21,PROCEED STRAIGHT INTO MANDELA DRIVE,TURN LEFT INTO BOSMAN STREET,PROCEED STRAIGHT INTO PRETORIA LONG DISTANCE TAXI RANK DROP OFF AND LOAD,AND RETURN BACK SAME ROUTE TO DAVEYTON TAXI RANK.
- 7.1.1.5 DAVEYTON CENTRAL TAXI RANK (Origin), ETWATWA EAST LASVEGAS TAXI RANK (Destination) -GPEMMBTA0158(1000P61001JI00051307)FROM DAVEYTON MAIN TAXI RANK LOAD, TURN LEFT INTO EISELEN STREET,TURN RIGHT INTO EISELEN STREET,TURN LEFT INTO KOPPIE MOTIBANG STREET DROP OFF AND LOAD,PROCEED STRAIGHT INTO LONDON CITY STREET DROP OFF AND LOAD,TURN LEFT INTO NGUNGUNYANE STREET DROP OFF AND LOD,TURN RIGHT ITO EMPILWENI STREET DROP OFF AND LOAD,PROCEED STRAIGHT INTO STATION STREET DROP OFF AND LOAD,TURN LEFT INTO EISELEN STREET DROP OFF AND LOAD,TURN LEFT INTO CHRIS HANI DRIVE DROP OFF AND LOAD, TURN RIGHT INTO MADIKIZELA ROAD DROP OFF AND LOAD,TURN RIGHT INTO GUINEA FOUL STREET DROP OFF AND LOAD,PROCEED STRAIGHT INTO MAIN STREET DROP OFF AND LOAD,TURN LEFT INTO EISELEN STREET DROP OFF AND LOAD TURN RIGHT INTO MAIN STREET DROP OFF AND LOAD,TURN LEFT INTO EISELEN STREET DROP OFF AND LOAD TURN RIGHT INTO ETWATWA EAST (LASVEGAS) TAXI RANK DROP OFF AND LOAD AND RETURN BACK SAME ROUTE TO DAVEYTON MAIN TAXI RANK.
- 7.1.1.5 BENONI STATION TAXI RANK (Origin), Polokwane Indian Centre Taxi rank (Destination) -GPEMM(BTA-LD)0137(1000P150023G10198710)BENONI STATION TAXI RANK TO POLOKWANE TAXI RANK FROM BENONI STATION TAXI RANK LOAD,TURN RIGHT INTO LUTON ROAD,TURN LEFT INTO LIVERPOOL STREET,TURN RIGHT INTO HARPUR STREET,TURN LEFT INTO BUNYAN STREET,PROCEED STRAIGHT AND JOIN GREAT NORTH,TURN RIGHT INTO HIGH ROAD,PROCEED STRAIGHT AND JOIN R23,TURN RIGHT INTO R21,OFF RAMP INTO NI NORTH,TURN LEFT INTO R101,PROCEED STRAIGHT AND PASS NABOOMSPRUIT,POTGIETERRUS,PROCEED STRAIGHT WITH R101, PROCEED STRAIGHT INTO POLOKWANE TOWNLANDS,TURN RIGHT INTO POLOKWANE TAXI RANK DROP OFF AND LOAD AND RETURN BACK SAME ROUTE TO BENONI STATION TAXI RANK.
- 7.1.1.5 Benoni Taxi Rank (Origin), Leporogong(Lebowakgomo) (Lepelle-Nkumpi Rural) (Destination) -GPEMM(BTALD)0138B(1000XP520ALB10198777)FROM BENONI STATION TAXI RANK LOAD,ITURN LEFT INTO LUTON ROAD,TURN LEFT INTO LIVERPOOL ROAD, TURN RIGHT INTO HAPUR AVENUE,TURN LEFT INTO BUNYAN STREET,PROCEED STRAIGHT AND JOIN GREAT NORTH, TURN RIGHT INTO HIGH ROAD,TURN RIGHT INTO R21,OFF-RAMP AND TURN RIGHT INTO N1, OFF-RAMP AND TURN RIGHT INTO SETTLERS, PROCEED STRAIGHT AND PASS ROADTAN, ZEBEDIELA, GROOTHOEK, TURN RIGHT TO LEBOWA-KGOMO, HABAKUK CHIKOANE TAXI RANK DROP OFF AND LOAD AND RETURN BACK SAME ROUTE TO BENONI STATION TAXI RANK.
- 7.1.1.5 BENONI STATION TAXI RANK (Origin), Jane Furse Taxi rank(Ngwaritsi) (Destination) -GPEMM(BTALD)0143(1000P15000ZM10198782)FROM BENONI STATION RAXI RANK LOAD TURN LEFT INOT LUTON ROAD TURN RIGHT INTO LIVERPOOL ROAD TURN LEFT IOHARPUR STREET TURN RIGHT INO VOORTREEKEER TURN LEFT IO SNAKE ROAD PROCEED STRAIGHT ADNJOIN PRETORIA ROAD PROCEED 336

STRAIGHT INO BAPSFONTEIN R25 PROCEED STRAIGHT INTO BRONKHORSTSPRUIT PROCEES INO DENNILTON PROCEED STRAIGHT INO GROBLESDAL PROCEED INTO STRAIGHT INO MOTETEMA PROCEED STRAIGHT INO TEFELKOP PROCEED STRAIGHT INTO MOSTERLOOS PROCEED STRAIGHT INO VLEISBOOM (MALAITA) PROCEED STRAIGHT INO NEBO PROCEED STRAIGHT INO GLENCOWIE PROCEED STRAIGHT INTO JANE FURSE TAXI RANK DROP OFF AND LOAD AND RETURN BACK SME ROUTE TO BENONI STATION TAXI RANK. KRUGER ROAD R51 TURN LEFT INTO N12 WITBANK PROCEED STRAIGHT AND JOIN N4 TURN LEFT INTO R40 WHIT RIVER DROP OFF ALONG THE ROUTE PROCEED STRAIGHT WITH R40 TO HAZYVIEW DROP OFF PROCEED STRAIGHT INO PAULIAN DROP OFF PROCEED STRAIGHT WITH R40 TO RETURN BACK SAME ROUTE TO DAVEYTON CBD TAXI RANK.

- 7.1.1.5 Daveyton Central (Daveyton Central) (Origin), Burgersfort Taxi Rank (Destination) -GPEMM(BTALD)0147(1000P85000ZA10198850)FROM DAVEYTON CBD TAXI RANK LOAD ,TURN RIGHT INTO EISELEN STREET,PROCEED STRAIGHT AND JOIN HEALD STREET, TURN RIGHT INTO KINGSWAY STREET, TURN LEFT INTO PAUL KRUGER ROAD R51, TURN LEFT INTO N12 WITBANK, PROCEED STRAIGHT AND JOIN N4,PROCEED STRAIGHT AND PASS TOLL GATE,TURN LEFT INTO VAN DYKSDRIFT,TURN RIGHT INTO HOSPITAL ROAD,PROCEED STRAIGHT INTO CHURCH STREET,TURN RIGHT INTO COWAN NTULI STREET,TURN LEFT INTO MEYER STREET,PROCEED STRAIGHT INTO R555,PROCEED STRAIGHT AND PASS STEELPOORT, TURN RIGHT INTO R555,TURN LEFT INTO BURGESFORT TAXI RANK DROP OFF AND LOAD AND RETURN BACK SAME ROUTE TO DAVEYTON CBD TAXI RANK.
- 7.1.1.5 BENONI STATION TAXI RANK (Origin), Piet Retief (Piet Retief) (Destination) -GPEMM(BTALD)0141(1000P18201I410198861)FROM BENONI STATION TAXI RANK LOAD, TURN LEFT INTO LUTON ROAD, TURN RIGHT INTO LIVERPOOL ROAD, TURN LEFT INTO LANCASTER ROAD,TURN LEFT INTO R23,TURN RIGHT INTO MAIN REEF ROAD, TURN RIGHT INTO R51,TURN LEFT INTO FOURTH STREET,TURN LEFT INTO R29,ERMELO ROAD,PROCEED STRAIGHT AND PASS BETHAL N17,PROCEED STRAIGHT INTO ERMELLO R29,PROCEED STRAIGHT AND TURN RIGHT INTO PIET RETIEF ,TURN RIGHT INTO VOORTREKKER STREET INTO PIET RETIEF TAXI RANK DROP OFF AND LOAD AND RETURN BACK SAME ROUTE TO BENONI STATION TAXI RANK.
- 7.1.1.5 DUNSWART STATION TAXI RANK (Origin), Dennilton (Greater Groblersdal Rural) (Destination) -GPEMM(BTALD)0145(1001JS5200UX10198863)FROM DUNSWART STATION TAXI RANK LOAD, TURN LEFT INTO COMMISIONER STREET,TURN RIGHT INTO MAIN REEF,PROCEED STRAIGHT INTO PRINCESS, PROCEED STRAIGHT AND JOIN NEW MODDER ROAD,TURN LEFT INTO SNAKE ROAD,INTO PRETORIA ROAD, PROCEED STRAIGHT INTO R25 (BAPSFONTEIN),PROCEED STRAIGHT AND PASS BRONKHORSTPRUIT,PROCEED STRAIGHT AND PASS VERENA DROP OFF ALONG THE ROUTE,PROCEED STRAIGHT INTO DENNILTON, TURN RIGHT INTO DENNILTON TAXI RANK DROP OFF AND LOAD AND RETURN SAME ROUTE TO DUNSWART STATION AXI RANK.
- 7.1.1.5 DUNSWART STATION TAXI RANK (Origin), SIYABUSWA TAXI RANK (Destination) -GPEMM(BTALD)0166(1001JS10024O10198864)FROM DUNSWART STATION TAXI RANK LOAD, TURN LEFT COMMISSIONER STREET, TURN RIGHT INTO MAIN REEF ROAD PROCEED STRAIGHT AND JOIN PRINCESS AVENUE, PROCEED STRAIGHT AND JOIN NEW MODDER ROAD,TURN LEFT INTO SNAKE ROAD,PROCEED STRAIGHT AND JOIN PRETORIA ROAD, PROCEED STRAIGHT AND JOIN BAPSFONTAIN R25, TURN LEFT INTO EKANDUSTRIA R568,PROCEED STRAIGHT AND PASS KWA-MHLANGA, PROCEED STRAIGHT AND PASS VAALBANK TURN RIGHT INTO MAPHOHLA INTO SIYABUSWA TAXI RANK DROP OFF AND LOAD AND RETURN BACK SAME ROUTE TO DUNSWART STATION TAXI RANK.
- 7.1.1.5 BENONI STATION TAXI RANK (Origin), Groblersdal (Groblersdal) (Destination) -GPEMM(BTALD)0169(1000P15201NM10198865)FROM BENONI STATION TAXI RANK LOAD, TURN LEFT INTO LUTON ROAD, TURN LEFT INTO LIVERPOOL ROAD, TURN RIGHT INTO HARPUR AVENUE, TURN RIGHT INTO VOORTREKKER STREET, TURN LEFT INTO R23, PROCEED STRAIGHT AND JOIN SNAKE ROAD, PROCEED STRAIGHT AND JOIN PRETORIA ROAD R25 (BAPSFONTEIN), PROCEED STRAIGHT AND PASS BRONKHORSPRUIT, PAS VERENA, PROCEED STRAIGHT AND PASS DENNILTON . TURNRIGHTITNO R25, PROCEED STRAIGHT AND JOIN VAN RIEBEECK STREET, TURN RIGHT INTO VOORTREKKER STREET, TURN LEFT INTO KLIP STREET INTO GROBLERSDAL TAXI RANK DROP OFF AND LOAD AND RETURN BACK SAME ROUTE TO BENONI STATION TAXI RANK.
- 7.1.1.5 BENONI STATION TAXI RANK (Origin), Vryheid Taxi Rank (Destination) -GPEMM(BTALD)1133(1000P12001A410198868)BENONI STATION TAXI RANK VRYHEID TAXI RANK FROM BENONI STATION TAXI RANK LOAD,TURN RIGHT INTO LUTON ROAD, TURN RIGHT INTO LIVERPOOL STREET, TURN LEFT INTO LANCASTER ROAD, TURN RIGHT INTO R23 HEIDELBURG ROAD,TURN LEFT INTO N3,TURN LEFT ITNO R23,PROCEED STRAIGHT INTO BALFOUR ROAD,PROCEED STRAIGHT INTO STANDERTON,TURN RIGHT INTO WALTER SISULU DRIVE,TURN LEFT INTO DR. NELSON MANDELA DRIVE,RETURN BACK TO R23,PROCEED STRAIGHT INTO DAN PIENAAR STREET IN VOLKRUST,TURN LEFT INTO JOUBERT STREET,

TURN RIGHT INTO LAINGSNEK STREET, PROCEED STRAIGHT INTO N11, PROCEED STRAIGHT AND TURN RIGHT INTO ALLEN STREET IN NEW CASTLE, INTO NEWCASTLE TAXI RANK DROP OFF, TURN LEFT INTO ALLEN STREET, PROCEED STRAIGHT AND JOIN N11, PROCEED STRAIGHT AND TURN LEFT INTO R68, TURN LEFT INTO R621, PROCEED STRAIGHT INTO KARREL LANDMAN STREET, TURN LEFT INTO VICTORIA STREET, INTO DUNDEE TAXI RANK DROP OFF, PROCEED STRAIGHT INTO R34, PROCEED STRAIGHT AND PASS KNGSLEY, BLOODRIVER, PROCEED STRAIGHT INTO CHURH STREEET, TURNLEFT INTO VRYHEID TAXI RANK DROP OFF AND LOAD AND RETURN BACK SAME ROUTE TO BENONI STATION TAXI RANK.

- 7.1.1.6 DAVEYTON CENTRAL TAXI RANK (Origin), Ermelo (Ermelo) (Destination) -GPEMM(BTALD)0140(1001JU82026010198869)FROM DAVEYTON CBD TAXI RANK LOAD,TURN RIGHT INTO EISELEN STREET,PROCEED STRAIGHT AND JOIN HEALD STREET, TURN RIGHT KINGSWAY ROAD, TURN LEFT INTO PAUL KRUGER ROAD R51,TURN LEFT INTO FOURTH STREET, TURN LEFT INTO ERMELO ROAD R29 ,PROCEED STRAIGHT AND PASS BETHAL N17 ,PROCEED STRAIGHT AND TURN RIGHT INTO ERMELO TAXI RANK DROP OFF AND LOAD AND RETURN BACK SAME ROUTE TO DAVEYTON CBD TAXI RANK.
- 7.1.1.6 DAVEYTON CENTRAL TAXI RANK (Origin), KING WILLIAMSTOWN TAXI RANK (Destination) -GPEMM(BTALD)1121(1001JU10024Q00198871)FROM DAVEYTON CBD TAXI RANK LOAD,TURN RIGHT INTO EISELEN STREET, PROCEED STRAIGHT INTO HEADLD STREET,TURN RIGHT INTO KINGSWAY ROAD,TURN LEFT INTO PAUL KRUGER ROAD R51, TURN LEFT INTO N1, TURN RIGHT INTO 12, PROCEED STRAIGHT AND PASS THE FOLLOWING TOWNS :SASOL, KROONSTAD, VENTERSBURG,WYNBURG,BLOEMFONTEIN, RIEDERSBURG,SMITHFIELD,ROUXVILLE,PROCEED STRAIGHT INTO ALIWAL NORTH, DROP OFF,PROCEED STRAIGHT INTO JAMESTOWN DROP OFF,PROCEED STRAIGHT INTO QUEENSTOWN DROP OFF,PROCEED STRAIGHT INTO CATHCART DROP OFF,PROCEED STRAIGHT INTO STUTTERHEIM DROP OFF,PROCEED STRAIGHT AND TURN RIGHT INTO R46,PROCEED STRAIGHT INTO KING WILLIAM STOWN, INTO KING WILLIAMSTOWN TAXI RANK DROP OFF AND LOAD AND RETURN BACK SAME ROUTE TO DAVEYTON CBD TAXI RANK .
- 7.1.1.6 DAVEYTON MAIN TAXI RANK (Origin), Graskop (Graskop) (Destination) -GPEMM(BTALD)0159(1001K08200XO10225148)FROM DAVEYTON TAXI RANK TO MATIBIDI TAXI RANK.

## FORWARD JOURNEY:

FROM DAVEYTON MAIN TAXI RANK, DAVEYTON, DISTRICT BENONI IN EKURHULENI METROPOLITAN MUNICIPALITY AT GAUTENG PROVINCE, PROCEED TO HEALD STREET, TURN LEFT INTO KINGSWAY AND CONTINUE WITH KINGSWAY TO THE R22 ON-RAMP. PROCEED ALONG THE R22 TO WITBANK WHERE THE R22 BECOMES THE N4. CONTINUE ON THE N4 VIA MIDDLEBURG TO BELFAST. AT BELFAST TURN ONTO THE R540 TO LYDENBURG AT LYDENBURG TURN ONTO THE R36 AND TRAVEL VIA OHRIGSTAD TO MOGABA WHERETHE VEHILCE WILL TURN ONTO R532 AND TRAVEL TO 96 MATIBIDI LOCATION, SITUATED ON ELANDSFONTEIN 435, DISTRUCT PLIGRIMS REST IN MPUMALANGA PROVINCE.

# **RETURN JOURNEY:**

FROM 96 MATIBIDI LOCATION, SITUATED ON ELANDSFONTEIN 435 DISTRICT PILGRIMS REST, THE VEHICLE WILL TRAVEL ALONG R532 TO MOGABA AND THEN TURN ONTO THE R36 AND TRAVEL VIA OHRIGSTAD TO LYDENBURG AT LYDENBURG THE VEHICLE WILL TURN ONTO THE R540 AND TRAVEL TO BELFAST AT BELFAST CONTINUE ON THE N4 VIA MIDDLEBURG PROCEED ALONG N4 TO WITBANK WHERE THE N4 BECOMES THE R22 TAKE THE R22 OFF-RAMP AND TRAVEL TO KINGSWAY AND CONTINUE WITH KINGSWAY TURNING RIGHT INTO HEALD STREET AND PROCEED TO DAVEYTON MAIN TAXI RANK, DAVEYTON DISTRICT BENONI AT EKURHULENI METROPOLITAN MUNICIPALITY IN GAUTENG PROVINCE.

1) AOGPGP0125493 2) Elizabeth Mthembu 6106080313082	<ol> <li>9421 SIBEKO STREET, THOKOZA EXT 2,</li></ol>
2	ALBERTON, 1426 Greater Alberton Taxi Association
<ul><li>4) not available New OL</li><li>6)</li></ul>	5) 1 x 15 (Seating) Gazette Number: EKU - New App 31 (10 Sep 2018)

7.1.) Proposed List of Routes

7.1.1.) Minibus taxi-type service

7.1.1.1. THOKOZA TEMPORARY ALLOCATED TAXI RANK (Origin), BRAKENHURST TEMPORARY ALLOCATED TAXI RANK (Destination) - GPEMMGATA0723A1(1001P01001P700051995)FROM THOKOZA TEMPORARY ALLOCATED TAXI RANK LOAD, TURN LEFT INTO KHUMALO STREET, TURN RIGHT INTO YENDE STREET, TURN RIGHT INTO K146 TURN LEFT INTO R556, TURN RIGHT INTO J.G.STRYDOM STREET DROP OFF AND LOAD, TURN LEFT INTO HENNIE ALBERT DROP OFF AND LOAD, TURN RIGHT INTO RAE FRANKEL STREET DROP OFF AND LOAD, PROCEED STRAIGHT AND JOIN PRINCE ALBERT DROP OFF AND LOAD, TURN LEFT INTO VERMOOTEN STREET DROP OFF AND LOAD, TURN RIGHT INTO ABEL MOLLER STREET DROP OFF AND LOAD, PROCEED STRAIGHT AND TURN RIGHT INTO DELPHINIUM STREET DROP OFF AND LOAD, PROCEED STRAIGHT AND

TURN RIGHT INTO DE VAAL STREET DROP OFF AND LOAD, PROCEED STRAIGHT AND TURN RIGHT INTO RAE FRANKEL STREET DROP OFF AND LOAD AND RETURN BACK SAME ROUTE TO THOKOZA TEMPORARY ALLOCATED TAXI RANK.

- 7.1.1.2. PALMRIDGE TEMPORARY ALLOCATED TAXI RANK (Origin), VAN RIEBEECK TAXI RANK(ALBERTON) (Destination) - GPEMMGATA0714(10009X1000AR00051987)FROM PALMRIDGE TEMPORARY ALLOCATED TAXI RANK LOAD, TURN RIGHT INTO CELTIS ROAD, TURN RIGHT INTO TEEBOS LANE ROAD, TURN RIGHT INTO K91, TURN LEFT INTO K46, PROCEED STRAIGHT AND TURN RIGHT INTO KLIPRIVIER, TURN LEFT INTO VEREENIGING ROAD, TURN LEFT INTO HEIDELBURG ROAD, TURN RIGHT INTO VOORTREKER ROAD DROP OFF AND LOAD, TURN LEFT INTO PENZANCE STREET, TURN RIGHT INTO CLINTON ROAD, TURN RIGHT INTO REDRUTH STREET, DROP OFF AND LOAD, PROCEED STRAIGHT INTO 7TH AVENUE DROP OFF AND LOAD, TURN RIGHT INTO HENDRICK POTGIETER STREET DROP OF AND LOAD, TURN LEFT INTO VOR RIBHT INTO HENDRICK POTGIETER STREET DROP OF AND LOAD, TURN LEFT INTO VAN RIBBEECK TAXI RANK DROP OFF AND LOAD AND RETURN BACK SAME ROUTE TO PALMRIDGE TEMPORARY ALLOCATED TAXI RANK.
- 7.1.1.3. THOKOZA TEMPORARY ALLOCATED TAXI RANK (Origin), KRITZINGER STREET(VERWOERD PARK) (Destination) -GPEMMGATA0713(1001LN1000AS00051986)FROM THOKOZA TEMPORARY ALLOCATED TAXI RANK LOAD, TURN LEFT INTO KHUMALO STREET, PROCEE3D STRAIGHT INTO BOSWORTH STREET, TURN LEFT INTO VEREENIGING ROAD, PROCEED STRAIGHT AND TURN LEFT INTO HEIDELBURG ROAD, TURN RIGHT INTOI VOORTREKEER STREET, PROCEED STRAIGHT INTO RING ROAD EAST, TURN RIGHT INTO PADSTOW DROP OFF ALONG THE ROAD, TURN RIGHT INTO 2ND AVENUE STREET DROP OFF, PROCEED STRAIGHT INTO KRITZINGER STREET DROP OFF AND LOAD AND RETURN BACK SAME ROUTE TO THOKOZA TEMPORARY ALLOCATED TAXI RANK.
- 7.1.1.4. THOKOZA TEMPORARY ALLOCATED TAXI RANK (Origin), J.G. STRYDOM STREET & POTGIETER STREET (MAYBERRY PARK) (Destination) - GPEMMGATA0716(1001LN1205BZ00051989)FROM THOKOZA TEMPORARY ALLOCATED TAXI RANK, TURN LEFT INTO KHUMALO STREET, PROCEED STRAIGHT AND JOIN POTGIETER ROAD DROP OFF AND LOAD, TURN LEFT INTO BENTONITE STREET DROP OFF AND LOAD, TURN LEFT INTO FLAMINK STREET DROP OFF AND LOAD, PROCEED STRAIGHT AND TURN RIGHT INTO DELPHINIUM STREET DROP OFF AND, LOAD, TURN RIGHT INTO J.G. STRYDOM STREET DROP OFF AND LOAD AND RETURN BACK SAME ROUTE TO THOKOZA TEMPORARY ALLOCATED TAXI RANK.
- 7.1.1.5. THOKOZA TEMPORARY ALLOCATED TAXI RANK (Origin), CORNER GARFIELD, POTGIETER STREET & SWARTKOPPIES/ALRODE SNACK BAR TEMPORARY ALLOCATED TAXI RANK(ALROD -GPEMMGATA0715(1001LN1000AE00051988)FROM THOKOZA TEMPORARY ALLOCATED TAXI RANK LOAD, TURN LEFT INTO KHUMALO STREET, PROCEED STRAIGHT INTO BOSWORTH STREERT, TURN LEFT INTO POT GIETER STREET DROP OFF AND LOAD, PROCEED STRAIGHT AND TURN RIGHT INTO DAN JACOBS STREET DROP OFF AND LOAD, TURN LEFT INTO CHRIS STREET OR ARNOLD STREET DROP OFF AND LOAD, TURN LEFT INTO GARFIELD STREET DROP OFF AND LOAD, TURN LEFT INTO SWARTKOPPIES STREET, TURN LEFT INTO POTGIEER STREET DROP OFF AND LOAD AND RETURN BACK SAME ROUTE TO THOKOZA TEMPORARY ALLOCATED TAXI RANK.
- 7.1.1.6. PALMRIDGE TEMPORARY ALLOCATED TAXI RANK (Origin), JOHANNESBURG CORNER JOUBERT STREET & BREE STREET TEMPORARY ALLOCATED TAXI RANK (Destination) -GPEMMGATA0719A1(10009X1001NX10051992)FROM PALMRIDGE TEMPORARY ALLOCATED TAXI RANK LOAD, PROCEED STRAIGHT INTO CELTIS STREET, TURN RIGHT INTO TEEBOS LYN, PROCEED STRAIGHT AND JOIN PIETERSON ROAD, TURN RIGHT INTO ABRAHAM STREET, INTO ADEN PARK TAXI RANK LOAD, RETURN BACK TO ABRAHAM STREET AND JOIN PIETERSON STREET, TURN LEFT INOT K146, PROCED STRAIGHT AND TURN RIGHT INTO R556, PROCEED STRAIGHT INTO BOYSENS STREET DROP OFF AND LOAD, TURN RIGHT INTO SAUER STREET DROP OFF, TURN RIGHT INTO BREE STREET DROP OFF AND LOAD,

RETURN ROUTE: FROM BREE AND JOUBERT STREET TAXI RANK, TURN RIGHT INTO JEPPE STREE, TURN LEFT INTO SIMMONDS STREET, PROCEED STRAIGHT AND JOIN BOYSENS STREET, TURN LEFT INTO R556, TURN RIGHT INTO K146, TURN RIGHT INTO K91, AND RETURN BACK SAME ROUTE TO PALMRIDGE TEMPORARY ALLOCATED TAXI RANK.

7.1.1.7. PALMRIDGE TEMPORARY ALLOCATED TAXI RANK (Origin), JOHANNESBURG CORNER JOUBERT STREET & BREE STREET TEMPORARY ALLOCATED TAXI RANK (Destination) -GPEMMGATA0719(10009X1001NX10051991)FROM PALMRIDGE TEMPORARY ALLOCATED TAXI RANK LOAD, PROCEED STRAIGHT INTO CELTIS STREET, TURN RIGHT INTO TEEBOS LYN, PROCEED STRAIGHT AND TURN RIGHT INTO K91, TURN LEFT INTO K146, PROCEED STRAIGHT AND TURN LEFT INTO R556, PROCEED STRAIGHT AND TURN RIGHT INTO BOYSENS ROAD DROP OFF AND LOAD,TURN RIGHT INTO SAUER STREET DROP OFF, TURN RIGHT INTO BREE STREET DROP OFF AND LOAD,

RETURN ROUTE: FROM BREE AND JOUBERT STREET TAXI RANK, TURN RIGHT INTO JEPPE STREET, TURN 339

LEFT INTO SIMMONDS STREET, PROCEED STRAIGHT AND JOIN BOYSENS STREET, TURN LEFT INTO R556, TURN RIGHT INTO K146, TURN RIGHT INTO K91, AND RETURN BACKI SAME ROUTE TO PALMRIDGE TEMPORARY ALLOCATED TAXI RANK.

- 7.1.1.8. THOKOZA TEMPORARY ALLOCATED TAXI RANK (Origin), BRAKENHURST TEMPORARY ALLOCATED TAXI RANK (Destination) - GPEMMGATA0723(1001P01001P700051994)FROM THOKOZA TEMPORARY ALLOCATED TAXI RANK LOAD, TURN LEFT INTO KHUMALO STREET, PROCEED STRAIGHT INTO BOSWORTH STREET, TURN LEFT INTO POTGIETER STREET DROP OFF AND LOAD, PROCEED STRAIGHT AND TURN LEFT INTO SWAARTKOPPIES ROAD, TURN LEFT INTO VERMOOTEN ROAD DROP OFF AND LOAD, TURN LEFT INTO ABEL MOLLER STREET DROP OFF AND LOAD, RETURN BACK TO VERMOOTEN STREET, PROCEED STRAIGHT INTO PRINCE ALBERT STREET DROP OFF AND LOAD, PROCEED STRAIGHT AND JOIN RAE FRANKEL STREET DROP OF AND LOAD, TURN LEFT INTO HENNIE ALBERT STREET DROP OFF AND LOAD, PROCEED STRAIGHT AND TURN RIGHT INTO ANDRIES STREET DROP OFF AND LOAD, TURN RIGHT INTO DE VAAL STREET DROP OFF AND LOAD, PROCEED STRAIGHT AND TURN RIGHT INTO RAE FRANKEL STREET DROP OFF AND LOAD, BACK SAME ROUTE TO THOKOZA TEMPORARY ALLOCATED TAXI RANK.
- 7.1.1.9. PHOLA PARK TAXI RANK(THOKOZA) (Origin), JOHANNESBURG NOORD STREET TEMPORARY ALLOCATED TAXI RANK (Destination) - GPEMMGATA0722(10010X1001ND10051993)FROM PHOLA PARK TAXI RANK LOAD, TURN RIGHT INTO YENDE STREET, TURN RIGHT INTO K146, PROCEED STRAIGHT AND JOIN R556, PROCEED STRAIGHT AND JOIN J.G.STRYDOM STREET, TURN LEFT INTO HENNIE ALBERT STREET, TURN RIGHT INTO MICHELLE STREET, TURN LEFT AND JOIN R59, TURN RIGHT INTO SOUTH RAND ROAD, PROCEED STRAIGHT AND TURN LEFT INTO HEIDELBURG ROAD, PROCEED STRAIGHT INTO JOE SLOVO DRIVE, TURN LEFT INTO END STREET, TURN LEFT INTO WEMMER JUBILLE STREET, TURN RIGHT INTO VON WILLIEGH DROP OFF, TURN LEFT INTO JEPPE STREET DROP OFF, TURN RIGHT INTO KRUIS STREET DROP OFF, TURN RIGHT INTO BREE STREET DROP OFF, TURN LEFT INTO PLEIN STREET, TURN RIGHT INTO NOORD TEMPORARY ALLOCATED TAXI RANK DROP OFF AND LOAD. RETURN ROUTE: FROM NOORD RANK TURN RIGHT INTO END STREET, TURN LEFT INTO ROCKEY STREET,

TURN RIGHT INTO SIVEWRIGHT STREET, PROCEED STRAIGHT AND JOIN M2, POROCEED STRAIGHT AND JOIN HEIDELBURG ROAD BACK TO PHOLA PARK TAXI RANK.

- 7.1.1.1 THOKOZA TEMPORARY ALLOCATED TAXI RANK NEXT TO COUNCIL ADMINSTRARTION OFFICES (Origin), RESIDENSIA TEMPORARY ALLOCATED TAXI RANK(SHELL GARAGE) (Destination) -GPEMMGATA0703(1001LN1001JK10051973)FROM THOKOZA TEMPORARY ALLOCATED TAXI RANK NEXT TO COUNCIL ADMINISTRATION OFFICES LOAD, PROCEED STRAIGHT INTO KHUMALO STREET, PROCEED AND TURN RIGHT INTO POTGIETER STREET, TURN RIGHT INTO OLD VEREENIGING ROAD, PROCEED STRAIGHT AND TURN RIGHT INTO KLIPRIVIER ROAD DROP OFF NEXT TO NAMPAK INDUSTRIAL AREA, PROCEED STRAIGHT ON KLIPRIVIER ROAD, PROCEED AND JOIN M61 PROCEED STRAIGHT AND JOIN SPRINGBOK ROAD TURN RIGHT INTO R551 (DE DEUR) DROP OFF PROCEED AND TURN RIGHT INTO R82 JOHANNESBURG ROAD, TURN LEFT INTO R551 PROCEED AND TURN LEFT INTO SEBE STREET PROCEED STRAIGHT INTO RESIDENSIA TEMPORARY ALLOCATED TAXI RANK (SHELL GARAGE) DROP OFF AND LOAD, RETURN
- 7.1.1.1 THOKOZA TEMPORARY ALLOCATED TAXI RANK NEXT TO COUNCIL ADMINSTRARTION OFFICES (Origin), VEREENIGING TAXIDO JUCTION TAXI RANK (Destination) - GPEMMGATA0702(1001LN1001I310051972)FROM TEMPORARY ALLOCATED TAXI RANK NEXT TO COUNCIL ADMINSTRATION OFFICES LOAD, PROCEED STRAIGHT INTO KHUMALO STREET, PROCEED AND TURN RIGHT INTO POTGIETER STREET, TURN RIGHT INTO OLD VEREENIGING ROAD, PROCEED STRAIGHT AND TURN RIGHT INTO KLIPRIVEIR ROAD DROP OFF NEXT TO NAMPAK INDUSTRIAL AREA, PROCEED AND TURN LEFT INTO R59 PROCEED STRAIGHT AND OFF RAMP INTO VOORTREKKER STREET DROP OFF, TURN LEFT UNION STREET DROP OFF, TURN LEFT INTO BEACONSFIELD STREET DROP OFF, PROCEED STRAIGHT INTO VEREENIGING TAXIDO JUNCTION TAXI RANK DROP OFF AND LOAD.

RETURN ROUTE: PROCEED STRAIGHT INTO SENATOR MARKS STREET, TURN RIGHT INTO VOORTREKKER STREET ON RAMP INTO R59 RETURN BACK THE SAME ROUTE AND DROP OFF ALONG THE ROUTE THOKOZA TEMPORARY ALLOCATED TAXI RANK NEXT TO COUNCIL ADMINSTRATION OFFICES.

7.1.1.1 THOKOZA TEMPORARY ALLOCATED TAXI RANK NEXT TO COUNCIL ADMINSTRARTION OFFICES (Origin), ALBERTON DU PLESSIS TAXI RANK (Destination) - GPEMMGATA0701A4(1001LN1000AS00051971)FROM THOKOZA TEMPORARY ALLOCATED TAXI RANK NEXT TO COUNCIL ADMNINISTRATION OFFICES LOAD,PROCEED STRAIGHT INTO KHUMALO STREET, PROCEED STRAIGHT INTO BOSWORTH STREET OR TURN LEFT INTO PORTGIETER STREET PROCEED STRAIGHT AND TURN LEFT INTO OLD VEREENIGING ROAD, TURN LEFT INTO HEIDELBURG ROAD ALONG THE ROAD DROP OFF AND LOAD PROCEED STRAIGHT AND TURN RIGHT INTO VOORTREKKER ROAD DROP OFF AND LOAD, PROCEED AND TURN LEFT INTO DU PLESSIS STREET DROP OFF AND PROCEED STRAIGHT AND TURN RIGHT INTO VOORTREKKER ROAD DROP OFF AND LOAD, PROCEED AND JOIN OFF AND LOAD,RETURN BACK SAME ROUTE UNTIL VOORTREKKER ROAD PROCEED AND JOIN SWARTKOPPIES ROAD,TURN LEFT INTO POTGIETER ROAD AND TURN RIGHT INTO KHUMALO STREET DROP OFF AND LOAD AND TURN LEFT INTO NKAKHI STREET DROP OFF AND LOAD, TURN RIGHT INTO YENDE STREET DROP OFF AND LOAD AND RETURN BACK TO THOKOZA TEMPORARY ALLOCATED TAXI RANK NEXT TO COUNCIL ADMINISTRATION OFFICES DROP OFF AND LOAD.

- 7.1.1.1 THOKOZA TEMPORARY ALLOCATED TAXI RANK (Origin), ORANGE FARM TAXI RANK (Destination) -GPEMMGATA0712(1001LN1001BP10051984)FROM THOKOZA TEMPORARY ALLOCATED TAXI RANK LOAD, TURN LEFT INTO KHUMALO STREET, PROCEED STRAIGHT INTO BOSWORTH, TURN LEFT INTO POTGIETER STREET DROP OFF AND LOAD, PROCEED STRAIGHT AND TURN LEFT INTO SWARTKOPPIES ROAD DROP OFF AND LOAD, PROCEED STRAIGHT AND TURN RIGHT INTO R550 VEREENIGING ROAD TURN RIGHT INTO R553 VANDERBIJL ROAD, PROCEED STRAIGHT AND TURN LEFT INTO LINK ROAD, TURN LEFT INTO ORANGE FARM TAXI RANK DROP OFF AND LOAD AND RETURN BACK SAME ROUTE TO THOKOZA TEMPORARY ALLOCATED TAXI RANK.
- 7.1.1.1 PHOLA PARK TAXI RANK(THOKOZA) (Origin), FARADAY TAXI RANK (Destination) -GPEMMGATA0711(10009Z1001JV00051982)FROM PHOLA PARK TAXI RANK LOAD, TURN RIGHT INO YENDE3 STREET, TURN RIGHT INTO K146, PROCEED STRAIGHT AND JOIN R59, PROCEED STRAIGHT AND JOIN N3/N12, PROCEED STRAIGHT INTO SOUTH RAND ROAD, TURN LEFT INTO HEIDELBURG ROAD, PROCEED STRAIGHT AND JOIN JOE SLOVO DRIVE, TURN LEFT INTO END STREET, TURN LEFT INTO WEMMER JUBILLE STREET, TURN LEFT INTO ELOFF STREET, PROCEED STRAIGHT AND TURN LEFT INTO FARADAY TAXI RANK DROP OFF AND LOAD AND RETURN BACK SAME ROUTE TO THOKOZA TEMPORARY ALLOCATED TAXI RANK.
- 7.1.1.1 THOKOZA TEMPORARY ALLOCATED TAXI RANK (Origin), DIMAPAINT TAXI RANK (Destination) -GPEMM(GATA)0717(1001P01001P600119764)FROM THOKOZA TEMPORARY ALLOCATED TAXI RANK LOAD, PROCEED STRAIGHT INTO BOSWORTH STREET DROP OFF AND LOAD, TURN RIGHT INTO DAN JACOBS STREET DROP OFF AND LOAD, TURN LEFT INTO OLD VEREENIGING ROAD DROP OFF AND LOAD, TURN LEFT INTO COMBRINK STREET DROP OFF AND LOAD, TURN LEFT INTO GARFIELD STREET DROP OFF AND LOAD AND RETURN BACK SAME ROUTE TO THOKOZA TEMPORARY ALLOCATED TAXI RANK.
- 7.1.1.1 THOKOZA TEMPORARY ALLOCATED TAXI RANK (Origin), ZONKIZIZWE TAXI RANK (Destination) -GPEMMGATA0704(1001LN1000A200051974)FROM THOKOZA TEMPORARY ALLOCATED TAXI RANK NEXT TO COUNCIL ADMINISTRATION OFFICES LOAD, PROCEED STRAIGHT INTO KHUMALO STREET PROCEED AND JOIN BOSWORTH STREET, TURN RIGHT INTO POTGIETER STREET, TURN RIGHT INTO OLD VEREENIGING ROAD, PROCEED STRAIGHT AND TURN LEFT INTO HEIDELBERG ROAD DROP OFF AND LOAD, TURN LEFT INTO ZONKIZIZWE TAXI RANK DROP OFF AND LOAD AND RETURN BACK SAME ROUTE TO THOKOZA TEMPORARY ALLOCATED TAXI RANK NEXT TO COUNCIL ADMINISTRATION OFFICES.
- 7.1.1.1 THOKOZA TEMPORARY ALLOCATED TAXI RANK NEXT TO COUNCIL ADMINSTRARTION OFFICES (Origin), RANDHART(CORNER JACQUELINE STREET AND FORE STREET) PENZACE STREET (Destination) -GPEMMGATA0706(1001LN1354CD00051976)FROM THOKOZA TEMPORARY ALLOCATED TAXI RANK NEXT TO COUNCIL ADMINISTRATION OFFICES LOAD PROCEED STRAIGHT INTO KHUMALO STREET PROCEED AND JOIN BOSWORTH STREET, TURN LEFT INTO POTGIETER STREET, TURN RIGHT INTO SWARTKOPPPIES ROAD, TURN LEFT INTO JACQUELINE STREET DROP OFF AND LOAD ALONG THE ROUTE, PROCEED STRAIGHT AND TURN RIGHT INTO GENERAL ALBERT STREET DROP OFF AND LOAD ALONG THE ROUTE, TURN RIGHT INTO FORE STREET DROP OFF AND LOAD AND RETURN BACK SAME ROUTE TO THOKOZA TEMPORARY ALLOCATED TAXI RANK NEXT TO CONCIL ADMINISTRATION OFFICES.
- 7.1.1.1 ALBERTON TAXI RANK (Origin), VOSLOORUS TRANSFER TAXI RANK (Destination) -GPEMMGATA0705(1000AS1001OA00051975)FROM ALBERTON TAXI RANK LOAD, TURN LEFT INTO PADSTOW STREET, TURN LEFT INTO VOORTREKKER STREET, TURN RIGHT INTO RING ROAD EAST, PROCEED STRAIGHT INTO HEIDELBERG ROAD, TURN LEFT INTO N3, OFF RAMP TO LEONDALE ROAD, TURN RIGHT INTO MOAGI ROAD, TURN LEFT INTO NOMBHELA STREET, TURN RIGHT INTO THEKWANE STREET, TURN LEFT INTO RED SQUARE STREET, TURN RIGHT INTO NOMBHELA STREET, PROCEED STRAIGHT TO GOLD SPOT TAXI RANK DROP OFF AND LOAD, PROCEED STRAIGHT INTO SAM SEKOATI AVENUE, TURN; LEFT INTO SITHOHIMELA STREET, TURN LEFT INTO UMKHOMISO STREET, TURN LEFT INTO MAHOODISA STREET, TURN RIGHT INTO MNGANU ROAD, TURN RIGHT INTO MBANDE STREET, PROCEED STRAIGHT INTO KHOZA ROAD, TURN LEFT INTO ROBOTS, PROCEED STRAIGHT TO JOIN M.C. BOTHA DRIVE, PROCEED STRAIGHT INTO BARRY MARAIS ROAD, TURN LEFT INTO M3, TURN LEFT INTO R554, TURN LEFT INTO M61 SOUTH VEREENIGING ROAD, TURN RIGHT INTO TO DAN JACOBS STREET, TURN RIGHT INTO BOSWORTH STREET, TURN RIGHT INTO POTGIETER STREET, TURN RIGHT IN TO SWARTKPOPPIES ROAD, PROCEED STRAIGHT INTO VOORTTREKKER STREET, TURN INTO RING ROAD WEST, KRITZINGER ROAD TURN TO BLOUTULP ROAD, TURN LEFT INTO JACOBA STREET, TURN RIGHT INTO PRINSLOO STREET, TURN LEFT INTO PIETER UYS, TURN RIGHT INTO HENDRICK POTGIETER STREET, TURN LEFT INTO SEVENTH AVENUE, PROCEED STRAIGHT INTO REDRUTH ROAD, TURN LEFT INTO CLINTON ROAD, TURN LEFT INTO HELSTON ROAD, BACK TO VOORTREKKER STREET.
- 7.1.1.1 THOKOZA TEMPORARY ALLOCATED TAXI RANK NEXT TO COUNCIL ADMINSTRARTION OFFICES (Origin), BARAGWANATH HOSPITAL MAIN TAXI RANK (Destination) - GPEMMGATA0708(1001LN1001GE10051979)FROM

THOKOZA TEMPORARY ALLOCATED TAXI RANK NEXT TO COUNCIL ADMINISTRATION OFFICES LOAD TURN LEFT INTO KHUMALO STREET PROCEED STRAIGHT AND JOIN BOSWORTH STREET LOAD, TURN LEFT INTO POTGIETER STREET LOAD, TURN LEFT INTO SWARTKOPPIES ROAD, PROCEED AND TURN RIGHT INTO R59, PROCEED STRAIGHT AND TURN LEFT INTO N12, PROCEED STRAIGHT INTO KLIPRIVIER ROAD DROP OFF AND LOAD, JOIN XAVIER STREET, TURN RIGHT INTO RIFLE RANGE ROAD(ROBERT SAM) DROP OFF AND LOAD, PROCEED STRAIGHT INTO MANSONCO DROP OFF AND LOAD TURN LEFT AND RIGHT INTO SABAX ROADT TURN RIGHT DROP OFF AND LOAD TURN LEFT INTO AERODROME ROAD DROP OFF AND LOAD, TURN RIGHT INTO SOUTH GATE MALL DROP OFF AND LOAD, TURN LEFT INTO POTCHEFSTROOM ROAD DROP OFF AND LOAD,PROCEED INTO BARAGWANATH HOSPITAL TAXI RANK

- 7.1.1.2 ALBERTON TAXI RANK (Origin), Jane Furse Taxi rank(Ngwaritsi) (Destination) -GPEMMGATA0707(1000AS5000ZM10051977)FROM ALBERTON ROYAL YORK TAXI RANK LOAD TURN LEFT INTO RING ROAD, TURN RIGHT INTO VOORTREKKER STREET, TURN LEFT INTO N12 WITBANK FREEWAY OFF RAMP INTO R21 PASS JOHANNESBURG INTERNATIONAL AIRPORT, OFF RAMP INTO R21, OFF RAMP AND TURN RIGHT INTO R25, PASS BAPSFONTEIN DROP OFF AND LOAD, WELBEKEND DROP OFF AND LOAD, BRONKHORSPRUIT DROP OFF AND LOAD, PROCEED STRAIGHT INTO VERENA DROP OFF AND LOAD, PROCEED STRAIGHT INTO DINELTON DROP OFF AND LOAD, TURN RIGHT INTO VAN RIEBEECK STREET, AT GROBLESDAL DROP OFF AND LOAD, JOIN STOFBURG ROAD TURN LEFT INTO MOTETEMA ROAD ALONG THE ROUTE DROP OFF AND LOAD, AT TAFELKOP DROP OFF AND LOAD, LUKAU DROP OFF AND LOAD, AT MONSTERLOS DROP OFF AND LOAD, TURN LEFT INTO VLEISBOOM ROAD ALONG THE ROUTE DROP OFF AND LOAD, TURN LEFT INTO VLEISBOOM ROAD ALONG THE ROUTE DROP OFF AND LOAD, TURN LEFT INTO VLEISBOOM ROAD ALONG THE ROUTE DROP OFF AND LOAD, TURN LEFT INTO VLEISBOOM ROAD ALONG THE ROUTE DROP OFF AND LOAD, TURN LEFT INTO VLEISBOOM ROAD ALONG THE ROUTE DROP OFF AND LOAD, TURN LEFT INTO VLEISBOOM ROAD ALONG THE ROUTE DROP OFF AND LOAD, TURN LEFT INTO VLEISBOOM ROAD ALONG THE ROUTE DROP OFF AND LOAD, TURN LEFT INTO VLEISBOOM ROAD ALONG THE ROUTE DROP OFF AND LOAD, TURN LEFT INTO VLEISBOOM ROAD ALONG THE ROUTE DROP OFF AND LOAD, TURN LEFT INTO VLEISBOOM ROAD ALONG THE ROUTE DROP OFF AND LOAD, AT NEBO DROP OFF AND LOAD, GLENCOWIE DROP OFF AND LOAD, TURN RIGHT INTO JANEFURSE TAXI RANK DROP OFF AND LOAD AND RETURN BACK THE SAME ROUTE TO ALBERTON ROYAL YORK TAXI RANK.
- 7.1.1.2 THOKOZA TEMPORARY ALLOCATED TAXI RANK NEXT TO COUNCIL ADMINSTRARTION OFFICES (Origin), ALBERTON DU PLESSIS TAXI RANK (Destination) - GPEMMGATA0701A1(1001LN1000AS00051968)FROM THOKOZA TEMPORARY ALLOCATED TAXI RANK NEXT TO COUNCIL ADMNINSTRATION OFFICES LOAD,PROCEED STRAIGHT INTO KHUMALO STREET, PROCEED STRAIGHT INTO BOSWORTH STREET OR TURN LEFT INTO PORTGIETER STREET PROCEED STRAIGHT AND TURN LEFT INTO OLD VEREENIGING ROAD AND TURN LEFT INTO HEIDELBURG ROAD ALONG THE ROAD DROP OFF AND LOAD PROCEED STRAIGHT AND TURN RIGHT INTO VOORTREKKER ROAD DROP OFF AND LOAD, PROCEED AND TURN LEFT INTO DU PLESSIS STREET DROP OFF AND PROCEED STRAIGHT AND TURN RIGHT INTO DU PLESSIS TAXI RANK DROP OFF AND LOAD,AND RETURN BACK SAME ROUTE TO THOKOZA TEMPORARY ALLOCATED TAXI RANK NEXT TO COUNCIL ADMINSTRATION OFFICES.
- 7.1.1.2 THOKOZA TEMPORARY ALLOCATED TAXI RANK NEXT TO COUNCIL ADMINSTRARTION OFFICES (Origin), ALBERTON PADSTOW TAXI RANK (Destination) - GPEMMGATA0701(1001LN1000AR00051967)FROM THOKOZA TEMPORARY ALLOCATED TAXI RANK NEXT TO COUNCIL ADMNINSTRATION OFFICES LOAD, PROCEED STRAIGHT INTO KHUMULO STREET, PROCEED STRAIGHT INTO BOSWORTH STREET OR TURN LEFT INTO PORTGIETER STREET PROCEED STRAIGHT AND TURN LEFT INTO OLD VEREENIGING ROAD AND TURN LEFT INTO HEIDELBURG ROAD ALONG THE ROAD DROP OFF AND LOAD PROCEED STRAIGHT AND TURN RIGHT INTO VOORTREKKER ROAD DROP OFF AND LOAD, TURN RIGHT INTO PADSTOW STREET,PROCEED STRAIGHT INTO PADSTOW TAXI RANK DROP OFF AND LOAD,AND RETURN BACK SAME ROUTE OR JOIN VOORTREKKER ROAD PROCEED AND JOIN SWARTKOPPIES ROAD,TURN LEFT INTO POTGIETER ROAD AND TURN RIGHT INTO KHUMALO STREET DROP OFF AND LOAD AND TURN LEFT INTO NKAKHI STREET DROP OFF AND LOAD, TURN RIGHT INTO YENDE STREET DROP OFF AND LOAD AND RETURN BACK TO THOKOZA TEMPORARY ALLOCATED TAXI RANK NEXT TO COUNCIL ADMINSTRATION OFFICES DROP OFF AND LOAD.AND RETURN BACK SAME ROUTE TO THOKOZA TEMPORARY ALLOCATED TAXI RANK NEXT TO COUNCIL ADMINISTRATION OFFICES.
- 7.1.1.2 THOKOZA TEMPORARY ALLOCATED TAXI RANK NEXT TO COUNCIL ADMINSTRARTION OFFICES (Origin), ALBERTON NORTH TAXI RANK (Destination) - GPEMMGATA0701A3(1001LN1000AS00051970)FROM THOKOZA TEMPORARY ALLOCATED TAXI RANK NEXT TO COUNCIL ADMINSTRATION OFFICES LOAD, PROCEED STRAIGHT INTO KHUMALO STREET TURN LEFT INTO POTGIETER STREET, PROCEED STRAIGHT AND TURN RIGHT INTO SWARTKOPPIES ROAD ALONG THE ROUTE DROP OFF AND LOAD, PROCEED AND JOIN VOORTREKKER ROAD DROP OFF AND LOAD, PROCEED STRAIGHT AND JOIN HEILSTON STREET, AND TURN RIGHT INTO RING ROAD WEST ROAD, TURN RIGHT INTO CLINTON ROAD DROP OFF AND LOAD, TURN RIGHT INTO RED RUTH STREET DROP OFF AND LOAD. PROCEED STRAIGHT AND JOIN SEVENTH AVENUE TURN RIGHT INTO HENDRIK POTGIETER STREET, TURN LEFT INTO PIETER UYS AVENUE, TURN LEFT INTO RADIO ROAD ANDTURN RIGHT INTO FIRST AVENUE AND TURN RIGHT INTO ALBERTON STATION ROAD DROP OFF AND LOAD AND RETURN TO ALBERTON NORTH TAXI RANK DROP OFF AND LOAD AND RETURN BACK SAME ROUTE TO THOKOZA TEMPORARY ALLOCATED TAXI RANK NEXT TO COUNCIL ADMINISTRATION OFFICES DROP OFF AND LOAD, PROCEED STRAIGHT INTO KHUMALO STREET DROP OFF AND LOAD AND TURN LEFT INTO NKAKHI STREET DROP OFF AND LOAD, TURN RIGHT INTO YENDE STREET DROP OFF AND LOAD AND RETURN BACK TO THOKOZA TEMPORARY ALLOCATED TAXI RANK NEXT TO COUNCIL ADMINISTRATION OFFICES DROP OFF AND LOAD.

7.1.1.2 THOKOZA TEMPORARY ALLOCATED TAXI RANK NEXT TO COUNCIL ADMINSTRARTION OFFICES (Origin), ALBERTON NORTH TAXI RANK (Destination) - GPEMMGATA0701A2(1000AG1000AS00051969)FROM THOKOZA TEMPORARY ALLOCATED TAXI RANK NEXT TO COUNCIL ADMINSTRATION OFFICES LOAD, PROCEED STRAIGHT INTO KHUMALO STREET, PROCEED STRAIGHT INTO BOSWORTH STREET OR TURN LEFT INTO PORTGIETER STREET PROCEED STRAIGHT AND TURN LEFT INTO OLD VEREENIGING ROAD AND TURN LEFT INTO HEIDELBURG ROAD ALONG THE ROAD DROP OFF AND LOAD PROCEED STRAIGHT AND TURN RIGHT INTO VOORTREKKER ROAD DROP OFF AND LOAD, PROCEED STRAIGHT AND JOIN HEILSTON STREET, AND TURN RIGHT INTO RING ROAD WEST ROAD TURN RIGHT INTO CLINTON ROAD DROP OFF AND LOAD, TURN RIGHT INTO RED RUTH STREET DROP OFF AND LOAD, PROCEED STRAIGHT AND JOIN SEVENTH AVENUE TURN RIGHT INTO HENDRIK POTGIETER STREET, TURN LEFT INTO PIETER UYS AVENUE, TURN LEFT INTO RADIO ROAD AND TURN RIGHT INTO FIRST AVENUE AND TURN RIGHT INTO ALBERTON STATION ROAD DROP OFF AND LOAD AND RETURN TO ALBERTON NORTH TAXI RANK DROP OFF AND LOAD AND RETURN BACK SAME ROUTE TO THOKOZA TEMPORARY ALLOCATED TAXI RANK NEXT TO COUNCIL ADMINISTRATION OFFICES DROP OFF AND LOAD, PROCEED STRAIGHT INTO KHUMALO STREET DROP OFF AND LOAD AND TURN LEFT INTO NKAKHI STREET DROP OFF AND LOAD, TURN RIGHT INTO YENDE STREET DROP OFF AND LOAD AND RETURN BACK TO THOKOZA TEMPORARY ALLOCATED TAXI RANK NEXT TO COUNCIL ADMINSTRATION OFFICES DROP OFF AND LOAD.

HANNESBURG,
IATION
(10 Sep 2018)
;

- 7.1.) Proposed List of Routes
- 7.1.1.) Minibus taxi-type service
- 7.1.1.1. KEMPTON PARK HOLDING AREA TEMPORARY ALLOCATED TAXI RANK (Origin), POMONA CORNER HIGH STREET AND THOMAS STREET TEMPORARY ALLOCATED TAXI RANK (Destination) -GPEMMKPTA1410(1001TJ1001TR00054650)FROM KEMPTON PARK HOLDING TEMPORARY ALLOCATED TAXI RANK LOAD TURN RIGHT INTO PRETORIA ROAD TURN LEFT INTO PARK STREET TURN RUGHT LANGENHOVEN STREET TURN LEFT INTO ALBATROS PROCEED STRAIGHT TO POMONA ROAD DROP OFF AND LOAD PROCEED STRAIGHT TO 3RD AVENUE PROCEED STRAIGHT TO ELM ROAD TURN RIGHT INTO GLEN GORIE STREET PROCEED TO BENONI TURN RIGHT INTO QUEENSBERY STREET DROP OFF AND LOAD, PROCEED AND TURN LEFT AT THOMAS DROP OFF AND LOAD TURN RIGHT OR LEFT INTO HIGH ROAD DROP OFF AND LOAD PROCEED ON LEFT ON HIGH ROAD TURN RIGHT INTO GREAT NORTH TURN LEFT INTO POMONA ROAD TO JOIN ALBATROS TURN RIGHT CIPRESS STREET AND TURN LEFT TO JOIN PARK STREET OR TURN RIGHT INTO GLADIATOR AND TURN LEFT TO JOIN PARK TURN RIGHT AT PRETORUIS STREET AND LEFT INTO KEMPTON PARK HOLDING AREA.
- 7.1.1.2. KEMPTON PARK HOLDING AREA TEMPORARY ALLOCATED TAXI RANK (Origin), DAVEYTON SQUARE TAXI RANK (Destination) - GPEMMKPTA1416(1001TJ1001TP00054651)FROM KEMPTON PARK HOLDING AREA TEMPORARY ALLOCATED TAXI RANK LOAD TURN RIGHT INTO PRETORIA ROAD TURN LEFT INTO PARKS ROAD (3 OPTIONS) GLADIATOR, CYPRESS AND LANGENHOVEN TURN RIGHT INTO ALBATROS PROCEED STRAIGHT INTO POMONA ROAD PROCEED TO 3RD AVENUE PROCEED STRAIGHT INTO ELM ROAD PROCEED STRAIGHT INTO BIRCH ROAD TURN LEFT INTO ZESFONTEIN ROAD TURN RIGHT INTO GELDENHUIS ROAD TURN RIGHT INTO KERK STREET TURN LEFT INTO LURIE STREET PROCEED STRAIGHT TO JOIN TURTON PROCEED STRAIGHT TO ESSELEN TURN RIGHT INTO EMBUSWENI TO JOIN DAVEYTON SQUARE TAXI RANK DROP OFF AND LOAD, AND RETURN BACK SAME ROUTE TO ISANDO/CROWN CORK TAXI RANK AT FOUNDARY ROAD.
- 7.1.1.3. KEMPTON PARK HOLDING AREA TEMPORARY ALLOCATED TAXI RANK (Origin), BOKSBURG DUNSWART TAXI RANK (Destination) - GPEMMKPTA1412(1001TJ1001TN00054654)FROM KEMPTON PARK HOLDING AREA TEMPORARY ALLOCATED TAXI RANK LOAD TURN LEFT INTO PRETORIA ROAD TURN RIGHT INTO CENTRAL AVENUE TO JOIN VOORTREKKER ROAD, JOIN R21 PROCEED STRAIGHT TO JOIN RIETFONTEIN DROP OFF AND LOAD AT EAST RAND MALL PROCEED STRAIGHT AND DROP OFF ALONG THE ROAD TURN LEFT INTO CARSON STREET TO JOIN MAIN REEF ROAD INTO THE DUNSWART TAXI RANK , RETURN ON R21 TURN LEFT INTO GRIFFITHS STREET DROP OFF TURN RIGHT INTO PRETORIA ROAD DROP OFF PROCEED TO YORK STREET PROCEED STRAIGHT TO PRETORIA ROAD TURN LEFT INTO A HOLDING AREA .
- 7.1.1.4. KEMPTON PARK HOLDING AREA TEMPORARY ALLOCATED TAXI RANK (Origin), BOKSBURG DUNSWART TAXI RANK (Destination) - GPEMMKPTA1412A1(1001TJ1001TN00054655)FROM KEMPTON PARK HOLDING AREA TEMPORARY ALLOCATED TAXI RANK LOAD TURN RIGHT INTO PRETORIA ROAD TURN LEFT INTO PARK STREET, TURN RIGHT INTO GLADIATOR STREET/ CYPRESS/ LANGENHOVEN STREET TURN RIGHT INTO

ALBATROS STREET DROP OFF AND LOAD ALONG THE ROUTE PROCEED STRAIGHT AND TURN AND RIGHT INTO GREAT NORTH TURN RIGHT INTO ATLAS ROAD DROP OFF AND LOAD PROCEED STRAIGHT AND TURN LEFT AND RIGHT INTO MAIN REEF ROAD INTO DUNSWART DROP OFF AND LOAD.

7.1.1.5. KEMPTON PARK HOLDING AREA TEMPORARY ALLOCATED TAXI RANK (Origin), ALEXANDRA (WYNBERG) CORNER 4TH STREET AND NORTH STREET (Destination) - GPEMMKPTA1414(1001TJ1001TT10054652)FROM KEMPTON PARK HOLDING AREA TEMPORARY ALLOCATED TAXI RANK LOAD TURN RIGHT INTO PRETORIA TURN RIGHT INTO PLEIN STGREET TURN RIGHT INTO ZUURFONTEIN ROAD LEFT INTO PARKLAND ROAD LEFT INTO MODDERFONTEIN PROCEED STRAIGHTDROP OFF AND LOAD RIGHT INTO WORDS WORTH PROCEED TO MAIN ROAD PROCEED STRAIGHT INTO CUNNING ROAD DROP OFF AND LOAD PROCEDE STRAIGHT TURN LEFT INTO WYNBERG/ LONDON ROAD PROCEED STRAIGHT TO ARKWRIGHT TURN RIGHT INTO 3RD STREET TURN L EFT DROP OFF AND LOAD AND TURN RIGHT INTO 4TH STREET PROCEED TO ALEXANDRA (WYNBERG) CORNER 4TH STREET AND NORTH STREET.

#### ALTERNATIVE ROUTE:

FROM CUNNING ROAD PROCEED STRAIGHT TO 13TH AVENUE DROP OFFR AND LOAD TURN LEFT INTO ROOSEVELDT DROP OFF ALONG THE ROUTE, TURN RIGHT INTO 1ST AVENUE TURN LEFT INTO 2ND STREET TURN LEFT AND TURN RIGHT INTO 4TH STREET AT THE TAXI RANK DROP OFF AND LOAD RETURN SAME ROUTE.

- 7.1.1.6. KEMPTON PARK HOLDING AREA TEMPORARY ALLOCATED TAXI RANK (Origin), BRAKPAN TAXI RANK (Destination) - GPEMMKPTA1413(1001TJ1001O700054653)FROM KEMPTON PARK HOLDING AREA TEMPORARY ALLOCATED TAXI RANK LOAD TURN LEFT INTO PRETORIA ROAD ,TURN RIGHT INTO CENTRAL AVENUE JOIN VOORTREKKER STREET JOIN R21 PROCEED STRAIGHT TO JOIN N2 TURN LEFT INTO N12 PROCEED STRAIGHT TURN RIGHT INTO SNAKE ROAD,TURN LEFT INTO M46 ROAD PROCEED STRAIGHT DROP OFF AND LOAD ALONG THE ROUTE TURN LEFT INTO BRAKPAN ROAD PROCEED STRAIGHT TO STATION ROAD DROP OFF AND LOAD AT BRAKPAN TAXI RANK AND RETURN BACK SAME ROUTE.
- 7.1.1.7. TEMBISA HOSPITAL TAXI RANK(MAIN LINE) (Origin), CROYDON TAXI RANK (Destination) -GPEMMKPTA1418A1(1001SE1001TQ00054674)FROM TEMBISA HOSPITAL LOAD TURN RIGHT INTO SAMORA MARCHEL TURN RIGHT INTO REVEREND NAMANI (3 OPTIONS) MAINLINE, STRAGHT LINE & RABASOTHO LINE TURN LEFT,OR TURN RIGHT OR PROCEED STRAIGHT INTO ANDREW MAPHETHO DRIVE PROCEED AND JOIN ZUURFONTEIN ROAD TO JOIN ISANDO ROAD TURN RIGHT INTO SERENA STREET DROP OFF AND LOAD ALONG THE ROUTE,TURN RIGHT INTO JACOB LOOTS PROCEED STRAIGHT INTO MAJOR MILLER, MAKE A U-TURN RETURN SAME ROUTE TILL TURN RIGHT INTO ISANDO ROAD TURN RIGHT INTO BRABAZON TO JOIN CROYDON TAXI RANK DROP OFF AND LOAD AND RETURN BACK SAME ROUTE TO TEMBISA HOSPITAL TAXI RANK.
- 7.1.1.8. TEMBISA HOSPITAL TAXI RANK(MAIN LINE) (Origin), ISANDO CROWN CORK TAXI RANK (Destination) -GPEMMKPTA1409(1001SE1001TM00054675)FROM TEMBISA HOSPITAL LOAD TURN RIGHT INTO SAMORA MARCHEL TURN RIGHT INTO REVEREND NAMANI (3 OPTIONS) MAINLINE, STRAIGHT LINE & RABASOTHO LINE TURN LEFT, OR RIGHT OR STRAIGHT INTO ANDREW MAPHETHO DRIVE PROCEED AND JOIN ZUURFONTEIN ROAD TO JOIN ISANDO ROAD TURN LEFT INTO BREWERY STREET TURN RIGHT INTO MONTEER STREET DROP OFF AND LOAD TURN RIGHT INTO FONDARY ROAD DROP OFF AND LOAD TO CROWNCORK ISANDO TAXI RANK AND RETURN BACK SAME ROUTE.
- 7.1.1.9. TEMBISA HOSPITAL TAXI RANK(MAIN LINE) (Origin), SPARTAN INDUSTRIAL AREA CORNER FITTER AND GREEN ROAD (Destination) - GPEMMKPTA1408(1001SE1001TL00054672)FROM TEMBISA HOSPITAL LOAD TURN RIGHT INTO SAMORA MARCHEL TURN RIGHT INTO REVEREND NAMANI (3 OPTIONS) MAINLINE, STRAGHT LINE & RABASOTHO LINE TURN LEFT AND RIGHT INTO ANDREW MAPHETHO DRIVE PROCEED AND JOIN ZUURFONTEIN ROAD TURN RIGHT INTO PLEIN STREET DROP OF AND LOAD TURN LEFT INTO LOVATO STREET TURN RIGHT INTO FOREMAN DROP OFF AND LOAD TURN LEFT INTO VUURSLAG STREET DROP OFF AND LOAD BACK INTO FOREMAN PROCEED UNTIL JOIN PLEIN ROAD DROP OFF AND LOAD TURN RIGHT INTO CHESTNUT STREET DROP OFF AND LOAD OR PROCEED TO NEWTON STREET DROP OFF AND LOAD OR TURN INTO KELVIN ROAD DROP OFF AND LOADS TO JOIN CORNER FITTER ROAD AND CHESTNUT DROP OFF AND LOAD.
- 7.1.1.1 TEMBISA HOSPITAL TAXI RANK(MAIN LINE) (Origin), ELANDSFONTEIN TEMPORARY ALLOCATED TAXI RANK (Destination) - GPEMMKPTA1415(1001SE1001TO00054673)FROM TEMBISA HOSPITAL LOAD TURN RIGHT INTO SAMORA MARCHEL TURN RIGHT INTO REVEREND NAMANI (3 OPTIONS) MAINLINE, STRAGHT LINE & RABASOTHO LINE TURN LEFT, OR RIGHT OR STRAIGHT INTO ANDREW MAPHETHO DRIVE PROCEED AND JOIN ZUURFONTEIN ROAD TO JOIN ISANDO ROAD PROCEED STRAIGHT DROP OFF AND LOAD TURN LEFT INTO DIESEL STREET TURN RIGHT INTO HATTINGH STREET PROCEED STRAIGHT INTO PROCEED STRAIGHT INTO CORNER KRAFT AND AMBER STREET ALONG THE ROUTE DROP OFF AND LOAD AND RETURN SAME ROUTE.
- 7.1.1.1 KEMPTON PARK MAIN TAXI RANK (Origin), TEMBISA HOSPITAL TAXI RANK(MAIN LINE) (Destination) -GPEMMKPTA1402(1001N71001SE00054670)FROM KEMPTON PARK MAIN TAXI RANK LOAD, TURN LEFT INTO PRETORIA ROAD PROCEED AND TURN LEFT INTO C.R SWART, PROCEED STRAIGHT AND JOIN ZUURFONTEIN ROAD ALONG THE ROUTE DROP OFF AND LOAD, PROCEED STRAIGHT AND JOIN ANDREW MAPHETHU DRIVE 344

DROP OFF AND LOAD, PROCEED ON ANDREW MAPHETHU ALONG THE ROUTE PASS THE FOLLOWING PLACES: MTHAMBEKA, SANGWENI, THITENG, LEKANENG, MPHO, ISIVANA, ISIZIBA, ENDULWENI ALONG THE ROUTE DROP OFF AND LOAD, PROCEED AND TURN RIGHT INTO HLAHLANDLELA STREET DROP OFF, PROCEED AND TURN RIGHT INTO SAM MOLELE STREET DROP OFF, PROCEED AND TURN RIGHT INTO BRIAN MAZIBUKO DRIVE DROP OFF, PROCEED STRAIGHT UNTIL T-JUNCTION TURN RIGHT INTO REV RTJ NAMANE DRIVE DROP OFF AND LOAD, PROCEED TURN LEFT INTO RUTH FIRST STREET DROP OFF AND LOAD, PROCEED TURN RIGHT INTO ZEPH MOTHOPENG STREET DROP OFF AND LOAD, PROCEED AND JOIN GRIFFITHS MXENGE STREET DROP OFF AND LOAD, PROCEED AND TURN RIGHT INTO FLINT MAZIBUKO STREET DROP OFF AND LOAD, PROCEED INTO TEMBISA HOSPITAL TAXI RANK AT CORNER FLINT MAZIBUKO STREET AND SAMORA MACHEL STREET DROP OFF AND LOAD. IN RETURN: FROM TEMBISA HOSPITAL TAXI RANK AT CORNER FLINT MAZIBUKO AND SAMORA MACHEL STREET, TURN RIGHT INTO REV RTJ NAMANE AND RETURN BACK THE SAME ROUTE TO KEMPTON PARK MAIN TAXI RANK.

- 7.1.1.1 KEMPTON PARK MAIN TAXI RANK (Origin), MIDRAND MAIN TAXI RANK (Destination) -GPEMMKPTA1411(1001N71001KO10054671)FROM KEMPTON PARK MAIN TAXI RANK LOAWD TURN RIGHT INTO KRAAYENBRINK TURN LEFT INTO PRETORIA OLD TURN LEFT INTO C.R.SWART PROCEED STRAIGHT IN TO ZUURFONTEIN TURN LEFT INTO ALLANDALE ROAD TURN RIGHT INTO R101 TURN LEFT INTO SUTTIE ROAD PROCEED STRAGHT TO JOIN JAMES STREET TURN RIGHT INTO OLD PRETORIA ROAD DROP OFF AND LOAQD PROCEED STRAIGHT AND TURN RIGHT INTO SOUTH STREET AND TURN LEFT INTO MARKET STREET TO MIDRAND TAXI RANK RETURN BACK SAME ROUTE.
- 7.1.1.1 KEMPTON PARK MAIN TAXI RANK (Origin), TEMBISA HOSPITAL TAXI RANK(MAIN LINE) (Destination) -GPEMMKPTA1402A1(1001N71001SE00054660)FROM KEMPTON PARK MAIN TAXI RANK LOAD, INTO KRAAYENBRINK STREET, TURN LEFT INTO PRETORIA ROAD, PROCEED ALONG THE ROUTE DROP OFF AND LOAD, PROCEED STRAIGHT AND TURN LEFT INTO TEMBISA NEW ROAD ALONG THE ROUTE DROP OFF AND LOAD, PROCEED AND JOIN RUTH FIRST DROP OFF AND LOAD, TURN RIGHT INTO ZEPH MOTHOPENG ALONG THE ROUTE DROP OFF AND LOAD, PROCEED AND JOIN GRIFFITHS MXENGE STREET DROP OFF AND LOAD, PROCEED AND JOIN GRIFFITHS MXENGE STREET DROP OFF AND LOAD, PROCEED AND TURN RIGHT INTO FLINT MAZIBUKO STREET DROP OFF AND LOAD, PROCEED INTO TEMBISA HOSPITAL TAXI RANK AT CORNER FLINT MAZIBUKO STREET DROP OFF AND LOAD.

RETURN ROUTE : FROM TEMBISA HOSPITAL TAXI RANK AT CORNER FLINT MAZIBUKO AND SAMORA MACHEL STREET, JOIN SAMORA MACHEL, TURN RIGHT INTO REV RTJ NAMANE STREET ALONG THE ROUTE DROP OFF AND LOAD, RETURN BACK THE SAME ROUTE TO KEMPTON PARK MAIN TAXI RANK.

- 7.1.1.1 KEMPTON PARK MAIN TAXI RANK (Origin), RABIE RIDGE TAXI RANK (Destination) -GPEMMKPTA1401(1001N71001TI00054669)FROM KEMPTON PARK MAIN TAXI RANK LOAD, TURN LEFT INTO PRETORIA ROAD PROCEED AND TURN LEFT INTO C.R SWART, PROCEED STRAIGHT AND JOIN ZUURFONTEIN ROAD ALONG THE ROUTE DROP OFF AND LOAD, PROCEED STRAIGHT AND TURN LEFT INTO MODDERFONTEIN ROAD DROP OFF, PROCEED AND TURN RIGHT INTO RIETDUIKER ROAD DROP OFF, TURN LEFT KRAAI STREET DROP OFF, TURN LEFT INTO RABIE RIDGE TAXI RANK, DROP OFF AND LOAD RETURN BACK THE SAME ROUTE TO KEMPTON PARK MAIN TAXI RANK.
- 7.1.1.1 ISANDO CROWN CORK TAXI RANK (Origin), KEMPTON PARK HOLDING AREA TEMPORARY ALLOCATED TAXI RANK (Destination) - GPEMMKPTA1417(1001TM1001TJ00054658)FROM KEMPTON PARK HOLDING AREA TEMPORARY ALLOCATED TAXI RANK LOAD, TURN LEFT INTO PRETORIA ROAD, PROCEED AND TURN RIGHT CENTRAL AVENUE, PROCEED AND JOIN VOORTREKKER ROAD, PROCEED AND TURN RIGHT INTO R21, PROCEED STRAIGHT AND JOIN R24, PROCEED AND JOIN N12, PROCEED AND JOIN BROADWAY ROAD DROP OFF, PROCEED AND JOIN KITCHENER AVENUE DROP OFF, PROCEED AND JOIN BEZEDUINHOUT ROAD DROP OFF, PROCEED AND JOIN COMMISSIONER STREET DROP OFF, AND TURN RIGHT INTO TROYE STREET DROP OFF, PROCEED AND JOIN TWIST STREET DROP OFF, TURN RIGHT INTO NOORD STREET DROP OFF, TURN RIGHT INTO JOHANNESBURG CORNER DE VILLIERS STREET AND CLAIM STREET TEMPORARY ALLOCATED TAXI RANK DROP OFF AND LOAD.

RETURN: FROM JOHANNESBURG CORNER DE VILLIERS STREET AND CLAIM STREET TEMPORARY ALLOCATED TAXI RANK, PROCEED AND INTO CLAIM STREET AND TURN LEFT INTO MARKET STREET,

RETURN BACK THE SAME ROUTE UNTIL R24, TURN LEFT INTO BARBARA ROAD, TURN BARBARA ZONE ROAD DROP OFF AND LOAD, PROCEED AND JOIN ANDRE GREYVENSTEIN STREET DROP OFF AND LOAD, TURN LEFT INTO YORK STREET DROP OFF AND LOAD PROCEED AND JOIN PRETORIA ROAD DROP OFF AND LOAD, TURN LEFT INTO KEMPTON PARK HOLDING AREA TEMPORARY ALLOCATED TAXI RANK.

7.1.1.1 KEMPTON PARK HOLDING AREA TEMPORARY ALLOCATED TAXI RANK (Origin), JOHANNESBURG CORNER DE VILLIERS STREET AND CLAIM STREET TEMPORARY ALLOCATED TAXI RANK (Destination) - GPEMMKPTA1404(1001TJ1001TS10054659)FROM KEMPTON PARK HOLDING AREA TEMPORARY ALLOCATED TAXI RANK LOAD, TURN LEFT INTO PRETORIA ROAD, PROCEED AND TURN RIGHT CENTRAL ROAD, PROCEED AND JOIN VOORTREKKER ROAD, PROCEED AND TURN RIGHT INTO R21, PROCEED AND JOIN N12, PROCEED AND JOIN BROADWAY ROAD DROP OFF, PROCEED AND JOIN KITCHENER

AVENUE DROP OFF, PROCEED AND JOIN BEZEDUINHOUT ROAD DROP OFF, PROCEED AND JOIN COMMISSIONER STREET DROP OFF, AND TURN RIGHT INTO TROYE STREET DROP OFF, PROCEED AND JOIN TWIST STREET DROP OFF, TURN RIGHT INTO NOORD STREET DROP OFF, TURN RIGHT INTO JOHANNESBURG CORNER DE VILLIERS STREET AND CLAIM STREET TEMPORARY ALLOCATED TAXI RANK DROP OFF AND LOAD.

IN RETURN: FROM JOHANNESBURG CORNER DE VILLIERS STREET AND CLAIM STREET TEMPORARY ALLOCATED TAXI RANK, PROCEED AND INTO CLAIM STREET AND TURN LEFT INTO MARKET STREET, RETURN BACK THE SAME ROUTE TO KEMPTON PARK HOLDING AREA TEMPORARY ALLOCATED TAXI RANK.

7.1.1.1 KEMPTON PARK HOLDING AREA TEMPORARY ALLOCATED TAXI RANK (Origin), JOHANNESBURG CORNER DE VILLIERS STREET AND CLAIM STREET TEMPORARY ALLOCATED TAXI RANK (Destination) - GPEMMKPTA1404A1(1001TJ1001TS10054656)FROM KEMPTON PARK HOLDING AREA TEMPORARY ALLOCATED TAXI RANK LOAD, TURN LEFT INTO PRETORIA ROAD, PROCEED AND TURN RIGHT CENTRAL AVENUE, PROCEED AND JOIN VOORTREKKER ROAD, PROCEED AND TURN RIGHT INTO R21, PROCEED STRAIGHT AND JOIN R24, PROCEED AND JOIN N12, PROCEED AND JOIN BROADWAY ROAD DROP OFF, PROCEED AND JOIN KITCHENER AVENUE DROP OFF, PROCEED AND JOIN BEZEDUINHOUT ROAD DROP OFF, PROCEED AND JOIN COMMISSIONER STREET DROP OFF, AND TURN RIGHT INTO TROYE STREET DROP OFF, PROCEED AND JOIN TWIST STREET DROP OFF, TURN RIGHT INTO NOORD STREET DROP OFF, TURN RIGHT INTO JOHANNESBURG CORNER DE VILLIERS STREET AND CLAIM STREET TEMPORARY ALLOCATED TAXI RANK DROP OFF AND LOAD.

RETURN: FROM JOHANNESBURG CORNER DE VILLIERS STREET AND CLAIM STREET TEMPORARY ALLOCATED TAXI RANK, PROCEED AND INTO CLAIM STREET AND TURN LEFT INTO MARKET STREET, RETURN BACK THE SAME ROUTE UNTIL R24, TURN LEFT INTO BARBARA ROAD, TURN BARBARA ZONE ROAD DROP OFF AND LOAD, PROCEED AND JOIN ANDRE GREYVENSTEIN STREET DROP OFF AND LOAD, TURN LEFT INTO YORK STREET DROP OFF AND LOAD PROCEED AND JOIN PRETORIA ROAD DROP OFF AND LOAD, TURN LEFT INTO KEMPTON PARK HOLDING AREA TEMPORARY ALLOCATED TAXI RANK.

- 7.1.1.1 KEMPTON PARK HOLDING AREA TEMPORARY ALLOCATED TAXI RANK (Origin), IMPALA TEMPORARY ALLOCATED TAXI RANK (Destination) - GPEMMKPTA1405(1001TJ1001TK00054657)FROM KEMPTON PARK HOLDING AREA TEMPORARY ALLOCATED TAXI RANK LOAD, TURN LEFT INTO PRETORIA ROAD, PROCEED AND TURN RIGHT CENTRAL AVENUE, PROCEED AND JOIN VOORTREKKER ROAD, PROCEED AND TURN LEFT TO JOIN R21, PROCEED STRAIGHT AND TURN LEFT AND TURN RIGHT INTO ATLAS ROAD DROP OFF AND LOAD,TURN RIGHT AND PROCEED STRAIGHT AND TURN RIGHT INTO BONAERO DRIVE, TURN RIGHT AND MAKE A U- TURN , DROP OFF AND LOAD AT SAFAIR FACTORY TURN RIGHT AT JMB HERTZOG PROCEED STRAIGHT AND JOIN TEMPEL HOF SOUTH AND TURN RIGHT INTO ALTLAS TURN RIGHT INTO DENEL AVIATION ,TURN RIGHT INTO ATLAS ROAD ,TURN LEFT INTO FINCH ROAD DROP OFF AND LOAD ,TURN RIGHT INTO REIER ROAD DROP OFF AND LOAD, PROCEED TO JOIN MERCURY STREET, TURN RIGHT INTO ATLAS DROP OFF AND LOAD AT IMPALA TEMPORARY ALLOCATED TAXI RANK RETURN BACK TO JOIN ATLAS ROAD,TURN RIGHT AND JOIN ALBATROS TURN RIGHT CIPRESS STREET AND TURN LEFT TO JOIN PARK STREET OR TURN RIGHT INTO GLADIATOR AND TURN RIGHT CIPRESS STREET AND TURN LEFT TO JOIN PARK STREET OR TURN RIGHT INTO GLADIATOR AND TURN LEFT TO JOIN PARK TURN RIGHT AT PRETORUIS STREET AND LEFT INTO KEMPTON PARK HOLDING AREA TEMPORARY ALLOCATED.
- 7.1.1.1 TEMBISA HOSPITAL TAXI RANK(MAIN LINE) (Origin), CROYDON TAXI RANK (Destination) -GPEMMKPTA1418(1001SE1001TQ00054676)FROM TEMBISA HOSPITAL LOAD TURN RIGHT INTO SAMORA MARCHEL TURN RIGHT INTO REVEREND NAMANI (3 OPTIONS) MAINLINE, STRAIGHT LINE & RABASOTHO LINE TURN LEFT, OR RIGHT OR STRAIGHT INTO ANDREW MAPHETHO DRIVE PROCEED AND JOIN ZUURFONTEIN ROAD TO JOIN ISANDO ROAD TURN RIGHT INTO BRABAZON INTO CROYDON TAXI RANK DDROP OFF AND LOAD AND RETURN SAME ROUTE TO TEMBISA HOSPITAL TAXI RANK.
- 7.1.1.2 KEMPTON PARK HOLDING AREA TEMPORARY ALLOCATED TAXI RANK (Origin), GERMISTON MAIN TAXI RANK (Destination) GPEMMKPTA1407(1001TJ1001MM00054677)kempKEMPTON PARK HOLDING AREA TEMPORARY ALLOCATED TAXI RANK LOAD TURN RIGHT INTO PRETOTRIA ROAD PROCEED STRAIGHT TO JOIN YORK STREET PROCEED STRAIGHT TO JET PARK ROAD DROP OFF AND LOAD ALONG THE ROUTE TURN RIGHT INTO NORTH REEF, TURN LEFT INTO KRAFT STREET PROCEED STRAIGHT TURN LEFT TO ACACIA STREET PROCEED STRAIGHT TO HOMESTEAD STREET TURN RIGHT INTO MAIN REEF ROAD DROP OFF AND LOAD ALONG THE ROUTE TURN LEFT INTO KRAFT STREET DROP OFF AND LOAD ALONG THE ROUTE TURN LEFT INTO STANLEY STREET DROP OFF AND LOAD ALONG THE ROUTE TURN LEFT INTO STANLEY STREET DROP OFF AND LOAD ALONG THE ROUTE TURN RIGHT INTO KESWICK ROAD PROCEED STRAIGHT TO JOIN VICTORIA ROAD TURN LEFT INTO JACK STREET PROCEED STRAIGHT TO PARK, TURN RIGHT INTO RAILWAY STREET TURN LEFT INTO PLANTATION ROAD TURN RIGHT INTO THE GERMISTON MAIN TAXI RANK.
- 7.1.1.2 KEMPTON PARK MAIN TAXI RANK (Origin), PHOMOLONG TAXI RANK (Destination) -GPEMMKPTA1406(1001N71001MS00054678)KEMPTON PARK MAIN TAXI RANK LOAD TURN LEFT INTO PRETORIA ROAD PROCEED STRAIGHT AND TURN RIGHT INTO C.R. SWART DRIVE, TO JOIN ZUURFONTEIN ROAD ALONG THE ROUTE DROP OFF AND LOAD PROCEED STRAIGHT TO ANDREW MAPHETO ALONG THE ROUTE DROP OFF AND LOAD ,TURN LEFT INTO S.M. SONGO ROAD DROP OFF AND LOAD ALONG THE ROUTE , TURN LEFT INTO MADUNA DRIVE , TURN RIGHT INTO EDWARD AVENUE TURN LEFT TO PHOMOLONG TAXI RANK RETURN BACK TURN RIGHT INOT EDWARD ROAD TURN RIGHT INTO MADUNA, TURN LEFT INTO

S.M.SONGO , TURN RIGHT INTO ANDREW MAPHETHO TO KEMPTON PARK MAIN TAXI RANK.

- 7.1.1.2 KEMPTON PARK HOLDING AREA TEMPORARY ALLOCATED TAXI RANK (Origin), Witbank (Witbank) (Destination) -GPEMMKPTA1410INP(1001TJ8203FF10178431)FROM KEMPTON PARK HOLDING AREA TURN RIGHT TO CENTRAL AVENUE TRAIGHT TO JOIN R21 AND PROCEED STRAIGHT TURN RIGHT TO JOIN M87 PROCEED STRAIGHT TO TURN RIGHT TO R50 TURN LEFT TO BAPSFONTEIN R25 PROCEED TO BRONKHORSPRUIT TURN RIGHT TO JOIN N4 HIGHWAY, PROCEED AND JOIN MAIN STREET, PROCEED STRAIGHT TO WITBANK TAXI RANK AND RETURN TO THE SAME ROUTE.
  B.FROM KEMPTON PARK HOLDING AREA TURN RIGHT TO CENTRAL AVENUE STRAIGHT TO JOIN R21 TURN RIGHT TO JOIN ATLAS ROAD TURN LEFT TO JOIN N12 TURN HIGH WAY PROCEED STRAIGHT TO WITBANK TAXI RANK AND RETURN TO THE SAME.
- 7.1.1.2 KEMPTON PARK HOLDING AREA TEMPORARY ALLOCATED TAXI RANK (Origin), Kwamhlanga NU (Kwamahlanga) (Destination) - GPEMMNKPTA1420INP(1001TJ8201D510184572)FROM KEMPTON PARK HOLDING AREA TURN RIGHT TO CENTRAL AVENUE STRAIGHT TO JOIN R21 PROCEED STRAIGHT TURN RIGHT TO JOIN N1 HIGHWAY PROCEED STRAIGHT TURN RIGHT TO ZAMBESI DRIVE AND TURN LEFT TO JOIN MOLOTO ROAD AND PROCEED STRAIGHT TO KWA-MHLANGA TAXI RANK AND RETURN THE SAME ROUTE.
- 7.1.1.2 KEMPTON PARK HOLDING AREA TEMPORARY ALLOCATED TAXI RANK (Origin), Kwamhlanga (Kwamahlanga) (Destination) GPEMMKPTA1419INP(1001TJ8201D610184571)

FROM KEMPTON PARK HOLDING AREA TURN RIGHT TO CENTRAL AVENUE STRAIGHT TO JOIN R21 PROCEED STRAIGHT TURN RIGHT TO M87 PROCEED STRAIGHT TURN RIGHT R50 BAPSFONTEIN TURN LEFT TO R568 TURN RIGHT TO JOIN ATLAS ROAD TURN LEFT TO JOIN N25 PROCEED STRAIGHT TURN LEFT TO R568 EKANDUSTRIA PROCEED STRAIGHT TO KWA-MHLANGA TURN RIGHT TO JOIN MOLOTO ROAD PROCEED STRAIGHT TO SIYABUSWA TAXI RANK RETURN THE SAME ROUTE.

- 7.1.1.2 KEMPTON PARK HOLDING AREA TEMPORARY ALLOCATED TAXI RANK (Origin), Witbank (Witbank) (Destination) -GPEMMKPTA1410A1INP(1001TJ8203FF10184570) FROM KEMPTON PARK HOLDING AREA TURN RIGHT TO CENTRAL AVENUE STRAIGHT TO JOIN R21 TURN RIGHT TO JOIN ATLAS ROAD TURN LEFT TO JOIN N12, PROCEED AND OFFRAMP INTO R555, TURN RIGHT INTO MAIN STREET AND PROCEED STRAIGHT TO WITBANK TAXI RANK AND RETURN TO THE SAME.
- 7.1.1.2 KEMPTON PARK MAIN TAXI RANK (Origin), Moletlane Village (Lepelle-Nkumpi Rural) (Destination) -GPEMMKPTA1412A(1001N7520AKX10184123)FROM KEMPTON PARK HOLDING AREA TURN RIGHT TO CENTRAL AVENUE

STRAIGHT TO JOIN R21PROCEED STRAIGHT TURN OFF TO JOIN N1 HIGHWAY PROCEED STRAIGHT TURN RIGHT TO SETLERS ROAD TURN LEFT TO CRECY R516 TURN LEFT TO RPEDTAN R516 PROCEED STRAIGHT TO MOLETLANE VILLAGE DISCO RANK AND PROCEED

- 7.1.1.2 KEMPTON PARK MAIN TAXI RANK (Origin), Thohoyandou (Thohayandou) (Destination) -GPEMMKPTA1426-IV(1001N75209HL10186308)VENDA TAXI RANK (MVUSULUDZO) DESCRIPTION: FROM KEMPTON PARK TAXI RANK JOIN PRETORIA ROAD TURN LEFT JOIN R21, TURN RIGHT INTO N1 PROCEED STRAIGHT INTO KRANSKOP TOLL GATE PROCEED STRAIGHT INTO GROBLER STREET TURN LEFT INTO MARKS STREET PROCEED STRAIGHT AND JOIN LANDROS MARE TURN RIGHT INTO N1 PASS BOTLOKWA TAXI RANK DROP OFF AND PROCEED STRAIGHT ON N1 TO MAKHADO TAXI RANK DOP OFF TURN RIGHT AND JOIN R524 TO THOHOYANDOU TURN LEFT INTO MAIN ROAD TURN RIGHT INTO THE DEPARTMENT OF LABOUR TURN LEFT INTO MVUSULUDZO TAXI RANK DROP OFF AND LOAD RETURN BACK THE SAME ROUTE TO OAKMOOR WEST TAXI
- 7.1.1.2 KEMPTON PARK MAIN TAXI RANK (Origin), Schoemansdal (Nkomazi Rural) (Destination) -GPEMMKPTA1426-INP(1001N78207AA10186168)FROM KEMPTON PARK MAIN TAXI RANK, PRETORIA ROAD TO SCHOEMANSDAL JUNCTION SHOPPING PLAZA TAXI RANK IN MPUMALANGA PROVINCE.

FROM KEMPTON PARK MAIN TAXI RANK PRETORIA ROAD, TURN RIGHT CENTRAL AVE AND JOIN R21 FREE WAY OFF RAMP INTO ATLAS ROAD, PROCEED STRAIGHT AND TURN LEFT INTO N12 WITBANK FREE WAY, PROCEED STRAIGHT INTO N4 MIDDLEBURG TOLL ROUTE PROCEED STRAIGHT AND PASS MACHADO TOLL GATE INTO N4 ROUTE AND PASS NELSPRUIT CBD, CROSS OVER R40 INTO SAMORA MICHEL DRIVE, PROCEED INTO N4 PASS KANYAMAZANE AND MATSULA OFF RAMP INTO KHOMAZI TOLL PLAZA GATE

STRAIGHT WITH N4 PASS MALELANA AIR STREET AND DROP OFF PROCEED AND TURN LEFT INTO JEPPES REEF R570, PROCEED STRAIGHT TO SCHOEMANSDAL JUNCTION SHOPPING PLAZA TAXI RANK, DROP OFF AND LOAD AS PER ARRANGEMENT AND RETURN WITH THE SAME ROUTE TO KEMPTON PARK TAXI RANK.

7.1.1.2 KEMPTON PARK MAIN TAXI RANK (Origin), Schoemansdal (Nkomazi Rural) (Destination) -GPEMMKPTA1426INP(1001N78207AA10186167)FROM KEMPTON PARK MAIN TAXI RANK, PRETORIA ROAD TO SCHOEMANSDAL JUNCTION SHOPPING PLAZA TAXI RANK IN MPUMALANGA PROVINCE.

FROM KEMPTON PARK MAIN TAXI RANK PRETORIA ROAD, TURN RIGHT CENTRAL AVE AND JOIN R21 FREE WAY OFF RAMP INTO ATLAS ROAD, PROCEED STRAIGHT AND TURN LEFT INTO N12 WITBANK FREE WAY, PROCEED STRAIGHT INTO N4 MIDDLEBURG TOLL ROUTE PROCEED STRAIGHT AND PASS MACHADO TOLL GATE INTO N4 ROUTE AND PASS NELSPRUIT CBD, CROSS OVER R40 INTO SAMORA MICHEL DRIVE, PROCEED INTO N4 PASS KANYAMAZANE AND MATSULA OFF RAMP INTO KHOMAZI TOLL PLAZA GATE STRAIGHT WITH N4 PASS MALELANA AIR STREET AND DROP OFF PROCEED AND TURN LEFT INTO JEPPES REEF R570, PROCEED STRAIGHT TO SCHOEMANSDAL JUNCTION SHOPPING PLAZA TAXI RANK, DROP OFF AND LOAD AS PER ARRANGEMENT AND RETURN WITH THE SAME ROUTE TO KEMPTON PARK TAXI RANK.

7.1.1.3 KEMPTON PARK HOLDING AREA TEMPORARY ALLOCATED TAXI RANK (Origin), PIETERSBURG RSA TAXI RANK (Destination) - GPEMMKPTA1424INP(1001TJ50022Y10184576)FROM KEMPTON PARK HOLDING AREA TURN RIGHT TO CENTRAL AVENUE STRAIGHT TO JOIN R21, PROCEED STRAIGHT TO MOKOPANE, PROCEED STRAIGHT TO NABOOM SPRUIT AND PROCEED STRAIGHT TO POTGIETERSRUS PROCEED STRAIGHT TO PIETERSBURG PICK N PAY TAXI RANK AND RETURN THE THE SAME ROUTE.

7.1.1.3 KEMPTON PARK HOLDING AREA TEMPORARY ALLOCATED TAXI RANK (Origin), Bushbuckridge (Bushbuckridge Rural) (Destination) - GPEMMKPTA1422INP(1001TJ820AMP10184574)FROM KEMPTON PARK HOLDING AREA TURN RIGHT TO CENTRAL AVENUE STRAIGHT TO JOIN R21 PROCEED STRAIGHT TURN RIGHT TO M87 PROCEED STRAIGHT AND TURN RIGHT TO R50 BAPSFONTEIN TURN LEFT R25 PROCEED STRAIGHT TO BRONKHORSPRUIT TURN RIGHT TO JOIN N4 HIGH WAY PROCEED STRAIGHT TO WITBANK AND PROCEED STRAIGHT TO BELFAST PROCEED STRAIGHT TO NELSPRUIT AND TURN LEFT TO R40 STRAIGHT TO HAZEYVIEW AND STRAIGHT TO BUSHBUCKRIDGE PROCEED STRAIGHT TO ACORNHOEK TAXI RANK AND RETURN THE SAME ROUTE.

7.1.1.3 KEMPTON PARK HOLDING AREA TEMPORARY ALLOCATED TAXI RANK (Origin), Lebowakgomo (Lepelle-Nkumpi Rural) (Destination) - GPEMMKPTA1421INP(1001TJ52097V10184573)FROM KEMPTON PARK HOLDING AREA TURN RIGHT TO CENTRAL AVENUE STRAIGHT TO JOIN R21 PROCEED STRAIGHT TURN RIGHT TO M87 PROCEED STRAIGHT AND TURN RIGHT TO R50 BAPSFONTEIN TURN LEFT R25 PROCEED STRAIGHT TURN LEFT TO R568 ENKANDUSTRIA PROCEED STRAIGHT TO KWA-MHLANGA TURN RIGHT TO JOIN MOLOTO ROAD PROCEED STRAIGHT TO MARBLE HULL TURN LEFT YO R518 PROCEED STRAIGHT TO MOLETLANE VILLAGE DISCO RANK, PROCEED STRAIGHT TURN RIGHT TO LEBOWAKGOMO AND STRAIGHT TO PODINGWANE 1&2 AND RETURN TO THE SAME ROUTE.

7.1.1.3 KEMPTON PARK HOLDING AREA TEMPORARY ALLOCATED TAXI RANK (Origin), Acornhoek (Bushbuckridge Rural) (Destination) - GPEMMKPTA1423INP(1001TJ8209C110184575)FROM KEMPTON PARK HOLDING AREA TURN RIGHT TO CENTRAL AVENUE STRAIGHT TO JOIN R21 TURN RIGHT ATLAS ROAD AND TURN LEFT TO JOIN N12 HIGHWAY STRAIGHT TO WITBANK AND STRAIGHT TO BELFAST AND TURN LEFT TO R33 AND TURN RIGHT TO R540 DULLSTROOM AND TURN LEFT TO MASHISHI VOORTREKKER STREET TURN RIGHT TO DECLERO STREET AND PROCEED STRAIGHT TO LYDENBURG AND PROCEED STRAIGHT TO R36 OHRIGSTAD TURN RIGHT TO R53 STRAIGHT TO ACORNHOEK TAXI RANK AND RETURN THE SAME ROUTE.

1) AOGPGP0125496 2) RL MOLOBELA 4912255834089	<ol> <li>PO BOX 27019, BENROSE, BENROSE, 2011</li></ol>
5	Bushbuck Transport Service
<ol> <li>4) not available New OL</li> <li>6)</li> </ol>	5) 1 x 15 (Seating) Gazette Number: EKU - New App 31 (10 Sep 2018)

7.1.) Proposed List of Routes

7.1.1.) Minibus taxi-type service

7.1.1.1. GERMISTON MAIN TAXI RANK (Origin), BUSHBUCK RIDGE TELKOM TAXI RANK\* (Destination) -GPEMM(BTS)0201(1001MM1001WY10056298)FROM GERMISTON TAXI RANK LOAD PROCEED STRAIGHT AND TURN LEFT INTO RAILWAY STREET, TURN LEFT INTO LINTON JONES STREET PROCEED STRAIGHT AND TURN LEFT INTO WITDEEP STREET, PROCEED STRAIGHT TURN LEFT INTO MAIN REEF ROAD, TURN LEFT INTO

MAIN ROAD TURN RIGHT INTO JET PARK STREET OFF RAMP LEFT ONTO N12 MOTOR HIGHWAY PROCEED AND JOIN N4, OFF RAMP INTO BLACKHILL ROAD TURN RIGHT INTO BLACKHILL STREET PROCEED STRAIGHT AND DROP OFF AT WITBANK TAXI RANK BACK ON THE SAME ROUTE TO N4 PROCEED STRAIGHT TURN RIGHT INTO OLD WITBANK ROAD (R544)AT THE FOURWAYS STOP TURN RIGHT INTO VOORTREKKER STREET PROCEED STRAIGHT AND DROP OFF IN MIDDLEBURG TAXI RANK. PROCEED STRAIGHT ON VOORTREKKER STREET AND JOIN N4, PASS WONDERFONTEIN, OFF RAMP LEFT INTO R33 INTO BELFAST TAXI RANK DROP OFF, RETURN THE SAME ROUTE TO N4 PASS MACHODODORP, PASS WATERBOVEN, PASS NGODWANA PROCEED STRAIGHT AND TURN LEFT INTO OLD PRETORIA ROAD PROCEED STRAIGHT INTO ANDREW ROAD DROP OFF AND LOAD AT NELSPRUIT TAXI RANK BACK TO R40 AND TURN RIGHT AND JOIN R40 TO WHITE RIVER TAXI RANK DRO OFF JOIN R40 OR R538 DROP OFF AT HAZYVIEW TAXI RANK TURN RIGHT INTO SKUKUZA TAXI RANK DROP OFF AT MKUHLU TAXI RANK RETURN BACK TO R40 PROCEED STRAIGHT TO BUSHBUCK RIDGE TELKOM TAXI RANK PROCEED STRAIGHT ON R40 TO ACKONHOEK RAILWAY STATION DROP OFF AND RETURN TO BUSHBUCKRIDGE TAXI RANK AND RETRN BACK SAME ROUTE DROP OFF AT THE FOLLOWING PLACES, OFF RAMP AT R42 TO DELMAS TAXI RANK BACK SAME ROUTE TO N12 OFF RAMP ON LEFT AT R555 PROCEED STRAIGHT TO WELGEDACHT ROAD PROCEED AND TURN LEFT INTO 1ST AVENUE TURN RIGHT INTO 1ST AVENJE DROP OFF AT SPRINGS TAXI RANK PROCEED WITH 1ST AVENUE TURN LEFT INTO 4TH AVENUE TURN RIGHT INTO PAUL KRUGER ROAD (R51) PROCEED STRAIGHT AND TURN RIGHT INTO KINGSWAY STREET TURN LEFT INTO HEALD STREET TO ISLAND STREET DROP OFF AT DAVEYTON TAXI RANK RETURN BACK SAME TO JOIN R12 OFF RAMP AT SNAKE ROAD TURN LEFT AT SNAKE ROAD TURN RIGHT INTO NEW MODDER ROAD TURN RIGHT INTO MAIN REEF ROAD PROCEED STRAIGHT INTO AMPTHILL ROAD TURN LEFT INTO VOORTREKKER STREET TURN RIGHT TO HARPER ROAD DROP OFF AT BENONI TAXI RANK PROCEED AT HARPER ROAD TURN RIGHT INTO HARRISON ROAD TURN LEFT INTO AMPTHILL ROAD PROCEED STRAIGHT INTO MAIN REEF ROAD TURN LEFT INTO COMMISIONER STREET PROCEED STREET INTO LEEUWPOORT ROAD DROP OFF AT BOKSBURG TAXI RANK NEXT TO THE POST OFFICE ,RETURN ROUTE FROM BOKSBURG TURN RIGHT INTO RONDEBULT ROAD PROCEED STRAIGHT INTO (M46) AND JOIN COMMISSIONER STREET PROCEED STRAIGHT INTO LOWER BOKSBURG ROAD INTO LINTON JONES ROAD TURN RIGHT INTO RAILWAY STREET INTO GERMISTON TAXI RANK.

7.1.1.2. GERMISTON MAIN TAXI RANK (Origin), NAAS(KOMATIPOORT) TAXI RANK\* (Destination) -GPEMM(BTS)0202(1001MM1001WZ10056299)FROM GERMISTON TAXI RANK LOAD PROCEED STRAIGHT AND TURN LEFT INTO RAILWAY STREET, TURN LEFT INTO LINTON JONES STREET PROCEED STRAIGHT AND TURN LEFT INTO WITDEEP STREET, PROCEED STRAIGHT TURN LEFT INTO MAIN REEF ROAD, TURN RIGHT INTO MAIN ROAD TURN RIGHT INTO JET PARK STREET OFF RAMP LEFT ONTO N12 MOTOR HIGHWAY PROCEED AND JOIN N4, OFF RAMP INTO BLACKHILL ROAD TURN RIGHT INTO BLACKHILL STREET PROCEED STRAIGHT AND DROP OFF AT WITBANK TAXI RANK BACK ON THE SAME ROUTE TO N4 PROCEED STRAIGHT AND TURN RIGHT INTO OLD WITBANK ROAD (R544)THE FOURWAYS STOP TURN RIGHT INTO VOORTREKKER STREET PROCEED STRAIGHT AND DROP OFF IN MIDDLEBURG TAXI RANK. PROCEED STRAIGHT ON VOORTREKKER STREET AND JOIN N4, PASS WONDERFONTEIN, OFF RAMP LEFT INTO BELFAST TAXI RANK DROP OFF, RETURN THE SAME ROUTE TO N4 PASS MACHODODORP, WATERBOVEN, PASS NGODWANA PROCEED STRAIGHT AND TURN LEFT INTO OLD PRETORIA ROAD PROCEED STRAIGHT INTO ANDREW ROAD PROCEED STRAIGHT INTO NELSPRUIT TAXI RANK DROP OFF AND RETURN BACK TO N4 PROCEED STRAIGHT ON N4 DROP OFF AT KAPMADEN RAXI RANK BACK TO N4 PROCEED STRAIGHT TO MALELANE TAXI RANK DROP OFFT PROCEED STRAIGHT ON N4 TURN RIGHT INTO CHAPPIES RIVER ROAD TURN LEFT INTO TONGA(RESIDENTIAL AREA) PROCEED TO NAAS IN KOMATIPOORT TAXI RANK DROP OFF AND LOAD RETURN BACK SAME ROUTE TO GERMISTON TAXI RANK.

7.1.1.3. GERMISTON MAIN TAXI RANK (Origin), Thulamahashe (Bushbuckridge Rural) (Destination) -GPEMM(BTS)0205(1001MM1209BH10258496)FROM GERMISTON TAXI RANK LOAD PROCEED STRAIGHT AND TURN LEFT INTO ALLWAY STREEET, TURN LEFT INTO ALLWAY STREEET,

TURN LEFT INTO LINTON JONES STREET PROCEED STRAIGHT TURN LEFT INTO MAIN REEF ROAD, TURN LEFT INTO MAIN ROAD TURN RIGHT INTO JET PARK STREET OFF RAMP LEFT TO JOIN N12 EAST MOTOR HIGHWAY PROCEED AND JOIN N4, PROCEED AND JOIN R40, PASS WHITE RIVER, PASS HAZYVIEW, PASS MKHUHLU, PROCEED AND PASS OAKLEY, CUNNINGMORE "A", CUNNINGMORE "B", XIMHUNGWE POST OFFICE PROCEED TO CROGUETLAWN LOCATION PROCEED ANGINCOURT, MP STREAM, QHITHANI, PROCEED TO WISANI SCHOOL, PROCEED TO TWALA CROSSING PROCEED/PASS MAPHATI AND ERIC TURN LEFT INTO ROLLE ROAD PASS ERIC PROCEED STRAIGHT TO THULAMAHASHE TAXI RANK, DROP OFF AND LOAD AND RETURN SAME ROUTE TO GERMISTON TAXI RANK.

7.1.1.4. GERMISTON MAIN TAXI RANK (Origin), Malelane (Malelane) (Destination) -GPEMM(BTS)0206(1001MM1207B110270039)FROM GERMISTON TAXI RANK LOAD PROCEED STRAIGHT AND TURN LEFT INTO RAILWAY STREEET, TURN LEFT INTO LINTON JONES STREET, PROCEED STRAIGHT TURN LEFT INTO MAIN REEF ROAD, TURN LEFT INTO MAIN ROAD TURN RIGHT INTO JET PARK STRRET OFF RAMP LEFT ONTO N12 MOTOR HIGHWAY PROCEED AND JOIN N4, OFF RAMP INTO BLACKHILL ROAD TURN RIGHT INTO BLACKHILL STREET PROCEED STRAIGHT AND DROP OFF AT WITBANK TAXI RANK BACK ON THE SAME ROUTE TO N4 PROCEED STRAIGHT TURN RIGHT INTO OLD WITBANK ROAD (544) AT THE FOURWAYS STOP TURN RIGHTT INTO VORTREKKER STREET PROCEED STRAIGHT AND DROP OFF IN MIDDLEBURG TAXI RANK. PROCEED STRAIGHT ON VOORTREKKER STREET AND JOIN N4, PASS WONDERFONTEIN, OFF RAMP LEFT INTO R33 INTO BELFAST TAXI RNK DROP OFF, RETURN THE SAME ROUTE TO N4 PASS MACHODODORP, PASS WATERBOVEN, PASS NGODWANA, PROCEED STRAIGHT AND TURN LEFT INTO OLD PRETORIA ROAD PROCEED STRAIGHT INTO ANDREW ROAD DROP OFF AT NELSPRUIT TAXI RANK PROCEED TO MALELANE TAXI RANK DROP OFF AND LOAD AND RETURN BACK SAME ROUTE TO GERMISTON TAXI RANK.

1) AOGPGP0125504 2) JB MASANABO 5703175539083 9	3) 6954 HENRY GWALA, LANGAVILE, BRAKPAN, 1550 SPRINGS TAXI ASSOCIATION
4) not available New OL	5) 1 x 13 (Seating)
6)	Gazette Number: EKU - New App 31 (10 Sep 2018)

7.1.) Proposed List of Routes

- 7.1.1.) Minibus taxi-type service
- 7.1.1.1. SPRINGS MAIN TAXI RANK (Origin), BENONI STATION TAXI RANK (Destination) -GPEMM(STA)2207(1001OG1000P100056013)FROM SPRINGS MAIN TAXI RANK LOAD, TURN LEFT INTO FIRST STREET, TURN RIGHT INTO FIRST AVENUE, TURN LEFT INTO FOURTH AVENUE, TURN RIGHT INTO PAUL KRUGER ROAD, TURN LEFT INTO MAIN REEF ROAD R29, TURN LEFT INTO RANGE VIEW ROAD, TURN RIGHT INTO VOORTREKKEER ROAD, TURN LEFT INTO UPPER AVENUE, TURN LEFT INTO LIVERPOOL ROAD, TURN RIGHT INTO LUTON ROAD, PROCEED STRAIGHT INTO BENONI STATION TAXI RANK DROP OFF AND LOAD AND RETURN BACK SAME ROUTE TO SPRINGS MAIN TAXI RANK.
- 7.1.1.2. SPRINGS MAIN TAXI RANK (Origin), BENONI STATION TAXI RANK (Destination) -

GPEMM(STA)2207.A1(10010G1000P100056014)FROM SPRINGS MAIN TAXI RANK LOAD, TURN LEFT INTO FIRST STREET, TURN RIGHT INTO FIRST AVENUE, TURN LEFT INTO FOURTH AVENUE, TURN RIGHT INTO PAUL KRUGER ROAD, TURN LEFT INTO MAIN REEF ROAD R29, TURN LEFT INTO RANGE VIEW ROAD, TURN RIGHT INTO VOORTREKKER ROAD, TURN RIGHT INTO LAKESIDE MALL TAXI RANK DROP OFF, TURN LEFT INTO VOORTREKKER STREET, PROCEED STRAIGHT INTO AMPTHILL STREET, TURN RIGHT INTO HARPUR STREET, TURN LEFT INTO LIVERPOOL STREET, TURN RIGHT INTO LUTON STREET, INTO BENONI STATION TAXI RANK DROP OFF.

RETURN ROUTE: FROM TAXI RANK TURN LEFT INTO LUTON STREET, TURNLEFT INTO LIVERPOOL STREET, TURN RIGHT INTO HARPUR STREET, TURN RIGHT INTO RANGE VIEW ROAD, TURN LEFT INTO RANGE VIEW ROAD, TURN RIGHT INTO MAIN REEF ROAD AND RETURN BACK SAME ROUTE TO SPRINGS MAIN TAXI RANK.

- 7.1.1.3. SPRINGS MAIN TAXI RANK (Origin), JOHANNESBURG PARK CITY MAIN TAXI RANK (Destination) -GPEMM(STA)2211(1001OG1001S010056015)FROM SPRINGS MAIN TAXI RANK LOAD,TURN RIGHT INTO FIRST STREET RIGHT,TURN RIGHT INTO MAIN REEF ROAD,TURN LEFT INTO PLANTATION ROAD,TURN RIGHT INTO WEST ROAD R554,TURN LEFT INTO TONK METER ROAD, TURN RIGHT INTO N17, PROCEED STRAIGHT AND OFF RAMP INTO WEMMER PAN ROAD,TURN LEFT INTO FRINNEL ROAD,TURN RIGHT INTO ROSSETTENVILLE ROAD, PROCEED STRAIGHT AND JOIN VON WILLIEGH,TURN RIGHT INTO KLEIN STREET,TURN LEFT INTO PLEIN STREET,TURN LEFT INTO PLEIN STREET,TURN RIGHT INTO RISSIK STREET,TURN RIGHT INTO DE VILLERS STREET,TURN LEFT INTO WANDERERS STREET,TURN LEFT INTO JOHANNEBURG PARK CITY TAXI RANK DROP OFF AND LOAD AND RETURN BACK SAME ROUTE TO SPRINGS MAIN TAXI RANK.
- 7.1.1.4. SPRINGS MAIN TAXI RANK (Origin), LAS VEGAS TAXI RANK (ETWATWA) (Destination) -GPEMM(STA)2215(1001OG1001K800056016)FROM SPRINGS MAIN TAXI RANK LOAD, TURN LEFT INTO FIRST STREET, TURN RIGHT TO FIRST AVENUE, TURN LEFT INTO SECOND STREET, TURN RIGHT WELGEDAGT ROAD (R555,) TURN RIGHT INTO N12 WITBANK ROAD, PROCEED STRAIGHT AND JOIN HOLLFONTEIN ROAD, TURN LEFT INTO EISELEN STREET, PROCEED STRAIGHT UNTIL LASVEGAS TEMPORARY ALLOCATED TAXI RANK DROP OFF AND LOAD AND RETURN BACK SAME ROUTE TO SPRINGS MAIN TAXI RANK.
- 7.1.1.5. SPRINGS MAIN TAXI RANK (Origin), BRAKPAN TAXI RANK (Destination) -GPEMM(STA)2216(1001OG10010700056017)FROM SPRINGS MAIN TAXI RANK LOAD, TURN RIGHT AT FIRST STREET, TURN RIGHT AT MAIN REEF ROAD DROP OFF AND LOAD, PROCEED STRAIGHT INTO TRAFFIC CIRCLE AND JOIN OLYMPIA, TURN RIGHT INTO PRICE GEORGE STREET M46, TURN LEFT INTO THOMAS STREET, TURN RIGHT INTO TWEEDY STREET, PROCEED STRAIGHT AND JOIN STATION ROAD INTO BRAKPAN STATION TAXI RANK DROP OFF AND LOAD AND RETURN BACK SAME ROUTE TO SPRINGS MAIN TAXI RANK.
- 7.1.1.6. MAJOLA TAXI RANK(KWA THEMA) (Origin), NATALSPRUIT HOSPITAL TAXI RANK IN KATLEHONG (Destination) -GPEMM(STA)2218(10000L1001L500056018)FROM MAJOLA TAXI RANK LOAD,TURN LEFT INTO MAJOLA STREET,TURN LEFT INTO THEMA ROAD,TURN LEFT INTO WEST ROAD,PROCEED STRAIGHT AND JOIN ALBERTON ROAD,TURN LEFT INTO TSWELOPELE,TURN RIGHT INTO KGOTSO PROCEED STRAIGHT AND TURN LEFT INTO NATALSPRUIT HOSPITAL TAXI RANK DROP OFF AND LOAD AND RETURN BACK SAME ROUTE TO SPRINGS MAIN TAXI RANK.
- 7.1.1.7. SPRINGS MAIN TAXI RANK (Origin), DAVEYTON MAIN TAXI RANK (Destination) -GPEMM(STA)2219(1001OG1001K000056019)FROM SPRINGS MAIN TAXI RANK LOAD, TURN LEFT INTO FIRST STREET, TURN RIGHT TO FIRST AVENUE, TURN LEFT INTO FOURTH AVENUE, TURN RIGHT INTO PAUL KRUGER ROAD, TURN RIGHT INTO HEILD STREET, TURN LEFT INTO EISELEN STREET, DROP OFF, PROCEED STRAIGHT INTO DAVEYTON TAXI RANK DROP OFF AND LOAD AND RETURN BACK SAME ROUTE TO SPRINGS MAIN TAXI

RANK.

- 7.1.1.8. SPRINGS MAIN TAXI RANK (Origin), IMPUMELELO ROAD TEMPORARY ALLOCATED TAXI RANK(DEVON) (Destination) - GPEMM(STA)2221(10010G1001VA00056020)FROM SPRINGS MAIN TAXI RANK LOAD, TURN LEFT INTO FIRST STREET, TURN RIGHT INTO FIRST AVENUE, PROCEED AND JOIN 3RD STREET, TUTRN LEFT ITNO ERMELO ROAD R29, PROCEED STRAIGHT AND PASS ENDICOTT DROP OFF AND LOAD, PROCEED STRAIGHT AND PASS DEVON DROP OFF AND LOAD AND RETURN BACK SAME ROUTE TO SPRINGS MAIN TAXI RANK.
- 7.1.1.9. SPRINGS MAIN TAXI RANK (Origin), NKOSI MAJOLA STREET (KWA THEMA) (Destination) -GPEMM(STA)2222(1001OG1001VB00056021)FROM SPRINGS MAIN TAXI RANK LOAD, TURN RIGHT AT FIRST STREET, TURN RIGHT AT MAIN REEF ROAD DROP OFF AND LOAD, PROCEED STRAIGHT AND TURN LEFT INTO PLANTATION ROAD DROP OFF AND LOAD, TURN RIGHT INTO WEST ROAD DROP OFF AND LOAD, TURN LEFT INTO THEMA ROAD DROP OFF AND LOAD, TURN LEFT INTO JOB MASEKO DROP OFF AND LOAD, TURN RIGHT INTO NKOSI STREET DROP OFF AND LOAD, TURN LEFT INTO THEMA ROAD DROP OFF AND LOAD, TURN RIGHT INTO MAJOLA STREET DROP OFF AND LOAD, TURN LEFT INTO THEMA ROAD DROP OFF AND LOAD, TURN LEFT INTO MAJOLA STREET DROP OFF AND LOAD, TURN LEFT INTO KGASOANE STREET, DROP OFF AND LOAD, TURN RIGHT AT HLABANE DROP OFF AND LOAD, TURN LEFT INTO SHABANGU STREET DROP OFF AND LOAD, TURN LEFT INTO NKOSI STREET DROP OFF AND LOAD, TURN RIGHT INTO JOB MASEKO DROP OFF AND LOAD, TURN LEFT INTO THEMA ROAD DROP OFF AND LOAD, TURN RIGHT INTO JOB MASEKO DROP OFF AND LOAD, TURN LEFT INTO VLAKFONTEIN ROAD, DROP OFF AND LOAD, TURN RIGHT INTO SPRINGS WEST ROAD DROP OFF AND LOAD, TURN LEFT INTO INDUSTRY ROAD DROP OFF AND LOAD, TURN RIGHT INTO SOUTH MAIN REEF ROAD DROP OFF AND LOAD, TURN LEFT INTO FIRST STREET DROP OFF AND LOAD, TURN LEFT INTO SPRINGS MAIN TAXI RANK DROP OFF AND LOAD.
- 7.1.1.1 SPRINGS MAIN TAXI RANK (Origin), KGASOANE STREET (KWA THEMA) (Destination) -GPEMM(STA)2222.A1(1001OG1001VC00056022)FROM SPRINGS MAIN TAXI RANK LOAD,TURN RIGHT AT FIRST STREET,TURN RIGHT AT MAIN REEF ROAD DROP OFF AND LOAD,PROCEED STRAIGHT AND TURN LEFT INTO PLANTATION ROAD DROP OFF AND LOAD,TURN RIGHT INTO WEST ROAD DROP OFF AND LOAD,TURN LEFT INTO THEMA ROAD DROP OFF AND LOAD,TURN RIGHT INTO JOB MASEKO DROP OFF AND LOAD, TURN LEFT INTO NKOSI STREET, DROP OFF AND LOAD,TURN RIGHT INTO SHABANGU STREET DROP OFF AND LOAD,TURN RIGHT INTO HLABANE STREET, DROP OFF AND LOAD .TURN LEFT INTO KGASOANE STREET DROP OFF AND LOA D,PROCEED STRAIGHT INTO RHOKANA STREET DROP OFF AND LOAD,TURN LEFT INTO NIGEL ROAD DROP OF AND LOAD, PROCEED STRAIGHT INTO 2ND STREET DROP OFF AND LOAD, TURN LEFT INTO 2ND AVENUE DROP OFF AND LOAD,TURN RIGHT INTO 1ST STREET DROP OFF, TURN LEFT INTO SPRINGS MAIN TAXI RANK DROP OFF AND LOAD.
- 7.1.1.1 SPRINGS MAIN TAXI RANK (Origin), REST IN PEACE SECTION (KWA THEMA) (Destination) -GPEMM(STA)2222.A2(1001OG1001VD00056023)FROM SPRINGS MAIN TAXI RANK LOAD, TURN RIGHT AT FIRST STREET, TURN RIGHT AT SOUTH MAIN REEF ROAD DROP OFF AND LOAD, TURN LEFT INTO PLANTATION ROAD DROP OFF AND LOAD, TURN RIGHT INTO SPRINGS WEST ROAD DROP OFF AND LOAD, TURN LEFT INTO VLAKFONTEIN ROAD DROP OFF AND LOAD, PROCEED STRAIGHT AND JOIN JOE MZAMANE DRIVE DROP OFF AND LOAD. TURN RIGHT INTO KGASOANE STREET DROP OFF AND LOAD, TURN LEFT INTO MOTLAPING STREET DROP OFF AND LOAD, TURN RIGHT INTO HUMA STREET DROP OFF AND LOAD, TURN LEFT INTO MARULE STREET DROP OFF AND LOAD, TURN RIGHT INTO BLOSSE STREET DROP OFF AND LOAD, TURN LEFT INTO RAMPELE STREET DROP OFF AND LOAD, TURN RIGHT INTO BLOSSE STREET DROP OFF AND LOAD, PROCEED STRAIGHT AND TURN RIGHT INTO NKOSI STREET DROP OFF AND LOAD, TURN LEFT INTO JOB MASEKO STREET DROP OFF AND LOAD, TURN RIGHT INTO THEMA ROAD DROP OFF AND LOAD, PROCEED STRAIGHT AND TURN RIGHT INTO NKOSI STREET DROP OFF AND LOAD, TURN RIGHT INTO SPRINGS WEST ROAD R554(WITPOORT) DROP OFF AND LOAD, PROCEED STRAIGHT AND TURN RIGHT INTO 2ND STREET DROP OFF AND LOAD, TURN LEFT INTO 2ND AVENUE DROP OFF AND LOAD, TURN RIGHT INTO 1ST STREET, TURN LEFT INTO SPRINGS MAIN TAXI RANK DROP OFF AND LOAD.
- 7.1.1.1 SPRINGS MAIN TAXI RANK (Origin), HLALA -BADUZA STREET (KWA THEMA) (Destination) -GPEMM(STA)2222.A3(1001OG1001VE00056024)FROM SPRINGS MAIN TAXI RANK LOAD, TURN RIGHT AT FIRST STREET, TURN RIGHT AT SOUTH MAIN REEF ROAD DROP OFF AND LOAD, PROCEED STRAIGHT AND TURN LEFT INTO INDUSTRY ROAD DROP OFF AND LOAD, PROCEED STRAIGHT AND TURN RIGHT INTO WEST ROAD DROP OFF AND LOAD, TURN RIGHT INTO EPSTEIN ROAD DROP OFF AND LOAD, TURN LEFT INTO MEYER DRIVE DROP OFF AND LOAD, TURN RIGHT INTO PRINCE GEORGE STREET DROP OFF AND LOAD, TURN LEFT INTO FALCRUM ROAD DROP OFF AND LOAD, TURN RIGHT INTO SAN SALVADOR AVENUE. DROP OFF AND LOAD, PROCEED STRAIGHT AND TURN RIGHT INTO FALKRUM ROAD DROP OFF AND LOAD, PROCEED STRAIGHT INTO THEMA ROAD DROP OFF AND LOAD, TURN LEFT INTO HABEDI STREET DROP OFF AND LOAD, TURN RIGHT INTO MOHLALA STREET DROP OFF AND LOAD, TURN LEFT INTO BADUZA STREET, TURN LEFT INTO SAM NGEMA DRIVE DROP OFF AND LOAD, TURN RIGHT INTO MONARENG STREET DROP OFF AND LOAD, TURN RIGHT INTO SHABANGU STREET, DROP OFFN AND LOAD, TURN LEFT INTO NYAWENI STREET DROP OFF AND LOAD, TURN LEFT INTO PHOSWAYO STREET DROP OFF AND LOAD, TURN LEFT INTO RAMOTHIBE STREET DROP OFF AND LOAD, TURN LEFT INTO KGASOANE STREET, DROP OFF AND LOAD, TURN RIGHT INTO NCWADI STREET DROP OFF AND LOAD, TURN RIGHT INTO THEMA ROAD DROP OFF AND LOAD, PROCEED STRAIGHT INTO FALCRUM STREET DROP OFF AND LOAD, TURN RIGHT INTO PRINCE GEORGE STREET DROP OFF AND LOAD, TURN LEFT INTO MEYER DRIVE DROP OFF AND LOAD, TURN RIGHT INTO OFF ROAD DROP OF AND LOAD.TURN LEFT INTO SPRINGS WEST ROAD DROP OFF AND LOAD. TURN LEFT INTO INDUSTRIA ROAD DROP OFF AND LOAD, TURN LEFT INTO GOLD ROAD DROP OFF AND LOAD, PROCEED STRAIGHT INTO MAIN AVENUE DROP OFF AND LOAD, TURN RIGHT INTO SOUTH MAIN REEF 351

ROAD DROP OFF AND LOAD,T URN LEFT INTO 1ST STREET DROP OFF AND LOAD,TURN LEFT INTO SPRINGS MAIN TAXI RANK.

- 7.1.1.1 SPRINGS MAIN TAXI RANK (Origin), EXTENSION 2 (KWA THEMA) (Destination) -GPEMM(STA)2222.A4(1001OG1001VF00056025)FROM SPRINGS MAIN TAXI RANK LOAD, TURN RIGHT AT FIRST STREET, TURN RIGHT AT SOUTH MAIN REEF ROAD DROP OFF AND LOAD, TURN LEFT INTO PLANTATION ROAD DROP OFF AND LOAD, TURN RIGHT INTO SPRINGS WEST ROAD DROP OFF AND LOAD, TURN LEFT INTO VLAKFONTEIN ROAD DROP OFF AND LOAD, PROCEED STRAIGHT AND JOIN JOE MZAMANE DRIVE DROP OFF AND LOAD, TURN LEFT INTO SAM NGEMA DRIVE DROP OFF AND LOAD, TURN RIGHT INTO KGASOANE STREET DROP OFF AND LOAD, TURN LEFT INTO SAM NGEMA DRIVE DROP OFF AND LOAD, TURN RIGHT INTO MARULE STREET DROP OFF AND LOAD, TURN LEFT INTO SEPTEMBER STREET DROP OFF AND LOAD, TURN LEFT INTO MASEBENI STREET DROP OFF AND LOAD, TURN RIGHT INTO KGASOANE STREET DROP OFF AND LOAD, TURN LEFT INTO MASEBENI STREET DROP OFF AND LOAD, TURN RIGHT INTO KGASOANE STREET DROP OFF AND LOAD, TURN LEFT INTO PLANTATION ROAD DROP OFF AND LOAD, TURN RIGHT INTO SOUTH MAIN REEF ROAD, TURN LEFT INTO 1ST STREET, TURN LEFT INTO SPRINGS MAIN TAXI RANK.
- 7.1.1.1 SPRINGS MAIN TAXI RANK (Origin), EXTENSION 2 &4 (KWA THEMA) (Destination) -GPEMM(STA)2222.A5(1001OG1001VG00056026)FROM SPRINGS MAIN TAXI RANK LOAD, TURN RIGHT AT FIRST STREET, TURN RIGHT AT SOUTH MAIN REEF ROAD DROP OFF AND LOAD, TURN LEFT INTO PLANTATION ROAD DROP OFF AND LOAD, TURN RIGHT INTO SPRINGS WEST ROAD DROP OFF AND LOAD, TURN LEFT INTO TONKMETER ROAD DROP OFF AND LOAD, TURN RIGHT INTO RIETFONTEIN ROAD DROP OFF AND LOAD, TURN LEFT INTO TONKMETER ROAD DROP OFF AND LOAD, TURN RIGHT INTO RIETFONTEIN ROAD DROP OFF AND LOAD, TURN LEFT INTO JOE MZAMANE STREET DROP OFF AND LOAD , TURN LEFT INTO SAM NGEMA DRIVE DROP OFF AND LOAD, TURN LEFT INTO KGASOANE STREET, DROP OFF AND LOAD , TURN RIGHT INTO MASEBENI STREET DROP OFF AND LOAD, TURN LEFT INTO MOJELA STREET DROP OFF AND LOAD AND RETURN BACK SAME ROUTE TO SPRINGS MAIN TAXI RANK DROP OFF AND LOAD.
- 7.1.1.1 SPRINGS MAIN TAXI RANK (Origin), EXTENSION 3(KWA THEMA) (Destination) -GPEMM(STA)2222.A6(1001OG1001VH00056027)FROM SPRINGS MAIN TAXI RANK LOAD, TURN RIGHT AT FIRST STREET, TURN RIGHT AT SOUTH MAIN REEF ROAD DROP OFF AND LOAD, TURN LEFT INTO PLANTATION ROAD DROP OFF AND LOAD, TURN RIGHT INTO SPRINGS WEST ROAD DROP OFF AND LOAD, TURN LEFT INTO TONKMETER ROAD DROP OFF AND LOAD, TURN RIGHT INTO KGASOANE STREET DROP OFF AND LOAD, TURN LEFT INTO MASEBENI STREET DROP OFF AND LOAD, TURN RIGHT INTO SEPTEMBER STREET DROP OFF AND LOAD, TURN LEFT INTO MARULE STREET DROP OFF AND LOAD, TURN RIGHT INTO KGASOANE STREET DROP OFF AND LOAD, TURN LEFT INTO JOE MZAMANE STREET DROP OFF AND LOAD AND RETURN BACK SAME ROUTE TO SPRINGS MAIN TAXI RANK.
- 7.1.1.1 SPRINGS MAIN TAXI RANK (Origin), SELCOURT TAXI RANK (Destination) -GPEMM(STA)2223(1001OG1001VI00056028)FROM SPRINGS MAIN TAXI RANK LOAD, TURN RIGHT AT FIRST STREET, TURN LEFT INTO 5TH AVENUE, TURN RIGHT AT THIRD STREET PROCEED STRAIGHT AND JOIN NIGEL ROAD, DROP OFF AND LOAD, TURN LEFT INTO CHARTERLAND AVENUE, TURN RIGHT INTO SELCOURT TAXI RANK DROP OFF AND LOAD.
- 7.1.1.1 SPRINGS MAIN TAXI RANK (Origin), SELCOURT TAXI RANK (Destination) -GPEMM(STA)2223.A1(1001OG1001VI00056029)FROM SPRINGS MAIN TAXI RANK LOAD, TURN RIGHT INTO FIRST STREET, TURN LEFT INTO 5TH AVENUE, TURN RIGHT AT THIRD STREET PROCEED STRAIGHT AND JOIN NIGEL ROAD, DROP OFF AND LOAD, TURN LEFT INTO DAVIS DRIVE DROP OFF AND LOAD, TURN LEFT INTO JAN SMUTS STREET DROP OFF AND LOAD, TURN RIGHT INTO WIT ROAD DROP OFF AND LOAD, TURN LEFT INTO JANSEN ROAD DROP OFF AND LOAD, TURN RIGHT INTO HASSETT ROAD DROP OFF AND LOAD, TURN RIGHT INTO COWAN ROAD DROP OFF AND LOAD, TURN RIGHT INTO BUTLER STREET, DROP OFF AND LOAD, TURN LEFT INTO WIT STREET DROP OFF AND LOAD, TURN RIGHT INTO CHARTERLAND AVENUE, DROP OFF AND LOAD, TURN LEFT INTO SELCOURT TAXI RANK DROP OFF AND LOAD.
- 7.1.1.1 SPRINGS MAIN TAXI RANK (Origin), ENSTRA TEMPORARY ALLOCATED TAXI RANK NEXT TO CARLETON PAPER AT 3RD STREET (Destination) - GPEMM(STA)2224(1001OG1001VJ00056030)FROM SPRINGS MAIN TAXI RANK LOAD, TURN LEFT INTO FIRST STREET, TURN LEFT INTO 1ST AVENUE, TURN LEFT INTO 4TH AVENUE, PROCEED STRAIGHT AND TURNN RIGHT INTO 3RD STREET, PROCEED STRAIGHT AND TURN RIGHT INTO ENSTRA TEMPORARAY ALLOCATED TAXI RANK INTO AT 3RD STREET DROP OFF AND LOAD AND RETURN BACK SAME ROUTE TO SPRINGS MAIN TAXI RANK.
- 7.1.1.1 SPRINGS MAIN TAXI RANK (Origin), DUDUZA NALA TAXI RANK (Destination) -GPEMM(STA)2225(1001OG10010600056031)FROM SPRINGS MAIN TAXI RANK LOAD, TURN RIGHT INTO FIRST STREET, TURN LEFT INTO FIFTH AVENUE, TURN RIGHT INTO THIRD STREET PROCEED THEN JOIN NIGEL ROAD PROCEED, PASS DUNNOTAR TAXI RANK, DROP OFF, TURN RIGHT TO VLAKFONTEIN ROAD DROP OFF, TURN LEFT INTO SONNERKRAAL ROAD, TURN LEFT INTO NDUDULA STREET,TURN LEFT INTO NALA STREET, TURN LEFT INTO DUDUZA NALA TAXI RANK DROP OFF AND LOAD AND RETURN BACK SAME ROUTE TO SPRINGS MAIN TAXI RANK.

7.1.1.2 SPRINGS MAIN TAXI RANK (Origin), DUDUZA NALA TAXI RANK (Destination) -GPEMM(STA)2225.A1(1001OG1001O600056032)FROM SPRINGS MAIN TAXI RANK LOAD, TURN RIGHT AT FIRST STREET, TURN RIGHT AT SOUTH MAIN REEF ROAD DROP OFF AND LOAD, TURN LEFT INTO PLANTATION ROAD DROP OFF AND LOAD, TURN RIGHT INTO SPRINGS WEST ROAD DROP OFF AND LOAD, TURN LEFT INTO TONKMETER ROAD DROP OFF AND LOAD, PROCEED STRAIGHT INTO SONNEKRAAL STREET DROP OFF, TURN LEFT INTO NDUDULA STREET DROP OFF, TURN LEFT INTO NALA STREET DROP OFF, TURN LEFT INTO DUDUZA NALA TAXI RANK DROP OFF AND LOAD AND RETURN BACK SAME ROUTE TO SPRINGS MAIN TAXI RANK.

7.1.1.2 SPRINGS MAIN TAXI RANK (Origin), TUGELA -FERRY TAXI RANK (Destination) -GPEMM(STA)2206(1001OG1001YG00056428)FROM SPRINGS MAIN TAXI RANK LOAD, TURN LEFT INTO FIRST STREET, TURN RIGHT INTO FIRST AVENUE, TURN LEWFT INTO ERMELO ROAD R29, TURN RIGHT INTO WIT ROAD , PROCEED STRAIGHT INTO NIGEL ROAR R51, PROCEED STRAIGHT AND JOIN R42, TURN LEFT INTO HARRYSMITH N3, OFF RAMP INTO NELSON MANDELA DRIVE , PROCEED STRAIGHT AND JOIN VOLRUST ROAD R23, PROCEED STRAIGHT INTO DAN PIENAAR STREET, TURN LEFT INTO JOUBERT STREET, TURN RIGHT INTO LANGSNEK STREET, TURN, LEFT INTO VOLKRUST TAXI RANK DROP OFF, TURN LEFT INTO ALLEN STREET, TURN RIGHT INTO KERKLAND STREET, TURN RIGHT INTO VOORTREKKER STREET, PROCEED STRAIGHT INTO NEW CASTLE ROAD N11./ R34, PROCEED STRAIGHT WITH VOORTREKKER STREET INTO NEW CASTLE TAXI RANK DROP OFF, PROCEED STRAIGHT WITH VOORTREKKER STREET, INTO KERKLAND STREET, TURN RIGHT INTO ALLEN STREET, PROCEED STRAIGHT INTO LADYSMITH ROAD N11,TURN LEFT INTO R68 DUNDEE ROAD, PROCEED STRAIGHT INTO KARREL LANDMAN STREET, PROCEED STRAIGHT INTO VICTORIA STREET, PROCEED STRAIGHT INTO DUNDEE MAIN TAXI RANK DROP OFF, TURN RIGHT INTO WILSON STREET, PROCEED STRAIGHT INTO GREYTOWN ROAD R33, PROCEED STRAIGHT INTO POMEROY STREET, TURN LEFT INTO POMEROY TAXI RANK DROP OFF, RETURN BACK TO POMEROY ROAD R33, PROCEED STRAIGHT INTO CHIEFS SKRAAL DROP OFF ALONG THE ROUTE, PROCEED STRAIGHT INTO NGIDI STORE DROP OFF, PROCEED STRAIGHT INTO TUGELA FERRY MAIN STREET, TURN LEFT INTO INKANYEZI CASH & CARRY COMPLEX, INTO TUGELA FERRY TAXI RANK DROP OFF AND LOAD AND RETURN BACK SAME ROUTE TO SPRINGS TAXI RANK.

```
1) AOGPGP0125507 2) SK MASHEGO 7502265508083<br/>33) 10066 ELSELEN STREET, DAVEYTON, BENONI,<br/>1520 Benoni Taxi Association4) not availableNew OL5) 1 x 15 (Seating)6)Gazette Number:EKU - New App 31 (10 Sep 2018)
```

7.1.) Proposed List of Routes

- 7.1.1.) Minibus taxi-type service
- 7.1.1.1. BARCELONA TAXI RANK (Origin), DUNSWART STATION TAXI RANK (Destination) -GPEMMBTA0111(1000P81000J100050971)FROM BARCELONA TAXI RANK LOAD, PROCEED STRAIGHT INTO ETWATWA WEST TAXI RANK LOAD,PROCEED STRAIGHT INTO KOPIE MOTEBANG AVENUE,TURN RIGHT INTO HOLLFONTEIN ROAD,TURN RIGHT INTO N12,OFF RAMP INTO ATLAS ROAD, TURN RIGHT INTO COMMISIONER STREET,PROCEED STRAIGHT INTO DUNSWARD STATION TAXI RANK DROP OFF AND LOAD AND RETURN BACK SAME ROUTE TO BARCELONA TAXI RANK.
- 7.1.1.2. DAVEYTON MAIN TAXI RANK (Origin), DUNSWART STATION TAXI RANK (Destination) -GPEMMBTA0112(1000XP1000P800050972)FROM DAVEYTON MAIN TAXI RANK LOAD,PROCEED STRAIGHT INTO EISELEN STREET,PROCEED STRAIGHT AND JOIN HEALD STREET,PROCEED STRAIGHT INTO DAVEYTON ROAD,TURN RIGHT INTO NEW MODDER ROAD,PROCEED STRAIGHT AND JOIN AMPHILL AVENUE,PROCEED STRAIGHT AND JOIN MAIN REEF ROAD,TURN LEFT INTO COMMISSIONER STREET,TURN RIGHT INTO DUNSWART TAXI RANK DROP OFF AND LOAD AND RETURN BACK SAME ROUTE TO DAVEYTON MAIN TAXI RANK.
- 7.1.1.3. BENONI MARKET TAXI RANK (Origin), MAMKELI STREET TEMPORARY ALLOCATED TAXI RANK (WATTVILLE) (Destination) - GPEMMBTA0115(1000XP1000P100050973)FROM BENONI MARKET TAXI RANK LOAD, TURN RIGHT INTO LURTON ROAD, TURN LEFT INTO BIRMINGHAM ROAD, TURN RIGHT INTO READING ROAD, PROCEED STRAIGHT AND JOIN MABUYA STREET DROP OFF AND LOAD, TURN LEFT INTO DUBE STREET DROP OFF AND LOAD, PROCEED STRAIGHT AND TURN RIGHT INTO XABA STREET DROP OFF AND LOAD, PROCEED STRAIGHT INTO MAMKELI STREET DROP OFF AND LOAD AND RETURN BACK SAME ROUTE TO BENONI MARKET TAXI RANK.
- 7.1.1.4. BENONI STATION TAXI RANK (Origin), DAVEYTON MAIN TAXI RANK (Destination) -GPEMMBTA0113(1000XP1001FJ10050974)FROM BENONI STATION TAXI RANK LOAD, TURN LEFT INTO LIVERPOOL ROAD, TURN RIGHT INTO HARPER AVENUE, TURN RIGHT INTO VOORTREKKER STREET, TURN LEFT INTO SNAKE ROAD, TURN RIGHT INTO MAIN REEF ROAD, TURN LEFT INTO DAVEYTON ROAD, PROCEED STRAIGHT AND JOIN HEALD STREET, PROCEED STRAIGHT INTO PHASWANE STREET DROP OFF AND LOAD, PROCEED STRAIGHT INTO NGOMANE STREET DROP OFF AND LOAD, PROCEED STRAIGHT INTO DUNGENI STREET DROP OFF AND LOAD, PROCEED STRAIGHT INTO SEHOKO STREET DROP OFF AND

LOAD, PROCEED STRAIGHT INTO MOCKE STREET DROP OFF AND LOAD, PROCEED STRAIGHT INTO RAMZA STREET DROP OFF AND LOAD, PROCEED STRAIGHT INTO ITHONGA STREET DROP OFF AND LOAD, PROCEED STRAIGHT INTO ISIGALO STREET DROP OFF AND LOAD, PROCEED STRAIGHT INTO GUMEDE STREET DROP OFF AND LOAD ,PROCEED STRAIGHT INTO TURTON STREET DROP OFF AND LOAD,PROCEED STRAIGHT INTO MOLOKO STREET DROP OFF AND LOAD,PROCEED STRAIGHT INTO EISELEN STREET DROP OFF AND LOAD,TURN LEFT INTO SEYISO STREET,TURN RIGHT INTO MOLOKO STREET ,TURN RIGHT INTO INAMA STREET,TURN LEFT INTO EISELEN STREET,PROCEED STRAIGHT INTO DAVEYTON MAIN TAXI RANK DROP OFF AND LOAD AND RETURN BACK SAME ROUTE TO BENONI STATION TAXI RANK.

- 7.1.1.5. BENONI STATION TAXI RANK (Origin), PRETORIA BOSMAN STATION TAXI RANK (Destination) -GPEMMBTA0114(1000P71000L810050975)FROM BENONI STATION TAXI RANK LOAD,PROCEED STRAIGHT INTO LURTON ROAD, TURN LEFT INTO LIVERPOOL STREET,TURN RIGHT INTO HARPUR AVENUE,TURN LEFT INTO BUNYAN STREET,PROCEED STRAIGHT AND JOIN GREAT NORTH ROAD,TURN RIGHT INTO HIGH ROAD,PROCEED STRAIGHT AND JOIN R25 (OLIFANTS ROAD) TURN RIGHT INTO FREEWAY R21,PROCEED STRAIGHT INTO MANDELA DRIVE ,TURN LEFT INTO BOSMAN STREET, PROCEED STRAIGHT INTO BOSMAN STATION TAXI RANK DROP OFF AND LOAD AND RETURN BACK SAME ROUTE TO BENONI TAXI RANK.
- 7.1.1.6. BENONI STATION TAXI RANK (Origin), OAKMOOR A (OAKMOOR STATION) (Destination) -GPEMMBTA0121(1000P11000J000050997)FROM BENONI STATION TAXI RANK LOAD,TURN LEFT INTO LURTON ROAD,TURN LEFT INTO LIVERPOOL ROAD, TURN RIGHT INTO HARPUR AVENUE,TURN LEFT INTO BUNYAN STREET, PROCEED STRAIGHT INTO GREAT NORTH ROAD,TURN RIGHT INTO HIGH ROAD,PROCEED STRAIGHT INTO R23,TURN RIGHT INTO WORTHS STREET,TURN LEFT INTO OAKMORE STATION TAXI RANK DROP OFF AND LOAD AND RETURN BACK SAME ROUTE TO BENONI STATION TAXI RANK.
- 7.1.1.7. BARCELONA TAXI RANK (Origin), RYNFIELD TEMPORARY ALLOCATED TAXI RANK (Destination) -GPEMMBTA0133(1000PD1203E900050994)FROM BARCELONA TAXI RANK LOAD, PROCEED STRAIGHT INTO MORGAN MTEBATEBA ROAD, PROCEED STRAIGHT INTO DURANT ROAD, PROCEED STRAIGHT INTO SPRINGS ROAD DROP OFF AND LOAD, TURN LEFT INTO PRETORIA ROAD DROP OFF AND LOAD, PROCEED STRAIGHT INTO HASSIE PARK IN RYNFIELD DROP OFF AND LOAD AND RETURN BACK SAME ROUTE TO BARCELONA TAXI RANK.
- 7.1.1.8. DAVEYTON CENTRAL TAXI RANK (Origin), ATLASVILLE TAXI RANK (Destination) -GPEMMBTA0134(1000P81000P700050995)FROM DAVEYTON CENTRAL TAXI RANK LOAD, PROCEED STRAIGHT INTO TURTON STREET, PROCEED STRAIGHT AND JOIN LURRIE ROAD, TURN LEFT INTO KERK STREET, TURN LEFT INTO R51 PAUL KRUGER ROAD, DROP OFF AND LOAD, TURN RIGHT INTO BEDFONTEIN ROAD DROP OFF AND LOAD, TURN RIGHT INTO N12, OFF RAMP AND TURN RIGHT INTO ATLAS ROAD DROP OFF AND LOAD ALONG THE ROUTE, TURN RIGHT INTO FINCH ROAD, TURN LEFT INTO ATLAS TAXI RANK DROP OFF AND LOAD AND RETURN BACK SAME ROUTE TO DAVEYTON CENTRAL TAXI RANK.
- 7.1.1.9. LAKESIDE TAXI RANK (Lake Side Mall) (Origin), DUNGENI (Daveyton) (Destination) -GPEMMBTA0102(1000P21383T900050992)FROM LAKESIDE MALL TAXI RANK LOAD, TURN LEFT INTO VOORTREKKER STREET, TURN LEFT INTO KEMPSTON STREET, TURN RIGHT INTO WILLSTEAD STREET, TURN LEFT INTO PRINCESS STREET, PROCEED STRAIGHT AND JOIN NEW MODDE ROAD, TURN LEFT INTO DAVEYTON ROAD, PROCEED STRAIGHT INTO HEALD STREET DROP OFF AND LOAD , PROCEED STRAIGHT INTO MATHEWSON STREET DROP OFF AND LOAD, PROCEED STRAIGHT INTO BRITS STREET DROP OFF AND LOAD, U-TURN AT MATHEWSON STREET, TURN LEFT INTO SEHOKO STREET DROP OFF AND LOAD, PROCEED STRAIGHT INTO THONGA STREET DROP OFF AND LOAD, TURN LEFT INTO DUNGENI STREET DROP OFF AND LOAD, U-TURN AT DUNGENI STREET, INTO EISELEN STREET DROP OFF AND LOAD AND RETURN BACK SAME ROUTE TO LAKESIDE TAXI RANK.
- 7.1.1.1 LAS VEGAS TAXI RANK (ETWATWA) (Origin), SPRINGS STATION MAIN TAXI RANK (Destination) -GPEMMBTA0132(1000BX1000P500050993)FROM LASVEGAS TAXI RANK (ETWATWA) LOAD, TURN LEFT INTO EISELEN STREET, TURN RIGHT INTO R555, PROCEED STRAIGHT INTO PANSY STREET, PROCEED STRAIGHT INTO MAIN WELGEDACHT DROP OFF AND LOAD, TURN LEFT INTO R29 SPRINGS ROAD DROP OFF AND LOAD, TURN RIGHT INTO SECOND STREET DROP OFF AND LOAD, PROCEED STRAIGHT INTO SPRINGS STATION TAXI RANK DROP OFF AND LOAD AND RETURN BACK SAME ROUTE TO LASVEGAS TAXI RANK(ETWATWA).
- 7.1.1.1 BENONI STATION TAXI RANK (Origin), BARCELONA TAXI RANK (Destination) -GPEMMBTA0119(1000P11000PD00050981)FROM BENONI STATION TAXI RANK LOAD, TURN LEFT INTO LURTON ROAD, TURN LEFT INTO LIVERPOOL ROAD, TURN RIGHT INTO HAPUR AVENUE, TURN LEFT INTO BUNYAN STREET, TURN RIGHT INTO N12, OFF-RAMP AND TURN LEFT INTO PUTFONTEIN ROAD DROP OFF AND LOAD, TURN LEFT INTO R51 DROP OFF AND LOAD, PROCEED STRAIGHT INTO DURANT ROAD DROP OFF AND LOAD, PROCEED STRAIGHT INTO MORGAN TEBATABA ROAD DROP OFF AND LOAD, PROCEED STRAIGHT INTO BARCELONA TAXI RANK DROP OFF AND LOAD AND RETURN BACK SAME ROUTE TO BENONI STATION TAXI RANK,
- 7.1.1.1 DAVEYTON MAIN TAXI RANK (Origin), OAKMORE STATION TAXI RANK (Destination) -GPEMMBTA0118(1000J21000J300050980)FROM DAVEYTON MAIN TAXI RANK LOAD, TURN RIGHT INTO EISELEN

STREET, PROCEED STRAIGHT INTO HEALD STREET, TURN RIGHT INTO KINGSWAY ROAD, TURN RIGHT INTO R51, TURN LEFT INTO SPRINGS ROAD, PROCEED STRAIGHT AND TURN RIGHT INTO PRETORIA ROAD, TURN LEFT INTO PUTFONTEIN ROAD, TURN RIGHT INTO R23, TURN RIGHT INTO OLD PRETORIA ROAD, TURN LEFT INTO OAKMOOR STATION TAXI RANK DROP OFF AND LOAD AND RETURN BACK SAME ROUTE TO DAVEYTON MAIN TAXI RANK.

- 7.1.1.1 DAVEYTON MAIN TAXI RANK (Origin), NORTHMEAD TAXI RANK (Destination) -GPEMMBTA0131(1205LB1000P500050976)FROM DAVEYTON TAXI RANK LOAD, PROCEED STRAIGHT INTO TURTON STREET, PROCEED STRAIGHT INTO LURRIE ROAD, TURN LEFT INTO KERK STREET, TURN LEFT INTO R51, TURN RIGHT INTO PUTFONTEIN ROAD, TURN RIGHT INTO N12, OFF RAMP INTO SNAKE ROAD, TURN RIGHT INTO PRETORIA ROAD, TURN LEFT INTO ELEVENTH STREET, TURN RIGHT INTO O'LERRYMEIL STREET, PROCEED STRAIGHT INTO STOCKROSS STREET, PROCEED STRAIGHT AND JOIN HANNEKOM STREET, PROCEED STRAIGHT INTO WEBB STREET DROP OFF AND LOAD, TURN RIGHT INTO GREAT NBORTH ROAD DROP OFF AND LOAD, TURN LEFT INTO HOSPITAL ROAD DROP OFF AND LOAD, TURN LEFT INTO NORTHMEAD TAXI RANK DROP OFF AND LOAD AND RETURN BACK SAME ROUTE TO DAVEYTON TAXI RANK.
- 7.1.1.1 ETWATWA EAST LASVEGAS TAXI RANK (Origin), BENONI TRAFFIC CIRCLE CORNER OF LIVERPOOL, BIRNMINGHAM & READING STREET (Destination) - GPEMMBTA0116(1000P81000XP00050977)FROM ETWATWA EAST LASVEGAS TAXI RANK LOAD,INTO EISELEN STREET,PROCEED STRAIGHT AND TURN RIGHT INTO MADIKIZELA STREET,TURN RIGHT INTO HOLLFONTEIN PROCEED STRAIGHT AND JOIN N12, OFF RAMP INTO SNAKE ROAD TURN RIGHT INTO NEW MODDER ROAD,PROCEED STRAIGHT AND JOIN AMPHILL ROAD DROP OFF AND LOAD, TURN LEFT INTO TOM JONES STREET DROP OFF AND LOAD,TURN RIGHT INTO HAPUR AVENUE DROP OFF AND LOAD, TURN LEFT INTO LIVERPOOL ROAD,TURN RIGHT INTO LURTON ROAD DROP OFF AND LOAD,TURN LEFT INTO BIRMINGHAM ROAD DROP OFF AND LOAD,PROCEED STRAIGHT INTO TRAFFIC CIRCLE AT BIRMINGHAM,LIVERPOOL AND READING DROP OFF AND LOAD AND RETURN BACK SAME ROUTE TO ETWATWA EAST LASVEGAS TAXI RANK.
- 7.1.1.1 BARCELONA TAXI RANK & ETWATWA WEST TAXI RANK (Origin), HOSPITAL ROAD TAXI RANK (FARAMEYER) (Destination) - GPEMMBTA0105A1(1000PD1000KP00051275)FROM BARCELONA TAXI RANK LOAD,PROCEED STRAIGHT INTO ETWATWA WEST TAXI RANK LOAD,PROCEED STRAIGHT INTO KOPIE MOTEBANG AVENUE,TURN RIGHT INTO HOLLFONTEIN ROAD,TURN RIGHT INTO N12,OFF RAMP INTO TOM JONES,TURN RIGHT INTO GREAT NORTH ROAD,TURN LEFT INTO MAIN STREET,TURN RIGHT INTO BAYLEY STREET,PROCEED STRAIGHT INTO SOUTHY STREET,PROCEED STRAIGHT INTO KEI ROAD,TURN LEFT INTO HOSPITAL ROAD TAXI RANK DROP OFF AND LOAD AND RETURN BACK SAME ROUTE TO THWATHWA EAST LASVEGAS TAXI RANK.
- 7.1.1.1 ETWATWA EAST LASVEGAS TAXI RANK (Origin), HOSPITAL ROAD TAXI RANK (FARAMEYER) (Destination) -GPEMMBTA0105(1001JI1000KP00051274)FROM ETWATWA EAST LASVEGAS TAXI RANK LOAD,PROCEED STRAIGHT EISELEN STREET,TURN RIGHT INTO MADIKIZELA STREET ,PROCEED STRAIGHT AND TURN RIGHT INTO HOLLFONTEIN ROAD,TURN RIGHT INTO N12,OFF RAMP INTO TOM JONES,TURN RIGHT INTO GREAT NORTH ROAD,TURN LEFT INTO MAIN STREET,TURN RIGHT INTO BAYLEY STREET,PROCEED STRAIGHT INTO SOUTH STREET,PROCEED STRAIGHT INTO KEI ROAD,TURN LEFT INTO HOSPITAL ROAD TAXI RANK DROP OFF AND LOAD AND RETURN BACK SAME ROUTE TO THWATHWA EAST LASVEGAS TAXI RANK.
- 7.1.1.1 SEYISO & EISELEN STREET TEMPORARY ALLOCATED TAXI RANK (DAVEYTON) (Origin), BENONI TRAFFIC CIRCLE CORNER OF LIVERPOOL, BIRNMINGHAM & READING STREET (Destination) GPEMMBTA0104(1000P81000XP00051273)FROM SEYISO & EISELEN TEMPORARY ALLOCATED TAXI RANK LOAD, TURN RIGHT INTO MOCKE STREET, TURN RIGHT5 INTO EISELEN STREET, PROCEED STRAIGHT INTO HEALD STREET, PROCEED STRAIGHT INTO DAVEYTON ROAD, TURN RIGHT INTO NEW MODDER ROAD, TURN RIGHT INTO AMPHILL AVENUE DROP OFF AND LOAD ALONG THE ROUTE, PROCEED STRAIGHT INTO KIMBOLTON ROAD DROP OFF AND LOAD ALONG THE ROUTE, PROCEED STRAIGHT INTO LIVERPOOL ROAD, TURN RIGHT INTO LUTON ROAD DROP OFF AND LOAD ALONG THE ROUTE, PROCEED STRAIGHT AND TURN LEFT INTO BIRMINGHAM ROAD DROP OFF AND LOAD ALONG THE ROUTE PROCEED STRAIGHT AND TURN LEFT INTO BIRMINGHAM AND READING STREET DROP OFF AND LOAD AND RETRUN BACK SAME ROUTE TO SEYISO & EISELEN TEMPORARY ALLOCATED TAXI RANK. ORIGIN & DESTINATION VISA VERSA???????
- 7.1.1.1 LAKESIDE TAXI RANK (Lake Side Mall) (Origin), SEYISO & EISELEN STREET TEMPORARY ALLOCATED TAXI RANK (DAVEYTON) (Destination) - GPEMMBTA0103A3(1000P21000P800051269)FROM TEMPORARY ALLOCATED TAXI RANK NEXT TO LAKESIDE MALL IN BENONI LOAD,TURN LEFT INTO VOORTREKKER STREET,TURN LEFT INTO KEMPSTON STREET,TURN RIGHT INTO WILLSTEAD STREET,TURN LEFT INTO PRINCESS STREET,PROCEED STRAIGHT AND JOIN NEW MODDER ROAD,TURN LEFT INTO DAVEYTON ROAD,PROCEED STRAIGHT INTO HEALD STREET DROP OFF AND LOAD,TURN LEFT INTO NGOMANI STREET DROP OFF AND LOAD,TUN RIGHT INTO SIGALO STREET DROP OFF AND LOAD,TURN RIGHT INTI GIJA STREET DROP-OFF AND LOAD,PROCEED STRAIGHT INTO HLAKWANE STREET DROP OFF AND LOAD,PROCEED STRAIGHT INTO EISELEN DROP OFF AND LOAD,PROCEED STRAIGHT INTO SEYISO AND EISELEN STREET TEMPORARY ALLCATED TAXI RANK DROP OFF AND LOAD AND RETURN BACK SAME ROUTE TO LAKESIDE MALL TAXI RANK(BENONI).

- 7.1.1.1 LAKESIDE TAXI RANK (Lake Side Mall) (Origin), SEYISO & EISELEN STREET TEMPORARY ALLOCATED TAXI RANK (DAVEYTON) (Destination) - GPEMMBTA0103A5(1000P21000P800051272)FROM TEMPORARY ALLOCATED TAXI RANK NEXT TO LAKESIDE MALL IN BENONI LOAD,TURN RIGHT INTO VOORTREKKER STREET,PROCEED STRAIGHT AND JOIN 7TH STREET,TURN RIGHT INTO 5TH STREET,TURN LEFT INTO 2ND STREET DROP OFF AND LOAD,TURN RIGHT INTO ELEVENTH STREET DROP OFF AND LOAD,TURN LEFT INTO PRETORIA ROAD DROP OFF AND LOAD,TURN RIGHT INTO SPRINGS ROAD R51 DROP OFF AND LOAD,TURN RIGHT INTO CONCOURT STREET/SENTRAST STREET DROP OFF AND LOAD,TURN LEFT INTO TOTIUS STREET DROP OFF AND LOAD,TURN RIGHT AND JOIN SPRINGS ROAD DROP OFFAND LOAD,TURN RIGHT INTO KINGSWAY ROAD DROP OFF AND LOAD,TURN LEFT INTO HEALD STREET, DROP OFF AND LOAD AND PROCEED STRAIGHT INTO VARIOUS ALTERNATIVES,DROP OFF AND LOAD AND RETURN BACK TO LAKESIDE TAXI RANK.
- 7.1.1.2 LAKESIDE TAXI RANK (Lake Side Mall) (Origin), SEYISO & EISELEN STREET TEMPORARY ALLOCATED TAXI RANK (DAVEYTON) (Destination) - GPEMMBTA0103A4(1000P21000P800051271)FROM TEMPORARY ALLOCATED TAXI RANK NEXT TO LAKESIDE MALL LOAD,TURN LEFT INTO VOORTREKKER STREET,TURN LEFT INTO KEMPSTON STREET,TURN RIGHT INTO WILLSTEAD STREET,TURN LEFT INTO PRINCESS STREET,PROCEED STRAIGHT AND JOIN NEW MODDE ROAD,TURN LEFT INTO DAVEYTON ROAD,PROCEED STRAIGHT INTO HEALD STREET DROP OFF AND LOAD,PROCEED STRAIGHT AND JOIN EISELEN STREET,TURN LEFT INTO MOCKE STREET DROP OFF AND LOAD,PROCEED STRAIGHT AND TURN LEFT INTO EISELEN STREET,PROCEED STRAIGHT INTO SEYISO AND EISELEN TEMPORARY ALLOCATED TAXI RANK DROP OFF AND LOAD,AND RETURN BACK SAME ROUTE TO LAKESIDE TAXI RANK.
- 7.1.1.2 LAKESIDE TAXI RANK (Lake Side Mall) (Origin), SEYISO & EISELEN STREET TEMPORARY ALLOCATED TAXI RANK (DAVEYTON) (Destination) - GPEMMBTA0103A1(1000P21000P800051265)FROM TEMPORARY ALLOCATED TAXI RANK NEXT TO LAKESIDE MALL IN BENONI LOAD,TURN LEFT INTO VOORTREKKER STREET,TURN LEFT INTO KEMPSTON STREET,TURN RIGHT INTO WILLSTEAD STREET,TURN LEFT INTO PRINCESS STREET,PROCEED STRAIGHT AND JOIN NEW MODDER ROAD,TURN LEFT INTO DAVEYTON ROAD,PROCEED STRAIGHT INTO HEALD STREET DROP OFF AND LOAD ,PROCEED STRAIGHT INTO MATHEWSON STREET DROP OFF AND LOAD,PROCEED STRAIGHT INTO BRITS STREET DROP OFF AND LOAD,U-TURN AT MATHEWSON STREET,TURN LEFT INTO SEHOKO STREET DROP OFF AND LOAD,PROCEED STRAIGHT INTO THONGA STREET DROP OFF AND LOAD, TURN LEFT INTO DUNGENI STREET DROP OFF AND LOAD,U-TURN AT DUNGENI STREET, INTO EISELEN STREET TEMPORARY ALLOCATED TAXI RANK DROP OFF AND LOAD,U-TURN AT RETURN BACK SAME ROUTE TO LAKESIDE TAXI RANK.
- 7.1.1.2 LAKESIDE TAXI RANK (Lake Side Mall) (Origin), SEYISO & EISELEN STREET TEMPORARY ALLOCATED TAXI RANK (DAVEYTON) (Destination) - GPEMMBTA0103A2(1000P21000P800051268)FROM TEMPORARY ALLOCATED TAXI RANK NEXT TO LAKESIDE MALL IN BENONI LOAD, TURN LEFT INTO VOORTREKKER STREET, TURN LEFT INTO KEMPSTON STREET, TURN RIGHT INTO WILLSTEAD STREET, TURN LEFT INTO PRINCESS STREET, PROCEED STRAIGHT AND JOIN NEW MODDER ROAD, TURN LEFT INTO DAVEYTON ROAD, PROCEED STRAIGHT INTO HEALD STREET DROP OFF AND LOAD, PROCEED STRAIGHT INTO MATHEWSON STREET DROP OFF AND LOAD, TURN LEFT INTO PHASWANA STREET DROP OFF AND LOAD, PROCEED STRAIGHT AND TURN RIGHT INTO SEHOKO STREET DROP OFF AND LOAD, PROCEED STRAIGHT INTO THONGA STREET, DROP OFF AND LOAD, PROCEED STRAIGHT INTO RHAMZA STREET DROP OFF AND LOAD, PROCEED STRAIGHT AND TURN RIGHT INTO GUMEDE STREET DROP- OFF AND LOAD, TURN LEFT INTO MOCKE STREET DROP OFF AND LOAD, PROCEED STRAIGHT INTO RHAMZA STREET DROP OFF AND LOAD, PROCEED STRAIGHT AND TURN RIGHT INTO GUMEDE STREET DROP- OFF AND LOAD, TURN LEFT INTO MOCKE STREET DROP OFF AND LOAD, TURN LEFT INTO EISELEN STREET DROP-OFF AND LOAD, PROCEED STRAIGHT INTO EISELEN STREET TEMPORARY ALLOCATED TAXI RANK DROP OFF AND LOAD AND RETURN BACK SAME ROUTE TO LAKESIDE MALL TAXI RANK(BENONI).
- 7.1.1.2 BENONI STATION TAXI RANK (Origin), OAKMORE STATION TAXI RANK (Destination) -GPEMMBTA0129(1000P81000OS00051007)FROM BENONI STATION TAXI RANK LOAD,TURN LEFT INTO LURTON ROAD,TURN LEFT INTO LIVERPOOL ROAD, TURN RIGHT INTO HARPUR AVENUE,TURN LEFT INTO BUNYAN STREET, PROCEED STRAIGHT INTO GREAT NORTH ROAD,TURN RIGHT INTO HIGH ROAD,PROCEED STRAIGHT INTO R23,TURN RIGHT INTO WORTHS STREET,TURN LEFT INTO OAKMORE STATION TAXI RANK DROP OFF AND LOAD AND RETURN BACK SAME ROUTE TO BENONI STATION TAXI RANK.
- 7.1.1.2 DAVEYTON MAIN TAXI RANK (Origin), APEX-INDUSTRIES TAXI RANK (Destination) -GPEMMBTA0130(1000J11000P500051009)FROM DAVEYTON TAXI RANK LOAD, TURN RIGHT INTO EISELEN STREET, PROCEED STRAIGHT INTO HEALD STREET, PROCEED STRAIGHT INTO DAVEYTON ROAD, TURN LEFT INTO MAIN REEF ROAD, TURN RIGHT INTO APEX ROAD DROP OFF AND LOAD, TURN LEFT INTO DE TROIT ROAD, TURN RIGHT INTO APEX STREET, IN APEX INDUSTRIES DROP OFF AND LOAD AND RETURN BACK SAME ROUTE TO DAVEYTON TAXI RANK.
- 7.1.1.2 BENONI STATION TAXI RANK (Origin), BARCELONA TAXI RANK (Destination) -GPEMMBTA0127(1000P81000PM10051005)FROM BENONI STATION TAXI RANK LOAD, TURN LEFT INTO LURTON ROAD, TURN LEFT INTO LIVERPOOL ROAD, TURN RIGHT INTO HAPUR AVENUE, TURN LEFT INTO BUNYAN STREET, TURN RIGHT INTO N12, OFF-RAMP AND TURN LEFT INTO PUTFONTEIN ROAD DROP OFF AND LOAD, TURN LEFT INTO R51 DROP OFF AND LOAD, PROCEED STRAIGHT INTO DURANT ROAD DROP OFF AND LOAD, PROCEED STRAIGHT INTO MORGAN TEBATABA ROAD DROP OFF AND LOAD, PROCEED STRAIGHT INTO BARCELONA TAXI RANK DROP OFF AND LOAD AND RETURN BACK SAME ROUTE TO BENONI STATION TAXI RANK,

- 7.1.1.2 BENONI STATION TAXI RANK (Origin), KEMPTON PARK STATION TAXI RANK (Destination) -GPEMMBTA0128(1000J41000P800051006)FROM BENONI STATION TAXI RANK LOAD,TURN LEFT INTO LURTON ROAD,TURN LEFT INTO LIVERPOOL ROAD,TURN RIGHT INTO HAPUR AVENUE,TURN LEFT INTO BUNYAN STREET ,PROCEED STRAIGHT INTO GREAT NORTH ROAD, POMONA M32,TURN LEFT INTO ALBERTROSS ROAD,TURN RIGHT INTO LANGHOVEN STREET,TURN LEFT INTO CENTRAL AVENUE, TURN LEFT INTO PRETORIA ROAD,TURN RIGHT INTO KEPMTON PARK STATION TAXI RANK DROP OFF AND LOAD AND RETURN BACK SAME ROUTE TO BENONI STATION TAXI RANK.
- 7.1.1.2 DAVEYTON CENTRAL TAXI RANK (Origin), ATLASVILLE TAXI RANK (Destination) -GPEMMBTA0125(1000P81205LI00051002)FROM DAVEYTON CENTRAL TAXI RANK LOAD,PROCEED STRAIGHT INTO TURTON STREET,PROCEED STRAIGHT AND JOIN LURRIE ROAD,TURN LEFT INTO KERK STREET,TURN LEFT INTO R51 PAUL KRUGER ROAD,DROP OFF AND LOAD,TURN RIGHT INTO BEDFONTEIN ROAD DROP OFF AND LOAD,TURN RIGHT INTO N12,OFF RAMP AND TURN RIGHT INTO ATLAS ROAD DROP OFF AND LOAD ALONG THE ROUTE,TURN RIGHT INTO FINCH ROAD,TURN LEFT INTO ATLAS TAXI RANK DROP OFF AND LOAD AND RETURN BACK SAME ROUTE TO DAVEYTON CENTRAL TAXI RANK.
- 7.1.1.2 LAS VEGAS TAXI RANK (ETWATWA) (Origin), ATLASVILLE TAXI RANK (Destination) -GPEMMBTA0126(1000PE1205LI00051004)FROM LASVEGAS TAXI RANK(ETWATWA) LOAD, TURN LEFT INTO EISELEN STREET, TURN RIGHT INTO MADIKIZELA STREET, TURN RIGHT INTO HOLLFONTEIN ROAD, TURN RIGHT INTO N12, OFF RAMP AND TURN RIGHT INTO ATLAS ROAD DROP OFF AND LOAD, TURN RIGHT INTO FINCH ROAD, TURN LEFT INTO FINCH ROAD DROP OFF AND LOAD AND RETURN BACK SAME ROUTE TO ETWATWA TAXI RANK (ETWATWA).
- 7.1.1.2 DUNSWART STATION TAXI RANK (Origin), ATLAS TAXI RANK (Destination) -GPEMMBTA0123(1000P81000J400050998)FROM DUNSWART STATION TAXI RANK LOAD, TURN LEFT INTO COMMISIONER STREET, TURN RIGHT INTO MAIN REEF ROAD, TURN LEFT INTO EDWARD STREET DROP OFF AND LOAD, TURN RIGHT INTO SUNNYSIDE STREET DROP OFF AND LOAD, TURN RIGHT INTO LAKEFIELD ROAD DROP OFF AND LOAD, PROCEED STRAIGHT INTO MAIN REEF ROAD DROP OFF AND LOAD , TURN LEFT INTO FUELED STREET DROP OFF AND LOAD, PROCEED STRAIGHT INTO MERCURY STREET DROP OFF AND LOAD, PROCEED STRAIGHT INTO ATLAS TAXI RANK DROP OFF AND LOAD AND RETURN BACK SAME ROUTE TO DUNSWART STATION TAXI RANK.
- 7.1.1.3 LAS VEGAS TAXI RANK (ETWATWA) (Origin), SPRINGS STATION MAIN TAXI RANK (Destination) -GPEMMBTA0124(1000PE1000OS00051000)FROM LASVEGAS TAXI RANK (ETHWATHWA) LOAD,TURN LEFT INTO EISELEN STREET,TURN RIGHT INTO R555, PROCEED STRAIGHT INTO PANSY STREET,PROCEED STRAIGHT INTO MAIN WELGEDACHT DROP OFF AND LOAD,TURN LEFT INTO R29 SPRINGS ROAD DROP OFF AND LOAD,TURN RIGHT INTO SECOND STREET DROP OFF AND LOAD,PROCEED STRAIGHT INTO SPRINGS STATION TAXI RANK DROP OFF AND LOAD AND RETURN BACK SAME ROUTE TO LASVEGAS TAXI RANK(ETHWATHWA).
- 7.1.1.3 LAKESIDE TAXI RANK (Lake Side Mall) (Origin), SEYISO & EISELEN STREET TEMPORARY ALLOCATED TAXI RANK (DAVEYTON) (Destination) - GPEMMBTA0103(1384361A2UYM00050996)FROM TEMPORARY ALLOCATED TAXI RANK NEXT TO LAKESIDE MALL IN BENONI LOAD, TURN LEFT INTO VOORTREKKER STREET, TURN LEFT INTO KEMPSTON STREET, TURN RIGHT INTO WILLSTEAD STREET, TURN LEFT INTO PRINCESS STREET, PROCEED STRAIGHT AND JOIN NEW MODDER ROAD, TURN LEFT INTO DAVEYTON ROAD, PROCEED STRAIGHT INTO HEALD STREET DROP OFF AND LOAD, PROCEED STRAIGHT INTO MATHEWSON STREET DROP OFF AND LOAD, PROCEED STRAIGHT INTO PHASWANA STREET DROP OFF AND LOAD, PROCEED STREET INTO NGOMANE STREET DROP OFF AND LOAD, PROCEED STRAIGHT INTO MPISANE STREET DROP OFF AND LOAD, PROCEED STRAIGHT INTO TRAFFIC CIRCLE DROP OFF AND LOAD, PROCEED STRAIGHT INTO EISELEN STREEET DROP OFF AND LOAD, PROCEED STRAIGHT INTO DAVEYTON MALL TAXI RANK DROP OFF AND LOAD, PROCEED STRAIGHT INTO EISELEN AND DUNGENI STREET DROP OFF AND LOAD, PROCEED STRAIGHT INTO WESLEY, PROCEED STRAIGHT INTO GUMEDE STREET, PROCEED STRAIGHT INTO THITHA THEATRE DROP OFF AND LOAD, PROCEED STRAIGHT INTO TUTON STREET DROP OFF AND LOAD, PROCEED STRAIGHT INTO CATHOLIC CHURCH DROP OFF AND LOAD.PROCEED STRAIGHT INTO GUMBI STREET DROP OFF AND LOAD, PROCEEED STRAIGHT INTO KWA KHUMALO SHOP DROP OFF AND LOAD, PROCEED STRAIGHT INTO POLONY PASSAGE DROP OFF AND LOAD , PROCEED STRAIGHT INTO NKABINDE STREET DROP OFF AND LOAD, PROCEED STRAIGHT INTO BHEKUZULU AND EISELEN STREET DROP OFF AND LOAD, PROCEED STRAIGHT INTO INAMA STREET DROP OFF AND LOAD.PROCEED STRAIGHT INTO SEYISO AND EISELEN TEMPORARY ALLOCATED TAXI RANK DROP- OFF AND LOAD AND RETURN BACK SAME ROUTE TO LAKESIDE TAXI RANK.
- 7.1.1.3 NORTHMEAD MALL TAXI RANK (Origin), DAVEYTON MAIN TAXI RANK (Destination) -GPEMMBTA0139(1000J41000P800051300)FROM NORTHMEAD MALL TAXI RANK LOAD, PROCEED STRAIGHT INTO SECOND STREET, TURN LEFT INTO FIFTH STREET, TURN RIGHT INTO SNAKE ROAD, TURN LEFT INTO N12, OFF-RAMP AND TURN LEFT INTO R51 PAUL KRUGER ROAD, TURN RIGHT INTO KINGSWAY ROAD, TURN LEFT INTO HEALD ROAD DROP OFF AND LOAD, TURN LEFT INTO PASWANE STREET DROP OFF AND LOAD, TURN LEFT INTO NGOMANE STREET DROP OFF AND LOAD, TURN RIGHT INTO SEHOKO STREET DROP OFF AND LOAD, PROCEED STRAIGHT INTO SIGALO STREET DROP OFF AND LOAD ALONG THE ROUTE, PROCEED

STRAIGHT INTO TONGA STREET DROP 0FF ALONG THE ROUTE ,PROCEED STRAIGHT INTO RAMZA STREET DROP OFF AND LOAD ALONG THE ROUTE,PROCEED STRAIGHT INTO DUNGENI STREET DROP OFF AND LOAD ALONG THE ROUTE,TURN RIGHT INTO GUMEDE STREETDROP OFF AND LOAD ALONG THE ROUTE,PROCEED STRAIGHT INTO TURTON STREET DROP OFF AND LOAD, PROCEED STRAIGHT INTO MOCKE STREET DROP OFF AND LOAD ALONG THE ROUTE,PROCEED STRAIGHT INTO EISELEN STREET DROP OFF AND LOAD,TURN RIGHT INTO SEYISO STREET DROP OFF AND LOAD,TURN RIGHT INTO STREET DROP OFF AND LOAD,TURN RIGHT INTO INAMA STREET DROP OFF AND LOAD,TURN LEFT INTO EISELEN STREET DROP OFF AND LOAD,TURN RIGHT INTO INAMA STREET DROP OFF AND LOAD,TURN LEFT INTO EISELEN STREET DROP OFF AND LOAD,TURN RIGHT INTO MOLOKO STREET DROP OFF AND LOAD,TURN RIGHT INTO MOLOKO STREET DROP OFF AND LOAD,TURN RIGHT INTO BISELEN STREET DROP OFF AND LOAD,TURN BIGHT INTO BISELEN STREET DROP OFF AND LOAD,TURN BIGHT INTO BISELEN STREET DROP OFF AND LOAD ALONG THE ROUTE, PROCEED STRAIGHT INTO DAVEYTON MAIN TAXI RANK DROP OFF AND LOAD AND RETURN BACK SAME ROUTE TO NORTHMEAD MALL TAXI RANK.

- 7.1.1.3 DAVEYTON MAIN TAXI RANK (Origin), MAMELODI DENNEBOOM TAXI RANK (Destination) -GPEMMBTA0136(1000P81000PM10051299)FROM DAVEYTON MAIN TAXI RANK LOAD,TURN LEFT INTO EISELEN STREET,TURN LEFT INTO TURTON STREET PROCEED STRAIGHT AND JOIN LURRIE ROAD,TURN RIGHT INTO KERK STREET,TURN LEFT INTO GELDENHUIS ROAD,TURN RIGHT INTO R25 BAPSFONTEIN ROAD,TURN LEFT INTO WAPADRAND LYNWOOD ROAD,PROCEED STRAIGHT INTO SIMON VERMOOD ROAD,TURN RIGHT INTO WATLOO ROAD TURN RIGHT INTO TSAMAYA ROAD,TURN RIGHT INTO MAMELODI DENNEBOOM TAXI RANK DROP 0FF AND LOAD AND RETURN BACK SAME TO DAVEYTON MAIN TAXI RANK.
- 7.1.1.3 LAS VEGAS TAXI RANK (ETWATWA) (Origin), ATLAS TAXI RANK (Destination) -GPEMMBTA0135(1000PE1205LI00051298)FROM LASVEGAS TAXI RANK(ETWATWA) LOAD, TURN LEFT INTO EISELEN STREET, TURN RIGHT INTO MADIKIZELA STREET, TURN RIGHT INTO HOLLFONTEIN ROAD, TURN RIGHT INTO N12, OFF RAMP AND TURN RIGHT INTO ATLAS ROAD DROP OFF AND LOAD, TURN RIGHT INTO FINCH ROAD, TURN LEFT INTO FINCH ROADAT ATLAS TAXI RANK DROP OFF AND LOAD AND RETURN BACK SAME ROUTE TO LASVEGAS TAXI RANK(ETWATWA).
- 7.1.1.3 ETWATWA WEST TAXI RANK (Origin), BENONI TRAFFIC CIRCLE CORNER OF LIVERPOOL, BIRNMINGHAM & READING STREET (Destination) GPEMMBTA0116A2(1001JI1000XP00051289)FROM BARCELONA TAXI RANK LOAD,PROCEED STRAIGHT INTO ETWATWA WEST TAXI RANK LOAD,PROCEED STRAIGHT INTO KOPIE MOTEBANG AVENUE,TURN RIGHT INTO HOLLFONTEIN ROAD,TURN RIGHT INTO N12,OFF RAMP INTO SNAKE ROAD,TURN RIGHT INTO NEW MODDER ROAD,PROCEED STRAIGHT AND JOIN AMPHILL ROAD DROP OFF AND LOAD, TURN LEFT INTO KIMBOLTON ROAD DROP OFF AND LOAD,PROCEED STRAIGHT AND JOIN LIVERPOOL ROAD,TURN RIGHT INTO LURTON ROAD DROP OFF AND LOAD,TURN LEFT INTO BIRMINGHAM ROAD DROP OFF AND LOAD,PROCEED STRAIGHT INTO BIRMINGHAM ROAD DROP OFF AND LOAD,PROCEED STRAIGHT INTO TRAFFIC CIRCLE AT BIRMINGHAM,LIVERPOOL AND READING STREET DROP OFF AND LOAD AND RETURN BACK SAME ROUTE TO ETWATWA WEST TAXI RANK.
- 7.1.1.3 ETWATWA WEST TAXI RANK (Origin), BENONI TRAFFIC CIRCLE CORNER OF LIVERPOOL, BIRNMINGHAM & READING STREET (Destination) GPEMMBTA0116A1(1001JI1000XP00051288)FROM BARCELONA TAXI RANK LOAD,PROCEED STRAIGHT INTO ETWATWA WEST TAXI RANK LOAD,PROCEED STRAIGHT INTO KOPIE MOTEBANG AVENUE,TURN RIGHT INTO HOLLFONTEIN ROAD,TURN RIGHT INTO N12,OFF RAMP INTO TOM JONES,TURN RIGHT INTO HARPUR STREET DROP OFF AND LOAD,TURN LEFT INTO LIVERPOOL STREET DROP OFF AND LOAD ,TURN LEFT INTO BIRMINGHAM ROAD DROP OFF AND LOAD,PROCEED STRAIGHT INTO BIRMINGHAM ROAD DROP OFF AND LOAD,PROCEED STRAIGHT INTO BIRMINGHAM ROAD DROP OFF AND LOAD,PROCEED STRAIGHT INTO BIRMINGHAM.
- 7.1.1.3 LAKESIDE TAXI RANK (Lake Side Mall) (Origin), FOURWAY STOP BP GARAGE TEMPORARY ALLOCATED TAXI RANK (BAPSFONTEIN) (Destination) - GPEMMBTA0110(1000P21000P800051282)FROM BENONI LAKESIDE TAXI RANK LOAD, TURN RIGHT INTO VOORTREKKER STREET, PROCEED AND JOIN SEVENTH STREET, TURN RIGHT INTO FIFTH STREET, TURN LEFT INTO PRETORIA ROAD, PROCEED STRAIGHT INTO BAPSFONTEIN FOURWAY STOP BP GARAGE TEMPORARY ALLOCATED TAXI RANK DROP OFF AND LOAD AND RETURN BACK SAME ROUTE TO BENONI LAKESIDE TAXI RANK.
- 7.1.1.3 LAKESIDE TAXI RANK (Lake Side Mall) (Origin), NORTHMEAD TAXI RANK (Destination) -GPEMMBTA0109(1000P21000J400051281)FROM BENONI LAKESIDE TAXI RANK LOAD, PROCEED STRAIGHT INTO KEMPSTON STREET, TURN RIGHT INTO VOORTREKKER STREET, PROCEED STRAIGHT AND JOIN SEVENTH STREET, TURN RIGHT INTO WEBB STREET, PROCEED STRAIGHT AND JOIN HANNEKOM STREET, TURN LEFT INTO OAK STREET, PROCEED STRAIGHT AND JOIN BENONI ROAD, TURN RIGHT INTO QUEENSBERRY STREET DROP OFF AND LOAD, TURN LEFT AND TURN RIGHT INTO HIGH ROAD, PROCEED STRAIGHT INTO GREAT NORTH ROAD DROP OFF AND LOAD, TURN RIGHT INTO BAILEY STREET DROP OFF AND LOAD, PROCEED STRAIGHT INTO STOCKROSS STREET, PROCEED STRAIGHT INTO SOUTHY STREET DROP OFF AND LOAD, PROCEED STRAIGHT INTO MAIN ROAD, PROCEED STRAIGHT INTO NORTHMEAD TAXI RANK DROP OFF AND LOAD AND RETURN BACK SAME ROUTE BACK TO BENONI LAKESIDE TAXI RANK.
- 7.1.1.3 ETWATWA EAST LASVEGAS TAXI RANK (Origin), DUNSWART STATION TAXI RANK (Destination) -GPEMMBTA0107(1001JI1000J200051278)FROM ETWATWA EAST LASVEGAS TAXI RANK LOAD,PROCEED STRAIGHT INTO EISELEN STREET,TURN RIGHT INTO MADIKIZELA STREET ,PROCEED STRAIGHT AND TURN RIGHT INTO HOLLFONTEIN ROAD,TURN RIGHT INTO N12,OFF RAMP INTO ATLAS ROAD,TURN RIGHT INTO COMMISIONER STREET,PROCEED STRAIGHT INTO DUNSWARD STATION TAXI RANK DROP OFF AND LOAD 358

AND RETURN BACK SAME ROUTE TO THWATHWA EAST LASVEGAS TAXI RANK.

- 7.1.1.4 DAVEYTON CENTRAL TAXI RANK (Origin), FARAMEYER HOSPITAL ROAD TAXI RANK (Destination) -GPEMMBTA0108(1000P81000KP00051280)FROM DAVEYTON CENTRAL TAXI RANK LOAD,PROCEED STRAIGHT INTO TURTON STREET,PROCEED STRAIGHT AND JOIN LURRIE ROAD,TURN LEFT INTO KERK STREET,PROCEED STRAIGHT INTO KINGSWAY ROAD, TURN RIGHT INTO PUTFONTEIN, PROCEED STRAIGHT INTO N12,TURN LEFT INTO TOM JONES STREET,TURN RIGHT INTO GREAT NORTH ROAD,TURN LEFT INTO MAIN ROAD,TURN RIGHT INTO BAILEY ROAD,PROCEED STRAIGHT AND JOIN MERCURY STREET,TURN RIGHT INTO SOUTHY STREET,PROCEED STRAIGHT INTO KEI STREET,PROCEED STRAIGHT INTO HOSPITAL ROAD TURN LEFT INTO HOSPITAL TAXI RANK DROP OFF AND LOAD AND RETURN BACK SAME ROUTE TO DAVEYTON CENTRAL TAXI RANK.
- 7.1.1.4 ETWATWA WEST TAXI RANK (Origin), DUNSWART STATION TAXI RANK (Destination) -GPEMMBTA0107A1(1001JI1000J300051279)FROM BARCELONA TAXI RANK LOAD,PROCEED STRAIGHT INTO TWATWA WEST TAXI RANK LOAD,PROCEED STRAIGHT INTO KOPIE MOTEBANG AVENUE,TURN RIGHT INTO HOLLFONTEIN ROAD,TURN RIGHT INTO N12,OFF RAMP INTO ATLAS ROAD, TURN RIGHT INTO COMMISIONER STREET,PROCEED STRAIGHT INTO DUNSWARD STATION TAXI RANK DROP OFF AND LOAD AND RETURN BACK SAME ROUTE TO TWATWA WEST TAXI RANK.
- 7.1.1.4 ETWATWA WEST TAXI RANK (Origin), HOSPITAL ROAD TAXI RANK (NORTHMEAD) (Destination) -GPEMMBTA0106A1(1001JI1000KP00051277)FROM BARCELONA TAXI RANK LOAD,PROCEED STRAIGHT INTO ETWATWA WEST TAXI RANK LOAD,PROCEED STRAIGHT INTO KOPIE MOTEBANG AVENUE,TURN RIGHT INTO HOLLFONTEIN ROAD,TURN RIGHT INTO N12,OFF RAMP INTO SNAKE ROAD,TURN RIGHT INTO PRETORIA ROAD,TURN LEFT INTO 11TH STREET,TURN RIGHT INTO O'LLERYMEIL STREET DROP- OFF AND LOAD,PROCEED STRAIGHT INTO STOCKROS STREET,DROP OFF AND LOAD,PROCEED STRAIGHT INTO HANNEKOM STREET DROP OFF AND LOAD ALONG THE ROUTE,PROCEED STRAIGHT INTO OAKS STREET DROP OFF AND LOAD ALONG THE ROUTE,PROCEED STRAIGHT INTO OAKS STREET DROP OFF AND LOAD ALONG THE ROUTE,PROCEED STRAIGHT INTO WEBB STREET DROP OFF,PROCEED STRAIGHT INTO HOSPITAL ROAD DROP OFF, AND LOAD AND RETURN BACK SAME ROUTE TO ETWATWA WEST TAXI RANK.
- 7.1.1.4 ETWATWA EAST LASVEGAS TAXI RANK (Origin), HOSPITAL ROAD TAXI RANK (NORTHMEAD) (Destination) -GPEMMBTA0106(1001JI1000KP00051276)FROM ETWATWA EAST LASVEGAS TAXI RANK LOAD,PROCEED STRAIGHT INTO EISELEN STREET, TURN RIGHT INTO MADIKIZELA STREET,TURN RIGHT INTO HOLLFONTEIN ROAD TURN RIGHT INTO N12,OFF RAMP INTO SNAKE ROAD ,TURN RIGHT INTO PRETORIA ROAD,TURN LEFT INTO 11TH STREET,TURN RIGHT INTO O'LLERYMEIL STREET DROP- OFF AND LOAD,PROCEED STRAIGHT INTO STOCKROS STREET,DROP OFF AND LOAD,PROCEED STRAIGHT INTO HANNEKOM STREET DROP OFF AND LOAD ALONG THE ROUTE,PROCEED STRAIGHT INTO OAKS STREET DROP OFF AND LOAD ALONG THE ROUTE,PROCEED STRAIGHT INTO GREAT NORTH ROAD DROP OFF ALONG THE ROUTE,PROCEED STRAIGHT INTO HOSPITAL ROAD DROP OFF,PROCEED STRAIGHT INTO WEBB STREET DROP OFF,PROCEED STRAIGHT INTO HOSPITAL ROAD TAXI RANK DROP OFF AND LOAD AND RETURN BACK SAME ROUTE TO ETWATWA EAST LASVEGAS TAXI RANK.
- 7.1.1.4 DAVEYTON CENTRAL TAXI RANK (Origin), ETWATWA EAST LASVEGAS TAXI RANK (Destination) -GPEMMBTA0158(1000P61001JI00051307)FROM DAVEYTON MAIN TAXI RANK LOAD, TURN LEFT INTO EISELEN STREET,TURN RIGHT INTO EISELEN STREET,TURN LEFT INTO KOPPIE MOTIBANG STREET DROP OFF AND LOAD,PROCEED STRAIGHT INTO LONDON CITY STREET DROP OFF AND LOAD,TURN LEFT INTO NGUNGUNYANE STREET DROP OFF AND LOD,TURN RIGHT ITO EMPILWENI STREET DROP OFF AND LOAD,PROCEED STRAIGHT INTO STATION STREET DROP OFF AND LOAD,TURN LEFT INTO EISELEN STREET DROP OFF AND LOAD,TURN LEFT INTO CHRIS HANI DRIVE DROP OFF AND LOAD, TURN RIGHT INTO MADIKIZELA ROAD DROP OFF AND LOAD,TURN RIGHT INTO GUINEA FOUL STREET DROP OFF AND LOAD,PROCEED STRAIGHT INTO MAIN STREET DROP OFF AND LOAD,TURN LEFT INTO EISELEN STREET DROP OFF AND LOAD TURN RIGHT INTO MAIN STREET DROP OFF AND LOAD,TURN LEFT INTO EISELEN STREET DROP OFF AND LOAD TURN RIGHT INTO MAIN STREET DROP OFF AND LOAD,TURN LEFT INTO EISELEN STREET DROP OFF AND LOAD TURN RIGHT INTO MAIN STREET DROP OFF AND LOAD,TURN LEFT INTO EISELEN STREET DROP OFF AND LOAD TURN RIGHT INTO MAIN TAXI RANK DROP OFF AND LOAD AND RETURN BACK SAME ROUTE TO DAVEYTON MAIN TAXI RANK.
- 7.1.1.4 BARCELONA TAXI RANK (Origin), RYNFIELD TEMPORARY ALLOCATED TAXI RANK (Destination) -GPEMMBTA0155(1000PD1203E900051305)FROM BARCELONA TAXI RANK LOAD, PROCEED STRAIGHT INTO MORGAN MTEBATEBA ROAD, PROCEED STRAIGHT INTO DURANT ROAD, PROCEED STRAIGHT INTO SPRINGS ROAD DROP OFF AND LOAD, TURN LEFT INTO PRETORIA ROAD DROP OFF AND LOAD, PROCEED STRAIGHT INTO HASSIE PARK IN RYNFIELD DROP OFF AND LOAD AND RETURN BACK SAME ROUTE TO BARCELONA TAXI RANK.
- 7.1.1.4 DAVEYTON MAIN TAXI RANK (Origin), PRETORIA LONG DISTANCE TAX RANK (Destination) -GPEMMBTA0156(1000P81001FJ10051306)FROM DAVEYTON TAXI RANK LOAD,PROCEED STRAIGHT INTO EISELEN STREET,TURN LEFT INTO TURTON STREET,PROCEED STRAIGHT INTO LURRIE ROAD,TURN RIGHT INTO KERK STREET,TURN LEFT INTO GELDENHUIS STREET R32,PROCEED STRAIGHT INTO BIRCH ROAD,PROCEED STRAIGHT AND JOIN ELMA ROAD,PROCEED STRAIGHT AND JOIN THIRD STREET,TURN RIGHT INTO R23,TURN RIGHT INTO R21,PROCEED STRAIGHT INTO MANDELA DRIVE,TURN LEFT INTO BOSMAN STREET,PROCEED STRAIGHT INTO PRETORIA LONG DISTANCE TAXI RANK DROP OFF AND

LOAD, AND RETURN BACK SAME ROUTE TO DAVEYTON TAXI RANK.

- 7.1.1.4 ACTONVILLE CIRCLE TAXI RANK (Origin), KINGSWAY TAXI RANK (Destination) -GPEMMBTA0153(1000BW1000P500051303)FROM ACTONVILLE CIRCLE TAXI RANK LOAD, PROCEED STRAIGHT INTO READING ROAD, TURN LEFT INTO LANCASTER ROAD, TURN LEFT INTO R23, TURN RTGHT INTO MAIN REEF ROAD, TURN LOEFT INTO R29, TURN LEFT INTO R51, DROP OFF AND LOAD, TURN LEFT INTO KINGSWAY TAXI RANK DROP OFF AND LOAD AND RETURN BACK SAME ROUTE TO ACTONVILLE CIRCLE TAXI RANK.
- 7.1.1.4 MAHAMBA TAXI RANK (Origin), KINGSWAY TAXI RANK (Destination) -GPEMMBTA0154(1000BX1000P500051304)FROM APEX INDUSTRIAL TEMPORARY ALLOCATED TAXI RANK LOAD, PROCEED STRAIGHT INTO APEX STREET, TURN RIGHT INTO DE TROIT ROAD, PROCEED STRAIGHT INTO APEX ROAD, TURN LEFT INTO MAIN REEF ROAD, TURN RIGHT INTO R29, TURN LEFT INTO R51 DROP OFF AND LOAD, TURN LEFT INTO KINGSWAY TAXI RANK DROP OFF AND LOAD AND RETURN BACK SAME ROUTE TO APEX INDUSTRIAL TEMPORARY ALLOCATED TAXI RANK.,
- 7.1.1.4 DAVEYTON MAIN TAXI RANK (Origin), SPRINGS STATION MAIN TAXI RANK (Destination) -GPEMMBTA0142(1000P81000OS00051301)FROM DAVEYTON STATION TAXI RANK LOAD,TURN RIGHT INTO EISELEN STREET, PROCEED STRAIGHT INTO HEALD ROAD,TURN RIGHT INTO KINGSWAY ROAD,TURN LEFT INTO R51 PAUL KRUGER ROAD,TURN LEFT INTO FOURTH AVENUE DROP OFF AND LOAD,TURN RIGHT INTO FIRST AVENUE DROP OFF AND LOAD,TURN LEFT INTO FIRST STREET DROP OFF AND LOAD,PROCEED STRAIGHT INTO SPRINGS STATION TAXI RANK DROP OFF AND LOAD AND RETURN BACK SAME ROUTE TO DAVEYTON MAIN TAXI RANK.
- 7.1.1.5 DUNSWART STATION TAXI RANK (Origin), KINGSWAY TAXI RANK (Destination) -GPEMMBTA0151(1000J31000P500051302)FROM DUNSWART STATION TAXI RANK LOAD, TURN LEFT INTO LINCOLN STREET, TURN RIGHT INTO BENLEY STREET, TURN LEFT INTO READING ROAD, TURN LEFT INTO LANCASTER STREET, TURN LEFT INTO R23, TURN RIGHT INTO MAIN REEF ROAD, TURN LEFT INTO R29, TURN LEFT INTO R51, DROP OFF AND LOAD, TURN LEFT INTO KINGSWAY TAXI RANK DROP OFF LOAD AND RETURN BACK SAME ROUTE TO DUNSWART STATION TAXI RANK.
- 7.1.1.5 Benoni Taxi Rank (Origin), Leporogong(Lebowakgomo) (Lepelle-Nkumpi Rural) (Destination) -GPEMM(BTALD)0138B(1000XP520ALB10198777)FROM BENONI STATION TAXI RANK LOAD,ITURN LEFT INTO LUTON ROAD,TURN LEFT INTO LIVERPOOL ROAD, TURN RIGHT INTO HAPUR AVENUE,TURN LEFT INTO BUNYAN STREET,PROCEED STRAIGHT AND JOIN GREAT NORTH, TURN RIGHT INTO HIGH ROAD,TURN RIGHT INTO R21,OFF-RAMP AND TURN RIGHT INTO N1, OFF-RAMP AND TURN RIGHT INTO SETTLERS, PROCEED STRAIGHT AND PASS ROADTAN, ZEBEDIELA, GROOTHOEK, TURN RIGHT TO LEBOWA-KGOMO, HABAKUK CHIKOANE TAXI RANK DROP OFF AND LOAD AND RETURN BACK SAME ROUTE TO BENONI STATION TAXI RANK.
- 7.1.1.5 BENONI STATION TAXI RANK (Origin), Kwamhlanga (Kwamahlanga) (Destination) -GPEMM(BTALD)0101(1000P18201D610198778)FROM BENONI STATION TAXI RANK LOAD, PROCEED STRAIGHT INTO LUTON ROAD, TURN LEFT INTO LIVERPOOL ROAD, TURN RIGHT INTO HARPUR AVENUE, TURN RIGHT INTO VOORTREKKER STREET, TURN LEFT INTO RANGEVIEW ROAD, PROCEED STRAIGHT AND JOIN SNAKE ROAD, PROCEED STRAIGHT AND JOIN PRETORIA ROAD, PROCEED STRAIGHT AND JOIN R25, BAPSFONTEIN ROAD, TURN LEFT INTO R568, PROCEED STRAIGHT INTO EKANGALA DROP OFF ALONG THE ROUTE, PROCEED STRAIGHT INTO KWAMHLANGA DROP OFF ALONG THE ROUTE, PROCEED STRAIGHT AND TURN RIGHT INTO KWA MHLANGA TAXI RANK DROP OFF AND LOAD AND RETURN BACK SAME ROUTE TO BENONI STATION TAXI RANK.
- 7.1.1.5 BENONI STATION TAXI RANK (Origin), Polokwane Indian Centre Taxi rank (Destination) -GPEMM(BTA-LD)0137(1000P150023G10198710)BENONI STATION TAXI RANK TO POLOKWANE TAXI RANK FROM BENONI STATION TAXI RANK LOAD,TURN RIGHT INTO LUTON ROAD,TURN LEFT INTO LIVERPOOL STREET,TURN RIGHT INTO HARPUR STREET,TURN LEFT INTO BUNYAN STREET,PROCEED STRAIGHT AND JOIN GREAT NORTH,TURN RIGHT INTO HIGH ROAD,PROCEED STRAIGHT AND JOIN R23,TURN RIGHT INTO R21,OFF RAMP INTO NI NORTH,TURN LEFT INTO R101,PROCEED STRAIGHT AND PASS NABOOMSPRUIT,POTGIETERRUS,PROCEED STRAIGHT WITH R101, PROCEED STRAIGHT INTO POLOKWANE TOWNLANDS,TURN RIGHT INTO POLOKWANE TAXI RANK DROP OFF AND LOAD AND RETURN BACK SAME ROUTE TO BENONI STATION TAXI RANK.
- 7.1.1.5 DAVEYTON MAIN TAXI RANK (Origin), Graskop (Graskop) (Destination) -GPEMM(BTALD)0159(1001K08200XO10225148)FROM DAVEYTON TAXI RANK TO MATIBIDI TAXI RANK.

## FORWARD JOURNEY:

FROM DAVEYTON MAIN TAXI RANK, DAVEYTON, DISTRICT BENONI IN EKURHULENI METROPOLITAN MUNICIPALITY AT GAUTENG PROVINCE, PROCEED TO HEALD STREET, TURN LEFT INTO KINGSWAY AND CONTINUE WITH KINGSWAY TO THE R22 ON-RAMP. PROCEED ALONG THE R22 TO WITBANK WHERE THE R22

BECOMES THE N4. CONTINUE ON THE N4 VIA MIDDLEBURG TO BELFAST. AT BELFAST TURN ONTO THE R540 TO LYDENBURG AT LYDENBURG TURN ONTO THE R36 AND TRAVEL VIA OHRIGSTAD TO MOGABA WHERETHE VEHILCE WILL TURN ONTO R532 AND TRAVEL TO 96 MATIBIDI LOCATION, SITUATED ON ELANDSFONTEIN 435, DISTRUCT PLIGRIMS REST IN MPUMALANGA PROVINCE.

**RETURN JOURNEY:** 

FROM 96 MATIBIDI LOCATION, SITUATED ON ELANDSFONTEIN 435 DISTRICT PILGRIMS REST, THE VEHICLE WILL TRAVEL ALONG R532 TO MOGABA AND THEN TURN ONTO THE R36 AND TRAVEL VIA OHRIGSTAD TO LYDENBURG AT LYDENBURG THE VEHICLE WILL TURN ONTO THE R540 AND TRAVEL TO BELFAST AT BELFAST CONTINUE ON THE N4 VIA MIDDLEBURG PROCEED ALONG N4 TO WITBANK WHERE THE N4 BECOMES THE R22 TAKE THE R22 OFF-RAMP AND TRAVEL TO KINGSWAY AND CONTINUE WITH KINGSWAY TURNING RIGHT INTO HEALD STREET AND PROCEED TO DAVEYTON MAIN TAXI RANK, DAVEYTON DISTRICT BENONI AT EKURHULENI METROPOLITAN MUNICIPALITY IN GAUTENG PROVINCE.

- 7.1.1.5 DAVEYTON CENTRAL TAXI RANK (Origin), Ermelo (Ermelo) (Destination) -GPEMM(BTALD)0140(1001JU82026010198869)FROM DAVEYTON CBD TAXI RANK LOAD,TURN RIGHT INTO EISELEN STREET,PROCEED STRAIGHT AND JOIN HEALD STREET, TURN RIGHT KINGSWAY ROAD, TURN LEFT INTO PAUL KRUGER ROAD R51,TURN LEFT INTO FOURTH STREET, TURN LEFT INTO ERMELO ROAD R29 ,PROCEED STRAIGHT AND PASS BETHAL N17 ,PROCEED STRAIGHT AND TURN RIGHT INTO ERMELO TAXI RANK DROP OFF AND LOAD AND RETURN BACK SAME ROUTE TO DAVEYTON CBD TAXI RANK.
- 7.1.1.5 BENONI STATION TAXI RANK (Origin), Vryheid Taxi Rank (Destination) -GPEMM(BTALD)1133(1000P12001A410198868)BENONI STATION TAXI RANK VRYHEID TAXI RANK FROM BENONI STATION TAXI RANK LOAD, TURN RIGHT INTO LUTON ROAD, TURN RIGHT INTO LIVERPOOL STREET, TURN LEFT INTO LANCASTER ROAD, TURN RIGHT INTO R23 HEIDELBURG ROAD, TURN LEFT INTO N3, TURN LEFT ITNO R23, PROCEED STRAIGHT INTO BALFOUR ROAD, PROCEED STRAIGHT INTO STANDERTON, TURN RIGHT INTO WALTER SISULU DRIVE TURN LEFT INTO DR. NELSON MANDELA DRIVE RETURN BACK TO R23, PROCEED STRAIGHT INTO DAN PIENAAR STREET IN VOLKRUST, TURN LEFT INTO JOUBERT STREET, TURN RIGHT INTO LAINGSNEK STREET, PROCEED STRAIGHT INTO N11, PROCEED STRAIGHT AND TURN RIGHT INTO ALLEN STREET IN NEW CASTLE, INTO NEWCASTLE TAXI RANK DROP OFF, TURN LEFT INTO ALLEN STREET, PROCEED STRAIGHT AND JOIN N11, PROCEED STRAIGHT AND TURN LEFT INTO R68, TURN LEFT INTO R621, PROCEED STRAIGHT INTO KARREL LANDMAN STREET, TURN LEFT INTO VICTORIA STREET, INTO DUNDEE TAXI RANK DROP OFF, PROCEED STRAIGHT INTO R34, PROCEED STRAIGHT AND PASS KNGSLEY, BLOODRIVER, PROCEED STRAIGHT INTO CHURH STREEET, TURNLEFT INTO VRYHEID TAXI RANK DROP OFF AND LOAD AND RETURN BACK SAME ROUTE TO BENONI STATION TAXI RANK.
- 7.1.1.5 BENONI STATION TAXI RANK (Origin), Groblersdal (Groblersdal) (Destination) -GPEMM(BTALD)0169(1000P15201NM10198865)FROM BENONI STATION TAXI RANK LOAD, TURN LEFT INTO LUTON ROAD, TURN LEFT INTO LIVERPOOL ROAD, TURN RIGHT INTO HARPUR AVENUE, TURN RIGHT INTO VOORTREKKER STREET, TURN LEFT INTO R23, PROCEED STRAIGHT AND JOIN SNAKE ROAD, PROCEED STRAIGHT AND JOIN PRETORIA ROAD R25 (BAPSFONTEIN), PROCEED STRAIGHT AND PASS BRONKHORSPRUIT, PAS VERENA, PROCEED STRAIGHT AND PASS DENNILTON .TURNRIGHTITNO R25, PROCEED STRAIGHT AND JOIN VAN RIEBEECK STREET, TURN RIGHT INTO VOORTREKKER STREET, TURN LEFT INTO KLIP STREET INTO GROBLERSDAL TAXI RANK DROP OFF AND LOAD AND RETURN BACK SAME ROUTE TO BENONI STATION TAXI RANK.
- 7.1.1.5 DUNSWART STATION TAXI RANK (Origin), SIYABUSWA TAXI RANK (Destination) -GPEMM(BTALD)0166(1001JS10024O10198864)FROM DUNSWART STATION TAXI RANK LOAD, TURN LEFT COMMISSIONER STREET, TURN RIGHT INTO MAIN REEF ROAD PROCEED STRAIGHT AND JOIN PRINCESS AVENUE, PROCEED STRAIGHT AND JOIN NEW MODDER ROAD,TURN LEFT INTO SNAKE ROAD,PROCEED STRAIGHT AND JOIN PRETORIA ROAD, PROCEED STRAIGHT AND JOIN BAPSFONTAIN R25, TURN LEFT INTO EKANDUSTRIA R568,PROCEED STRAIGHT AND PASS KWA-MHLANGA, PROCEED STRAIGHT AND PASS VAALBANK TURN RIGHT INTO MAPHOHLA INTO SIYABUSWA TAXI RANK DROP OFF AND LOAD AND RETURN BACK SAME ROUTE TO DUNSWART STATION TAXI RANK.
- 7.1.1.5 DUNSWART STATION TAXI RANK (Origin), Dennilton (Greater Groblersdal Rural) (Destination) -GPEMM(BTALD)0145(1001JS5200UX10198863)FROM DUNSWART STATION TAXI RANK LOAD, TURN LEFT INTO COMMISIONER STREET,TURN RIGHT INTO MAIN REEF,PROCEED STRAIGHT INTO PRINCESS, PROCEED STRAIGHT AND JOIN NEW MODDER ROAD,TURN LEFT INTO SNAKE ROAD,INTO PRETORIA ROAD, PROCEED STRAIGHT INTO R25 (BAPSFONTEIN),PROCEED STRAIGHT AND PASS BRONKHORSTPRUIT,PROCEED STRAIGHT AND PASS VERENA DROP OFF ALONG THE ROUTE,PROCEED STRAIGHT INTO DENNILTON, TURN RIGHT INTO DENNILTON TAXI RANK DROP OFF AND LOAD AND RETURN SAME ROUTE TO DUNSWART STATION AXI RANK.

- 7.1.1.6 Daveyton Central (Daveyton Central) (Origin), Burgersfort Taxi Rank (Destination) -GPEMM(BTALD)0147(1000P85000ZA10198850)FROM DAVEYTON CBD TAXI RANK LOAD ,TURN RIGHT INTO EISELEN STREET,PROCEED STRAIGHT AND JOIN HEALD STREET, TURN RIGHT INTO KINGSWAY STREET, TURN LEFT INTO PAUL KRUGER ROAD R51, TURN LEFT INTO N12 WITBANK, PROCEED STRAIGHT AND JOIN N4,PROCEED STRAIGHT AND PASS TOLL GATE,TURN LEFT INTO VAN DYKSDRIFT,TURN RIGHT INTO HOSPITAL ROAD,PROCEED STRAIGHT INTO CHURCH STREET,TURN RIGHT INTO COWAN NTULI STREET,TURN LEFT INTO MEYER STREET,PROCEED STRAIGHT INTO R555,PROCEED STRAIGHT AND PASS STEELPOORT, TURN RIGHT INTO R555,TURN LEFT INTO BURGESFORT TAXI RANK DROP OFF AND LOAD AND RETURN BACK SAME ROUTE TO DAVEYTON CBD TAXI RANK.
- 7.1.1.6 BENONI STATION TAXI RANK (Origin), Jane Furse Taxi rank(Ngwaritsi) (Destination) -GPEMM(BTALD)0143(1000P15000ZM10198782)FROM BENONI STATION RAXI RANK LOAD TURN LEFT INOT LUTON ROAD TURN RIGHT INTO LIVERPOOL ROAD TURN LEFT IOHARPUR STREET TURN RIGHT INO VOORTREEKEER TURN LEFT IO SNAKE ROAD PROCEED STRAIGHT ADNJOIN PRETORIA ROAD PROCEED STRAIGHT INO BAPSFONTEIN R25 PROCEED STRAIGHT INTO BRONKHORSTSPRUIT PROCEES INO DENNILTON PROCEED STRAIGHT INO GROBLESDAL PROCEED INTO STRAIGHT INO MOTETEMA PROCEED STRAIGHT INO TEFELKOP PROCEED STRAIGHT INTO MOSTERLOOS PROCEED STRAIGHT INO VLEISBOOM (MALAITA) PROCEED STRAIGHT INO NEBO PROCEED STRAIGHT INO GLENCOWIE PROCEED STRAIGHT INTO JANE FURSE TAXI RANK DROP OFF AND LOAD AND RETURN BACK SME ROUTE TO BENONI STATION TAXI RANK. KRUGER ROAD R51 TURN LEFT INTO N12 WITBANK PROCEED STRAIGHT AND JOIN N4 TURN LEFT INTO R40 WHIT RIVER DROP OFF ALONG THE ROUTE PROCEED STRAIGHT WITH R40 TO RETURN BACK SAME ROUTE TO DAVEYTON CBD TAXI RANK.
- 7.1.1.6 Daveyton Central (Daveyton Central) (Origin), Bushbuckridge (Bushbuckridge Rural) (Destination) -GPEMM(BTALD)0144(1000P8820AMP10198781)FROM DAVEYTON CBD TAXI RANK LOAD ,TURN RIGHT INTO EISELEN STREET,PROCEED STRAIGHT AND JOIN HEALD STREET, TURN RIGHT INTO KINGSWAY STREET, TURN LEFT INTO PAUL KRUGER ROAD R51, TURN LEFT INTO N12 WITBANK, PROCEED STRAIGHT AND JOIN N4,TURN LEFT INTO R40 WHITE RIVER,DROP OFF ALONG THE ROUTE,PROCEED STRAIGHT WITH R40 TO HAZYVIEW DROP OFF,PROCEED STRAIGHT INTO PAULIAN DRO OFF,PROCEED STRAIGHT WITH R40 TO BUSHBUCKRIDGE TAXI RANK DROP OFF AND LOAD AND RETURN BACK SAME ROUTE TO DAVEYTON CBD TAXI RANK.

1) AOGPGP0125510 2) MS MALELE 6002215535089	<ol> <li>PTN142/5633, ROODEKOP, GERMISTON, 1401</li></ol>
8	Vosloorus & Boksburg District Taxi Association
<ul><li>4) not available New OL</li><li>6)</li></ul>	5) 1 x 15 (Seating) Gazette Number: EKU - New App 31 (10 Sep 2018)

7.1.) Proposed List of Routes

- 7.1.1.) Minibus taxi-type service
- 7.1.1.1. VOSLOORUS TRANSFER TAXI RANK (Origin), JOHANNESBURG JACK MINCER TAXI RANK (Destination) -GPEMM(VBDTA)3101(10010V1001YI10057213)FROM VOSLOORUS TRANSFER TAXI RANK LOAD, PROCEED STRAIGHT INTO N3, PROCEED STRAIGHT INTO M2 WEST PROCEED OFF RAMP LEFT INTO CLEVELAND DROP OFF, RETURN BACK TO M2 WEST OFF RAMP LEFT INTO BENROSE DROP OFF, RETURN BACK TO M2 WEST PROCEED STRAIGHT AND OFF RAMP INTO JOE SLOVO DRIVE PROCEED AND TURN LEFT INTO MOSELEY STREET DROP OFF TURN RIGHT INTO END STREET DROP OFF, TURN LEFT INTO JEPPE STREET DROP OFF PROCEED STRAIGHT AND TURN RIGHT INTO KRUIS STREET DROP OFF, TURN RIGHT INTO BREE STREET DROP OFF AND TURN LEFT INTO WANDERERS STREET DROP OFF, TURN RIGHT INTO PLEIN STREET DROP OFF PROCEED STRAIGHT INTO JOHANNESBURG JACK MINCER TAXI RANK DROP OFF AND LOAD. IN RETURN TURN RIGHT INTO PLEIN STREET, TURN RIGHT INTO BANKET STREET, TURN LEFT INTO BREE STREET, TURN LEFT INTO END STREET, TURN RIGHT INTO BANKET STREET, TURN LEFT INTO BREE STREET, TURN LEFT INTO END STREET, TURN RIGHT INTO BANKET STREET, TURN LEFT INTO BREE STREET, TURN LEFT INTO END STREET, TURN RIGHT INTO BANKET STREET, TURN LEFT INTO BREE STREET, TURN LEFT INTO END STREET, TURN RIGHT INTO ROCKEY STREET, TURN RIGHT INTO SIVERWRIGHT AVENUE M2 EAST, RETURN BACK THE SAME ROUTE TO VOSLOORUS TRANSFER TAXI RANK.
- 7.1.1.2. VOSLOORUS TRANSFER TAXI RANK (Origin), JOHANNESBURG JACK MINCER TAXI RANK (Destination) -GPEMM(VBDTA)3101A1(10010V1001YI10057214)FROM VOSLOORUS TRANSFER TAXI RANK LOAD, PROCEED STRAIGHT INTO N3, PROCEED STRAIGHT INTO M2 WEST PROCEED OFF RAMP LEFT INTO CLEVELAND DROP OFF, RETURN BACK TO M2 WEST OFF RAMP LEFT INTO BENROSE DROP OFF, RETURN BACK TO M2 WEST PROCEED STRAIGHT AND OFF RAMP LEFT INTO JOE SLOVO DRIVE PROCEED AND TURN LEFT INTO ANDERSON STREET DROP OFF, TURN RIGHT INTO TROYE STREET DROP OFF, TURN LEFT INTO JEPPE STREET DROP OFF, TURN RIGHT INTO KRUIS STREET DROP OFF, TURN RIGHT INTO BREE STREET DROP OFF AND TURN LEFT INTO WANDERERS STREET DROP OFF, TURN RIGHT INTO PLEIN STREET DROP OFF PROCEED STRAIGHT INTO JOHANNESBURG JACK MINCER TAXI RANK DROP OFF AND LOAD. IN RETURN TURN RIGHT INTO PLEIN STREET, TURN RIGHT INTO BANKET STREET, TURN LEFT INTO BREE STREET, TURN LEFT INTO PLEIN STREET, TURN RIGHT INTO BANKET STREET, TURN LEFT INTO BREE STREET, TURN LEFT INTO PLEIN STREET, TURN RIGHT INTO BANKET STREET, TURN LEFT INTO BREE STREET, TURN LEFT INTO PLEIN STREET, TURN RIGHT INTO BANKET STREET, TURN RIGHT INTO BREE STREET, TURN LEFT INTO END STREET, TURN RIGHT INTO BANKET STREET, TURN RIGHT INTO BREE

SIVERWRIGHT AVENUE M2 EAST, RETURN BACK THE SAME ROUTE TO VOSLOORUS TRANSFER TAXI RANK.

- 7.1.1.3. Vosloorus Taxi Rank (Origin), JOHANNESBURG JACK MINCER TAXI RANK (Destination) -GPEMM(VBDTA)3102(10017V1001YI10057215)FROM VOSLOORUS SEBENZA TAXI RANK LOAD, TURN RIGHT INTO SAM SEKOATI STREET, TURN RIGHT INTO BARRY MARIAS STREET AND TURN LEFT INTO N3 , PROCEED STRAIGHT INTO M2 WEST PROCEED OFF RAMP LEFT INTO CLEVELAND DROP OFF, RETURN BACK TO M2 WEST OFF RAMP LEFT INTO BENROSE DROP OFF, RETURN BACK TO M2 WEST PROCEED STRAIGHT AND OFF RAMP LEFT INTO JOE SLOVO DRIVE PROCEED AND TURN LEFT INTO MOSELEY STREET DROP OFF TURN RIGHT INTO END STREET DROP OFF, TURN LEFT INTO JEPPE STREET DROP OFF PROCEED STRAIGHT AND TURN RIGHT INTO KRUIS STREET DROP OFF, TURN RIGHT INTO BREE STREET DROP OFF AND TURN LEFT INTO WANDERERS STREET DROP OFF, TURN RIGHT INTO BEIN STREET DROP OFF PROCEED STRAIGHT INTO JOHANNESBURG JACK MINCER TAXI RANK DROP OFF AND LOAD. IN RETURN TURN RIGHT INTO PLEIN STREET, TURN RIGHT INTO BANKET STREET, TURN LEFT INTO BREE STREET, TURN LEFT INTO PLEIN STREET, TURN RIGHT INTO BANKET STREET, TURN LEFT INTO BREE STREET, TURN LEFT INTO PLEIN STREET, TURN RIGHT INTO BANKET STREET, TURN LEFT INTO BREE STREET, TURN LEFT INTO PLEIN STREET, TURN RIGHT INTO BANKET STREET, TURN RIGHT INTO SIVERWRIGHT AVENUE M2 EAST, RETURN BACK THE SAME ROUTE TO VOSLOORUS TRANSFER TAXI RANK.
- 7.1.1.4. Vosloorus Taxi Rank (Origin), JOHANNESBURG JACK MINCER TAXI RANK (Destination) -GPEMM(VBDTA)3102A1(10017V1001YI10057216)FROM SEBENZA TAXI RANK LOAD, TURN RIGHT INTO SAM SEKOATI STREET, TURN RIGHT INTO BARRY MARIAS STREET AND TURN LEFT INTO N3 , PROCEED STRAIGHT INTO M2 WEST PROCEED OFF RAMP LEFT INTO CLEVELAND DROP OFF, RETURN BACK TO M2 WEST OFF RAMP LEFT INTO BENROSE DROP OFF, RETURN BACK TO M2 WEST PROCEED STRAIGHT AND OFF RAMP LEFT INTO JOE SLOVO DRIVE PROCEED AND TURN LEFT INTO ANDERSON STREET DROP OFF, TURN RIGHT INTO TROYE STREET DROP OFF, TURN LEFT INTO JEPPE STREET DROP OFF, TURN RIGHT INTO KRUIS STREET DROP OFF, TURN RIGHT INTO BREE STREET DROP OFF AND TURN LEFT INTO WANDERERS STREET DROP OFF, TURN RIGHT INTO BREE STREET DROP OFF PROCEED STRAIGHT INTO JOHANNESBURG JACK MINCER TAXI RANK DROP OFF AND LOAD.

IN RETURN TURN RIGHT INTO PLEIN STREET, TURN RIGHT INTO BANKET STREET, TURN LEFT INTO BREE STREET, TURN LEFT INTO END STREET, TURN RIGHT INTO ROCKEY STREET, TURN RIGHT INTO SIVERWRIGHT AVENUE M2 EAST, RETURN BACK THE SAME ROUTE TO VOSLOORUS TRANSFER TAXI RANK.

- 7.1.1.5. VOSLOORUS CORNER MZUKUZA STREET & KUSASA STREET TEMPORARY ALLOCATED TAXI RANK (Origin), JOHANNESBURG JACK MINCER TAXI RANK (Destination) - GPEMM(VBDTA)3103(10022N1001YI10057217)FROM VOSLOORUS CORNER MZUKUZA STREET & KUSASA STREET TEMPORARY ALLOCATED TAXI RANK LOAD. TURN LEFT INTO KUSASA STREET, TURN RIGHT INTO NGUZA STREET, OR PROCEED AND JOIN SAM SEKOATI AVENUE, TURN LEFT SITHOHIMELA STREET, TURN RIGHT INTO SAM SEKOATI AVENUE, TURN RIGHT INTO BARRY MARIAS STREET AND TURN LEFT INTO N3, PROCEED STRAIGHT INTO M2 WEST PROCEED OFF RAMP LEFT INTO CLEVELAND DROP OFF, RETURN BACK TO M2 WEST OFF RAMP LEFT INTO BENROSE DROP OFF, RETURN BACK TO M2 WEST PROCEED STRAIGHT AND OFF RAMP LEFT INTO JOE SLOVO DRIVE PROCEED AND TURN LEFT INTO ANDERSON STREET DROP OFF, TURN RIGHT INTO TROYE STREET DROP OFF, TURN LEFT INTO JEPPE STREET DROP OFF, TURN RIGHT INTO KRUIS STREET DROP OFF, TURN RIGHT INTO BREE STREET DROP OFF AND TURN LEFT INTO WANDERERS STREET DROP OFF, TURN RIGHT INTO PLEIN STREET DROP OFF PROCEED STRAIGHT INTO JOHANNESBURG JACK MINCER TAXI RANK DROP OFF AND LOAD. IN RETURN TURN RIGHT INTO PLEIN STREET, TURN RIGHT INTO BANKET STREET, TURN LEFT INTO BREE STREET, TURN LEFT INTO END STREET, TURN RIGHT INTO ROCKEY STREET, TURN RIGHT INTO SIVERWRIGHT AVENUE M2 EAST, RETURN BACK THE SAME ROUTE TO VOSLOORUS CORNER MZUKUZA STREET & KUSASA STREET TEMPORARY ALLOCATED TAXI RANK.
- 7.1.1.6. VOSLOORUS CORNER MZUKUZA STREET & KUSASA STREET TEMPORARY ALLOCATED TAXI RANK (Origin), JOHANNESBURG JACK MINCER TAXI RANK (Destination) - GPEMM(VBDTA)3103A1(10022N1001YI10057218)FROM VOSLOORUS CORNER MZUKUZA STREET & KUSASA STREET TEMPORARY ALLOCATED TAXI RANK LOAD, TURN LEFT INTO KUSASA STREET, TURN RIGHT INTO NGUZA STREET, OR PROCEED STRAIGHT AND JOIN SAM SEKOATI AVENUE, TURN LEFT INTO SITHOHIMELA STREET, TURN RIGHT INTO SAM SEKOATI AVENUE, TURN RIGHT INTO BARRY MARIAS STREET AND TURN LEFT INTO N3 , PROCEED STRAIGHT INTO M2 WEST PROCEED OFF RAMP LEFT INTO CLEVELAND DROP OFF, RETURN BACK TO M2 WEST OFF RAMP LEFT INTO BENROSE DROP OFF, RETURN BACK TO M2 WEST PROCEED STRAIGHT AND OFF RAMP LEFT INTO JOE SLOVO DRIVE PROCEED AND TURN LEFT, PROCEED STRAIGHT AND OFF RAMP LEFT INTO JOE SLOVO DRIVE PROCEED AND TURN LEFT, PROCEED STRAIGHT AND OFF RAMP LEFT INTO JOE SLOVO DRIVE PROCEED AND TURN LEFT, PROCEED STRAIGHT AND OFF RAMP LEFT INTO JOE SLOVO DRIVE PROCEED AND TURN LEFT, PROCEED STRAIGHT AND TURN RIGHT INTO SLOVO DRIVE PROCEED AND TURN LEFT INTO MOSELEY STREET DROP OFF TURN RIGHT INTO END STREET DROP OFF, TURN LEFT INTO JEPPE STREET DROP OFF PROCEED STRAIGHT AND TURN RIGHT INTO KRUIS STREET DROP OFF, TURN RIGHT INTO BREE STREET DROP OFF AND TURN LEFT INTO JOHANNESBURG JACK MINCER TAXI RANK DROP OFF AND LOAD. IN RETURN TURN RIGHT INTO PLEIN STREET, TURN RIGHT INTO BANKET STREET, TURN LEFT INTO BREE

STREET, TURN LEFT INTO END STREET, TURN RIGHT INTO ROCKEY STREET, TURN RIGHT INTO SIVERWRIGHT AVENUE M2 EAST, RETURN BACK THE SAME ROUTE TO VOSLOORUS TRANSFER TAXI RANK.

7.1.1.7. VOSLOORUS LESEDI TAXI RANK (Origin), JOHANNESBURG JACK MINCER TAXI RANK (Destination) -GPEMM(VBDTA)3104(1002201001YI10057219)FROM VOSLOORUS LESEDI TAXI RANK LOAD, TURN RIGHT INTO MC BOTHA STREET, TURN LEFT INTO MOAGI STREET PROCEED AND JOIN T.P. SILUMA DRIVE AND TURN RIGHT INTO BRICKFIELD ROAD AND TURN LEFT INTO N3 WEST PROCEED STRAIGHT INTO M2 WEST PROCEED OFF RAMP LEFT INTO CLEVELAND DROP OFF, RETURN BACK TO M2 WEST OFF RAMP LEFT INTO

BENROSE DROP OFF, RETURN BACK TO M2 WEST PROCEED STRAIGHT AND OFF RAMP LEFT INTO JOE SLOVO DRIVE PROCEED AND TURN LEFT, PROCEED STRAIGHT AND OFF RAMP LEFT INTO JOE SLOVO DRIVE PROCEED AND TURN LEFT INTO MOSELEY STREET DROP OFF TURN RIGHT INTO END STREET DROP OFF, TURN LEFT INTO JEPPE STREET DROP OFF PROCEED STRAIGHT AND TURN RIGHT INTO KRUIS STREET DROP OFF, TURN RIGHT INTO BREE STREET DROP OFF AND TURN LEFT INTO WANDERERS STREET DROP OFF, TURN RIGHT INTO PLEIN STREET DROP OFF PROCEED STRAIGHT INTO JOHANNESBURG JACK MINCER TAXI RANK DROP OFF AND LOAD.

IN RETURN TURN RIGHT INTO PLEIN STREET, TURN RIGHT INTO BANKET STREET, TURN LEFT INTO BREE STREET, TURN LEFT INTO END STREET, TURN RIGHT INTO ROCKEY STREET, TURN RIGHT INTO SIVERWRIGHT AVENUE M2 EAST, RETURN BACK THE SAME ROUTE TO VOSLOORUS LESEDI TAXI RANK.

7.1.1.8. VOSLOORUS LESEDI TAXI RANK (Origin), JOHANNESBURG JACK MINCER TAXI RANK (Destination) -GPEMM(VBDTA)3104A1(1002201001YI10057220)FROM VOSLOORUS LESEDI TAXI RANK LOAD, TURN RIGHT INTO MC BOTHA STREET, TURN LEFT INTO MOAGI STREET PROCEED AND JOIN T.P SILUMA DRIVE AND TURN RIGHT INTO BRICKFIELD ROAD AND TURN LEFT INTO N3 WEST PROCEED STRAIGHT INTO M2 WEST PROCEED OFF RAMP LEFT INTO CLEVELAND DROP OFF, RETURN BACK TO M2 WEST OFF RAMP LEFT INTO BENROSE DROP OFF, RETURN BACK TO M2 WEST PROCEED STRAIGHT AND OFF RAMP LEFT INTO JOE SLOVO DRIVE PROCEED AND TURN LEFT, PROCEED STRAIGHT AND OFF RAMP LEFT INTO JOE SLOVO DRIVE PROCEED AND TURN LEFT, PROCEED STRAIGHT AND OFF RAMP LEFT INTO JOE SLOVO DRIVE PROCEED AND TURN LEFT, PROCEED STRAIGHT AND OFF RAMP LEFT INTO JOE SLOVO DRIVE PROCEED AND TURN LEFT INTO ANDERSON STREET DROP OFF, TURN RIGHT INTO TROYE STREET DROP OFF, TURN LEFT INTO JEPPE STREET DROP OFF, TURN RIGHT INTO KRUIS STREET DROP OFF, TURN RIGHT INTO BREE STREET DROP OFF AND TURN LEFT INTO WANDERERS STREET DROP OFF, TURN RIGHT INTO PLEIN STREET DROP OFF PROCEED STRAIGHT INTO JOHANNESBURG JACK MINCER TAXI RANK DROP OFF AND LOAD.

IN RETURN TURN RIGHT INTO PLEIN STREET, TURN RIGHT INTO BANKET STREET, TURN LEFT INTO BREE STREET, TURN LEFT INTO END STREET, TURN RIGHT INTO ROCKEY STREET, TURN RIGHT INTO SIVERWRIGHT AVENUE M2 EAST, RETURN BACK THE SAME ROUTE TO VOSLOORUS LESEDI TAXI RANK.

7.1.1.9. VOSLOORUS PHASE 1 NGANU STREET TEMPORARY ALLOCATED TAXI RANK (Origin), JOHANNESBURG JACK MINCER TAXI RANK (Destination) - GPEMM(VBDTA)3105(10022P1001Y110057221)FROM VOSLOORUS PHASE 1 NGANU STREET TEMPORARY ALLOCATED TAXI RANK LOAD, TURN RIGHT INTO NGUNU STREET PROCEED AND TURN RIGHT INTO KHOZA STREET, TURN LEFT INTO ROETS DRIVE PROCEED AND TURN RIGHT INTO KHOZA STREET, TURN LEFT INTO ROETS DRIVE PROCEED AND TURN RIGHT INTO MC BOTHA STREET, TURN LEFT INTO MOAGI STREET PROCEED AND JOIN T.P SILUMA DRIVE AND TURN RIGHT INTO BRICKFIELD ROAD AND TURN LEFT INTO N3 WEST PROCEED STRAIGHT INTO M2 WEST PROCEED OFF RAMP LEFT INTO CLEVELAND DROP OFF, RETURN BACK TO M2 WEST OFF RAMP LEFT INTO BENROSE DROP OFF, RETURN BACK TO M2 WEST PROCEED STRAIGHT AND OFF RAMP LEFT INTO JOE SLOVO DRIVE PROCEED AND TURN LEFT, PROCEED STRAIGHT AND OFF RAMP LEFT INTO JOE SLOVO DRIVE PROCEED AND TURN LEFT, PROCEED STRAIGHT AND OFF RAMP LEFT INTO JOE SLOVO DRIVE PROCEED AND TURN LEFT, PROCEED STRAIGHT AND OFF RAMP LEFT INTO JOE SLOVO DRIVE PROCEED AND TURN LEFT, PROCEED STRAIGHT AND TURN RIGHT INTO KRUIS STREET DROP OFF, TURN RIGHT INTO BREE STREET DROP OFF AND TURN RIGHT INTO KRUIS STREET DROP OFF, TURN RIGHT INTO BREE STREET DROP OFF AND TURN LEFT INTO WANDERERS STREET DROP OFF, TURN RIGHT INTO BREE STREET DROP OFF PROCEED STRAIGHT INTO JOHANNESBURG JACK MINCER TAXI RANK DROP OFF AND LOAD.

IN RETURN TURN RIGHT INTO PLEIN STREET, TURN RIGHT INTO BANKET STREET, TURN LEFT INTO BREE STREET, TURN LEFT INTO END STREET, TURN RIGHT INTO ROCKEY STREET, TURN RIGHT INTO SIVERWRIGHT AVENUE M2 EAST, RETURN BACK THE SAME ROUTE TO VOSLOORUS LESEDI TAXI RANK.

7.1.1.1 VOSLOORUS PHASE 1 NGANU STREET TEMPORARY ALLOCATED TAXI RANK (Origin), JOHANNESBURG JACK MINCER TAXI RANK (Destination) - GPEMM(VBDTA)3105A1(10022P1001YI10057222)FROM VOSLOORUS PHASE 1 NGANU STREET TEMPORARY ALLOCATED TAXI RANK LOAD, , TURN RIGHT INTO NGUNU STREET PROCEED AND TURN RIGHT INTO KHOZA STREET, TURN LEFT INTO ROETS DRIVE PROCEED AND TURN RIGHT INTO KHOZA STREET, TURN LEFT INTO ROETS DRIVE PROCEED AND TURN RIGHT INTO MOAGI STREET PROCEED AND JOIN T.P SILUMA DRIVE AND TURN RIGHT INTO MOAGI STREET PROCEED AND JOIN T.P SILUMA DRIVE AND TURN RIGHT INTO BRICKFIELD ROAD AND TURN LEFT INTO N3 WEST PROCEED STRAIGHT INTO M2 WEST PROCEED OFF RAMP LEFT INTO CLEVELAND DROP OFF, RETURN BACK TO M2 WEST OFF RAMP LEFT INTO BENROSE DROP OFF, RETURN BACK TO M2 WEST PROCEED STRAIGHT AND OFF RAMP LEFT INTO JOE SLOVO DRIVE PROCEED AND TURN LEFT, PROCEED STRAIGHT AND OFF RAMP LEFT INTO JOE SLOVO DRIVE PROCEED AND TURN LEFT INTO ANDERSON STREET DROP OFF, TURN RIGHT INTO TROYE STREET DROP OFF, TURN RIGHT INTO TROYE STREET DROP OFF, TURN RIGHT INTO BREE STREET DROP OFF AND TURN LEFT INTO WANDERERS STREET DROP OFF, TURN RIGHT INTO BREE STREET DROP OFF RAMP LEFT INTO STREET DROP OFF, TURN RIGHT INTO BREE STREET DROP OFF AND TURN LEFT INTO JOHANNESBURG JACK MINCER TAXI RANK DROP OFF AND LOAD.

IN RETURN TURN RIGHT INTO PLEIN STREET, TURN RIGHT INTO BANKET STREET, TURN LEFT INTO BREE STREET, TURN LEFT INTO END STREET, TURN RIGHT INTO ROCKEY STREET, TURN RIGHT INTO SIVERWRIGHT AVENUE M2 EAST, RETURN BACK THE SAME ROUTE TO VOSLOORUS PHASE 1 NGANU STREET TEMPORARY ALLOCATED TAXI RANK.

7.1.1.1 VOSLOORUS TRANSFER TAXI RANK (Origin), JOHANNESBURG JACK MINCER TAXI RANK (Destination) -GPEMM(VBDTA)3106(10010V1001YI10057223)FROM VOSLOORUS TRANSFER TAXI RANK LOAD,PROCEED STRAIGHT INTO N3,PROCEED STRAIGHT AND JOIN M2,PROCEED STRAIGHT AND TURN RIGHT INTO

REFINERY ROAD, TURN LEFT INTO PARK STREET, PROCEED STRAIGHT INTO JACK STREET, PROCEED STRAIGHT AND TURN RIGHT INTO RAILWAY STREET, TURN LEFT INTO PLANTATION STREET DROP OFF AND LOAD.

RETURN ROUTE: FROM TAXI RANK PROCEED STRAIGHT INTO PLANTATION STREET, TURN RIGHT INTO PARK ROAD, PROCEED STRAIGHT INTO JACK STREET AND RETURN BACK SAME ROUTE TO VOSLOORUS TRANSFER TAXI RANK.

7.1.1.1 DUNSWART STATION TAXI RANK (Origin), ELANDSFONTEIN STATION TAXI RANK (Destination) -GPEMM(VBDTA)3107(1001JS1000IP00057224)FROM DUNSWART TAXI RANK LOAD,TURN LEFT INTO MAIN REEF ROAD,PROCEED STRAIGHT INTO CASON ROAD, PROCEED STRAIGHT AND PASS ANGELO AND LILLIANTON,PROCEED STRAIGHT INTO KNIGHTS HOSPITAL DROP OFF AND LOAD,TURN LEFT INTO MAIN STREET,PROCEED STRAIGHT AND PASS WITFIELD INDUSTRIA,PROCEED STRAIGHT INTO N12,TURN LEFT INTO JET PARK ROAD,TURN RIGHT INTO JET PARK ROAD,PROCEED STRAIGHT INTO ELANDSFONTEIN TAXI RANK DROP OFF AND LOAD AND RETURN BACK SAME ROUTE TO DUNSWART TAXI RANK.

ALTERNATIVE RETURN ROUTE:FROM ELANDSFONTEIN TAXI RANK,PROCEED STRAIGHT INTO J.P.ROAD,TURN RIGHT INTO GRIFFITHS ROAD,TURN LEFT INTO JONES ROAD,PROCEED STRAIGHT AND PASS E MPERORS PALACE DROP OFF AND LOAD,RETURN BACK TO JONES ROAD,TURN RIGHT INTO JONES ROAD,TURN LEFT INTO SPRINGBOK ROAD DROP OFF A AND LOAD,TURN LEFT INTO YALDWYN ROAD DROP OFF AND LOAD,PROCEED STRAIGHT INTO RICH ROAD,TUR LEFT INTO ATLAS ROAD,TURN RIGHT IN TO MERCURY STREET,PASS FINCH STREET,PROCEED STRAIGHT AN D TURN LEFT INTO VERNUS STREET,TURN LEFT INTO REIER STREET DROP OFF AND LOAD,TURN RIGHT INTO ATLAS VILLE TAXI RANK DROP OFF AND LOAD,TURN RIGHT INTO FINCH STREET.PROCEED STRAIGHT INTO ELIZABETH ROAD,PROCEED STRAIGHT INTO BARTLET ROAD,PASS THE FOLLOWING TOWNS: BEYERS PARK,IMPALA PARK,TURN LEFT INTO DOMEHL ROAD,PROCEED STRAIGHT AND TURN RIGHT INTO SKEW ROAD,TURN LEFT INTO PAUL SMITH ROAD,TURN RIGHT INTO ATLAS ROAD,TURN LEFT INTO CASON STREET INTO MAIN REEF ROAD INTO DUNSWART TAXI RANK.

- 7.1.1.1 DUNSWART STATION TAXI RANK (Origin), ELANDSFONTEIN STATION TAXI RANK (Destination) GPEMM (VBDTA)3107(1001JS1000IP00057225)FROM DUNSWART TAXI RANK LOAD, TURN LEFT INTO MAIN REEF ROAD, PROCEED STRAIGHT INTO CASON ROAD, TURN RIGHT INTO PRETORIA ROAD, PROCEED STRAIGHT INTO JET PARK ROAD, TURN RIGHT INTO JET PARK ROAD, TURN LEFT INTO JET PARK ROAD, INTO ELANDSFONTEIN TAXI RANK DROP OFF AND LOAD, AND RETURN BACK SAME ROUTE TO DUNSWART TAXI RANK.
- 7.1.1.1 DUNSWART STATION TAXI RANK (Origin), ELANDSFONTEIN STATION TAXI RANK (Destination) GPEMM (VBDTA)3107A1(1001JS1000IP00057226)FROM DUNSWART TAXI RANK LOAD,TURN LEFT INTO MAIN REEF ROAD,PROCEED STRAIGHT INTO CASON ROAD,TURN RIGHT INTO PRETORIA ROAD, PROCEED STRAIGHT INTO JET PARK ROAD,TURN RIGHT INTO JET PARK ROAD,TURN LEFT INTO JET PARK ROAD,INTO ELANDSFONTEIN TAXI RANK DROP OFF AND LOAD,AND RETURN BACK SAME ROUTE TO DUNSWART TAXI RANK.
- 7.1.1.1 MAILULA TAXI RANK(VOSLOORUS) (Origin), BOKSBURG TOWN MARKET TAXI RANK (Destination) GPEMM (VBDTA)3111(10022Q1001NW00057227)FRÓM VOSLOORUS MAILULA TAXI RANK LOAD, TURN RÍGHT INTO ROETS DRIVE, TURN LEFT INTO MOAGI STREET, TURN RIGHT INTO GAMPU STREET, TURN RIGHT INTO MABASO STREET, PROCEED STRAIGHT AND JOIN M.C. BOTHA DRIVE, PROCEED STRAIGHT AND JOIN BARRY MARAIS DRIVE, TURN RIGHT INTO OLD HEIDELBURG ROAD, TURN LEFT INTO HEIDELBURG ROAD, PROCEED STRAIGHT AND PASS VEGIELAND DROP OFF AND LOAD , TURN RIGHT INTO NORTH BOUNDARY ROAD, TURN RIGHT INTO AGULHAAS STREET, PASS GROENEVALE AND KLIPOORTJIE DROP OFF AND LOAD, TURN LEFT INTO RONDEBULT DROP OFF AND LOAD, PROCEED STRAIGHT AND OFF RAMP INTO M46, TURN LEFT INTO COMMISSIONER STREET INTO EAST RAND STATION DROP OFF AND LOAD, RETURN BACK TO COMMISSIONER STREET, TURN LEFT INTO RISSIK STREET, PROCEED STRAIGHT INTO COMET ROAD, PROCED STRAIGHT AND TURN RIGHT INTO RONDEBULT ROAD, PROCEED STRAIGHT AND TURN LEFT INTO RIETFONTEIN DROP OFF AND LOAD DROP OFF AND LOAD, PROCEED STRAIGHT INTO EAST RAND MALL DROP OFF AND LOAD, TURN RIGHT INTO NORTH RAND ROAD, PROCEED STRAIGHT AND TURN RIGHT INTO PRITCHARD STREET, PROCEED STRAIGHT AND TURN RIUGHT INTO LEEWPOORT STREET, TURN LEFT INTO PRETORIA ROAD, TURN LEFT INTO ADDERLEY ROAD INTO BOKSBURG TAXI RANK DROP OFF AND LOAD AND RETURN BACK SAME ROUTE TO MAILULA TAXI RANK (VOSLOORUS).
- 7.1.1.1 VOSLOORUS TRANSFER TAXI RANK (Origin), BOKSBURG TOWN MARKET TAXI RANK (Destination) GPEMM (VBDTA)3111 A1(10010V1001NW00057228)FROM VOSLOORUS TRANSFER TAXI RANK LOAD,PROCEED STRAIGHT INTO BARRY MARAIS DRIVE,TURN LEFT INTO VILLA LIZA DROP OFF AND LOAD ALONG THE ROUTE,PROCEED STRAIGHT INTO DAWN PARK DROP OFF AND LOAD ALONG THE ROUTE,TURN LEFT INTO 365

RONDEBULT, TURN RIGHT INTO KING FISHER STREET, PROCEED STRAIGHT AND PASS SUNWARD PARK HOSPITAL DROP OFF AND LOAD ALONG THE ROUTE , TURN LEFT INTO TRICHART STREET, PROCEED STRAIGHT AND PASS PARK RAND DROP OFF AND LOAD, TURN LEFT INTO ADDERLEY ROAD INTO BOKSBURG TAXI RANK DROP OFF AND LOAD AND RETURN BACK SAME ROUTE TO VOSLOORUS TAXI RANK.

- 7.1.1.1 VOSLOORUS TRANSFER TAXI RANK (Origin), DUNSWART STATION TAXI RANK (Destination) GPEMM (VBDTA)3113(10010V1001JS00057229)FROM VOSLOORUS TRANSFER TAXI RANK LOAD,PROCEED STRAIGHT INTO BARRY MARAIS ROAD,PROCEED STRAIGHT INTO OLD HEIDELBURG ROAD DROP OFF AND LOAD,PROCEED STRAIGHT WITH BARRY MARAIS DRIVE,TO VILLA LIZA DROP OFF AND LOAD,PROCEED STRAIGHT INTO DAWN PARK DROP OFF AND LOAD,PROCEED STRAIGHT INTO HOLOMISA DROP OFF AND LOAD,PROCEED STRAIGHT INTO BOKSBURG PRISON DROP OFF AND LOAD,PROCEED STRAIGHT INTO VAN DYK ROAD,PROCEED STRAIGHT INTO ATLAS ROAD,PROCEED STRAIGHT INTO PAUL SMITH ROAD,PROCEED STRAIGHT INTO INDUSTRIAL SITE DROP OFF AND LOAD,TURN LEFT INTO 14TH AVENUE,TURN LEFT INTO MAIN REEF ROAD,INTO DUNSWART STATION TAXI RANK DROP OFF AND LOAD.
- 7.1.1.1 VOSLOORUS TRANSFER TAXI RANK (Origin), DUNSWART STATION TAXI RANK (Destination) GPEMM (VBDTA)3113 A1(10010V1001JS00057230)FROM VOSLOORUS TRANSFER TAXI RANK LOAD,PROCEED STRAIGHT INTO BARRY MARAIS ROAD,PROCEED STRAIGHT INTO OLD HEIDELBURG ROAD DROP OFF AND LOAD,PROCEED STRAIGHT WITH BARRY MARAIS DRIVE,TO VILLA LIZA DROP OFF AND LOAD,PROCEED STRAIGHT INTO DAWN PARK DROPOFF AND LOAD,PROCEED STRAIGHT INTO HOLOMISA DROP OFF AND LOAD,PROCEED STRAIGHT INTO BOKSBURG PRISON DROP OFF AND LOAD,PROCEED STRAIGHT INTO VAN DYK ROAD, TURN LEFT INTO BAKPAN ROAD,TURN RIGHT INTO COMMISSIONER STREET INTO LEVER BROTHERS DROP OFF AND LOAD,PASS COLGATE PALMOLIVE,PROCEED STRAIGHT AND TURN LEFT INTO MAIN REEF ROAD INTO DUNSWART STATION TAXI RANK DROP OFF AND LOAD AND RETURN BACK SAME ROUTE TO VOSLOORUS TRANSFER TAXI RANK.
- 7.1.1.1 DUNSWART STATION TAXI RANK (Origin), KEMPTON PARK STATION TAXI RANK (Destination) -GPEMM(VBDTA)3114(1001JS1001K600057231)FROM DUNSWART TAXI RANK LOAD,TURN LEFT INTO MAIN REEFR ROAD,PROCEED STRAIGHT INTO CASON ROAD,PROCEED STRAIGHT AN DTUR RIGHT INTO RIETFONTEIN ROAD,PROCFEED TRAIGHT INTO R21,OFF RAMP INTO GRIFFITHS ROAD,TURNN RIGHT INTO GRIFFITHS ROAD,TURN LEFT INTO JONES ROAD,PROCEED STRAIGHT AND PASS EMPERORS PALACE DROP OFF AND LOAD,TURN RIGHT INTO PRETORIA ROAD, PROCEED STRAIGHT INTO RHODES FIELD DROP OFF AND LOAD,TURN LEFT INTO KEMPTON PARK STATION TAXI RANK DROP OFF AND LOAD AND RETURN BACK SAME ROUTE TO DUNSWART TAXI RANK.

ALTERNATIVE RETURN ROUTE: FROM TAXI RANK TURN LEFT INTO PRETORIA ROAD, TURN RIGHT INTO CENTRAL AVENUE, TURN RIGHT INTO LANGENHOVEN ROAD, TURN LEFT INTO ALBETROS STREET, PROCEED STRAIGHT AND OFF RAMP INTO R23 BENONI ROAD, TURN RIGHT INTO ATLAS ROAD, PROCEED STRAIGHT INTO M43, TURN LEFT INTO COMMISSIONER STREET, TURN RIGHT INTO MAIN REEF ROAD INTO DUNSWART TAXI RANK.

7.1.1.2 ZONKIZIZWE EXTENSION 2 (SUNRISE) (Origin), GERMISTON STATION MAIN TAXI RANK (Destination) -GPEMM(VBDTA)3115(10022R1001N300057232)FROM ZONKIZIZWE EXTENSION 2(SUNRISE) TEMPORARY ALLOCATED TAXI RANK LOAD,PROCEED STRAIGHT INTO KHOTSO STREET,TURN LEFT INTO MERCURY STREET AND VERNUS STREET DROP OFF AND LOAD,PROCEED STRAIGHT INTO BIERMAN STREET,PROCEED STRAIGHT AND JOIN BRICKFIELD ROAD,PROCEED STRAIGHT AND JOIN LEONDALE ROAD DROP OFF AND LOAD,PROCEED STRAIGHT AND JOIN OSBORN ROAD DROP OFF AND LOAD,TURN LEFT INTO ROSSOUW STREET,PROCEED STRAIGHT AND JOIN WADEVILLE ROAD,TURN LEFT INTO DAVIDSON STREET,PRPOCEED STRAIGHT AND TURN LEFT INTO DEKEMA STREET,PROCEED STRAIGHT AND TURN LEFT INTO OSBORN STREET,PROCEED STRAIGHT AND JOIN OLIVIER ROAD,PROCEED STRAIGHT INTO VOORTREKKER STREET,TURN LEFT INTO ELSBURG ROAD DROP OFF AND LOAD,PROCEED STRAIGHT INTO MEYER STREET DROP OFF AND LOAD,TURN RIGHT INTO JACK STREET DROP OFF AND LOAD,PROCEED STRAIGHT AND JOIN PARK,TURN RIGHT INTO RAILWAY STREET TURN LEFT INTO GERMISTON STATION TAXI RANK DROP OFF AND LOAD.

RETURN ROUTE: FROM THE TAXI RANK TURN RIGHT INTO PLANTATION ROAD, TURN LEFT INTO RAILWAY STREET,TURN RIGHT INTO LINTON JONES,TURN LEFT INTO VICTORIA STREET,TURN LEFT INTO ELSBURG AND RETURN BACK THE SAME ROUTE TO ZONKIZIZWE EXTENION 2 (SUNRISE) TEMPORARY ALLOCATED TAXI RANK.

7.1.1.2 VOSLOORUS TRANSFER TAXI RANK (Origin), ALBERTON TAXI RANK (Destination) -GPEMM(VBDTA)3116(10010V10010U00057233)FROM VOSLOORUS TRANSFER TAXI RANK LOAD, PROCEED STRAIGHT INTO N3,PROCEED STRAIGHT AND OFF RAMP INTO GREY AVENUE,TURN LEFT INTO KRITZINGER ROAD,PROCEED STRAIGHT AND TURN RIGHT INTO KRITZINGER ROAD DROP OFF AND LOAD,TURN RIGHT INTO BLOWTALP STREET,PROCEED STRAIGHT AND TURN LEFT INTO RADIO ROAD DROP OFF AND LOAD,TURN RIGHT INTO ANDRIES PRETORIUS ROAD DROP OFF AND LOAD,TURN LEFT INTO 2ND AVENUE DROP OFF AND LOAD,TURN RIGHT INTO HENDRICK POT GIETER DROP OFF AND LOAD,TURN LEFT INTO 7TH STREET,PROCEED STRAIGHT AND JOIN REDRUTHN STREET DROP OFF AND LOAD,TURN LEFT INTO CLINTON 366

This gazette is also available free online at www.gpwonline.co.za

ROAD, PROCEED STRAIGHT INTO SHOPRITE DROP OFF AND LOAD, PROCEEE TRAIGHT INTO UNION HOSPITAL DROP OFF AND LOAD, TURN RIGHT INTO RINGPAD WEG, TURN LEFT INTO HELSTON ROAD, TURN RIGHT INTO VOORTREKKER STREET, TURN LEFT INTO RING ROAD EAST INTO ALBERTON TAXI RANK DROP OFF AND LOAD.

RETURN ROUTE: FROM TAXI RANK TURN LEFT INTO PADSTOW STREET, TURN LEFT INTO VOORTREKKER STREET, TURN RIGHT INTO RING ROAD EAST, TURN LEFT INTO HEIDELBURG ROAD, PROCEED STRAIGHT AND OFF RAMP INTO N3, OFF RAMP INTO VOSLOORUS, TURN RIGHT INTO BARRY MARAIS DRIVE INTO VOSLOORUS TRANSFER TAXI RANK.

ALTERNATIVE RETURN ROUTE: FROM TAXI RANK RETURN UNTIL BARRY MARAIS DRIVE, TURN RIGHT INTO M.C. BOTHA DRIVE, TURN LEFT INTO SAM SEKOATI DRIVE, TURN RIGHT INTO MASIANOKE STREET, PROCEED STRAIGHT AND PASS KINGDOM HALL, PROCEED TRAIGHT AND TURN LEFT INTO MOAGI STREET, PROCEED STRAIGHT AND TURN RIGHT INTO ROETS DRIVE DROP OFF AND LOAD, PROCEED STRAIGHT AND TURN RIGHT INTO DIBETSO STREET DROP OFF AND LOAD, TURN LEFT INTO MOAGI STREET, TURN RIGHT INTO HATTINGH DRIVE, TURN LEFT INTO M.C.BOTHA DRIVE INTO VOSLOORUS TRANSFER TAXI RANK DROP OFF AND LOAD.

7.1.1.2 VOSLOORUS TRANSFER TAXI RANK (Origin), ALBERTON TAXI RANK (Destination) - GPEMM(VBDTA)3116 A1(10010V10010U00057234)FROM VOSLOORUS TRANSFER TAXI RANK LOAD, PROCEED STRAIGHT INTO N3,OFF RAMP INTO HEIDELBURG ROAD,TURN RIGHT INTO HEIDELBURG ROAD ,TURN LEFT INTO VEREENIGING ROAD,TURN RIGHT INTO ANDRE MARIUS STREET,PROCEED STRAIGHT AND JOIN BOSWORTH STREET DROP OFF AND LOAD,TURN RIGHT INTO POT GIETER STREET DROP OFF AND LOAD,TURN RIGHT INTO DAN JACOBS STREET,TURN LEFT INTO VEREENIGING ROAD,TURN LEFT INTO HEIDELBURGB ROAD,TURN RIGHT INTO VOORTREKKER STREET,TURN RIGHT INTO RING ROAD EAST,INTO ALBERTON TAXI RANK DROP OFF AND LOAD AND RETURN BACK SAME ROUTE TO VOSLOORUS TRANSFER TAXI RANK.

ALTERNATIVE RETURN ROUTE: FROM TAXI RANK TURN LEFT INTO PADSTOW STREET, TURN LEFT INTO VOORTREKKER STREET, TURN RIGHT INTO RING ROAD EAS, TURN LEFT INTO HEIDELBURG ROAD, PROCEED STRAIGHT AND PASS LEONDALE, ROODEKOP, TURN RIGHT INTO OLD HEIDELBURG ROAD, TURN RIGHT INTO LEONDALE ROAD, TURN RIGHT INTO BRINKFIELD STREET, TURN LEFT INTO MOAGI STREET, INTO SPRUITVIEW SHOPPING COMPLEX DROP OFF AND LOAD, TURN LEFT INTO NOMBHELA DRIVE, PROCEED STRAIGHT AND TURN LEFT INTO M.C. BOTHA DRIVE INTO VOSLOORUS TRANSFRER TAXI RANK DROP OFF AND LOAD.

7.1.1.2 VOSLOORUS TRANSFER TAXI RANK (Origin), GERMISTON STATION MAIN TAXI RANK (Destination) -GPEMM(VBDTA)3117(10010V1001N300057235)FROM VOSLOORUS TRANSFER TAXI RANK LOAD, TURN RIGHT INTO BARRY MARAIS STREET, TURN RIGHT INTO OLD HEIDELBURG ROAD, TURN LEFT INTO HEIDELBURG ROAD, PROCEEED STRAIGHT INTO PLANTATION FARM DROP OFF AND LOAD, PROCEED STRAIGHT AND PASS RONDEBULT SCHOOL DROP OFF AND LOAD, PROCEED STRAIGHT INTO VEGIELAND DROP OFF AND LOAD, PROCEED STRAIGHT INTO ELSPARK PICK'N PAY DROP OFF AND LOAD, PROCEED STRAIGHT INTO GRACELAND DROP OFF AND LOAD, PROCEED STRAIGHT AND TURN LEFT INTO BURG ROAD, TURN RIGHT INTO VOORTREKKER STREET, TURN RIGHT INTO VOORTRELKKER STREET, PROCEED STRAIGHT AND PASS ELISBSURG STATION DROP OFF AND LOAD, TURN LEFT INTO ELSBURG ROAD, PROCEED STRAIGHT AND PASS PARK HILL, PROCEED STRAIGHT AND JOIN PRESIDENT STREET, PROCEED STRAIGHT AND JOIN MEYER STREET DROP OFF AND LOAD, PROCEED STRAIGHT AND JOIN JACK STREET DROP OFF, TURN RIGHT INTO RAILWAY STREET, TURN LEFT INTO PLANTATION STREET INTO GERMISTON STATION TAXI RANK DROP OFF AND LOAD.

RETURN ROUTE: FROM THE TAXI RANK, TURN LEFT INTO RAILWAY STREET, TURN LEFT INTO LINTON JONES STREET, PROCEED STRAIGHT AND JOIN LOWER STREET, TURN RIGHT INTO ELBURG ROAD, TURN LEFT INTO HEIDELBURG ROAD AND RETURN BACK SAME ROUTE TO VOSLOORUS TRANSFER TAXI RANK.

- 7.1.1.2 MAILULA TAXI RANK(VOSLOORUS) (Origin), GERMISTON STATION MAIN TAXI RANK (Destination) -GPEMM(VBDTA)3118(10022Q1001N300057236)FROM MAILULA TAXI RANK LOAD, TURN LEFT INTO MAHOOADISA ROAD, TURN RIGHT INTO BIERMAN STREET, PROCEEED STRAIGHT INTO BRINKFIELD STREET, PROCEED STRAIGHT INTO LEONDALE ROAD, PROCEED STRAIGHT AND TURN LEFT INTO OLD HEIDELBURG ROAD, TURN RIGHT INTO VAN DYK ROAD, TURN LEFT INTO OSBORN ROAD, PROCEED STRAIGHT INTO OLIVER STREET DROP OFF, PROCEED STRAIGHT INTO VOORTREKKER STREET, TURN LEFT INTO ELIBURG ROAD, PROCEED STRAIGHT INTO PRESIDENT STREET, TURN LEFT INTO MEYER STREET DROP OFF, TURN RIGHT INTO JACK STREET, TURN RIGHT INTO RAILWAY STREET, TURN LEFT INTO PLANTATION STREET INTO GERMISTON STATION TAXI RANK DROP OFF AND LOAD AND RETURN BACK SAME ROUTE TO MAILULA TAXI RANK.
- 7.1.1.2 VOSLOORUS LESEDI TAXI RANK (Origin), GERMISTON STATION MAIN TAXI RANK (Destination) -GPEMM(VBDTA)3119(10022O1001N300057237)FROM VOSLOORUS LESEDI TAXI RANK LOAD,TURN RIGHT INTO M.C BOTHA ROAD,PROCEED STRAIGHT AND JOIN BARRY MARAIS, TURN LEFT INTO OLD HEIDELBERG ROAD, PROCEED STRAIGHT AND TURN RIGHT TO VAN DYK ROAD,TURN LEFT INTO OSBORN STREET, PROCEED STRAIGHT INTO OLIVER STREET DROP OFF, PROCEED STRAIGHT INTO VOORTREKKER STREET,TURN LEFT INTO ELISBURG ROAD,PROCEED STRAIGHT INTO PRESIDENT STREET,TURN LEFT INTO MEYER STREET

DROP OFF,TURN RIGHT INTO JACK STREET,TURN RIGHT INTO RAILWAY STREET,TURN LEFT INTO PLANTATION STREET INTO GERMISTON STATION TAXI RANK DROP OFF AND LOAD AND RETURN BACK SAME ROUTE TO VOSLOORUS LESEDI TAXI RANK.

- 7.1.1.2 SPRUITVIEW SHOPPING CENTRE (Origin), GERMISTON STATION MAIN TAXI RANK (Destination) -GPEMM(VBDTA)3120(1001US1001N300057238)FROM SPRUITVIEW SHOPPING COMPLEX TAXI RANK LOAD,TURN RIGHT INTO MOAGI STREET,TURN RIGHT INTO BRICKFIELD STREET,PROCEED STRAIGHT INTO LEONDALE ROAD,PROCEED STRAIGHT AND PASS PHUMULA, PROCEED STRAIGHT INTO OSBORN ROAD, PROCEED STRAIGHT INTO OLIVIER STREET,PROCEED STRAIGHT INTO VOORTREKKER STREET,PROCEED STRAIGHT INTO TURN LEFT INTO ELSBURG ROAD,PROCEED STRAIGHT AND PASS PARK HILL,PROCEED STRAIGHT AND JOIN PRESIDENT STREET,PROCEED STRAIGHT AND DASS PARK HILL,PROCEED STRAIGHT AND JOIN PRESIDENT STREET,PROCEED STRAIGHT AND DASS PARK HILL,PROCEED STRAIGHT AND JOIN PRESIDENT STREET,PROCEED STRAIGHT AND DASS PARK HILL,PROCEED STRAIGHT AND JOIN PRESIDENT STREET,PROCEED STRAIGHT AND DASS PARK HILL,PROCEED STRAIGHT AND JOIN PRESIDENT STREET,PROCEED STRAIGHT AND DASS PARK HILL,PROCEED STRAIGHT AND JOIN PRESIDENT STREET,PROCEED STRAIGHT AND DASS PARK HILL,PROCEED STRAIGHT AND JOIN JACK STREET DROP OFF,TURN RIGHT INTO RAILWAY STREET,TURN LEFT INTO PLANTATION STREET INTO GERMISTON STATION TAXI RANK DROP OFF AND LOAD. RETURN ROUTE: FROM THE TAXI RANK,TURN LEFT INTO RAILWAY STREET,TURN LEFT INTO LINTON JONES STREET,PROCEED STRAIGHT AND JOIN LOWER STREET,TURN RIGHT INTO ELBURG ROAD, TURN LEFT INTO HEIDELBURG ROAD AND RETURN BACK AME ROUTE TO SPRUITVIEW SHOPPING COMPLEX TAXI RANK.
- 7.1.1.2 PHUMULA TEMPORARY ALLOCATED TAXI RANK (Origin), JOHANNESBURG JACK MINCER TAXI RANK (Destination) - GPEMM(VBDTA)3121(10022S1001YI10057239)FROM PHUMULA TEMPORARY ALLOCATED TAXI RANK LOAD,TURN LEFT INTO OLD HEIDELBURG ROAD,PROCEED STRAIGHT AND PASS ROODEKOP DROP OFF,PROCEED STRAIGHT AND TURN RIGHT INTO N3,PROCEED STRAIGHT INTO M2 WEST,TURN LOEFT INTO JOE SLOVO DRIVE,TURN LEFT INTO SIMMET STREET DROP OFF,PROCEED STRAIGHT INTO JEPPE STREET DROP OFF,TURN RIGHT INTO KRUIS STREET DROP OFF,TURN RIGHT INTO WANDERERS STREET DROP OFF,TURN RIGHT INTO PLEIN STREET DROP OFF,TURN RIGHT INTO KLEIN STREET DROP OFF,TURN LEFT INTO BREE STREET DROP OFF,TURN RIGHT INTO JACK MINCER TAXI RANK DROP OFF AND LOAD AND RETURN BACK SAME ROUTE TO PHUMULA TEMPORARY ALLOCATED TAXI RANK.
- 7.1.1.2 DUNSWART STATION TAXI RANK (Origin), Malandela(Tsakane) (Malandela) (Destination) -GPEMM(VBDTA)3122(1001JS10000900057240)FROM DUNSWART STATION TAXI RANK LOAD, TURNN RIGHT INTO MAINREEF ROAD, TURN LEFT INTO COMMISSIONER STREE, TURN LEFT INTO ATLAS STREET, PROCEED STRAIGHT INTO VAN DYK ROAD,TURN LEFT INTO JUBILLEE ROAD,PROCEED STRAIGHT INTO LOUW STREET,PROCEED STRAIGHT INTO R554 BRAKPAN ROAD,PROCEED STRAIGHT INTO CARNIVAL CITY DROP OFF AND LOAD,TURN RIGHT INTO HEIDELBURG ROAD,PROCEED STRAIGHT AND PASS DALPARK EXT.1 DROP OFF AND LOAD,TURN RIGHT INTO HEIDELBURG ROAD,PROCEED STRAIGHT AND PASS DALPARK EXT.1 DROP OFF AND LOAD,TURN RIGHT INTO 12TH STREET,PROCEED STRAIGHT AND JOIN ZULU STREET,TURN LEFT INTO MALANDELA STREET,TURN LEFT INTO MHLAMBE STREET,INTO MALANDELA TAXI RANK DROP OFF AND LOAD AND RETURN BACK SAME ROUTE TO DUNSWART TAXI RANK.
- 7.1.1.2 DUNSWART STATION TAXI RANK (Origin), DUDUZA TAXI RANK BAY NO.803 (Destination) -GPEMM(VBDTA)3122A1(1001JS1001V800057241)FROM DUNSWART STATION TAXI RANK LOAD, TURN RIGHT INTO MAIN REEF ROAD, TURN LEFT INTO COMMISSIONER STREE, TURN LEFT INTO ATLAS STREET, PROCEED STRAIGHT INTO VAN DYK ROAD, TURN LEFT INTO JUBILLEE ROAD, PROCEED STRAIGHT AND PASS CARNIVAL MALL DROP OFF AND LOAD, TURN RIGHT INTO HEIDELBURG ROAD, ,TURN LEFT INTO GELUKSDAL ROAD DROP OFF AND LOAD, TURN RIGHT INTO 12TH STREET, PROCEED STRAIGHT AND JOIN ZULU STREET, TURN LEFT INTO MALANDELA STREET DROP OFF AND LOAD, TURN LEFT INTO NDABEZITHA STRAIGHT DROP OFF AND LOAD, PROCEED STRAIGHT INTO DUDUZA TAXI RANJK DROP OFF AND LOAD. RETURN ROUTE: FROM TAXI RANK TURN LEFT INTO VLAKFONTEIN ROAD, PROCEED STRAIGHT INTO 12TH STREET, PROCEED STRAIGHT AND TURN LEFT INTO EGO STREET, TURN LEFT INTO SPRINGS ROAD, TURN RIGHT INTO R23 BENONI, TURN LEFT INTO JUBILEE STREET AND RETURN SAME ROUTE TO DUNSWART TAXI RANK.
- 7.1.1.3 VALELISA TEMPORARY ALLOCATED TAXI RANK(DAWN PARK) (Origin), GERMISTON STATION MAIN TAXI RANK (Destination) - GPEMM(VBDTA)3123(10022T1001N300057242)FROM VALELISA TEMPORARY ALLOCATED TAXI RANK LOAD,PROCEED STRAIGHT INTO LAMA STREET,TURN RIGHT INTO WATERBUCK STREET,TURN RIGHT INTO ELEPHANT STREET,TURN LEFT INTO PATRIDGE STREET,PROCEED STRAIGHT INTO DAWN PARK TAXI RANK LOAD,RETURN BACK TO PATRIDGE STREET,TURN LEFT INTO BARRY MARAIS STREET,PROCEED STRAIGHT AND PASS HOLOMISA,TURN LEFT INTO EAST CENTRAL ROAD,PRO CEED STRAIGHT AND PASS WINDMILL PARK,TURN RIGHT INTO RONDEBULT ROAD,TURN LEFT INTO VAN DYK ROAD, PROCEED STRAIGHT AND TURN RIGHT INTO OLD HEIDELBURG ROAD,PROCEED STRAIGHT INTO ELSPARK PICK'N PAY DROP OFF AND LOAD,PROCEED STRAIGHT INTO GRACELAND DROP OFF AND LOAD,PROCEED STRAIGHT AND TURN LEFT INTO BURG ROAD,TURN RIGHT INTO VOORTREKKER STREET,TURN RIGHT INTO VOORTREKKER STREET,PROCEED STRAIGHT AND PASS ELISBURG STATION DROP OFF AND LOAD,TURN LEFT INTO STREET,PROCEED STRAIGHT AND PASS ELISBURG STATION DROP OFF AND LOAD,TURN LEFT INTO STREET,PROCEED STRAIGHT AND PASS PARK HILL,PROCEED STRAIGHT AND JOIN PRESIDENT STREET,PROCEED STRAIGHT AND PASS PARK HILL,PROCEED STRAIGHT AND JOIN PRESIDENT STREET,PROCEED STRAIGHT AND PASS PARK HILL,PROCEED STRAIGHT AND JOIN PRESIDENT STREET,PROCEED STRAIGHT AND PASS PARK HILL,PROCEED STRAIGHT AND JOIN PRESIDENT STREET,PROCEED STRAIGHT AND PASS PARK HILL,PROCEED STRAIGHT AND JOIN PRESIDENT STREET,PROCEED STRAIGHT AND PASS PARK HILL,PROCEED STRAIGHT AND JOIN PRESIDENT STREET,PROCEED STRAIGHT AND PASS PARK HILL,PROCEED STRAIGHT AND JOIN STREET JOIN JACK STREET DROP OFF,TURN RIGHT INTO RAILWAY STREET,TURN LEFT INTO PLANTATION STREET INTO GERMISTON STATION TAXI RANK DROP OFF AND LOAD.

RETURN ROUTE: FROM THE TAXI RANK, TURN LEFT INTO RAILWAY STREET, TURN LEFT INTO LINTON JONES STREET, PROCEED STRAIGHT AND JOIN LOWER STREET, TURN RIGHT INTO ELBURG ROAD, TURN LEFT INTO HEIDELBURG ROAD, TURN LEFT INTO WEST CENTRAL, PROCEED STRAIGHT INTO SOUTH BOUNDARY, TURN RIGHT INTO EAST CENTRAL , AND RETURN BACK ROUTE TO VALELISA TEMPORARY ALLOCATED TAXI RANK(DAWN PARK)

7.1.1.3 SUNWARD PARK PICK' PAY TEMPORARY ALLOCATED TAXI RANK (Origin), GERMISTON STATION MAIN TAXI RANK (Destination) - GPEMM(VBDTA)3125(10022U1001N300057243)FROM SUNWARD PARK PICK 'N PAY TAXI RANK LOAD,PROCEED STRAIGHT INTO KING FISHER STREET, PROCEED STRAIGHT INTO FREEWAY PARK,TURN RIGHT INTO HEIDELBURG ROAD,PROCEED STRAIGHT INTO GRACELAND DROP OFF AND LOAD,PROCEED STRAIGHT AND TURN LEFT INTO BRUG STREET,TURN RIGHT INTO VOORTREKKER STREET DROP OFF AND LOAD,TURN LEFT INTO ELSBURG ROAD,PROCEED STRAIGHT INTO PRESIDENT STREET DROP OFF AND LOAD, PROCEED STRAIGHT AND JOIN MEYER STREET DROP OFF AND LOAD,PROCEED STRAIGHT AND JOIN JACK STREET DROP OFF,TURN RIGHT INTO RAILWAY STREET,TURN LEFT INTO PLANTATION STREET INTO GERMISTON STATION TAXI RANK DROP OFF AND LOAD.

RETURN ROUTE: FROM THE TAXI RANK, TURN LEFT INT0 RAILWAY STREET, TURN LEFT INTO LINTON JONES STREET, PROCEED STRAIGHT AND JOIN LOWER STREET, TURN RIGHT INTO ELSBURG ROAD, TURN LEFT INTO HEIDELBURG ROAD, PROCEED STRAIGHT INTO KING FISHER STREET, AND RETURN BACK SAME ROUTE TO SUNWARD PARK PICK' PAY TEMPORARY ALLOCATED TAXI RANK.

- 7.1.1.3 DUNSWART STATION TAXI RANK (Origin), KINGFISHER (Freeway Park) (Destination) -GPEMM(VBDTA)3127(1001JS1001N300057244)FROM DUNSWART TAXI RANK LOAD,TURN RIGHT INTO MAIN REEF ROAD,TURN LEFT INTO COMMISSIONER TREET,TURN LEFT INTO ATLAS ROAD,PROCEED STRAIGHT INTO VAN DYK ROAD,TURN RIGHT INJTO MIMOSA STREET,PROCEED STRAIGHT INTO PARK RAND SHOPPING COMPLEX DROP OFF AND LOAD,PROCEED STRAIGHT INTO VAN WYK RYLAAN,TURN LEFT INTO OPPERMAN STREET DROP OFF AND LOAD,TURN LEFT INTO SLATTER STREET DROP OFF AND LOAD,TURN RIGHT INTO KIRSCH STREET DROP OFF AND LOAD,TURN LEFT INTO TRICHARD TREET DROP OFF AND LOAD,PROCEED STRAIGHT INTO PARK RAND DROP OFF AND LOAD,TURN RIGHT INTO TRICHARD TREET DROP OFF AND LOAD,PROCEED STRAIGHT INTO PARK RAND DROP OFF AND LOAD,TURN RIGHT INTO KING FISHER AVENUE DROP OFF AND LOAD,PROCEED STRAIGHT AND TURN LEFT INTO MORGENSTER ROAD DROP OFF AND LOAD,TURN LEFT INTO RONDEBULT ROAD,TURN RIGHT INTO KING FISHER AVENUE DROP OFF AND LOAD,TURN BACK SAME ROUTE TO DUNSWART TAXI RANK.
- 7.1.1.3 DUNSWART STATION TAXI RANK (Origin), GERMISTON STATION MAIN TAXI RANK (Destination) -GPEMM(VBDTA)3128(1001JS1001N300057245)FROM DUNSWART STATION TAXI RANK LOAD, PROCEED STRAIGHT INTO ATLAS ROAD,TURN RIGHT INTO MAIN REEF ROAD, TURN RIGHT INTO COMMISSIONER STREET,PROCEED STRAIGHT INTO LEEUPORT, PROCEED STRAIGHT AND PASS BOKSBURG TAXI RANK DROP OFF AND LOAD, PROCEED STRAIGHT AND TURN RIGHT INTO RONDEBULT ROAD,OFF RAMP INTO M46, TURN LEFT INTO COMMISSIONER STREET, PROCEED STRAIGHT INTO EAST RAND STATION DROP OFF AND LOAD, PROCEED STRAIGHT INTO LINTON JONES STREET DROP OFF AND LOAD,PROCEED STRAIGHT INTO RAMAPHOSA SQUATTER CAMP DROP OFF AND LOAD,PROCEED STRAIGHT INTO DELMO GARDENS,PROCEED STRAIGHT INTO DELMO PARK DROP OFF AND LOAD,PROCEED STRAIGHT INTO ANGELO HOSTEL, TURN RIGHT INTO RAILWAY STREET,TURN RIGHT INTO PLANTATION STREET INTO GERMISTON STATION TAXI RANK DROP OFF AND LOAD AND RETURN BACK SAME ROUTE TO DUNSWART STATION TAXI RANK.
- 7.1.1.3 DUNSWART STATION TAXI RANK (Origin), JOHANNESBURG JACK MINCER TAXI RANK (Destination) -GPEMM(VBDTA)3129(1001JS1001YI10057246)FROM DUNSWART TAXI RAN LOAD,TURN LEFT INTO MIAN REEF ROAD,PROCEED STRAIGHT INTO CASON ROAD DROP OFF AND LOAD,TURN RIGHT INTO RIETFONTEIN ROAD,TURN RIGHT INTO BENTEL ROAD DROP OFF AND LOAD,PROCEED STRAIGHT INTO EAST RAND MALL DROP OFF AND LOAD,RETURN BACK TO BENTEL ROAD,TURN RIGHT INTO RIETFONTEIN ROAD,PROCEED STRAIGHT INTO R21,OFF RAMP INTO N12 TO WEST,PROCEED STRAIGHT AND OFF RAMP INTO R29,PROCEED STRAIGHT INTO BROADWAY ROAD,PROCEED STRAIGHT INTO KISHENER STREET,PROCEED STRAIGHT INTO BEZUIDENHOUT DROP OFF AND LOAD,PROCEED STRAIGHT INTO COMMISSIONER STREET,TURN RIGHT INTO TROY STREET,PROCEED STRAIGHT INTO TWIST STREET,TURN LEFT INTO PLEIN STREET INTO JOHANNEBURG JACK MINCER TAXI RANK DROP OFF AND LOAD.

RETURN ROUTE: FROM TAXI RANK, TURN LEFT INTO TWIST STREET, PROCEED STRAIGHT INTO SMITH STREET, TURN LEFT INTO BEZUIDENHOUT STREET ANDN RETURN BACK SAME ROUTE TO DUNSWART TAXI RANK.

7.1.1.3 BOKSBURG TOWN MARKET TAXI RANK (Origin), GERMISTON STATION MAIN TAXI RANK (Destination) -GPEMM(VBDTA)3130(1001NW1001N300057247)ROM BOKSBURG TAXI RANK LOAD,TURN LEFT INTO LEEWPOORT STREET, TURN RIGHT INTO RONDEBULT ROAD, OFF RAMP INTO M46, TURN LEFT INTO COMMISSIONER STREET, PROCEED STRAIGHT INTO EAST RAND STATION DROP OFF AND LOAD, PROCEED STRAIGHT INTO LINTON JONES STREET DROP OFF AND LOAD,PROCEED STRAIGHT INTO RAMOPHOSA SQUATTER CAMP DROP OFF AND LOAD,PROCEED STRAIGHT INTO DELMO GARDENS,PROCEED STRAIGHT 369 INTO DELMO PARK DROP OFF AND LOAD, PROCEED STRAIGHT INTO ANGELO HOSTEL, TURN RIGHT INTO RAILWAY STREET, TURN RIGHT INTO PLANTATION STREET INTO GERMISTON STATION TAXI RANK DROP OFF AND LOAD AND RETURN BACK SAME ROUTE TO DUNSWART STATION TAXI RANK.

- 7.1.1.3 BOKSBURG TOWN MARKET TAXI RANK (Origin), BENONI STATION TAXI RANK (Destination) -GPEMM(VBDTA)3131(1001NW1000P100057248)3131 FROM BOKSBURG TAXI RANK LOAD, PROCEED STRAIGHT INTO LEEUWPOORT STREET DROP OFF AND LOAD, PROCEED STRAIGHT INTO COMMISSIONER STREET DROP OFF AND LOAD, TURN RIGHT INTO LINCOLN ROAD DROP OFF AND LOAD, TURN RIGHT INTO BIRMINGHAM STREET DROP OFF AND LOAD, TURN LEFT INTO LUTON ROAD INTO BENONI STATION TAXI RANK DROP OFF AND LOAD AND RETURN BACK SAME ROUTE TO BOSBURG TAXI RANK.
- 7.1.1.3 VOSLOORUS TRANSFER TAXI RANK (Origin), BENONI STATION-LAKESIDE MAIN TAXI RANK (Destination) -GPEMM(VBDTA)3132(10010V1001SY00057249)FROM VOSLOORUS TRANSFER TAXI RANK LOAD, TURN RIGHT INTO BARRY MARAIS STREET, TURN RIGHT INTO VAN DYK STREET, TURN RIGHT INTO BRAKPAN ROAD, DROP OFF AT CARNIVAL CITY, TURN LEFT INTO HEIDELBURG ROAD, PROCEED STRAIGHT ANDN TURN LEFT INTO ACTOVILLE, TURN RIGHT INTO LUTON STREET, INTO BENONI STATION TAXI RANK DROP OFF AND LOAD, PROCEED STRAIGHT INTO LIVERPOOL STREET, TURN RIGHT INTO HARPUR STREET, TURN LEFT INTO VOORTREKKER STREET, PROCEED STRAIGHT INTO NORTHMEAD, PROCEED STRAIGHT INTO SOUTH AND MAIN STREET DROP OFF AND LOAD, PROCEED STRAIGHT INTO LAKEIDE MALL TAXI RANK DROP OFF AND LOAD.

RETURN ROUTE: FROM LAKESIDE MALL TAXI RANK, TURN LEFT INTO WILLSTEAD STREET, TURN LEFT INTO VOORTREKKER STREET, TURN RIGHT INTO TOM JONES STREET, INTO HEIDELBURG ROAD INTO VOSLOORUS TRANFER TAXI RANK.

7.1.1.3 VOSLOORUS TRANSFER TAXI RANK (Origin), BENONI STATION-LAKESIDE MAIN TAXI RANK (Destination) -GPEMM(VBDTA)3132A1(10010V1001SY00057250)FROM VOSLOORUS TRANSFER TAXI RANK LOAD,TURN RIGHT INTO BARRY MARAIS STREET,PROCEED STRAIGHT AND JOIN VAN DYK STREET,TURN RIGHT INTI JUBILLEE STREET,PROCEED STRAIGHT INTO CARNIVAL MALL DROP OFF AND LOAD,TURN LEFT INTO HEIDELBURG ROAD, PROCEED STRAIGHT ANDN TURN LEFT INTO ACTOVILLE,TURN RIGHT INTO LUTON STREET,INTO BENONI STATION TAXI RANK DROP OFF AND LOAD,PROCEED STRAIGHT INTO LIVERPOOL STREET,TURN RIGHT INTO HARPUR STREET,TURN LEFT INTO VOORTREKKER STREET,PROCEED STRAIGHT INTO NORTHMEAD,PROCEED STRAIGHT INTO SOUTH AND MAIN STREET DROP OFF AND LOAD,PROCEED STRAIGHT INTO LAKESIDE MALL TAXI RANK DROP OFF AND LOAD.

RETURN ROUTE: FROM LAKESIDE MALL TAXI RANK, TURN LEFT INTO WILLSTEAD STREET, TURN LEFT INTO VOORTREKKER STREET, TURN RIGHT INTO TOM JONES STREET, INTO HEIDELBURG ROAD INTO VOSLOORUS TRANFER TAXI RANK.

7.1.1.3 EAST RAND MALL TEMPORARY ALLOCATED TAXI RANK (Origin), DAVEYTON MAIN TAXI RANK (Destination) -GPEMM(VBDTA)3134(1001001001K000057251)FROM EAST RAND MALL ALLOCATED TAXI RANK LOAD, TURN RIGHT INTO NORTH RAND ROAD DROP OFF AND LOAD,TURN LEFT INTO ATLAS ROAD DROP OFF LOAD,PROCEED STRAIGHT AND JOIN N12,OFF RAMP INTO HEALD ROAD,TURN RIGHT INTO R51 DROP OFF AND LOAD,PROCEED STRAIGHT INTO DAVEYTON TAXI RANK DROP OFF AND LOAD AND RETURN BACK SAME ROUTE TO EAST RAND MALL TEMPORARY ALLOCATED TAXI RANK.

ALTERNATIVE RETURN ROUTE: FROM THE TAXI RANK, TURN LEFT INTO EISELEN STREET, TURN RIGHT INTO HEALD ROAD, PROCEED STRAIGHT AND JOIN HARRY GWALA, PROCEED STRAIGHT INTO CLOVERDEAN, TURN LEFT INTO PUTFONTEIN ROAD, PROCEED STRAIGHT AND TURN RIGHT INTO N12, TURN LEFT INTO RIETFONTEIN ROAD, INTO EAST RAND MALL TEMPORARY ALLOCATED TAXI RANK.

- 7.1.1.4 DUNSWART STATION TAXI RANK (Origin), Pongola Taxi Rank (Destination) -GPEMM(VBDTA)3108.INP(1001JS20019F10119225)FROM DUNSWART STATION TAXI RANK LOAD, TURN RIGHT INTO MAIN REEF ROAD, TURN RIGHT INTO VAN DYK, TURN LEFT INTO JUBILEE ROAD, TURN RIGHT INTO HEIDELBERG ROAD AND TURN LEFT INTO N17 FREEWAY TO LEANDRA, TURN RIGHT INTO N2 ROAD, PROCEED STRAIGHT INTO KINROSS DROP OFF, PASS THE FOLLOWING TOWNS: TRICHARDT DROP OFF, BETHAL DROP OFF, ERMELO DROP OFF, PIET RETIEF TAXI RANK DROP OFF, PROCEED STRAIGHT INTO PONGOLA TAXI RANK DROP OFF AND LOAD AND RETURN BACK SAME ROUTE TO DUNSWART STATION TAXI RANK.
- 7.1.1.4 VOSLOORUS TRANSFER TAXI RANK (Origin), Pietermaritzburg Taxi Rank (Destination) -GPEMM(VBDTA)3109.INP(1001OV20018310119226)FROM VOSLOORUS TRANSFER TAXI RANK LOAD, TURN RIGHT INTO BARRY MARAIS ROAD, TURN LEFT INTO N3, PROCEED STRAIGHT INTO HEIDELBERG, PASS THE FOLLOWING TOWNS: VILLIERS, WARDEN, HARRYSMITH, DROP OFF, VAN REENEN, PROCEED STRAIGHT INTO LADYSMITH TAXI RANK DROP OFF, PROCEED STRAIGHT INTO COLENZO, ESCOURT, MOOI RIVER INTO PIETERMARITZBURG TAXI RANK DROP OFF ONLY AND RETURN BACK SAME ROUTE TO LADYSMITH TAXI RANK LOAD AND RETURN BACK SAME ROUTE TO VOSLOORUS TRANSFER TAXI RANK.

- 7.1.1.4 VOSLOORUS TRANSFER TAXI RANK (Origin), Pietersburg Central (Pietersburg) (Destination) -GPEMM(VBDTA)3110.INP(10010V52090G10119227)FROM VOSLOORUS TRANSFER TAXI RANK, TURN RIGHT INTO BARRY MARAIS ROAD, TURN LEFT INTO M43, TURN LEFT INTO RIETFONTEIN ROAD, PROCCED STRAIGHT AND JOIN R21, AND PASS JOHANNESBURG INTERNATIONAL AIRPORT, PROCEED AND TURN LEFT ON THE OFF RAMP JOINING N1, PROCEED STRAIGHT INTO PIETERSBURG FREEWAY AND INTO PIETERSBURG STATION DROP OFF AND LOAD AND RETURN BACK SAME ROUTE TO VOSLOORUS TRANSFER TAXI RANK.
- 7.1.1.4 VOSLOORUS TRANSFER TAXI RANK (Origin), Ulundi Plaza Taxi Rank (Destination) -GPEMM(VBDTA)3112.INP(10010V20019I10119229)FROM VOSLOORUS TRANSFER TAXI RANK LOAD TURN RIGHT INTO BARRY MARAIS, TURN LEFT INTO N3, TURN LEFT INTO R23 BALFOUR ROAD, PROCEED STRAIGHT INTO MPUMALANGA, PROCEED STRAIGHT INTO R23, PROCEED STRAIGHT INTO STANDERTON TAXI RANK DROP OFF RETURN BACK TO R23, TURN RIGHT INTO ROMBARD STREET, TURN LEFT INTO HANDEL STREET, PROCEED STRAIGHT INTO VOLKRUST TAXI RANK DROP OFF, PROCEED STRAIGHT INTO N11, TURN LEFT INTO R34, PASS UTRECHT R33, TURN LEFT INTO R34, PROCEED STRAIGHT INTO VRYHEID ROAD, INTO VRYHEID TAXI RANK DROP OFF, PASS BABANANGO, PROCEED STRAIGHT INTO R34 MELMOTH ROAD, PROCEED STRAIGHT INTO MELMOTH TAXI RANK DROP OFF, TURN RIGHT INTO PRINCESS MAGOGO STREET, PROCEED STRAIGHT INTO R66 MAHLABATHINI, TURN RIGHT INTO MKABAYI STREET, PROCEED STRAIGHT INTO ULUNDI TAXI RANK DROP OFF AND LOAD AND RETURN BACK SAME ROUTE TO VOSLOORUS TRANSFER TAXI RANK.
- 7.1.1.4 VOSLOORUS TRANSFER TAXI RANK (Origin), Ulundi Plaza Taxi Rank (Destination) -GPEMM(VBDTA)3112...A1.INP(10010V20019I10119230)FROM VOSLOORUS TRANSFER TAXI RANK LOAD TURN RIGHT INTO BARRY MARAIS, TURN LEFT INTO N3, TURN LEFT INTO R23 BALFOUR ROAD, PROCEED STRAIGHT INTO MPUMALANGA, PROCEED STRAIGHT INTO R23, PROCEED STRAIGHT INTO STANDERTON TAXI RANK DROP OFF RETURN BACK TO R23, TURN RIGHT INTO ROMBARD STREET, TURN LEFT INTO HANDEL STREET, PROCEED STRAIGHT INTO VOLKRUST TAXI RANK DROP OFF, PROCEED STRAIGHT INTO N11, TURN LEFT INTO R34, PASS UTRECHT R33, TURN LEFT INTO R34, PROCEED STRAIGHT INTO VRYHEID ROAD, INTO VRYHEID TAXI RANK DROP OFF, PASS BABANANGO, PROCEED STRAIGHT INTO R34 MELMOTH ROAD, PROCEED STRAIGHT INTO MELMOTH TAXI RANK DROP OFF, TURN RIGHT INTO PRINCESS MAGOGO STREET, PROCEED STRAIGHT INTO R66 MAHLABATHINI, TURN LEFT INTO R244 NTLAZATSHE ROAD, TURN LEFT INTO R700 DLEBE ROAD, PROCEED STRAIGHT INTO ULUNDI TAXI RANK DROP OFF AND LOAD AND RETURN BACK SAME ROUTE TO VOSLOORUS TRANSFER TAXI RANK.
- 7.1.1.4 VOSLOORUS TRANSFER TAXI RANK (Origin), Dundee Taxi Rank (Destination) -GPEMM(VBDTA)3143.INP(10010V2001AT10119241)FROM VOSLOORUS TRANSFER TAXI RANK LOAD,TURN RIGHT INTO BARRY MARAIS ROAD,TURN LEFT INTO N3, PASS HEIDELBURG,TURN LEFT INTO R23, PASS BALFOUR, GREYLINGSTAD, STANDERTON, VOLKRAST, PROCEED STRAIGHT AND JOIN N11, PASS NEW CASTLE, TURN LEFT INTO DUNHOUSER R621, TURN LEFT INTO DUNDEE TAXI RANK DROP OFF AND LOAD AND RETURN BACK SAME ROUTE TO VOSLOORUS TRANSFER TAXI RANK.
- 7.1.1.4 VOSLOORUS TRANSFER TAXI RANK (Origin), Vryheid Taxi Rank (Destination) -GPEMM(VBDTA)3124.INP(10010V2001A410119231)FROM VOSLOORUS TRANSFER TAXI RANK LOAD, TURN RIGHT INTO BARRY MARAIS, TURN LEFT INTO N3, TURN LEFT INTO R23 BALFOUR ROAD, PROCEED STRAIGHT INTO MPUMALANGA, PROCEED STRAIGHT INTO R23, PROCEED STRAIGHT INTO STANDERTON TAXI RANK DROP OFF RETURN BACK TO R23, TURN RIGHT INTO ROMBARD STREET, TURN LEFT INTO HANDEL STREET, PROCEED STRAIGHT INTO VOLKRUST TAXI RANK DROP OFF, TURN LEFT INTO N11, TURN LEFT INTO R34 UTRECHT, PROCEED STRAIGHT AND TURN LEFT INTO VRYHEID TOWN INTO VRYHEID TAXI RANK DROP OFF, PROCEED STRAIGHT INTO MONDLO TAXI RANK DROP OFF AND LOAD AND RETURN BACK SAME ROUTE TO VOSLOORUS TRANSFER TAXI RANK.
- 7.1.1.4 VOSLOORUS TRANSFER TAXI RANK (Origin), Nqutu Taxi Rank (Destination) -GPEMM(VBDTA)3126.INP(10010V2001A010119233)FROM VOSLOORUS TRANSFER TAXI RANK LOAD, TURN RIGHT INTO BARRY MARAIS ROAD, TURN LEFT INTO N3 FREEWAY, PASS HEIDELBURG AND TURN LEFT INTO R23, PASS THE FOLLOWING TOWNS :BALFOUR, GREYLINGSTAD, STANDERTON, VOLKSRAST, PROCEED STRAIGHT AND JOIN N11, PASS NEWCASTLE, TURN LEFT INTO DUNNOUSER, TURN LEFT INTO R621, DUNDEE ROAD, TURN LEFT INTO DUNDEE TAXI RANK DROP OFF, RETURN BACK TO R621, TURN LEFT INTO R68, PROCEED STRAIGHT INTO NQUTU TAXI RANK DROP OFF AND LOAD AND RETURN BACK SAME ROUTE TO VOSLOORUS TRANSFER TAXI RANK. ALTERNATIVE RETURN ROUTE: FROM NQUTHU TAXI RANK TURN RIGHT INTO R34, PROCEED STRAIGHT INTO

ALTERNATIVE RETORN ROUTE: FROM NOUTHUTAXI RANK TORN RIGHT INTO R34, PROCEED STRAIGHT INTO BLOOD RIVER, PROCEEED STRAIGHT INTO UTRECHT, PROCEED STRAIGHT AND JOIN N11, BACK SAME ROUTE TO VOSLOORUS TRANSFER TAXI RANK.

7.1.1.4 VOSLOORUS TRANSFER TAXI RANK (Origin), Newcastle Taxi Rank (Destination) -GPEMM(VBDTA)3133.INP(1001OV20018Z10119234)FROM VOSLOORUS TRANSFER TAXI RANK LOAD, TURN

RIGHT INTO BARRY MARAIS ROAD, TURN LEFT INTO N3 FREEWAY, PASS HEIDELBURG AND TURN LEFT INTO R23, PASS THE FOLLOWING TOWNS: BALFOUR, GREYLINGSTAD, STANDERTON, VOLKSRAST, PROCEED STRAIGHT AND JOIN N11, PROCEED STRAIGHT INTO NEWCASTLE TAXI RANK DROP OFF AND LOAD AND RETURN BACK SAME ROUTE TO VOSLOORUS TRANSFER TAXI RANK.

- 7.1.1.4 VOSLOORUS TRANSFER TAXI RANK (Origin), Dennilton (Greater Groblersdal Rural) (Destination) -GPEMM(VBDTA)3137.INP(10010V8200UX10119236)FROM DUNSWARTSTATION TAXI RANK LOAD, PROCEED STRAIGHT INTO ATLAS ROAD, TURN RIGHT INTO N12 FREEWAY OFF-RAMP, PROCEED STRAIGHT INTO OLD PRETORIA ROAD R25, PROCEED STRAIGHT INTO BAPSFONTEIN DROP OFF, PROCEED STRAIGHT INTO BRONKHORSPRUIT DROP OFF, PROCEED STRAIGHT INTO VERENA DROP OFF, PROCEED STRAIGHT INTO DENNILTON TAXI RANK DROP OFF AND LOAD, AND RETURN BACK THE SAME ROUTE TO VOSLOORUS TRAN SFER TAXI RANK.
- 7.1.1.5 VOSLOORUS TRANSFER TAXI RANK (Origin), Nkandla Taxi Rank (Destination) -GPEMM(VBDTA)3141.INP(10010V20019Z10119238)FROM VOSLOORUS TRANSFER TAXI RANK LOAD, TURN RIGHT INTO BARRY MARAIS ROAD, TURN LEFT INTO N3, PASS HEIDELBURG, PROCEED STRAIGHT AND OFF RAMP INTO R23, PROCEED STRAIGHT INTO BALFOUR, PROCEED STRAIGHT AND PASS STANDERTON, TURN RIGHT INTO N11, TURN LEFT INTO R34, PROCEED STRAIGHT INTO UTRECHT, PROCEED STRAIGHT AND PASS BLOOD RIVER, PROCEED STRAIGHT AND PASS NQUTHU, PROCEED STRAIGHT AND TURN RIGHT INTO P50/3 ROAD, PROCEED STRAIGHT INTO FORTRUIS SHOP, DROP OFF, PROCEED STRAIGHT INTO NKANDLA, TURN RIGHT INTO NKANDLA TAXI RANK DROP OFF AND LOAD AND RETURN BACK SAME ROUTE TO VOSLOORUS TRANSFER TAXI RANK.
- 7.1.1.5 VOSLOORUS TRANSFER TAXI RANK (Origin), Babanango Taxi Rank (Destination) -GPEMM(VBDTA)3142.INP(10010V20019R10119240)FROM VOSLOORUS TRANSFER TAXI RANK LOAD TURN RIGHT INTO BARRY MARAIS ROAD, TURN LEFT INTO N3, PASS HEIDELBURG, TURN LEFT INTO R23, PASS BALFOUR, GREYLINGSTAD, STANDERTON, VOLKRAST, PROCEED STRAIGHT AND JOIN N11, TURN LEFT INTO UTRECHT R34, PROCEED STRAIGHT INTO BLOOD RIVER, PROCEED STRAIGHT INTO NQUTHU TAXI RANK, PROCEED STRAIGHT INTO BABANANGO TAXI RANK DROP OFF AND LOAD AND RETURN BACK SAME ROUTE TO VOSLOORUS TRANSFER TAXI RANK.
- 7.1.1.5 VOSLOORUS TRANSFER TAXI RANK (Origin), Nongoma Taxi Rank (Destination) -GPEMM(VBDTA)3144.INP(10010V20019H10119242)FROM VOSLOORUS TRANSFER TAXI RANK LOAD, TURN RIGHT INTO BARRY MARAIS ROAD, TURN LEFT INTO N3, PASS HEIDELBURG,TURN LEFT INTO R23, PASS BALFOUR, GREYLINGSTAD, STANDERTON, BOMBARD STREET, HANDEL STREET, BOTHA ROAD, STANDERTON TOWN, VOLKRAST, JUBERT LAINGSNER VOLKRAST TOWNPROCEED STRAIGHT AND JOIN N11, TURN LEFT INTO R34, PASS UTRECHT ROAD, TURN LEFT INTO BLOOD RIVER, PROCEED STRAIGHT INTO VRYHEID TOWN, TURN LEFT INTO HLOBANE R69, PASS ALFA, PASS NGOME, TURN RIGHT INTO R618, PROCEED STRAIGHT INTO NONGOMA TAXI RANK DROP OFF AND LOAD AND RETURN BACK SAME ROUTE TO VOSLOORUS TRANSFER TAXI RANK.

Y GWALA, LANGAVILE, BRAKPAN, 1550
AXI ASSOCIATION
ing)
er: EKU - New App 31 (10 Sep 2018)

- 7.1.) Proposed List of Routes
- 7.1.1.) Minibus taxi-type service
- 7.1.1.1. SPRINGS MAIN TAXI RANK (Origin), TUGELA -FERRY TAXI RANK (Destination) -
- GPEMM(STA)2206(1001OG1001YG00056428)FROM SPRINGS MAIN TAXI RANK LOAD, TURN LEFT INTO FIRST STREET, TURN RIGHT INTO FIRST AVENUE, TURN LEWFT INTO ERMELO ROAD R29, TURN RIGHT INTO WIT ROAD, PROCEED STRAIGHT INTO NIGEL ROAR R51, PROCEED STRAIGHT AND JOIN R42, TURN LEFT INTO HARRYSMITH N3, OFF RAMP INTO NELSON MANDELA DRIVE, PROCEED STRAIGHT AND JOIN VOLRUST ROAD R23, PROCEED STRAIGHT INTO DAN PIENAAR STREET, TURN LEFT INTO JOUBERT STREET, TURN RIGHT INTO LANGSNEK STREET, TURN, LEFT INTO VOLKUST TAXI RANK DROP OFF, TURN LEFT INTO ALLEN STREET, TURN RIGHT INTO KERKLAND STREET , TURN RIGHT INTO VOORTREKKER STREET, PROCEED STRAIGHT INTO NEW CASTLE ROAD N11./ R34, PROCEED STRAIGHT WITH VOORTREKKER STREET INTO NEW CASTLE TAXI RANK DROP OFF, PROCEED STRAIGHT WITH VOORTREKKER STREET, INTO NEW CASTLE TAXI RANK DROP OFF, PROCEED STRAIGHT WITH VOORTREKKER STREET, INTO NEW CASTLE TAXI RANK DROP OFF, PROCEED STRAIGHT INTO LADYSMITH ROAD N11, TURN LEFT INTO R68 DUNDEE ROAD, PROCEED STRAIGHT INTO KARREL LANDMAN STREET, PROCEED STRAIGHT INTO VICTORIA STREET, PROCEED STRAIGHT INTO DUNDEE MAIN TAXI RANK

<sup>372</sup> 

DROP OFF,TURN RIGHT INTO WILSON STREET,PROCEED STRAIGHT INTO GREYTOWN ROAD R33,PROCEED STRAIGHT INTO POMEROY STREET, TURN LEFT INTO POMEROY TAXI RANK DROP OFF,RETURN BACK TO POMEROY ROAD R33,PROCEED STRAIGHT INTO CHIEFS SKRAAL DROP OFF ALONG THE ROUTE,PROCEED STRAIGHT INTO NGIDI STORE DROP OFF,PROCEED STRAIGHT INTO TUGELA FERRY MAIN STREET,TURN LEFT INTO INKANYEZI CASH & CARRY COMPLEX,INTO TUGELA FERRY TAXI RANK DROP OFF AND LOAD AND RETURN BACK SAME ROUTE TO SPRINGS TAXI RANK.

- 7.1.1.2. SPRINGS MAIN TAXI RANK (Origin), BENONI STATION TAXI RANK (Destination) -GPEMM(STA)2207(1001OG1000P100056013)FROM SPRINGS MAIN TAXI RANK LOAD, TURN LEFT INTO FIRST STREET, TURN RIGHT INTO FIRST AVENUE, TURN LEFT INTO FOURTH AVENUE, TURN RIGHT INTO PAUL KRUGER ROAD, TURN LEFT INTO MAIN REEF ROAD R29, TURN LEFT INTO RANGE VIEW ROAD, TURN RIGHT INTO VOORTREKKEER ROAD, TURN LEFT INTO UPPER AVENUE, TURN LEFT INTO LIVERPOOL ROAD, TURN RIGHT INTO LUTON ROAD, PROCEED STRAIGHT INTO BENONI STATION TAXI RANK DROP OFF AND LOAD AND RETURN BACK SAME ROUTE TO SPRINGS MAIN TAXI RANK.
- 7.1.1.3. SPRINGS MAIN TAXI RANK (Origin), BENONI STATION TAXI RANK (Destination) -GPEMM(STA)2207.A1(1001OG1000P100056014)FROM SPRINGS MAIN TAXI RANK LOAD, TURN LEFT INTO FIRST STREET, TURN RIGHT INTO FIRST AVENUE, TURN LEFT INTO FOURTH AVENUE, TURN RIGHT INTO PAUL KRUGER ROAD, TURN LEFT INTO MAIN REEF ROAD R29, TURN LEFT INTO RANGE VIEW ROAD, TURN RIGHT INTO VOORTREKKER ROAD, TURN RIGHT INTO LAKESIDE MALL TAXI RANK DROP OFF, TURN LEFT INTO VOORTREKKER STREET, PROCEED STRAIGHT INTO AMPTHILL STREET, TURN RIGHT INTO HARPUR STREET, TURN LEFT INTO LIVERPOOL STREET, TURN RIGHT INTO LUTON STREET, INTO BENONI STATION TAXI RANK DROP OFF. RETURN ROUTE: FROM TAXI RANK TURN LEFT INTO LUTON STREET, TURNLEFT INTO LIVERPOOL STREET,

TURN RIGHT INTO HARPUR STREET, TURN RIGHT INTO RANGE VIEW ROAD, TURN LEFT INTO RANGE VIEW ROAD, TURN RIGHT INTO MAIN REEF ROAD AND RETURN BACK SAME ROUTE TO SPRINGS MAIN TAXI RANK.

- 7.1.1.4. SPRINGS MAIN TAXI RANK (Origin), NKOSI MAJOLA STREET (KWA THEMA) (Destination) -GPEMM(STA)2222(1001OG1001VB00056021)FROM SPRINGS MAIN TAXI RANK LOAD, TURN RIGHT AT FIRST STREET, TURN RIGHT AT MAIN REEF ROAD DROP OFF AND LOAD, PROCEED STRAIGHT AND TURN LEFT INTO PLANTATION ROAD DROP OFF AND LOAD, TURN RIGHT INTO WEST ROAD DROP OFF AND LOAD, TURN LEFT INTO THEMA ROAD DROP OFF AND LOAD, TURN LEFT INTO JOB MASEKO DROP OFF AND LOAD, TURN RIGHT INTO NKOSI STREET DROP OFF AND LOAD, TURN LEFT INTO THEMA ROAD DROP OFF AND LOAD, TURN RIGHT INTO MAJOLA STREET DROP OFF AND LOAD, TURN LEFT INTO THEMA ROAD DROP OFF AND LOAD, TURN LEFT INTO MAJOLA STREET DROP OFF AND LOAD, TURN LEFT INTO KGASOANE STREET, DROP OFF AND LOAD, TURN RIGHT AT HLABANE DROP OFF AND LOAD, TURN LEFT INTO SHABANGU STREET DROP OFF AND LOAD, TURN RIGHT AT HLABANE DROP OFF AND LOAD, TURN RIGHT INTO JOB MASEKO DROP OFF AND LOAD, TURN RIGHT INTO THEMA ROAD DROP OFF AND LOAD, TURN RIGHT INTO JOB MASEKO DROP OFF AND LOAD, TURN LEFT INTO VLAKFONTEIN ROAD, DROP OFF AND LOAD, TURN RIGHT INTO SPRINGS WEST ROAD DROP OFF AND LOAD, TURN LEFT INTO INDUSTRY ROAD DROP OFF AND LOAD, TURN RIGHT INTO SOUTH MAIN REEF ROAD DROP OFF AND LOAD, TURN LEFT INTO FIRST STREET DROP OFF AND LOAD, TURN SPRINGS MAIN TAXI RANK DROP OFF AND LOAD.
- 7.1.1.5. SPRINGS MAIN TAXI RANK (Origin), KGASOANE STREET (KWA THEMA) (Destination) -GPEMM(STA)2222.A1(1001OG1001VC00056022)FROM SPRINGS MAIN TAXI RANK LOAD,TURN RIGHT AT FIRST STREET,TURN RIGHT AT MAIN REEF ROAD DROP OFF AND LOAD,PROCEED STRAIGHT AND TURN LEFT INTO PLANTATION ROAD DROP OFF AND LOAD,TURN RIGHT INTO WEST ROAD DROP OFF AND LOAD,TURN LEFT INTO THEMA ROAD DROP OFF AND LOAD,TURN RIGHT INTO JOB MASEKO DROP OFF AND LOAD, TURN LEFT INTO NKOSI STREET, DROP OFF AND LOAD,TURN RIGHT INTO SHABANGU STREET DROP OFF AND LOAD,TURN RIGHT INTO HLABANE STREET, DROP OFF AND LOAD .TURN LEFT INTO KGASOANE STREET DROP OFF AND LOA D,PROCEED STRAIGHT INTO RHOKANA STREET DROP OFF AND LOAD,TURN LEFT INTO NKOSI STREET, DROP OFF AND LOAD,TURN RIGHT INTO SHABANGU STREET DROP OFF AND LOAD,TURN LEFT INTO NKOSI STREET, DROP OFF AND LOAD,TURN RIGHT INTO SHABANGU STREET DROP OFF AND LOAD,TURN LEFT INTO NKOSI STREET, DROP OFF AND LOAD,TURN RIGHT INTO STREET DROP OFF AND LOAD,TURN LEFT INTO NKOSI STREET DROP OFF AND LOAD, PROCEED STRAIGHT INTO STREET DROP OFF AND LOAD,TURN LEFT INTO STREET DROP OFF AND LOAD, TURN RIGHT INTO 1ST STREET DROP OFF, TURN LEFT INTO SPRINGS MAIN TAXI RANK DROP OFF AND LOAD.
- 7.1.1.6. SPRINGS MAIN TAXI RANK (Origin), DAVEYTON MAIN TAXI RANK (Destination) -GPEMM(STA)2219(1001OG1001K000056019)FROM SPRINGS MAIN TAXI RANK LOAD, TURN LEFT INTO FIRST STREET, TURN RIGHT TO FIRST AVENUE, TURN LEFT INTO FOURTH AVENUE, TURN RIGHT INTO PAUL KRUGER ROAD, TURN RIGHT INTO HEILD STREET, TURN LEFT INTO EISELEN STREET, DROP OFF, PROCEED STRAIGHT INTO DAVEYTON TAXI RANK DROP OFF AND LOAD AND RETURN BACK SAME ROUTE TO SPRINGS MAIN TAXI RANK.
- 7.1.1.7. SPRINGS MAIN TAXI RANK (Origin), IMPUMELELO ROAD TEMPORARY ALLOCATED TAXI RANK(DEVON) (Destination) - GPEMM(STA)2221(1001OG1001VA00056020)FROM SPRINGS MAIN TAXI RANK LOAD, TURN LEFT INTO FIRST STREET, TURN RIGHT INTO FIRST AVENUE, PROCEED AND JOIN 3RD STREET, TUTRN LEFT ITNO ERMELO ROAD R29, PROCEED STRAIGHT AND PASS ENDICOTT DROP OFF AND LOAD, PROCEED STRAIGHT AND PASS DEVON DROP OFF AND LOAD AND RETURN BACK SAME ROUTE TO SPRINGS MAIN TAXI RANK.
- 7.1.1.8. SPRINGS MAIN TAXI RANK (Origin), BRAKPAN TAXI RANK (Destination) -GPEMM(STA)2216(1001OG10010700056017)FROM SPRINGS MAIN TAXI RANK LOAD, TURN RIGHT AT FIRST

STREET, TURN RIGHT AT MAIN REEF ROAD DROP OFF AND LOAD, PROCEED STRAIGHT INTO TRAFFIC CIRCLE AND JOIN OLYMPIA, TURN RIGHT INTO PRICE GEORGE STREET M46, TURN LEFT INTO THOMAS STREET, TURN RIGHT INTO TWEEDY STREET, PROCEED STRAIGHT AND JOIN STATION ROAD INTO BRAKPAN STATION TAXI RANK DROP OFF AND LOAD AND RETURN BACK SAME ROUTE TO SPRINGS MAIN TAXI RANK.

- 7.1.1.9. MAJOLA TAXI RANK(KWA THEMA) (Origin), NATALSPRUIT HOSPITAL TAXI RANK IN KATLEHONG (Destination) -GPEMM(STA)2218(10000L1001L500056018)FROM MAJOLA TAXI RANK LOAD,TURN LEFT INTO MAJOLA STREET,TURN LEFT INTO THEMA ROAD,TURN LEFT INTO WEST ROAD,PROCEED STRAIGHT AND JOIN ALBERTON ROAD,TURN LEFT INTO TSWELOPELE,TURN RIGHT INTO KGOTSO PROCEED STRAIGHT AND TURN LEFT INTO NATALSPRUIT HOSPITAL TAXI RANK DROP OFF AND LOAD AND RETURN BACK SAME ROUTE TO SPRINGS MAIN TAXI RANK.
- 7.1.1.1 SPRINGS MAIN TAXI RANK (Origin), JOHANNESBURG PARK CITY MAIN TAXI RANK (Destination) -GPEMM(STA)2211(1001OG1001S010056015)FROM SPRINGS MAIN TAXI RANK LOAD,TURN RIGHT INTO FIRST STREET RIGHT,TURN RIGHT INTO MAIN REEF ROAD,TURN LEFT INTO PLANTATION ROAD,TURN RIGHT INTO WEST ROAD R554,TURN LEFT INTO TONK METER ROAD, TURN RIGHT INTO N17, PROCEED STRAIGHT AND OFF RAMP INTO WEMMER PAN ROAD,TURN LEFT INTO FRINNEL ROAD,TURN RIGHT INTO ROSSETTENVILLE ROAD, PROCEED STRAIGHT AND JOIN VON WILLIEGH,TURN RIGHT INTO KLEIN STREET,TURN LEFT INTO PLEIN STREET,TURN LEFT INTO PLEIN STREET,TURN RIGHT INTO RISSIK STREET,TURN RIGHT INTO DE VILLERS STREET,TURN LEFT INTO WANDERERS STREET,TURN LEFT INTO JOHANNEBURG PARK CITY TAXI RANK DROP OFF AND LOAD AND RETURN BACK SAME ROUTE TO SPRINGS MAIN TAXI RANK.
- 7.1.1.1 SPRINGS MAIN TAXI RANK (Origin), LAS VEGAS TAXI RANK (ETWATWA) (Destination) -GPEMM(STA)2215(1001OG1001K800056016)FROM SPRINGS MAIN TAXI RANK LOAD, TURN LEFT INTO FIRST STREET, TURN RIGHT TO FIRST AVENUE, TURN LEFT INTO SECOND STREET, TURN RIGHT WELGEDAGT ROAD (R555,) TURN RIGHT INTO N12 WITBANK ROAD, PROCEED STRAIGHT AND JOIN HOLLFONTEIN ROAD, TURN LEFT INTO EISELEN STREET, PROCEED STRAIGHT UNTIL LASVEGAS TEMPORARY ALLOCATED TAXI RANK DROP OFF AND LOAD AND RETURN BACK SAME ROUTE TO SPRINGS MAIN TAXI RANK.
- 7.1.1.1 SPRINGS MAIN TAXI RANK (Origin), DUDUZA NALA TAXI RANK (Destination) -GPEMM(STA)2225(1001OG10010600056031)FROM SPRINGS MAIN TAXI RANK LOAD, TURN RIGHT INTO FIRST STREET, TURN LEFT INTO FIFTH AVENUE, TURN RIGHT INTO THIRD STREET PROCEED THEN JOIN NIGEL ROAD PROCEED, PASS DUNNOTAR TAXI RANK, DROP OFF, TURN RIGHT TO VLAKFONTEIN ROAD DROP OFF, TURN LEFT INTO SONNERKRAAL ROAD, TURN LEFT INTO NDUDULA STREET,TURN LEFT INTO NALA STREET, TURN LEFT INTO DUDUZA NALA TAXI RANK DROP OFF AND LOAD AND RETURN BACK SAME ROUTE TO SPRINGS MAIN TAXI RANK.
- 7.1.1.1 SPRINGS MAIN TAXI RANK (Origin), DUDUZA NALA TAXI RANK (Destination) -GPEMM(STA)2225.A1(1001OG1001O600056032)FROM SPRINGS MAIN TAXI RANK LOAD, TURN RIGHT AT FIRST STREET, TURN RIGHT AT SOUTH MAIN REEF ROAD DROP OFF AND LOAD, TURN LEFT INTO PLANTATION ROAD DROP OFF AND LOAD, TURN RIGHT INTO SPRINGS WEST ROAD DROP OFF AND LOAD, TURN LEFT INTO TONKMETER ROAD DROP OFF AND LOAD, PROCEED STRAIGHT INTO SONNEKRAAL STREET DROP OFF, TURN LEFT INTO NDUDULA STREET DROP OFF, TURN LEFT INTO NALA STREET DROP OFF, TURN LEFT INTO DUDUZA NALA TAXI RANK DROP OFF AND LOAD AND RETURN BACK SAME ROUTE TO SPRINGS MAIN TAXI RANK.
- 7.1.1.1 SPRINGS MAIN TAXI RANK (Origin), SELCOURT TAXI RANK (Destination) -GPEMM(STA)2223.A1(1001OG1001VI00056029)FROM SPRINGS MAIN TAXI RANK LOAD, TURN RIGHT INTO FIRST STREET, TURN LEFT INTO 5TH AVENUE, TURN RIGHT AT THIRD STREET PROCEED STRAIGHT AND JOIN NIGEL ROAD, DROP OFF AND LOAD, TURN LEFT INTO DAVIS DRIVE DROP OFF AND LOAD, TURN LEFT INTO JAN SMUTS STREET DROP OFF AND LOAD, TURN RIGHT INTO WIT ROAD DROP OFF AND LOAD, TURN LEFT INTO JANSEN ROAD DROP OFF AND LOAD, TURN RIGHT INTO HASSETT ROAD DROP OFF AND LOAD, TURN RIGHT INTO COWAN ROAD DROP OFF AND LOAD, TURN RIGHT INTO BUTLER STREET, DROP OFF AND LOAD, TURN LEFT INTO WIT STREET DROP OFF AND LOAD, TURN RIGHT INTO CHARTERLAND AVENUE, DROP OFF AND LOAD, TURN LEFT INTO SELCOURT TAXI RANK DROP OFF AND LOAD.
- 7.1.1.1 SPRINGS MAIN TAXI RANK (Origin), ENSTRA TEMPORARY ALLOCATED TAXI RANK NEXT TO CARLETON PAPER AT 3RD STREET (Destination) - GPEMM(STA)2224(1001OG1001VJ00056030)FROM SPRINGS MAIN TAXI RANK LOAD, TURN LEFT INTO FIRST STREET, TURN LEFT INTO 1ST AVENUE, TURN LEFT INTO 4TH AVENUE, PROCEED STRAIGHT AND TURNN RIGHT INTO 3RD STREET, PROCEED STRAIGHT AND TURN RIGHT INTO ENSTRA TEMPORARAY ALLOCATED TAXI RANK INTO AT 3RD STREET DROP OFF AND LOAD AND RETURN BACK SAME ROUTE TO SPRINGS MAIN TAXI RANK.
- 7.1.1.1 SPRINGS MAIN TAXI RANK (Origin), EXTENSION 3(KWA THEMA) (Destination) -GPEMM(STA)2222.A6(1001OG1001VH00056027)FROM SPRINGS MAIN TAXI RANK LOAD,TURN RIGHT AT FIRST STREET,TURN RIGHT AT SOUTH MAIN REEF ROAD DROP OFF AND LOAD,TURN LEFT INTO PLANTATION ROAD DROP OFF AND LOAD,TURN RIGHT INTO SPRINGS WEST ROAD DROP OFF AND LOAD,TURN LEFT INTO

TONKMETER ROAD DROP OFF AND LOAD, TURN RIGHT INTO KGASOANE STREET DROP OFF AND LOAD, TURN LEFT INTO MASEBENI STREET DROP OFF AND LOAD, TURN RIGHT INTO SEPTEMBER STREET DROP OFF AND LOAD, TURN LEFT INTO MARULE STREET DROP OFF AND LOAD, TURN RIGHT INTO KGASOANE STREET DROP OFF AND LOAD, TURN LEFT INTO JOE MZAMANE STREET DROP OFF AND LOAD AND RETURN BACK SAME ROUTE TO SPRINGS MAIN TAXI RANK.

- 7.1.1.1 SPRINGS MAIN TAXI RANK (Origin), SELCOURT TAXI RANK (Destination) -GPEMM(STA)2223(1001OG1001VI00056028)FROM SPRINGS MAIN TAXI RANK LOAD, TURN RIGHT AT FIRST STREET, TURN LEFT INTO 5TH AVENUE, TURN RIGHT AT THIRD STREET PROCEED STRAIGHT AND JOIN NIGEL ROAD, DROP OFF AND LOAD, TURN LEFT INTO CHARTERLAND AVENUE, TURN RIGHT INTO SELCOURT TAXI RANK DROP OFF AND LOAD.
- 7.1.1.1 SPRINGS MAIN TAXI RANK (Origin), EXTENSION 2 (KWA THEMA) (Destination) -GPEMM(STA)2222.A4(1001OG1001VF00056025)FROM SPRINGS MAIN TAXI RANK LOAD, TURN RIGHT AT FIRST STREET, TURN RIGHT AT SOUTH MAIN REEF ROAD DROP OFF AND LOAD, TURN LEFT INTO PLANTATION ROAD DROP OFF AND LOAD, TURN RIGHT INTO SPRINGS WEST ROAD DROP OFF AND LOAD, TURN LEFT INTO VLAKFONTEIN ROAD DROP OFF AND LOAD, PROCEED STRAIGHT AND JOIN JOE MZAMANE DRIVE DROP OFF AND LOAD, TURN LEFT INTO SAM NGEMA DRIVE DROP OFF AND LOAD, TURN RIGHT INTO KGASOANE STREET DROP OFF AND LOAD, TURN LEFT INTO SAM NGEMA DRIVE DROP OFF AND LOAD, TURN RIGHT INTO MARULE STREET DROP OFF AND LOAD,TURN LEFT INTO SEPTEMBER STREET DROP OFF AND LOAD, TURN LEFT INTO MASEBENI STREET DROP OFF AND LOAD,TURN RIGHT INTO KGASOANE STREET DROP OFF AND LOAD,TURN LEFT INTO MASEBENI STREET DROP OFF AND LOAD,TURN RIGHT INTO KGASOANE STREET DROP OFF AND LOAD,TURN LEFT INTO TONKMETER ROAD DROP OFF AND LOAD,TURN RIGHT INTO SPRINGS WEST ROAD DROP OFF AND LOAD,TURN LEFT INTO PLANTATION ROAD DROP OFF AND LOAD,TURN RIGHT INTO SOUTH MAIN REEF ROAD,TURN LEFT INTO 1ST STREET,TURN LEFT INTO SPRINGS MAIN TAXI RANK.
- 7.1.1.1 SPRINGS MAIN TAXI RANK (Origin), EXTENSION 2 &4 (KWA THEMA) (Destination) -GPEMM(STA)2222.A5(1001OG1001VG00056026)FROM SPRINGS MAIN TAXI RANK LOAD, TURN RIGHT AT FIRST STREET, TURN RIGHT AT SOUTH MAIN REEF ROAD DROP OFF AND LOAD, TURN LEFT INTO PLANTATION ROAD DROP OFF AND LOAD, TURN RIGHT INTO SPRINGS WEST ROAD DROP OFF AND LOAD, TURN LEFT INTO TONKMETER ROAD DROP OFF AND LOAD, TURN RIGHT INTO RIGHT INTO RIETFONTEIN ROAD DROP OFF AND LOAD, TURN LEFT INTO JOE MZAMANE STREET DROP OFF AND LOAD , TURN LEFT INTO SAM NGEMA DRIVE DROP OFF AND LOAD, TURN LEFT INTO KGASOANE STREET, DROP OFF AND LOAD ,TURN RIGHT INTO MASEBENI STREET DROP OFF AND LOAD, TURN LEFT INTO MOJELA STREET DROP OFF AND LOAD AND RETURN BACK SAME ROUTE TO SPRINGS MAIN TAXI RANK DROP OFF AND LOAD.
- 7.1.1.2 SPRINGS MAIN TAXI RANK (Origin), REST IN PEACE SECTION (KWA THEMA) (Destination) -GPEMM(STA)2222.A2(1001OG1001VD00056023)FROM SPRINGS MAIN TAXI RANK LOAD, TURN RIGHT AT FIRST STREET, TURN RIGHT AT SOUTH MAIN REEF ROAD DROP OFF AND LOAD, TURN LEFT INTO PLANTATION ROAD DROP OFF AND LOAD, TURN RIGHT INTO SPRINGS WEST ROAD DROP OFF AND LOAD, TURN LEFT INTO VLAKFONTEIN ROAD DROP OFF AND LOAD, PROCEED STRAIGHT AND JOIN JOE MZAMANE DRIVE DROP OFF AND LOAD. TURN RIGHT INTO KGASOANE STREET DROP OFF AND LOAD, TURN LEFT INTO MOTLAPING STREET DROP OFF AND LOAD, TURN RIGHT INTO HUMA STREET DROP OFF AND LOAD, TURN LEFT INTO MARULE STREET DROP OFF AND LOAD, TURN RIGHT INTO BLOSSE STREET DROP OFF AND LOAD, TURN LEFT INTO RAMPELE STREET DROP OFF AND LOAD, TURN RIGHT INTO THEM AROAD DROP OFF AND LOAD, PROCEED STRAIGHT AND TURN RIGHT INTO NKOSI STREET DROP OFF AND LOAD, TURN LEFT INTO JOB MASEKO STREET DROP OFF AND LOAD, TURN RIGHT INTO THEMA ROAD DROP OFF AND LOAD, TURN RIGHT INTO SPRINGS WEST ROAD R554(WITPOORT) DROP OFF AND LOAD, PROCEED STRAIGHT AND TURN LEFT INTO 2ND STREET DROP OFF AND LOAD, TURN LEFT INTO 2ND AVENUE DROP OFF AND LOAD, TURN RIGHT INTO 1ST STREET, TURN LEFT INTO SPRINGS MAIN TAXI RANK DROP OFF AND LOAD.
- 7.1.1.2 SPRINGS MAIN TAXI RANK (Origin), HLALA -BADUZA STREET (KWA THEMA) (Destination) -GPEMM(STA)2222.A3(1001OG1001VE00056024)FROM SPRINGS MAIN TAXI RANK LOAD, TURN RIGHT AT FIRST STREET, TURN RIGHT AT SOUTH MAIN REEF ROAD DROP OFF AND LOAD, PROCEED STRAIGHT AND TURN LEFT INTO INDUSTRY ROAD DROP OFF AND LOAD PROCEED STRAIGHT AND TURN RIGHT INTO WEST ROAD DROP OFF AND LOAD, TURN RIGHT INTO EPSTEIN ROAD DROP OFF AND LOAD, TURN LEFT INTO MEYER DRIVE DROP OFF AND LOAD, TURN RIGHT INTO PRINCE GEORGE STREET DROP OFF AND LOAD, TURN LEFT INTO FALCRUM ROAD DROP OFF AND LOAD, TURN RIGHT INTO SAN SALVADOR AVENUE. DROP OFF AND LOAD, PROCEED STRAIGHT AND TURN RIGHT INTO FALKRUM ROAD DROP OFF AND LOAD, PROCEED STRAIGHT INTO THEMA ROAD DROP OFF AND LOAD, TURN LEFT INTO HABEDI STREET DROP OFF AND LOAD, TURN RIGHT INTO MOHLALA STREET DROP OFF AND LOAD, TURN LEFT INTO BADUZA STREET, TURN LEFT INTO SAM NGEMA DRIVE DROP OFF AND LOAD, TURN RIGHT INTO MONARENG STREET DROP OFF AND LOAD, TURN RIGHT INTO SHABANGU STREET, DROP OFFN AND LOAD, TURN LEFT INTO NYAWENI STREET DROP OFF AND LOAD, TURN LEFT INTO PHOSWAYO STREET DROP OFF AND LOAD, TURN LEFT INTO RAMOTHIBE STREET DROP OFF AND LOAD, TURN LEFT INTO KGASOANE STREET, DROP OFF AND LOAD, TURN RIGHT INTO NCWADI STREET DROP OFF AND LOAD, TURN RIGHT INTO THEMA ROAD DROP OFF AND LOAD, PROCEED STRAIGHT INTO FALCRUM STREET DROP OFF AND LOAD, TURN RIGHT INTO PRINCE GEORGE STREET DROP OFF AND LOAD. TURN LEFT INTO MEYER DRIVE DROP OFF AND LOAD. TURN RIGHT INTO OFF ROAD DROP OF AND LOAD, TURN LEFT INTO SPRINGS WEST ROAD DROP OFF AND LOAD, TURN LEFT INTO INDUSTRIA ROAD DROP OFF AND LOAD, TURN LEFT INTO GOLD ROAD DROP OFF AND

LOAD, PROCEED STRAIGHT INTO MAIN AVENUE DROP OFF AND LOAD, TURN RIGHT INTO SOUTH MAIN REEF ROAD DROP OFF AND LOAD, T URN LEFT INTO 1ST STREET DROP OFF AND LOAD, TURN LEFT INTO SPRINGS MAIN TAXI RANK.

1) AOGPGP0125512 2) I PHASHA 8211075436084 0	3) 25 EDELVALK CRESCENT, BIRCH ACRES, KEMPTON PARK, 1618 KEMPTON PARK TAXI ASSOCIATION
<ol> <li>4) not available New OL</li> <li>6)</li> </ol>	5) 1 x 15 (Seating) Gazette Number: EKU - New App 31 (10 Sep 2018)

7.1.) Proposed List of Routes

7.1.1.) Minibus taxi-type service

- 7.1.1.1. KEMPTON PARK MAIN TAXI RANK (Origin), PHOMOLONG TAXI RANK (Destination) -GPEMMKPTA1406(1001N71001MS00054678)KEMPTON PARK MAIN TAXI RANK LOAD TURN LEFT INTO PRETORIA ROAD PROCEED STRAIGHT AND TURN RIGHT INTO C.R. SWART DRIVE, TO JOIN ZUURFONTEIN ROAD ALONG THE ROUTE DROP OFF AND LOAD PROCEED STRAIGHT TO ANDREW MAPHETO ALONG THE ROUTE DROP OFF AND LOAD ,TURN LEFT INTO S.M. SONGO ROAD DROP OFF AND LOAD ALONG THE ROUTE , TURN LEFT INTO MADUNA DRIVE , TURN RIGHT INTO EDWARD AVENUE TURN LEFT TO PHOMOLONG TAXI RANK RETURN BACK TURN RIGHT INOT EDWARD ROAD TURN RIGHT INTO MADUNA, TURN LEFT INTO S.M.SONGO ,TURN RIGHT INTO ANDREW MAPHETHO TO KEMPTON PARK MAIN TAXI RANK.
- 7.1.1.2. TEMBISA HOSPITAL TAXI RANK(MAIN LINE) (Origin), CROYDON TAXI RANK (Destination) -GPEMMKPTA1418(1001SE1001TQ00054676)FROM TEMBISA HOSPITAL LOAD TURN RIGHT INTO SAMORA MARCHEL TURN RIGHT INTO REVEREND NAMANI (3 OPTIONS) MAINLINE, STRAIGHT LINE & RABASOTHO LINE TURN LEFT, OR RIGHT OR STRAIGHT INTO ANDREW MAPHETHO DRIVE PROCEED AND JOIN ZUURFONTEIN ROAD TO JOIN ISANDO ROAD TURN RIGHT INTO BRABAZON INTO CROYDON TAXI RANK DDROP OFF AND LOAD AND RETURN SAME ROUTE TO TEMBISA HOSPITAL TAXI RANK.
- 7.1.1.3. KEMPTON PARK HOLDING AREA TEMPORARY ALLOCATED TAXI RANK (Origin), GERMISTON MAIN TAXI RANK (Destination) GPEMMKPTA1407(1001TJ1001MM00054677)kempKEMPTON PARK HOLDING AREA TEMPORARY ALLOCATED TAXI RANK LOAD TURN RIGHT INTO PRETOTRIA ROAD PROCEED STRAIGHT TO JOIN YORK STREET PROCEED STRAIGHT TO JET PARK ROAD DROP OFF AND LOAD ALONG THE ROUTE TURN RIGHT INTO NORTH REEF, TURN LEFT INTO KRAFT STREET PROCEED STRAIGHT TUR LEFT TO ACACIA STREET PROCEED STRAIGHT TO HOMESTEAD STREET TURN RIGHT INTO MAIN REEF ROAD DROP OFF AND LOAD ALONG THE ROUTE TURN LOAD ALONG THE ROUTE TURN LEFT INTO STANLEY STREET DROP OFF AND LOAD ALONG THE ROUTE TURN LEFT INTO STANLEY STREET DROP OFF AND LOAD ALONG THE ROUTE TURN LEFT INTO STANLEY STREET DROP OFF AND LOAD ALONG THE ROUTE TURN RIGHT INTO KESWICK ROAD PROCEED STRAIGHT TO JOIN VICTORIA ROAD TURN LEFT INTO JACK STREET PROCEED STRAIGHT TO PARK, TURN RIGHT INTO RAILWAY STREET TURN LEFT INTO PLANTATION ROAD TURN RIGHT INTO THE GERMISTON MAIN TAXI RANK.
- 7.1.1.4. KEMPTON PARK MAIN TAXI RANK (Origin), TEMBISA HOSPITAL TAXI RANK(MAIN LINE) (Destination) -GPEMMKPTA1402A1(1001N71001SE00054660)FROM KEMPTON PARK MAIN TAXI RANK LOAD, INTO KRAAYENBRINK STREET, TURN LEFT INTO PRETORIA ROAD, PROCEED ALONG THE ROUTE DROP OFF AND LOAD, PROCEED STRAIGHT AND TURN LEFT INTO TEMBISA NEW ROAD ALONG THE ROUTE DROP OFF AND LOAD, PROCEED AND JOIN RUTH FIRST DROP OFF AND LOAD, TURN RIGHT INTO ZEPH MOTHOPENG ALONG THE ROUTE DROP OFF AND LOAD, PROCEED AND JOIN GRIFFITHS MXENGE STREET DROP OFF AND LOAD, PROCEED AND JOIN GRIFFITHS MXENGE STREET DROP OFF AND LOAD, PROCEED AND TURN RIGHT INTO FLINT MAZIBUKO STREET DROP OFF AND LOAD, PROCEED INTO TEMBISA HOSPITAL TAXI RANK AT CORNER FLINT MAZIBUKO STREET DROP OFF AND LOAD.

RETURN ROUTE : FROM TEMBISA HOSPITAL TAXI RANK AT CORNER FLINT MAZIBUKO AND SAMORA MACHEL STREET, JOIN SAMORA MACHEL, TURN RIGHT INTO REV RTJ NAMANE STREET ALONG THE ROUTE DROP OFF AND LOAD, RETURN BACK THE SAME ROUTE TO KEMPTON PARK MAIN TAXI RANK.

- 7.1.1.5. KEMPTON PARK MAIN TAXI RANK (Origin), RABIE RIDGE TAXI RANK (Destination) -GPEMMKPTA1401(1001N71001TI00054669)FROM KEMPTON PARK MAIN TAXI RANK LOAD, TURN LEFT INTO PRETORIA ROAD PROCEED AND TURN LEFT INTO C.R SWART, PROCEED STRAIGHT AND JOIN ZUURFONTEIN ROAD ALONG THE ROUTE DROP OFF AND LOAD, PROCEED STRAIGHT AND TURN LEFT INTO MODDERFONTEIN ROAD DROP OFF, PROCEED AND TURN RIGHT INTO RIETDUIKER ROAD DROP OFF, TURN LEFT KRAAI STREET DROP OFF, TURN LEFT INTO RABIE RIDGE TAXI RANK, DROP OFF AND LOAD RETURN BACK THE SAME ROUTE TO KEMPTON PARK MAIN TAXI RANK.
- 7.1.1.6. KEMPTON PARK MAIN TAXI RANK (Origin), TEMBISA HOSPITAL TAXI RANK(MAIN LINE) (Destination) -GPEMMKPTA1402(1001N71001SE00054670)FROM KEMPTON PARK MAIN TAXI RANK LOAD, TURN LEFT INTO PRETORIA ROAD PROCEED AND TURN LEFT INTO C.R SWART, PROCEED STRAIGHT AND JOIN ZUURFONTEIN ROAD ALONG THE ROUTE DROP OFF AND LOAD, PROCEED STRAIGHT AND JOIN ANDREW MAPHETHU DRIVE

DROP OFF AND LOAD, PROCEED ON ANDREW MAPHETHU ALONG THE ROUTE PASS THE FOLLOWING PLACES: MTHAMBEKA, SANGWENI, THITENG, LEKANENG, MPHO, ISIVANA, ISIZIBA, ENDULWENI ALONG THE ROUTE DROP OFF AND LOAD, PROCEED AND TURN RIGHT INTO HLAHLANDLELA STREET DROP OFF, PROCEED AND TURN RIGHT INTO SAM MOLELE STREET DROP OFF, PROCEED AND TURN RIGHT INTO BRIAN MAZIBUKO DRIVE DROP OFF, PROCEED STRAIGHT UNTIL T-JUNCTION TURN RIGHT INTO REV RTJ NAMANE DRIVE DROP OFF AND LOAD, PROCEED TURN LEFT INTO RUTH FIRST STREET DROP OFF AND LOAD, PROCEED TURN RIGHT INTO ZEPH MOTHOPENG STREET DROP OFF AND LOAD, PROCEED AND JOIN GRIFFITHS MXENGE STREET DROP OFF AND LOAD, PROCEED AND TURN RIGHT INTO FLINT MAZIBUKO STREET DROP OFF AND LOAD, PROCEED INTO TEMBISA HOSPITAL TAXI RANK AT CORNER FLINT MAZIBUKO STREET AND SAMORA MACHEL STREET DROP OFF AND LOAD. IN RETURN: FROM TEMBISA HOSPITAL TAXI RANK AT CORNER FLINT MAZIBUKO AND SAMORA MACHEL STREET, TURN RIGHT INTO REV RTJ NAMANE AND RETURN BACK THE SAME ROUTE TO KEMPTON PARK MAIN TAXI RANK.

- 7.1.1.7. KEMPTON PARK MAIN TAXI RANK (Origin), MIDRAND MAIN TAXI RANK (Destination) -GPEMMKPTA1411(1001N71001KO10054671)FROM KEMPTON PARK MAIN TAXI RANK LOAWD TURN RIGHT INTO KRAAYENBRINK TURN LEFT INTO PRETORIA OLD TURN LEFT INTO C.R.SWART PROCEED STRAIGHT IN TO ZUURFONTEIN TURN LEFT INTO ALLANDALE ROAD TURN RIGHT INTO R101 TURN LEFT INTO SUTTIE ROAD PROCEED STRAGHT TO JOIN JAMES STREET TURN RIGHT INTO OLD PRETORIA ROAD DROP OFF AND LOAQD PROCEED STRAIGHT AND TURN RIGHT INTO SOUTH STREET AND TURN LEFT INTO MARKET STREET TO MIDRAND TAXI RANK RETURN BACK SAME ROUTE.
- 7.1.1.8. TEMBISA HOSPITAL TAXI RANK(MAIN LINE) (Origin), SPARTAN INDUSTRIAL AREA CORNER FITTER AND GREEN ROAD (Destination) - GPEMMKPTA1408(1001SE1001TL00054672)FROM TEMBISA HOSPITAL LOAD TURN RIGHT INTO SAMORA MARCHEL TURN RIGHT INTO REVEREND NAMANI (3 OPTIONS) MAINLINE, STRAGHT LINE & RABASOTHO LINE TURN LEFT AND RIGHT INTO ANDREW MAPHETHO DRIVE PROCEED AND JOIN ZUURFONTEIN ROAD TURN RIGHT INTO PLEIN STREET DROP OF AND LOAD TURN LEFT INTO LOVATO STREET TURN RIGHT INTO FOREMAN DROP OFF AND LOAD TURN LEFT INTO VUURSLAG STREET DROP OFF AND LOAD BACK INTO FOREMAN PROCEED UNTIL JOIN PLEIN ROAD DROP OFF AND LOAD TURN RIGHT INTO CHESTNUT STREET DROP OFF AND LOAD OR PROCEED TO NEWTON STREET DROP OFF AND LOAD OR TURN INTO KELVIN ROAD DROP OFF AND LOADS TO JOIN CORNER FITTER ROAD AND CHESTNUT DROP OFF AND LOAD.
- 7.1.1.9. TEMBISA HOSPITAL TAXI RANK(MAIN LINE) (Origin), ELANDSFONTEIN TEMPORARY ALLOCATED TAXI RANK (Destination) - GPEMMKPTA1415(1001SE1001TO00054673)FROM TEMBISA HOSPITAL LOAD TURN RIGHT INTO SAMORA MARCHEL TURN RIGHT INTO REVEREND NAMANI (3 OPTIONS) MAINLINE, STRAGHT LINE & RABASOTHO LINE TURN LEFT, OR RIGHT OR STRAIGHT INTO ANDREW MAPHETHO DRIVE PROCEED AND JOIN ZUURFONTEIN ROAD TO JOIN ISANDO ROAD PROCEED STRAIGHT DROP OFF AND LOAD TURN LEFT INTO DIESEL STREET TURN RIGHT INTO HATTINGH STREET PROCEED STRAIGHT INTO PROCEED STRAIGHT INTO CORNER KRAFT AND AMBER STREET ALONG THE ROUTE DROP OFF AND LOAD AND RETURN SAME ROUTE.
- 7.1.1.1 TEMBISA HOSPITAL TAXI RANK(MAIN LINE) (Origin), CROYDON TAXI RANK (Destination) -GPEMMKPTA1418A1(1001SE1001TQ00054674)FROM TEMBISA HOSPITAL LOAD TURN RIGHT INTO SAMORA MARCHEL TURN RIGHT INTO REVEREND NAMANI (3 OPTIONS) MAINLINE, STRAGHT LINE & RABASOTHO LINE TURN LEFT,OR TURN RIGHT OR PROCEED STRAIGHT INTO ANDREW MAPHETHO DRIVE PROCEED AND JOIN ZUURFONTEIN ROAD TO JOIN ISANDO ROAD TURN RIGHT INTO SERENA STREET DROP OFF AND LOAD ALONG THE ROUTE,TURN RIGHT INTO JACOB LOOTS PROCEED STRAIGHT INTO MAJOR MILLER, MAKE A U-TURN RETURN SAME ROUTE TILL TURN RIGHT INTO ISANDO ROAD TURN RIGHT INTO BRABAZON TO JOIN CROYDON TAXI RANK DROP OFF AND LOAD AND RETURN BACK SAME ROUTE TO TEMBISA HOSPITAL TAXI RANK.
- 7.1.1.1 TEMBISA HOSPITAL TAXI RANK(MAIN LINE) (Origin), ISANDO CROWN CORK TAXI RANK (Destination) -GPEMMKPTA1409(1001SE1001TM00054675)FROM TEMBISA HOSPITAL LOAD TURN RIGHT INTO SAMORA MARCHEL TURN RIGHT INTO REVEREND NAMANI (3 OPTIONS) MAINLINE, STRAIGHT LINE & RABASOTHO LINE TURN LEFT, OR RIGHT OR STRAIGHT INTO ANDREW MAPHETHO DRIVE PROCEED AND JOIN ZUURFONTEIN ROAD TO JOIN ISANDO ROAD TURN LEFT INTO BREWERY STREET TURN RIGHT INTO MONTEER STREET DROP OFF AND LOAD TURN RIGHT INTO FONDARY ROAD DROP OFF AND LOAD TO CROWNCORK ISANDO TAXI RANK AND RETURN BACK SAME ROUTE.
- 7.1.1.1 KEMPTON PARK HOLDING AREA TEMPORARY ALLOCATED TAXI RANK (Origin), Witbank (Witbank) (Destination) -GPEMMKPTA1410INP(1001TJ8203FF10178431)FROM KEMPTON PARK HOLDING AREA TURN RIGHT TO CENTRAL AVENUE TRAIGHT TO JOIN R21 AND PROCEED STRAIGHT TURN RIGHT TO JOIN M87 PROCEED STRAIGHT TO TURN RIGHT TO R50 TURN LEFT TO BAPSFONTEIN R25 PROCEED TO BRONKHORSPRUIT TURN RIGHT TO JOIN N4 HIGHWAY, PROCEED AND JOIN MAIN STREET, PROCEED STRAIGHT TO WITBANK TAXI RANK AND RETURN TO THE SAME ROUTE. B.FROM KEMPTON PARK HOLDING AREA TURN RIGHT TO CENTRAL AVENUE STRAIGHT TO JOIN R21 TURN BURNET TO JOIN AT AS BOAD TURN LEFT TO JOIN N12 TURN WAY PROCEED STRAIGHT TO JOIN R21 TURN

RIGHT TO JOIN ATLAS ROAD TURN LEFT TO JOIN N12 TURN HIGH WAY PROCEED STRAIGHT TO WITBANK TAXI RANK AND

RETURN TO THE SAME.

- 7.1.1.1 KEMPTON PARK MAIN TAXI RANK (Origin), Moletlane Village (Lepelle-Nkumpi Rural) (Destination) -GPEMMKPTA1412A(1001N7520AKX10184123)FROM KEMPTON PARK HOLDING AREA TURN RIGHT TO CENTRAL AVENUE
  - STRAIGHT TO JOIN R21PROCEED STRAIGHT TURN OFF TO JOIN N1 HIGHWAY PROCEED STRAIGHT TURN RIGHT TO SETLERS ROAD TURN LEFT TO CRECY R516 TURN LEFT TO RPEDTAN R516 PROCEED STRAIGHT TO MOLETLANE VILLAGE DISCO RANK AND PROCEED
- 7.1.1.1 KEMPTON PARK HOLDING AREA TEMPORARY ALLOCATED TAXI RANK (Origin), Witbank (Witbank) (Destination) -GPEMMKPTA1410A1INP(1001TJ8203FF10184570) FROM KEMPTON PARK HOLDING AREA TURN RIGHT TO CENTRAL AVENUE STRAIGHT TO JOIN R21 TURN RIGHT TO JOIN ATLAS ROAD TURN LEFT TO JOIN N12, PROCEED AND OFFRAMP INTO R555, TURN RIGHT INTO MAIN STREET AND PROCEED STRAIGHT TO WITBANK TAXI RANK AND RETURN TO THE SAME.
- 7.1.1.1 KEMPTON PARK HOLDING AREA TEMPORARY ALLOCATED TAXI RANK (Origin), Kwamhlanga (Kwamahlanga) (Destination) GPEMMKPTA1419INP(1001TJ8201D610184571)

FROM KEMPTON PARK HOLDING AREA TURN RIGHT TO CENTRAL AVENUE STRAIGHT TO JOIN R21 PROCEED STRAIGHT TURN RIGHT TO M87 PROCEED STRAIGHT TURN RIGHT R50 BAPSFONTEIN TURN LEFT TO R568 TURN RIGHT TO JOIN ATLAS ROAD TURN LEFT TO JOIN N25 PROCEED STRAIGHT TURN LEFT TO R568 EKANDUSTRIA PROCEED STRAIGHT TO KWA-MHLANGA TURN RIGHT TO JOIN MOLOTO ROAD PROCEED STRAIGHT TO SIYABUSWA TAXI RANK RETURN THE SAME ROUTE.

- 7.1.1.1 KEMPTON PARK HOLDING AREA TEMPORARY ALLOCATED TAXI RANK (Origin), Kwamhlanga NU (Kwamahlanga) (Destination) - GPEMMNKPTA1420INP(1001TJ8201D510184572)FROM KEMPTON PARK HOLDING AREA TURN RIGHT TO CENTRAL AVENUE STRAIGHT TO JOIN R21 PROCEED STRAIGHT TURN RIGHT TO JOIN N1 HIGHWAY PROCEED STRAIGHT TURN RIGHT TO ZAMBESI DRIVE AND TURN LEFT TO JOIN MOLOTO ROAD AND PROCEED STRAIGHT TO KWA-MHLANGA TAXI RANK AND RETURN THE SAME ROUTE.
- 7.1.1.1 KEMPTON PARK HOLDING AREA TEMPORARY ALLOCATED TAXI RANK (Origin), Lebowakgomo (Lepelle-Nkumpi Rural) (Destination) - GPEMMKPTA1421INP(1001TJ52097V10184573)FROM KEMPTON PARK HOLDING AREA TURN RIGHT TO CENTRAL AVENUE STRAIGHT TO JOIN R21 PROCEED STRAIGHT TURN RIGHT TO M87 PROCEED STRAIGHT AND TURN RIGHT TO R50 BAPSFONTEIN TURN LEFT R25 PROCEED STRAIGHT TURN LEFT TO R568 ENKANDUSTRIA PROCEED STRAIGHT TO KWA-MHLANGA TURN RIGHT TO JOIN MOLOTO ROAD PROCEED STRAIGHT TO MARBLE HULL TURN LEFT YO R518 PROCEED STRAIGHT TO MOLETLANE VILLAGE DISCO RANK, PROCEED STRAIGHT TURN RIGHT TO LEBOWAKGOMO AND STRAIGHT TO PODINGWANE 1&2 AND RETURN TO THE SAME ROUTE.
- 7.1.1.1 KEMPTON PARK HOLDING AREA TEMPORARY ALLOCATED TAXI RANK (Origin), Bushbuckridge (Bushbuckridge Rural) (Destination) GPEMMKPTA1422INP(1001TJ820AMP10184574)FROM KEMPTON PARK HOLDING AREA TURN RIGHT TO CENTRAL AVENUE STRAIGHT TO JOIN R21 PROCEED STRAIGHT TURN RIGHT TO M87 PROCEED STRAIGHT AND TURN RIGHT TO R50 BAPSFONTEIN TURN LEFT R25 PROCEED STRAIGHT TO WITBANK AND PROCEED STRAIGHT TO BRONKHORSPRUIT TURN RIGHT TO JOIN N4 HIGH WAY PROCEED STRAIGHT TO WITBANK AND PROCEED STRAIGHT TO BELFAST PROCEED STRAIGHT TO NELSPRUIT AND TURN LEFT TO R40 STRAIGHT TO HAZEYVIEW AND STRAIGHT TO BUSHBUCKRIDGE PROCEED STRAIGHT TO ACORNHOEK TAXI RANK AND RETURN THE SAME ROUTE.
- 7.1.1.1 KEMPTON PARK HOLDING AREA TEMPORARY ALLOCATED TAXI RANK (Origin), Acomhoek (Bushbuckridge Rural) (Destination) - GPEMMKPTA1423INP(1001TJ8209C110184575)FROM KEMPTON PARK HOLDING AREA TURN RIGHT TO CENTRAL AVENUE STRAIGHT TO JOIN R21 TURN RIGHT ATLAS ROAD AND TURN LEFT TO JOIN N12 HIGHWAY STRAIGHT TO WITBANK AND STRAIGHT TO BELFAST AND TURN LEFT TO R33 AND TURN RIGHT TO R540 DULLSTROOM AND TURN LEFT TO MASHISHI VOORTREKKER STREET TURN RIGHT TO DECLERO STREET AND PROCEED STRAIGHT TO LYDENBURG AND PROCEED STRAIGHT TO R36 OHRIGSTAD TURN RIGHT TO R53 STRAIGHT TO ACORNHOEK TAXI RANK AND RETURN THE SAME ROUTE.
- 7.1.1.2 KEMPTON PARK HOLDING AREA TEMPORARY ALLOCATED TAXI RANK (Origin), PIETERSBURG RSA TAXI RANK

(Destination) - GPEMMKPTA1424INP(1001TJ50022Y10184576)FROM KEMPTON PARK HOLDING AREA TURN RIGHT TO CENTRAL AVENUE STRAIGHT TO JOIN R21, PROCEED STRAIGHT TO MOKOPANE, PROCEED STRAIGHT TO NABOOM SPRUIT AND PROCEED STRAIGHT TO POTGIETERSRUS PROCEED STRAIGHT TO PIETERSBURG PICK N PAY TAXI RANK AND RETURN THE THE SAME ROUTE.

7.1.1.2 KEMPTON PARK MAIN TAXI RANK (Origin), Schoemansdal (Nkomazi Rural) (Destination) -GPEMMKPTA1426INP(1001N78207AA10186167)FROM KEMPTON PARK MAIN TAXI RANK, PRETORIA ROAD TO SCHOEMANSDAL JUNCTION SHOPPING PLAZA TAXI RANK IN MPUMALANGA PROVINCE.

FROM KEMPTON PARK MAIN TAXI RANK PRETORIA ROAD, TURN RIGHT CENTRAL AVE AND JOIN R21 FREE WAY OFF RAMP INTO ATLAS ROAD, PROCEED STRAIGHT AND TURN LEFT INTO N12 WITBANK FREE WAY, PROCEED STRAIGHT INTO N4 MIDDLEBURG TOLL ROUTE PROCEED STRAIGHT AND PASS MACHADO TOLL GATE INTO N4 ROUTE AND PASS NELSPRUIT CBD, CROSS OVER R40 INTO SAMORA MICHEL DRIVE, PROCEED INTO N4 PASS KANYAMAZANE AND MATSULA OFF RAMP INTO KHOMAZI TOLL PLAZA GATE STRAIGHT WITH N4 PASS MALELANA AIR STREET AND DROP OFF PROCEED AND TURN LEFT INTO JEPPES REEF R570, PROCEED STRAIGHT TO SCHOEMANSDAL JUNCTION SHOPPING PLAZA TAXI RANK, DROP OFF AND LOAD AS PER ARRANGEMENT AND RETURN WITH THE SAME ROUTE TO KEMPTON PARK TAXI RANK.

7.1.1.2 KEMPTON PARK MAIN TAXI RANK (Origin), Schoemansdal (Nkomazi Rural) (Destination) -GPEMMKPTA1426-INP(1001N78207AA10186168)FROM KEMPTON PARK MAIN TAXI RANK, PRETORIA ROAD TO SCHOEMANSDAL JUNCTION SHOPPING PLAZA TAXI RANK IN MPUMALANGA PROVINCE.

FROM KEMPTON PARK MAIN TAXI RANK PRETORIA ROAD, TURN RIGHT CENTRAL AVE AND JOIN R21 FREE WAY OFF RAMP INTO ATLAS ROAD, PROCEED STRAIGHT AND TURN LEFT INTO N12 WITBANK FREE WAY, PROCEED STRAIGHT INTO N4 MIDDLEBURG TOLL ROUTE PROCEED STRAIGHT AND PASS MACHADO TOLL GATE INTO N4 ROUTE AND PASS NELSPRUIT CBD, CROSS OVER R40 INTO SAMORA MICHEL DRIVE, PROCEED INTO N4 PASS KANYAMAZANE AND MATSULA OFF RAMP INTO KHOMAZI TOLL PLAZA GATE STRAIGHT WITH N4 PASS MALELANA AIR STREET AND DROP OFF PROCEED AND TURN LEFT INTO JEPPES REEF R570, PROCEED STRAIGHT TO SCHOEMANSDAL JUNCTION SHOPPING PLAZA TAXI RANK, DROP OFF AND LOAD AS PER ARRANGEMENT AND RETURN WITH THE SAME ROUTE TO KEMPTON PARK TAXI RANK.

- 7.1.1.2 KEMPTON PARK HOLDING AREA TEMPORARY ALLOCATED TAXI RANK (Origin), POMONA CORNER HIGH STREET AND THOMAS STREET TEMPORARY ALLOCATED TAXI RANK (Destination) -GPEMMKPTA1410(1001TJ1001TR00054650)FROM KEMPTON PARK HOLDING TEMPORARY ALLOCATED TAXI RANK LOAD TURN RIGHT INTO PRETORIA ROAD TURN LEFT INTO PARK STREET TURN RUGHT LANGENHOVEN STREET TURN LEFT INTO ALBATROS PROCEED STRAIGHT TO POMONA ROAD DROP OFF AND LOAD PROCEED STRAIGHT TO 3RD AVENUE PROCEED STRAIGHT TO ELM ROAD TURN RIGHT INTO GLEN GORIE STREET PROCEED TO BENONI TURN RIGHT INTO QUEENSBERY STREET DROP OFF AND LOAD, PROCEED AND TURN LEFT AT THOMAS DROP OFF AND LOAD TURN RIGHT OR LEFT INTO HIGH ROAD DROP OFF AND LOAD PROCEED ON LEFT ON HIGH ROAD TURN RIGHT INTO GREAT NORTH TURN LEFT INTO POMONA ROAD TO JOIN ALBATROS TURN RIGHT CIPRESS STREET AND TURN LEFT TO JOIN PARK STREET OR TURN RIGHT INTO GLADIATOR AND TURN LEFT TO JOIN PARK TURN RIGHT AT PRETORUIS STREET AND LEFT INTO KEMPTON PARK HOLDING AREA.
- 7.1.1.2 KEMPTON PARK HOLDING AREA TEMPORARY ALLOCATED TAXI RANK (Origin), DAVEYTON SQUARE TAXI RANK (Destination) - GPEMMKPTA1416(1001TJ1001TP00054651)FROM KEMPTON PARK HOLDING AREA TEMPORARY ALLOCATED TAXI RANK LOAD TURN RIGHT INTO PRETORIA ROAD TURN LEFT INTO PARKS ROAD (3 OPTIONS) GLADIATOR, CYPRESS AND LANGENHOVEN TURN RIGHT INTO ALBATROS PROCEED STRAIGHT INTO POMONA ROAD PROCEED TO 3RD AVENUE PROCEED STRAIGHT INTO ELM ROAD PROCEED STRAIGHT INTO BIRCH ROAD TURN LEFT INTO ZESFONTEIN ROAD TURN RIGHT INTO GELDENHUIS ROAD TURN RIGHT INTO KERK STREET TURN LEFT INTO LURIE STREET PROCEED STRAIGHT TO JOIN TURTON PROCEED STRAIGHT TO ESSELEN TURN RIGHT INTO EMBUSWENI TO JOIN DAVEYTON SQUARE TAXI RANK DROP OFF AND LOAD, AND RETURN BACK SAME ROUTE TO ISANDO/CROWN CORK TAXI RANK AT FOUNDARY ROAD.
- 7.1.1.2 KEMPTON PARK HOLDING AREA TEMPORARY ALLOCATED TAXI RANK (Origin), ALEXANDRA (WYNBERG) CORNER 4TH STREET AND NORTH STREET (Destination) - GPEMMKPTA1414(1001TJ1001TT10054652)FROM KEMPTON PARK HOLDING AREA TEMPORARY ALLOCATED TAXI RANK LOAD TURN RIGHT INTO PRETORIA TURN RIGHT INTO PLEIN ST6REET TURN RIGHT INTO ZUURFONTEIN ROAD LEFT INTO PARKLAND ROAD LEFT INTO MODDERFONTEIN PROCEED STRAIGHTDROP OFF AND LOAD RIGHT INTO WORDS WORTH PROCEED TO MAIN ROAD PROCEED STRAIGHT INTO CUNNING ROAD DROP OFF AND LOAD PROCEDE STRAIGHT TURN LEFT INTO WYNBERG/ LONDON ROAD PROCEED STRAIGHT TO ARKWRIGHT TURN RIGHT INTO 3RD STREET TURN L EFT DROP OFF AND LOAD AND TURN RIGHT INTO 4TH STREET PROCEED TO ALEXANDRA (WYNBERG) CORNER 4TH STREET AND NORTH STREET.

## ALTERNATIVE ROUTE:

FROM CUNNING ROAD PROCEED STRAIGHT TO 13TH AVENUE DROP OFFR AND LOAD TURN LEFT INTO ROOSEVELDT DROP OFF ALONG THE ROUTE , TURN RIGHT INTO 1ST AVENUE TURN LEFT INTO 2ND STREET

TURN LEFT AND TURN RIGHT INTO 4TH STREET AT THE TAXI RANK DROP OFF AND LOAD RETURN SAME ROUTE.

- 7.1.1.2 KEMPTON PARK HOLDING AREA TEMPORARY ALLOCATED TAXI RANK (Origin), BRAKPAN TAXI RANK (Destination) GPEMMKPTA1413(1001TJ10010700054653)FROM KEMPTON PARK HOLDING AREA TEMPORARY ALLOCATED TAXI RANK LOAD TURN LEFT INTO PRETORIA ROAD ,TURN RIGHT INTO CENTRAL AVENUE JOIN VOORTREKKER STREET JOIN R21 PROCEED STRAIGHT TO JOIN N2 TURN LEFT INTO N12 PROCEED STRAIGHT TURN RIGHT INTO SNAKE ROAD,TURN LEFT INTO M46 ROAD PROCEED STRAIGHT DROP OFF AND LOAD ALONG THE ROUTE TURN LEFT INTO BRAKPAN ROAD PROCEED STRAIGHT TO STATION ROAD DROP OFF AND LOAD AT BRAKPAN TAXI RANK AND RETURN BACK SAME ROUTE.
- 7.1.1.2 KEMPTON PARK HOLDING AREA TEMPORARY ALLOCATED TAXI RANK (Origin), BOKSBURG DUNSWART TAXI RANK (Destination) - GPEMMKPTA1412(1001TJ1001TN00054654)FROM KEMPTON PARK HOLDING AREA TEMPORARY ALLOCATED TAXI RANK LOAD TURN LEFT INTO PRETORIA ROAD TURN RIGHT INTO CENTRAL AVENUE TO JOIN VOORTREKKER ROAD, JOIN R21 PROCEED STRAIGHT TO JOIN RIETFONTEIN DROP OFF AND LOAD AT EAST RAND MALL PROCEED STRAIGHT AND DROP OFF ALONG THE ROAD TURN LEFT INTO CARSON STREET TO JOIN MAIN REEF ROAD INTO THE DUNSWART TAXI RANK , RETURN ON R21 TURN LEFT INTO GRIFFITHS STREET DROP OFF TURN RIGHT INTO PRETORIA ROAD DROP OFF PROCEED TO YORK STREET PROCEED STRAIGHT TO PRETORIA ROAD TURN LEFT INTO A HOLDING AREA.
- 7.1.1.2 KEMPTON PARK HOLDING AREA TEMPORARY ALLOCATED TAXI RANK (Origin), BOKSBURG DUNSWART TAXI RANK (Destination) - GPEMMKPTA1412A1(1001TJ1001TN00054655)FROM KEMPTON PARK HOLDING AREA TEMPORARY ALLOCATED TAXI RANK LOAD TURN RIGHT INTO PRETORIA ROAD TURN LEFT INTO PARK STREET, TURN RIGHT INTO GLADIATOR STREET/ CYPRESS/ LANGENHOVEN STREET TURN RIGHT INTO ALBATROS STREET DROP OFF AND LOAD ALONG THE ROUTE PROCEED STRAIGHT AND TURN AND RIGHT INTO GREAT NORTH TURN RIGHT INTO ATLAS ROAD DROP OFF AND LOAD PROCEED STRAIGHT AND TURN LEFT AND RIGHT INTO MAIN REEF ROAD INTO DUNSWART DROP OFF AND LOAD.
- 7.1.1.2 KEMPTON PARK HOLDING AREA TEMPORARY ALLOCATED TAXI RANK (Origin), JOHANNESBURG CORNER DE VILLIERS STREET AND CLAIM STREET TEMPORARY ALLOCATED TAXI RANK (Destination) GPEMMKPTA1404A1(1001TJ1001TS10054656)FROM KEMPTON PARK HOLDING AREA TEMPORARY ALLOCATED TAXI RANK LOAD, TURN LEFT INTO PRETORIA ROAD, PROCEED AND TURN RIGHT CENTRAL AVENUE, PROCEED AND JOIN VOORTREKKER ROAD, PROCEED AND TURN RIGHT INTO R21, PROCEED STRAIGHT AND JOIN R24, PROCEED AND JOIN N12, PROCEED AND JOIN BROADWAY ROAD DROP OFF, PROCEED AND JOIN KITCHENER AVENUE DROP OFF, PROCEED AND JOIN BEZEDUINHOUT ROAD DROP OFF, PROCEED AND JOIN COMMISSIONER STREET DROP OFF, AND TURN RIGHT INTO TROYE STREET DROP OFF, PROCEED AND JOIN TWIST STREET DROP OFF, TURN RIGHT INTO NOORD STREET DROP OFF, TURN RIGHT INTO JOHANNESBURG CORNER DE VILLIERS STREET AND CLAIM STREET TEMPORARY ALLOCATED TAXI RANK DROP OFF AND LOAD.

RETURN: FROM JOHANNESBURG CORNER DE VILLIERS STREET AND CLAIM STREET TEMPORARY ALLOCATED TAXI RANK, PROCEED AND INTO CLAIM STREET AND TURN LEFT INTO MARKET STREET, RETURN BACK THE SAME ROUTE UNTIL R24, TURN LEFT INTO BARBARA ROAD, TURN BARBARA ZONE ROAD DROP OFF AND LOAD, PROCEED AND JOIN ANDRE GREYVENSTEIN STREET DROP OFF AND LOAD, TURN LEFT INTO YORK STREET DROP OFF AND LOAD PROCEED AND JOIN PRETORIA ROAD DROP OFF AND LOAD, TURN LEFT INTO KEMPTON PARK HOLDING AREA TEMPORARY ALLOCATED TAXI RANK.

- 7.1.1.3 KEMPTON PARK HOLDING AREA TEMPORARY ALLOCATED TAXI RANK (Origin), IMPALA TEMPORARY ALLOCATED TAXI RANK (Destination) - GPEMMKPTA1405(1001TJ1001TK00054657)FROM KEMPTON PARK HOLDING AREA TEMPORARY ALLOCATED TAXI RANK LOAD, TURN LEFT INTO PRETORIA ROAD, PROCEED AND TURN RIGHT CENTRAL AVENUE, PROCEED AND JOIN VOORTREKKER ROAD, PROCEED AND TURN LEFT TO JOIN R21, PROCEED STRAIGHT AND TURN LEFT AND TURN RIGHT INTO ATLAS ROAD DROP OFF AND LOAD,TURN RIGHT AND PROCEED STRAIGHT AND TURN RIGHT INTO BONAERO DRIVE, TURN RIGHT AND MAKE A U- TURN , DROP OFF AND LOAD AT SAFAIR FACTORY TURN RIGHT AT JMB HERTZOG PROCEED STRAIGHT AND JOIN TEMPEL HOF SOUTH AND TURN RIGHT INTO ALTLAS TURN RIGHT INTO DENEL AVIATION ,TURN RIGHT INTO ATLAS ROAD ,TURN LEFT INTO FINCH ROAD DROP OFF AND LOAD ,TURN RIGHT INTO REIER ROAD DROP OFF AND LOAD, PROCEED TO JOIN MERCURY STREET, TURN RIGHT INTO ATLAS DROP OFF AND LOAD AT IMPALA TEMPORARY ALLOCATED TAXI RANK RETURN BACK TO JOIN ATLAS ROAD,TURN RIGHT AND TURN LEFT INTO GREAT NORTH PROCEED STRAIGHT AND TURN LEFT TO JOIN PARK STREET OR TURN RIGHT INTO GLADIATOR AND TURN RIGHT CIPRESS STREET AND TURN LEFT TO JOIN PARK STREET OR TURN RIGHT INTO GLADIATOR AND TURN LEFT TO JOIN PARK TURN RIGHT AT PRETORUIS STREET AND LEFT INTO KEMPTON PARK HOLDING AREA TEMPORARY ALLOCATED.
- 7.1.1.3 ISANDO CROWN CORK TAXI RANK (Origin), KEMPTON PARK HOLDING AREA TEMPORARY ALLOCATED TAXI RANK (Destination) - GPEMMKPTA1417(1001TM1001TJ00054658)FROM KEMPTON PARK HOLDING AREA TEMPORARY ALLOCATED TAXI RANK LOAD, TURN LEFT INTO PRETORIA ROAD, PROCEED AND TURN RIGHT CENTRAL AVENUE, PROCEED AND JOIN VOORTREKKER ROAD, PROCEED AND TURN RIGHT INTO R21, PROCEED STRAIGHT AND JOIN R24, PROCEED AND JOIN N12, PROCEED AND JOIN BROADWAY ROAD DROP OFF, PROCEED AND JOIN KITCHENER AVENUE DROP OFF, PROCEED AND JOIN BEZEDUINHOUT ROAD DROP 380

OFF, PROCEED AND JOIN COMMISSIONER STREET DROP OFF, AND TURN RIGHT INTO TROYE STREET DROP OFF, PROCEED AND JOIN TWIST STREET DROP OFF, TURN RIGHT INTO NOORD STREET DROP OFF, TURN RIGHT INTO JOHANNESBURG CORNER DE VILLIERS STREET AND CLAIM STREET TEMPORARY ALLOCATED TAXI RANK DROP OFF AND LOAD.

RETURN: FROM JOHANNESBURG CORNER DE VILLIERS STREET AND CLAIM STREET TEMPORARY ALLOCATED TAXI RANK, PROCEED AND INTO CLAIM STREET AND TURN LEFT INTO MARKET STREET,

RETURN BACK THE SAME ROUTE UNTIL R24, TURN LEFT INTO BARBARA ROAD, TURN BARBARA ZONE ROAD DROP OFF AND LOAD, PROCEED AND JOIN ANDRE GREYVENSTEIN STREET DROP OFF AND LOAD, TURN LEFT INTO YORK STREET DROP OFF AND LOAD PROCEED AND JOIN PRETORIA ROAD DROP OFF AND LOAD, TURN LEFT INTO KEMPTON PARK HOLDING AREA TEMPORARY ALLOCATED TAXI RANK.

7.1.1.3 KEMPTON PARK HOLDING AREA TEMPORARY ALLOCATED TAXI RANK (Origin), JOHANNESBURG CORNER DE VILLIERS STREET AND CLAIM STREET TEMPORARY ALLOCATED TAXI RANK (Destination) - GPEMMKPTA1404(1001TJ1001TS10054659)FROM KEMPTON PARK HOLDING AREA TEMPORARY ALLOCATED TAXI RANK LOAD, TURN LEFT INTO PRETORIA ROAD, PROCEED AND TURN RIGHT CENTRAL ROAD, PROCEED AND JOIN VOORTREKKER ROAD, PROCEED AND TURN RIGHT INTO R21, PROCEED AND JOIN N12, PROCEED AND JOIN BROADWAY ROAD DROP OFF, PROCEED AND JOIN KITCHENER AVENUE DROP OFF, PROCEED AND JOIN BEZEDUINHOUT ROAD DROP OFF, PROCEED AND JOIN KITCHENER AVENUE DROP OFF, PROCEED AND TURN RIGHT INTO TROYE STREET DROP OFF, PROCEED AND JOIN TWIST STREET DROP OFF, AND TURN RIGHT INTO TROYE STREET DROP OFF, PROCEED AND JOIN TWIST STREET DROP OFF, TURN RIGHT INTO NOORD STREET DROP OFF, TURN RIGHT INTO JOHANNESBURG CORNER DE VILLIERS STREET AND CLAIM STREET TEMPORARY ALLOCATED TAXI RANK DROP OFF AND LOAD.

IN RETURN: FROM JOHANNESBURG CORNER DE VILLIERS STREET AND CLAIM STREET TEMPORARY ALLOCATED TAXI RANK, PROCEED AND INTO CLAIM STREET AND TURN LEFT INTO MARKET STREET, RETURN BACK THE SAME ROUTE TO KEMPTON PARK HOLDING AREA TEMPORARY ALLOCATED TAXI RANK.

7.1.1.3 KEMPTON PARK MAIN TAXI RANK (Origin), Thohoyandou (Thohayandou) (Destination) -GPEMMKPTA1426-IV(1001N75209HL10186308)VENDA TAXI RANK (MVUSULUDZO) DESCRIPTION: FROM KEMPTON PARK TAXI RANK JOIN PRETORIA ROAD TURN LEFT JOIN R21, TURN RIGHT INTO N1 PROCEED STRAIGHT INTO KRANSKOP TOLL GATE PROCEED STRAIGHT INTO GROBLER STREET TURN LEFT INTO MARKS STREET PROCEED STRAIGHT AND JOIN LANDROS MARE TURN RIGHT INTO N1 PASS BOTLOKWA TAXI RANK DROP OFF AND PROCEED STRAIGHT ON N1 TO MAKHADO TAXI RANK DOP OFF TURN RIGHT AND JOIN R524 TO THOHOYANDOU TURN LEFT INTO MAIN ROAD TURN RIGHT INTO THE DEPARTMENT OF LABOUR TURN LEFT INTO MVUSULUDZO TAXI RANK DROP OFF AND LOAD RETURN BACK THE SAME ROUTE TO OAKMOOR WEST TAXI

 1) AOGPGP0125512 2) LC NHLAPO 6906225328089
 3) 540 TWAL/2

 2
 1432 KATL

 4) not available
 New OL
 5) 1 x 15 (Sea

 6)
 Gazette Numb

 540 TWALA SECTION, KATLEHONG, GERMISTON, 1432 KATLEHONG PEOPLES TAXI ASSOCIATION
 1 x 15 (Seating)
 Gazette Number: EKU - New App 31 (10 Sep 2018)

7.1.) Proposed List of Routes

7.1.1.) Minibus taxi-type service

7.1.1.1. NATALSPRUIT HOSPITAL TAXI RANK IN KATLEHONG (Origin), DUDUZA BLUEGUM VIEW TEMPORARY ALLOCATED TAXI RANK (Destination) - GPEMM(KAPTA)1317(10010F10010800137829)FROM NATALSPRUIT HOSPITAL TAXI RANK LOAD, TURN LEFT INTO HOSPITAL ROAD, AND TURN RIGHT INTO SONTONGA ROAD, TURN LEFT INTO THUTONG STREET, TURN LEFT INTO BIERMAN ROAD, PROCEED STRAIGHT AND JOIN SEFOLO STREET, AND PROCEED STRAIGHT AND RIGHT INTO MOKGAKO STREET, TURN LEFT INTO M.C. BOTHA STREET DROP OFF AND LOAD AT LESEDI SHOPPING CENTRE AND TURN RIGHT INTO BARRY MARAIS ROAD, TURN RIGHT INTO GOLD SPOT TEMPORARY ALLOCATED TAXI RANK DROP OFF AND LOAD, TURN LEFT INTO BARRY MARAIS ROAD, TURN RIGHT INTO R103 PROCEED STRAIGHT AND TURN RIGHT INTO DIANA ROAD, PROCEED AND TURN RIGHT INTO R550 ALBERTON ROAD,TURN LEFT INTO SONNERSTRAAL STREET,INTO DUDUZA BLUE GUM VIEW TEMPORARY ALLOCATED TAXI RANK DROP OFF AND LOAD AND RETURN BACK SAME ROUTE TO NATALSPRUIT HOSPITAL TAXI RANK.

## 7.1.1.2. KATLEHONG KAPTA TAXI RANK (Origin), SPRINGS MAIN TAXI RANK (Destination) -

GPEMM(KAPTA)1312(1001OF1001OG00137832)FROM NATALSPRUIT HOSPITAL TAXI RANK LOAD, TURN INTO KGOTSO STREET PROCEED STRAIGHT INTO MASAKHANE STREET,,PROCEED STRAIGHT INTO BLACK REEF ROAD,TURN LEFT INTO NEDERVEEN ROAD,TURN LEFT INTO HEIDELBERG ROAD,TURN LEFT INTO VAN DYK ROAD DROP OFF AND LOAD,PROCEED STRAIGHT INTO NORTH BOUNDARY ROAD DROP OFF AND LOAD,PROCEED STRAIGHT INTO BRAKPAN ROAD DROP OFF AND LOAD,PROCEED STRAIGHT INTO CARNIVAL CITY TAXI RANK DROP OFF AND LOAD,PROCEED STRAIGHT AND JOIN SPRINGS ROAD,TURN LEFT INTO

INDUSTRIA STREET,TURN RIGHT INTO SOUTH MAIN REEF ROAD,TURN LEFT INTO 1ST STREET,INTO SPRINGS MAIN TAXI RANK DROP OFF AND LOAD AND RETURN BACK SAME ROUTE TO NATALSPRUIT HOSPITAL TAXI RANK.

- 7.1.1.3. KATLEHONG KAPTA TAXI RANK (Origin), MAJOLA TAXI RANK(KWA THEMA) (Destination) -GPEMM(KAPTA)1312A1(1001OF1000OL00137837)FROM NATALSPRUIT HOSPITAL TAXI RANK LOAD, TURN INTO KGOTSO STREET PROCEED STRAIGHT INTO MASAKHANE STREET,,PROCEED STRAIGHT INTO BLACK REEF ROAD,TURN LEFT INTO NEDERVEEN ROAD,TURN LEFT INTO HEIDELBERG ROAD,TURN LEFT INTO VAN DYK ROAD DROP OFF AND LOAD,PROCEED STRAIGHT INTO NORTH BOUNDARY ROAD DROP OFF AND LOAD,PROCEED STRAIGHT INTO BRAKPAN ROAD DROP OFF AND LOAD,PROCEED STRAIGHT AND JOIN SPRINGS ROAD,TURN RIGHT INTO KWA THEMA ROAD,PROCEED STRAIGHT INTO MAJOLA TAXI RANK DROP OFF AND LOAD AND RETURN BACK SAME ROUTE TO NATALSPRUIT HOSPITAL TAXI RANK.
- 7.1.1.4. NATALSPRUIT HOSPITAL TAXI RANK IN KATLEHONG (Origin), MAIN REEF (Primrose) (Destination) -GPEMM(KAPTA)1311(1001OF136FX700137842)FROM NATALSPRUIT HOSPITAL TAXI RANK LOAD, TURN LEFT INTO KGOTSO STREET, PROCEED STRAIGHT INTO MASAKHANE STREET PROCEED STRAIGHT INTO BLACK REEF ROAD,PROCEED STRAIGHT INTO WITS RIFLES DRIVE,PROCEED STRAIGHT INTO RUSSEL ROAD,TURN LEFT INTO RAND AIRPORT ROAD DROP OFF AND LOAD,TURN RIGHT INTO POWER STREET DROP OFF AND LOAD,TURN LEFT INTO LAKE ROAD DROP OFF AND LOAD,PROCEED STRAIGHT INTO REFINERY ROAD,TURN LEFT INTO BARLOW STREET,DROP OFF AND LOAD,PROCEED STRAIGHT INTO NASMITH AVENUE DROP OFF AND LOAD,PROCEED STRAIGHT INTO JUPITER STREET, TURN RIGHT INTO LOWER GERMISTON ROAD DROP OFF AND LOAD,TURN LEFT INTO MAIN REEF ROAD DROP OFF AND LOAD,TURN RIGHT INTO CLEVELAND ROAD DRO OFF ADN LOAD,TURN RIGHT INTO JULES STREET,PROCEED STRAIGHT INTO GELDENHUIS ROAD,PROCEED STRAIGHT INTO CYDONIA ROAD DROP OFF AND LOAD,RETURN BACK SAME ROUTE TO NATALSPSRUIT HOSPITAL TAXI RANK.
- 7.1.1.5. NATALSPRUIT HOSPITAL TAXI RANK IN KATLEHONG (Origin), ZONE 4 KATLEHONG GARDENS (Destination) -GPEMM(KAPTA)1328A5(1001OF134ZYQ00137848)FROM NATALSPRUIT HOSPITAL TAXI RANK LOAD TURN LEFT INTO HOSPITAL STREET, TURN RIGHT INTO MPHIKE STREET THROUGH THE FOLLOWING SECTIONS; HLAHATSI, PHAKE, TSOLO, AROUND KATLEHONG HIGH SCHOOL CIRCLE, DROP AND LOAD, HLONGWANE, MOSELIKI,NDLANZI, MOKOENA. MONISI, RAMOKONOPI WEST, POLICE STATION DROP LOAD, DIKOLE, SILUMAVIEW AND KATLEHONG GARDENS INTO A TEMPORALY ALLOCATED RANK AND RETURN THE SAME ROUTE.
- 7.1.1.6. NATALSPRUIT HOSPITAL TAXI RANK IN KATLEHONG (Origin), ELANDSFONTEIN STATION TAXI RANK (Destination) - GPEMM(KAPTA)1316(1001OF1000IP00137856)FROM NATALSPRUIT HOSPITAL TAXI RANK LOAD, IO KGOTSO STREET, BLACK REEF ROAD, PROCEED THROUGH DINWIDDLE INTO WITS RIFLES DRIVE INTO RUSSEL ROAD INTO LAKE ROAD, PROCEED INTO JOUBERT STREET, TURN LEFT AT PRESIDENT STREET, TURN LEFT INTO JOHAN RISSIK ROAD DROP AND LOAD, JOIN MAY DEE STREET, JOIN SHAMROCK TURN RIGHT INTO PRETORIA ROAD JOIN KRAFT STREET AND TURN LEFRT INTO ELANDSFONTEIN TAXI RANK DROP AND LOAD RETURN THE SAME ROUTE.
- 7.1.1.7. KATLEHONG KAPTA TAXI RANK (Origin), EAST RAND STATION TAXI RANK (Destination) -GPEMM(KAPTA)1319(1001OF10010100137858)FROM NATALSPRUIT HOSPITAL TAXI RANK LOAD, JOIN KGOTSO STREET, JOIN MASAKHANE STREET, PROCEED WITH BLACK REEF ROAD, TURN RIGHT INTO DEKEMA ROAD, JOIN SAREL HATTING DROP AND LOAD, TURN LEFT INTO HIEDELBERG ROAD, TURN LEFT INTO BOKSBURG ROAD, TURN RIGHT INRO BUTCH JANTJIES STREET DROP AND LOAD, TURN LEFT INTO ELSBURG STREET, TURN LEFT INTO LEON FERREIRA STREET AND TURN LEFT INTO EAST RAND TAXI RANK AND RETURN THE SAME ROUTE.
- 7.1.1.8. NATALSPRUIT HOSPITAL TAXI RANK IN KATLEHONG (Origin), PALMRIDGE TEMPORARY ALLOCATED TAXI RANK (Destination) - GPEMM(KAPTA)1328A4(10010F10009X00137862)FROM NATALSPRUIT HOSPITAL TAXI RANK LOAD, TURN LEFT INTO HOSPITAL STREET, TURN RIGHT INTO KGOTSO STREET DROP AND LOAD THROUGH THE FOLLOWING SECTIONS THWALA, NCALA, MAVIMBELA, RADEBE, MNGADI AND BUYAFUTHI HOSTEL, TURN LEFT INTO VENUS STREET, TURN RIGHT INTO MASAKHANE ROAD, JOIN PALMRIDGE ROAD, TURN RIGHT INTO CELTIS STREET AND TURN RIGHT INTO PALMRIDGE TAXI RANK DROP AND LOAD AND RETURN THE SAME ROUTE.
- 7.1.1.9. NATALSPRUIT HOSPITAL TAXI RANK IN KATLEHONG (Origin), GERMISTON STATION MAIN TAXI RANK (Destination) - GPEMM(KAPTA)1301(10010F1001N300137880)FROM NATALSPRUIT HOSPITAL TAXI RANK LOAD, TURN LEFT INTO HOSPITAL STREET,TURN LEFT INTO KGOTSO STREET DROP OFF AND LOAD,PROCEED STRAIGHT INTO MASAKHANE STREET DROP OFF AND LOAD,PROCEED STRAIGHT INTO BLACK REEF ROAD, PROCEED STRAIGHT INTO WITS RIFLES DRIVE DROP OFF AND LOAD,PROCEED STRAGHT INTO RUSSEL ROAD DROP OFF AND LOAD,PROCEED STRAIGHT INTO LOAD,PROCEED

STRAIGHT INTO JOUBERT STREET DROP OFF AND LOAD, TURN LEFT INTO MEYER STREET DROP OFF AND LOAD, TURN RIGHT INTO JACK STREET DROP OFF AND LOAD, TURN RIGHT INTO RAILWAY STREET DROP OFF AND LOAD, TURN LEFT INTO PLANTATION ROAD DROP OFF INTO GERMISTON STATION TAXI RANK DROP OFF AND LOAD.

RETURN ROUTE: FROM THE TAXI RANK TURN RIGHT INTO PLANTATION ROAD, TURN RIGHT INTO RAND ROAD, TURN LEFT INTO PARK ROAD, TURN LEFT INTO VICTORIA STREET, TURN RIGHT INTO GEORGE STREET, TURN LEFT INTO JOUBERT STREET AND RETURN BACK SAME ROUTE TO NATALSPRUIT HOSPITAL TAXI RANK.

ALTERNATIVE RETURN ROUTE: FROM THE TAXI RANK TURN RIGHT INTO PLANTATION ROAD, TURN LEFT INTO RAILWAY STREET, TURN RIGHT INTO OOSTHUIZEN STREET OR LINTON JONES STREET, PROCEED STRAIGHT AND JOIN POWER STREET, TURN LEFT INTO JOUBERT STREET AND RETURN BACK SAME ROUTE TO NATALSPRUIT HOSPITAL TAXI RANK.

- 7.1.1.1 KATLEHONG KAPTA TAXI RANK (Origin), MASAKHANE (Katlehong & Tokoza) (Destination) -GPEMM(KAPTA)1328(1001OF1352C100137887)FROM NATALSPRUIT HOSPITAL TAXI RANK LOAD, TURN LEFT INTO HOSPITAL STREET, TURN RIGHT INTO MASAKHANE ROAD DROP AND LOAD THROUGH THE FOLLOWING SECTIONS; THWALA, NGEMA, GOBA, NCALA, MAVIMBELA, ZUMA, RADEBE, SALI AND MNGADI AND PROCEED TO KWESINE TEMPORALY ALLOCATED RANK AND RETURN SAME ROUTE
- 7.1.1.1 NATALSPRUIT HOSPITAL TAXI RANK IN KATLEHONG (Origin), ZONE 7 / SILUMA TEMP. ALLOCATED TAXI RANK (Destination) - GPEMM(KAPTA)1328A6(1001OF134ZRN00137889)FROM NATALSPRUIT HOSPITAL TAXI RANK LOAD, TURN LEFT INTO HOSPITAL STREET, TURN RIGHT INTO SONTONGA ROAD DROP LOAD THROUGH THE FOLLOWING SECTIONS; MOTSAMAI, MOPEDI, PHAKE, PHOKO, PHADIMA, MOSELIKI, MOFOKENG, MOKOENA, MONISE, RAMOKOPI EAST, RAMOKONOPI WEST, DIKOLE, MOLELEKI, AP KHUMALO, SILUMA, KATLEHONG GARDENS, DROP AND LOAD INTO A TEMPORARY ALLOCATED TAXI RANK AND RETURN SAME ROUTE.
- 7.1.1.1 ZONKIZIZWE EXTENTION 2 (SUNRISE) TEMPORARY ALLOCATED TAXI RANK (Origin), GERMISTON STATION MAIN TAXI RANK (Destination) - GPEMM(KAPTA)1304A1(1000B31001N300138073)FROM ZONKIZIZWE EXTENSION 2(SUNRISE) TEMPORARY ALLOCATED TAXI RANK LOAD,PROCEED STRAIGHT INTO KHOTSO STREET,TURN RIGHT INTO MERCURY STREET AND VERNUS STREET DROP OFF AND LOAD,PROCEED STRAIGHT INTO BIERMAN STREET,PROCEED STRAIGHT AND JOIN BRICKFIELD STREET DROP OFF AND LOAD,PROCEED STRAIGHT AND JOIN LEONDALE ROAD DROP OFF AND LOAD,TURN LEFT INTO HEIDELBURG ROAD,TURN LEFT INTO NEDERVEEN ROAD,TURN RIGHT IN TO BLACK REEF ROAD DROP OFF LOAD,TURN RIGHT INTO DEKEMA ROAD DROP OFF AND LOAD,TURN LEFT INTO SHEFFIELD STREET DROP OFF AND LOAD,TURN LEFT INTO GUTHRIE STREET,TURN RIGHT INTO DRUG STREET DROP OFF AND LOAD,TURN LEFT INTO STREET,TURN RIGHT INTO DRUG STREET DROP OFF AND LOAD,TURN LEFT INTO UNTRIE STREET,TURN RIGHT INTO DRUG STREET DROP OFF AND LOAD,TURN LEFT INTO STREET,TURN RIGHT INTO ELSBURG ROAD,PROCEED STRAIGHT INTO SIMON BEKKER STREET DROP OFF AND LOAD,TURN LEFT INTO COLINWADE STREET DROP OFF AND LOAD ALONG THE ROUTE,TURN LEFT INTO LINTON JONES ROAD DROP OFF AND LOAD,TURN LEFT INTO RAILWAY STREET INTO GERMISTON STATION TAXI RANK DROP OFF AND LOAD.

RETURN ROUTE: FROM THE TAXI RANK, TURN LEFT INTO RAILWAY STREET, TURN RIGHT INTO LINTON JONES, TURN RIGHT INTO COLLINWADE STREET, AND RETURN BACK SAME ROUTE TO MOLELEKI EXTENSION 2 TEMPORARY ALLOCATED TAXI RANK.

7.1.1.1 ZONKIZIZWE EXTENTION 2 (SUNRISE) TEMPORARY ALLOCATED TAXI RANK (Origin), GERMISTON STATION MAIN TAXI RANK (Destination) - GPEMM\*KAPTA)1303A1(1000B31001N300138079)FROM ZONKIZIZWE EXTENSION 2(SUNRISE) TEMPORARY ALLOCATED TAXI RANK LOAD,PROCEED STRAIGHT INTO KHOTSO STREET,TURN LEFT INTO MERCURY STREET AND VERNUS STREET DROP OFF AND LOAD,PROCEED STRAIGHT INTO BIERMAN STREET,PROCEED STRAIGHT AND JOIN BRICKFIELD ROAD,PROCEED STRAIGHT AND JOIN LEONDALE ROAD DROP OFF AND LOAD,PROCEED STRAIGHT AND JOIN OSBORN ROAD DROP OFF AND LOAD,TURN RIGHT INTO OLIVIER ROAD,PROCEED STRAIGHT INTO VOORTREKKER STREET,TURN LEFT INTO ELSBURG ROAD DROP OFF AND LOAD,PROCEED STRAIGHT INTO MEYER STREET DROP OFF AND LOAD,TURN RIGHT INTO JACK STREET DROP OFF AND LOAD,PROCEED STRAIGHT AND JOIN PARK,TURN RIGHT INTO RAILWAY STREET TURN LEFT INTO GERMISTON STATION TAXI RANK DROP OFF AND LOAD.

RETURN ROUTE: FROM THE TAXI RANK TURN RIGHT INTO PLANTATION ROAD, TURN LEFT INTO RAILWAY STREET, TURN RIGHT INTO LINTON JONES, TURN LEFT INTO VICTORIA STREET, TURN LEFT INTO ELSBURG AND RETURN BACK THE SAME ROUTE TO KATLEHONG HOSPITAL TAXI RANK.

7.1.1.1 ZONKIZIZWE EXTENTION 2 (SUNRISE) TEMPORARY ALLOCATED TAXI RANK (Origin), GERMISTON STATION MAIN TAXI RANK (Destination) - GPEMM(KAPTA)1307(1000B31001N300138081)FROM ZONKIZIZWE EXTENSION 2 (SUNRISE) KATLEHONG SOUTH LOAD,TURN RIGHT INTO MERCURY STREET DROP OFF AND LOAD CORNER OF VERNUS STREET AND MERCURY STREET,PROCEED STRAIGHT INTO BRICKFIELD STREET,TURN LEFT INTO N3,OFF RAMP INTO M2 EAST,TURN LEFT INTO REFINERY STREET,TURN LEFT INTO SHALAND STREET DROP OFF AND LOAD,RETURN BACK TO REFINERY STREET,TURN LEFT INTO JACK STREET,PROCEED

STRAIGHT INTO PARK STREET, TURN RIGHT INTO RAILWAY STREET, TURN RIGHT INTO PLANTATION STREET INTO GERMISTON STATION TAXI RANK DROP OFF AND LOAD.

RETURN ROUTE: FROM THE TAXI RANK TURN RIGHT INTO PLANTATION ROAD, TURN RIGHT INTO RAND ROAD, TURN LEFT INTO PARK ROAD, PROCEED STRAIGHT INTO JACK STREET, PROCEED STRAIGHT INTO M2 WEST, PROCED STRAIGHT INTO N3 SOUTH AND RETURN BACK SAME ROUTE TO ZONKIZIZWE EXTENSION 2 (SUNRISE)KATLEHONG SOUTH.

- 7.1.1.1 Zonkesizwe (Zonkesizwe) (Origin), Natalspruit Station (Natalspruit Station) (Destination) -GPEMM(KAPTA)1332(1000A21000AL00138085)FROM ZONKIZIZWE EXTENSION 1, 2 AND 3 TAXI RANKS INTO FIRST AVENUE, JOIN CHAT STREET, TURRN RIGHT INTO MERCURY STREET, TURN LEFT INTO VENUS STREET, TURN RIGHT INTO SONTONGA ROAD, TURN RIGHT INTO HOSPITAL STREET TO NATALSPRUIT TAXI RANK DROP AND/ OR PROCEED WITH KGOTSO STREET, TURN LEFT INTO TSHABALALA STREET THROUGH MANDELA SECTION TO A TEMPORALY ALLOCATED TAXI RANK AT NATALSPRUIT STATION WITH INTERMEDIATE PICK UPS AND DROP OFFS AND RETURN SAME ROUTE.
- 7.1.1.1 Sunrise(Katlehong) (Sunrise(Katlehong)) (Origin), JOHANNESBURG METRO MALL TAXI RANK (Destination) -GPEMM(KAPTA)1313A1(1000B31001RW10138093)FROM ZONKIZIZWE EXT.2 TEMPORARY ALLOCATED TAXI RANK(SUNRISE) LOAD, PROCEED STRAIGHT AND JOIN KGOTSO STREET,TURN RIGHT INTO MERCURY STREET DROP OFF AND LOAD CORNER MERCURY AND VERNUS STREET,PROCEED STRAIGHT AND JOIN BRICKFIELD STREET,PROCEED STRAIGHT INTO LEONDALE ROAD,PROCEED STRAIGHT INTO M2 EAST,OFF RAMP INTO RISSIK STREET DROP OFF,TURN LEFT INTO JEPPE STREET,PROCEED STRAIGHT INTO SAUER STREET DROP OFF,TURN LEFT INTO PIM STREET,INTO BREE TAXI RANK DROP OFF AND LOAD.

RETURN ROUTE:FROM BREE TAXI RANK,PROCEED STRAIGHT INTO PIM STREET,TURN LEFT INTO WEST STREET,TURN LEFT INTO BREE STREET,PROCEED STRAIGHT AND TURN LEFT INTO END ,TURN RIGHT INTO ROCKEY STREET,TURN RIGHT INTO SIVE WRIGHT STREET,PROCEED STRAIGHT INTO M2 EAST AND RETURN BACK SAME ROUTE TO SONTONGA MALL TAXI RANK.

- 7.1.1.1 ZONKIZIZWE TAXI RANK (Origin), GERMISTON STATION MAIN TAXI RANK (Destination) -GPEMM(KAPTA)1336(1001OT1001N300138101)FROM ZONKEZIZWE EXTENSION 1,2,3 TAXI RANKS THROUGH THE FOLLOWING STREETS:CHAT STREET, FIRST AVENUE STREET INTO M7(K146), TURN RIGHT INTO MERCURY STREET. PROCEED STRAIGHT TO BRICKFIELD ROAD, LEONDALE ROAD, INTO MEYER STREET AND TURN RIGHT INTO PARK ROAD, TURN RIGHT INTO RAILWAY STREET INTO GERMISTON STATION TAXI RANK DROP OFF AND LOAD AND RETURN BACK SAME ROUTE.
- 7.1.1.1 SPRUITVIEW SHOPPING CENTRE (Origin), Eastgate Mall Rank (Bradford Weg) (Destination) -GPEMM(KAPTA)1315A1(1001US1000HQ00138104)FROM SPRUITVIEW SHOPPING MALL TAXI RANK LOAD,TURN RIGHT INTO MOAGI STREET,TURN RIGHT INTO BRICKFIELD ROAD,PROCEED STRAIGHT INTO LEONDALE ROAD,TURN RIGHT INTO N3 NORTH,PROCEED STRAIGHT AND OFF RAMP INTO VAN BUREN STREET,PROCEED STRAIGHT INTO VAN DE LINDEN ROAD,TURN LEFT INTO SMITH ROAD DROP OFF AND LOAD,TURN RIGHT INTO ANGUS STREET OR TURN LEFT INTO BRADFORD STREET,PROCEED STRAIGHT INTO EAST GATE MALL SHOPPING TAXI RANK DROP OFF AND LOAD RETURN SAME ROUTE UNTIL N3,OFF RAMP INTO LEONDALE ROAD,PROCEED STRAIGHT INTO BRICKFIELD ,TURN RIGHT INTO O.J. SILUMA STREET,TURN RIGHT INTO O.A.D MAGAGULA CRESCENT,U-TURN AND PROCEED TO MAGAGULA,TURN LEFT INTO BRICKFIELD STREET,TURN RIGHT INTO MOAGI STREET INTO SPRUITVIEW SHOPPING MALL TAXI RANK DROP OFF AND LOAD.
- 7.1.1.1 SONTONGA TEMPORARY TAXI RANK (KATLEHONG) CNR. M7 & SONTONGA STR. (Origin), ELS PARK TEMP. ALLOCATEDTAXI RANK (Destination) - GPEMM(KAPTA)1309A1(13502710022U00138108)FROM SONTONGA STREET TEMPORARY ALLOCATED TAXI RANK CORNER M7 AND SONTONGA STREET LOAD, TURN LEFT INTO HOSPITAL STREET, TURN LEFT INTO KGOTSO STREET, PROCEED STRAIGHT INTO MASAKHANE STREET WITH DROP OFFS AND PICK UPS , PROCEED STRAIGHT AND JOIN BLACK REEF ROADTURN LEFT AT NEDERVEEN ROAD DROP OFF AND PICK UP , PROCEED STRAIGHT INTO VAN DYK ROAD , DROP OFF AND PICK UP, TURN LEFT INTO HIEDELBURG ROAD, TURN RIGHT INTO KING FISHER ROAD, TURN RIGHT INTO SUNWARD PARK PICK N' PAY DROP OFF AND LOAD AND RETURN THE SAME ROUTETO NATAL SPRUIT HOSPITAL TAXI RANK.
- 7.1.1.2 NATALSPRUIT HOSPITAL TAXI RANK IN KATLEHONG (Origin), LEONDALE (Spruitview) (Destination) -GPEMM(KAPTA)1328A7(1001L51350ZG00138830)FROM NATALSPRUIT HOSPITAL TAXI RANK LOAD, TURN LEFT INTO HOSPITAL STREET,TURN RIGHT INTO SONTONGA ROAD DROP LOAD THROUGH THE FOLLOWING SECTIONS; MOTSAMAI, MOPEDI, PHAKE, PHOKO, PHADIMA, TURN LEFT INTO VLAKPLAAS ROAD, TURN LEFT INTO BRICKFIELD ROAD, TURN LEFT INTO TSAKA STREET, TURN RIGHT INTO O.A.D. MAGAGULA STREET, PROCEED STRAIGHT WITH MAGAGULA DROP OFF AND LOAD TO SPRUITVIEW GARDENS U-TURN AND TURN LEFT INTO O.P.J. SILUMA DRIVE PROCEED AND JOIN MOAGI STREET, PROCEED STRAIGHT INTO LEONDALE 384

SHOPPING COMPLEX DROP OFF AND LOAD, TURN RIGHT NTO BRICKFIELD ROAD, JOIN LEONDALE ROAD, DROP OFF AND LOAD, TURN RIGHT INTO NOLUTANDO STREET, DROP AND LOAD, PROCEED TO MARBLETON INTO A TEMPORARY ALLOCATED TAXI RANK DROP OFF AND LOAD AND RETURN BACK SAME ROUTE TO KATLEHONG HOSPITAL TAXI RANK.

- 7.1.1.2 NATALSPRUIT HOSPITAL TAXI RANK IN KATLEHONG (Origin), NGUZA (Vosloorus) (Destination) -GPEMM(KAPTA)1328A1(1001L51351CF00138831)FROM NATALSPRUIT HOSPITAL TAXI RANK LOAD, TURN LEFT INTO HOSPITAL STREET, TURN RIGHT INTO SONTONGA STREET, TURN LEFT INTO VLAKPLAAS ROAD DROP OFF AND LOAD, PROCEED STRAIGHT AND JOIN BARRY MARAIS ROAD, TURN LEFT INTO MOKGAKO STREET, TURN LEFT INTO HATTINGH DRIVE, TURN LEFT INTO M.C. BOTHA DRIVE DROP OFF AND LOAD, TURN LEFT INTO SAM SEKOATI STREET DROP OFF AND LOAD, PROCEED STRAIGHT AND TURN LEFT INTO SITHOHIMELA STREET DEROP OFF AND LOAD, TURN RIGHT INTO NGUZA STREET TEMPORARY ALLOCATED TAXI RANK DROP OFF AND LOAD AND RETURN BACK SAME ROUTE TO KATHLEHONG HOSPITAL TAXI RANK.
- 7.1.1.2 Natalspruit hospital (Kgotso Street) (Origin), OAKMORE STATION TAXI RANK (Destination) -GPEMM(KAPTA)1327(1000AH1001K400138832)FROM NATALSPRUIT TAXI RANK INTO KGOTSO STREET JOIN BLACK REEF ROAD, TURN LEFT HEIDELBERG ROAD, TUN RIGHT INTO N3 NORTH FREEWAY, TURN RIGHT INTO N12 FREEWAY, AND TURN LEFT INTO R24 FREEWAY. TURN LEFT INTO BARBARA ROAD, TURN RIGHT INTO BARBAZON ROAD JOIN ANDRE GREYVENSTEIN ROAD, TURN LEFT INTO PREATORIA ROAD PROCEED THROUGH KEMPTON PARK ALONG PRETORIA ROAD M57, TURN LEFT INTO SAM MOLELE DRIVE SOUTH, TURN RIGHT INTO SAM MOLELE DRIVE EAST, TURN RIGHT INTO BRIAN MAZIBUKO DRIVE EAST AND TURN RIGHT INTO OAKMOOR STATION AND RETURN.
- 7.1.1.2 Zonkesizwe (Zonkesizwe) (Origin), Natalspruit Station (Natalspruit Station) (Destination) -GPEMM(KAPTA)1332A1(1000A21000AL00138833)FROM ZONKIZIZWE EXTENSION 1, 2 AND 3 TAXI RANKS INTO FIRST AVENUE, JOIN CHAT STREET, TURRN RIGHT INTO MERCURY STREET, TURN LEFT INTO VENUS STREET, TURN RIGHT INTO SONTONGA ROAD, TURN RIGHT INTO HOSPITAL STREET TO NATALSPRUIT TAXI RANK DROP AND/ OR PROCEED WITH KGOTSO STREET, TURN LEFT INTO TSHABALALA STREET THROUGH MANDELA SECTION TO A TEMPORALY ALLOCATED TAXI RANK AT NATALSPRUIT STATION WITH INTERMEDIATE PICK UPS AND DROP OFFS AND RETURN SAME ROUTE.
- 7.1.1.2 Palmridge (Celtis Street & Palmridge Road) (Origin), JOHANNESBURG METRO MALL TAXI RANK (Destination) -GPEMM(KAPTA)1338(10009X1001RX10138836)FROM PALMRIDGE EXTENTION 6/7 (EMABHODINI) AT CORNER ESONTWENI STREETAND NAMHLANJE STREET, JOIN NAMHLANJE STREET, JOIN CELTIS STREET, TURN RIGHT INTO SONTONGA ROAD, TURN RIGHT INTO M7(K146) TO JOIN N12 NORTH TO STEELDALE. JOIN OLD HEIDELBURG ROAD VIA MARKET INTO M2 WEST. OFF INTO RISSIK ROAD, TURN LEFT INTO JEPPE STREET, TURN RIGHT AT WEST STREET INTO METRO MALL TAXI RANK DROP OFF AND LOAD. (JOINT VENTURE BETWEEN K.A.P.T.A. AND FARADAY TAXI ASSOCIATION). Operated by gata
- 7.1.1.2 PALMRIDGE TEMPORARY ALLOCATED TAXI RANK (Origin), NATALSPRUIT HOSPITAL TAXI RANK IN KATLEHONG (Destination) - GPEMM(KAPTA)1331(10009X1000AH00138837)FROM PALMRIDGE EXTENTION 6/7 (EMABHODINI) AT CORNER ESONTWENI STREETAND NAMHLANJE STREET, JOIN NAMHLANJE STREET, JOIN CELTIS STREET, TURN RIGHT INTO SONTONGA ROAD, TURN LEFT INTO M7 ROAD, TURN RIGHT INTO MPHIKE STREET DROP AND LOAD, VIA RAMOKONOPI WEST POLICE STATION THROUGH THE FOLLOWING SECTIONS: MONISE, MOKOENA, NDLANZI, HLONGWANE, TSOLO AND HLAHATSI DROP AND LOAD, TURN RIGHT INTO KGOTSO STREET, TURN LEFT INTO NATALSPRUIT HOSPITAL TAXI RANK DROP OFFF AND LOAD AND RETURN BACK SAME ROUTE.
- 7.1.1.2 PALMRIDGE TEMPORARY ALLOCATED TAXI RANK (Origin), NATALSPRUIT HOSPITAL TAXI RANK IN KATLEHONG (Destination) - GPEMM(KAPTA)1331A1(1001P21001L500138838)FROM PALMRIDGE EXTENTION 6 AT CORNER UMQANDANE AND SONTONGA TAXI RANK TURN LEFT INTO UMQANDANE STREET, TURN LEFT INTO UDENGE STREET, TURN LEFT INTO UMBULUZI STREET, TURN RIGHT INTO SEFOKOBELEA STREET, TURN LEFT INTO CELTIS STREET, TURN RIGHT INTO COMPRETUM DRIVE, TURN RIGHT INTO CELTIS STREET, TURN LEFT INTO PALMRIDGE ROAD, JOIN MASAKHANE ROAD, TURN LEFT INTO VENUS STREET, TURN RIGHT INTO KGOTSO STREET DROP/LOAD, TURN LEFT INTO NATALSPRUIT HOSPITAL TAXI RANK DROP AND LOAD RETURN SAME ROUTE.
- 7.1.1.2 PALMRIDGE TEMPORARY ALLOCATED TAXI RANK (Origin), HENNIE ALBERTS (Meyersdal) (Destination) -GPEMM(KAPTA)1335(1001P21355GH00138839)FROM PALMRIDGE EXTENSION 1, 2,3,4,5,6,7,8. AND TAXI RANK INTO UMQANDANE STREET, NAMHLANJE STREET, UMBULUZI STREET, CELTIS STREET, COBRETOM STREET, PALMRIDGE ROAD, TURN LEFT INTO M7. JOIN KLIPRIVIER ROAD, TURN RIGHT INTO ANDRIES ROAD, TURN LEFT INTO DEVAAL STREET, JOIN MATHILDA STREET, PROCEED TO HENNIE ALBERTS STREET, CONTINUE TO 385

MEYERSDAL TEMPORARY ALLOCATED TAXI RANK DROP OFF AND LOAD AND RETURN BACK SAME ROUTE .

7.1.1.2 PALMRIDGE TEMPORARY ALLOCATED TAXI RANK (Origin), ALBERTON DU PLESSIS TAXI RANK (Destination) -GPEMM(KAPTA)1334(1001P210010Q00138840)FROM PALMRIDGE EXTENSION 1, 2, 3, 4, 5, 6, 7, AND 8 ANY OTHER NEW DEVELOPMENTS INTO THE FOLLOWING STREETS: UMQANDANE STREET, NAMHLANJE STREET, UMBULUZI STREET, CELTIS STREET, COMBRETUM STREET, PALMRIDGE ROAD, SONTONGA ROAD, TURN LEFT INTO M7 JOIN OLD VEREENIGING ROAD INTO OLD HEIDELBURG ROAD TURN RIGHT INTO RING ROAD WEST, PROCEED AND JOIN RING ROAD EAST, TURN RIGHT INTO DU PLESSIS STREET, TURN LEFT INTO DU PLESSIS TAXI RANK DROP OFF AND LOAD AND RETURN.

(THE OPERATION IS A JOINT VENTURE BETWEEN G.A.T.A. AND KAPTA).

7.1.1.2 SONTONGA TEMPORARY TAXI RANK (KATLEHONG) CNR. M7 & SONTONGA STR. (Origin), GERMISTON STATION MAIN TAXI RANK (Destination) - GPEMM(KAPTA)1301A1(134ZRN1001N300138881)FROM SONTONGA TEMPORARY ALLOCATED TAXI RANK CORNER M7 AND SONTONGA STREET,LOAD,PROCEED STRAIGHT INTO SONTONGA SHOPPING MALL LOAD,PROCEED STRAIGHT INTO KATLEHONG RECREATION CENTRE LOAD ALONG THE ROUTE,PROCEED STRAIGHT INTO MASAKHANE STREET,DROP OFF AND LOAD,PROCEED STRAIGHT INTO BLACK REEF ROAD,PROCEED STRAIGHT INTO WITS RIFLES DRIVE DROP OFF AND LOAD,PROCEED STRAIGHT INTO JOUBERT STREET DROP OFF AND LOAD,TURN LEFT INTO MEYER STREET DROP OFF AND LOAD,TURN RIGHT INTO JOUBERT STREET DROP OFF AND LOAD,TURN RIGHT INTO MEYER STREET DROP OFF AND LOAD,TURN RIGHT INTO PLANTATION ROAD DROP OFF INTO GERMISTON STATION TAXI RANK DROP OFF AND LOAD.

RETURN ROUTE: FROM THE TAXI RANK TURN RIGHT INTO PLANTATION ROAD, TURN RIGHT INTO RAND ROAD, TURN LEFT INTO PARK ROAD, TURN LEFT INTO VICTORIA STREET, TURN RIGHT INTO GEORGE STREET, TURN LEFT INTO JOUBERT STREET AND RETURN BACK SAME ROUTE TO NATALSPRUIT HOSPITAL TAXI RANK.

ALTERNATIVE RETURN ROUTE: FROM THE TAXI RANK TURN RIGHT INTO PLANTATION ROAD, TURN LEFT INTO RAILWAY STREET, TURN RIGHT INTO OOSTHUIZEN STREET OR LINTON JONES STREET, PROCEED STRAIGHT AND JOIN POWER STREET, TURN LEFT INTO JOUBERT STREET AND RETURN BACK SAME ROUTE TO NATALSPRUIT HOSPITAL TAXI RANK.

7.1.1.3 PALMRIDGE TEMPORARY ALLOCATED TAXI RANK (Origin), VEREENIGING MAIN TAXI RANK (Destination) -GPEMM(KAPTA)1337(1001P21001GD10138882)FROM PALMRIDGE EXTENSION 1,2,3,4,5,6,7, AND 8 TAXI RANKS INTO MQANDANE STREET, JOIN NAMHLANJE STREET, JOIN CELTIS STREET, TURN RIGHT INTO SONTONGA ROAD,TURN LEFT INTO M7,TURN RIGHT INTO OLD VEREENIGING ROAD,TURN RIGHT INTO N12 FREEWAY, TURN LEF INTO MEYERTON OFF RAMP, DROP OFF,RETURN BACK TO N12 FREWAY,OFF RAMP INTO VOORTREKKER ROAD, INTO VEREENIGING MAIN TAXI RANK DROP OFF AND LOAD AND RETURN BACK SAME ROUTE.

(THE OPERATION IS A JOINT VENTURE WITH MEYERTON AFRICAN TAXI ASSOCIATION).

- 7.1.1.3 Natalspruit hospital (Kgotso Street) (Origin), ALEXANDRA PAN AFRICA TAXI RANK (Destination) -GPEMM(KAPTA)1330(1000AH1001NM10138883)FROM NATALSPRUIT TAXI RANK LOAD, INTO KGOTSO STREET, JOIN MASAKHANE STREET, JOIN BLACK REEF ROAD, TURN LEFT INTO HEIDELBERG ROAD, TURN RIGHT INTO N3 FREEWAY, TURN LEFT INTO MOODERFONTEIN OFF RAMP, TURN RIGHT INTO WORDS ROAD DROP LOAD NEAR EDENVALE HOSPITAL TURN LEFT INTO MAIN ROAD INTO CANNING ROAD JOIN NINTH AVENUE, TURN RIGHT INTO LOUIS BOTHA DRIVE DROP LOAD, TURN RIGHT INTO SECOND AVENUE INTO PAN AFRICAN TAXI RANK AND RETURN SAME ROUTE. (JOINT VENTURE - ATA)
- 7.1.1.3 Natalspruit hospital (Kgotso Street) (Origin), GERMISTON STATION MAIN TAXI RANK (Destination) -GPEMM(KAPTA)1302(1000AH1001N300138893)FROM NATALSPRUIT HOSPITAL TAXI RANK LOAD, TURN LEFT INTO HOSPITAL STREET,TURN LEFT INTO KGOTSO STREET DROP OFF AND LOAD,PROCEED STRAIGHT INTO MASAKHANE STREET DROP OFF AND LOAD,PROCEED STRAIGHT INTO BLACK REEF ROAD, PROCEED STRAIGHT INTO WITS RIFLES DRIVE DROP OFF AND LOAD,PROCEED STRAGHT INTO RUSSEL ROAD DROP OFF AND LOAD,PROCEED STRAIGHT INTO LAKE ROAD DROP OFF AND LOAD,PROCEED STRAIGHT INTO JOUBERT STREET DROP OFF AND LOAD,TURN LEFT INTO MEYER STREET DROP OFF AND LOAD,TURN RIGHT INTO JACK STREET DROP OFF AND LOAD,TURN RIGHT INTO RAILWAY STREET DROP OFF AND LOAD,TURN LEFT INTO PLANTATION ROAD DROP OFF INTO GERMISTON STATION TAXI RANK DROP OFF AND LOAD.

RETURN ROUTE: FROM THE TAXI RANK TURN RIGHT INTO PLANTATION ROAD, TURN RIGHT INTO RAND ROAD, TURN LEFT INTO PARK ROAD, TURN LEFT INTO VICTORIA STREET, TURN RIGHT INTO GEORGE STREET, TURN LEFT INTO JOUBERT STREET AND RETURN BACK SAME ROUTE TO NATALSPRUIT HOSPITAL TAXI RANK.

- 7.1.1.3 DONDONALD TAXI RANK (Origin), Wadeville North (Osborn Road) (Destination) -GPEMM(KAPTA)1308A1(1000HU1000B200139158)FROM GERMISTON JOURBET STREET TEMPORALY ALLOCATED TAXI RANK LOAD, TURN RIGHT INTO PARK ROAD, TURN LEFT INTO VICTORIA ROAD AND PROCEED TO ELSBURG ROAD, TURN LEFT INTO VOORTREKKER ROAD, TURN LEFT INTO BRUG STREET, TURN RIGHT INTO GERMISTON HEIDELBERG ROAD, TURN RIGHT INTO GRACELAND VILLAGE AND WADEVILLE INDUSTRIAL SITE INT A TEMPORALY ALLOCATED RANK
- 7.1.1.3 NATALSPRUIT HOSPITAL TAXI RANK IN KATLEHONG (Origin), SUNWARD PARK PICK' PAY TEMPORARY ALLOCATED TAXI RANK (Destination) - GPEMM(KAPTA)1309(1001L510022U00139166)FROM NATALSPRUIT HOSPITAL TAXI RANK LOAD, TURN LEFT INTO HOSPITAL STREET, TURN LEFT INTO KGOTSO STREET, PROCEED STRAIGHT INTO MASAKHANE STREET DROP OFF AND LOAD, PROCEED STRAIGHT AND JOIN BLACK REEF ROAD DROP OFF AND LOAD, TURN LEFT INTO NEDERVEEN ROAD DROP OFF AND LOAD, PROCEED STRAIGHT INTO VAN DYK ROAD, DROP OFF AND LOAD, TURN LEFT INTO HEIDELBURG ROAD, TURN RIGHT INTO KINGFISHER ROAD, TURN RIGHT INTO SUNWARD PARK PICK N' PAY DROP OFF AND LOAD AND RETRUN BACK SAME ROUTE TO NATALSPRUIT HOSPITAL TAXI RANK.
- 7.1.1.3 Natalspruit hospital (Kgotso Street) (Origin), Piet Retief (Piet Retief) (Destination) -GPEMM(KAPTA)1324A1(1000AH8201I410139170)FROM NATALSPRUIT TAXI RANK INTO KGOTSO STREET JOIN BLACK REEF ROAD, TURN RIGHT INTO DEKEMA ROAD, TURN LEFT INTO OSBORN ROAD, TURN RIGHT INTO SOUTH RAND FREEWAY N17 EAST PROCEED STRAIGHT TO LEANDRA, KINROSS, TRICHARD, BETHAL, ERMELO, TURN RIGHT INTO R65 TO AMSTERDAM DROP AND LOAD, TURN RIGHT INTO R33 TURN LEFT INTO N2 TO PIET RETIEF DROP AND LOAD, AND RETURN SAME ROUTE TO KATHLEHONG HOSPITAL TAXI RANK.
- 7.1.1.3 NATALSPRUIT HOSPITAL TAXI RANK IN KATLEHONG (Origin), ROETS (Vosloorus) (Destination) -GPEMM(KAPTA)1328A3(1001L51350X100139172)FROM NATALSPRUIT HOSPITAL TAXI RANK LOAD, TURN LEFT INTO HOSPITAL STREET, TURN RIGHT INTO SONTONGA STREET, TURN LEFT INTO VLAKPLAAS ROAD DROP OFF AND LOAD, PROCEED STRAIGHT INTO BARRY MARAIS DRIVE DROP OFF AND LOAD, TURN LEFT INTO MOKGAKWE STREET, TURN RIGHT INTO M.C BOTHA DRIVE, TURN LEFT INTO ROETS DRIVE DROP OFF AND LOAD, TURN LEFT TINTO NGUZA STREET TEMPORARY ALLOCATED TAXI RANK DROP OFF AND LOAD AND RETURN BACK SAME ROUTE TO KATHLEHONG HOSPITAL TAXI RANK.
- 7.1.1.3 MPHIKE STREET TEMPORARY TAXI RANK (KATLEHONG) (Origin), GERMISTON STATION MAIN TAXI RANK (Destination) - GPEMM(KAPTA)1301.A4(1352C11001N300139601)FROM MPHIKE TEMPORARY ALLOCATED TAXI RANK LOAD,TURN LEFT INTO SONTONGA STREET LOAD,TURN RIGHT INTO MASAKHANE STREET,DROP OFF AND LOAD,PROCEED STRAIGHT INTO BLACK REEF ROAD,PROCEED STRAIGHT INTO WITS RIFLES DRIVE DROP OFF AND LOAD,PROCEED STRAIGHT INTO RUSSEL ROAD DROP OFF AND LOAD,PROCEED STRAIGHT INTO LAKE ROAD DROP OFF AND LOAD DROP OFF AND LOAD,PROCEED STRAIGHT INTO JOUBERT STREET DROP OFF AND LOAD,TURN LEFT INTO MEYER STREET DROP OFF AND LOAD,TURN RIGHT INTO PARK STREET DROP OFF AND LOAD,TURN RIGHT INTO RAILWAY STREET DROP OFF AND LOAD,TURN LEFT INTO PLANTATION ROAD DROP OFF INTO GERMISTON STATION TAXI RANK DROP OFF AND LOAD.

RETURN ROUTE: FROM THE TAXI RANK TURN RIGHT INTO PLANTATION ROAD, TURN RIGHT INTO RAND ROAD, TURN LEFT INTO PARK ROAD, TURN LEFT INTO VICTORIA STREET, TURN RIGHT INTO GEORGE STREET, TURN LEFT INTO JOUBERT STREET AND RETURN BACK SAME ROUTE TO NATALSPRUIT HOSPITAL TAXI RANK.

ALTERNATIVE RETURN ROUTE: FROM THE TAXI RANK TURN RIGHT INTO PLANTATION ROAD, TURN LEFT INTO RAILWAY STREET, TURN RIGHT INTO OOSTHUIZEN STREET OR LINTON JONES STREET, PROCEED STRAIGHT AND JOIN POWER STREET, TURN LEFT INTO JOUBERT STREET AND RETURN BACK SAME ROUTE TO NATALSPRUIT HOSPITAL TAXI RANK.

7.1.1.3 SONTONGA TEMPORARY TAXI RANK (KATLEHONG) CNR. M7 & SONTONGA STR. (Origin), JOHANNESBURG METRO MALL TAXI RANK (Destination) - GPEMM(KAPTA)1313(1002331001RW10147703)FROM SONTONGA MALL TAXI RANK LOAD, TURN RIGHT INTO SONTONGA ROAD, TURN RIGHT INTO VENUS STREET, PROCEED STRAIGHT AND TURN LEFT INTO MERCURY STREET, PROCEED STRAIGHT INTO BRICKFIELD ROAD, PROCEED STRAIGHT INTO LEONDALE ROAD, TURN LEFT INTO N3 NORTH, TURN LEFT INTO M2 WEST, TURN LEFT INTO JOE SLOVO DRIVE, TURN LEFT INTO MOSELEY STREET DROP OFF, TURN RIGHT INTO END STREET DROP OFF, TURN LEFT INTO JEPPE STREET DROP OFF, PROCEED STRAIGHT INTO SAUER STREET DROP OFF, TURN LEFT INTO PIM STREET, INTO BREE TAXI RANK DROP OFF AND LOAD.

RETURN ROUTE:FROM BREE TAXI RANK,PROCEED STRAIGHT INTO PIM STREET,TURN LEFT INTO WEST STREET,TURN LEFT INTO BREE STREET,PROCEED STRAIGHT AND TURN LEFT INTO END ,TURN RIGHT INTO ROCKEY STREET,TURN RIGHT INTO SIVE WRIGHT STREET,PROCEED STRAIGHT INTO M2 EAST ANDN RETURN BACK SAME ROUTE TO SONTONGA MALL TAXI RANK.

7.1.1.3 NATALSPRUIT HOSPITAL TAXI RANK IN KATLEHONG (Origin), EAST-WEST CBD LOOP BRT STATION (NEWTOWN

CIRCLE) (Destination) - GPEMM(KAPTA)3115(1001L510024310147704)FROM NATALSPRUIT HOSPITAL TAXI RANK LOAD, TURN LEFT INTO HOSPITAL STREET, TURN LEFT INTO KGOTSO STREET, PROCEED STRAIGHT INTO MASAKHANE STREET, PROCEED STRAIGHT INTO BLACK REEF ROAD, TURN LEFT INTO OLD HEIDELBURG ROAD, TURN RIGHT INTO N3 NORTH, PROCEED STRAIGHT AND OFF RAMP INTO VAN BUREN STREET, PROCEED STRAIGHT INTO VAN DE LINDEN ROAD, TURN LEFT INTO SMITH ROAD DROP OFF AND LOAD, TURN RIGHT INTO ANGUS STREET OR TURN LEFT INTO BRADFORD STREET, PROCEED STRAIGHT INTO EAST GATE MALL SHOPPING TAXI RANK DROP OFF AND LOAD,

RETURN ROUTE: FROM TAXI RANK TURN LEFT INTO

BRADFORD STREET, PROCEED STRAIGHT INTO R24, PROCEED STRAIGHT INTO N12, ON RAMP INTO N3 SOUTH, OFF RAMP INTO OLD HEIDELBURG ROAD, TURN RIGHT INTO BLACK REEF ROAD, PROCEED STRAIGHT AND JOIN MASAKHANE STREET, PROCEED STRAIGHT INTO KGOTSO STREET, INTO NATALSPRUIT HOSPITAL TAXI RANK

- 7.1.1.4 NATALSPRUIT HOSPITAL TAXI RANK IN KATLEHONG (Origin), Natalspruit Station (Natalspruit Station) (Destination) -GPEMM(KAPTA)1328A8(1001L51000AL00147788)KATLÈHŎNĠ/ NATALSPRUIT HÒSPITAL TAXI RAŃK (LOCAL OPERATIONS) FROM NATALSPRUIT TAXI RANK LOAD, TURN LEFT INTO HOSPITAL STREET, TURN LEFT INTO KGOTSO STREET DROP AND LOAD THROUGH THE FOLLOWING SECTIONS; SKHOSANA, MAPHANGA, CREDI, AND NHLAPHO, TURN LEFT INTO TSHABALALA STREET THROUGH MANDELA SECTION TO A TEMPORALY ALLOCATED TAXI RANK AT NATALSPRUIT STATION
- 7.1.1.4 KATLEHONG KAPTA TAXI RANK (Origin), KEMPTON PARK MAIN TAXI RANK (Destination) GPEMM(KAPTA)1326 (10010F1001N700147790)KATLEHONG HOSPITAL TAXI RANK KEMPTON PARK TAXI RANK FROM NATALSPRUIT TAXI RANK LOAD, TO KGOTSO STREET JOIN BLACKREEF ROAD, TURN LEFT INTO HEIDELBERG ROAD AND RIGHT INTO N3 FREE WAY NORTH. TURN RIGHT INTO N12 TAKE R24 FREE WAY. TURN LEFT INTO BARBARA, TURN RIGHT INTO BARBAZON ROAD JOIN ANDRE GREYVENSTEIN ROAD THROUGH SPARTAN DROP, TURN LEFT INTO PRETORIA ROAD AND TURN LEFT INTO KEMPTON PARK TAXI RANK DROP AND LOAD AND RETURN SAME ROUTE.
- 7.1.1.4 GERMISTON MAIN TAXI RANK (Origin), SPRUITVIEW SHOPPING CENTRE (Destination) GPEMM(KAPTA)1320 (1001MM1001US00147797)FROM GERMISTON PARK RANK LOAD, PROCEED TO JACK STREET, KAHAN ROAD INTO M2, TURN LEFT INTO N3 SOUTH, TURN LEFT INTO LEONDALE ROAD TO PHUMULA DROP AND LOAD AT A TEMPORALY ALLOCATED RANK AND COME BACK WITH SAME ROAD TO SPRUITVIEW JOIN BRIECKFIELD ROAD, TURN RIGHT INTO O.P.J.SILUMA STREET, RIGHT INTO O.A.D. MAGAGULA CRESENT, U-TURNAND PROCEED WITH MAGAGULA, TURN LEFT INTO MOAGI STREET INTO SPRUITVIEW RETURN TO SPRUITVIEW SHOPPING CENTRE TAXI RANK DROP AND LOAD AND RETURN BACK SAME ROUTE TO GEMISTON PARK TAXI RANK .
- 7.1.1.4 NATALSPRUIT HOSPITAL TAXI RANK (Origin), GERMISTON STATION MAIN TAXI RANK (Destination) -GPEMM(KAPTA)1302A(1002451001N300147804) FROM NATALSPRUIT HOSPITAL TAXI RANK LOAD, TURN LEFT INTO HOSPITAL STREET, TURN LEFT INTO KGOTSO STREET DROP OFF AND LOAD, PROCEED STRAIGHT INTO MASAKHANE STREET DROP OFF AND LOAD PROCEED STRAIGHT INTO BLACK REEF ROAD TURN RIGHT INTO JUNCTION HILL INTO DEKEMA ROAD DROP OFF AND LOAD, TURN LEFT INTO OSBORN ROAD, DROP OFF AND LOAD, PROCEED STRAIGHT INTO WERBER ROAD, PROCEED STRAIGHT IN TO PRESIDENT STREET DROP OFF AND LOAD, TURN RIGHT INTO JACK STREET DROP OFF AND LOAD, PROCEED STRAIGHT AND JOIN PARK ROAD DROP OFF AND LOAD, TURN RIGHT INTO RAILWAY STREET.TURN LEFT INTO GERMISTON STATION TAXI RANK DROP OFF AND LOAD. RETURN ROUTE: FROM THE TAXI RANK TURN RIGHT INTO PLANTATION ROAD, TURN LEFT INTO RAILWAY STREET, TURN RIGHT INTO LINTON JONES, TURN LEFT INTO WERBER STREET AND RETURN BACK SAME ROUTE TO KATLEHONG HOSPITAL TAXI RANK.
- 7.1.1.4 KATLEHONG KAPTA TAXI RANK (Origin), R543 (Piet Retief) (Destination) -GPEMM(KAPTA)1324(10010F1001N300137283)FROM NATALSPRUIT TAXI RANK INTO KGOTSO STREET JOIN BLACK REEF ROAD, TURN RIGHT INTO DEKEMA ROAD, TURN LEFT INTO OSBORN ROAD, TURN RIGHT INTO SOUTH RAND FREEWAY N17 EAST PROCEED STRAIGHT TO LEANDRA, KINROSS, TRICHARD, BETHAL, ERMELO, TURN RIGHT INTO N2, SHEEPMOOR, PUANBULT, DRIEFONTEIN, ISWEPE DROP AND LOAD, TO PIET RETIEF DROP AND LOAD, TURN LEFT INTO R543 TO MAHAMBA BOARDER INTO A TEMPORALY ALLOCATED RANK AND RETURN THE SAME ROUE COME BACK SAME ROUTE.
- 7.1.1.4 GERMISTON STATION MAIN TAXI RANK (Origin), THITENG TAXI RANK (Destination) -GPEMM(KAPTA)1323(1001N31001SD00137312)FROM GERMISTON STATION TAXI RANK INTO PLANTATION STREET, TURN RIGHT INTO RAND ROAD, TURN LEFT INTO PARK ROAD JOIN JACK STREET, TURN RIGHT INTO

MEYER STREET PROCEED STRAIGHT JOIN JOHAN RISSIK ROAD, TURN LEFT INTO SHAMROCK ROAD, TURN LEFT INTO CHURCHILL STREET JOIN MAIN STREET, TURN RIGHT INTO MAIN STREET JOIN GERMISTON/ EDENVALE STREET, TURN RIGHT INTO HERMAN STREET, TURN LEFT INTO SHALTON STREET, TURN RIGHT INTO SANDVALE JOIN BRABAZON ROAD, TURN LEFT TO ISANDO ROAD INTO ZUURFONTEIN ROAD PROCEED STRAIHGT TO TEMBISA SANGWENI TAXI AND RETURN.

- 7.1.1.4 GERMISTON STATION MAIN TAXI RANK (Origin), Rondebult (Germiston) (Destination) -GPEMM(KAPTA)1310(1001N31205CT00137316)FROM GERMISTON STATION TAXI RANK LOAD, TURN LEFT INTO RAILWAY STREET, TURN RIGHT IMNO LINTON JONES STREET, TURN LEFT INTO VICTORIA ROAD ,PROCEED STRAIGHT INTO ELSBURG ROAD DROP OFF AND LOAD, TURN LEFT INTO VOORTREKKER ROAD DROP OFF AND LOAD, TURN LEFT INTO DRUG STREET DROP OFF AND LOAD, TURN RIGHT INTO HEIDELBURG ROAD DROP OFF AND LOAD,PROCEED STRAIGHT INTO VEGIELAND DROP OFF AND LOAD,TURN RIGHT INTO SOUTH BOUNDARY,TURN LEFT INTO KAOKAO STREET,PROCEED STRAIGHT AND CROSS A LEVEL CROSSING INTO RONDEBULT TEMPORARY ALLOCATED TAXI RANK DROP OFF AND LOAD AND RETURN BACK SAME ROUTE TO GERMISTON STATION TAXI RANK.
- 7.1.1.4 GERMISTON STATION MAIN TAXI RANK (Origin), Rondebult (Germiston) (Destination) -GPEMM(KAPTA)1310A1(1001N31205CT00137320)FROM GERMISTON STATION TAXI RANK LOAD, TURN LEFT INTO RAILWAY STREET, TURN RIGHT INTO LINTON JONES STREET, TURN LEFT INTO VICTORIA ROAD ,PROCEED STRAIGHT INTO ELSBURG ROAD DROP OFF AND LOAD, TURN LEFT INTO VOORTREKKER ROAD DROP OFF AND LOAD, TURN LEFT INTO DRUG STREET DROP OFF AND LOAD, TURN RIGHT INTO HEIDELBURG ROAD DROP OFF AND LOAD, TURN RIGHT INTO VAN DYK ROAD DROP OFF AND LOAD, TURN LEFT INTO LEONDALE ROAD DROP OFF AND LOAD, OR TURN LEFT INTO HEIDELBURG ROAD DROP OFF AND LOAD ,PROCEED STRAIGHT INTO RONDEBULT, TURN LET INTO GRAPEFRUIT STREET, PROCEED STRAIGHT INTO PHELINDABA STREET, TURN RIGHT INTO HIBISCUS STREET INTO RONDEBULT TEMPORARY ALLOCATED TAXI RANK DROP OFF AND LOAD, AND RETURN BACK SAME ROUTE TO GERMISTON STATION TAXI RANK.
- 7.1.1.4 GERMISTON STATION MAIN TAXI RANK (Origin), Palmridge (Germiston) (Destination) -GPEMM(KAPTA)1318(1001N31205AW00137326)FROM GERMISTON STATION TAXI RANK, INTO PLANTATION STREET TURN RIGHT INTO RAND ROAD TURN LEFT INTO PARK ROAD JOIN JACK STREET, PROCEED STRAIGHT INTO KAHAN ROAD INTO M2 FREEWAY, TURN LEFT INTO N3 SOUTH JOIN N12 WEST, TURN LEFT INTO R26 TO VEREENIGING.TURN LEFT INTO M7 ROAD.PROVINCIAL ROAD, TURN RIGHT INTO OLD RIETFONTEIN ROAD TURN RIGHT INTO PALMRIDGE ROAD TURN LEFT INTO CELTIS ROAD,TURN RIGHT INTO MQANDANE STREET AND TURN LEFT INTO A TEMPORALY ALLOCATED TAXI RANK AT EMAGANDAGANDENI.RETURN SAME ROUTE WITH PICK UP AND DROP OFFS BACK TO GERMISTON STATION TAXI RANK.
- 7.1.1.4 GERMISTON STATION MAIN TAXI RANK (Origin), Palmridge (Germiston) (Destination) -GPEMM(KAPTA)1318A1(1001N31205AW00137421)FROM GERMISTON STATION TAXI RANK, INTO PLANTATION STREET TURN RIGHT INTO RAND ROAD TURN LEFT INTO PARK ROAD JOIN JACK STREET, PROCEED STRAIGHT INTO KAHAN ROAD INTO M2 FREEWAY, TURN LEFT INTO N3 SOUTH JOIN N12 WEST, TURN LEFT INTO R26 TO VEREENIGING.TURN LEFT INTO M7 ROAD, TURN RIGHT INTO SONTONGA ROAD, TURN LEFT INTO CELTIS STREET, PROCEED STRAIGHT AND JOIN NAMHLANJE STREET, INTO SONWABO TEMPORARY ALLOCATED TAXI RANK.
- 7.1.1.5 GERMISTON STATION MAIN TAXI RANK (Origin), TSAKA TAXI RANK (Destination) -GPEMM(KAPTA)1321(1001N31001MP00137429)FROM GERMISTON TAXI RANK INTO PLANTATION ROAD, TURN RIGHT INTO RAND STREET, TURN LEFT INTO PARK ROAD JOIN JACK STREET, TURN RIGHT INTO MEYER STREET JOIN JOHAN RISSIK ROAD, TURN LEFT INTO SHAMROCK ROAD, TURN RIGHT INTO CHURCHILL ROAD JOIN MAIN ROAD, TURN RIGHT INTO GERMISTON ROAD, TURN RIGHT INTO HERMAN STREET R24 INDUSTRIAL AREA IN MEADOWDALE DROP AND LOAD, TURN LEFT INTO SHELTON AVENUE JOIN HARRIS ROAD, TURN RIGHT INTO VENDA ROAD, DROP OFF ALONG THE ROAD IN SEBENZA INDUSTRIES, TURN LEFT BUWBES STREET, TURN LEFT INTO TERRACE ROAD AND RIGHT INTO TSAKA TAXI RANK AND RETURN SAME ROUTE.
- 7.1.1.5 KGOTSO TEMPORARY ALLOCATED TAXI RANK (KATLEHONG) (Origin), GERMISTON STATION MAIN TAXI RANK (Destination) GPEMM(KAPTA)1301A3(1351SE1001N300137441)FROM KGOTSO TEMPORARY ALLOCATED TAXI RANK LOAD,PROCEED STRAIGHT INTO MASAKHANE STREET DROP OFF AND LOAD,PROCEED STRAIGHT INTO BLACK REEF ROAD,PROCEED STRAIGHT INTO WITS RIFLES DRIVE DROP OFF AND LOAD,PROCEED STRAGHT INTO RUSSEL ROAD DROP OFF AND LOAD,PROCEED STRAIGHT INTO JOUBERT STREET DROP OFF AND LOAD,PROCEED STRAIGHT INTO MEYER STREET DROP OFF AND LOAD,PROCEED STRAIGHT INTO JOUBERT STREET DROP OFF AND LOAD,TURN LEFT INTO MEYER STREET DROP OFF AND LOAD,TURN RIGHT INTO PARK STREET DROP OFF AND LOAD,TURN RIGHT INTO RAILWAY STREET DROP OFF AND LOAD,TURN LEFT INTO PLANTATION ROAD DROP OFF INTO GERMISTON STATION TAXI RANK DROP OFF AND LOAD.

RETURN ROUTE: FROM THE TAXI RANK TURN RIGHT INTO PLANTATION ROAD, TURN RIGHT INTO RAND ROAD, TURN LEFT INTO PARK ROAD, TURN LEFT INTO VICTORIA STREET, TURN RIGHT INTO GEORGE STREET, TURN LEFT INTO JOUBERT STREET AND RETURN BACK SAME ROUTE TO NATALSPRUIT HOSPITAL TAXI RANK.

ALTERNATIVE RETURN ROUTE: FROM THE TAXI RANK TURN RIGHT INTO PLANTATION ROAD, TURN LEFT INTO RAILWAY STREET, TURN RIGHT INTO OOSTHUIZEN STREET OR LINTON JONES STREET, PROCEED STRAIGHT AND JOIN POWER STREET, TURN LEFT INTO JOUBERT STREET AND RETURN BACK SAME ROUTE TO NATALSPRUIT HOSPITAL TAXI RANK.

7.1.1.5 KGOTSO TEMPORARY ALLOCATED TAXI RANK (KATLEHONG) (Origin), GERMISTON STATION MAIN TAXI RANK (Destination) - GPEMM(KAPTA)1301A2(1352C11001N300137447)FROM KWESINI TEMPORARY ALLOCATED TAXI RANK LOAD,PROCEED STRAIGHT INTO MASAKHANE STREET DROP OFF AND LOAD,PROCEED STRAIGHT INTO BLACK REEF ROAD,PROCEED STRAIGHT INTO WITS RIFLES DRIVE DROP OFF AND LOAD,PROCEED STRAGHT INTO RUSSEL ROAD DROP OFF AND LOAD,PROCEED STRAIGHT INTO JOUBERT STREET DROP OFF AND LOAD,PROCEED STRAIGHT INTO MEYER STREET DROP OFF AND LOAD,PROCEED STRAIGHT INTO MEYER STREET DROP OFF AND LOAD,TURN RIGHT INTO PARK STREET DROP OFF AND LOAD,TURN LEFT INTO MEYER STREET DROP OFF AND LOAD,TURN RIGHT INTO PARK STREET DROP OFF AND LOAD,TURN RIGHT INTO RAILWAY STREET DROP OFF AND LOAD,TURN LEFT INTO PLANTATION ROAD DROP OFF INTO GERMISTON STATION TAXI RANK DROP OFF AND LOAD.

RETURN ROUTE: FROM THE TAXI RANK TURN RIGHT INTO PLANTATION ROAD, TURN RIGHT INTO RAND ROAD, TURN LEFT INTO PARK ROAD, TURN LEFT INTO VICTORIA STREET, TURN RIGHT INTO GEORGE STREET, TURN LEFT INTO JOUBERT STREET AND RETURN BACK SAME ROUTE TO NATALSPRUIT HOSPITAL TAXI RANK.

ALTERNATIVE RETURN ROUTE: FROM THE TAXI RANK TURN RIGHT INTO PLANTATION ROAD, TURN LEFT INTO RAILWAY STREET, TURN RIGHT INTO OOSTHUIZEN STREET OR LINTON JONES STREET, PROCEED STRAIGHT AND JOIN POWER STREET, TURN LEFT INTO JOUBERT STREET AND RETURN BACK SAME ROUTE TO NATALSPRUIT HOSPITAL TAXI RANK.

7.1.1.5 MOLELEKI EXTENTION 2 TEMPORARY ALLOCATED TAXI RANK (Origin), GERMISTON STATION MAIN TAXI RANK (Destination) - GPEMM(KAPTA)1303(1359QL1001N300137458)FROM MOLELEKI EXTENSION 2 TAXI RANK LOAD,TURN LEFT INTO KGOTSO STREET,TURN LEFT INTO MERCURY AND VERNUS STREET DROP OFF AND LOAD,PROCEED STRAIGHT INTO BIERMAN STREET,PROCEED STRAIGHT AND JOIN BRICKFIELD STREET DROP OFF AND LOAD,PROCEED STRAIGHT AND JOIN DRICKFIELD STREET DROP OFF AND LOAD,PROCEED STRAIGHT AND JOIN OSBORN ROAD,PROCEED STRAIGHT AND JOIN WERBER ROAD DROP OFF AND LOAD, PROCEED STRAIGHT IN TO PRESIDENT STREET DROP OFF AND LOAD,TURN RIGHT INTO JACK STREET DROP OFF AND LOAD,PROCEED STRAIGHT AND JOIN VERBER ROAD DROP OFF AND LOAD, PROCEED STRAIGHT INTO FAND LOAD, PROCEED STRAIGHT INTO FARE TOROP OFF AND LOAD,TURN RIGHT INTO JACK STREET DROP OFF AND LOAD, TURN RIGHT INTO FAILWAY STREET,TURN LEFT INTO GERMISTON STATION TAXI RANK DROP OFF AND LOAD.

RETURN ROUTE: FROM THE TAXI RANK TURN RIGHT INTO PLANTATION ROAD, TURN LEFT INTO RAILWAY STREET, TURN RIGHT INTO LINTON JONES, TURN LEFT INTO WERBER STREET, TURN RIGHT INTO OSBORN STREET, PROCEED STRAIGHT AND JOIN LEONDALE ROAD, PROCEED STRAIGHT AND JOIN BRICKFIELD STREET, STREET, TURN RIGHT INTO VERNUS STREET, TURN LEFT INTO MAMPAI STREET INTO MOLELEKI EXTENSION 2 TEMPORARY ALLOCATED TAXI RANK.

7.1.1.5 MOLELEKI EXTENTION 2 TEMPORARY ALLOCATED TAXI RANK (Origin), GERMISTON STATION MAIN TAXI RANK (Destination) - GPEMM(KAPTA)1304(1359QL1001N300137461)FROM MOLELEKI EXTENTION 2 TAXI RANK LOAD,TURN LEFT INTO KGOTSO STREET,TURN LEFT INTO MERCURY AND VERNUS STREET DROP OFF AND LOAD,PROCEED STRAIGHT INTO BIERMAN STREET,PROCEED STRAIGHT AND JOIN BRICKFIELD STREET DROP OFF AND LOAD,PROCEED STRAIGHT AND JOIN LEONDALE ROAD DROP OFF AND LOAD,TURN LEFT INTO NEDERVEEN ROAD,TURN RIGHT IN TO BLACK REEF ROAD DROP OFF LOAD,TURN RIGHT INTO DEKEMA ROAD DROP OFF AND LOAD,TURN STREET DROP OFF AND LOAD,TURN LEFT INTO GUTHRIE STREET,TURN RIGHT INTO DRUG STREET DROP OFF AND LOAD,TURN LEFT INTO VOORTREKKER STREET,TURN RIGHT INTO ELSBURG ROAD,PROCEED STRAIGHT INTO SIMON BEKKER STREET DROP OFF AND LOAD,TURN LEFT INTO VOORTREKKER STREET,TURN RIGHT INTO COLINWADE STREET DROP OFF AND LOAD ALONG THE ROUTE,TURN LEFT INTO LINTON JONES ROAD DROP OFF AND LOAD,TURN LEFT INTO RAILWAY STREET INTO GERMISTON STATION TAXI RANK DROP OFF AND LOAD.

RETURN ROUTE: FROM THE TAXI RANK, TURN LEFT INTO RAILWAY STREET, TURN RIGHT INTO LINTON JONES, TURN RIGHT INTO COLLINWADE STREET, AND RETURN BACK SAME ROUTE TO MOLELEKI EXTENSION 2 TEMPORARY ALLOCATED TAXI RANK.

7.1.1.5 KATLEHONG KAPTA TAXI RANK (Origin), EDENVALE EASTLEIGH COMMUTERS TAXI RANK (Destination) -GPEMM(KAPTA)1314(10010F1001MD00137463)FROM NATALSPRUIT HOSPITAL TAXI RANK LOAD, TURN LEFT INTO HOSPITAL STREET,TURN LEFT INTO KGOTSO STREET,PROCEED STRAIGHT INTO MASAKHANE STREET,PROCEED STRAIGHT INTO BLACK REEF ROAD,TURN LEFT INTO OLD HEIDELBURG ROAD,TURN RIGHT INTO N3 NORTH,PROCEED STRAIGHT AND OFF RAMP INTO VAN BUREN STREET,PROCEED STRAIGHT AND TURN LEFT INTO NORTH REEF ROAD DROP OFF AND LOAD, PROCEED STRAIGHT AND TURN LEFT INTO A.G.DE WITT STREET, PROCEED STRAIGHT INTO VAN RIEBEECK STREET DRO P OFF AND LOAD, TURN RIGHT INTO 9TH STREET, TURN RIGHT INTO ANDRIES POT GIETER STREET DROP OFF AND LOAD, PROCEED STRAIGHT AND TURN LEFT INTO EDENVALE ROAD, INTO EDENVALE EATLEIGH COMMUTERS TAXI RANK DROP OFF AND LOAD.

RETURN ROUTE:FROM TAXI RANK,TURN LEFT INTO MAIN ROAD,TURN RIGHT INTO HORWOOD STREET,TURN LEFT INTO 9TH STREET,TURN RIGHT INTO R24,PROCEED STRAIGHT INTO N3,OFF RAMP INTO OLD HEIDELBURG ROAD,TURN RIGHT INTO BLACK REEF ROAD,PROCEED STRAIGHT AND JOIN MASAKHANE STREET,PROCEED STRAIGHT INTO KGOTSO STREET,INTO NATALSPRUIT HOSPITAL TAXI RANK.

- 7.1.1.5 GERMISTON STATION MAIN TAXI RANK (Origin), Spruitview (Germiston) (Destination) -GPEMM(KAPTA)1305(1001N31205C300137292)FROM GERMISTON PARK RANK LOAD AND PROCEED TO JACK STREET, KAHAN ROAD INTO M2, TURN LEFT INTO N3 SOUTH, TURN LEFT INTO LEONDALE ROAD TO PHUMULA DROP AND LOAD AT A TEMPORALY ALLOCATED RANK AND COME BACK WITH SAME ROAD TO SPRUITVIEW JOIN BRIECKFIELD ROAD, TURN RIGHT INTO O.P.J.SILUMA STREET, RIGHT INTO O.A.D. MAGAGULA CRESENT, U-TURNAND PROCEED WITH MAGAGULA, TURN LEFT INTO MOAGI STREET INTO SPRUITVIEW RETURN TO SPRUITVIEW SHOPPING CENTRE TAXI RANK DROP AND LOAD AND RETURN BACK SAME ROUTE TO GEMISTON PARK TAXI RANK.
- 7.1.1.5 KATLEHONG KAPTA TAXI RANK (Origin), NGUZA (Vosloorus) (Stopping Point 1), NGUZA (Vosloorus) (Destination) -GPEMM(KAPTA)1328A2(10010F1351CF00137297)FROM ENOCH SONTONGA TAXI RANK LOAD, TURN LEFT INTO SONTONGA ROAD, TURN LEFT INTO M7, TURN LEFT INTO KAUNDA ROAD, PROCEED STRAIGHT INTO MERCURY STREET, TURN RIGHT INTO MAHOADISA STREET DROP OFF AND LOAD, PROCEED TO NGANU ROAD DROP OFF AND LOAD, TURN LEFT INTO MAGODISA STREET, PROCEED TO NGUZA STREET TEMP0RARY ALLOCATED TAXI RANK DROP OFF AND LOAD AND RETURN BACK SAME ROUTE TO KATHLEHONG HOSPITAL T AXI RANK.
- 7.1.1.5 JOUBERT (Germiston) (Origin), Eastrand Station (Commissioner Street) (Destination) -GPEMM(Kapta)1308(134ZOK1000BU00137305)FROM GERMISTON JOUBERT STREET TEMPORARY ALLOCATED TAXI RANK LOAD, TURN RIGHT INTO PARK ROAD, TURN LEFT INTO VICTORIA STREET AND PROCEED TO ELSBURG ROAD, TURN LEFT INTO VOORTREKKER ROAD, TURN LEFT INTO BRUG STREET PROCEED TO BOKSBURG ROAD, ENTER RAMAPHOSA STREET DROP OFF, TURN LEFT INTO ST. ANTHONY'S STREET, TURN LEFT INTO LEON FERREIRA TO EAST RAND STATION DROP OFF AND LOAD AND RETURN BACK SAME ROUTE TO GERMISTON JOUBERT STREET TEMPORARY ALLOCATED TAXI RANK.
- 7.1.1.5 Sunriseview (Germiston) (Origin), JOHANNESBURG METRO MALL TAXI RANK (Destination) -GPEMM(KAPTA)1313A2(1205CM1001RX10137471)FROM MOLELEKI EXTENSION 2 TEMPORARY ALLOCATED TAXI RANK(KATLEHONG SOUTH)LOAD, TURN LEFT INTO KGOTSO STREET,TURN LEFT INTO MERCURY STREET,DROP OFF AND LOAD AT CORNER VERNUS STREET, PROCEED STRAIGHT AND JOIN BRICKFIELD STREET,PROCEED STRAIGHT INTO LEONDALE ROAD,PROCEED STRAIGHT INTO M2 EAST,OFF RAMP INTO RISSIK STREET DROP OFF,TURN LEFT INTO JEPPE STREET,PROCEED STRAIGHT INTO SAUER STREET DROP OFF,TURN LEFT INTO PIM STREET,INTO BREE TAXI RANK DROP OFF AND LOAD.

RETURN ROUTE:FROM BREE TAXI RANK,PROCEED STRAIGHT INTO PIM STREET,TURN LEFT INTO WEST STREET,TURN LEFT INTO BREE STREET,PROCEED STRAIGHT AND TURN LEFT INTO END ,TURN RIGHT INTO ROCKEY STREET,TURN RIGHT INTO SIVE WRIGHT STREET,PROCEED STRAIGHT INTO M2 EAST AND RETURN BACK SAME ROUTE TO SONTONGA MALL TAXI RANK. (Once operated)

- 7.1.1.6 Katlehong & Tokoza (Germiston) (Origin), KATLEHONG KAPTA TAXI RANK (Destination) -GPEMM(KAPTA)1333(1205B01001OF00137453)FROM MAGAGULA HEIGHTS TAXI RANK INTO S. RINGANE STREET, TURN LEFT INTO M7(K146), TURN RIGHT INTO PALMRIDGE AVENUE THROUGH KWANELE TOWNSHIP, TURN LEFT INTO VENUS STREET, TURN RIGHT INTO KGOTSO STREET DROP/LOAD, TURN LEFT INTO NATALSPRUIT TAXI RANK DROP OFF AND LOAD AND RETURN BACK SAME ROUTE.
- 7.1.1.6 Katlehong & Tokoza (Germiston) (Origin), ALBERTON DU PLESSIS TAXI RANK (Destination) -GPEMM(KAPTA)1306(1205B01001OQ00137288)FROM CORNER VERNUS AND MERCURY STREET TEMPORARY ALLOCATED TAXI RANK(KATLEHONG SOUTH) LOAD, TURN LEFT INTO MERCURY STREET, PROCEED STRAIGHT INTO BRICKFIELD STREET DROP OFF AND LOAD, PROCEED STRAIGHT INTO LEONDALE ROAD, TURN LEFT INTO N3 NORTH, OFF RAMP INTO GRAY AVENUE, TURN LEFT INTO KRITZINGER ROAD, TURN LEFT INTO PIETER UYS STREET, TURN RIGHT INTO DU PLESSIS STREET, INTO ALBERTON DU PLESSIS TAXI RANK DROP OFF AND LOAD AND RETURN BACK SAME ROUTE TO CORNER VERNUS AND MERCURY STREET TEMPORARY ALLOCATED TAXI RANK(KATLEHONG SOUTH)

7.1.1.6 KATLEHONG HOSPITAL TAXI RANK (Origin), Nqutu Taxi Rank (Destination) -

GPEMM(KAPTA)1325A.(1002462001A010266758)FROM KATLEHONG HOSPITAL TAXI RANK LOAD, INTO KGOTSO STREET JOIN BLACK REEF ROAD, TURN LEFT INTO HEIDELBERG ROAD PICK UP POINTS AT MORENA BRIDGE RETURN WITH SAME ROAD (HEIDELBERG ROAD) ONTO N3 SOUTH FREEWAY ROAD, TURN LEFT INTO R23 BALFOUR ROAD, GREYLINGSTAD, STANDERTON, VOLKSRUST, TURN RIGHT INTO N11, TURN LEFT R34 TO NEWCASTLE TOWN DROP OFF AT NEWCASTLE TAXI RANK, U TURN AND CONTINUE VIA R34 AND JOIN UTRECHT ROAD PROCEED TO BLOOD RIVER, THROUGH NTABEBOMVU DROP AT KWA-GRACE PROCEED TO NQUTU TAXI RANK DROP OFF AND LOAD RETURN SAME ROUTE.

1) AOGPGP0125515 1	2) SE MAVUSO 6807030298089	3) 39 MOGODISHU STREET, SLOVO PARK, SPRINGS, 1559 SPRINGS TAXI ASSOCIATION
4) not available 6)	New OL	5) 1 x 15 (Seating) Gazette Number: EKU - New App 31 (10 Sep 2018)

7.1.) Proposed List of Routes

7.1.1.) Minibus taxi-type service

7.1.1.1. SPRINGS MAIN TAXI RANK (Origin), BENONI STATION TAXI RANK (Destination) -

GPEMM(STA)2207.A1(10010G1000P100056014)FROM SPRINGS MAIN TAXI RANK LOAD,TURN LEFT INTO FIRST STREET, TURN RIGHT INTO FIRST AVENUE, TURN LEFT INTO FOURTH AVENUE, TURN RIGHT INTO PAUL KRUGER ROAD, TURN LEFT INTO MAIN REEF ROAD R29, TURN LEFT INTO RANGE VIEW ROAD, TURN RIGHT INTO VOORTREKKER ROAD, TURN RIGHT INTO LAKESIDE MALL TAXI RANK DROP OFF, TURN LEFT INTO VOORTREKKER STREET, PROCEED STRAIGHT INTO AMPTHILL STREET, TURN RIGHT INTO HARPUR STREET, TURN LEFT INTO LIVERPOOL STREET, TURN RIGHT INTO LUTON STREET, INTO BENONI STATION TAXI RANK DROP OFF.

RETURN ROUTE: FROM TAXI RANK TURN LEFT INTO LUTON STREET, TURNLEFT INTO LIVERPOOL STREET, TURN RIGHT INTO HARPUR STREET, TURN RIGHT INTO RANGE VIEW ROAD, TURN LEFT INTO MAIN REEF ROAD AND RETURN BACK SAME ROUTE TO SPRINGS MAIN TAXI RANK.

- 7.1.1.2. SPRINGS MAIN TAXI RANK (Origin), BENONI STATION TAXI RANK (Destination) -GPEMM(STA)2207(1001OG1000P100056013)FROM SPRINGS MAIN TAXI RANK LOAD, TURN LEFT INTO FIRST STREET, TURN RIGHT INTO FIRST AVENUE, TURN LEFT INTO FOURTH AVENUE, TURN RIGHT INTO PAUL KRUGER ROAD, TURN LEFT INTO MAIN REEF ROAD R29, TURN LEFT INTO RANGE VIEW ROAD, TURN RIGHT INTO VOORTREKKEER ROAD, TURN LEFT INTO UPPER AVENUE, TURN LEFT INTO LIVERPOOL ROAD, TURN RIGHT INTO LUTON ROAD, PROCEED STRAIGHT INTO BENONI STATION TAXI RANK DROP OFF AND LOAD AND RETURN BACK SAME ROUTE TO SPRINGS MAIN TAXI RANK.
- 7.1.1.3. SPRINGS MAIN TAXI RANK (Origin), LAS VEGAS TAXI RANK (ETWATWA) (Destination) -GPEMM(STA)2215(1001OG1001K800056016)FROM SPRINGS MAIN TAXI RANK LOAD, TURN LEFT INTO FIRST STREET, TURN RIGHT TO FIRST AVENUE, TURN LEFT INTO SECOND STREET, TURN RIGHT WELGEDAGT ROAD (R555,) TURN RIGHT INTO N12 WITBANK ROAD, PROCEED STRAIGHT AND JOIN HOLLFONTEIN ROAD, TURN LEFT INTO EISELEN STREET, PROCEED STRAIGHT UNTIL LASVEGAS TEMPORARY ALLOCATED TAXI RANK DROP OFF AND LOAD AND RETURN BACK SAME ROUTE TO SPRINGS MAIN TAXI RANK.
- 7.1.1.4. SPRINGS MAIN TAXI RANK (Origin), JOHANNESBURG PARK CITY MAIN TAXI RANK (Destination) -GPEMM(STA)2211(1001OG1001S010056015)FROM SPRINGS MAIN TAXI RANK LOAD,TURN RIGHT INTO FIRST STREET RIGHT,TURN RIGHT INTO MAIN REEF ROAD,TURN LEFT INTO PLANTATION ROAD,TURN RIGHT INTO WEST ROAD R554,TURN LEFT INTO TONK METER ROAD, TURN RIGHT INTO N17, PROCEED STRAIGHT AND OFF RAMP INTO WEMMER PAN ROAD,TURN LEFT INTO FRINNEL ROAD,TURN RIGHT INTO ROSSETTENVILLE ROAD, PROCEED STRAIGHT AND JOIN VON WILLIEGH,TURN RIGHT INTO KLEIN STREET,TURN LEFT INTO PLEIN STREET,TURN LEFT INTO PLEIN STREET,TURN RIGHT INTO RISSIK STREET,TURN RIGHT INTO DE VILLERS STREET,TURN LEFT INTO WANDERERS STREET,TURN LEFT INTO JOHANNEBURG PARK CITY TAXI RANK DROP OFF AND LOAD AND RETURN BACK SAME ROUTE TO SPRINGS MAIN TAXI RANK.
- 7.1.1.5. MAJOLA TAXI RANK(KWA THEMA) (Origin), NATALSPRUIT HOSPITAL TAXI RANK IN KATLEHONG (Destination) -GPEMM(STA)2218(10000L1001L500056018)FROM MAJOLA TAXI RANK LOAD, TURN LEFT INTO MAJOLA STREET, TURN LEFT INTO THEMA ROAD, TURN LEFT INTO WEST ROAD, PROCEED STRAIGHT AND JOIN ALBERTON ROAD, TURN LEFT INTO TSWELOPELE, TURN RIGHT INTO KGOTSO PROCEED STRAIGHT AND TURN LEFT INTO NATALSPRUIT HOSPITAL TAXI RANK DROP OFF AND LOAD AND RETURN BACK SAME ROUTE TO SPRINGS MAIN TAXI RANK.
- 7.1.1.6. SPRINGS MAIN TAXI RANK (Origin), BRAKPAN TAXI RANK (Destination) -GPEMM(STA)2216(1001OG1001O700056017)FROM SPRINGS MAIN TAXI RANK LOAD, TURN RIGHT AT FIRST STREET, TURN RIGHT AT MAIN REEF ROAD DROP OFF AND LOAD, PROCEED STRAIGHT INTO TRAFFIC

CIRCLE AND JOIN OLYMPIA, TURN RIGHT INTO PRICE GEORGE STREET M46, TURN LEFT INTO THOMAS STREET, TURN RIGHT INTO TWEEDY STREET, PROCEED STRAIGHT AND JOIN STATION ROAD INTO BRAKPAN STATION TAXI RANK DROP OFF AND LOAD AND RETURN BACK SAME ROUTE TO SPRINGS MAIN TAXI RANK.

- 7.1.1.7. SPRINGS MAIN TAXI RANK (Origin), IMPUMELELO ROAD TEMPORARY ALLOCATED TAXI RANK(DEVON) (Destination) - GPEMM(STA)2221(1001OG1001VA00056020)FROM SPRINGS MAIN TAXI RANK LOAD,TURN LEFT INTO FIRST STREET,TURN RIGHT INTO FIRST AVENUE, PROCEED AND JOIN 3RD STREET, TUTRN LEFT ITNO ERMELO ROAD R29,PROCEED STRAIGHT AND PASS ENDICOTT DROP OFF AND LOAD,PROCEED STRAIGHT AND PASS DEVON DROP OFF AND LOAD AND RETURN BACK SAME ROUTE TO SPRINGS MAIN TAXI RANK.
- 7.1.1.8. SPRINGS MAIN TAXI RANK (Origin), DAVEYTON MAIN TAXI RANK (Destination) -GPEMM(STA)2219(1001OG1001K000056019)FROM SPRINGS MAIN TAXI RANK LOAD, TURN LEFT INTO FIRST STREET, TURN RIGHT TO FIRST AVENUE, TURN LEFT INTO FOURTH AVENUE, TURN RIGHT INTO PAUL KRUGER ROAD, TURN RIGHT INTO HEILD STREET, TURN LEFT INTO EISELEN STREET, DROP OFF, PROCEED STRAIGHT INTO DAVEYTON TAXI RANK DROP OFF AND LOAD AND RETURN BACK SAME ROUTE TO SPRINGS MAIN TAXI RANK.
- 7.1.1.9. SPRINGS MAIN TAXI RANK (Origin), KGASOANE STREET (KWA THEMA) (Destination) -GPEMM(STA)2222.A1(1001OG1001VC00056022)FROM SPRINGS MAIN TAXI RANK LOAD,TURN RIGHT AT FIRST STREET,TURN RIGHT AT MAIN REEF ROAD DROP OFF AND LOAD,PROCEED STRAIGHT AND TURN LEFT INTO PLANTATION ROAD DROP OFF AND LOAD,TURN RIGHT INTO WEST ROAD DROP OFF AND LOAD,TURN LEFT INTO THEMA ROAD DROP OFF AND LOAD,TURN RIGHT INTO JOB MASEKO DROP OFF AND LOAD, TURN LEFT INTO NKOSI STREET, DROP OFF AND LOAD,TURN RIGHT INTO SHABANGU STREET DROP OFF AND LOAD,TURN RIGHT INTO HLABANE STREET, DROP OFF AND LOAD TURN LEFT INTO KGASOANE STREET DROP OFF AND LOA D,PROCEED STRAIGHT INTO RHOKANA STREET DROP OFF AND LOAD,TURN LEFT INTO NIGEL ROAD DROP OF AND LOAD, TURN RIGHT INTO 2ND STREET DROP OFF AND LOAD, TURN LEFT INTO 2ND AVENUE DROP OFF AND LOAD,TURN RIGHT INTO 1ST STREET DROP OFF, TURN LEFT INTO SPRINGS MAIN TAXI RANK DROP OFF AND LOAD.
- 7.1.1.1 SPRINGS MAIN TAXI RANK (Origin), NKOSI MAJOLA STREET (KWA THEMA) (Destination) -GPEMM(STA)2222(1001OG1001VB00056021)FROM SPRINGS MAIN TAXI RANK LOAD, TURN RIGHT AT FIRST STREET, TURN RIGHT AT MAIN REEF ROAD DROP OFF AND LOAD, PROCEED STRAIGHT AND TURN LEFT INTO PLANTATION ROAD DROP OFF AND LOAD, TURN RIGHT INTO WEST ROAD DROP OFF AND LOAD, TURN LEFT INTO THEMA ROAD DROP OFF AND LOAD, TURN LEFT INTO JOB MASEKO DROP OFF AND LOAD, TURN RIGHT INTO NKOSI STREET DROP OFF AND LOAD, TURN LEFT INTO THEMA ROAD DROP OFF AND LOAD, TURN RIGHT INTO MAJOLA STREET DROP OFF AND LOAD, TURN LEFT INTO KGASOANE STREET, DROP OFF AND LOAD, TURN RIGHT AT HLABANE DROP OFF AND LOAD, TURN LEFT INTO KGASOANE STREET, DROP OFF AND LOAD, TURN RIGHT AT HLABANE DROP OFF AND LOAD, TURN LEFT INTO SHABANGU STREET DROP OFF AND LOAD, TURN LEFT INTO NKOSI STREET DROP OFF AND LOAD, TURN RIGHT INTO JOB MASEKO DROP OFF AND LOAD, TURN LEFT INTO THEMA ROAD DROP OFF AND LOAD, TURN RIGHT INTO JOB MASEKO DROP OFF AND LOAD, TURN LEFT INTO VLAKFONTEIN ROAD, DROP OFF AND LOAD, TURN RIGHT INTO SPRINGS WEST ROAD DROP OFF AND LOAD, TURN LEFT INTO INDUSTRY ROAD DROP OFF AND LOAD, TURN RIGHT INTO SOUTH MAIN REEF ROAD DROP OFF AND LOAD, TURN LEFT INTO FIRST STREET DROP OFF AND LOAD, TURN LEFT INTO SPRINGS MAIN TAXI RANK DROP OFF AND LOAD.
- 7.1.1.1 SPRINGS MAIN TAXI RANK (Origin), HLALA -BADUZA STREET (KWA THEMA) (Destination) -GPEMM(STA)2222.A3(1001OG1001VE00056024)FROM SPRINGS MAIN TAXI RANK LOAD, TURN RIGHT AT FIRST STREET, TURN RIGHT AT SOUTH MAIN REEF ROAD DROP OFF AND LOAD, PROCEED STRAIGHT AND TURN LEFT INTO INDUSTRY ROAD DROP OFF AND LOAD, PROCEED STRAIGHT AND TURN RIGHT INTO WEST ROAD DROP OFF AND LOAD, TURN RIGHT INTO EPSTEIN ROAD DROP OFF AND LOAD, TURN LEFT INTO MEYER DRIVE DROP OFF AND LOAD, TURN RIGHT INTO PRINCE GEORGE STREET DROP OFF AND LOAD, TURN LEFT INTO FALCRUM ROAD DROP OFF AND LOAD, TURN RIGHT INTO SAN SALVADOR AVENUE. DROP OFF AND LOAD, PROCEED STRAIGHT AND TURN RIGHT INTO FALKRUM ROAD DROP OFF AND LOAD, PROCEED STRAIGHT INTO THEMA ROAD DROP OFF AND LOAD, TURN LEFT INTO HABEDI STREET DROP OFF AND LOAD, TURN RIGHT INTO MOHLALA STREET DROP OFF AND LOAD, TURN LEFT INTO BADUZA STREET, TURN LEFT INTO SAM NGEMA DRIVE DROP OFF AND LOAD TURN RIGHT INTO MONARENG STREET DROP OFF AND LOAD, TURN RIGHT INTO SHABANGU STREET, DROP OFFN AND LOAD, TURN LEFT INTO NYAWENI STREET DROP OFF AND LOAD, TURN LEFT INTO PHOSWAYO STREET DROP OFF AND LOAD, TURN LEFT INTO RAMOTHIBE STREET DROP OFF AND LOAD, TURN LEFT INTO KGASOANE STREET, DROP OFF AND LOAD, TURN RIGHT INTO NCWADI STREET DROP OFF AND LOAD, TURN RIGHT INTO THEMA ROAD DROP OFF AND LOAD, PROCEED STRAIGHT INTO FALCRUM STREET DROP OFF AND LOAD, TURN RIGHT INTO PRINCE GEORGE STREET DROP OFF AND LOAD, TURN LEFT INTO MEYER DRIVE DROP OFF AND LOAD, TURN RIGHT INTO OFF ROAD DROP OF AND LOAD, TURN LEFT INTO SPRINGS WEST ROAD DROP OFF AND LOAD, TURN LEFT INTO INDUSTRIA ROAD DROP OFF AND LOAD, TURN LEFT INTO GOLD ROAD DROP OFF AND LOAD, PROCEED STRAIGHT INTO MAIN AVENUE DROP OFF AND LOAD, TURN RIGHT INTO SOUTH MAIN REEF ROAD DROP OFF AND LOAD,T URN LEFT INTO 1ST STREET DROP OFF AND LOAD,TURN LEFT INTO SPRINGS MAIN TAXI RANK.
- 7.1.1.1 SPRINGS MAIN TAXI RANK (Origin), REST IN PEACE SECTION (KWA THEMA) (Destination) -GPEMM(STA)2222.A2(1001OG1001VD00056023)FROM SPRINGS MAIN TAXI RANK LOAD, TURN RIGHT AT FIRST STREET, TURN RIGHT AT SOUTH MAIN REEF ROAD DROP OFF AND LOAD, TURN LEFT INTO PLANTATION ROAD

DROP OFF AND LOAD, TURN RIGHT INTO SPRINGS WEST ROAD DROP OFF AND LOAD, TURN LEFT INTO VLAKFONTEIN ROAD DROP OFF AND LOAD, PROCEED STRAIGHT AND JOIN JOE MZAMANE DRIVE DROP OFF AND LOAD. TURN RIGHT INTO KGASOANE STREET DROP OFF AND LOAD, TURN LEFT INTO MOTLAPING STREET DROP OFF AND LOAD, TURN RIGHT INTO HUMA STREET DROP OFF AND LOAD, TURN LEFT INTO MARULE STREET DROP OFF AND LOAD, TURN RIGHT INTO HUMA STREET DROP OFF AND LOAD, TURN LEFT INTO MARULE STREET DROP OFF AND LOAD, TURN RIGHT INTO BLOSSE STREET DROP OFF AND LOAD, TURN LEFT INTO RAMPELE STREET DROP OFF AND LOAD, TURN RIGHT INTO NKOSI STREET DROP OFF AND LOAD, TURN LEFT INTO JOB MASEKO STREET DROP OFF AND LOAD, TURN RIGHT INTO THEMA ROAD DROP OFF AND LOAD, TURN RIGHT INTO SPRINGS WEST ROAD R554(WITPOORT) DROP OFF AND LOAD, PROCEED STRAIGHT AND TURN LEFT INTO 2ND AVENUE DROP OFF AND LOAD, TURN RIGHT INTO SPRINGS MAIN TAXI RANK DROP OFF AND LOAD.

- 7.1.1.1 SPRINGS MAIN TAXI RANK (Origin), EXTENSION 2 &4 (KWA THEMA) (Destination) -GPEMM(STA)2222.A5(1001OG1001VG00056026)FROM SPRINGS MAIN TAXI RANK LOAD, TURN RIGHT AT FIRST STREET, TURN RIGHT AT SOUTH MAIN REEF ROAD DROP OFF AND LOAD, TURN LEFT INTO PLANTATION ROAD DROP OFF AND LOAD, TURN RIGHT INTO SPRINGS WEST ROAD DROP OFF AND LOAD, TURN LEFT INTO TONKMETER ROAD DROP OFF AND LOAD, TURN RIGHT INTO RIETFONTEIN ROAD DROP OFF AND LOAD, TURN LEFT INTO JOE MZAMANE STREET DROP OFF AND LOAD , TURN LEFT INTO SAM NGEMA DRIVE DROP OFF AND LOAD, TURN LEFT INTO KGASOANE STREET, DROP OFF AND LOAD , TURN RIGHT INTO MASEBENI STREET DROP OFF AND LOAD, TURN LEFT INTO MOJELA STREET DROP OFF AND LOAD AND RETURN BACK SAME ROUTE TO SPRINGS MAIN TAXI RANK DROP OFF AND LOAD.
- 7.1.1.1 SPRINGS MAIN TAXI RANK (Origin), EXTENSION 2 (KWA THEMA) (Destination) -GPEMM(STA)2222.A4(1001OG1001VF00056025)FROM SPRINGS MAIN TAXI RANK LOAD, TURN RIGHT AT FIRST STREET, TURN RIGHT AT SOUTH MAIN REEF ROAD DROP OFF AND LOAD, TURN LEFT INTO PLANTATION ROAD DROP OFF AND LOAD, TURN RIGHT INTO SPRINGS WEST ROAD DROP OFF AND LOAD, TURN LEFT INTO VLAKFONTEIN ROAD DROP OFF AND LOAD, PROCEED STRAIGHT AND JOIN JOE MZAMANE DRIVE DROP OFF AND LOAD, TURN LEFT INTO SAM NGEMA DRIVE DROP OFF AND LOAD, TURN RIGHT INTO KGASOANE STREET DROP OFF AND LOAD, TURN LEFT INTO SAM NGEMA DRIVE DROP OFF AND LOAD, TURN RIGHT INTO MARULE STREET DROP OFF AND LOAD,TURN LEFT INTO SEPTEMBER STREET DROP OFF AND LOAD, TURN LEFT INTO MASEBENI STREET DROP OFF AND LOAD,TURN RIGHT INTO KGASOANE STREET DROP OFF AND LOAD,TURN LEFT INTO TONKMETER ROAD DROP OFF AND LOAD,TURN RIGHT INTO SPRINGS WEST ROAD DROP OFF AND LOAD,TURN LEFT INTO PLANTATION ROAD DROP OFF AND LOAD,TURN RIGHT INTO SOUTH MAIN REEF ROAD,TURN LEFT INTO 1ST STREET,TURN LEFT INTO SPRINGS MAIN TAXI RANK.
- 7.1.1.1 SPRINGS MAIN TAXI RANK (Origin), SELCOURT TAXI RANK (Destination) -GPEMM(STA)2223(1001OG1001VI00056028)FROM SPRINGS MAIN TAXI RANK LOAD, TURN RIGHT AT FIRST STREET, TURN LEFT INTO 5TH AVENUE, TURN RIGHT AT THIRD STREET PROCEED STRAIGHT AND JOIN NIGEL ROAD, DROP OFF AND LOAD, TURN LEFT INTO CHARTERLAND AVENUE, TURN RIGHT INTO SELCOURT TAXI RANK DROP OFF AND LOAD.
- 7.1.1.1 SPRINGS MAIN TAXI RANK (Origin), EXTENSION 3(KWA THEMA) (Destination) -GPEMM(STA)2222.A6(1001OG1001VH00056027)FROM SPRINGS MAIN TAXI RANK LOAD, TURN RIGHT AT FIRST STREET, TURN RIGHT AT SOUTH MAIN REEF ROAD DROP OFF AND LOAD, TURN LEFT INTO PLANTATION ROAD DROP OFF AND LOAD, TURN RIGHT INTO SPRINGS WEST ROAD DROP OFF AND LOAD, TURN LEFT INTO TONKMETER ROAD DROP OFF AND LOAD, TURN RIGHT INTO KGASOANE STREET DROP OFF AND LOAD, TURN LEFT INTO MASEBENI STREET DROP OFF AND LOAD, TURN RIGHT INTO SEPTEMBER STREET DROP OFF AND LOAD, TURN LEFT INTO MARULE STREET DROP OFF AND LOAD, TURN RIGHT INTO KGASOANE STREET DROP OFF AND LOAD, TURN LEFT INTO JOE MZAMANE STREET DROP OFF AND LOAD AND RETURN BACK SAME ROUTE TO SPRINGS MAIN TAXI RANK.
- 7.1.1.1 SPRINGS MAIN TAXI RANK (Origin), ENSTRA TEMPORARY ALLOCATED TAXI RANK NEXT TO CARLETON PAPER AT 3RD STREET (Destination) - GPEMM(STA)2224(1001OG1001VJ00056030)FROM SPRINGS MAIN TAXI RANK LOAD, TURN LEFT INTO FIRST STREET, TURN LEFT INTO 1ST AVENUE, TURN LEFT INTO 4TH AVENUE, PROCEED STRAIGHT AND TURNN RIGHT INTO 3RD STREET, PROCEED STRAIGHT AND TURN RIGHT INTO ENSTRA TEMPORARAY ALLOCATED TAXI RANK INTO AT 3RD STREET DROP OFF AND LOAD AND RETURN BACK SAME ROUTE TO SPRINGS MAIN TAXI RANK.
- 7.1.1.1 SPRINGS MAIN TAXI RANK (Origin), SELCOURT TAXI RANK (Destination) -GPEMM(STA)2223.A1(1001OG1001VI00056029)FROM SPRINGS MAIN TAXI RANK LOAD, TURN RIGHT INTO FIRST STREET, TURN LEFT INTO 5TH AVENUE, TURN RIGHT AT THIRD STREET PROCEED STRAIGHT AND JOIN NIGEL ROAD, DROP OFF AND LOAD, TURN LEFT INTO DAVIS DRIVE DROP OFF AND LOAD, TURN LEFT INTO JAN SMUTS STREET DROP OFF AND LOAD, TURN RIGHT INTO WIT ROAD DROP OFF AND LOAD, TURN LEFT INTO JANSEN ROAD DROP OFF AND LOAD, TURN RIGHT INTO HASSETT ROAD DROP OFF AND LOAD, TURN RIGHT INTO COWAN ROAD DROP OFF AND LOAD, TURN RIGHT INTO BUTLER STREET, DROP OFF AND LOAD, TURN LEFT INTO WIT STREET DROP OFF AND LOAD, TURN RIGHT INTO CHARTERLAND AVENUE, DROP OFF AND LOAD, TURN LEFT INTO SELCOURT TAXI RANK DROP OFF AND LOAD.

- 7.1.1.1 SPRINGS MAIN TAXI RANK (Origin), DUDUZA NALA TAXI RANK (Destination) -GPEMM(STA)2225.A1(1001OG1001O600056032)FROM SPRINGS MAIN TAXI RANK LOAD, TURN RIGHT AT FIRST STREET, TURN RIGHT AT SOUTH MAIN REEF ROAD DROP OFF AND LOAD, TURN LEFT INTO PLANTATION ROAD DROP OFF AND LOAD, TURN RIGHT INTO SPRINGS WEST ROAD DROP OFF AND LOAD, TURN LEFT INTO TONKMETER ROAD DROP OFF AND LOAD, PROCEED STRAIGHT INTO SONNEKRAAL STREET DROP OFF, TURN LEFT INTO NDUDULA STREET DROP OFF, TURN LEFT INTO NALA STREET DROP OFF, TURN LEFT INTO DUDUZA NALA TAXI RANK DROP OFF AND LOAD AND RETURN BACK SAME ROUTE TO SPRINGS MAIN TAXI RANK.
- 7.1.1.2 SPRINGS MAIN TAXI RANK (Origin), DUDUZA NALA TAXI RANK (Destination) -GPEMM(STA)2225(1001OG1001O600056031)FROM SPRINGS MAIN TAXI RANK LOAD, TURN RIGHT INTO FIRST STREET, TURN LEFT INTO FIFTH AVENUE, TURN RIGHT INTO THIRD STREET PROCEED THEN JOIN NIGEL ROAD PROCEED, PASS DUNNOTAR TAXI RANK, DROP OFF, TURN RIGHT TO VLAKFONTEIN ROAD DROP OFF, TURN LEFT INTO SONNERKRAAL ROAD, TURN LEFT INTO NDUDULA STREET,TURN LEFT INTO NALA STREET, TURN LEFT INTO DUDUZA NALA TAXI RANK DROP OFF AND LOAD AND RETURN BACK SAME ROUTE TO SPRINGS MAIN TAXI RANK.
- 7.1.1.2 SPRINGS MAIN TAXI RANK (Origin), TUGELA -FERRY TAXI RANK (Destination) -GPEMM(STA)2206(1001OG1001YG00056428)FROM SPRINGS MAIN TAXI RANK LOAD, TURN LEFT INTO FIRST STREET, TURN RIGHT INTO FIRST AVENUE, TURN LEWFT INTO ERMELO ROAD R29, TURN RIGHT INTO WIT ROAD .PROCEED STRAIGHT INTO NIGEL ROAR R51.PROCEED STRAIGHT AND JOIN R42, TURN LEFT INTO HARRYSMITH N3, OFF RAMP INTO NELSON MANDELA DRIVE , PROCEED STRAIGHT AND JOIN VOLRUST ROAD R23, PROCEED STRAIGHT INTO DAN PIENAAR STREET, TURN LEFT INTO JOUBERT STREET, TURN RIGHT INTO LANGSNEK STREET, TURN, LEFT INTO VOLKRUST TAXI RANK DROP OFF, TURN LEFT INTO ALLEN STREET, TURN RIGHT INTO KERKLAND STREET, TURN RIGHT INTO VOORTREKKER STREET, PROCEED STRAIGHT INTO NEW CASTLE ROAD N11./ R34, PROCEED STRAIGHT WITH VOORTREKKER STREET INTO NEW CASTLE TAXI RANK DROP OFF, PROCEED STRAIGHT WITH VOORTREKKER STREET, INTO KERKLAND STREET. TURN RIGHT INTO ALLEN STREET.PROCEED STRAIGHT INTO LADYSMITH ROAD N11,TURN LEFT INTO R68 DUNDEE ROAD, PROCEED STRAIGHT INTO KARREL LANDMAN STREET, PROCEED STRAIGHT INTO VICTORIA STREET, PROCEED STRAIGHT INTO DUNDEE MAIN TAXI RANK DROP OFF, TURN RIGHT INTO WILSON STREET, PROCEED STRAIGHT INTO GREYTOWN ROAD R33, PROCEED STRAIGHT INTO POMEROY STREET, TURN LEFT INTO POMEROY TAXI RANK DROP OFF, RETURN BACK TO POMEROY ROAD R33, PROCEED STRAIGHT INTO CHIEFS SKRAAL DROP OFF ALONG THE ROUTE, PROCEED STRAIGHT INTO NGIDI STORE DROP OFF.PROCEED STRAIGHT INTO TUGELA FERRY MAIN STREET.TURN LEFT INTO INKANYEZI CASH & CARRY COMPLEX, INTO TUGELA FERRY TAXI RANK DROP OFF AND LOAD AND RETURN BACK SAME ROUTE TO SPRINGS TAXI RANK.

1) AOGPGP0125518 2) AM SEBOANE 6609305408082 3	3) PO BOX 1719, JANE FURSE, POLOKWANE, 1085 TEMBISA LONG DISTANCE TAXI ASSOCIATION			
4) not available New OL	5) 1 x 15 (Seating)			
6)	Gazette Number: EKU - New App 31 (10 Sep 2018)			

7.1.) Proposed List of Routes

7.1.1.) Minibus taxi-type service

- 7.1.1.1. OAKMOOR WEST TAXI RANK (Origin), ELLISRUS TAXI RANK\* (Destination) -GPEMM(TELDTA)2601(1001XD1001XE00056266)FROM OAKMOOR WEST TAXI RANK LOAD, JOIN MBIZA STREET TURN RIGHT INTO NAMANI STREET, TURN RIGHT INTO M57,TURN LEFT AND PROCEED STRAIGHT TO JOIN M57 TURN RIGHT INTO R562,TURN LEFT INTO R21,TURN LEFT INTO N1, PROCEED STRAIGHT TO KRANSKOP TOLLGATE,TURN LEFT INTO R33, PROCEED STRAIGHT AND JOIN ELLISRUS R33,PROCEED STRAIGHT TO R517,PROCEED STRAIGHT AND JOIN ELLISRUS R33 TURN RIGHT INTO R510, TURN RIGHT AND TURN LEFT INTO TO FOX ODENDAAR STREET,TURN LEFT INTO HENDRICK STREET TO ELLISRUS TAXI RANK DROP OFF AND LOAD AND RETURN BACK SAME ROUTE TO OAKMOOR WEST TAXI RANK.
- 7.1.1.2. OAKMOOR WEST TAXI RANK (Origin), LEPOROGONG TAXI RANK\* (Destination) -GPEMM(TELDTA)2602(1001XD1001XF00056267)FROM OAKMOOR WEST TAXI RANK LOAD, JOIN MBIZA STREET, TURN RIGHT INTO NAMANI STREET TURN RIGHT INTO M57, TURN LEFT INTO R21, TURN LEFT TO JOIN N1, TURN LEFT INTO R519, TURN RIGHT INTO R579, TURN RIGHT INTO R37, DROP OFF AT SEROBANENG VILLAGE, PROCEED STRAIGHT TO R37, TURN RIGHT INTO LEROPORONG TAXI RANK DROP OFF AND LOAD AND RETURN BACK THE SAME ROUTE TO OAKMOOR WEST TAXI RANK.
- 7.1.1.3. OAKMOOR WEST TAXI RANK (Origin), KWANDEBELE (MATSHIDING VILLAGE )TAXI RANK \* (Destination) -GPEMM(TELDTA)2603(1001XD1001XG00056268)FROM OAKMOOR WEST TAXI RANK LOAD JOIN MBIZA STREET, TURN RIGHT INTO NAMANI STREET, TURN RIGHT INTO M57,TURN LEFT INTO R25,TURN RIGHT INTO R50,TURN LEFT TO JOIN R25,TURN LEFT TO JOIN R568, PROCEED AND TO JOIN R513,TURN RIGHT INTO

ENKANGALA TAXI RANK DROP OFF, PROCEED STRAIGHT INTO R513, PROCEED STRAIGHT AND JOIN R568, TURN RIGHT INTO KWAMHLANGA TAXI RANK DROP OFF, TURN RIGHT INTO R573 PROCEED STRAIGHT TO KWAGGAFONTEIN TAXI RANK DROP OFF, PROCEED STRAIGHT TO JOIN R573, TURN RIGHT TO MOTETI TAXI RANK DROP OFF, PROCEED STRAIGHT TO JOIN R573 TURN LEFT INTO MATSHIDING VILLAGE TAXI RANK DROP OFF AND LOAD AND RETURN WITH MOLOTO ROAD TURN LEFT INTO R513 AND JOIN ZAMBEZI ROAD, TURN LEFT INTO N1, PROCEED STRAIGHT AND TURN LEFT INTO R21, TURN RIGHT INTO R562, TURN LEFT INTO M57, DROP OFF ALONG THE ROUTE AT OAKMOOR STATION PROCEED STRAIGHT TO JOIN PRETORIA ROAD, TO KEMPTON PARK TAXI RANK DROP OFF, PROCEED STRAIGHT WITH PRETORIA ROAD TURN LEFT INTO JOIN PRETORIA ROAD TURN LEFT INTO SHARON ROAD AND TURN LEFT INTO GRAFT ROAD TO JOIN PRETORIA ROAD TURN LEFT INTO SHARON ROAD AND TURN RIGHT INTO SHORT STREET JOIN WATSON STREET, TURN LEFT INTO HIGH STREET, TURN LEFT INTO PLANTATION ROAD, TURN LEFT INTO GERMISTON TAXI RANK DROP OFF RETURN BACK SAME ROUTE TO JOIN M57, TURN LEFT INTO SHORT STREET AND TURN LEFT INTO MBIZA STREET TO JOIN M57, TURN LEFT INTO SHORT STREET JOIN WATSON STREET, TURN LEFT INTO HIGH STREET, TURN LEFT INTO PLANTATION ROAD, TURN LEFT INTO GERMISTON TAXI RANK DROP OFF RETURN BACK SAME ROUTE TO JOIN M57, TURN LEFT INTO NAMANI STREET AND TURN LEFT INTO MBIZA STREET TO JOIN OAKMOOR WEST TAXI RANK.

- 7.1.1.4. OAKMOOR WEST TAXI RANK (Origin), OHRISTARD TAXI RANK\* (Destination) -GPEMM(TELDTA)2604(1001XD1001XH00056269)FROM WEST TAXI RANK LOAD JOIN MBIZA STREET, TURN RIGHT INTO NAMANI STREET, TURN RIGHT INTO M57,TURN LEFT INTO R25,TURN RIGHT INTO R50,TURN LEFT TO JOIN R25, TURN RIGHT INTO N4 PASS WITBANK,PASS MIDDLEBURG TURN LEFT INTO R36 IN BALFAST,PROCEED STRAIGHT AND PASS LICHTENBURG TO OHRISTARD TAXI RANK DROP OFF,PROCEED STRAIGHT TO LEBOYENG VILLAGE DROP OFF, RETURN BACK TO OHRISTARD TAXI RANK LOAD AND RETURN BACK THE SAME ROUTE TO OAKMOOR WEST TAXI RANK.
- 7.1.1.5. OAKMOOR WEST TAXI RANK (Origin), JANE FURSE TAXI RANK\* (Destination) -GPEMM(TELDTA)2605(1001XD1001XI00056270)FROM OAKMOOR WEST TAXI RANK LOAD JOIN MBIZA STREET, TURN RIGHT INTO REV RTJ NAMANE STREET, TURN RIGHT INTO M57,TURN LEFT INTO R25,TURN RIGHT INTO R50,TURN LEFT TO JOIN R25, PROCEED STRAIGHT AND PASS BRONKHORSTSPRUIT,PASS VERINA,TURN RIGHT AND JOIN R33 ,PASS GROBLERSDAAL DROP OFF ALONG THE ROUTE ,TURN LEFT INTO D1547 MOTETEMA ROAD DROP OFF TURN LEFT INTO D4397 ROAD DROP OFF ALONG THE ROUTE AND PROCEED STRAIGHT TO JANE FURSE TAXI RANK DROP OFF AND LOAD, RETURN BACK THE SAME ROUTE TO OAKMOOR WEST TAXI RANK.
- 7.1.1.6. OAKMOOR WEST TAXI RANK (Origin), ZEBEDIELA TAXI RANK\* (Destination) -GPEMM(TELDTA)2607(1001XD1001XK00056272)FROM OAKMOOR WEST TAXI RANK LOAD, JOIN MBIZA STREET, TURN RIGHT INTO REV. RTJ NAMANE STREET TURN RIGHT INTO M57, TURN LEFT INTO R21, TURN LEFT TO JOIN N1, TURN LEFT INTO R519, TURN RIGHT INTO ZEBEDIELA TAXI RANK DROP OFF PROCEED STRAIGHT TO JOIN R519,TURN RIGHT INTO R579, PROCEED STRAIGHT AND TURN RIGHT INTO LEBOWAKGOMO TAXI RANK DROP OFF PROCEED STRAIGHT AND JOIN R579, TURN RIGHT INTO R37, PROCEED STRAIGHT AND TURN LEFT INTO SEROBANENG VILLAGE DROP OFF AND RETURN BACK TO JOIN LEBOWAKGOMO TAXI RANK LOAD AND RETURN BACK TO ZEBEDIELA TAXI RANK LOAD, TURN LEFT INTO R519, TURN LEFT INTO N1 PROCEED STRAIGHT AND TURN LEFT INTO R21, TURN RIGHT INTO M57, TURN RIGHT INTO REV. RTJ NAMANE STREET AND TURN LEFT INTO MBIZA STREET AND PROCEED STRAIGHT INTO OAKMOOR TAXI RANK.
- 7.1.1.7. OAKMOOR WEST TAXI RANK (Origin), PIETERSBURG TAXI RANK\* (Destination) -GPEMM(TELDTA)2606(1001XD1001XJ00056271)FROM OAKMOOR WEST TAXI RANK LOAD JOIN MBIZA STREET TURN RÌGHT INTO REV. RTJ NAMANE ROAD TURN RIGHT INTO TEMBISA NEW ROUTE TURN LEFT INTO OLD PRETORIA ROAD M57, TURN RIGHT INTO R562, TURN LEFT INTO R21, TURN RIGHT INTO N1 PROCEED STRAIGHT INTO GRANSKOP TOLL GATE PROCEED STRAIGHT INTO NABOOMSPRUIT PASS MOKOPANE PROCEED STRAIGHT INTO GROBLER STREET AND TURN LEFT INTO CHURCH STREET DROP OFF PROCEED STRAIGHT TO PICK 'N PAY DROP OFF AND TURN LEFT INTO EXCLECIA STREET AND TURN RIGHT INTO INDIAN CENTRE DROP OFF AND PROCEED STRAIGHT INTO PAUL KRUGER STREET PROCEED STRAIGHT TO PIETERSBURG TAXI RANK DROP OFF AND LOAD AND RETURN BACK TO R21 TURN LEFT AND TURN RIGHT TO R562, TURN LEFT TO MADIBA DRIVE DROP OFF AND PROCEED STRAIGHT TO WINNIE MANDELA TAXI RANK DROP OFF RETURN BACK TO MADIBA DRIVE AND JOIN R562, TURN LEFT INTO SOUTH WARD DRIVE, TURN RIGHT INTO RIVERSIDE STREET DROP OFF PROCEED STRAIGHT INTO SCORE SHOPPING CENTRE DROP OFF TURN LEFT INTO AUGUST DRIVE PROCEED AND DROP OFF AT EMTHONJENI TAXI RANK DROP OFF AND PROCEED STRAIGHT AND TURN LEFT INTO BOSCH STREET AND JOIN TUINFUINTER CRESCENT, TURN LEFT INTO FALCON ROAD DROP OFF AND TURN RIGHT INTO MODDERFONTEIN ROAD PROCEED STRAIGHT TO MAYIBUYE SHOPPING CENTRE DROP OFF AND TURN LEFT INTO FREEDOM ROAD AT PHOMOLONG TAXI RANK DROP OFF PROCEED STRAIGHT ON FREEDOM ROAD AND TURN LEFT INTO ANDREW MAPHETO DRIVE, PROCEED STRAIGHT AND JOIN BRIAN MAZIBUKO STREET TURN NRIGHT INTO NYATHI STREET INTO OAKMOOR WEST TAXI RANK.
- 7.1.1.8. OAKMOOR WEST TAXI RANK (Origin), VENDA TAXI RANK(MVUSULUDZO)\* (Destination) -GPEMM(TELDTA)2609(1001XD1001XM00056274)FROM OAKMOOR WEST TAXI RANK LOAD, JOIN MBIZA STREET

TURN RIGHT INTO REV. RTJ NAMANE ROAD TURN RIGHT INTO TEMBISA NEW ROUTE TURN LEFT INTO OLD PRETORIA ROAD M57, TURN RIGHT INTO R562, TURN LEFT INTO R21, TURN RIGHT INTO N1 PROCEED STRAIGHT INTO GRANSKOP TOLL GATE PROCEED STRAIGHT INTO NABOOMSPRUIT PASS MOKOPANE PROCEED STRAIGHT INTO GROBLER STREET TURN LEFT INTO MARKS STREET, PROCEED STRAIGHT AND JOIN LANDROS MARE TURN RIGHT INTO N1, PASS BOTLOKWA TAXI RANK DROP OFF AND PROCEED STRAIGHT ON N1, TO MAKHADO TAXI RANK DROP OFF TURN RIGHT AND JOIN LEFT INTO MARKS STREET TURN LEFT INTO MARKS STREET, PROCEED STRAIGHT ON N1, TO MAKHADO TAXI RANK DROP OFF TURN RIGHT AND JOIN R524 TO THOHOYANDOU TURN LEFT INTO MAIN ROAD TURN RIGHT INTO THE DEPARTMENT OF LABOUR TURN LEFT INTO MVUSULUDZO TAXI RANK DROP OFF AND LOAD, RETURN BACK THE SAME ROUTE TO OAKMOOR WEST TAXI RANK.

- 7.1.1.9. OAKMOOR WEST TAXI RANK (Origin), GIYANE TAXI RANK\* (Destination) -GPEMM(TELDTA)2608(1001XD1001XL00056273)FROM OAKMOOR WEST TAXI RANK LOAD, JOIN MBIZA STREET TURN RIGHT INTO RTJ NAMANI ROAD TURN RIGHT INTO TEMBISA NEW ROAD TURN LEFT INTO OLD PRETORIA ROAD M57, TURN RIGHT INTO R562, TURN LEFT INTO R21, TURN RIGHT INTO N1 PROCEED STRAIGHT INTO GRANSKOP TOLL GATE PROCEED STRAIGHT INTO NABOOMSPRUIT PASS MOKOPANE PROCEED STRAIGHT INTO GROBLER STREET TURN LEFT INTO MUNNIK STREET,JOIN R526,PROCEED STRAIGHT TO GIYANE MOEKETSI DROP OFF AT MAPHALLE VILLAGE AND PROCEED STRAIGHT TO GIYANE TAXI RANK DROP OFF AND LOAD, RETURN BACK THE SAME ROUTE TO OAKMOOR WEST TAXI RANK.
- 7.1.1.1 OAKMOOR WEST TAXI RANK (Origin), BURGERSFORTH TAXI RANK\* (Destination) -GPEMM(TELDTA)2610(1001XD1001XN00056275)FROM OAKMOOR WEST TAXI RANK LOAD, JOIN MBIZA STREET, TURN RIGHT INTO REV. RTJ NAMANE STREET, TURN RIGHT INTO M57,TURN LEFT INTO R25,TURN RIGHT INTO R50,TURN LEFT INTO JOIN R25, TURN RIGHT INTO N4, TURN LEFT INTO MIDDLEBURG R555, PROCEED STRAIGHT INTO BURGERSFORTH, TURN RIGHT INTO BURGERSFORTH TAXI RANK DROP OFF AND LOAD AND RETURN BACK SAME ROUTE TO OAKMOOR WEST RAXI RANK.
- 7.1.1.1 OAKMOOR WEST TAXI RANK (Origin), BOCHUM TAXI RANK\* (Destination) -GPEMM(TELDTA)2611(1001XD1001XO00056276)FROM OAKMOOR WEST TAXI RANK LOAD JOIN MBIZA STREET TURN RIGHT INTO RTJ NAMANI ROAD TURN RIGHT INTO TEMBISA NEW ROUTE TURN LEFT INTO OLD PRETORIA ROAD M57, TURN RIGHT INTO R562, TURN LEFT INTO R21, TURN RIGHT INTO N1 PROCEED STRAIGHT INTO GRANSKOP TOLL GATE PROCEED STRAIGHT INTO NABOOMSPRUIT PASS MOKOPANE PROCEED STRAIGHT INTO GROBLER STREET TURN LEFT INTO MARKS STREET,PROCEED STRAIGHT AND JOIN WITKLIP STREET, PROCEED STRAIGHT TO JOIN R521,PROCEED STRAIGHT TO DENDRON AND TURN LEFT INTO MAIN ROAD INTO BOCHUM TAXI RANK DROP OFF AND LOAD, RETURN BACK THE SAME ROUTE TO OAKMOOR WEST TAXI RANK.
- 7.1.1.1 OAKMOOR WEST TAXI RANK (Origin), HAMMANSKRAAL MAIN TAXI RANK (Destination) -GPEMM(TELDTA)2612(1001XD1001N110057153)FROM OAKMOOR WEST TAXI RANK LOAD JOIN MBIZA STREET TURN RIGHT INTO NAMANI STREET, TURN RIGHT INTO M57, TURN LEFT AND PROCEED STRAIGHT TO JOIN M57 TURN RIGHT INTO R562, TURN LEFT INTO R21, TURN LEFT INTO N1, TURN LEFT INTO HAAM STREET TURN RIGHT INTO R101, TURN LEFT INTO HAMMANSKRAAL TAXI RANK DROP OFF AND LOAD, RETURN BACK THE SAME ROUTE TO OAKMOOR WEST TAXI RANK.
- 1) AOGPGP0125518 2) AM SEBOANE 6609305408082<br/>43) PO BOX 1719, JANE FURSE, POLOKWANE, 1085<br/>TEMBISA LONG DISTANCE TAXI ASSOCIATION4) not availableNew OL5) 1 x 22 (Seating)6)Gazette Number:EKU New App 31 (10 Sep 2018)
- 7.1.) Proposed List of Routes
- 7.1.1.) Minibus taxi-type service
- 7.1.1.1. OAKMOOR WEST TAXI RANK (Origin), HAMMANSKRAAL MAIN TAXI RANK (Destination) -GPEMM(TELDTA)2612(1001XD1001N110057153)FROM OAKMOOR WEST TAXI RANK LOAD JOIN MBIZA STREET TURN RIGHT INTO NAMANI STREET, TURN RIGHT INTO M57, TURN LEFT AND PROCEED STRAIGHT TO JOIN M57 TURN RIGHT INTO R562, TURN LEFT INTO R21, TURN LEFT INTO N1, TURN LEFT INTO HAAM STREET TURN RIGHT INTO R101, TURN LEFT INTO HAMMANSKRAAL TAXI RANK DROP OFF AND LOAD, RETURN BACK THE SAME ROUTE TO OAKMOOR WEST TAXI RANK.
- 7.1.1.2. OAKMOOR WEST TAXI RANK (Origin), BURGERSFORTH TAXI RANK\* (Destination) -GPEMM(TELDTA)2610(1001XD1001XN00056275)FROM OAKMOOR WEST TAXI RANK LOAD, JOIN MBIZA STREET, TURN RIGHT INTO REV. RTJ NAMANE STREET, TURN RIGHT INTO M57,TURN LEFT INTO R25,TURN RIGHT INTO R50,TURN LEFT INTO JOIN R25, TURN RIGHT INTO N4, TURN LEFT INTO MIDDLEBURG R555, PROCEED

STRAIGHT INTO BURGERSFORTH, TURN RIGHT INTO BURGERSFORTH TAXI RANK DROP OFF AND LOAD AND RETURN BACK SAME ROUTE TO OAKMOOR WEST RAXI RANK.

- 7.1.1.3. OAKMOOR WEST TAXI RANK (Origin), BOCHUM TAXI RANK\* (Destination) -GPEMM(TELDTA)2611(1001XD1001XO00056276)FROM OAKMOOR WEST TAXI RANK LOAD JOIN MBIZA STREET TURN RIGHT INTO RTJ NAMANI ROAD TURN RIGHT INTO TEMBISA NEW ROUTE TURN LEFT INTO OLD PRETORIA ROAD M57, TURN RIGHT INTO R562, TURN LEFT INTO R21, TURN RIGHT INTO N1 PROCEED STRAIGHT INTO GRANSKOP TOLL GATE PROCEED STRAIGHT INTO NABOOMSPRUIT PASS MOKOPANE PROCEED STRAIGHT INTO GROBLER STREET TURN LEFT INTO MARKS STREET,PROCEED STRAIGHT AND JOIN WITKLIP STREET, PROCEED STRAIGHT TO JOIN R521,PROCEED STRAIGHT TO DENDRON AND TURN LEFT INTO MAIN ROAD INTO BOCHUM TAXI RANK DROP OFF AND LOAD, RETURN BACK THE SAME ROUTE TO OAKMOOR WEST TAXI RANK.
- 7.1.1.4. OAKMOOR WEST TAXI RANK (Origin), GIYANE TAXI RANK\* (Destination) -GPEMM(TELDTA)2608(1001XD1001XL00056273)FROM OAKMOOR WEST TAXI RANK LOAD, JOIN MBIZA STREET TURN RIGHT INTO RTJ NAMANI ROAD TURN RIGHT INTO TEMBISA NEW ROAD TURN LEFT INTO OLD PRETORIA ROAD M57, TURN RIGHT INTO R562, TURN LEFT INTO R21, TURN RIGHT INTO N1 PROCEED STRAIGHT INTO GRANSKOP TOLL GATE PROCEED STRAIGHT INTO NABOOMSPRUIT PASS MOKOPANE PROCEED STRAIGHT INTO GROBLER STREET TURN LEFT INTO MUNNIK STREET,JOIN R526,PROCEED STRAIGHT TO GIYANE MOEKETSI DROP OFF AT MAPHALLE VILLAGE AND PROCEED STRAIGHT TO GIYANE TAXI RANK DROP OFF AND LOAD, RETURN BACK THE SAME ROUTE TO OAKMOOR WEST TAXI RANK.
- 7.1.1.5. OAKMOOR WEST TAXI RANK (Origin), VENDA TAXI RANK(MVUSULUDZO)\* (Destination) -GPEMM(TELDTA)2609(1001XD1001XM00056274)FROM OAKMOOR WEST TAXI RANK LOAD, JOIN MBIZA STREET TURN RIGHT INTO REV. RTJ NAMANE ROAD TURN RIGHT INTO TEMBISA NEW ROUTE TURN LEFT INTO OLD PRETORIA ROAD M57, TURN RIGHT INTO R562, TURN LEFT INTO R21, TURN RIGHT INTO N1 PROCEED STRAIGHT INTO GRANSKOP TOLL GATE PROCEED STRAIGHT INTO NABOOMSPRUIT PASS MOKOPANE PROCEED STRAIGHT INTO GROBLER STREET TURN LEFT INTO MARKS STREET,PROCEED STRAIGHT AND JOIN LANDROS MARE TURN RIGHT INTO N1, PASS BOTLOKWA TAXI RANK DROP OFF AND PROCEED STRAIGHT ON N1, TO MAKHADO TAXI RANK DROP OFF TURN RIGHT AND JOIN R524 TO THOHOYANDOU TURN LEFT INTO MAIN ROAD TURN RIGHT INTO THE DEPARTMENT OF LABOUR TURN LEFT INTO MVUSULUDZO TAXI RANK DROP OFF AND LOAD, RETURN BACK THE SAME ROUTE TO OAKMOOR WEST TAXI RANK.
- 7.1.1.6. OAKMOOR WEST TAXI RANK (Origin), PIETERSBURG TAXI RANK\* (Destination) -GPEMM(TELDTA)2606(1001XD1001XJ00056271)FROM OAKMOOR WEST TAXI RANK LOAD JOIN MBIZA STREET TURN RIGHT INTO REV. RTJ NAMANE ROAD TURN RIGHT INTO TEMBISA NEW ROUTE TURN LEFT INTO OLD PRETORIA ROAD M57, TURN RIGHT INTO R562, TURN LEFT INTO R21, TURN RIGHT INTO N1 PROCEED STRAIGHT INTO GRANSKOP TOLL GATE PROCEED STRAIGHT INTO NABOOMSPRUIT PASS MOKOPANE PROCEED STRAIGHT INTO GROBLER STREET AND TURN LEFT INTO CHURCH STREET DROP OFF PROCEED STRAIGHT TO PICK 'N PAY DROP OFF AND TURN LEFT INTO EXCLECIA STREET AND TURN RIGHT INTO INDIAN CENTRE DROP OFF AND PROCEED STRAIGHT INTO PAUL KRUGER STREET PROCEED STRAIGHT TO PIETERSBURG TAXI RANK DROP OFF AND LOAD AND RETURN BACK TO R21 TURN LEFT AND TURN RIGHT TO R562, TURN LEFT TO MADIBA DRIVE DROP OFF AND PROCEED STRAIGHT TO WINNIE MANDELA TAXI RANK DROP OFF RETURN BACK TO MADIBA DRIVE AND JOIN R562.TURN LEFT INTO SOUTH WARD DRIVE. TURN RIGHT INTO RIVERSIDE STREET DROP OFF PROCEED STRAIGHT INTO SCORE SHOPPING CENTRE DROP OFF TURN LEFT INTO AUGUST DRIVE PROCEED AND DROP OFF AT EMTHONJENI TAXI RANK DROP OFF AND PROCEED STRAIGHT AND TURN LEFT INTO BOSCH STREET AND JOIN TUINFUINTER CRESCENT, TURN LEFT INTO FALCON ROAD DROP OFF AND TURN RIGHT INTO MODDERFONTEIN ROAD PROCEED STRAIGHT TO MAYIBUYE SHOPPING CENTRE DROP OFF AND TURN LEFT INTO FREEDOM ROAD AT PHOMOLONG TAXI RANK DROP OFF PROCEED STRAIGHT ON FREEDOM ROAD AND TURN LEFT INTO ANDREW MAPHETO DRIVE, PROCEED STRAIGHT AND JOIN BRIAN MAZIBUKO STREET TURN NRIGHT INTO NYATHI STREET INTO OAKMOOR WEST TAXI RANK.
- 7.1.1.7. OAKMOOR WEST TAXI RANK (Origin), ZEBEDIELA TAXI RANK\* (Destination) -GPEMM(TELDTA)2607(1001XD1001XK00056272)FROM OAKMOOR WEST TAXI RANK LOAD, JOIN MBIZA STREET, TURN RIGHT INTO REV. RTJ NAMANE STREET TURN RIGHT INTO M57, TURN LEFT INTO R21, TURN LEFT TO JOIN N1, TURN LEFT INTO R519, TURN RIGHT INTO ZEBEDIELA TAXI RANK DROP OFF PROCEED STRAIGHT TO JOIN R519,TURN RIGHT INTO R579, PROCEED STRAIGHT AND TURN RIGHT INTO LEBOWAKGOMO TAXI RANK DROP OFF PROCEED STRAIGHT AND JOIN R579, TURN RIGHT INTO R37, PROCEED STRAIGHT AND TURN LEFT INTO SEROBANENG VILLAGE DROP OFF AND RETURN BACK TO JOIN LEBOWAKGOMO TAXI RANK DROP AT ZEBEDIELA TAXI RANK LOAD, TURN LEFT INTO R519, TURN LEFT INTO N1 PROCEED STRAIGHT AND TURN LEFT INTO R21, TURN RIGHT INTO M57, TURN RIGHT INTO REV. RTJ NAMANE STREET AND TURN LEFT INTO MBIZA STREET AND PROCEED STRAIGHT INTO OAKMOOR TAXI RANK.

- 7.1.1.8. OAKMOOR WEST TAXI RANK (Origin), OHRISTARD TAXI RANK\* (Destination) -GPEMM(TELDTA)2604(1001XD1001XH00056269)FROM WEST TAXI RANK LOAD JOIN MBIZA STREET, TURN RIGHT INTO NAMANI STREET, TURN RIGHT INTO M57,TURN LEFT INTO R25,TURN RIGHT INTO R50,TURN LEFT TO JOIN R25, TURN RIGHT INTO N4 PASS WITBANK,PASS MIDDLEBURG TURN LEFT INTO R36 IN BALFAST,PROCEED STRAIGHT AND PASS LICHTENBURG TO OHRISTARD TAXI RANK DROP OFF,PROCEED STRAIGHT TO LEBOYENG VILLAGE DROP OFF, RETURN BACK TO OHRISTARD TAXI RANK LOAD AND RETURN BACK THE SAME ROUTE TO OAKMOOR WEST TAXI RANK.
- 7.1.1.9. OAKMOOR WEST TAXI RANK (Origin), JANE FURSE TAXI RANK\* (Destination) -GPEMM(TELDTA)2605(1001XD1001XI00056270)FROM OAKMOOR WEST TAXI RANK LOAD JOIN MBIZA STREET, TURN RIGHT INTO REV RTJ NAMANE STREET, TURN RIGHT INTO M57,TURN LEFT INTO R25,TURN RIGHT INTO R50,TURN LEFT TO JOIN R25, PROCEED STRAIGHT AND PASS BRONKHORSTSPRUIT,PASS VERINA,TURN RIGHT AND JOIN R33, PASS GROBLERSDAAL DROP OFF ALONG THE ROUTE, TURN LEFT INTO D1547 MOTETEMA ROAD DROP OFF TURN LEFT INTO D4397 ROAD DROP OFF ALONG THE ROUTE AND PROCEED STRAIGHT TO JANE FURSE TAXI RANK DROP OFF AND LOAD, RETURN BACK THE SAME ROUTE TO OAKMOOR WEST TAXI RANK.
- 7.1.1.1 OAKMOOR WEST TAXI RANK (Origin), LEPOROGONG TAXI RANK\* (Destination) -GPEMM(TELDTA)2602(1001XD1001XF00056267)FROM OAKMOOR WEST TAXI RANK LOAD, JOIN MBIZA STREET, TURN RIGHT INTO NAMANI STREET TURN RIGHT INTO M57, TURN LEFT INTO R21, TURN LEFT TO JOIN N1, TURN LEFT INTO R519, TURN RIGHT INTO R579, TURN RIGHT INTO R37, DROP OFF AT SEROBANENG VILLAGE, PROCEED STRAIGHT TO R37, TURN RIGHT INTO LEROPORONG TAXI RANK DROP OFF AND LOAD AND RETURN BACK THE SAME ROUTE TO OAKMOOR WEST TAXI RANK.
- 7.1.1.1 OAKMOOR WEST TAXI RANK (Origin), KWANDEBELE (MATSHIDING VILLAGE )TAXI RANK \* (Destination) -GPEMM(TELDTA)2603(1001XD1001XG00056268)FROM OAKMOOR WEST TAXI RANK LOAD JOIN MBIZA STREET, TURN RIGHT INTO NAMANI STREET, TURN RIGHT INTO M57, TURN LEFT INTO R25, TURN RIGHT INTO R50, TURN LEFT TO JOIN R25, TURN LEFT TO JOIN R568, PROCEED AND TO JOIN R513, TURN RIGHT INTO ENKANGALA TAXI RANK DROP OFF, PROCEED STRAIGHT INTO R513, PROCEED STRAIGHT AND JOIN R568, TURN RIGHT INTO KWAMHLANGA TAXI RANK DROP OFF, TURN RIGHT INTO R573 PROCEED STRAIGHT TO KWAGGAFONTEIN TAXI RANK DROP OFF, PROCEED STRAIGHT TO JOIN R573, TURN RIGHT TO MOTETI TAXI RANK DROP OFF, PROCEED STRAIGHT AND TURN LEFT TO JOIN R573 TURN LEFT INTO MATSHIDING VILLAGE TAXI RANK DROP OFF AND LOAD AND RETURN WITH MOLOTO ROAD TURN RIGHT INTO R513 AND JOIN ZAMBEZI ROAD, TURN LEFT INTO N1, PROCEED STRAIGHT AND TURN LEFT INTO R21, TURN RIGHT INTO R562, TURN LEFT INTO M57, DROP OFF ALONG THE ROUTE AT OAKMOOR STATION PROCEED STRAIGHT TO JOIN PRETORIA ROAD, TO KEMPTON PARK TAXI RANK DROP OFF, PROCEED STRAIGHT WITH PRETORIA ROAD TURN RIGHT INTO JET PARK ROAD TURN LEFT INTO GRAFT ROAD TO JOIN PRETORIA ROAD TURN LEFT INTO SHARON ROAD AND TURN RIGHT INTO MAIN REEF ROAD PASS PRIMROSE TURN LEFT INTO VICTORIA STREET AND JOIN M37, TURN LEFT INTO SHORT STREET JOIN WATSON STREET, TURN LEFT INTO HIGH STREET, TURN LEFT INTO PLANTATION ROAD, TURN LEFT INTO GERMISTON TAXI RANK DROP OFF RETURN BACK SAME ROUTE TO JOIN M57, TURN LEFT INTO NAMANI STREET AND TURN LEFT INTO MBIZA STREET TO JOIN OAKMOOR WEST TAXI RANK.
- 7.1.1.1 OAKMOOR WEST TAXI RANK (Origin), ELLISRUS TAXI RANK\* (Destination) -GPEMM(TELDTA)2601(1001XD1001XE00056266)FROM OAKMOOR WEST TAXI RANK LOAD, JOIN MBIZA STREET TURN RIGHT INTO NAMANI STREET ,TURN RIGHT INTO M57,TURN LEFT AND PROCEED STRAIGHT TO JOIN M57 TURN RIGHT INTO R562,TURN LEFT INTO R21,TURN LEFT INTO N1, PROCEED STRAIGHT TO KRANSKOP TOLLGATE,TURN LEFT INTO R33, PROCEED STRAIGHT AND JOIN ELLISRUS R33,PROCEED STRAIGHT TO R517,PROCEED STRAIGHT AND JOIN ELLISRUS R33 TURN RIGHT INTO R510, TURN RIGHT AND TURN LEFT INTO TO FOX ODENDAAR STREET,TURN LEFT INTO HENDRICK STREET TO ELLISRUS TAXI RANK DROP OFF AND LOAD AND RETURN BACK SAME ROUTE TO OAKMOOR WEST TAXI RANK.

1) AOGPGP0125520 2) PJ Mathebula 6003145260087 4	<ol> <li>6672 GULE STREET, DAVEYTON, BENONI, 1520 Benoni Taxi Association</li> </ol>
<ol> <li>4) not available New OL</li> <li>6)</li> </ol>	5) 1 x 15 (Seating) Gazette Number: EKU - New App 31 (10 Sep 2018)
7.1.) Proposed List of Routes	

- 7.1.1.) Minibus taxi-type service
- 7.1.1.1. ETWATWA WEST TAXI RANK (Origin), HOSPITAL ROAD TAXI RANK (NORTHMEAD) (Destination) -GPEMMBTA0106A1(1001JI1000KP00051277)FROM BARCELONA TAXI RANK LOAD, PROCEED STRAIGHT INTO

ETWATWA WEST TAXI RANK LOAD, PROCEED STRAIGHT INTO KOPIE MOTEBANG AVENUE, TURN RIGHT INTO HOLLFONTEIN ROAD, TURN RIGHT INTO N12, OFF RAMP INTO SNAKE ROAD, TURN RIGHT INTO PRETORIA ROAD, TURN LEFT INTO 11TH STREET, TURN RIGHT INTO O'LLERYMEIL STREET DROP- OFF AND LOAD, PROCEED STRAIGHT INTO STOCKROS STREET, DROP OFF AND LOAD, PROCEED STRAIGHT INTO HANNEKOM STREET DROP OFF AND LOAD ALONG THE ROUTE, PROCEED STRAIGHT INTO OKS STREET DROP OFF AND LOAD ALONG THE ROUTE, PROCEED STRAIGHT INTO OFF AND LOAD DROP OFF AND LOAD ALONG THE ROUTE, PROCEED STRAIGHT INTO WEBB STREET DROP OFF, PROCEED STRAIGHT INTO HOSPITAL ROAD DROP OFF AND LOAD AND RETURN BACK SAME ROUTE TO ETWATWA WEST TAXI RANK.

- 7.1.1.2. ETWATWA EAST LASVEGAS TAXI RANK (Origin), HOSPITAL ROAD TAXI RANK (NORTHMEAD) (Destination) -GPEMMBTA0106(1001JI1000KP00051276)FROM ETWATWA EAST LASVEGAS TAXI RANK LOAD,PROCEED STRAIGHT INTO EISELEN STREET, TURN RIGHT INTO MADIKIZELA STREET,TURN RIGHT INTO HOLLFONTEIN ROAD TURN RIGHT INTO N12,OFF RAMP INTO SNAKE ROAD, TURN RIGHT INTO PRETORIA ROAD,TURN LEFT INTO 11TH STREET,TURN RIGHT INTO O'LLERYMEIL STREET DROP- OFF AND LOAD,PROCEED STRAIGHT INTO STOCKROS STREET,DROP OFF AND LOAD,PROCEED STRAIGHT INTO HANNEKOM STREET DROP OFF AND LOAD ALONG THE ROUTE,PROCEED STRAIGHT INTO OAKS STREET DROP OFF AND LOAD ALONG THE ROUTE,PROCEED STRAIGHT INTO GREAT NORTH ROAD DROP OFF ALONG THE ROUTE,PROCEED STRAIGHT INTO HOSPITAL ROAD DROP OFF,PROCEED STRAIGHT INTO WEBB STREET DROP OFF,PROCEED STRAIGHT INTO HOSPITAL ROAD TAXI RANK DROP OFF AND LOAD AND RETURN BACK SAME ROUTE TO ETWATWA EAST LASVEGAS TAXI RANK.
- 7.1.1.3. ETWATWA WEST TAXI RANK (Origin), DUNSWART STATION TAXI RANK (Destination) -GPEMMBTA0107A1(1001JI1000J300051279)FROM BARCELONA TAXI RANK LOAD,PROCEED STRAIGHT INTO TWATWA WEST TAXI RANK LOAD,PROCEED STRAIGHT INTO KOPIE MOTEBANG AVENUE,TURN RIGHT INTO HOLLFONTEIN ROAD,TURN RIGHT INTO N12,OFF RAMP INTO ATLAS ROAD, TURN RIGHT INTO COMMISIONER STREET,PROCEED STRAIGHT INTO DUNSWARD STATION TAXI RANK DROP OFF AND LOAD AND RETURN BACK SAME ROUTE TO TWATWA WEST TAXI RANK.
- 7.1.1.4. ETWATWA EAST LASVEGAS TAXI RANK (Origin), DUNSWART STATION TAXI RANK (Destination) -GPEMMBTA0107(1001JI1000J200051278)FROM ETWATWA EAST LASVEGAS TAXI RANK LOAD,PROCEED STRAIGHT INTO EISELEN STREET,TURN RIGHT INTO MADIKIZELA STREET ,PROCEED STRAIGHT AND TURN RIGHT INTO HOLLFONTEIN ROAD,TURN RIGHT INTO N12,OFF RAMP INTO ATLAS ROAD,TURN RIGHT INTO COMMISIONER STREET,PROCEED STRAIGHT INTO DUNSWARD STATION TAXI RANK DROP OFF AND LOAD AND RETURN BACK SAME ROUTE TO THWATHWA EAST LASVEGAS TAXI RANK.
- 7.1.1.5. LAKESIDE TAXI RANK (Lake Side Mall) (Origin), NORTHMEAD TAXI RANK (Destination) -GPEMMBTA0109(1000P21000J400051281)FROM BENONI LAKESIDE TAXI RANK LOAD, PROCEED STRAIGHT INTO KEMPSTON STREET, TURN RIGHT INTO VOORTREKKER STREET, PROCEED STRAIGHT AND JOIN SEVENTH STREET, TURN RIGHT INTO WEBB STREET, PROCEED STRAIGHT AND JOIN HANNEKOM STREET, TURN LEFT INTO OAK STREET, PROCEED STRAIGHT AND JOIN BENONI ROAD, TURN RIGHT INTO QUEENSBERRY STREET DROP OFF AND LOAD, TURN LEFT AND TURN RIGHT INTO HIGH ROAD ,PROCEED STRAIGHT INTO GREAT NORTH ROAD DROP OFF AND LOAD, TURN RIGHT INTO BAILEY STREET DROP OFF AND LOAD, PROCEED STRAIGHT INTO STOCKROSS STREET, PROCEED STRAIGHT INTO SOUTHY STREET DROP OFF AND LOAD, PROCEED STRAIGHT INTO MAIN ROAD ,PROCEED STRAIGHT INTO NORTHMEAD TAXI RANK DROP OFF AND LOAD AND RETURN BACK SAME ROUTE BACK TO BENONI LAKESIDE TAXI RANK.
- 7.1.1.6. DAVEYTON CENTRAL TAXI RANK (Origin), FARAMEYER HOSPITAL ROAD TAXI RANK (Destination) -GPEMMBTA0108(1000P81000KP00051280)FROM DAVEYTON CENTRAL TAXI RANK LOAD, PROCEED STRAIGHT INTO TURTON STREET, PROCEED STRAIGHT AND JOIN LURRIE ROAD, TURN LEFT INTO KERK STREET, PROCEED STRAIGHT INTO KINGSWAY ROAD, TURN RIGHT INTO PUTFONTEIN, PROCEED STRAIGHT INTO N12, TURN LEFT INTO TOM JONES STREET, TURN RIGHT INTO GREAT NORTH ROAD, TURN LEFT INTO MAIN ROAD, TURN RIGHT INTO BAILEY ROAD, PROCEED STRAIGHT AND JOIN MERCURY STREET, TURN RIGHT INTO SOUTHY STREET, PROCEED STRAIGHT INTO KEI STREET, PROCEED STRAIGHT INTO HOSPITAL ROAD TURN LEFT INTO HOSPITAL TAXI RANK DROP OFF AND LOAD AND RETURN BACK SAME ROUTE TO DAVEYTON CENTRAL TAXI RANK.
- 7.1.1.7. ETWATWA WEST TAXI RANK (Origin), BENONI TRAFFIC CIRCLE CORNER OF LIVERPOOL, BIRNMINGHAM & READING STREET (Destination) GPEMMBTA0116A1(1001JI1000XP00051288)FROM BARCELONA TAXI RANK LOAD,PROCEED STRAIGHT INTO ETWATWA WEST TAXI RANK LOAD,PROCEED STRAIGHT INTO KOPIE MOTEBANG AVENUE,TURN RIGHT INTO HOLLFONTEIN ROAD,TURN RIGHT INTO N12,OFF RAMP INTO TOM JONES,TURN RIGHT INTO HARPUR STREET DROP OFF AND LOAD,TURN LEFT INTO LIVERPOOL STREET DROP OFF AND LOAD ,TURN LEFT INTO BIRMINGHAM ROAD DROP OFF AND LOAD,PROCEED STRAIGHT INTO BIRMINGHAM ROAD DROP OFF AND LOAD,PROCEED STRAIGHT INTO AND READING STREET DROP OFF AND LOAD AND RETURN BACK SAME ROUTE TO ETWATWA WEST TAXI RANK.
- 7.1.1.8. LAKESIDE TAXI RANK (Lake Side Mall) (Origin), FOURWAY STOP BP GARAGE TEMPORARY ALLOCATED TAXI RANK (BAPSFONTEIN) (Destination) - GPEMMBTA0110(1000P21000P800051282)FROM BENONI LAKESIDE TAXI 400

RANK LOAD TURN RIGHT INTO VOORTREKKER STREET PROCEED AND JOIN SEVENTH STREET TURN RIGHT INTO FIFTH STREET, TURN LEFT INTO PRETORIA ROAD, PROCEED STRAIGHT INTO BAPSFONTEIN FOURWAY STOP BP GARAGE TEMPORARY ALLOCATED TAXI RANK DROP OFF AND LOAD AND RETURN BACK SAME ROUTE TO BENONI LAKESIDE TAXI RANK.

- 7.1.1.9. LAS VEGAS TAXI RANK (ETWATWA) (Origin), ATLAS TAXI RANK (Destination) -GPEMMBTA0135(1000PE1205LI00051298)FROM LASVEGAS TAXI RANK(ETWATWA) LOAD.TURN LEFT INTO EISELEN STREET, TURN RIGHT INTO MADIKIZELA STREET, TURN RIGHT INTO HOLLFONTEIN ROAD, TURN RIGHT INTO N12,OFF RAMP AND TURN RIGHT INTO ATLAS ROAD DROP OFF AND LOAD,TURN RIGHT INTO FINCH ROAD, TURN LEFT INTO FINCH ROADAT ATLAS TAXI RANK DROP OFF AND LOAD AND RETURN BACK SAME ROUTE TO LASVEGAS TAXI RANK(ETWATWA).
- 7.1.1.1 ETWATWA WEST TAXI RANK (Origin), BENONI TRAFFIC CIRCLE CORNER OF LIVERPOOL, BIRNMINGHAM & READING STREET (Destination) - GPEMMBTA0116A2(1001JI1000XP00051289)FROM BARCELONA TAXI RANK LOAD, PROCEED STRAIGHT INTO ETWATWA WEST TAXI RANK LOAD, PROCEED STRAIGHT INTO KOPIE MOTEBANG AVENUE, TURN RIGHT INTO HOLLFONTEIN ROAD, TURN RIGHT INTO N12, OFF RAMP INTO SNAKE ROAD, TURN RIGHT INTO NEW MODDER ROAD, PROCEED STRAIGHT AND JOIN AMPHILL ROAD DROP OFF AND LOAD, TURN LEFT INTO KIMBOLTON ROAD DROP OFF AND LOAD, PROCEED STRAIGHT AND JOIN LIVERPOOL ROAD TURN RIGHT INTO LURTON ROAD DROP OFF AND LOAD TURN LEFT INTO BIRMINGHAM ROAD DROP OFF AND LOAD, PROCEED STRAIGHT INTO TRAFFIC CIRCLE AT BIRMINGHAM, LIVERPOOL AND READING STREET DROP OFF AND LOAD AND RETURN BACK SAME ROUTE TO ETWATWA WEST TAXI RANK.
- 7.1.1.1 DAVEYTON MAIN TAXI RANK (Origin), MAMELODI DENNEBOOM TAXI RANK (Destination) -GPEMMBTA0136(1000P81000PM10051299)FROM DAVEYTON MAIN TAXI RANK LOAD, TURN LEFT INTO EISELEN STREET, TURN LEFT INTO TURTON STREET PROCEED STRAIGHT AND JOIN LURRIE ROAD, TURN RIGHT INTO KERK STREET, TURN LEFT INTO GELDENHUIS ROAD, TURN RIGHT INTO R25 BAPSFONTEIN ROAD, TURN LEFT INTO WAPADRAND LYNWOOD ROAD PROCEED STRAIGHT INTO SIMON VERMOOD ROAD TURN RIGHT INTO WATLOO ROAD TURN RIGHT INTO TSAMAYA ROAD, TURN RIGHT INTO MAMELODI DENNEBOOM TAXI RANK DROP OFF AND LOAD AND RETURN BACK SAME TO DAVEYTON MAIN TAXI RANK.
- 7.1.1.1 BENONI STATION TAXI RANK (Origin), OAKMOOR A (OAKMOOR STATION) (Destination) -GPEMMBTA0121(1000P11000J000050997)FROM BENONI STATION TAXI RANK LOAD, TURN LEFT INTO LURTON ROAD, TURN LEFT INTO LIVERPOOL ROAD, TURN RIGHT INTO HARPUR AVENUE, TURN LEFT INTO BUNYAN STREET, PROCEED STRAIGHT INTO GREAT NORTH ROAD, TURN RIGHT INTO HIGH ROAD, PROCEED STRAIGHT INTO R23, TURN RIGHT INTO WORTHS STREET, TURN LEFT INTO OAKMORE STATION TAXI RANK DROP OFF AND LOAD AND RETURN BACK SAME ROUTE TO BENONI STATION TAXI RANK.
- 7.1.1.1 DUNSWART STATION TAXI RANK (Origin), ATLAS TAXI RANK (Destination) -GPEMMBTA0123(1000P81000J400050998)FROM DUNSWART STATION TAXI RANK LOAD, TURN LEFT INTO COMMISIONER STREET, TURN RIGHT INTO MAIN REEF ROAD, TURN LEFT INTO EDWARD STREET DROP OFF AND LOAD, TURN RIGHT INTO SUNNYSIDE STREET DROP OFF AND LOAD, TURN RIGHT INTO LAKEFIELD ROAD DROP OFF AND LOAD.PROCEED STRAIGHT INTO MAIN REEF ROAD DROP OFF AND LOAD.TURN LEFT INTO FUELED STREET DROP OFF AND LOAD, PROCEED STRAIGHT INTO MERCURY STREET DROP OFF AND LOAD, PROCEED STRAIGHT INTO ATLAS TAXI RANK DROP OFF AND LOAD AND RETURN BACK SAME ROUTE TO DUNSWART STATION TAXI RANK.
- 7.1.1.1 LAS VEGAS TAXI RANK (ETWATWA) (Origin), SPRINGS STATION MAIN TAXI RANK (Destination) -GPEMMBTA0124(1000PE1000OS00051000)FROM LASVEGAS TAXI RANK (ETHWATHWA) LOAD TURN LEFT INTO EISELEN STREET, TURN RIGHT INTO R555, PROCEED STRAIGHT INTO PANSY STREET, PROCEED STRAIGHT INTO MAIN WELGEDACHT DROP OFF AND LOAD, TURN LEFT INTO R29 SPRINGS ROAD DROP OFF AND LOAD TURN RIGHT INTO SECOND STREET DROP OFF AND LOAD PROCEED STRAIGHT INTO SPRINGS STATION TAXI RANK DROP OFF AND LOAD AND RETURN BACK SAME ROUTE TO LASVEGAS TAXI RANK(ETHWATHWA) .
- 7.1.1.1 DAVEYTON CENTRAL TAXI RANK (Origin), ATLASVILLE TAXI RANK (Destination) -GPEMMBTA0125(1000P81205LI00051002)FROM DAVEYTON CENTRAL TAXI RANK LOAD, PROCEED STRAIGHT INTO TURTON STREET, PROCEED STRAIGHT AND JOIN LURRIE ROAD, TURN LEFT INTO KERK STREET, TURN LEFT INTO R51 PAUL KRUGER ROAD, DROP OFF AND LOAD, TURN RIGHT INTO BEDFONTEIN ROAD DROP OFF AND LOAD, TURN RIGHT INTO N12, OFF RAMP AND TURN RIGHT INTO ATLAS ROAD DROP OFF AND LOAD ALONG THE ROUTE TURN RIGHT INTO FINCH ROAD TURN LEFT INTO ATLAS TAXI RANK DROP OFF AND LOAD AND RETURN BACK SAME ROUTE TO DAVEYTON CENTRAL TAXI RANK.
- 7.1.1.1 BENONI STATION TAXI RANK (Origin), BARCELONA TAXI RANK (Destination) -GPEMMBTA0127(1000P81000PM10051005)FROM BENONI STATION TAXI RANK LOAD, TURN LEFT INTO LURTON ROAD, TURN LEFT INTO LIVERPOOL ROAD, TURN RIGHT INTO HAPUR AVENUE, TURN LEFT INTO BUNYAN STREET, TURN RIGHT INTO N12, OFF-RAMP AND TURN LEFT INTO PUTFONTEIN ROAD DROP OFF AND LOAD, TURN LEFT INTO R51 DROP OFF AND LOAD, PROCEED STRAIGHT INTO DURANT ROAD DROP OFF AND LOAD PROCEED STRAIGHT INTO MORGAN TEBATABA ROAD DROP OFF AND LOAD PROCEED STRAIGHT INTO

BARCELONA TAXI RANK DROP OFF AND LOAD AND RETURN BACK SAME ROUTE TO BENONI STATION TAXI RANK,

- 7.1.1.1 LAS VEGAS TAXI RANK (ETWATWA) (Origin), ATLASVILLE TAXI RANK (Destination) -GPEMMBTA0126(1000PE1205LI00051004)FROM LASVEGAS TAXI RANK(ETWATWA) LOAD, TURN LEFT INTO EISELEN STREET, TURN RIGHT INTO MADIKIZELA STREET, TURN RIGHT INTO HOLLFONTEIN ROAD, TURN RIGHT INTO N12, OFF RAMP AND TURN RIGHT INTO ATLAS ROAD DROP OFF AND LOAD, TURN RIGHT INTO FINCH ROAD, TURN LEFT INTO FINCH ROAD DROP OFF AND LOAD AND RETURN BACK SAME ROUTE TO ETWATWA TAXI RANK (ETWATWA).
- 7.1.1.1 BENONI STATION TAXI RANK (Origin), KEMPTON PARK STATION TAXI RANK (Destination) -GPEMMBTA0128(1000J41000P800051006)FROM BENONI STATION TAXI RANK LOAD,TURN LEFT INTO LURTON ROAD,TURN LEFT INTO LIVERPOOL ROAD,TURN RIGHT INTO HAPUR AVENUE,TURN LEFT INTO BUNYAN STREET ,PROCEED STRAIGHT INTO GREAT NORTH ROAD, POMONA M32,TURN LEFT INTO ALBERTROSS ROAD,TURN RIGHT INTO LANGHOVEN STREET,TURN LEFT INTO CENTRAL AVENUE, TURN LEFT INTO PRETORIA ROAD,TURN RIGHT INTO KEPMTON PARK STATION TAXI RANK DROP OFF AND LOAD AND RETURN BACK SAME ROUTE TO BENONI STATION TAXI RANK.
- 7.1.1.1 BENONI STATION TAXI RANK (Origin), OAKMORE STATION TAXI RANK (Destination) -GPEMMBTA0129(1000P81000OS00051007)FROM BENONI STATION TAXI RANK LOAD, TURN LEFT INTO LURTON ROAD, TURN LEFT INTO LIVERPOOL ROAD, TURN RIGHT INTO HARPUR AVENUE, TURN LEFT INTO BUNYAN STREET, PROCEED STRAIGHT INTO GREAT NORTH ROAD, TURN RIGHT INTO HIGH ROAD, PROCEED STRAIGHT INTO R23, TURN RIGHT INTO WORTHS STREET, TURN LEFT INTO OAKMORE STATION TAXI RANK DROP OFF AND LOAD AND RETURN BACK SAME ROUTE TO BENONI STATION TAXI RANK.
- 7.1.1.2 DAVEYTON MAIN TAXI RANK (Origin), APEX-INDUSTRIES TAXI RANK (Destination) -GPEMMBTA0130(1000J11000P500051009)FROM DAVEYTON TAXI RANK LOAD, TURN RIGHT INTO EISELEN STREET, PROCEED STRAIGHT INTO HEALD STREET, PROCEED STRAIGHT INTO DAVEYTON ROAD, TURN LEFT INTO MAIN REEF ROAD, TURN RIGHT INTO APEX ROAD DROP OFF AND LOAD, TURN LEFT INTO DE TROIT ROAD, TURN RIGHT INTO APEX STREET, IN APEX INDUSTRIES DROP OFF AND LOAD AND RETURN BACK SAME ROUTE TO DAVEYTON TAXI RANK.
- 7.1.1.2 LAKESIDE TAXI RANK (Lake Side Mall) (Origin), SEYISO & EISELEN STREET TEMPORARY ALLOCATED TAXI RANK (DAVEYTON) (Destination) - GPEMMBTA0103A1(1000P21000P800051265)FROM TEMPORARY ALLOCATED TAXI RANK NEXT TO LAKESIDE MALL IN BENONI LOAD,TURN LEFT INTO VOORTREKKER STREET,TURN LEFT INTO KEMPSTON STREET,TURN RIGHT INTO WILLSTEAD STREET,TURN LEFT INTO PRINCESS STREET,PROCEED STRAIGHT AND JOIN NEW MODDER ROAD,TURN LEFT INTO DAVEYTON ROAD,PROCEED STRAIGHT INTO HEALD STREET DROP OFF AND LOAD ,PROCEED STRAIGHT INTO MATHEWSON STREET DROP OFF AND LOAD,PROCEED STRAIGHT INTO BRITS STREET DROP OFF AND LOAD,U-TURN AT MATHEWSON STREET,TURN LEFT INTO SEHOKO STREET DROP OFF AND LOAD,PROCEED STRAIGHT INTO THONGA STREET DROP OFF AND LOAD, TURN LEFT INTO DUNGENI STREET DROP OFF AND LOAD,U-TURN AT DUNGENI STREET, INTO EISELEN STREET TEMPORARY ALLOCATED TAXI RANK DROP OFF AND LOAD,U-TURN AT DUNGENI STREET, INTO EISELEN STREET TEMPORARY ALLOCATED TAXI RANK DROP OFF AND LOAD AND RETURN BACK SAME ROUTE TO LAKESIDE TAXI RANK.
- 7.1.1.2 LAKESIDE TAXI RANK (Lake Side Mall) (Origin), SEYISO & EISELEN STREET TEMPORARY ALLOCATED TAXI RANK (DAVEYTON) (Destination) - GPEMMBTA0103A2(1000P21000P800051268)FROM TEMPORARY ALLOCATED TAXI RANK NEXT TO LAKESIDE MALL IN BENONI LOAD, TURN LEFT INTO VOORTREKKER STREET, TURN LEFT INTO KEMPSTON STREET, TURN RIGHT INTO WILLSTEAD STREET, TURN LEFT INTO PRINCESS STREET, PROCEED STRAIGHT AND JOIN NEW MODDER ROAD, TURN LEFT INTO DAVEYTON ROAD, PROCEED STRAIGHT INTO HEALD STREET DROP OFF AND LOAD, PROCEED STRAIGHT INTO MATHEWSON STREET DROP OFF AND LOAD, TURN LEFT INTO PHASWANA STREET DROP OFF AND LOAD, PROCEED STRAIGHT AND TURN RIGHT INTO SEHOKO STREET DROP OFF AND LOAD, PROCEED STRAIGHT INTO THONGA STREET, DROP OFF AND LOAD, PROCEED STRAIGHT INTO RHAMZA STREET DROP OFF AND LOAD, PROCEED STRAIGHT AND TURN RIGHT INTO GUMEDE STREET DROP- OFF AND LOAD, TURN LEFT INTO MOCKE STREET DROP OFF AND LOAD, TURN LEFT INTO EISELEN STREET DROP-OFF AND LOAD, PROCEED STRAIGHT AND TURN RIGHT INTO EISELEN STREET DROP-OFF AND LOAD, PROCEED STRAIGHT INTO EISELEN STREET DROP OFF AND LOAD, TURN LEFT INTO PHASWANG STREET DROP OFF AND LOAD, PROCEED STRAIGHT AND TURN RIGHT INTO GUMEDE STREET DROP- OFF AND LOAD, TURN LEFT INTO MOCKE STREET DROP OFF AND LOAD, TURN LEFT INTO EISELEN STREET DROP-OFF AND LOAD, PROCEED STRAIGHT INTO EISELEN STREET TEMPORARY ALLOCATED TAXI RANK DROP OFF AND LOAD AND RETURN BACK SAME ROUTE TO LAKESIDE MALL TAXI RANK(BENONI).
- 7.1.1.2 LAKESIDE TAXI RANK (Lake Side Mall) (Origin), SEYISO & EISELEN STREET TEMPORARY ALLOCATED TAXI RANK (DAVEYTON) (Destination) - GPEMMBTA0103A3(1000P21000P800051269)FROM TEMPORARY ALLOCATED TAXI RANK NEXT TO LAKESIDE MALL IN BENONI LOAD,TURN LEFT INTO VOORTREKKER STREET,TURN LEFT INTO KEMPSTON STREET,TURN RIGHT INTO WILLSTEAD STREET,TURN LEFT INTO PRINCESS STREET,PROCEED STRAIGHT AND JOIN NEW MODDER ROAD,TURN LEFT INTO DAVEYTON ROAD,PROCEED STRAIGHT INTO HEALD STREET DROP OFF AND LOAD,TURN LEFT INTO NGOMANI STREET DROP OFF AND LOAD,TUN RIGHT INTO SIGALO STREET DROP OFF AND LOAD,TURN RIGHT INTI GIJA STREET DROP-OFF AND LOAD,PROCEED STRAIGHT INTO HLAKWANE STREET DROP OFF AND LOAD,PROCEED STRAIGHT INTO HID TURN LEFT INTO TUTON STREET DROP-OFF AND LOAD,PROCEED STRAIGHT INTO EISELEN DROP OFF AND LOAD,PROCEED STRAIGHT INTO SEYISO AND EISELEN STREET TEMPORARY ALLCATED TAXI RANK DROP OFF AND LOAD AND RETURN BACK SAME ROUTE TO LAKESIDE MALL TAXI RANK(BENONI).

- 7.1.1.2 LAKESIDE TAXI RANK (Lake Side Mall) (Origin), SEYISO & EISELEN STREET TEMPORARY ALLOCATED TAXI RANK (DAVEYTON) (Destination) - GPEMMBTA0103A4(1000P21000P800051271)FROM TEMPORARY ALLOCATED TAXI RANK NEXT TO LAKESIDE MALL LOAD,TURN LEFT INTO VOORTREKKER STREET,TURN LEFT INTO KEMPSTON STREET,TURN RIGHT INTO WILLSTEAD STREET,TURN LEFT INTO PRINCESS STREET,PROCEED STRAIGHT AND JOIN NEW MODDE ROAD,TURN LEFT INTO DAVEYTON ROAD,PROCEED STRAIGHT INTO HEALD STREET DROP OFF AND LOAD,PROCEED STRAIGHT AND JOIN EISELEN STREET,TURN LEFT INTO MOCKE STREET DROP OFF AND LOAD,PROCEED STRAIGHT AND TURN LEFT INTO EISELEN STREET,PROCEED STRAIGHT INTO SEYISO AND EISELEN TEMPORARY ALLOCATED TAXI RANK DROP OFF AND LOAD,AND RETURN BACK SAME ROUTE TO LAKESIDE TAXI RANK.
- 7.1.1.2 SEYISO & EISELEN STREET TEMPORARY ALLOCATED TAXI RANK (DAVEYTON) (Origin), BENONI TRAFFIC CIRCLE CORNER OF LIVERPOOL, BIRNMINGHAM & READING STREET (Destination) GPEMMBTA0104(1000P81000XP00051273)FROM SEYISO & EISELEN TEMPORARY ALLOCATED TAXI RANK LOAD, TURN RIGHT INTO MOCKE STREET, TURN RIGHT5 INTO EISELEN STREET, PROCEED STRAIGHT INTO HEALD STREET, PROCEED STRAIGHT INTO DAVEYTON ROAD, TURN RIGHT INTO NEW MODDER ROAD, TURN RIGHT INTO AMPHILL AVENUE DROP OFF AND LOAD ALONG THE ROUTE, PROCEED STRAIGHT INTO KIMBOLTON ROAD DROP OFF ANHD LOAD ALONG THE ROUTE, PROCEED STRAIGHT INTO LUVERPOOL ROAD, TURN RIGHT INTO LUTON ROAD DROP OFF AND LOAD ALONG THE ROUTE, PROCEED STRAIGHT INTO LIVERPOOL ROAD, TURN RIGHT INTO LUTON ROAD DROP OFF AND LOAD ALONG THE ROUTE, PROCEED STRAIGHT INTO TURN LEFT INTO BIRMINGHAM ROAD DROP OFF AND LOAD ALONG THE ROUTE PROCEED STRAIGHT INTO TRAFRIC CIRCLE CORNER OF LIVERPOOL, BIRMINGHSAM AND READING STREET DROP OFF AND LOAD AND RETRUN BACK SAME ROUTE TO SEYISO & EISELEN TEMPORARY ALLOCATED TAXI RANK. ORIGIN & DESTINATION VISA VERSA??????
- 7.1.1.2 LAKESIDE TAXI RANK (Lake Side Mall) (Origin), SEYISO & EISELEN STREET TEMPORARY ALLOCATED TAXI RANK (DAVEYTON) (Destination) - GPEMMBTA0103A5(1000P21000P800051272)FROM TEMPORARY ALLOCATED TAXI RANK NEXT TO LAKESIDE MALL IN BENONI LOAD,TURN RIGHT INTO VOORTREKKER STREET,PROCEED STRAIGHT AND JOIN 7TH STREET,TURN RIGHT INTO 5TH STREET,TURN LEFT INTO 2ND STREET DROP OFF AND LOAD,TURN RIGHT INTO ELEVENTH STREET DROP OFF AND LOAD,TURN LEFT INTO PRETORIA ROAD DROP OFF AND LOAD,TURN RIGHT INTO SPRINGS ROAD R51 DROP OFF AND LOAD,TURN RIGHT INTO CONCOURT STREET/SENTRAST STREET DROP OFF AND LOAD,TURN LEFT INTO TOTIUS STREET DROP OFF AND LOAD,TURN RIGHT AND JOIN SPRINGS ROAD DROP OFFAND LOAD,TURN RIGHT INTO KINGSWAY ROAD DROP OFF AND LOAD,TURN LEFT INTO HEALD STREET, DROP OFF AND LOAD AND PROCEED STRAIGHT INTO VARIOUS ALTERNATIVES,DROP OFF AND LOAD AND RETURN BACK TO LAKESIDE TAXI RANK.
- 7.1.1.2 BARCELONA TAXI RANK & ETWATWA WEST TAXI RANK (Origin), HOSPITAL ROAD TAXI RANK (FARAMEYER) (Destination) - GPEMMBTA0105A1(1000PD1000KP00051275)FROM BARCELONA TAXI RANK LOAD,PROCEED STRAIGHT INTO ETWATWA WEST TAXI RANK LOAD,PROCEED STRAIGHT INTO KOPIE MOTEBANG AVENUE,TURN RIGHT INTO HOLLFONTEIN ROAD,TURN RIGHT INTO N12,OFF RAMP INTO TOM JONES,TURN RIGHT INTO GREAT NORTH ROAD,TURN LEFT INTO MAIN STREET,TURN RIGHT INTO BAYLEY STREET,PROCEED STRAIGHT INTO SOUTHY STREET,PROCEED STRAIGHT INTO KEI ROAD,TURN LEFT INTO HOSPITAL ROAD TAXI RANK DROP OFF AND LOAD AND RETURN BACK SAME ROUTE TO THWATHWA EAST LASVEGAS TAXI RANK.
- 7.1.1.2 ETWATWA EAST LASVEGAS TAXI RANK (Origin), HOSPITAL ROAD TAXI RANK (FARAMEYER) (Destination) -GPEMMBTA0105(1001JI1000KP00051274)FROM ETWATWA EAST LASVEGAS TAXI RANK LOAD,PROCEED STRAIGHT EISELEN STREET,TURN RIGHT INTO MADIKIZELA STREET ,PROCEED STRAIGHT AND TURN RIGHT INTO HOLLFONTEIN ROAD,TURN RIGHT INTO N12,OFF RAMP INTO TOM JONES,TURN RIGHT INTO GREAT NORTH ROAD,TURN LEFT INTO MAIN STREET,TURN RIGHT INTO BAYLEY STREET,PROCEED STRAIGHT INTO SOUTH STREET,PROCEED STRAIGHT INTO KEI ROAD,TURN LEFT INTO HOSPITAL ROAD TAXI RANK DROP OFF AND LOAD AND RETURN BACK SAME ROUTE TO THWATHWA EAST LASVEGAS TAXI RANK.
- 7.1.1.2 ETWATWA EAST LASVEGAS TAXI RANK (Origin), BENONI TRAFFIC CIRCLE CORNER OF LIVERPOOL, BIRNMINGHAM & READING STREET (Destination) - GPEMMBTA0116(1000P81000XP00050977)FROM ETWATWA EAST LASVEGAS TAXI RANK LOAD,INTO EISELEN STREET,PROCEED STRAIGHT AND TURN RIGHT INTO MADIKIZELA STREET,TURN RIGHT INTO HOLLFONTEIN PROCEED STRAIGHT AND JOIN N12, OFF RAMP INTO SNAKE ROAD TURN RIGHT INTO NEW MODDER ROAD,PROCEED STRAIGHT AND JOIN AMPHILL ROAD DROP OFF AND LOAD, TURN LEFT INTO TOM JONES STREET DROP OFF AND LOAD,TURN RIGHT INTO HAPUR AVENUE DROP OFF AND LOAD, TURN LEFT INTO LIVERPOOL ROAD,TURN RIGHT INTO LURTON ROAD DROP OFF AND LOAD,TURN LEFT INTO BIRMINGHAM ROAD DROP OFF AND LOAD,PROCEED STRAIGHT INTO TRAFFIC CIRCLE AT BIRMINGHAM,LIVERPOOL AND READING DROP OFF AND LOAD AND RETURN BACK SAME ROUTE TO ETWATWA EAST LASVEGAS TAXI RANK.
- 7.1.1.3 DAVEYTON MAIN TAXI RANK (Origin), OAKMORE STATION TAXI RANK (Destination) -GPEMMBTA0118(1000J21000J300050980)FROM DAVEYTON MAIN TAXI RANK LOAD, TURN RIGHT INTO EISELEN STREET, PROCEED STRAIGHT INTO HEALD STREET, TURN RIGHT INTO KINGSWAY ROAD, TURN RIGHT INTO R51, TURN LEFT INTO SPRINGS ROAD, PROCEED STRAIGHT AND TURN RIGHT INTO PRETORIA ROAD, TURN LEFT INTO PUTFONTEIN ROAD, TURN RIGHT INTO R23, TURN RIGHT INTO OLD PRETORIA ROAD, TURN LEFT INTO OAKMOOR STATION TAXI RANK DROP OFF AND LOAD AND RETURN BACK SAME ROUTE TO DAVEYTON 403

MAIN TAXI RANK .

- 7.1.1.3 LAKESIDE TAXI RANK (Lake Side Mall) (Origin), DUNGENI (Daveyton) (Destination) -GPEMMBTA0102(1000P21383T900050992)FROM LAKESIDE MALL TAXI RANK LOAD, TURN LEFT INTO VOORTREKKER STREET, TURN LEFT INTO KEMPSTON STREET, TURN RIGHT INTO WILLSTEAD STREET, TURN LEFT INTO PRINCESS STREET, PROCEED STRAIGHT AND JOIN NEW MODDE ROAD, TURN LEFT INTO DAVEYTON ROAD, PROCEED STRAIGHT INTO HEALD STREET DROP OFF AND LOAD , PROCEED STRAIGHT INTO MATHEWSON STREET DROP OFF AND LOAD, PROCEED STRAIGHT INTO BRITS STREET DROP OFF AND LOAD, U-TURN AT MATHEWSON STREET, TURN LEFT INTO SEHOKO STREET DROP OFF AND LOAD, PROCEED STRAIGHT INTO THONGA STREET DROP OFF AND LOAD, TURN LEFT INTO DUNGENI STREET DROP OFF AND LOAD, U-TURN AT DUNGENI STREET, INTO EISELEN STREET DROP OFF AND LOAD AND RETURN BACK SAME ROUTE TO LAKESIDE TAXI RANK.
- 7.1.1.3 BENONI STATION TAXI RANK (Origin), BARCELONA TAXI RANK (Destination) -GPEMMBTA0119(1000P11000PD00050981)FROM BENONI STATION TAXI RANK LOAD, TURN LEFT INTO LURTON ROAD, TURN LEFT INTO LIVERPOOL ROAD, TURN RIGHT INTO HAPUR AVENUE, TURN LEFT INTO BUNYAN STREET, TURN RIGHT INTO N12, OFF-RAMP AND TURN LEFT INTO PUTFONTEIN ROAD DROP OFF AND LOAD, TURN LEFT INTO R51 DROP OFF AND LOAD, PROCEED STRAIGHT INTO DURANT ROAD DROP OFF AND LOAD, PROCEED STRAIGHT INTO MORGAN TEBATABA ROAD DROP OFF AND LOAD, PROCEED STRAIGHT INTO BARCELONA TAXI RANK DROP OFF AND LOAD AND RETURN BACK SAME ROUTE TO BENONI STATION TAXI RANK,
- 7.1.1.3 LAS VEGAS TAXI RANK (ETWATWA) (Origin), SPRINGS STATION MAIN TAXI RANK (Destination) -GPEMMBTA0132(1000BX1000P500050993)FROM LASVEGAS TAXI RANK (ETWATWA) LOAD,TURN LEFT INTO EISELEN STREET,TURN RIGHT INTO R555, PROCEED STRAIGHT INTO PANSY STREET,PROCEED STRAIGHT INTO MAIN WELGEDACHT DROP OFF AND LOAD,TURN LEFT INTO R29 SPRINGS ROAD DROP OFF AND LOAD,TURN RIGHT INTO SECOND STREET DROP OFF AND LOAD,PROCEED STRAIGHT INTO SPRINGS STATION TAXI RANK DROP OFF AND LOAD AND RETURN BACK SAME ROUTE TO LASVEGAS TAXI RANK(ETWATWA).
- 7.1.1.3 BARCELONA TAXI RANK (Origin), RYNFIELD TEMPORARY ALLOCATED TAXI RANK (Destination) -GPEMMBTA0133(1000PD1203E900050994)FROM BARCELONA TAXI RANK LOAD,PROCEED STRAIGHT INTO MORGAN MTEBATEBA ROAD,PROCEED STRAIGHT INTO DURANT ROAD, PROCEED STRAIGHT INTO SPRINGS ROAD DROP OFF AND LOAD,TURN LEFT INTO PRETORIA ROAD DROP OFF AND LOAD,PROCEED STRAIGHT INTO HASSIE PARK IN RYNFIELD DROP OFF AND LOAD AND RETURN BACK SAME ROUTE TO BARCELONA TAXI RANK.
- 7.1.1.3 DAVEYTON CENTRAL TAXI RANK (Origin), ATLASVILLE TAXI RANK (Destination) -GPEMMBTA0134(1000P81000P700050995)FROM DAVEYTON CENTRAL TAXI RANK LOAD, PROCEED STRAIGHT INTO TURTON STREET, PROCEED STRAIGHT AND JOIN LURRIE ROAD, TURN LEFT INTO KERK STREET, TURN LEFT INTO R51 PAUL KRUGER ROAD, DROP OFF AND LOAD, TURN RIGHT INTO BEDFONTEIN ROAD DROP OFF AND LOAD, TURN RIGHT INTO N12, OFF RAMP AND TURN RIGHT INTO ATLAS ROAD DROP OFF AND LOAD ALONG THE ROUTE, TURN RIGHT INTO FINCH ROAD, TURN LEFT INTO ATLAS TAXI RANK DROP OFF AND LOAD AND RETURN BACK SAME ROUTE TO DAVEYTON CENTRAL TAXI RANK.
- 7.1.1.3 LAKESIDE TAXI RANK (Lake Side Mall) (Origin), SEYISO & EISELEN STREET TEMPORARY ALLOCATED TAXI RANK (DAVEYTON) (Destination) - GPEMMBTA0103(1384361A2UYM00050996)FROM TEMPORARY ALLOCATED TAXI RANK NEXT TO LAKESIDE MALL IN BENONI LOAD TURN LEFT INTO VOORTREKKER STREET TURN LEFT INTO KEMPSTON STREET, TURN RIGHT INTO WILLSTEAD STREET, TURN LEFT INTO PRINCESS STREET, PROCEED STRAIGHT AND JOIN NEW MODDER ROAD, TURN LEFT INTO DAVEYTON ROAD, PROCEED STRAIGHT INTO HEALD STREET DROP OFF AND LOAD PROCEED STRAIGHT INTO MATHEWSON STREET DROP OFF AND LOAD, PROCEED STRAIGHT INTO PHASWANA STREET DROP OFF AND LOAD, PROCEED STREET INTO NGOMANE STREET DROP OFF AND LOAD, PROCEED STRAIGHT INTO MPISANE STREET DROP OFF AND LOAD.PROCEED STRAIGHT INTO TRAFFIC CIRCLE DROP OFF AND LOAD.PROCEED STRAIGHT INTO EISELEN STREEET DROP OFF AND LOAD, PROCEED STRAIGHT INTO DAVEYTON MALL TAXI RANK DROP OFF AND LOAD, PROCEED STRAIGHT INTO EISELEN AND DUNGENI STREET DROP OFF AND LOAD, PROCEED STRAIGHT INTO WESLEY, PROCEED STRAIGHT INTO GUMEDE STREET, PROCEED STRAIGHT INTO THITHA THEATRE DROP OFF AND LOAD, PROCEED STRAIGHT INTO TUTON STREET DROP OFF AND LOAD, PROCEED STRAIGHT INTO CATHOLIC CHURCH DROP OFF AND LOAD, PROCEED STRAIGHT INTO GUMBI STREET DROP OFF AND LOAD PROCEEED STRAIGHT INTO KWA KHUMALO SHOP DROP OFF AND LOAD PROCEED STRAIGHT INTO POLONY PASSAGE DROP OFF AND LOAD , PROCEED STRAIGHT INTO NKABINDE STREET DROP OFF AND LOAD, PROCEED STRAIGHT INTO BHEKUZULU AND EISELEN STREET DROP OFF AND LOAD, PROCEED STRAIGHT INTO INAMA STREET DROP OFF AND LOAD, PROCEED STRAIGHT INTO SEYISO AND EISELEN TEMPORARY ALLOCATED TAXI RANK DROP- OFF AND LOAD AND RETURN BACK SAME ROUTE TO LAKESIDE TAXI RANK.
- 7.1.1.3 BENONI STATION TAXI RANK (Origin), DAVEYTON MAIN TAXI RANK (Destination) -GPEMMBTA0113(1000XP1001FJ10050974)FROM BENONI STATION TAXI RANK LOAD,TURN LEFT INTO LIVERPOOL ROAD,TURN RIGHT INTO HARPER AVENUE,TURN RIGHT INTO VOORTREKKER STREET,TURN

LEFT INTO SNAKE ROAD. TURN RIGHT INTO MAIN REEF ROAD. TURN LEFT INTO DAVEYTON ROAD. PROCEED STRAIGHT AND JOIN HEALD STREET, PROCEED STRAIGHT INTO PHASWANE STREET DROP OFF AND LOAD, PROCEED STRAIGHT INTO NGOMANE STREET DROP OFF AND LOAD, PROCEED STRAIGHT INTO DUNGENI STREET DROP OFF AND LOAD, PROCEED STRAIGHT INTO SEHOKO STREET DROP OFF AND LOAD, PROCEED STRAIGHT INTO MOCKE STREET DROP OFF AND LOAD, PROCEED STRAIGHT INTO RAMZA STREET DROP OFF AND LOAD, PROCEED STRAIGHT INTO ITHONGA STREET DROP OFF AND LOAD, PROCEED STRAIGHT INTO ISIGALO STREET DROP OFF AND LOAD, PROCEED STRAIGHT INTO GUMEDE STREET DROP OFF AND LOAD .PROCEED STRAIGHT INTO TURTON STREET DROP OFF AND LOAD .PROCEED STRAIGHT INTO MOLOKO STREET DROP OFF AND LOAD, PROCEED STRAIGHT INTO EISELEN STREET DROP OFF AND LOAD, TURN LEFT INTO SEYISO STREET, TURN RIGHT INTO MOLOKO STREET, TURN RIGHT INTO INAMA STREET, TURN LEFT INTO EISELEN STREET, PROCEED STRAIGHT INTO DAVEYTON MAIN TAXI RANK DROP OFF AND LOAD AND RETURN BACK SAME ROUTE TO BENONI STATION TAXI RANK.

- 7.1.1.3 BENONI STATION TAXI RANK (Origin), PRETORIA BOSMAN STATION TAXI RANK (Destination) -GPEMMBTA0114(1000P71000L810050975)FROM BENONI STATION TAXI RANK LOAD, PROCEED STRAIGHT INTO LURTON ROAD, TURN LEFT INTO LIVERPOOL STREET, TURN RIGHT INTO HARPUR AVENUE, TURN LEFT INTO BUNYAN STREET, PROCEED STRAIGHT AND JOIN GREAT NORTH ROAD, TURN RIGHT INTO HIGH ROAD, PROCEED STRAIGHT AND JOIN R25 (OLIFANTS ROAD) TURN RIGHT INTO FREEWAY R21, PROCEED STRAIGHT INTO MANDELA DRIVE , TURN LEFT INTO BOSMAN STREET, PROCEED STRAIGHT INTO BOSMAN STATION TAXI RANK DROP OFF AND LOAD AND RETURN BACK SAME ROUTE TO BENONI TAXI RANK.
- 7.1.1.3 DAVEYTON MAIN TAXI RANK (Origin), NORTHMEAD TAXI RANK (Destination) -GPEMMBTA0131(1205LB1000P500050976)FROM DAVEYTON TAXI RANK LOAD, PROCEED STRAIGHT INTO TURTON STREET, PROCEED STRAIGHT INTO LURRIE ROAD, TURN LEFT INTO KERK STREET, TURN LEFT INTO R51, TURN RIGHT INTO PUTFONTEIN ROAD, TURN RIGHT INTO N12, OFF RAMP INTO SNAKE ROAD, TURN RIGHT INTO PRETORIA ROAD, TURN LEFT INTO ELEVENTH STREET, TURN RIGHT INTO O'LERRYMEIL STREET, PROCEED STRAIGHT INTO STOCKROSS STREET, PROCEED STRAIGHT AND JOIN HANNEKOM STREET PROCEED STRAIGHT INTO WEBB STREET DROP OFF AND LOAD TURN RIGHT INTO GREAT NBORTH ROAD DROP OFF AND LOAD TURN LEFT INTO HOSPITAL ROAD DROP OFF AND LOAD TURN LEFT INTO NORTHMEAD TAXI RANK DROP OFF AND LOAD AND RETURN BACK SAME ROUTE TO DAVEYTON TAXI RANK .
- 7.1.1.4 DAVEYTON MAIN TAXI RANK (Origin), DUNSWART STATION TAXI RANK (Destination) -GPEMMBTA0112(1000XP1000P800050972)FROM DAVEYTON MAIN TAXI RANK LOAD, PROCEED STRAIGHT INTO EISELEN STREET PROCEED STRAIGHT AND JOIN HEALD STREET PROCEED STRAIGHT INTO DAVEYTON ROAD, TURN RIGHT INTO NEW MODDER ROAD, PROCEED STRAIGHT AND JOIN AMPHILL AVENUE, PROCEED STRAIGHT AND JOIN MAIN REEF ROAD, TURN LEFT INTO COMMISSIONER STREET, TURN RIGHT INTO DUNSWART TAXI RANK DROP OFF AND LOAD AND RETURN BACK SAME ROUTE TO DAVEYTON MAIN TAXI RANK
- 7.1.1.4 BENONI MARKET TAXI RANK (Origin), MAMKELI STREET TEMPORARY ALLOCATED TAXI RANK (WATTVILLE) (Destination) - GPEMMBTA0115(1000XP1000P100050973)FROM BENONI MARKET TAXI RANK LOAD, TURN RIGHT ÌNTO LURTÓN ROAD TURN LEFT INTO BIRMINGHAM RÓAD. TURN RIGHT INTO READING ROAD PROCEED STRAIGHT AND JOIN MABUYA STREET DROP OFF AND LOAD, TURN LEFT INTO DUBE STREET DROP OFF AND LOAD, PROCEED STRAIGHT AND TURN RIGHT INTO XABA STREET DROP OFF AND LOAD, PROCEED STRAIGHT INTO MAMKELI STREET DROP OFF AND LOAD AND RETURN BACK SAME ROUTE TO BENONI MARKET TAXI RANK
- 7.1.1.4 BARCELONA TAXI RANK (Origin), DUNSWART STATION TAXI RANK (Destination) -GPEMMBTA0111(1000P81000J100050971)FROM BARCELONA TAXI RANK LOAD, PROCEED STRAIGHT INTO ETWATWA WEST TAXI RANK LOAD, PROCEED STRAIGHT INTO KOPIE MOTEBANG AVENUE, TURN RIGHT INTO HOLLFONTEIN ROAD, TURN RIGHT INTO N12, OFF RAMP INTO ATLAS ROAD, TURN RIGHT INTO COMMISIONER STREET, PROCEED STRAIGHT INTO DUNSWARD STATION TAXI RANK DROP OFF AND LOAD AND RETURN BACK SAME ROUTE TO BARCELONA TAXI RANK.
- 7.1.1.4 DAVEYTON MAIN TAXI RANK (Origin), SPRINGS STATION MAIN TAXI RANK (Destination) -GPEMMBTA0142(1000P81000OS00051301)FROM DAVEYTON STATION TAXI RANK LOAD TURN RIGHT INTO EISELEN STREET, PROCEED STRAIGHT INTO HEALD ROAD, TURN RIGHT INTO KINGSWAY ROAD, TURN LEFT INTO R51 PAUL KRUGER ROAD, TURN LEFT INTO FOURTH AVENUE DROP OFF AND LOAD, TURN RIGHT INTO FIRST AVENUE DROP OFF AND LOAD, TURN LEFT INTO FIRST STREET DROP OFF AND LOAD, PROCEED STRAIGHT INTO SPRINGS STATION TAXI RANK DROP OFF AND LOAD AND RETURN BACK SAME ROUTE TO DAVEYTON MAIN TAXI RANK.
- 7.1.1.4 NORTHMEAD MALL TAXI RANK (Origin), DAVEYTON MAIN TAXI RANK (Destination) -GPEMMBTA0139(1000J41000P800051300)FROM NORTHMEAD MALL TAXI RANK LOAD, PROCEED STRAIGHT INTO SECOND STREET, TURN LEFT INTO FIFTH STREET, TURN RIGHT INTO SNAKE ROAD, TURN LEFT INTO N12. OFF-RAMP AND TURN LEFT INTO R51 PAUL KRUGER ROAD, TURN RIGHT INTO KINGSWAY ROAD, TURN LEFT INTO HEALD ROAD DROP OFF AND LOAD, TURN LEFT INTO PASWANE STREET DROP OFF AND LOAD, TURN LEFT INTO NGOMANE STREET DROP OFF AND LOAD TURN RIGHT INTO SEHOKO STREET DROP OFF AND 405

LOAD, PROCEED STRAIGHT INTO SIGALO STREET DROP OFF AND LOAD ALONG THE ROUTE, PROCEED STRAIGHT INTO TONGA STREET DROP OFF ALONG THE ROUTE, PROCEED STRAIGHT INTO RAMZA STREET DROP OFF AND LOAD ALONG THE ROUTE, PROCEED STRAIGHT INTO DUNGENI STREET DROP OFF AND LOAD ALONG THE ROUTE, TURN RIGHT INTO GUMEDE STREETDROP OFF AND LOAD ALONG THE ROUTE, PROCEED STRAIGHT INTO TURTON STREET DROP OFF AND LOAD, PROCEED STRAIGHT INTO MOCKE STREET DROP OFF AND LOAD ALONG THE ROUTE, PROCEED STRAIGHT INTO EISELEN STREET DROP OFF AND LOAD, TURN RIGHT INTO SEYISO STREET DROP OFF AND LOAD, TURN RIGHT INTO MOLOKO STREET DROP OFF AND LOAD, TURN RIGHT INTO INAMA STREET DROP OFF AND LOAD, TURN LEFT INTO EISELEN STREET DROP OFF AND LOAD ALONG THE ROUTE, PROCEED STRAIGHT INTO DAVEYTON MAIN TAXI RANK DROP OFF AND LOAD AND RETURN BACK SAME ROUTE TO NORTHMEAD MALL TAXI RANK.

- 7.1.1.4 DUNSWART STATION TAXI RANK (Origin), KINGSWAY TAXI RANK (Destination) -GPEMMBTA0151(1000J31000P500051302)FROM DUNSWART STATION TAXI RANK LOAD, TURN LEFT INTO LINCOLN STREET, TURN RIGHT INTO BENLEY STREET, TURN LEFT INTO READING ROAD, TURN LEFT INTO LANCASTER STREET, TURN LEFT INTO R23, TURN RIGHT INTO MAIN REEF ROAD, TURN LEFT INTO R29, TURN LEFT INTO R51, DROP OFF AND LOAD, TURN LEFT INTO KINGSWAY TAXI RANK DROP OFF LOAD AND RETURN BACK SAME ROUTE TO DUNSWART STATION TAXI RANK.
- 7.1.1.4 ACTONVILLE CIRCLE TAXI RANK (Origin), KINGSWAY TAXI RANK (Destination) -GPEMMBTA0153(1000BW1000P500051303)FROM ACTONVILLE CIRCLE TAXI RANK LOAD,PROCEED STRAIGHT INTO READING ROAD,TURN LEFT INTO LANCASTER ROAD,TURN LEFT INTO R23,TURN RTGHT INTO MAIN REEF ROAD,TURN LOEFT INTO R29,TURN LEFT INTO R51, DROP OFF AND LOAD,TURN LEFT INTO KINGSWAY TAXI RANK DROP OFF AND LOAD AND RETURN BACK SAME ROUTE TO ACTONVILLE CIRCLE TAXI RANK.
- 7.1.1.4 BARCELONA TAXI RANK (Origin), RYNFIELD TEMPORARY ALLOCATED TAXI RANK (Destination) -GPEMMBTA0155(1000PD1203E900051305)FROM BARCELONA TAXI RANK LOAD,PROCEED STRAIGHT INTO MORGAN MTEBATEBA ROAD,PROCEED STRAIGHT INTO DURANT ROAD, PROCEED STRAIGHT INTO SPRINGS ROAD DROP OFF AND LOAD,TURN LEFT INTO PRETORIA ROAD DROP OFF AND LOAD,PROCEED STRAIGHT INTO HASSIE PARK IN RYNFIELD DROP OFF AND LOAD AND RETURN BACK SAME ROUTE TO BARCELONA TAXI RANK.
- 7.1.1.4 MAHAMBA TAXI RANK (Origin), KINGSWAY TAXI RANK (Destination) -GPEMMBTA0154(1000BX1000P500051304)FROM APEX INDUSTRIAL TEMPORARY ALLOCATED TAXI RANK LOAD, PROCEED STRAIGHT INTO APEX STREET, TURN RIGHT INTO DE TROIT ROAD, PROCEED STRAIGHT INTO APEX ROAD, TURN LEFT INTO MAIN REEF ROAD, TURN RIGHT INTO R29, TURN LEFT INTO R51 DROP OFF AND LOAD, TURN LEFT INTO KINGSWAY TAXI RANK DROP OFF AND LOAD AND RETURN BACK SAME ROUTE TO APEX INDUSTRIAL TEMPORARY ALLOCATED TAXI RANK.,
- 7.1.1.4 DAVEYTON MAIN TAXI RANK (Origin), PRETORIA LONG DISTANCE TAX RANK (Destination) -GPEMMBTA0156(1000P81001FJ10051306)FROM DAVEYTON TAXI RANK LOAD,PROCEED STRAIGHT INTO EISELEN STREET,TURN LEFT INTO TURTON STREET,PROCEED STRAIGHT INTO LURRIE ROAD,TURN RIGHT INTO KERK STREET,TURN LEFT INTO GELDENHUIS STREET R32,PROCEED STRAIGHT INTO BIRCH ROAD,PROCEED STRAIGHT AND JOIN ELMA ROAD,PROCEED STRAIGHT AND JOIN THIRD STREET,TURN RIGHT INTO R23,TURN RIGHT INTO R21,PROCEED STRAIGHT INTO MANDELA DRIVE,TURN LEFT INTO BOSMAN STREET,PROCEED STRAIGHT INTO PRETORIA LONG DISTANCE TAXI RANK DROP OFF AND LOAD,AND RETURN BACK SAME ROUTE TO DAVEYTON TAXI RANK.
- 7.1.1.5 DAVEYTON CENTRAL TAXI RANK (Origin), ETWATWA EAST LASVEGAS TAXI RANK (Destination) -GPEMMBTA0158(1000P61001JI00051307)FROM DAVEYTON MAIN TAXI RANK LOAD, TURN LEFT INTO EISELEN STREET,TURN RIGHT INTO EISELEN STREET,TURN LEFT INTO KOPPIE MOTIBANG STREET DROP OFF AND LOAD,PROCEED STRAIGHT INTO LONDON CITY STREET DROP OFF AND LOAD,TURN LEFT INTO NGUNGUNYANE STREET DROP OFF AND LOD,TURN RIGHT ITO EMPILWENI STREET DROP OFF AND LOAD,PROCEED STRAIGHT INTO STATION STREET DROP OFF AND LOAD,TURN LEFT INTO EISELEN STREET DROP OFF AND LOAD,TURN LEFT INTO CHRIS HANI DRIVE DROP OFF AND LOAD, TURN RIGHT INTO MADIKIZELA ROAD DROP OFF AND LOAD,TURN RIGHT INTO GUINEA FOUL STREET DROP OFF AND LOAD,PROCEED STRAIGHT INTO MAIN STREET DROP OFF AND LOAD,TURN LEFT INTO EISELEN STREET DROP OFF AND LOAD TURN RIGHT INTO MAIN STREET DROP OFF AND LOAD,TURN LEFT INTO EISELEN STREET DROP OFF AND LOAD TURN RIGHT INTO ETWATWA EAST (LASVEGAS) TAXI RANK DROP OFF AND LOAD AND RETURN BACK SAME ROUTE TO DAVEYTON MAIN TAXI RANK.
- 7.1.1.5 BENONI STATION TAXI RANK (Origin), Polokwane Indian Centre Taxi rank (Destination) -GPEMM(BTA-LD)0137(1000P150023G10198710)BENONI STATION TAXI RANK TO POLOKWANE TAXI RANK FROM BENONI STATION TAXI RANK LOAD,TURN RIGHT INTO LUTON ROAD,TURN LEFT INTO LIVERPOOL STREET,TURN RIGHT INTO HARPUR STREET,TURN LEFT INTO BUNYAN STREET,PROCEED STRAIGHT AND JOIN GREAT NORTH,TURN RIGHT INTO HIGH ROAD,PROCEED STRAIGHT AND JOIN R23,TURN RIGHT INTO R21,OFF RAMP INTO NI NORTH,TURN LEFT INTO R101,PROCEED STRAIGHT AND PASS NABOOMSPRUIT,POTGIETERRUS,PROCEED STRAIGHT WITH R101, PROCEED STRAIGHT INTO POLOKWANE TOWNLANDS,TURN RIGHT INTO POLOKWANE TAXI RANK DROP OFF AND LOAD AND RETURN BACK SAME ROUTE TO BENONI STATION TAXI RANK.

- 7.1.1.5 Benoni Taxi Rank (Origin), Leporogong(Lebowakgomo) (Lepelle-Nkumpi Rural) (Destination) -GPEMM(BTALD)0138B(1000XP520ALB10198777)FROM BENONI STATION TAXI RANK LOAD,ITURN LEFT INTO LUTON ROAD,TURN LEFT INTO LIVERPOOL ROAD, TURN RIGHT INTO HAPUR AVENUE,TURN LEFT INTO BUNYAN STREET,PROCEED STRAIGHT AND JOIN GREAT NORTH, TURN RIGHT INTO HIGH ROAD,TURN RIGHT INTO R21,OFF-RAMP AND TURN RIGHT INTO N1, OFF-RAMP AND TURN RIGHT INTO SETTLERS, PROCEED STRAIGHT AND PASS ROADTAN, ZEBEDIELA, GROOTHOEK, TURN RIGHT TO LEBOWA-KGOMO, HABAKUK CHIKOANE TAXI RANK DROP OFF AND LOAD AND RETURN BACK SAME ROUTE TO BENONI STATION TAXI RANK.
- 7.1.1.5 BENONI STATION TAXI RANK (Origin), Kwamhlanga (Kwamahlanga) (Destination) -GPEMM(BTALD)0101(1000P18201D610198778)FROM BENONI STATION TAXI RANK LOAD,PROCEED STRAIGHT INTO LUTON ROAD,TURN LEFT INTO LIVERPOOL ROAD,TURN RIGHT INTO HARPUR AVENUE,TURN RIGHT INTO VOORTREKKER STREET,TURN LEFT INTO RANGEVIEW ROAD,PROCEED STRAIGHT AND JOIN SNAKE ROAD,PROCEED STRAIGHT AND JOIN PRETORIA ROAD,PROCEED STRAIGHT AND JOIN R25,BAPSFONTEIN ROAD,TURN LEFT INTO R568,PROCEED STRAIGHT INTO EKANGALA DROP OFF ALONG THE ROUTE,PROCEED STRAIGHT INTO KWAMHLANGA DROP OFF ALONG THE ROUTE, PROCEED STRAIGHT AND TURN RIGHT INTO KWA MHLANGA TAXI RANK DROP OFF AND LOAD AND RETURN BACK SAME ROUTE TO BENONI STATION TAXI RANK.
- 7.1.1.5 DAVEYTON MAIN TAXI RANK (Origin), Graskop (Graskop) (Destination) -GPEMM(BTALD)0159(1001K08200XO10225148)FROM DAVEYTON TAXI RANK TO MATIBIDI TAXI RANK.

#### FORWARD JOURNEY:

FROM DAVEYTON MAIN TAXI RANK, DAVEYTON, DISTRICT BENONI IN EKURHULENI METROPOLITAN MUNICIPALITY AT GAUTENG PROVINCE, PROCEED TO HEALD STREET, TURN LEFT INTO KINGSWAY AND CONTINUE WITH KINGSWAY TO THE R22 ON-RAMP. PROCEED ALONG THE R22 TO WITBANK WHERE THE R22 BECOMES THE N4. CONTINUE ON THE N4 VIA MIDDLEBURG TO BELFAST. AT BELFAST TURN ONTO THE R540 TO LYDENBURG AT LYDENBURG TURN ONTO THE R36 AND TRAVEL VIA OHRIGSTAD TO MOGABA WHERETHE VEHILCE WILL TURN ONTO R532 AND TRAVEL TO 96 MATIBIDI LOCATION, SITUATED ON ELANDSFONTEIN 435, DISTRUCT PLIGRIMS REST IN MPUMALANGA PROVINCE.

#### **RETURN JOURNEY:**

FROM 96 MATIBIDI LOCATION, SITUATED ON ELANDSFONTEIN 435 DISTRICT PILGRIMS REST, THE VEHICLE WILL TRAVEL ALONG R532 TO MOGABA AND THEN TURN ONTO THE R36 AND TRAVEL VIA OHRIGSTAD TO LYDENBURG AT LYDENBURG THE VEHICLE WILL TURN ONTO THE R540 AND TRAVEL TO BELFAST AT BELFAST CONTINUE ON THE N4 VIA MIDDLEBURG PROCEED ALONG N4 TO WITBANK WHERE THE N4 BECOMES THE R22 TAKE THE R22 OFF-RAMP AND TRAVEL TO KINGSWAY AND CONTINUE WITH KINGSWAY TURNING RIGHT INTO HEALD STREET AND PROCEED TO DAVEYTON MAIN TAXI RANK, DAVEYTON DISTRICT BENONI AT EKURHULENI METROPOLITAN MUNICIPALITY IN GAUTENG PROVINCE.

### 7.1.1.5 BENONI STATION TAXI RANK (Origin), Vryheid Taxi Rank (Destination) -

GPEMM(BTALD)1133(1000P12001Å410198868)BENONI STATION TAXI RANK VRYHEID TAXI RANK FROM BENONI STATION TAXI RANK LOAD,TURN RIGHT INTO LUTON ROAD, TURN RIGHT INTO LIVERPOOL STREET, TURN LEFT INTO LANCASTER ROAD, TURN RIGHT INTO R23 HEIDELBURG ROAD,TURN LEFT INTO N3,TURN LEFT ITNO R23,PROCEED STRAIGHT INTO BALFOUR ROAD,PROCEED STRAIGHT INTO STANDERTON,TURN RIGHT INTO WALTER SISULU DRIVE,TURN LEFT INTO DR. NELSON MANDELA DRIVE,RETURN BACK TO R23,PROCEED STRAIGHT INTO DAN PIENAAR STREET IN VOLKRUST,TURN LEFT INTO JOUBERT STREET, TURN RIGHT INTO LAINGSNEK STREET,PROCEED STRAIGHT INTO N11,PROCEED STRAIGHT AND TURN RIGHT INTO ALLEN STREET IN NEW CASTLE,INTO NEWCASTLE TAXI RANK DROP OFF,TURN LEFT INTO ALLEN STREET, PROCEED STRAIGHT INTO KARREL LANDMAN STREET,TURN LEFT INTO R68,TURN LEFT INTO R621,PROCEED STRAIGHT INTO KARREL LANDMAN STREET,TURN LEFT INTO VICTORIA STREET,INTO DUNDEE TAXI RANK DROP OFF, PROCEED STRAIGHT INTO R34,PROCEED STRAIGHT AND PASS KNGSLEY,BLOODRIVER,PROCEED STRAIGHT INTO CHURH STREET,TURNLEFT INTO VRYHEID TAXI RANK DROP OFF AND LOAD AND RETURN BACK SAME ROUTE TO BENONI STATION TAXI RANK.

- 7.1.1.5 DAVEYTON CENTRAL TAXI RANK (Origin), Ermelo (Ermelo) (Destination) -GPEMM(BTALD)0140(1001JU82026010198869)FROM DAVEYTON CBD TAXI RANK LOAD,TURN RIGHT INTO EISELEN STREET,PROCEED STRAIGHT AND JOIN HEALD STREET, TURN RIGHT KINGSWAY ROAD, TURN LEFT INTO PAUL KRUGER ROAD R51,TURN LEFT INTO FOURTH STREET, TURN LEFT INTO ERMELO ROAD R29 ,PROCEED STRAIGHT AND PASS BETHAL N17 ,PROCEED STRAIGHT AND TURN RIGHT INTO ERMELO TAXI RANK DROP OFF AND LOAD AND RETURN BACK SAME ROUTE TO DAVEYTON CBD TAXI RANK.
- 7.1.1.5 DAVEYTON CENTRAL TAXI RANK (Origin), KING WILLIAMSTOWN TAXI RANK (Destination) -GPEMM(BTALD)1121(1001JU10024Q00198871)FROM DAVEYTON CBD TAXI RANK LOAD,TURN RIGHT INTO

EISELEN STREET, PROCEED STRAIGHT INTO HEADLD STREET, TURN RIGHT INTO KINGSWAY ROAD, TURN LEFT INTO PAUL KRUGER ROAD R51, TURN LEFT INTO N1, TURN RIGHT INTO 12, PROCEED STRAIGHT AND PASS THE FOLLOWING TOWNS :SASOL, KROONSTAD, VENTERSBURG, WYNBURG, BLOEMFONTEIN, RIEDERSBURG, SMITHFIELD, ROUXVILLE, PROCEED STRAIGHT INTO ALIWAL NORTH, DROP OFF, PROCEED STRAIGHT INTO JAMESTOWN DROP OFF, PROCEED STRAIGHT INTO QUEENSTOWN DROP OFF, PROCEED STRAIGHT INTO AUTHCATT DROP OFF, PROCEED STRAIGHT INTO AUTHCATT DROP OFF, PROCEED STRAIGHT INTO STUTTERHEIM DROP OFF, PROCEED STRAIGHT AND TURN RIGHT INTO R46, PROCEED STRAIGHT INTO KING WILLIAM STOWN ,INTO KING WILLIAMSTOWN TAXI RANK DROP OFF AND LOAD AND RETURN BACK SAME ROUTE TO DAVEYTON CBD TAXI RANK .

- 7.1.1.5 Daveyton Central (Daveyton Central) (Origin), Bushbuckridge (Bushbuckridge Rural) (Destination) -GPEMM(BTALD)0144(1000P8820AMP10198781)FROM DAVEYTON CBD TAXI RANK LOAD ,TURN RIGHT INTO EISELEN STREET,PROCEED STRAIGHT AND JOIN HEALD STREET, TURN RIGHT INTO KINGSWAY STREET, TURN LEFT INTO PAUL KRUGER ROAD R51, TURN LEFT INTO N12 WITBANK, PROCEED STRAIGHT AND JOIN N4,TURN LEFT INTO R40 WHITE RIVER,DROP OFF ALONG THE ROUTE,PROCEED STRAIGHT WITH R40 TO HAZYVIEW DROP OFF,PROCEED STRAIGHT INTO PAULIAN DRO OFF,PROCEED STRAIGHT WITH R40 TO BUSHBUCKRIDGE TAXI RANK DROP OFF AND LOAD AND RETURN BACK SAME ROUTE TO DAVEYTON CBD TAXI RANK.
- 7.1.1.5 BENONI STATION TAXI RANK (Origin), Jane Furse Taxi rank(Ngwaritsi) (Destination) -GPEMM(BTALD)0143(1000P15000ZM10198782)FROM BENONI STATION RAXI RANK LOAD TURN LEFT INOT LUTON ROAD TURN RIGHT INTO LIVERPOOL ROAD TURN LEFT IOHARPUR STREET TURN RIGHT INO VOORTREEKEER TURN LEFT IO SNAKE ROAD PROCEED STRAIGHT ADNJOIN PRETORIA ROAD PROCEED STRAIGHT INO BAPSFONTEIN R25 PROCEED STRAIGHT INTO BRONKHORSTSPRUIT PROCEES INO DENNILTON PROCEED STRAIGHT INO GROBLESDAL PROCEED INTO STRAIGHT INO MOTETEMA PROCEED STRAIGHT INO TEFELKOP PROCEED STRAIGHT INTO MOSTERLOOS PROCEED STRAIGHT INO VLEISBOOM (MALAITA) PROCEED STRAIGHT INO NEBO PROCEED STRAIGHT INO GLENCOWIE PROCEED STRAIGHT INTO JANE FURSE TAXI RANK DROP OFF AND LOAD AND RETURN BACK SME ROUTE TO BENONI STATION TAXI RANK. KRUGER ROAD R51 TURN LEFT INTO N12 WITBANK PROCEED STRAIGHT AND JOIN N4 TURN LEFT INTO R40 WHIT RIVER DROP OFF ALONG THE ROUTE PROCEED STRAIGHT WITH R40 TO RETURN BACK SAME ROUTE TO DAVEYTON CBD TAXI RANK.
- 7.1.1.6 Daveyton Central (Daveyton Central) (Origin), Burgersfort Taxi Rank (Destination) -GPEMM(BTALD)0147(1000P85000ZA10198850)FROM DAVEYTON CBD TAXI RANK LOAD ,TURN RIGHT INTO EISELEN STREET,PROCEED STRAIGHT AND JOIN HEALD STREET, TURN RIGHT INTO KINGSWAY STREET, TURN LEFT INTO PAUL KRUGER ROAD R51, TURN LEFT INTO N12 WITBANK, PROCEED STRAIGHT AND JOIN N4,PROCEED STRAIGHT AND PASS TOLL GATE,TURN LEFT INTO VAN DYKSDRIFT,TURN RIGHT INTO HOSPITAL ROAD,PROCEED STRAIGHT INTO CHURCH STREET,TURN RIGHT INTO COWAN NTULI STREET,TURN LEFT INTO MEYER STREET,PROCEED STRAIGHT INTO R555,PROCEED STRAIGHT AND PASS STEELPOORT, TURN RIGHT INTO R555,TURN LEFT INTO BURGESFORT TAXI RANK DROP OFF AND LOAD AND RETURN BACK SAME ROUTE TO DAVEYTON CBD TAXI RANK.
- 7.1.1.6 Daveyton Central (Daveyton Central) (Origin), Umtata Main Rank (Destination) -GPEMM(BTALD)0120(1000P830014B10198779)FROM DAVEYTON CBD TAXI RANK LOAD, TURN RIGHT INTO EISELEN STREET, PROCEED STRAIGHT INTO HEALD STREET, TURN RIGHT INTO KINGSWAY ROAD, TURN LEFT INTO PAUL KRUGER ROAD R51, TURN RIGHT INTO N12, TURN LEFT INTO N1, TURN RIGHT INTO 12, PROCEED STRAIGHT AND PASS THE FOLLOWING TOWNS SASOL, KROONSTAD, VENTERSBURG, WYNBURG, BLOEMFONTEIN, RIEDERSBURG, SMITHFIELD, ROUXVILLE, PROCEED STRAIGHT INTO ALIWAL NORTH, DROP OFF, PROCEED STRAIGHT INTO JAMESTOWN DROP OFF, PROCEED STRAIGHT INTO DODRECHT DROP OFF, PROCEED STRAIGHT INTO INDWE DROP OFF, PROCEED STRAIGHT INTO ELLIOT DROP OFF, PROCEED STRAIGHT INTO CALA DROP OFF, PROCEED STRAIGHT INTO ENGCOBO, DROP OFF, PROCEED STRAIGHT INTO UMTATA EAGLES TEMPORARY ALLOCATED TAXI RANK, DROP OFF AND LOD AND RETURN BACK SAME ROUTE TO DAVEYTON CBD TAXI RANK.
- 7.1.1.6 Daveyton Central (Daveyton Central) (Origin), Umtata Main Rank (Destination) -GPEMM(BTALD)0120A1(1000P830014B10198780)FROM DAVEYTON CBD TAXI RANK LOAD,TURN RIGHT INTO EISELEN STREET, PROCEED STRAIGHT INTO HEADLD STREET,TURN RIGHT INTO KINGSWAY ROAD,TURN LEFT INTO PAUL KRUGER ROAD R51,TURN RIGHT INTO N12, PROCEED STRAIGHT AND PASS HEIDELBURG,VILLIERS,WARDEN,HARRY SMITH,ESCOURT,MOOI RIVER,HOWICK,OFF RAMP INTO R99, TURN RIGHT INTO PIETERMARITZBURG,PROCEED STRAIGHT AMND PASS THE FOLLWING TOWNS RICHMOND,IXOPO,DROP OFF,PROCEED STRAIGHT AINOT UM,ZIMKHULU TAXI RANK DROP OFF,PROCEED STRAIGHT INTO KOKSTAD, DROP OFF,PROCEED STRAIGHT INTO MOUNT AYLIFF, DROP OFF,PROCEED STRAIGHT INTO MOUNT FRERE, DROP OFF,PROCEED STRAIGHT INTO QUMBU DROP OFF,PROCEED STRAIGHT INTO TSOLO DROP OFF,PROCEED STRAIGHT AND TURN RIGHT INTO MADEIRA STREET INTO EAGLES STREET TEMPORARY ALLOCATED TAXI RANK AND RETUIRN BACK SAME ROUTE TO DAVEYTTON CBD TAXI RANK.

- 7.1.1.6 BENONI STATION TAXI RANK (Origin), Piet Retief (Piet Retief) (Destination) -GPEMM(BTALD)0141(1000P18201I410198861)FROM BENONI STATION TAXI RANK LOAD, TURN LEFT INTO LUTON ROAD, TURN RIGHT INTO LIVERPOOL ROAD, TURN LEFT INTO LANCASTER ROAD, TURN LEFT INTO R23, TURN RIGHT INTO MAIN REEF ROAD, TURN RIGHT INTO R51, TURN LEFT INTO FOURTH STREET, TURN LEFT INTO R29, ERMELO ROAD, PROCEED STRAIGHT AND PASS BETHAL N17, PROCEED STRAIGHT INTO ERMELLO R29, PROCEED STRAIGHT AND TURN RIGHT INTO PIET RETIEF, TURN RIGHT INTO VOORTREKKER STREET INTO PIET RETIEF TAXI RANK DROP OFF AND LOAD AND RETURN BACK SAME ROUTE TO BENONI STATION TAXI RANK.
- 7.1.1.6 DUNSWART STATION TAXI RANK (Origin), Dennilton (Greater Groblersdal Rural) (Destination) -GPEMM(BTALD)0145(1001JS5200UX10198863)FROM DUNSWART STATION TAXI RANK LOAD, TURN LEFT INTO COMMISIONER STREET,TURN RIGHT INTO MAIN REEF,PROCEED STRAIGHT INTO PRINCESS, PROCEED STRAIGHT AND JOIN NEW MODDER ROAD,TURN LEFT INTO SNAKE ROAD,INTO PRETORIA ROAD, PROCEED STRAIGHT INTO R25 (BAPSFONTEIN),PROCEED STRAIGHT AND PASS BRONKHORSTPRUIT,PROCEED STRAIGHT AND PASS VERENA DROP OFF ALONG THE ROUTE,PROCEED STRAIGHT INTO DENNILTON, TURN RIGHT INTO DENNILTON TAXI RANK DROP OFF AND LOAD AND RETURN SAME ROUTE TO DUNSWART STATION AXI RANK.
- 7.1.1.6 DUNSWART STATION TAXI RANK (Origin), SIYABUSWA TAXI RANK (Destination) -GPEMM(BTALD)0166(1001JS10024O10198864)FROM DUNSWART STATION TAXI RANK LOAD, TURN LEFT COMMISSIONER STREET, TURN RIGHT INTO MAIN REEF ROAD PROCEED STRAIGHT AND JOIN PRINCESS AVENUE, PROCEED STRAIGHT AND JOIN NEW MODDER ROAD,TURN LEFT INTO SNAKE ROAD,PROCEED STRAIGHT AND JOIN PRETORIA ROAD, PROCEED STRAIGHT AND JOIN BAPSFONTAIN R25, TURN LEFT INTO EKANDUSTRIA R568,PROCEED STRAIGHT AND PASS KWA-MHLANGA, PROCEED STRAIGHT AND PASS VAALBANK TURN RIGHT INTO MAPHOHLA INTO SIYABUSWA TAXI RANK DROP OFF AND LOAD AND RETURN BACK SAME ROUTE TO DUNSWART STATION TAXI RANK.

7.1.1.6 BENONI STATION TAXI RANK (Origin), Groblersdal (Groblersdal) (Destination) -GPEMM(BTALD)0169(1000P15201NM10198865)FROM BENONI STATION TAXI RANK LOAD,TURN LEFT INTO LUTON ROAD,TURN LEFT INTO LIVERPOOL ROAD, TURN RIGHT INTO HARPUR AVENUE, TURN RIGHT INTO VOORTREKKER STREET,TURN LEFT INTO R23, PROCEED STRAIGHT AND JOIN SNAKE ROAD,PROCEED STRAIGHT AND JOIN PRETORIA ROAD R25 (BAPSFONTEIN),PROCEED STRAIGHT AND PASS BRONKHORSPRUIT,PAS VERENA,PROCEED STRAIGHT AND PAASS DENNILTON .TURNRIGHTITNO R25,PROCEED STRAIGHT AND JOIN VAN RIEBEECK STREET,TURN RIGHT INTO VOORTREKKER STREET,TURN LEFT INTO KLIP STREET INTO GROBLERSDAL TAXI RANK DROP OFF AND LOAD AND RETURN BACK SAME ROUTE TO BENONI STATION TAXI RANK.

1) AOGPGP0125520 2) DM RADEBE 44042202	3) 172 MAGIGWANE STR, DAVEYTON, BENONI, 1520
6	Benoni Taxi Association
4) not available New OL	5) 1 x 15 (Seating)
6)	Gazette Number: EKU - New App 31 (10 Sep 2018)

7.1.) Proposed List of Routes

7.1.1.) Minibus taxi-type service

- 7.1.1.1. BARCELONA TAXI RANK (Origin), DUNSWART STATION TAXI RANK (Destination) -GPEMMBTA0111(1000P81000J100050971)FROM BARCELONA TAXI RANK LOAD, PROCEED STRAIGHT INTO ETWATWA WEST TAXI RANK LOAD,PROCEED STRAIGHT INTO KOPIE MOTEBANG AVENUE,TURN RIGHT INTO HOLLFONTEIN ROAD,TURN RIGHT INTO N12,OFF RAMP INTO ATLAS ROAD, TURN RIGHT INTO COMMISIONER STREET,PROCEED STRAIGHT INTO DUNSWARD STATION TAXI RANK DROP OFF AND LOAD AND RETURN BACK SAME ROUTE TO BARCELONA TAXI RANK.
- 7.1.1.2. BENONI MARKET TAXI RANK (Origin), MAMKELI STREET TEMPORARY ALLOCATED TAXI RANK (WATTVILLE) (Destination) - GPEMMBTA0115(1000XP1000P100050973)FROM BENONI MARKET TAXI RANK LOAD, TURN RIGHT INTO LURTON ROAD, TURN LEFT INTO BIRMINGHAM ROAD, TURN RIGHT INTO READING ROAD, PROCEED STRAIGHT AND JOIN MABUYA STREET DROP OFF AND LOAD, TURN LEFT INTO DUBE STREET DROP OFF AND LOAD, PROCEED STRAIGHT AND TURN RIGHT INTO XABA STREET DROP OFF AND LOAD, PROCEED STRAIGHT INTO MAMKELI STREET DROP OFF AND LOAD AND RETURN BACK SAME ROUTE TO BENONI MARKET TAXI RANK.
- 7.1.1.3. DAVEYTON MAIN TAXI RANK (Origin), DUNSWART STATION TAXI RANK (Destination) -GPEMMBTA0112(1000XP1000P800050972)FROM DAVEYTON MAIN TAXI RANK LOAD, PROCEED STRAIGHT INTO

EISELEN STREET, PROCEED STRAIGHT AND JOIN HEALD STREET, PROCEED STRAIGHT INTO DAVEYTON ROAD, TURN RIGHT INTO NEW MODDER ROAD, PROCEED STRAIGHT AND JOIN AMPHILL AVENUE, PROCEED STRAIGHT AND JOIN MAIN REEF ROAD, TURN LEFT INTO COMMISSIONER STREET, TURN RIGHT INTO DUNSWART TAXI RANK DROP OFF AND LOAD AND RETURN BACK SAME ROUTE TO DAVEYTON MAIN TAXI RANK.

- 7.1.1.4. BENONI STATION TAXI RANK (Origin), DAVEYTON MAIN TAXI RANK (Destination) -GPEMMBTA0113(1000XP1001FJ10050974)FROM BENONI STATION TAXI RANK LOAD, TURN LEFT INTO LIVERPOOL ROAD, TURN RIGHT INTO HARPER AVENUE, TURN RIGHT INTO VOORTREKKER STREET, TURN LEFT INTO SNAKE ROAD, TURN RIGHT INTO MAIN REEF ROAD, TURN LEFT INTO DAVEYTON ROAD, PROCEED STRAIGHT AND JOIN HEALD STREET, PROCEED STRAIGHT INTO PHASWANE STREET DROP OFF AND LOAD, PROCEED STRAIGHT INTO NGOMANE STREET DROP OFF AND LOAD, PROCEED STRAIGHT INTO NGOMANE STREET DROP OFF AND LOAD, PROCEED STRAIGHT INTO MOCKE STREET DROP OFF AND LOAD, PROCEED STRAIGHT INTO SEHOKO STREET DROP OFF AND LOAD, PROCEED STRAIGHT INTO MOCKE STREET DROP OFF AND LOAD, PROCEED STRAIGHT INTO RAMZA STREET DROP OFF AND LOAD, PROCEED STRAIGHT INTO SEHOKO STREET DROP OFF AND LOAD, PROCEED STRAIGHT INTO ISIGALO STREET DROP OFF AND LOAD, PROCEED STRAIGHT INTO RAMZA STREET DROP OFF AND LOAD, PROCEED STRAIGHT INTO GUMEDE STREET DROP OFF AND LOAD, PROCEED STRAIGHT INTO TURTON STREET DROP OFF AND LOAD, PROCEED STRAIGHT INTO MOLOKO STREET DROP OFF AND LOAD, PROCEED STRAIGHT INTO GUMEDE STREET DROP OFF AND LOAD, PROCEED STRAIGHT INTO TURTON STREET DROP OFF AND LOAD, PROCEED STRAIGHT INTO MOLOKO STREET DROP OFF AND LOAD, PROCEED STRAIGHT INTO EISELEN STREET DROP OFF AND LOAD, TURN LEFT INTO SEYISO STREET, TURN RIGHT INTO MOLOKO STREET , TURN RIGHT INTO INAMA STREET, TURN LEFT INTO EISELEN STREET, PROCEED STRAIGHT INTO DAVEYTON MAIN TAXI RANK DROP OFF AND LOAD AND RETURN BACK SAME ROUTE TO BENONI STATION TAXI RANK.
- 7.1.1.5. BENONI STATION TAXI RANK (Origin), PRETORIA BOSMAN STATION TAXI RANK (Destination) -GPEMMBTA0114(1000P71000L810050975)FROM BENONI STATION TAXI RANK LOAD,PROCEED STRAIGHT INTO LURTON ROAD, TURN LEFT INTO LIVERPOOL STREET,TURN RIGHT INTO HARPUR AVENUE,TURN LEFT INTO BUNYAN STREET,PROCEED STRAIGHT AND JOIN GREAT NORTH ROAD,TURN RIGHT INTO HIGH ROAD,PROCEED STRAIGHT AND JOIN R25 (OLIFANTS ROAD) TURN RIGHT INTO FREEWAY R21,PROCEED STRAIGHT INTO MANDELA DRIVE ,TURN LEFT INTO BOSMAN STREET, PROCEED STRAIGHT INTO BOSMAN STATION TAXI RANK DROP OFF AND LOAD AND RETURN BACK SAME ROUTE TO BENONI TAXI RANK.
- 7.1.1.6. LAKESIDE TAXI RANK (Lake Side Mall) (Origin), SEYISO & EISELEN STREET TEMPORARY ALLOCATED TAXI RANK (DAVEYTON) (Destination) - GPEMMBTA0103(1384361A2UYM00050996)FROM TEMPORARY ALLOCATED TAXI RANK NEXT TO LAKESIDE MALL IN BENONI LOAD TURN LEFT INTO VOORTREKKER STREET TURN LEFT INTO KEMPSTON STREET, TURN RIGHT INTO WILLSTEAD STREET, TURN LEFT INTO PRINCESS STREET, PROCEED STRAIGHT AND JOIN NEW MODDER ROAD, TURN LEFT INTO DAVEYTON ROAD, PROCEED STRAIGHT INTO HEALD STREET DROP OFF AND LOAD, PROCEED STRAIGHT INTO MATHEWSON STREET DROP OFF AND LOAD, PROCEED STRAIGHT INTO PHASWANA STREET DROP OFF AND LOAD, PROCEED STREET INTO NGOMANE STREET DROP OFF AND LOAD, PROCEED STRAIGHT INTO MPISANE STREET DROP OFF AND LOAD, PROCEED STRAIGHT INTO TRAFFIC CIRCLE DROP OFF AND LOAD, PROCEED STRAIGHT INTO EISELEN STREEET DROP OFF AND LOAD, PROCEED STRAIGHT INTO DAVEYTON MALL TAXI RANK DROP OFF AND LOAD, PROCEED STRAIGHT INTO EISELEN AND DUNGENI STREET DROP OFF AND LOAD, PROCEED STRAIGHT INTO WESLEY PROCEED STRAIGHT INTO GUMEDE STREET PROCEED STRAIGHT INTO THITHA THEATRE DROP OFF AND LOAD, PROCEED STRAIGHT INTO TUTON STREET DROP OFF AND LOAD, PROCEED STRAIGHT INTO CATHOLIC CHURCH DROP OFF AND LOAD, PROCEED STRAIGHT INTO GUMBI STREET DROP OFF AND LOAD, PROCEEED STRAIGHT INTO KWA KHUMALO SHOP DROP OFF AND LOAD, PROCEED STRAIGHT INTO POLONY PASSAGE DROP OFF AND LOAD .PROCEED STRAIGHT INTO NKABINDE STREET DROP OFF AND LOAD, PROCEED STRAIGHT INTO BHEKUZULU AND EISELEN STREET DROP OFF AND LOAD, PROCEED STRAIGHT INTO INAMA STREET DROP OFF AND LOAD, PROCEED STRAIGHT INTO SEVISO AND EISELEN TEMPORARY ALLOCATED TAXI RANK DROP- OFF AND LOAD AND RETURN BACK SAME ROUTE TO LAKESIDE TAXI RANK.
- 7.1.1.7. DAVEYTON CENTRAL TAXI RANK (Origin), ATLASVILLE TAXI RANK (Destination) -GPEMMBTA0134(1000P81000P700050995)FROM DAVEYTON CENTRAL TAXI RANK LOAD, PROCEED STRAIGHT INTO TURTON STREET, PROCEED STRAIGHT AND JOIN LURRIE ROAD, TURN LEFT INTO KERK STREET, TURN LEFT INTO R51 PAUL KRUGER ROAD, DROP OFF AND LOAD, TURN RIGHT INTO BEDFONTEIN ROAD DROP OFF AND LOAD, TURN RIGHT INTO N12, OFF RAMP AND TURN RIGHT INTO ATLAS ROAD DROP OFF AND LOAD ALONG THE ROUTE, TURN RIGHT INTO FINCH ROAD, TURN LEFT INTO ATLAS TAXI RANK DROP OFF AND LOAD AND RETURN BACK SAME ROUTE TO DAVEYTON CENTRAL TAXI RANK.
- 7.1.1.8. BARCELONA TAXI RANK (Origin), RYNFIELD TEMPORARY ALLOCATED TAXI RANK (Destination) -GPEMMBTA0133(1000PD1203E900050994)FROM BARCELONA TAXI RANK LOAD,PROCEED STRAIGHT INTO MORGAN MTEBATEBA ROAD,PROCEED STRAIGHT INTO DURANT ROAD, PROCEED STRAIGHT INTO SPRINGS ROAD DROP OFF AND LOAD,TURN LEFT INTO PRETORIA ROAD DROP OFF AND LOAD,PROCEED STRAIGHT INTO HASSIE PARK IN RYNFIELD DROP OFF AND LOAD AND RETURN BACK SAME ROUTE TO BARCELONA TAXI RANK.
- 7.1.1.9. LAS VEGAS TAXI RANK (ETWATWA) (Origin), SPRINGS STATION MAIN TAXI RANK (Destination) -GPEMMBTA0132(1000BX1000P500050993)FROM LASVEGAS TAXI RANK (ETWATWA) LOAD,TURN LEFT INTO EISELEN STREET,TURN RIGHT INTO R555, PROCEED STRAIGHT INTO PANSY STREET,PROCEED STRAIGHT

INTO MAIN WELGEDACHT DROP OFF AND LOAD, TURN LEFT INTO R29 SPRINGS ROAD DROP OFF AND LOAD, TURN RIGHT INTO SECOND STREET DROP OFF AND LOAD, PROCEED STRAIGHT INTO SPRINGS STATION TAXI RANK DROP OFF AND LOAD AND RETURN BACK SAME ROUTE TO LASVEGAS TAXI RANK(ETWATWA).

- 7.1.1.1 LAKESIDE TAXI RANK (Lake Side Mall) (Origin), DUNGENI (Daveyton) (Destination) -GPEMMBTA0102(1000P21383T900050992)FROM LAKESIDE MALL TAXI RANK LOAD, TURN LEFT INTO VOORTREKKER STREET, TURN LEFT INTO KEMPSTON STREET, TURN RIGHT INTO WILLSTEAD STREET, TURN LEFT INTO PRINCESS STREET, PROCEED STRAIGHT AND JOIN NEW MODDE ROAD, TURN LEFT INTO DAVEYTON ROAD, PROCEED STRAIGHT INTO HEALD STREET DROP OFF AND LOAD , PROCEED STRAIGHT INTO MATHEWSON STREET DROP OFF AND LOAD, PROCEED STRAIGHT INTO BRITS STREET DROP OFF AND LOAD, U-TURN AT MATHEWSON STREET, TURN LEFT INTO SEHOKO STREET DROP OFF AND LOAD, PROCEED STRAIGHT INTO THONGA STREET DROP OFF AND LOAD, TURN LEFT INTO DUNGENI STREET DROP OFF AND LOAD, U-TURN AT DUNGENI STREET, INTO EISELEN STREET DROP OFF AND LOAD AND RETURN BACK SAME ROUTE TO LAKESIDE TAXI RANK.
- 7.1.1.1 BENONI STATION TAXI RANK (Origin), BARCELONA TAXI RANK (Destination) -GPEMMBTA0119(1000P11000PD00050981)FROM BENONI STATION TAXI RANK LOAD, TURN LEFT INTO LURTON ROAD, TURN LEFT INTO LIVERPOOL ROAD, TURN RIGHT INTO HAPUR AVENUE, TURN LEFT INTO BUNYAN STREET, TURN RIGHT INTO N12, OFF-RAMP AND TURN LEFT INTO PUTFONTEIN ROAD DROP OFF AND LOAD, TURN LEFT INTO R51 DROP OFF AND LOAD, PROCEED STRAIGHT INTO DURANT ROAD DROP OFF AND LOAD, PROCEED STRAIGHT INTO MORGAN TEBATABA ROAD DROP OFF AND LOAD, PROCEED STRAIGHT INTO BARCELONA TAXI RANK DROP OFF AND LOAD AND RETURN BACK SAME ROUTE TO BENONI STATION TAXI RANK,
- 7.1.1.1 DAVEYTON MAIN TAXI RANK (Origin), OAKMORE STATION TAXI RANK (Destination) -GPEMMBTA0118(1000J21000J300050980)FROM DAVEYTON MAIN TAXI RANK LOAD, TURN RIGHT INTO EISELEN STREET, PROCEED STRAIGHT INTO HEALD STREET, TURN RIGHT INTO KINGSWAY ROAD, TURN RIGHT INTO R51, TURN LEFT INTO SPRINGS ROAD, PROCEED STRAIGHT AND TURN RIGHT INTO PRETORIA ROAD, TURN LEFT INTO PUTFONTEIN ROAD, TURN RIGHT INTO R23, TURN RIGHT INTO OLD PRETORIA ROAD, TURN LEFT INTO OAKMOOR STATION TAXI RANK DROP OFF AND LOAD AND RETURN BACK SAME ROUTE TO DAVEYTON MAIN TAXI RANK.
- 7.1.1.1 ETWATWA EAST LASVEGAS TAXI RANK (Origin), BENONI TRAFFIC CIRCLE CORNER OF LIVERPOOL, BIRNMINGHAM & READING STREET (Destination) - GPEMMBTA0116(1000P81000XP00050977)FROM ETWATWA EAST LASVEGAS TAXI RANK LOAD,INTO EISELEN STREET,PROCEED STRAIGHT AND TURN RIGHT INTO MADIKIZELA STREET,TURN RIGHT INTO HOLLFONTEIN PROCEED STRAIGHT AND JOIN N12, OFF RAMP INTO SNAKE ROAD TURN RIGHT INTO NEW MODDER ROAD,PROCEED STRAIGHT AND JOIN AMPHILL ROAD DROP OFF AND LOAD, TURN LEFT INTO TOM JONES STREET DROP OFF AND LOAD,TURN RIGHT INTO HAPUR AVENUE DROP OFF AND LOAD, TURN LEFT INTO LIVERPOOL ROAD,TURN RIGHT INTO LURTON ROAD DROP OFF AND LOAD,TURN LEFT INTO BIRMINGHAM ROAD DROP OFF AND LOAD,PROCEED STRAIGHT INTO TRAFFIC CIRCLE AT BIRMINGHAM,LIVERPOOL AND READING DROP OFF AND LOAD AND RETURN BACK SAME ROUTE TO ETWATWA EAST LASVEGAS TAXI RANK.
- 7.1.1.1 DAVEYTON MAIN TAXI RANK (Origin), NORTHMEAD TAXI RANK (Destination) -GPEMMBTA0131(1205LB1000P500050976)FROM DAVEYTON TAXI RANK LOAD, PROCEED STRAIGHT INTO TURTON STREET, PROCEED STRAIGHT INTO LURRIE ROAD, TURN LEFT INTO KERK STREET, TURN LEFT INTO R51, TURN RIGHT INTO PUTFONTEIN ROAD, TURN RIGHT INTO N12, OFF RAMP INTO SNAKE ROAD, TURN RIGHT INTO PRETORIA ROAD, TURN LEFT INTO ELEVENTH STREET, TURN RIGHT INTO O'LERRYMEIL STREET, PROCEED STRAIGHT INTO STOCKROSS STREET, PROCEED STRAIGHT AND JOIN HANNEKOM STREET, PROCEED STRAIGHT INTO WEBB STREET DROP OFF AND LOAD, TURN RIGHT INTO GREAT NBORTH ROAD DROP OFF AND LOAD, TURN LEFT INTO HOSPITAL ROAD DROP OFF AND LOAD, TURN LEFT INTO NORTHMEAD TAXI RANK DROP OFF AND LOAD AND RETURN BACK SAME ROUTE TO DAVEYTON TAXI RANK.
- 7.1.1.1 ETWATWA EAST LASVEGAS TAXI RANK (Origin), HOSPITAL ROAD TAXI RANK (FARAMEYER) (Destination) -GPEMMBTA0105(1001JI1000KP00051274)FROM ETWATWA EAST LASVEGAS TAXI RANK LOAD,PROCEED STRAIGHT EISELEN STREET,TURN RIGHT INTO MADIKIZELA STREET ,PROCEED STRAIGHT AND TURN RIGHT INTO HOLLFONTEIN ROAD,TURN RIGHT INTO N12,OFF RAMP INTO TOM JONES,TURN RIGHT INTO GREAT NORTH ROAD,TURN LEFT INTO MAIN STREET,TURN RIGHT INTO BAYLEY STREET,PROCEED STRAIGHT INTO SOUTH STREET,PROCEED STRAIGHT INTO KEI ROAD,TURN LEFT INTO HOSPITAL ROAD TAXI RANK DROP OFF AND LOAD AND RETURN BACK SAME ROUTE TO THWATHWA EAST LASVEGAS TAXI RANK.
- 7.1.1.1 BARCELONA TAXI RANK & ETWATWA WEST TAXI RANK (Origin), HOSPITAL ROAD TAXI RANK (FARAMEYER) (Destination) - GPEMMBTA0105A1(1000PD1000KP00051275)FROM BARCELONA TAXI RANK LOAD,PROCEED STRAIGHT INTO ETWATWA WEST TAXI RANK LOAD,PROCEED STRAIGHT INTO KOPIE MOTEBANG AVENUE,TURN RIGHT INTO HOLLFONTEIN ROAD,TURN RIGHT INTO N12,OFF RAMP INTO TOM JONES,TURN RIGHT INTO GREAT NORTH ROAD,TURN LEFT INTO MAIN STREET,TURN RIGHT INTO BAYLEY STREET,PROCEED STRAIGHT INTO SOUTHY STREET,PROCEED STRAIGHT INTO KEI ROAD,TURN LEFT INTO

HOSPITAL ROAD TAXI RANK DROP OFF AND LOAD AND RETURN BACK SAME ROUTE TO THWATHWA EAST LASVEGAS TAXI RANK.

- 7.1.1.1 LAKESIDE TAXI RANK (Lake Side Mall) (Origin), SEYISO & EISELEN STREET TEMPORARY ALLOCATED TAXI RANK (DAVEYTON) (Destination) - GPEMMBTA0103A5(1000P21000P800051272)FROM TEMPORARY ALLOCATED TAXI RANK NEXT TO LAKESIDE MALL IN BENONI LOAD,TURN RIGHT INTO VOORTREKKER STREET,PROCEED STRAIGHT AND JOIN 7TH STREET,TURN RIGHT INTO 5TH STREET,TURN LEFT INTO 2ND STREET DROP OFF AND LOAD,TURN RIGHT INTO ELEVENTH STREET DROP OFF AND LOAD,TURN LEFT INTO PRETORIA ROAD DROP OFF AND LOAD,TURN RIGHT INTO SPRINGS ROAD R51 DROP OFF AND LOAD,TURN RIGHT INTO CONCOURT STREET/SENTRAST STREET DROP OFF AND LOAD,TURN LEFT INTO TOTIUS STREET DROP OFF AND LOAD,TURN RIGHT AND JOIN SPRINGS ROAD DROP OFFAND LOAD,TURN RIGHT INTO KINGSWAY ROAD DROP OFF AND LOAD,TURN LEFT INTO HEALD STREET, DROP OFF AND LOAD AND PROCEED STRAIGHT INTO VARIOUS ALTERNATIVES,DROP OFF AND LOAD AND RETURN BACK TO LAKESIDE TAXI RANK.
- 7.1.1.1 SEYISO & EISELEN STREET TEMPORARY ALLOCATED TAXI RANK (DAVEYTON) (Origin), BENONI TRAFFIC CIRCLE CORNER OF LIVERPOOL, BIRNMINGHAM & READING STREET (Destination) GPEMMBTA0104(1000P81000XP00051273)FROM SEYISO & EISELEN TEMPORARY ALLOCATED TAXI RANK LOAD, TURN RIGHT INTO MOCKE STREET, TURN RIGHT5 INTO EISELEN STREET, PROCEED STRAIGHT INTO HEALD STREET, PROCEED STRAIGHT INTO DAVEYTON ROAD, TURN RIGHT INTO NEW MODDER ROAD, TURN RIGHT INTO AMPHILL AVENUE DROP OFF AND LOAD ALONG THE ROUTE, PROCEED STRAIGHT INTO KIMBOLTON ROAD DROP OFF ANHD LOAD ALONG THE ROUTE, PROCEED STRAIGHT INTO LIVERPOOL ROAD, TURN RIGHT INTO LUTON ROAD DROP OFF AND LOAD ALONG THE ROUTE, PROCEED STRAIGHT AND TURN LEFT INTO BIRMINGHAM ROAD DROP OFF AND LOAD ALONG THE ROUTE, PROCEED STRAIGHT AND TURN LEFT INTO BIRMINGHAM ROAD DROP OFF AND LOAD ALONG THE ROUTE PROCEED STRAIGHT AND TURN LEFT INTO BIRMINGHAM ROAD DROP OFF AND LOAD ALONG THE ROUTE DESTRAIGHT INTO RAFRIC CIRCLE CORNER OF LIVERPOOL, BIRMINGHSAM AND READING STREET DROP OFF AND LOAD AND RETRUN BACK SAME ROUTE TO SEYISO & EISELEN TEMPORARY ALLOCATED TAXI RANK. ORIGIN & DESTINATION VISA VERSA???????
- 7.1.1.1 LAKESIDE TAXI RANK (Lake Side Mall) (Origin), SEYISO & EISELEN STREET TEMPORARY ALLOCATED TAXI RANK (DAVEYTON) (Destination) - GPEMMBTA0103A4(1000P21000P800051271)FROM TEMPORARY ALLOCATED TAXI RANK NEXT TO LAKESIDE MALL LOAD, TURN LEFT INTO VOORTREKKER STREET, TURN LEFT INTO KEMPSTON STREET, TURN RIGHT INTO WILLSTEAD STREET, TURN LEFT INTO PRINCESS STREET, PROCEED STRAIGHT AND JOIN NEW MODDE ROAD, TURN LEFT INTO DAVEYTON ROAD, PROCEED STRAIGHT INTO HEALD STREET DROP OFF AND LOAD, PROCEED STRAIGHT AND JOIN EISELEN STREET, TURN LEFT INTO MOCKE STREET DROP OFF AND LOAD, PROCEED STRAIGHT AND TURN LEFT INTO EISELEN STREET, PROCEED STRAIGHT INTO SEYISO AND EISELEN TEMPORARY ALLOCATED TAXI RANK DROP OFF AND LOAD, AND RETURN BACK SAME ROUTE TO LAKESIDE TAXI RANK.
- 7.1.1.2 LAKESIDE TAXI RANK (Lake Side Mall) (Origin), SEYISO & EISELEN STREET TEMPORARY ALLOCATED TAXI RANK (DAVEYTON) (Destination) - GPEMMBTA0103A3(1000P21000P800051269)FROM TEMPORARY ALLOCATED TAXI RANK NEXT TO LAKESIDE MALL IN BENONI LOAD,TURN LEFT INTO VOORTREKKER STREET,TURN LEFT INTO KEMPSTON STREET,TURN RIGHT INTO WILLSTEAD STREET,TURN LEFT INTO PRINCESS STREET,PROCEED STRAIGHT AND JOIN NEW MODDER ROAD,TURN LEFT INTO DAVEYTON ROAD,PROCEED STRAIGHT INTO HEALD STREET DROP OFF AND LOAD,TURN LEFT INTO NGOMANI STREET DROP OFF AND LOAD,TUN RIGHT INTO SIGALO STREET DROP OFF AND LOAD,TURN RIGHT INTI GIJA STREET DROP-OFF AND LOAD,PROCEED STRAIGHT INTO HLAKWANE STREET DROP OFF AND LOAD,PROCEED STRAIGHT AND TURN LEFT INTO TUTON STREET DROP-OFF AND LOAD,PROCEED STRAIGHT AND TURN LEFT INTO TUTON STREET DROP-OFF AND LOAD,PROCEED STRAIGHT INTO EISELEN DROP OFF AND LOAD,PROCEED STRAIGHT INTO SEYISO AND EISELEN STREET TEMPORARY ALLCATED TAXI RANK DROP OFF AND LOAD AND RETURN BACK SAME ROUTE TO LAKESIDE MALL TAXI RANK(BENONI).
- 7.1.1.2 LAKESIDE TAXI RANK (Lake Side Mall) (Origin), SEYISO & EISELEN STREET TEMPORARY ALLOCATED TAXI RANK (DAVEYTON) (Destination) - GPEMMBTA0103A2(1000P21000P800051268)FROM TEMPORARY ALLOCATED TAXI RANK NEXT TO LAKESIDE MALL IN BENONI LOAD, TURN LEFT INTO VOORTREKKER STREET, TURN LEFT INTO KEMPSTON STREET, TURN RIGHT INTO WILLSTEAD STREET, TURN LEFT INTO PRINCESS STREET, PROCEED STRAIGHT AND JOIN NEW MODDER ROAD, TURN LEFT INTO DAVEYTON ROAD, PROCEED STRAIGHT INTO HEALD STREET DROP OFF AND LOAD, PROCEED STRAIGHT INTO MATHEWSON STREET DROP OFF AND LOAD, TURN LEFT INTO PHASWANA STREET DROP OFF AND LOAD, PROCEED STRAIGHT AND TURN RIGHT INTO SEHOKO STREET DROP OFF AND LOAD, PROCEED STRAIGHT INTO THONGA STREET, DROP OFF AND LOAD, PROCEED STRAIGHT INTO RHAMZA STREET DROP OFF AND LOAD, PROCEED STRAIGHT AND TURN RIGHT INTO GUMEDE STREET DROP- OFF AND LOAD, TURN LEFT INTO MOCKE STREET DROP OFF AND LOAD, TURN LEFT INTO FISELEN STREET DROP-OFF AND LOAD, PROCEED STRAIGHT AND TURN RIGHT INTO EISELEN STREET DROP-OFF AND LOAD, PROCEED STRAIGHT INTO EISELEN STREET DROP OFF AND LOAD, TURN LEFT INTO PHAMZA STREET DROP OFF AND LOAD, PROCEED STRAIGHT AND TURN RIGHT INTO GUMEDE STREET DROP- OFF AND LOAD, TURN LEFT INTO MOCKE STREET DROP OFF AND LOAD, TURN LEFT INTO EISELEN STREET DROP-OFF AND LOAD, PROCEED STRAIGHT INTO EISELEN STREET TEMPORARY ALLOCATED TAXI RANK DROP OFF AND LOAD AND RETURN BACK SAME ROUTE TO LAKESIDE MALL TAXI RANK(BENONI).
- 7.1.1.2 LAKESIDE TAXI RANK (Lake Side Mall) (Origin), SEYISO & EISELEN STREET TEMPORARY ALLOCATED TAXI RANK (DAVEYTON) (Destination) - GPEMMBTA0103A1(1000P21000P800051265)FROM TEMPORARY ALLOCATED TAXI RANK NEXT TO LAKESIDE MALL IN BENONI LOAD,TURN LEFT INTO VOORTREKKER STREET,TURN LEFT INTO KEMPSTON STREET,TURN RIGHT INTO WILLSTEAD STREET,TURN LEFT INTO PRINCESS STREET,PROCEED STRAIGHT AND JOIN NEW MODDER ROAD,TURN LEFT INTO DAVEYTON ROAD,PROCEED STRAIGHT INTO HEALD STREET DROP OFF AND LOAD ,PROCEED STRAIGHT INTO MATHEWSON STREET DROP OFF AND LOAD,PROCEED STRAIGHT INTO BRITS STREET DROP OFF AND LOAD,U-TURN AT

MATHEWSON STREET, TURN LEFT INTO SEHOKO STREET DROP OFF AND LOAD, PROCEED STRAIGHT INTO THONGA STREET DROP OFF AND LOAD, TURN LEFT INTO DUNGENI STREET DROP OFF AND LOAD, U-TURN AT DUNGENI STREET, INTO EISELEN STREET TEMPORARY ALLOCATED TAXI RANK DROP OFF AND LOAD AND RETURN BACK SAME ROUTE TO LAKESIDE TAXI RANK.

- 7.1.1.2 DAVEYTON MAIN TAXI RANK (Origin), APEX-INDUSTRIES TAXI RANK (Destination) -GPEMMBTA0130(1000J11000P500051009)FROM DAVEYTON TAXI RANK LOAD, TURN RIGHT INTO EISELEN STREET, PROCEED STRAIGHT INTO HEALD STREET, PROCEED STRAIGHT INTO DAVEYTON ROAD, TURN LEFT INTO MAIN REEF ROAD, TURN RIGHT INTO APEX ROAD DROP OFF AND LOAD, TURN LEFT INTO DE TROIT ROAD, TURN RIGHT INTO APEX STREET, IN APEX INDUSTRIES DROP OFF AND LOAD AND RETURN BACK SAME ROUTE TO DAVEYTON TAXI RANK.
- 7.1.1.2 BENONI STATION TAXI RANK (Origin), OAKMORE STATION TAXI RANK (Destination) -GPEMMBTA0129(1000P81000OS00051007)FROM BENONI STATION TAXI RANK LOAD,TURN LEFT INTO LURTON ROAD,TURN LEFT INTO LIVERPOOL ROAD, TURN RIGHT INTO HARPUR AVENUE,TURN LEFT INTO BUNYAN STREET, PROCEED STRAIGHT INTO GREAT NORTH ROAD,TURN RIGHT INTO HIGH ROAD,PROCEED STRAIGHT INTO R23,TURN RIGHT INTO WORTHS STREET,TURN LEFT INTO OAKMORE STATION TAXI RANK DROP OFF AND LOAD AND RETURN BACK SAME ROUTE TO BENONI STATION TAXI RANK.
- 7.1.1.2 BENONI STATION TAXI RANK (Origin), KEMPTON PARK STATION TAXI RANK (Destination) -GPEMMBTA0128(1000J41000P800051006)FROM BENONI STATION TAXI RANK LOAD, TURN LEFT INTO LURTON ROAD, TURN LEFT INTO LIVERPOOL ROAD, TURN RIGHT INTO HAPUR AVENUE, TURN LEFT INTO BUNYAN STREET , PROCEED STRAIGHT INTO GREAT NORTH ROAD, POMONA M32, TURN LEFT INTO ALBERTROSS ROAD, TURN RIGHT INTO LANGHOVEN STREET, TURN LEFT INTO CENTRAL AVENUE, TURN LEFT INTO PRETORIA ROAD, TURN RIGHT INTO KEPMTON PARK STATION TAXI RANK DROP OFF AND LOAD AND RETURN BACK SAME ROUTE TO BENONI STATION TAXI RANK.
- 7.1.1.2 BENONI STATION TAXI RANK (Origin), BARCELONA TAXI RANK (Destination) -GPEMMBTA0127(1000P81000PM10051005)FROM BENONI STATION TAXI RANK LOAD, TURN LEFT INTO LURTON ROAD, TURN LEFT INTO LIVERPOOL ROAD, TURN RIGHT INTO HAPUR AVENUE, TURN LEFT INTO BUNYAN STREET, TURN RIGHT INTO N12, OFF-RAMP AND TURN LEFT INTO PUTFONTEIN ROAD DROP OFF AND LOAD, TURN LEFT INTO R51 DROP OFF AND LOAD, PROCEED STRAIGHT INTO DURANT ROAD DROP OFF AND LOAD, PROCEED STRAIGHT INTO MORGAN TEBATABA ROAD DROP OFF AND LOAD, PROCEED STRAIGHT INTO BARCELONA TAXI RANK DROP OFF AND LOAD AND RETURN BACK SAME ROUTE TO BENONI STATION TAXI RANK,
- 7.1.1.2 DAVEYTON CENTRAL TAXI RANK (Origin), ATLASVILLE TAXI RANK (Destination) -GPEMMBTA0125(1000P81205LI00051002)FROM DAVEYTON CENTRAL TAXI RANK LOAD,PROCEED STRAIGHT INTO TURTON STREET,PROCEED STRAIGHT AND JOIN LURRIE ROAD,TURN LEFT INTO KERK STREET,TURN LEFT INTO R51 PAUL KRUGER ROAD,DROP OFF AND LOAD,TURN RIGHT INTO BEDFONTEIN ROAD DROP OFF AND LOAD,TURN RIGHT INTO N12,OFF RAMP AND TURN RIGHT INTO ATLAS ROAD DROP OFF AND LOAD ALONG THE ROUTE,TURN RIGHT INTO FINCH ROAD,TURN LEFT INTO ATLAS TAXI RANK DROP OFF AND LOAD AND RETURN BACK SAME ROUTE TO DAVEYTON CENTRAL TAXI RANK.
- 7.1.1.2 LAS VEGAS TAXI RANK (ETWATWA) (Origin), ATLASVILLE TAXI RANK (Destination) -GPEMMBTA0126(1000PE1205LI00051004)FROM LASVEGAS TAXI RANK(ETWATWA) LOAD, TURN LEFT INTO EISELEN STREET, TURN RIGHT INTO MADIKIZELA STREET, TURN RIGHT INTO HOLLFONTEIN ROAD, TURN RIGHT INTO N12, OFF RAMP AND TURN RIGHT INTO ATLAS ROAD DROP OFF AND LOAD, TURN RIGHT INTO FINCH ROAD, TURN LEFT INTO FINCH ROAD DROP OFF AND LOAD AND RETURN BACK SAME ROUTE TO ETWATWA TAXI RANK (ETWATWA).
- 7.1.1.2 LAS VEGAS TAXI RANK (ETWATWA) (Origin), SPRINGS STATION MAIN TAXI RANK (Destination) -GPEMMBTA0124(1000PE1000OS00051000)FROM LASVEGAS TAXI RANK (ETHWATHWA) LOAD,TURN LEFT INTO EISELEN STREET,TURN RIGHT INTO R555, PROCEED STRAIGHT INTO PANSY STREET,PROCEED STRAIGHT INTO MAIN WELGEDACHT DROP OFF AND LOAD,TURN LEFT INTO R29 SPRINGS ROAD DROP OFF AND LOAD,TURN RIGHT INTO SECOND STREET DROP OFF AND LOAD,PROCEED STRAIGHT INTO SPRINGS STATION TAXI RANK DROP OFF AND LOAD AND RETURN BACK SAME ROUTE TO LASVEGAS TAXI RANK(ETHWATHWA).
- 7.1.1.3 DUNSWART STATION TAXI RANK (Origin), ATLAS TAXI RANK (Destination) -GPEMMBTA0123(1000P81000J400050998)FROM DUNSWART STATION TAXI RANK LOAD, TURN LEFT INTO COMMISIONER STREET, TURN RIGHT INTO MAIN REEF ROAD, TURN LEFT INTO EDWARD STREET DROP OFF AND LOAD, TURN RIGHT INTO SUNNYSIDE STREET DROP OFF AND LOAD, TURN RIGHT INTO LAKEFIELD ROAD DROP OFF AND LOAD, PROCEED STRAIGHT INTO MAIN REEF ROAD DROP OFF AND LOAD , TURN LEFT INTO FUELED STREET DROP OFF AND LOAD, PROCEED STRAIGHT INTO MAIN REEF ROAD DROP OFF AND LOAD , TURN LEFT INTO FUELED STREET DROP OFF AND LOAD, PROCEED STRAIGHT INTO MERCURY STREET DROP OFF AND LOAD, PROCEED STRAIGHT INTO ATLAS TAXI RANK DROP OFF AND LOAD AND RETURN BACK SAME ROUTE TO DUNSWART STATION TAXI RANK.

- 7.1.1.3 BENONI STATION TAXI RANK (Origin), OAKMOOR A (OAKMOOR STATION) (Destination) -GPEMMBTA0121(1000P11000J000050997)FROM BENONI STATION TAXI RANK LOAD,TURN LEFT INTO LURTON ROAD,TURN LEFT INTO LIVERPOOL ROAD, TURN RIGHT INTO HARPUR AVENUE,TURN LEFT INTO BUNYAN STREET, PROCEED STRAIGHT INTO GREAT NORTH ROAD,TURN RIGHT INTO HIGH ROAD,PROCEED STRAIGHT INTO R23,TURN RIGHT INTO WORTHS STREET,TURN LEFT INTO OAKMORE STATION TAXI RANK DROP OFF AND LOAD AND RETURN BACK SAME ROUTE TO BENONI STATION TAXI RANK.
- 7.1.1.3 DAVEYTON MAIN TAXI RANK (Origin), MAMELODI DENNEBOOM TAXI RANK (Destination) -GPEMMBTA0136(1000P81000PM10051299)FROM DAVEYTON MAIN TAXI RANK LOAD,TURN LEFT INTO EISELEN STREET,TURN LEFT INTO TURTON STREET PROCEED STRAIGHT AND JOIN LURRIE ROAD,TURN RIGHT INTO KERK STREET,TURN LEFT INTO GELDENHUIS ROAD,TURN RIGHT INTO R25 BAPSFONTEIN ROAD,TURN LEFT INTO WAPADRAND LYNWOOD ROAD,PROCEED STRAIGHT INTO SIMON VERMOOD ROAD,TURN RIGHT INTO WATLOO ROAD TURN RIGHT INTO TSAMAYA ROAD,TURN RIGHT INTO MAMELODI DENNEBOOM TAXI RANK DROP 0FF AND LOAD AND RETURN BACK SAME TO DAVEYTON MAIN TAXI RANK.
- 7.1.1.3 ETWATWA WEST TAXI RANK (Origin), BENONI TRAFFIC CIRCLE CORNER OF LIVERPOOL, BIRNMINGHAM & READING STREET (Destination) GPEMMBTA0116A2(1001JI1000XP00051289)FROM BARCELONA TAXI RANK LOAD,PROCEED STRAIGHT INTO ETWATWA WEST TAXI RANK LOAD,PROCEED STRAIGHT INTO KOPIE MOTEBANG AVENUE,TURN RIGHT INTO HOLLFONTEIN ROAD,TURN RIGHT INTO N12,OFF RAMP INTO SNAKE ROAD,TURN RIGHT INTO NEW MODDER ROAD,PROCEED STRAIGHT AND JOIN AMPHILL ROAD DROP OFF AND LOAD, TURN LEFT INTO KIMBOLTON ROAD DROP OFF AND LOAD,PROCEED STRAIGHT AND JOIN LIVERPOOL ROAD,TURN RIGHT INTO LURTON ROAD DROP OFF AND LOAD,TURN LEFT INTO BIRMINGHAM ROAD DROP OFF AND LOAD,PROCEED STRAIGHT INTO BIRMINGHAM ROAD DROP OFF AND LOAD,PROCEED STRAIGHT INTO TRAFFIC CIRCLE AT BIRMINGHAM,LIVERPOOL AND READING STREET DROP OFF AND LOAD AND RETURN BACK SAME ROUTE TO ETWATWA WEST TAXI RANK.
- 7.1.1.3 LAS VEGAS TAXI RANK (ETWATWA) (Origin), ATLAS TAXI RANK (Destination) -GPEMMBTA0135(1000PE1205LI00051298)FROM LASVEGAS TAXI RANK(ETWATWA) LOAD, TURN LEFT INTO EISELEN STREET, TURN RIGHT INTO MADIKIZELA STREET, TURN RIGHT INTO HOLLFONTEIN ROAD, TURN RIGHT INTO N12, OFF RAMP AND TURN RIGHT INTO ATLAS ROAD DROP OFF AND LOAD, TURN RIGHT INTO FINCH ROAD, TURN LEFT INTO FINCH ROADAT ATLAS TAXI RANK DROP OFF AND LOAD AND RETURN BACK SAME ROUTE TO LASVEGAS TAXI RANK(ETWATWA).
- 7.1.1.3 LAKESIDE TAXI RANK (Lake Side Mall) (Origin), FOURWAY STOP BP GARAGE TEMPORARY ALLOCATED TAXI RANK (BAPSFONTEIN) (Destination) - GPEMMBTA0110(1000P21000P800051282)FROM BENONI LAKESIDE TAXI RANK LOAD, TURN RIGHT INTO VOORTREKKER STREET, PROCEED AND JOIN SEVENTH STREET, TURN RIGHT INTO FIFTH STREET, TURN LEFT INTO PRETORIA ROAD, PROCEED STRAIGHT INTO BAPSFONTEIN FOURWAY STOP BP GARAGE TEMPORARY ALLOCATED TAXI RANK DROP OFF AND LOAD AND RETURN BACK SAME ROUTE TO BENONI LAKESIDE TAXI RANK.
- 7.1.1.3 ETWATWA WEST TAXI RANK (Origin), BENONI TRAFFIC CIRCLE CORNER OF LIVERPOOL, BIRNMINGHAM & READING STREET (Destination) GPEMMBTA0116A1(1001JI1000XP00051288)FROM BARCELONA TAXI RANK LOAD,PROCEED STRAIGHT INTO ETWATWA WEST TAXI RANK LOAD,PROCEED STRAIGHT INTO KOPIE MOTEBANG AVENUE,TURN RIGHT INTO HOLLFONTEIN ROAD,TURN RIGHT INTO N12,OFF RAMP INTO TOM JONES,TURN RIGHT INTO HARPUR STREET DROP OFF AND LOAD,TURN LEFT INTO LIVERPOOL STREET DROP OFF AND LOAD ,TURN LEFT INTO BIRMINGHAM ROAD DROP OFF AND LOAD,PROCEED STRAIGHT INTO BIRMINGHAM ROAD DROP OFF AND LOAD,PROCEED STRAIGHT INTO BIRMINGHAM ROAD DROP OFF AND LOAD,PROCEED STRAIGHT INTO BIRMINGHAM.
- 7.1.1.3 DAVEYTON CENTRAL TAXI RANK (Origin), FARAMEYER HOSPITAL ROAD TAXI RANK (Destination) -GPEMMBTA0108(1000P81000KP00051280)FROM DAVEYTON CENTRAL TAXI RANK LOAD,PROCEED STRAIGHT INTO TURTON STREET,PROCEED STRAIGHT AND JOIN LURRIE ROAD,TURN LEFT INTO KERK STREET,PROCEED STRAIGHT INTO KINGSWAY ROAD, TURN RIGHT INTO PUTFONTEIN, PROCEED STRAIGHT INTO N12,TURN LEFT INTO TOM JONES STREET,TURN RIGHT INTO GREAT NORTH ROAD,TURN LEFT INTO MAIN ROAD,TURN RIGHT INTO BAILEY ROAD,PROCEED STRAIGHT AND JOIN MERCURY STREET,TURN RIGHT INTO SOUTHY STREET,PROCEED STRAIGHT INTO KEI STREET,PROCEED STRAIGHT INTO HOSPITAL ROAD TURN LEFT INTO HOSPITAL TAXI RANK DROP OFF AND LOAD AND RETURN BACK SAME ROUTE TO DAVEYTON CENTRAL TAXI RANK.
- 7.1.1.3 LAKESIDE TAXI RANK (Lake Side Mall) (Origin), NORTHMEAD TAXI RANK (Destination) -GPEMMBTA0109(1000P21000J400051281)FROM BENONI LAKESIDE TAXI RANK LOAD, PROCEED STRAIGHT INTO KEMPSTON STREET, TURN RIGHT INTO VOORTREKKER STREET, PROCEED STRAIGHT AND JOIN SEVENTH STREET, TURN RIGHT INTO WEBB STREET, PROCEED STRAIGHT AND JOIN HANNEKOM STREET, TURN LEFT INTO OAK STREET, PROCEED STRAIGHT AND JOIN BENONI ROAD, TURN RIGHT INTO QUEENSBERRY STREET DROP OFF AND LOAD, TURN LEFT AND TURN RIGHT INTO HIGH ROAD, PROCEED STRAIGHT INTO GREAT NORTH ROAD DROP OFF AND LOAD, TURN RIGHT INTO BAILEY STREET DROP OFF AND LOAD, PROCEED STRAIGHT INTO STOCKROSS STREET, PROCEED STRAIGHT INTO SOUTHY STREET DROP OFF AND LOAD, PROCEED STRAIGHT INTO MAIN ROAD ,PROCEED STRAIGHT INTO NORTHMEAD TAXI RANK DROP OFF AND LOAD AND RETURN BACK SAME ROUTE BACK TO BENONI LAKESIDE TAXI RANK.

- 7.1.1.3 ETWATWA EAST LASVEGAS TAXI RANK (Origin), DUNSWART STATION TAXI RANK (Destination) -GPEMMBTA0107(1001JI1000J200051278)FROM ETWATWA EAST LASVEGAS TAXI RANK LOAD,PROCEED STRAIGHT INTO EISELEN STREET,TURN RIGHT INTO MADIKIZELA STREET,PROCEED STRAIGHT AND TURN RIGHT INTO HOLLFONTEIN ROAD,TURN RIGHT INTO N12,OFF RAMP INTO ATLAS ROAD,TURN RIGHT INTO COMMISIONER STREET,PROCEED STRAIGHT INTO DUNSWARD STATION TAXI RANK DROP OFF AND LOAD AND RETURN BACK SAME ROUTE TO THWATHWA EAST LASVEGAS TAXI RANK.
- 7.1.1.4 ETWATWA WEST TAXI RANK (Origin), DUNSWART STATION TAXI RANK (Destination) -GPEMMBTA0107A1(1001JI1000J300051279)FROM BARCELONA TAXI RANK LOAD,PROCEED STRAIGHT INTO TWATWA WEST TAXI RANK LOAD,PROCEED STRAIGHT INTO KOPIE MOTEBANG AVENUE,TURN RIGHT INTO HOLLFONTEIN ROAD,TURN RIGHT INTO N12,OFF RAMP INTO ATLAS ROAD, TURN RIGHT INTO COMMISIONER STREET,PROCEED STRAIGHT INTO DUNSWARD STATION TAXI RANK DROP OFF AND LOAD AND RETURN BACK SAME ROUTE TO TWATWA WEST TAXI RANK.
- 7.1.1.4 ETWATWA EAST LASVEGAS TAXI RANK (Origin), HOSPITAL ROAD TAXI RANK (NORTHMEAD) (Destination) -GPEMMBTA0106(1001JI1000KP00051276)FROM ETWATWA EAST LASVEGAS TAXI RANK LOAD,PROCEED STRAIGHT INTO EISELEN STREET, TURN RIGHT INTO MADIKIZELA STREET,TURN RIGHT INTO HOLLFONTEIN ROAD TURN RIGHT INTO N12,OFF RAMP INTO SNAKE ROAD,TURN RIGHT INTO PRETORIA ROAD,TURN LEFT INTO 11TH STREET,TURN RIGHT INTO O'LLERYMEIL STREET DROP- OFF AND LOAD,PROCEED STRAIGHT INTO STOCKROS STREET,DROP OFF AND LOAD,PROCEED STRAIGHT INTO HANNEKOM STREET DROP OFF AND LOAD ALONG THE ROUTE,PROCEED STRAIGHT INTO OAKS STREET DROP OFF AND LOAD ALONG THE ROUTE,PROCEED STRAIGHT INTO GREAT NORTH ROAD DROP OFF ALONG THE ROUTE,PROCEED STRAIGHT INTO HOSPITAL ROAD DROP OFF,PROCEED STRAIGHT INTO WEBB STREET DROP OFF,PROCEED STRAIGHT INTO HOSPITAL ROAD TAXI RANK DROP OFF AND LOAD AND RETURN BACK SAME ROUTE TO ETWATWA EAST LASVEGAS TAXI RANK.
- 7.1.1.4 ETWATWA WEST TAXI RANK (Origin), HOSPITAL ROAD TAXI RANK (NORTHMEAD) (Destination) -GPEMMBTA0106A1(1001JI1000KP00051277)FROM BARCELONA TAXI RANK LOAD,PROCEED STRAIGHT INTO ETWATWA WEST TAXI RANK LOAD,PROCEED STRAIGHT INTO KOPIE MOTEBANG AVENUE,TURN RIGHT INTO HOLLFONTEIN ROAD,TURN RIGHT INTO N12,OFF RAMP INTO SNAKE ROAD,TURN RIGHT INTO PRETORIA ROAD,TURN LEFT INTO 11TH STREET,TURN RIGHT INTO O'LLERYMEIL STREET DROP- OFF AND LOAD,PROCEED STRAIGHT INTO STOCKROS STREET,DROP OFF AND LOAD,PROCEED STRAIGHT INTO HANNEKOM STREET DROP OFF AND LOAD ALONG THE ROUTE,PROCEED STRAIGHT INTO OKS STREET DROP OFF AND LOAD ALONG THE ROUTE,PROCEED STRAIGHT INTO OFF ALONG THE ROUTE,PROCEED STRAIGHT INTO HOSPITAL ROAD DROP OFF,PROCEED STRAIGHT INTO WEBB STREET DROP OFF,PROCEED STRAIGHT INTO HOSPITAL ROAD TAXI RANK DROP OFF AND LOAD AND RETURN BACK SAME ROUTE TO ETWATWA WEST TAXI RANK.
- 7.1.1.4 BENONI STATION TAXI RANK (Origin), Kwamhlanga (Kwamahlanga) (Destination) -GPEMM(BTALD)0101(1000P18201D610198778)FROM BENONI STATION TAXI RANK LOAD,PROCEED STRAIGHT INTO LUTON ROAD,TURN LEFT INTO LIVERPOOL ROAD,TURN RIGHT INTO HARPUR AVENUE,TURN RIGHT INTO VOORTREKKER STREET,TURN LEFT INTO RANGEVIEW ROAD,PROCEED STRAIGHT AND JOIN SNAKE ROAD,PROCEED STRAIGHT AND JOIN PRETORIA ROAD,PROCEED STRAIGHT AND JOIN R25,BAPSFONTEIN ROAD,TURN LEFT INTO R568,PROCEED STRAIGHT INTO EKANGALA DROP OFF ALONG THE ROUTE,PROCEED STRAIGHT INTO KWAMHLANGA DROP OFF ALONG THE ROUTE, PROCEED STRAIGHT AND TURN RIGHT INTO KWA MHLANGA TAXI RANK DROP OFF AND LOAD AND RETURN BACK SAME ROUTE TO BENONI STATION TAXI RANK.
- 7.1.1.4 Benoni Taxi Rank (Origin), Leporogong(Lebowakgomo) (Lepelle-Nkumpi Rural) (Destination) -GPEMM(BTALD)0138B(1000XP520ALB10198777)FROM BENONI STATION TAXI RANK LOAD,ITURN LEFT INTO LUTON ROAD,TURN LEFT INTO LIVERPOOL ROAD, TURN RIGHT INTO HAPUR AVENUE,TURN LEFT INTO BUNYAN STREET,PROCEED STRAIGHT AND JOIN GREAT NORTH, TURN RIGHT INTO HIGH ROAD,TURN RIGHT INTO R21,OFF-RAMP AND TURN RIGHT INTO N1, OFF-RAMP AND TURN RIGHT INTO SETTLERS, PROCEED STRAIGHT AND PASS ROADTAN, ZEBEDIELA, GROOTHOEK, TURN RIGHT TO LEBOWA-KGOMO, HABAKUK CHIKOANE TAXI RANK DROP OFF AND LOAD AND RETURN BACK SAME ROUTE TO BENONI STATION TAXI RANK.
- 7.1.1.4 BENONI STATION TAXI RANK (Origin), Polokwane Indian Centre Taxi rank (Destination) -GPEMM(BTA-LD)0137(1000P150023G10198710)BENONI STATION TAXI RANK TO POLOKWANE TAXI RANK FROM BENONI STATION TAXI RANK LOAD,TURN RIGHT INTO LUTON ROAD,TURN LEFT INTO LIVERPOOL STREET,TURN RIGHT INTO HARPUR STREET,TURN LEFT INTO BUNYAN STREET,PROCEED STRAIGHT AND JOIN GREAT NORTH,TURN RIGHT INTO HIGH ROAD,PROCEED STRAIGHT AND JOIN R23,TURN RIGHT INTO R21,OFF RAMP INTO NI NORTH,TURN LEFT INTO R101,PROCEED STRAIGHT AND PASS NABOOMSPRUIT,POTGIETERRUS,PROCEED STRAIGHT WITH R101, PROCEED STRAIGHT INTO POLOKWANE TOWNLANDS,TURN RIGHT INTO POLOKWANE TAXI RANK DROP OFF AND LOAD AND RETURN BACK SAME ROUTE TO BENONI STATION TAXI RANK.

- 7.1.1.4 DAVEYTON CENTRAL TAXI RANK (Origin), ETWATWA EAST LASVEGAS TAXI RANK (Destination) -GPEMMBTA0158(1000P61001JI00051307)FROM DAVEYTON MAIN TAXI RANK LOAD, TURN LEFT INTO EISELEN STREET,TURN RIGHT INTO EISELEN STREET,TURN LEFT INTO KOPPIE MOTIBANG STREET DROP OFF AND LOAD,PROCEED STRAIGHT INTO LONDON CITY STREET DROP OFF AND LOAD,TURN LEFT INTO NGUNGUNYANE STREET DROP OFF AND LOD,TURN RIGHT ITO EMPILWENI STREET DROP OFF AND LOAD,PROCEED STRAIGHT INTO STATION STREET DROP OFF AND LOAD,TURN LEFT INTO EISELEN STREET DROP OFF AND LOAD,TURN LEFT INTO CHRIS HANI DRIVE DROP OFF AND LOAD, TURN RIGHT INTO MADIKIZELA ROAD DROP OFF AND LOAD,TURN RIGHT INTO GUINEA FOUL STREET DROP OFF AND LOAD,PROCEED STRAIGHT INTO MAIN STREET DROP OFF AND LOAD,TURN LEFT INTO EISELEN STREET DROP OFF AND LOAD TURN RIGHT INTO GUINEA FOUL STREET DROP OFF AND LOAD,PROCEED STRAIGHT INTO MAIN STREET DROP OFF AND LOAD,TURN LEFT INTO EISELEN STREET DROP OFF AND LOAD TURN RIGHT INTO ETWATWA EAST (LASVEGAS) TAXI RANK DROP OFF AND LOAD AND RETURN BACK SAME ROUTE TO DAVEYTON MAIN TAXI RANK.
- 7.1.1.4 DAVEYTON MAIN TAXI RANK (Origin), PRETORIA LONG DISTANCE TAX RANK (Destination) -GPEMMBTA0156(1000P81001FJ10051306)FROM DAVEYTON TAXI RANK LOAD,PROCEED STRAIGHT INTO EISELEN STREET,TURN LEFT INTO TURTON STREET,PROCEED STRAIGHT INTO LURRIE ROAD,TURN RIGHT INTO KERK STREET,TURN LEFT INTO GELDENHUIS STREET R32,PROCEED STRAIGHT INTO BIRCH ROAD,PROCEED STRAIGHT AND JOIN ELMA ROAD,PROCEED STRAIGHT AND JOIN THIRD STREET,TURN RIGHT INTO R23,TURN RIGHT INTO R21,PROCEED STRAIGHT INTO MANDELA DRIVE,TURN LEFT INTO BOSMAN STREET,PROCEED STRAIGHT INTO PRETORIA LONG DISTANCE TAXI RANK DROP OFF AND LOAD,AND RETURN BACK SAME ROUTE TO DAVEYTON TAXI RANK.
- 7.1.1.4 BARCELONA TAXI RANK (Origin), RYNFIELD TEMPORARY ALLOCATED TAXI RANK (Destination) -GPEMMBTA0155(1000PD1203E900051305)FROM BARCELONA TAXI RANK LOAD,PROCEED STRAIGHT INTO MORGAN MTEBATEBA ROAD,PROCEED STRAIGHT INTO DURANT ROAD, PROCEED STRAIGHT INTO SPRINGS ROAD DROP OFF AND LOAD,TURN LEFT INTO PRETORIA ROAD DROP OFF AND LOAD,PROCEED STRAIGHT INTO HASSIE PARK IN RYNFIELD DROP OFF AND LOAD AND RETURN BACK SAME ROUTE TO BARCELONA TAXI RANK.
- 7.1.1.4 ACTONVILLE CIRCLE TAXI RANK (Origin), KINGSWAY TAXI RANK (Destination) -GPEMMBTA0153(1000BW1000P500051303)FROM ACTONVILLE CIRCLE TAXI RANK LOAD,PROCEED STRAIGHT INTO READING ROAD,TURN LEFT INTO LANCASTER ROAD,TURN LEFT INTO R23,TURN RTGHT INTO MAIN REEF ROAD,TURN LOEFT INTO R29,TURN LEFT INTO R51, DROP OFF AND LOAD,TURN LEFT INTO KINGSWAY TAXI RANK DROP OFF AND LOAD AND RETURN BACK SAME ROUTE TO ACTONVILLE CIRCLE TAXI RANK.
- 7.1.1.5 MAHAMBA TAXI RANK (Origin), KINGSWAY TAXI RANK (Destination) -GPEMMBTA0154(1000BX1000P500051304)FROM APEX INDUSTRIAL TEMPORARY ALLOCATED TAXI RANK LOAD, PROCEED STRAIGHT INTO APEX STREET, TURN RIGHT INTO DE TROIT ROAD, PROCEED STRAIGHT INTO APEX ROAD, TURN LEFT INTO MAIN REEF ROAD, TURN RIGHT INTO R29, TURN LEFT INTO R51 DROP OFF AND LOAD, TURN LEFT INTO KINGSWAY TAXI RANK DROP OFF AND LOAD AND RETURN BACK SAME ROUTE TO APEX INDUSTRIAL TEMPORARY ALLOCATED TAXI RANK.,
- 7.1.1.5 DUNSWART STATION TAXI RANK (Origin), KINGSWAY TAXI RANK (Destination) -GPEMMBTA0151(1000J31000P500051302)FROM DUNSWART STATION TAXI RANK LOAD, TURN LEFT INTO LINCOLN STREET, TURN RIGHT INTO BENLEY STREET, TURN LEFT INTO READING ROAD, TURN LEFT INTO LANCASTER STREET, TURN LEFT INTO R23, TURN RIGHT INTO MAIN REEF ROAD, TURN LEFT INTO R29, TURN LEFT INTO R51, DROP OFF AND LOAD, TURN LEFT INTO KINGSWAY TAXI RANK DROP OFF LOAD AND RETURN BACK SAME ROUTE TO DUNSWART STATION TAXI RANK.
- 7.1.1.5 NORTHMEAD MALL TAXI RANK (Origin), DAVEYTON MAIN TAXI RANK (Destination) -GPEMMBTA0139(1000J41000P800051300)FROM NORTHMEAD MALL TAXI RANK LOAD, PROCEED STRAIGHT INTO SECOND STREET, TURN LEFT INTO FIFTH STREET, TURN RIGHT INTO SNAKE ROAD, TURN LEFT INTO N12, OFF-RAMP AND TURN LEFT INTO R51 PAUL KRUGER ROAD, TURN RIGHT INTO KINGSWAY ROAD, TURN LEFT INTO HEALD ROAD DROP OFF AND LOAD, TURN LEFT INTO PASWANE STREET DROP OFF AND LOAD, TURN LEFT INTO NGOMANE STREET DROP OFF AND LOAD, TURN RIGHT INTO SEHOKO STREET DROP OFF AND LOAD, PROCEED STRAIGHT INTO SIGALO STREET DROP OFF AND LOAD ALONG THE ROUTE, PROCEED STRAIGHT INTO TONGA STREET DROP 0FF ALONG THE ROUTE , PROCEED STRAIGHT INTO RAMZA STREET DROP OFF AND LOAD ALONG THE ROUTE, PROCEED STRAIGHT INTO DUNGENI STREET DROP OFF AND LOAD ALONG THE ROUTE, TURN RIGHT INTO GUMEDE STREETDROP OFF AND LOAD ALONG THE ROUTE, PROCEED STRAIGHT INTO TURTON STREET DROP OFF AND LOAD, PROCEED STRAIGHT INTO MOCKE STREET DROP OFF AND LOAD ALONG THE ROUTE, PROCEED STRAIGHT INTO EISELEN STREET DROP OFF AND LOAD, TURN RIGHT INTO SEYISO STREET DROP OFF AND LOAD, TURN RIGHT INTO MOLOKO STREET DROP OFF AND LOAD, TURN RIGHT INTO INAMA STREET DROP OFF AND LOAD, TURN LEFT INTO EISELEN STREET DROP OFF AND LOAD ALONG THE ROUTE, PROCEED STRAIGHT INTO DAVEYTON MAIN TAXI RANK DROP OFF AND LOAD AND RETURN BACK SAME ROUTE TO NORTHMEAD MALL TAXI RANK.
- 7.1.1.5 DAVEYTON MAIN TAXI RANK (Origin), SPRINGS STATION MAIN TAXI RANK (Destination) -GPEMMBTA0142(1000P81000OS00051301)FROM DAVEYTON STATION TAXI RANK LOAD,TURN RIGHT INTO EISELEN STREET, PROCEED STRAIGHT INTO HEALD ROAD,TURN RIGHT INTO KINGSWAY ROAD,TURN LEFT

INTO R51 PAUL KRUGER ROAD, TURN LEFT INTO FOURTH AVENUE DROP OFF AND LOAD, TURN RIGHT INTO FIRST AVENUE DROP OFF AND LOAD, TURN LEFT INTO FIRST STREET DROP OFF AND LOAD, PROCEED STRAIGHT INTO SPRINGS STATION TAXI RANK DROP OFF AND LOAD AND RETURN BACK SAME ROUTE TO DAVEYTON MAIN TAXI RANK.

- 7.1.1.5 BENONI STATION TAXI RANK (Origin), Groblersdal (Groblersdal) (Destination) -GPEMM(BTALD)0169(1000P15201NM10198865)FROM BENONI STATION TAXI RANK LOAD, TURN LEFT INTO LUTON ROAD, TURN LEFT INTO LIVERPOOL ROAD, TURN RIGHT INTO HARPUR AVENUE, TURN RIGHT INTO VOORTREKKER STREET, TURN LEFT INTO R23, PROCEED STRAIGHT AND JOIN SNAKE ROAD, PROCEED STRAIGHT AND JOIN PRETORIA ROAD R25 (BAPSFONTEIN), PROCEED STRAIGHT AND PASS BRONKHORSPRUIT, PAS VERENA, PROCEED STRAIGHT AND PASS DENNILTON .TURNRIGHTITNO R25, PROCEED STRAIGHT AND JOIN VAN RIEBEECK STREET, TURN RIGHT INTO VOORTREKKER STREET, TURN LEFT INTO KLIP STREET INTO GROBLERSDAL TAXI RANK DROP OFF AND LOAD AND RETURN BACK SAME ROUTE TO BENONI STATION TAXI RANK.
- 7.1.1.5 DUNSWART STATION TAXI RANK (Origin), SIYABUSWA TAXI RANK (Destination) -GPEMM(BTALD)0166(1001JS10024O10198864)FROM DUNSWART STATION TAXI RANK LOAD, TURN LEFT COMMISSIONER STREET, TURN RIGHT INTO MAIN REEF ROAD PROCEED STRAIGHT AND JOIN PRINCESS AVENUE, PROCEED STRAIGHT AND JOIN NEW MODDER ROAD,TURN LEFT INTO SNAKE ROAD,PROCEED STRAIGHT AND JOIN PRETORIA ROAD, PROCEED STRAIGHT AND JOIN BAPSFONTAIN R25, TURN LEFT INTO EKANDUSTRIA R568,PROCEED STRAIGHT AND PASS KWA-MHLANGA, PROCEED STRAIGHT AND PASS VAALBANK TURN RIGHT INTO MAPHOHLA INTO SIYABUSWA TAXI RANK DROP OFF AND LOAD AND RETURN BACK SAME ROUTE TO DUNSWART STATION TAXI RANK.
- 7.1.1.5 DUNSWART STATION TAXI RANK (Origin), Dennilton (Greater Groblersdal Rural) (Destination) -GPEMM(BTALD)0145(1001JS5200UX10198863)FROM DUNSWART STATION TAXI RANK LOAD, TURN LEFT INTO COMMISIONER STREET,TURN RIGHT INTO MAIN REEF,PROCEED STRAIGHT INTO PRINCESS, PROCEED STRAIGHT AND JOIN NEW MODDER ROAD,TURN LEFT INTO SNAKE ROAD,INTO PRETORIA ROAD, PROCEED STRAIGHT INTO R25 (BAPSFONTEIN),PROCEED STRAIGHT AND PASS BRONKHORSTPRUIT,PROCEED STRAIGHT AND PASS VERENA DROP OFF ALONG THE ROUTE,PROCEED STRAIGHT INTO DENNILTON, TURN RIGHT INTO DENNILTON TAXI RANK DROP OFF AND LOAD AND RETURN SAME ROUTE TO DUNSWART STATION AXI RANK.
- 7.1.1.5 BENONI STATION TAXI RANK (Origin), Piet Retief (Piet Retief) (Destination) -GPEMM(BTALD)0141(1000P18201I410198861)FROM BENONI STATION TAXI RANK LOAD, TURN LEFT INTO LUTON ROAD, TURN RIGHT INTO LIVERPOOL ROAD, TURN LEFT INTO LANCASTER ROAD,TURN LEFT INTO R23,TURN RIGHT INTO MAIN REEF ROAD, TURN RIGHT INTO R51,TURN LEFT INTO FOURTH STREET,TURN LEFT INTO R29,ERMELO ROAD,PROCEED STRAIGHT AND PASS BETHAL N17,PROCEED STRAIGHT INTO ERMELLO R29,PROCEED STRAIGHT AND TURN RIGHT INTO PIET RETIEF ,TURN RIGHT INTO VOORTREKKER STREET INTO PIET RETIEF TAXI RANK DROP OFF AND LOAD AND RETURN BACK SAME ROUTE TO BENONI STATION TAXI RANK.
- 7.1.1.5 Daveyton Central (Daveyton Central) (Origin), Umtata Main Rank (Destination) -GPEMM(BTALD)0120A1(1000P830014B10198780)FROM DAVEYTON CBD TAXI RANK LOAD, TURN RIGHT INTO EISELEN STREET, PROCEED STRAIGHT INTO HEADLD STREET, TURN RIGHT INTO KINGSWAY ROAD, TURN LEFT INTO PAUL KRUGER ROAD R51, TURN RIGHT INTO N12, PROCEED STRAIGHT AND PASS HEIDELBURG, VILLIERS, WARDEN, HARRY SMITH, ESCOURT, MOOI RIVER, HOWICK, OFF RAMP INTO R99, TURN RIGHT INTO PIETERMARITZBURG, PROCEED STRAIGHT AMND PASS THE FOLLWING TOWNS RICHMOND, IXOPO, DROP OFF, PROCEED STRAIGHT AINOT UM, ZIMKHULU TAXI RANK DROP OFF, PROCEED STRAIGHT INTO KOKSTAD, DROP OFF, PROCEED STRAIGHT INTO MOUNT AYLIFF, DROP OFF, PROCEED STRAIGHT INTO MOUNT FRERE, DROP OFF, PROCEED STRAIGHT INTO QUMBU DROP OFF, PROCEED STRAIGHT INTO TSOLO DROP OFF, PROCEED STRAIGHT AND TURN RIGHT INTO MADEIRA STREET INTO EAGLES STREET TEMPORARY ALLOCATED TAXI RANK AND RETUIRN BACK SAME ROUTE TO DAVEYTTON CBD TAXI RANK.
- 7.1.1.5 Daveyton Central (Daveyton Central) (Origin), Umtata Main Rank (Destination) -GPEMM(BTALD)0120(1000P830014B10198779)FROM DAVEYTON CBD TAXI RANK LOAD, TURN RIGHT INTO EISELEN STREET, PROCEED STRAIGHT INTO HEALD STREET, TURN RIGHT INTO KINGSWAY ROAD, TURN LEFT INTO PAUL KRUGER ROAD R51, TURN RIGHT INTO N12, TURN LEFT INTO N1, TURN RIGHT INTO 12, PROCEED STRAIGHT AND PASS THE FOLLOWING TOWNS SASOL, KROONSTAD, VENTERSBURG,WYNBURG, BLOEMFONTEIN, RIEDERSBURG, SMITHFIELD, ROUXVILLE, PROCEED STRAIGHT INTO ALIWAL NORTH, DROP OFF, PROCEED STRAIGHT INTO JAMESTOWN DROP OFF, PROCEED STRAIGHT INTO DODRECHT DROP OFF, PROCEED STRAIGHT INTO INDWE DROP OFF, PROCEED STRAIGHT INTO ELLIOT DROP OFF, PROCEED STRAIGHT INTO CALA DROP OFF, PROCEED STRIAGHT INTO ENGCOBO, DROP

OFF, PROCEED STRAIGHT INTO UMTATA EAGLES TEMPORARY ALLOCATED TAXI RANK, DROP OFF AND LOD AND RETURN BACK SAME ROUTE TO DAVEYTON CBD TAXI RANK.

- 7.1.1.6 Daveyton Central (Daveyton Central) (Origin), Burgersfort Taxi Rank (Destination) -GPEMM(BTALD)0147(1000P85000ZA10198850)FROM DAVEYTON CBD TAXI RANK LOAD ,TURN RIGHT INTO EISELEN STREET,PROCEED STRAIGHT AND JOIN HEALD STREET, TURN RIGHT INTO KINGSWAY STREET, TURN LEFT INTO PAUL KRUGER ROAD R51, TURN LEFT INTO N12 WITBANK, PROCEED STRAIGHT AND JOIN N4,PROCEED STRAIGHT AND PASS TOLL GATE,TURN LEFT INTO VAN DYKSDRIFT,TURN RIGHT INTO HOSPITAL ROAD,PROCEED STRAIGHT INTO CHURCH STREET,TURN RIGHT INTO COWAN NTULI STREET,TURN LEFT INTO MEYER STREET,PROCEED STRAIGHT INTO R555,PROCEED STRAIGHT AND PASS STEELPOORT, TURN RIGHT INTO R555,TURN LEFT INTO BURGESFORT TAXI RANK DROP OFF AND LOAD AND RETURN BACK SAME ROUTE TO DAVEYTON CBD TAXI RANK.
- 7.1.1.6 Daveyton Central (Daveyton Central) (Origin), Bushbuckridge (Bushbuckridge Rural) (Destination) -GPEMM(BTALD)0144(1000P8820AMP10198781)FROM DAVEYTON CBD TAXI RANK LOAD ,TURN RIGHT INTO EISELEN STREET,PROCEED STRAIGHT AND JOIN HEALD STREET, TURN RIGHT INTO KINGSWAY STREET, TURN LEFT INTO PAUL KRUGER ROAD R51, TURN LEFT INTO N12 WITBANK, PROCEED STRAIGHT AND JOIN N4,TURN LEFT INTO R40 WHITE RIVER,DROP OFF ALONG THE ROUTE,PROCEED STRAIGHT WITH R40 TO HAZYVIEW DROP OFF,PROCEED STRAIGHT INTO PAULIAN DRO OFF,PROCEED STRAIGHT WITH R40 TO BUSHBUCKRIDGE TAXI RANK DROP OFF AND LOAD AND RETURN BACK SAME ROUTE TO DAVEYTON CBD TAXI RANK.
- 7.1.1.6 BENONI STATION TAXI RANK (Origin), Jane Furse Taxi rank(Ngwaritsi) (Destination) -GPEMM(BTALD)0143(1000P15000ZM10198782)FROM BENONI STATION RAXI RANK LOAD TURN LEFT INOT LUTON ROAD TURN RIGHT INTO LIVERPOOL ROAD TURN LEFT IOHARPUR STREET TURN RIGHT INO VOORTREEKEER TURN LEFT IO SNAKE ROAD PROCEED STRAIGHT ADNJOIN PRETORIA ROAD PROCEED STRAIGHT INO BAPSFONTEIN R25 PROCEED STRAIGHT INTO BRONKHORSTSPRUIT PROCEES INO DENNILTON PROCEED STRAIGHT INO GROBLESDAL PROCEED INTO STRAIGHT INO MOTETEMA PROCEED STRAIGHT INO TEFELKOP PROCEED STRAIGHT INTO MOSTERLOOS PROCEED STRAIGHT INO VLEISBOOM (MALAITA) PROCEED STRAIGHT INO NEBO PROCEED STRAIGHT INO GLENCOWIE PROCEED STRAIGHT INTO JANE FURSE TAXI RANK DROP OFF AND LOAD AND RETURN BACK SME ROUTE TO BENONI STATION TAXI RANK. KRUGER ROAD R51 TURN LEFT INTO N12 WITBANK PROCEED STRAIGHT AND JOIN N4 TURN LEFT INTO R40 WHIT RIVER DROP OFF ALONG THE ROUTE PROCEED STRAIGHT WITH R40 TO RETURN BACK SAME ROUTE TO DAVEYTON CBD TAXI RANK.
- 7.1.1.6 DAVEYTON CENTRAL TAXI RANK (Origin), KING WILLIAMSTOWN TAXI RANK (Destination) -GPEMM(BTALD)1121(1001JU10024Q00198871)FROM DAVEYTON CBD TAXI RANK LOAD,TURN RIGHT INTO EISELEN STREET, PROCEED STRAIGHT INTO HEADLD STREET,TURN RIGHT INTO KINGSWAY ROAD,TURN LEFT INTO PAUL KRUGER ROAD R51, TURN LEFT INTO N1, TURN RIGHT INTO 12, PROCEED STRAIGHT AND PASS THE FOLLOWING TOWNS :SASOL, KROONSTAD, VENTERSBURG,WYNBURG,BLOEMFONTEIN, RIEDERSBURG,SMITHFIELD,ROUXVILLE,PROCEED STRAIGHT INTO ALIWAL NORTH, DROP OFF,PROCEED STRAIGHT INTO JAMESTOWN DROP OFF,PROCEED STRAIGHT INTO QUEENSTOWN DROP OFF,PROCEED STRAIGHT INTO CATHCART DROP OFF,PROCEED STRAIGHT INTO STUTTERHEIM DROP OFF,PROCEED STRAIGHT AND TURN RIGHT INTO R46,PROCEED STRAIGHT INTO KING WILLIAM STOWN ,INTO KING WILLIAMSTOWN TAXI RANK DROP OFF AND LOAD AND RETURN BACK SAME ROUTE TO DAVEYTON CBD TAXI RANK .
- 7.1.1.6 DAVEYTON CENTRAL TAXI RANK (Origin), Ermelo (Ermelo) (Destination) -GPEMM(BTALD)0140(1001JU82026010198869)FROM DAVEYTON CBD TAXI RANK LOAD,TURN RIGHT INTO EISELEN STREET,PROCEED STRAIGHT AND JOIN HEALD STREET, TURN RIGHT KINGSWAY ROAD, TURN LEFT INTO PAUL KRUGER ROAD R51,TURN LEFT INTO FOURTH STREET, TURN LEFT INTO ERMELO ROAD R29 ,PROCEED STRAIGHT AND PASS BETHAL N17 ,PROCEED STRAIGHT AND TURN RIGHT INTO ERMELO TAXI RANK DROP OFF AND LOAD AND RETURN BACK SAME ROUTE TO DAVEYTON CBD TAXI RANK.
- 7.1.1.6 BENONI STATION TAXI RANK (Origin), Vryheid Taxi Rank (Destination) -GPEMM(BTALD)1133(1000P12001A410198868)BENONI STATION TAXI RANK VRYHEID TAXI RANK FROM BENONI STATION TAXI RANK LOAD,TURN RIGHT INTO LUTON ROAD, TURN RIGHT INTO LIVERPOOL STREET, TURN LEFT INTO LANCASTER ROAD, TURN RIGHT INTO R23 HEIDELBURG ROAD,TURN LEFT INTO N3,TURN LEFT INTO R23,PROCEED STRAIGHT INTO BALFOUR ROAD,PROCEED STRAIGHT INTO STANDERTON,TURN RIGHT INTO WALTER SISULU DRIVE,TURN LEFT INTO DR. NELSON MANDELA DRIVE,RETURN BACK TO R23,PROCEED STRAIGHT INTO DAN PIENAAR STREET IN VOLKRUST,TURN LEFT INTO JOUBERT STREET, TURN RIGHT INTO LAINGSNEK STREET,PROCEED STRAIGHT INTO N11,PROCEED STRAIGHT AND TURN RIGHT INTO ALLEN STREET IN NEW CASTLE,INTO NEWCASTLE TAXI RANK DROP OFF,TURN LEFT INTO ALLEN STREET, PROCEED STRAIGHT AND JOIN N11, PROCEED STRAIGHT AND TURN LEFT INTO R68,TURN LEFT INTO R621,PROCEED STRAIGHT INTO KARREL LANDMAN STREET,TURN LEFT INTO VICTORIA STREET,

DUNDEE TAXI RANK DROP OFF, PROCEED STRAIGHT INTO R34,PROCEED STRAIGHT AND PASS KNGSLEY,BLOODRIVER,PROCEED STRAIGHT INTO CHURH STREEET,TURNLEFT INTO VRYHEID TAXI RANK DROP OFF AND LOAD AND RETURN BACK SAME ROUTE TO BENONI STATION TAXI RANK.

7.1.1.6 DAVEYTON MAIN TAXI RANK (Origin), Graskop (Graskop) (Destination) -GPEMM(BTALD)0159(1001K08200XO10225148)FROM DAVEYTON TAXI RANK TO MATIBIDI TAXI RANK.

### FORWARD JOURNEY:

FROM DAVEYTON MAIN TAXI RANK, DAVEYTON, DISTRICT BENONI IN EKURHULENI METROPOLITAN MUNICIPALITY AT GAUTENG PROVINCE, PROCEED TO HEALD STREET, TURN LEFT INTO KINGSWAY AND CONTINUE WITH KINGSWAY TO THE R22 ON-RAMP. PROCEED ALONG THE R22 TO WITBANK WHERE THE R22 BECOMES THE N4. CONTINUE ON THE N4 VIA MIDDLEBURG TO BELFAST. AT BELFAST TURN ONTO THE R540 TO LYDENBURG AT LYDENBURG TURN ONTO THE R36 AND TRAVEL VIA OHRIGSTAD TO MOGABA WHERETHE VEHILCE WILL TURN ONTO R532 AND TRAVEL TO 96 MATIBIDI LOCATION, SITUATED ON ELANDSFONTEIN 435, DISTRUCT PLIGRIMS REST IN MPUMALANGA PROVINCE.

**RETURN JOURNEY:** 

FROM 96 MATIBIDI LOCATION, SITUATED ON ELANDSFONTEIN 435 DISTRICT PILGRIMS REST, THE VEHICLE WILL TRAVEL ALONG R532 TO MOGABA AND THEN TURN ONTO THE R36 AND TRAVEL VIA OHRIGSTAD TO LYDENBURG AT LYDENBURG THE VEHICLE WILL TURN ONTO THE R540 AND TRAVEL TO BELFAST AT BELFAST CONTINUE ON THE N4 VIA MIDDLEBURG PROCEED ALONG N4 TO WITBANK WHERE THE N4 BECOMES THE R22 TAKE THE R22 OFF-RAMP AND TRAVEL TO KINGSWAY AND CONTINUE WITH KINGSWAY TURNING RIGHT INTO HEALD STREET AND PROCEED TO DAVEYTON MAIN TAXI RANK, DAVEYTON DISTRICT BENONI AT EKURHULENI METROPOLITAN MUNICIPALITY IN GAUTENG PROVINCE.

1) AOGPGP0125520 2) PHILANI GOODMAN SOKHELA	3) 4818 MAYFIELD EXT6, DAVEYTON, BENONI, 1520			
8 8009156136080	Benoni Taxi Association			
4) not available New OL	5) 1 x 15 (Seating)			
6)	Gazette Number: EKU - New App 31 (10 Sep 2018)			

7.1.) Proposed List of Routes

- 7.1.1.) Minibus taxi-type service
- 7.1.1.1. ETWATWA WEST TAXI RANK (Origin), HOSPITAL ROAD TAXI RANK (NORTHMEAD) (Destination) -GPEMMBTA0106A1(1001JI1000KP00051277)FROM BARCELONA TAXI RANK LOAD,PROCEED STRAIGHT INTO ETWATWA WEST TAXI RANK LOAD,PROCEED STRAIGHT INTO KOPIE MOTEBANG AVENUE,TURN RIGHT INTO HOLLFONTEIN ROAD,TURN RIGHT INTO N12,OFF RAMP INTO SNAKE ROAD,TURN RIGHT INTO PRETORIA ROAD,TURN LEFT INTO 11TH STREET,TURN RIGHT INTO O'LLERYMEIL STREET DROP- OFF AND LOAD,PROCEED STRAIGHT INTO STOCKROS STREET,DROP OFF AND LOAD,PROCEED STRAIGHT INTO HANNEKOM STREET DROP OFF AND LOAD ALONG THE ROUTE,PROCEED STRAIGHT INTO OAKS STREET DROP OFF AND LOAD ALONG THE ROUTE,PROCEED STRAIGHT INTO OAKS STREET DROP OFF AND LOAD ALONG THE ROUTE,PROCEED STRAIGHT INTO WEBB STREET DROP OFF,PROCEED STRAIGHT INTO HOSPITAL ROAD DROP OFF,PROCEED STRAIGHT INTO WEBB STREET DROP OFF,PROCEED STRAIGHT INTO HOSPITAL ROAD TAXI RANK DROP OFF AND LOAD AND RETURN BACK SAME ROUTE TO ETWATWA WEST TAXI RANK.
- 7.1.1.2. ETWATWA EAST LASVEGAS TAXI RANK (Origin), HOSPITAL ROAD TAXI RANK (NORTHMEAD) (Destination) -GPEMMBTA0106(1001JI1000KP00051276)FROM ETWATWA EAST LASVEGAS TAXI RANK LOAD,PROCEED STRAIGHT INTO EISELEN STREET, TURN RIGHT INTO MADIKIZELA STREET,TURN RIGHT INTO HOLLFONTEIN ROAD TURN RIGHT INTO N12,OFF RAMP INTO SNAKE ROAD,TURN RIGHT INTO PRETORIA ROAD,TURN LEFT INTO 11TH STREET,TURN RIGHT INTO O'LLERYMEIL STREET DROP- OFF AND LOAD,PROCEED STRAIGHT INTO STOCKROS STREET,DROP OFF AND LOAD,PROCEED STRAIGHT INTO HANNEKOM STREET DROP OFF AND LOAD ALONG THE ROUTE,PROCEED STRAIGHT INTO OAKS STREET DROP OFF AND LOAD ALONG THE ROUTE,PROCEED STRAIGHT INTO GREAT NORTH ROAD DROP OFF ALONG THE ROUTE,PROCEED STRAIGHT INTO HOSPITAL ROAD DROP OFF,PROCEED STRAIGHT INTO WEBB STREET DROP OFF,PROCEED STRAIGHT INTO HOSPITAL ROAD TAXI RANK DROP OFF AND LOAD AND RETURN BACK SAME ROUTE TO ETWATWA EAST LASVEGAS TAXI RANK.
- 7.1.1.3. ETWATWA WEST TAXI RANK (Origin), DUNSWART STATION TAXI RANK (Destination) -GPEMMBTA0107A1(1001JI1000J300051279)FROM BARCELONA TAXI RANK LOAD,PROCEED STRAIGHT INTO TWATWA WEST TAXI RANK LOAD,PROCEED STRAIGHT INTO KOPIE MOTEBANG AVENUE,TURN RIGHT INTO HOLLFONTEIN ROAD,TURN RIGHT INTO N12,OFF RAMP INTO ATLAS ROAD, TURN RIGHT INTO COMMISIONER STREET,PROCEED STRAIGHT INTO DUNSWARD STATION TAXI RANK DROP OFF AND LOAD AND RETURN BACK SAME ROUTE TO TWATWA WEST TAXI RANK.
- 7.1.1.4. ETWATWA EAST LASVEGAS TAXI RANK (Origin), DUNSWART STATION TAXI RANK (Destination) -

## **CONTINUES ON PAGE 642 - PART 6**

This gazette is also available free online at www.gpwonline.co.za



# Government Gazette Staatskoerant REPUBLIC OF SOUTH AFRICA REPUBLIEK VAN SUID AFRIKA

	Vol. 639	21 Septem Septem	2018	No. 41911	
		PART 6 OF	9		
Q	N.B. The Government not be held responsib "Hard Copies" or "I submitted for publi	Printing Works will le for the quality of Electronic Files" cation purposes		682-5843	41911
	S HELPLINE: 0	800-0123-2			e

GPEMMBTA0107(1001JI1000J200051278)FROM ETWATWA EAST LASVEGAS TAXI RANK LOAD, PROCEED STRAIGHT INTO EISELEN STREET, TURN RIGHT INTO MADIKIZELA STREET, PROCEED STRAIGHT AND TURN RIGHT INTO HOLLFONTEIN ROAD, TURN RIGHT INTO N12, OFF RAMP INTO ATLAS ROAD, TURN RIGHT INTO COMMISIONER STREET, PROCEED STRAIGHT INTO DUNSWARD STATION TAXI RANK DROP OFF AND LOAD AND RETURN BACK SAME ROUTE TO THWATHWA EAST LASVEGAS TAXI RANK.

- 7.1.1.5. DAVEYTON CENTRAL TAXI RANK (Origin), FARAMEYER HOSPITAL ROAD TAXI RANK (Destination) -GPEMMBTA0108(1000P81000KP00051280)FROM DAVEYTON CENTRAL TAXI RANK LOAD, PROCEED STRAIGHT INTO TURTON STREET, PROCEED STRAIGHT AND JOIN LURRIE ROAD, TURN LEFT INTO KERK STREET, PROCEED STRAIGHT INTO KINGSWAY ROAD, TURN RIGHT INTO PUTFONTEIN, PROCEED STRAIGHT INTO N12, TURN LEFT INTO TOM JONES STREET, TURN RIGHT INTO GREAT NORTH ROAD, TURN LEFT INTO MAIN ROAD, TURN RIGHT INTO BAILEY ROAD, PROCEED STRAIGHT AND JOIN MERCURY STREET, TURN RIGHT INTO SOUTHY STREET, PROCEED STRAIGHT INTO KEI STREET, PROCEED STRAIGHT INTO HOSPITAL ROAD TURN LEFT INTO HOSPITAL TAXI RANK DROP OFF AND LOAD AND RETURN BACK SAME ROUTE TO DAVEYTON CENTRAL TAXI RANK.
- 7.1.1.6. LAKESIDE TAXI RANK (Lake Side Mall) (Origin), NORTHMEAD TAXI RANK (Destination) -GPEMMBTA0109(1000P21000J400051281)FROM BENONI LAKESIDE TAXI RANK LOAD, PROCEED STRAIGHT INTO KEMPSTON STREET, TURN RIGHT INTO VOORTREKKER STREET, PROCEED STRAIGHT AND JOIN SEVENTH STREET, TURN RIGHT INTO WEBB STREET, PROCEED STRAIGHT AND JOIN HANNEKOM STREET, TURN LEFT INTO OAK STREET, PROCEED STRAIGHT AND JOIN BENONI ROAD, TURN RIGHT INTO QUEENSBERRY STREET DROP OFF AND LOAD, TURN LEFT AND TURN RIGHT INTO HIGH ROAD ,PROCEED STRAIGHT INTO GREAT NORTH ROAD DROP OFF AND LOAD, TURN RIGHT INTO BAILEY STREET DROP OFF AND LOAD, PROCEED STRAIGHT INTO SOUTHY STREET DROP OFF AND LOAD, PROCEED STRAIGHT INTO MAIN ROAD ,PROCEED STRAIGHT INTO NORTHMEAD TAXI RANK DROP OFF AND LOAD AND RETURN BACK SAME ROUTE BACK TO BENONI LAKESIDE TAXI RANK.
- 7.1.1.7. ETWATWA WEST TAXI RANK (Origin), BENONI TRAFFIC CIRCLE CORNER OF LIVERPOOL, BIRNMINGHAM & READING STREET (Destination) GPEMMBTA0116A1(1001JI1000XP00051288)FROM BARCELONA TAXI RANK LOAD,PROCEED STRAIGHT INTO ETWATWA WEST TAXI RANK LOAD,PROCEED STRAIGHT INTO KOPIE MOTEBANG AVENUE,TURN RIGHT INTO HOLLFONTEIN ROAD,TURN RIGHT INTO N12,OFF RAMP INTO TOM JONES,TURN RIGHT INTO HARPUR STREET DROP OFF AND LOAD,TURN LEFT INTO LIVERPOOL STREET DROP OFF AND LOAD ,TURN LEFT INTO BIRMINGHAM ROAD DROP OFF AND LOAD,PROCEED STRAIGHT INTO BIRMINGHAM ROAD DROP OFF AND LOAD,PROCEED STRAIGHT INTO AND READING STREET DROP OFF AND LOAD AND RETURN BACK SAME ROUTE TO ETWATWA WEST TAXI RANK.
- 7.1.1.8. LAKESIDE TAXI RANK (Lake Side Mall) (Origin), FOURWAY STOP BP GARAGE TEMPORARY ALLOCATED TAXI RANK (BAPSFONTEIN) (Destination) - GPEMMBTA0110(1000P21000P800051282)FROM BENONI LAKESIDE TAXI RANK LOAD,TURN RIGHT INTO VOORTREKKER STREET,PROCEED AND JOIN SEVENTH STREET,TURN RIGHT INTO FIFTH STREET,TURN LEFT INTO PRETORIA ROAD,PROCEED STRAIGHT INTO BAPSFONTEIN FOURWAY STOP BP GARAGE TEMPORARY ALLOCATED TAXI RANK DROP OFF AND LOAD AND RETURN BACK SAME ROUTE TO BENONI LAKESIDE TAXI RANK.
- 7.1.1.9. LAS VEGAS TAXI RANK (ETWATWA) (Origin), ATLAS TAXI RANK (Destination) -GPEMMBTA0135(1000PE1205LI00051298)FROM LASVEGAS TAXI RANK(ETWATWA) LOAD, TURN LEFT INTO EISELEN STREET, TURN RIGHT INTO MADIKIZELA STREET, TURN RIGHT INTO HOLLFONTEIN ROAD, TURN RIGHT INTO N12, OFF RAMP AND TURN RIGHT INTO ATLAS ROAD DROP OFF AND LOAD, TURN RIGHT INTO FINCH ROAD, TURN LEFT INTO FINCH ROADAT ATLAS TAXI RANK DROP OFF AND LOAD AND RETURN BACK SAME ROUTE TO LASVEGAS TAXI RANK(ETWATWA).
- 7.1.1.1 ETWATWA WEST TAXI RANK (Origin), BENONI TRAFFIC CIRCLE CORNER OF LIVERPOOL, BIRNMINGHAM & READING STREET (Destination) GPEMMBTA0116A2(1001JI1000XP00051289)FROM BARCELONA TAXI RANK LOAD,PROCEED STRAIGHT INTO ETWATWA WEST TAXI RANK LOAD,PROCEED STRAIGHT INTO KOPIE MOTEBANG AVENUE,TURN RIGHT INTO HOLLFONTEIN ROAD,TURN RIGHT INTO N12,OFF RAMP INTO SNAKE ROAD,TURN RIGHT INTO NEW MODDER ROAD,PROCEED STRAIGHT AND JOIN AMPHILL ROAD DROP OFF AND LOAD, TURN LEFT INTO KIMBOLTON ROAD DROP OFF AND LOAD,PROCEED STRAIGHT AND JOIN LIVERPOOL ROAD,TURN RIGHT INTO LURTON ROAD DROP OFF AND LOAD,TURN LEFT INTO BIRMINGHAM ROAD DROP OFF AND LOAD,PROCEED STRAIGHT INTO BIRMINGHAM ROAD DROP OFF AND LOAD,PROCEED STRAIGHT INTO TRAFFIC CIRCLE AT BIRMINGHAM,LIVERPOOL AND READING STREET DROP OFF AND LOAD AND RETURN BACK SAME ROUTE TO ETWATWA WEST TAXI RANK.
- 7.1.1.1 DAVEYTON MAIN TAXI RANK (Origin), MAMELODI DENNEBOOM TAXI RANK (Destination) -GPEMMBTA0136(1000P81000PM10051299)FROM DAVEYTON MAIN TAXI RANK LOAD, TURN LEFT INTO EISELEN STREET, TURN LEFT INTO TURTON STREET PROCEED STRAIGHT AND JOIN LURRIE ROAD, TURN RIGHT INTO KERK STREET, TURN LEFT INTO GELDENHUIS ROAD, TURN RIGHT INTO R25 BAPSFONTEIN ROAD, TURN LEFT INTO WAPADRAND LYNWOOD ROAD, PROCEED STRAIGHT INTO SIMON VERMOOD ROAD, TURN RIGHT INTO WATLOO ROAD TURN RIGHT INTO TSAMAYA ROAD, TURN RIGHT INTO MAMELODI DENNEBOOM TAXI RANK DROP 0FF AND LOAD AND RETURN BACK SAME TO DAVEYTON MAIN TAXI RANK.

- 7.1.1.1 NORTHMEAD MALL TAXI RANK (Origin), DAVEYTON MAIN TAXI RANK (Destination) -GPEMMBTA0139(1000J41000P800051300)FROM NORTHMEAD MALL TAXI RANK LOAD, PROCEED STRAIGHT INTO SECOND STREET, TURN LEFT INTO FIFTH STREET, TURN RIGHT INTO SNAKE ROAD, TURN LEFT INTO N12, OFF-RAMP AND TURN LEFT INTO R51 PAUL KRUGER ROAD, TURN RIGHT INTO KINGSWAY ROAD, TURN LEFT INTO HEALD ROAD DROP OFF AND LOAD, TURN LEFT INTO PASWANE STREET DROP OFF AND LOAD, TURN LEFT INTO NGOMANE STREET DROP OFF AND LOAD.TURN RIGHT INTO SEHOKO STREET DROP OFF AND LOAD, PROCEED STRAIGHT INTO SIGALO STREET DROP OFF AND LOAD ALONG THE ROUTE, PROCEED STRAIGHT INTO TONGA STREET DROP OFF ALONG THE ROUTE , PROCEED STRAIGHT INTO RAMZA STREET DROP OFF AND LOAD ALONG THE ROUTE, PROCEED STRAIGHT INTO DUNGENI STREET DROP OFF AND LOAD ALONG THE ROUTE, TURN RIGHT INTO GUMEDE STREETDROP OFF AND LOAD ALONG THE ROUTE, PROCEED STRAIGHT INTO TURTON STREET DROP OFF AND LOAD, PROCEED STRAIGHT INTO MOCKE STREET DROP OFF AND LOAD ALONG THE ROUTE PROCEED STRAIGHT INTO EISELEN STREET DROP OFF AND LOAD TURN RIGHT INTO SEYISO STREET DROP OFF AND LOAD, TURN RIGHT INTO MOLOKO STREET DROP OFF AND LOAD, TURN RIGHT INTO INAMA STREET DROP OFF AND LOAD, TURN LEFT INTO EISELEN STREET DROP OFF AND LOAD ALONG THE ROUTE, PROCEED STRAIGHT INTO DAVEYTON MAIN TAXI RANK DROP OFF AND LOAD AND RETURN BACK SAME ROUTE TO NORTHMEAD MALL TAXI RANK.
- 7.1.1.1 LAS VEGAS TAXI RANK (ETWATWA) (Origin), SPRINGS STATION MAIN TAXI RANK (Destination) -GPEMMBTA0124(1000PE1000OS00051000)FROM LASVEGAS TAXI RANK (ETHWATHWA) LOAD,TURN LEFT INTO EISELEN STREET,TURN RIGHT INTO R555, PROCEED STRAIGHT INTO PANSY STREET,PROCEED STRAIGHT INTO MAIN WELGEDACHT DROP OFF AND LOAD,TURN LEFT INTO R29 SPRINGS ROAD DROP OFF AND LOAD,TURN RIGHT INTO SECOND STREET DROP OFF AND LOAD,PROCEED STRAIGHT INTO SPRINGS STATION TAXI RANK DROP OFF AND LOAD AND RETURN BACK SAME ROUTE TO LASVEGAS TAXI RANK(ETHWATHWA).
- 7.1.1.1 DUNSWART STATION TAXI RANK (Origin), ATLAS TAXI RANK (Destination) -GPEMMBTA0123(1000P81000J400050998)FROM DUNSWART STATION TAXI RANK LOAD, TURN LEFT INTO COMMISIONER STREET, TURN RIGHT INTO MAIN REEF ROAD, TURN LEFT INTO EDWARD STREET DROP OFF AND LOAD, TURN RIGHT INTO SUNNYSIDE STREET DROP OFF AND LOAD, TURN RIGHT INTO LAKEFIELD ROAD DROP OFF AND LOAD, PROCEED STRAIGHT INTO MAIN REEF ROAD DROP OFF AND LOAD, TURN LEFT INTO FUELED STREET DROP OFF AND LOAD, PROCEED STRAIGHT INTO MAIN REEF ROAD DROP OFF AND LOAD , TURN LEFT INTO LOAD, PROCEED STRAIGHT INTO ATLAS TAXI RANK DROP OFF AND LOAD AND RETURN BACK SAME ROUTE TO DUNSWART STATION TAXI RANK.
- 7.1.1.1 LAS VEGAS TAXI RANK (ETWATWA) (Origin), ATLASVILLE TAXI RANK (Destination) -GPEMMBTA0126(1000PE1205LI00051004)FROM LASVEGAS TAXI RANK(ETWATWA) LOAD,TURN LEFT INTO EISELEN STREET,TURN RIGHT INTO MADIKIZELA STREET,TURN RIGHT INTO HOLLFONTEIN ROAD,TURN RIGHT INTO N12,OFF RAMP AND TURN RIGHT INTO ATLAS ROAD DROP OFF AND LOAD,TURN RIGHT INTO FINCH ROAD,TURN LEFT INTO FINCH ROAD DROP OFF AND LOAD AND RETURN BACK SAME ROUTE TO ETWATWA TAXI RANK (ETWATWA).
- 7.1.1.1 DAVEYTON CENTRAL TAXI RANK (Origin), ATLASVILLE TAXI RANK (Destination) -GPEMMBTA0125(1000P81205LI00051002)FROM DAVEYTON CENTRAL TAXI RANK LOAD,PROCEED STRAIGHT INTO TURTON STREET,PROCEED STRAIGHT AND JOIN LURRIE ROAD,TURN LEFT INTO KERK STREET,TURN LEFT INTO R51 PAUL KRUGER ROAD,DROP OFF AND LOAD,TURN RIGHT INTO BEDFONTEIN ROAD DROP OFF AND LOAD,TURN RIGHT INTO N12,OFF RAMP AND TURN RIGHT INTO ATLAS ROAD DROP OFF AND LOAD ALONG THE ROUTE,TURN RIGHT INTO FINCH ROAD,TURN LEFT INTO ATLAS TAXI RANK DROP OFF AND LOAD AND RETURN BACK SAME ROUTE TO DAVEYTON CENTRAL TAXI RANK.
- 7.1.1.1 BENONI STATION TAXI RANK (Origin), KEMPTON PARK STATION TAXI RANK (Destination) -GPEMMBTA0128(1000J41000P800051006)FROM BENONI STATION TAXI RANK LOAD, TURN LEFT INTO LURTON ROAD, TURN LEFT INTO LIVERPOOL ROAD, TURN RIGHT INTO HAPUR AVENUE, TURN LEFT INTO BUNYAN STREET , PROCEED STRAIGHT INTO GREAT NORTH ROAD, POMONA M32, TURN LEFT INTO ALBERTROSS ROAD, TURN RIGHT INTO LANGHOVEN STREET, TURN LEFT INTO CENTRAL AVENUE, TURN LEFT INTO PRETORIA ROAD, TURN RIGHT INTO KEPMTON PARK STATION TAXI RANK DROP OFF AND LOAD AND RETURN BACK SAME ROUTE TO BENONI STATION TAXI RANK.
- 7.1.1.1 BENONI STATION TAXI RANK (Origin), BARCELONA TAXI RANK (Destination) -GPEMMBTA0127(1000P81000PM10051005)FROM BENONI STATION TAXI RANK LOAD, TURN LEFT INTO LURTON ROAD, TURN LEFT INTO LIVERPOOL ROAD, TURN RIGHT INTO HAPUR AVENUE, TURN LEFT INTO BUNYAN STREET, TURN RIGHT INTO N12, OFF-RAMP AND TURN LEFT INTO PUTFONTEIN ROAD DROP OFF AND LOAD, TURN LEFT INTO R51 DROP OFF AND LOAD, PROCEED STRAIGHT INTO DURANT ROAD DROP OFF AND LOAD, PROCEED STRAIGHT INTO MORGAN TEBATABA ROAD DROP OFF AND LOAD, PROCEED STRAIGHT INTO BARCELONA TAXI RANK DROP OFF AND LOAD AND RETURN BACK SAME ROUTE TO BENONI STATION TAXI RANK,
- 7.1.1.1 DAVEYTON MAIN TAXI RANK (Origin), APEX-INDUSTRIES TAXI RANK (Destination) -

GPEMMBTA0130(1000J11000P500051009)FROM DAVEYTON TAXI RANK LOAD, TURN RIGHT INTO EISELEN STREET, PROCEED STRAIGHT INTO HEALD STREET, PROCEED STRAIGHT INTO DAVEYTON ROAD, TURN LEFT INTO MAIN REEF ROAD, TURN RIGHT INTO APEX ROAD DROP OFF AND LOAD, TURN LEFT INTO DE TROIT ROAD, TURN RIGHT INTO APEX STREET, IN APEX INDUSTRIES DROP OFF AND LOAD AND RETURN BACK SAME ROUTE TO DAVEYTON TAXI RANK.

- 7.1.1.2 BENONI STATION TAXI RANK (Origin), OAKMORE STATION TAXI RANK (Destination) -GPEMMBTA0129(1000P81000OS00051007)FROM BENONI STATION TAXI RANK LOAD, TURN LEFT INTO LURTON ROAD, TURN LEFT INTO LIVERPOOL ROAD, TURN RIGHT INTO HARPUR AVENUE, TURN LEFT INTO BUNYAN STREET, PROCEED STRAIGHT INTO GREAT NORTH ROAD, TURN RIGHT INTO HIGH ROAD, PROCEED STRAIGHT INTO R23, TURN RIGHT INTO WORTHS STREET, TURN LEFT INTO OAKMORE STATION TAXI RANK DROP OFF AND LOAD AND RETURN BACK SAME ROUTE TO BENONI STATION TAXI RANK.
- 7.1.1.2 LAKESIDE TAXI RANK (Lake Side Mall) (Origin), SEYISO & EISELEN STREET TEMPORARY ALLOCATED TAXI RANK (DAVEYTON) (Destination) - GPEMMBTA0103A2(1000P21000P800051268)FROM TEMPORARY ALLOCATED TAXI RANK NEXT TO LAKESIDE MALL IN BENONI LOAD,TURN LEFT INTO VOORTREKKER STREET,TURN LEFT INTO KEMPSTON STREET,TURN RIGHT INTO WILLSTEAD STREET,TURN LEFT INTO PRINCESS STREET,PROCEED STRAIGHT AND JOIN NEW MODDER ROAD,TURN LEFT INTO DAVEYTON ROAD,PROCEED STRAIGHT INTO HEALD STREET DROP OFF AND LOAD,PROCEED STRAIGHT INTO MATHEWSON STREET DROP OFF AND LOAD,TURN LEFT INTO PHASWANA STREET DROP OFF AND LOAD,PROCEED STRAIGHT AND TURN RIGHT INTO SEHOKO STREET DROP OFF AND LOAD,PROCEED STRAIGHT INTO THONGA STREET,DROP OFF AND LOAD, PROCEED STRAIGHT INTO RHAMZA STREET DROP OFF AND LOAD,PROCEED STRAIGHT AND TURN RIGHT INTO GUMEDE STREET DROP- OFF AND LOAD,TURN LEFT INTO MOCKE STREET DROP OFF AND LOAD, PROCEED STRAIGHT INTO RHAMZA STREET DROP OFF AND LOAD,PROCEED STRAIGHT AND TURN RIGHT INTO EISELEN STREET DROP- OFF AND LOAD,TURN LEFT INTO MOCKE STREET DROP OFF AND LOAD,TURN LEFT INTO EISELEN STREET DROP-OFF AND LOAD,PROCEED STRAIGHT INTO EISELEN STREET TEMPORARY ALLOCATED TAXI RANK DROP OFF AND LOAD AND RETURN BACK SAME ROUTE TO LAKESIDE MALL TAXI RANK(BENONI).
- 7.1.1.2 LAKESIDE TAXI RANK (Lake Side Mall) (Origin), SEYISO & EISELEN STREET TEMPORARY ALLOCATED TAXI RANK (DAVEYTON) (Destination) - GPEMMBTA0103A1(1000P21000P800051265)FROM TEMPORARY ALLOCATED TAXI RANK NEXT TO LAKESIDE MALL IN BENONI LOAD,TURN LEFT INTO VOORTREKKER STREET,TURN LEFT INTO KEMPSTON STREET,TURN RIGHT INTO WILLSTEAD STREET,TURN LEFT INTO PRINCESS STREET,PROCEED STRAIGHT AND JOIN NEW MODDER ROAD,TURN LEFT INTO DAVEYTON ROAD,PROCEED STRAIGHT INTO HEALD STREET DROP OFF AND LOAD ,PROCEED STRAIGHT INTO MATHEWSON STREET DROP OFF AND LOAD,PROCEED STRAIGHT INTO BRITS STREET DROP OFF AND LOAD,U-TURN AT MATHEWSON STREET,TURN LEFT INTO SEHOKO STREET DROP OFF AND LOAD,PROCEED STRAIGHT INTO THONGA STREET DROP OFF AND LOAD, TURN LEFT INTO DUNGENI STREET DROP OFF AND LOAD,U-TURN AT DUNGENI STREET, INTO EISELEN STREET TEMPORARY ALLOCATED TAXI RANK DROP OFF AND LOAD,U-TURN AT DUNGENI STREET, INTO EISELEN STREET TEMPORARY ALLOCATED TAXI RANK DROP OFF AND LOAD AND RETURN BACK SAME ROUTE TO LAKESIDE TAXI RANK.
- 7.1.1.2 LAKESIDE TAXI RANK (Lake Side Mall) (Origin), SEYISO & EISELEN STREET TEMPORARY ALLOCATED TAXI RANK (DAVEYTON) (Destination) - GPEMMBTA0103A3(1000P21000P800051269)FROM TEMPORARY ALLOCATED TAXI RANK NEXT TO LAKESIDE MALL IN BENONI LOAD,TURN LEFT INTO VOORTREKKER STREET,TURN LEFT INTO KEMPSTON STREET,TURN RIGHT INTO WILLSTEAD STREET,TURN LEFT INTO PRINCESS STREET,PROCEED STRAIGHT AND JOIN NEW MODDER ROAD,TURN LEFT INTO DAVEYTON ROAD,PROCEED STRAIGHT INTO HEALD STREET DROP OFF AND LOAD,TURN LEFT INTO NGOMANI STREET DROP OFF AND LOAD,TUN RIGHT INTO SIGALO STREET DROP OFF AND LOAD,TURN RIGHT INTI GIJA STREET DROP-OFF AND LOAD,PROCEED STRAIGHT INTO HLAKWANE STREET DROP OFF AND LOAD,PROCEED STRAIGHT INTO EISELEN DROP OFF AND LOAD,PROCEED STRAIGHT INTO HLAKWANE STREET DROP OFF AND LOAD,PROCEED STRAIGHT INTO EISELEN DROP OFF AND LOAD,PROCEED STRAIGHT INTO SEYISO AND EISELEN STREET TEMPORARY ALLCATED TAXI RANK DROP OFF AND LOAD AND RETURN BACK SAME ROUTE TO LAKESIDE MALL TAXI RANK(BENONI).
- 7.1.1.2 LAKESIDE TAXI RANK (Lake Side Mall) (Origin), SEYISO & EISELEN STREET TEMPORARY ALLOCATED TAXI RANK (DAVEYTON) (Destination) - GPEMMBTA0103A4(1000P21000P800051271)FROM TEMPORARY ALLOCATED TAXI RANK NEXT TO LAKESIDE MALL LOAD,TURN LEFT INTO VOORTREKKER STREET,TURN LEFT INTO KEMPSTON STREET,TURN RIGHT INTO WILLSTEAD STREET,TURN LEFT INTO PRINCESS STREET,PROCEED STRAIGHT AND JOIN NEW MODDE ROAD,TURN LEFT INTO DAVEYTON ROAD,PROCEED STRAIGHT INTO HEALD STREET DROP OFF AND LOAD,PROCEED STRAIGHT AND JOIN EISELEN STREET,TURN LEFT INTO MOCKE STREET DROP OFF AND LOAD,PROCEED STRAIGHT AND TURN LEFT INTO EISELEN STREET,PROCEED STRAIGHT INTO SEYISO AND EISELEN TEMPORARY ALLOCATED TAXI RANK DROP OFF AND LOAD,AND RETURN BACK SAME ROUTE TO LAKESIDE TAXI RANK.
- 7.1.1.2 LAKESIDE TAXI RANK (Lake Side Mall) (Origin), SEYISO & EISELEN STREET TEMPORARY ALLOCATED TAXI RANK (DAVEYTON) (Destination) - GPEMMBTA0103A5(1000P21000P800051272)FROM TEMPORARY ALLOCATED TAXI RANK NEXT TO LAKESIDE MALL IN BENONI LOAD,TURN RIGHT INTO VOORTREKKER STREET,PROCEED STRAIGHT AND JOIN 7TH STREET,TURN RIGHT INTO 5TH STREET,TURN LEFT INTO 2ND STREET DROP OFF AND LOAD,TURN RIGHT INTO ELEVENTH STREET DROP OFF AND LOAD,TURN LEFT INTO PRETORIA ROAD DROP OFF AND LOAD,TURN RIGHT INTO SPRINGS ROAD R51 DROP OFF AND LOAD,TURN RIGHT INTO CONCOURT STREET/SENTRAST STREET DROP OFF AND LOAD,TURN LEFT INTO TOTIUS STREET DROP OFF AND LOAD,TURN RIGHT AND JOIN SPRINGS ROAD DROP OFFAND LOAD,TURN RIGHT INTO KINGSWAY ROAD DROP OFF AND LOAD,TURN LEFT INTO HEALD STREET, DROP OFF AND LOAD AND PROCEED STRAIGHT INTO HEALD STREET, DROP OFF AND LOAD, TURN RIGHT INTO KINGSWAY ROAD

VARIOUS ALTERNATIVES, DROP OFF AND LOAD AND RETURN BACK TO LAKESIDE TAXI RANK.

- 7.1.1.2 SEYISO & EISELEN STREET TEMPORARY ALLOCATED TAXI RANK (DAVEYTON) (Origin), BENONI TRAFFIC CIRCLE CORNER OF LIVERPOOL, BIRNMINGHAM & READING STREET (Destination) GPEMMBTA0104(1000P81000XP00051273)FROM SEYISO & EISELEN TEMPORARY ALLOCATED TAXI RANK LOAD, TURN RIGHT INTO MOCKE STREET, TURN RIGHT5 INTO EISELEN STREET, PROCEED STRAIGHT INTO HEALD STREET, PROCEED STRAIGHT INTO DAVEYTON ROAD, TURN RIGHT INTO NEW MODDER ROAD, TURN RIGHT INTO AMPHILL AVENUE DROP OFF AND LOAD ALONG THE ROUTE, PROCEED STRAIGHT INTO KIMBOLTON ROAD DROP OFF AND LOAD ALONG THE ROUTE, PROCEED STRAIGHT INTO LUVERPOOL ROAD, TURN RIGHT INTO LUTON ROAD DROP OFF AN DLOAD ALONG THE ROUTE, PROCEED STRAIGHT AND TURN LEFT INTO BIRMINGHAM ROAD DROP OFF AND LOAD ALONG THE ROUTE PROCEED STRAIGHT AND TURN LEFT INTO BIRMINGHAM AND READING STREET DROP OFF AND LOAD AND RETRUN BACK SAME ROUTE TO SEYISO & EISELEN TEMPORARY ALLOCATED TAXI RANK. ORIGIN & DESTINATION VISA VERSA???????
- 7.1.1.2 BARCELONA TAXI RANK & ETWATWA WEST TAXI RANK (Origin), HOSPITAL ROAD TAXI RANK (FARAMEYER) (Destination) - GPEMMBTA0105A1(1000PD1000KP00051275)FROM BARCELONA TAXI RANK LOAD,PROCEED STRAIGHT INTO ETWATWA WEST TAXI RANK LOAD,PROCEED STRAIGHT INTO KOPIE MOTEBANG AVENUE,TURN RIGHT INTO HOLLFONTEIN ROAD,TURN RIGHT INTO N12,OFF RAMP INTO TOM JONES,TURN RIGHT INTO GREAT NORTH ROAD,TURN LEFT INTO MAIN STREET,TURN RIGHT INTO BAYLEY STREET,PROCEED STRAIGHT INTO SOUTHY STREET,PROCEED STRAIGHT INTO KEI ROAD,TURN LEFT INTO HOSPITAL ROAD TAXI RANK DROP OFF AND LOAD AND RETURN BACK SAME ROUTE TO THWATHWA EAST LASVEGAS TAXI RANK.
- 7.1.1.2 ETWATWA EAST LASVEGAS TAXI RANK (Origin), HOSPITAL ROAD TAXI RANK (FARAMEYER) (Destination) -GPEMMBTA0105(1001JI1000KP00051274)FROM ETWATWA EAST LASVEGAS TAXI RANK LOAD,PROCEED STRAIGHT EISELEN STREET,TURN RIGHT INTO MADIKIZELA STREET ,PROCEED STRAIGHT AND TURN RIGHT INTO HOLLFONTEIN ROAD,TURN RIGHT INTO N12,OFF RAMP INTO TOM JONES,TURN RIGHT INTO GREAT NORTH ROAD,TURN LEFT INTO MAIN STREET,TURN RIGHT INTO BAYLEY STREET,PROCEED STRAIGHT INTO SOUTH STREET,PROCEED STRAIGHT INTO KEI ROAD,TURN LEFT INTO HOSPITAL ROAD TAXI RANK DROP OFF AND LOAD AND RETURN BACK SAME ROUTE TO THWATHWA EAST LASVEGAS TAXI RANK.
- 7.1.1.2 ETWATWA EAST LASVEGAS TAXI RANK (Origin), BENONI TRAFFIC CIRCLE CORNER OF LIVERPOOL, BIRNMINGHAM & READING STREET (Destination) - GPEMMBTA0116(1000P81000XP00050977)FROM ETWATWA EAST LASVEGAS TAXI RANK LOAD,INTO EISELEN STREET,PROCEED STRAIGHT AND TURN RIGHT INTO MADIKIZELA STREET,TURN RIGHT INTO HOLLFONTEIN PROCEED STRAIGHT AND JOIN N12, OFF RAMP INTO SNAKE ROAD TURN RIGHT INTO NEW MODDER ROAD,PROCEED STRAIGHT AND JOIN AMPHILL ROAD DROP OFF AND LOAD, TURN LEFT INTO TOM JONES STREET DROP OFF AND LOAD,TURN RIGHT INTO HAPUR AVENUE DROP OFF AND LOAD, TURN LEFT INTO LIVERPOOL ROAD,TURN RIGHT INTO LURTON ROAD DROP OFF AND LOAD,TURN LEFT INTO BIRMINGHAM ROAD DROP OFF AND LOAD,PROCEED STRAIGHT INTO TRAFFIC CIRCLE AT BIRMINGHAM,LIVERPOOL AND READING DROP OFF AND LOAD AND RETURN BACK SAME ROUTE TO ETWATWA EAST LASVEGAS TAXI RANK.
- 7.1.1.3 DAVEYTON MAIN TAXI RANK (Origin), NORTHMEAD TAXI RANK (Destination) -GPEMMBTA0131(1205LB1000P500050976)FROM DAVEYTON TAXI RANK LOAD, PROCEED STRAIGHT INTO TURTON STREET, PROCEED STRAIGHT INTO LURRIE ROAD, TURN LEFT INTO KERK STREET, TURN LEFT INTO R51, TURN RIGHT INTO PUTFONTEIN ROAD, TURN RIGHT INTO N12, OFF RAMP INTO SNAKE ROAD, TURN RIGHT INTO PRETORIA ROAD, TURN LEFT INTO ELEVENTH STREET, TURN RIGHT INTO O'LERRYMEIL STREET, PROCEED STRAIGHT INTO STOCKROSS STREET, PROCEED STRAIGHT AND JOIN HANNEKOM STREET, PROCEED STRAIGHT INTO WEBB STREET DROP OFF AND LOAD, TURN RIGHT INTO GREAT NBORTH ROAD DROP OFF AND LOAD, TURN LEFT INTO HOSPITAL ROAD DROP OFF AND LOAD, TURN LEFT INTO NORTHMEAD TAXI RANK DROP OFF AND LOAD AND RETURN BACK SAME ROUTE TO DAVEYTON TAXI RANK.
- 7.1.1.3 LAKESIDE TAXI RANK (Lake Side Mall) (Origin), DUNGENI (Daveyton) (Destination) -GPEMMBTA0102(1000P21383T900050992)FROM LAKESIDE MALL TAXI RANK LOAD, TURN LEFT INTO VOORTREKKER STREET, TURN LEFT INTO KEMPSTON STREET, TURN RIGHT INTO WILLSTEAD STREET, TURN LEFT INTO PRINCESS STREET, PROCEED STRAIGHT AND JOIN NEW MODDE ROAD, TURN LEFT INTO DAVEYTON ROAD, PROCEED STRAIGHT INTO HEALD STREET DROP OFF AND LOAD , PROCEED STRAIGHT INTO MATHEWSON STREET DROP OFF AND LOAD, PROCEED STRAIGHT INTO BRITS STREET DROP OFF AND LOAD, U-TURN AT MATHEWSON STREET, TURN LEFT INTO SEHOKO STREET DROP OFF AND LOAD, PROCEED STRAIGHT INTO THONGA STREET DROP OFF AND LOAD, TURN LEFT INTO DUNGENI STREET DROP OFF AND LOAD, U-TURN AT DUNGENI STREET, INTO EISELEN STREET DROP OFF AND LOAD AND RETURN BACK SAME ROUTE TO LAKESIDE TAXI RANK.
- 7.1.1.3 BENONI STATION TAXI RANK (Origin), BARCELONA TAXI RANK (Destination) -GPEMMBTA0119(1000P11000PD00050981)FROM BENONI STATION TAXI RANK LOAD, TURN LEFT INTO LURTON ROAD, TURN LEFT INTO LIVERPOOL ROAD, TURN RIGHT INTO HAPUR AVENUE, TURN LEFT INTO BUNYAN STREET, TURN RIGHT INTO N12, OFF-RAMP AND TURN LEFT INTO PUTFONTEIN ROAD DROP OFF AND LOAD, TURN LEFT INTO R51 DROP OFF AND LOAD, PROCEED STRAIGHT INTO DURANT ROAD DROP OFF AND

LOAD, PROCEED STRAIGHT INTO MORGAN TEBATABA ROAD DROP OFF AND LOAD, PROCEED STRAIGHT INTO BARCELONA TAXI RANK DROP OFF AND LOAD AND RETURN BACK SAME ROUTE TO BENONI STATION TAXI RANK,

- 7.1.1.3 DAVEYTON MAIN TAXI RANK (Origin), OAKMORE STATION TAXI RANK (Destination) -GPEMMBTA0118(1000J21000J300050980)FROM DAVEYTON MAIN TAXI RANK LOAD, TURN RIGHT INTO EISELEN STREET, PROCEED STRAIGHT INTO HEALD STREET, TURN RIGHT INTO KINGSWAY ROAD, TURN RIGHT INTO R51, TURN LEFT INTO SPRINGS ROAD, PROCEED STRAIGHT AND TURN RIGHT INTO PRETORIA ROAD, TURN LEFT INTO PUTFONTEIN ROAD, TURN RIGHT INTO R23, TURN RIGHT INTO OLD PRETORIA ROAD, TURN LEFT INTO OAKMOOR STATION TAXI RANK DROP OFF AND LOAD AND RETURN BACK SAME ROUTE TO DAVEYTON MAIN TAXI RANK.
- 7.1.1.3 LAS VEGAS TAXI RANK (ETWATWA) (Origin), SPRINGS STATION MAIN TAXI RANK (Destination) -GPEMMBTA0132(1000BX1000P500050993)FROM LASVEGAS TAXI RANK (ETWATWA) LOAD,TURN LEFT INTO EISELEN STREET,TURN RIGHT INTO R555, PROCEED STRAIGHT INTO PANSY STREET,PROCEED STRAIGHT INTO MAIN WELGEDACHT DROP OFF AND LOAD,TURN LEFT INTO R29 SPRINGS ROAD DROP OFF AND LOAD,TURN RIGHT INTO SECOND STREET DROP OFF AND LOAD,PROCEED STRAIGHT INTO SPRINGS STATION TAXI RANK DROP OFF AND LOAD AND RETURN BACK SAME ROUTE TO LASVEGAS TAXI RANK(ETWATWA).
- 7.1.1.3 DAVEYTON CENTRAL TAXI RANK (Origin), ATLASVILLE TAXI RANK (Destination) -GPEMMBTA0134(1000P81000P700050995)FROM DAVEYTON CENTRAL TAXI RANK LOAD, PROCEED STRAIGHT INTO TURTON STREET, PROCEED STRAIGHT AND JOIN LURRIE ROAD, TURN LEFT INTO KERK STREET, TURN LEFT INTO R51 PAUL KRUGER ROAD, DROP OFF AND LOAD, TURN RIGHT INTO BEDFONTEIN ROAD DROP OFF AND LOAD, TURN RIGHT INTO N12, OFF RAMP AND TURN RIGHT INTO ATLAS ROAD DROP OFF AND LOAD ALONG THE ROUTE, TURN RIGHT INTO FINCH ROAD, TURN LEFT INTO ATLAS TAXI RANK DROP OFF AND LOAD AND RETURN BACK SAME ROUTE TO DAVEYTON CENTRAL TAXI RANK.
- 7.1.1.3 BARCELONA TAXI RANK (Origin), RYNFIELD TEMPORARY ALLOCATED TAXI RANK (Destination) -GPEMMBTA0133(1000PD1203E900050994)FROM BARCELONA TAXI RANK LOAD, PROCEED STRAIGHT INTO MORGAN MTEBATEBA ROAD, PROCEED STRAIGHT INTO DURANT ROAD, PROCEED STRAIGHT INTO SPRINGS ROAD DROP OFF AND LOAD, TURN LEFT INTO PRETORIA ROAD DROP OFF AND LOAD, PROCEED STRAIGHT INTO HASSIE PARK IN RYNFIELD DROP OFF AND LOAD AND RETURN BACK SAME ROUTE TO BARCELONA TAXI RANK.
- 7.1.1.3 BENONI STATION TAXI RANK (Origin), OAKMOOR A (OAKMOOR STATION) (Destination) -GPEMMBTA0121(1000P11000J00050997)FROM BENONI STATION TAXI RANK LOAD,TURN LEFT INTO LURTON ROAD,TURN LEFT INTO LIVERPOOL ROAD, TURN RIGHT INTO HARPUR AVENUE,TURN LEFT INTO BUNYAN STREET, PROCEED STRAIGHT INTO GREAT NORTH ROAD,TURN RIGHT INTO HIGH ROAD,PROCEED STRAIGHT INTO R23,TURN RIGHT INTO WORTHS STREET,TURN LEFT INTO OAKMORE STATION TAXI RANK DROP OFF AND LOAD AND RETURN BACK SAME ROUTE TO BENONI STATION TAXI RANK.
- 7.1.1.3 LAKESIDE TAXI RANK (Lake Side Mall) (Origin), SEYISO & EISELEN STREET TEMPORARY ALLOCATED TAXI RANK (DAVEYTON) (Destination) - GPEMMBTA0103(1384361A2UYM00050996)FROM TEMPORARY ALLOCATED TAXI RANK NEXT TO LAKESIDE MALL IN BENONI LOAD TURN LEFT INTO VOORTREKKER STREET TURN LEFT INTO KEMPSTON STREET, TURN RIGHT INTO WILLSTEAD STREET, TURN LEFT INTO PRINCESS STREET, PROCEED STRAIGHT AND JOIN NEW MODDER ROAD, TURN LEFT INTO DAVEYTON ROAD, PROCEED STRAIGHT INTO HEALD STREET DROP OFF AND LOAD.PROCEED STRAIGHT INTO MATHEWSON STREET DROP OFF AND LOAD, PROCEED STRAIGHT INTO PHASWANA STREET DROP OFF AND LOAD, PROCEED STREET INTO NGOMANE STREET DROP OFF AND LOAD, PROCEED STRAIGHT INTO MPISANE STREET DROP OFF AND LOAD.PROCEED STRAIGHT INTO TRAFFIC CIRCLE DROP OFF AND LOAD.PROCEED STRAIGHT INTO EISELEN STREEET DROP OFF AND LOAD, PROCEED STRAIGHT INTO DAVEYTON MALL TAXI RANK DROP OFF AND LOAD, PROCEED STRAIGHT INTO EISELEN AND DUNGENI STREET DROP OFF AND LOAD, PROCEED STRAIGHT INTO WESLEY PROCEED STRAIGHT INTO GUMEDE STREET PROCEED STRAIGHT INTO THITHA THEATRE DROP OFF AND LOAD, PROCEED STRAIGHT INTO TUTON STREET DROP OFF AND LOAD, PROCEED STRAIGHT INTO CATHOLIC CHURCH DROP OFF AND LOAD, PROCEED STRAIGHT INTO GUMBI STREET DROP OFF AND LOAD, PROCEEED STRAIGHT INTO KWA KHUMALO SHOP DROP OFF AND LOAD, PROCEED STRAIGHT INTO POLONY PASSAGE DROP OFF AND LOAD , PROCEED STRAIGHT INTO NKABINDE STREET DROP OFF AND LOAD, PROCEED STRAIGHT INTO BHEKUZULU AND EISELEN STREET DROP OFF AND LOAD, PROCEED STRAIGHT INTO INAMA STREET DROP OFF AND LOAD, PROCEED STRAIGHT INTO SEYISO AND EISELEN TEMPORARY ALLOCATED TAXI RANK DROP- OFF AND LOAD AND RETURN BACK SAME ROUTE TO LAKESIDE TAXI RANK
- 7.1.1.3 BENONI STATION TAXI RANK (Origin), PRETORIA BOSMAN STATION TAXI RANK (Destination) -GPEMMBTA0114(1000P71000L810050975)FROM BENONI STATION TAXI RANK LOAD,PROCEED STRAIGHT INTO LURTON ROAD, TURN LEFT INTO LIVERPOOL STREET,TURN RIGHT INTO HARPUR AVENUE,TURN LEFT INTO BUNYAN STREET,PROCEED STRAIGHT AND JOIN GREAT NORTH ROAD,TURN RIGHT INTO HIGH ROAD,PROCEED STRAIGHT AND JOIN R25 (OLIFANTS ROAD) TURN RIGHT INTO FREEWAY R21,PROCEED STRAIGHT INTO MANDELA DRIVE ,TURN LEFT INTO BOSMAN STREET, PROCEED STRAIGHT INTO BOSMAN 424

STATION TAXI RANK DROP OFF AND LOAD AND RETURN BACK SAME ROUTE TO BENONI TAXI RANK.

- 7.1.1.4 BENONI STATION TAXI RANK (Origin), DAVEYTON MAIN TAXI RANK (Destination) -GPEMMBTA0113(1000XP1001FJ10050974)FROM BENONI STATION TAXI RANK LOAD, TURN LEFT INTO LIVERPOOL ROAD, TURN RIGHT INTO HARPER AVENUE, TURN RIGHT INTO VOORTREKKER STREET, TURN LEFT INTO SNAKE ROAD, TURN RIGHT INTO MAIN REEF ROAD, TURN LEFT INTO DAVEYTON ROAD, PROCEED STRAIGHT AND JOIN HEALD STREET, PROCEED STRAIGHT INTO PHASWANE STREET DROP OFF AND LOAD, PROCEED STRAIGHT INTO NGOMANE STREET DROP OFF AND LOAD, PROCEED STRAIGHT INTO DUNGENI STREET DROP OFF AND LOAD, PROCEED STRAIGHT INTO SEHOKO STREET DROP OFF AND LOAD, PROCEED STRAIGHT INTO MOCKE STREET DROP OFF AND LOAD, PROCEED STRAIGHT INTO RAMZA STREET DROP OFF AND LOAD, PROCEED STRAIGHT INTO SEHOKO STREET DROP OFF AND LOAD, PROCEED STRAIGHT INTO MOCKE STREET DROP OFF AND LOAD, PROCEED STRAIGHT INTO RAMZA STREET DROP OFF AND LOAD, PROCEED STRAIGHT INTO ITHONGA STREET DROP OFF AND LOAD, PROCEED STRAIGHT INTO ISIGALO STREET DROP OFF AND LOAD, PROCEED STRAIGHT INTO GUMEDE STREET DROP OFF AND LOAD ,PROCEED STRAIGHT INTO TURTON STREET DROP OFF AND LOAD, PROCEED STRAIGHT INTO MOLOKO STREET DROP OFF AND LOAD,PROCEED STRAIGHT INTO EISELEN STREET DROP OFF AND LOAD,TURN LEFT INTO SEYISO STREET,TURN RIGHT INTO MOLOKO STREET ,TURN RIGHT INTO INAMA STREET,TURN LEFT INTO EISELEN STREET, PROCEED STRAIGHT INTO DAVEYTON MAIN TAXI RANK DROP OFF AND LOAD AND RETURN BACK SAME ROUTE TO BENONI STATION TAXI RANK.
- 7.1.1.4 BENONI MARKET TAXI RANK (Origin), MAMKELI STREET TEMPORARY ALLOCATED TAXI RANK (WATTVILLE) (Destination) - GPEMMBTA0115(1000XP1000P100050973)FROM BENONI MARKET TAXI RANK LOAD,TURN RIGHT INTO LURTON ROAD,TURN LEFT INTO BIRMINGHAM ROAD, TURN RIGHT INTO READING ROAD,PROCEED STRAIGHT AND JOIN MABUYA STREET DROP OFF AND LOAD,TURN LEFT INTO DUBE STREET DROP OFF AND LOAD,PROCEED STRAIGHT AND TURN RIGHT INTO XABA STREET DROP OFF AND LOAD,PROCEED STRAIGHT INTO MAMKELI STREET DROP OFF AND LOAD AND RETURN BACK SAME ROUTE TO BENONI MARKET TAXI RANK.
- 7.1.1.4 DAVEYTON MAIN TAXI RANK (Origin), DUNSWART STATION TAXI RANK (Destination) -GPEMMBTA0112(1000XP1000P800050972)FROM DAVEYTON MAIN TAXI RANK LOAD,PROCEED STRAIGHT INTO EISELEN STREET,PROCEED STRAIGHT AND JOIN HEALD STREET,PROCEED STRAIGHT INTO DAVEYTON ROAD,TURN RIGHT INTO NEW MODDER ROAD,PROCEED STRAIGHT AND JOIN AMPHILL AVENUE,PROCEED STRAIGHT AND JOIN MAIN REEF ROAD,TURN LEFT INTO COMMISSIONER STREET,TURN RIGHT INTO DUNSWART TAXI RANK DROP OFF AND LOAD AND RETURN BACK SAME ROUTE TO DAVEYTON MAIN TAXI RANK.
- 7.1.1.4 BARCELONA TAXI RANK (Origin), DUNSWART STATION TAXI RANK (Destination) -GPEMMBTA0111(1000P81000J100050971)FROM BARCELONA TAXI RANK LOAD, PROCEED STRAIGHT INTO ETWATWA WEST TAXI RANK LOAD,PROCEED STRAIGHT INTO KOPIE MOTEBANG AVENUE,TURN RIGHT INTO HOLLFONTEIN ROAD,TURN RIGHT INTO N12,OFF RAMP INTO ATLAS ROAD, TURN RIGHT INTO COMMISIONER STREET,PROCEED STRAIGHT INTO DUNSWARD STATION TAXI RANK DROP OFF AND LOAD AND RETURN BACK SAME ROUTE TO BARCELONA TAXI RANK.
- 7.1.1.4 DUNSWART STATION TAXI RANK (Origin), KINGSWAY TAXI RANK (Destination) -GPEMMBTA0151(1000J31000P500051302)FROM DUNSWART STATION TAXI RANK LOAD, TURN LEFT INTO LINCOLN STREET, TURN RIGHT INTO BENLEY STREET, TURN LEFT INTO READING ROAD, TURN LEFT INTO LANCASTER STREET, TURN LEFT INTO R23, TURN RIGHT INTO MAIN REEF ROAD, TURN LEFT INTO R29, TURN LEFT INTO R51, DROP OFF AND LOAD, TURN LEFT INTO KINGSWAY TAXI RANK DROP OFF LOAD AND RETURN BACK SAME ROUTE TO DUNSWART STATION TAXI RANK.
- 7.1.1.4 DAVEYTON MAIN TAXI RANK (Origin), SPRINGS STATION MAIN TAXI RANK (Destination) -GPEMMBTA0142(1000P81000OS00051301)FROM DAVEYTON STATION TAXI RANK LOAD,TURN RIGHT INTO EISELEN STREET, PROCEED STRAIGHT INTO HEALD ROAD,TURN RIGHT INTO KINGSWAY ROAD,TURN LEFT INTO R51 PAUL KRUGER ROAD,TURN LEFT INTO FOURTH AVENUE DROP OFF AND LOAD,TURN RIGHT INTO FIRST AVENUE DROP OFF AND LOAD,TURN LEFT INTO FIRST STREET DROP OFF AND LOAD,PROCEED STRAIGHT INTO SPRINGS STATION TAXI RANK DROP OFF AND LOAD AND RETURN BACK SAME ROUTE TO DAVEYTON MAIN TAXI RANK.
- 7.1.1.4 MAHAMBA TAXI RANK (Origin), KINGSWAY TAXI RANK (Destination) -GPEMMBTA0154(1000BX1000P500051304)FROM APEX INDUSTRIAL TEMPORARY ALLOCATED TAXI RANK LOAD, PROCEED STRAIGHT INTO APEX STREET, TURN RIGHT INTO DE TROIT ROAD, PROCEED STRAIGHT INTO APEX ROAD, TURN LEFT INTO MAIN REEF ROAD, TURN RIGHT INTO R29, TURN LEFT INTO R51 DROP OFF AND LOAD, TURN LEFT INTO KINGSWAY TAXI RANK DROP OFF AND LOAD AND RETURN BACK SAME ROUTE TO APEX INDUSTRIAL TEMPORARY ALLOCATED TAXI RANK.,
- 7.1.1.4 ACTONVILLE CIRCLE TAXI RANK (Origin), KINGSWAY TAXI RANK (Destination) -GPEMMBTA0153(1000BW1000P500051303)FROM ACTONVILLE CIRCLE TAXI RANK LOAD, PROCEED STRAIGHT INTO READING ROAD, TURN LEFT INTO LANCASTER ROAD, TURN LEFT INTO R23, TURN RTGHT INTO MAIN REEF ROAD, TURN LOEFT INTO R29, TURN LEFT INTO R51, DROP OFF AND LOAD, TURN LEFT INTO KINGSWAY TAXI RANK DROP OFF AND LOAD AND RETURN BACK SAME ROUTE TO ACTONVILLE CIRCLE TAXI RANK.

- 7.1.1.4 DAVEYTON MAIN TAXI RANK (Origin), PRETORIA LONG DISTANCE TAX RANK (Destination) -GPEMMBTA0156(1000P81001FJ10051306)FROM DAVEYTON TAXI RANK LOAD,PROCEED STRAIGHT INTO EISELEN STREET,TURN LEFT INTO TURTON STREET,PROCEED STRAIGHT INTO LURRIE ROAD,TURN RIGHT INTO KERK STREET,TURN LEFT INTO GELDENHUIS STREET R32,PROCEED STRAIGHT INTO BIRCH ROAD,PROCEED STRAIGHT AND JOIN ELMA ROAD,PROCEED STRAIGHT AND JOIN THIRD STREET,TURN RIGHT INTO R23,TURN RIGHT INTO R21,PROCEED STRAIGHT INTO MANDELA DRIVE,TURN LEFT INTO BOSMAN STREET,PROCEED STRAIGHT INTO PRETORIA LONG DISTANCE TAXI RANK DROP OFF AND LOAD,AND RETURN BACK SAME ROUTE TO DAVEYTON TAXI RANK.
- 7.1.1.4 BARCELONA TAXI RANK (Origin), RYNFIELD TEMPORARY ALLOCATED TAXI RANK (Destination) -GPEMMBTA0155(1000PD1203E900051305)FROM BARCELONA TAXI RANK LOAD, PROCEED STRAIGHT INTO MORGAN MTEBATEBA ROAD, PROCEED STRAIGHT INTO DURANT ROAD, PROCEED STRAIGHT INTO SPRINGS ROAD DROP OFF AND LOAD, TURN LEFT INTO PRETORIA ROAD DROP OFF AND LOAD, PROCEED STRAIGHT INTO HASSIE PARK IN RYNFIELD DROP OFF AND LOAD AND RETURN BACK SAME ROUTE TO BARCELONA TAXI RANK.
- 7.1.1.5 DAVEYTON CENTRAL TAXI RANK (Origin), ETWATWA EAST LASVEGAS TAXI RANK (Destination) -GPEMMBTA0158(1000P61001JI00051307)FROM DAVEYTON MAIN TAXI RANK LOAD, TURN LEFT INTO EISELEN STREET,TURN RIGHT INTO EISELEN STREET,TURN LEFT INTO KOPPIE MOTIBANG STREET DROP OFF AND LOAD,PROCEED STRAIGHT INTO LONDON CITY STREET DROP OFF AND LOAD,TURN LEFT INTO NGUNGUNYANE STREET DROP OFF AND LOD,TURN RIGHT ITO EMPILWENI STREET DROP OFF AND LOAD,PROCEED STRAIGHT INTO STATION STREET DROP OFF AND LOAD,TURN LEFT INTO EISELEN STREET DROP OFF AND LOAD,TURN LEFT INTO CHRIS HANI DRIVE DROP OFF AND LOAD, TURN RIGHT INTO MADIKIZELA ROAD DROP OFF AND LOAD,TURN RIGHT INTO GUINEA FOUL STREET DROP OFF AND LOAD,PROCEED STRAIGHT INTO MAIN STREET DROP OFF AND LOAD,TURN LEFT INTO EISELEN STREET DROP OFF AND LOAD TURN RIGHT INTO MAIN STREET DROP OFF AND LOAD,TURN LEFT INTO EISELEN STREET DROP OFF AND LOAD TURN RIGHT INTO ETWATWA EAST (LASVEGAS) TAXI RANK DROP OFF AND LOAD AND RETURN BACK SAME ROUTE TO DAVEYTON MAIN TAXI RANK.
- 7.1.1.5 BENONI STATION TAXI RANK (Origin), Polokwane Indian Centre Taxi rank (Destination) -GPEMM(BTA-LD)0137(1000P150023G10198710)BENONI STATION TAXI RANK TO POLOKWANE TAXI RANK FROM BENONI STATION TAXI RANK LOAD,TURN RIGHT INTO LUTON ROAD,TURN LEFT INTO LIVERPOOL STREET,TURN RIGHT INTO HARPUR STREET,TURN LEFT INTO BUNYAN STREET,PROCEED STRAIGHT AND JOIN GREAT NORTH,TURN RIGHT INTO HIGH ROAD,PROCEED STRAIGHT AND JOIN R23,TURN RIGHT INTO R21,OFF RAMP INTO NI NORTH,TURN LEFT INTO R101,PROCEED STRAIGHT AND PASS NABOOMSPRUIT,POTGIETERRUS,PROCEED STRAIGHT WITH R101, PROCEED STRAIGHT INTO POLOKWANE TOWNLANDS,TURN RIGHT INTO POLOKWANE TAXI RANK DROP OFF AND LOAD AND RETURN BACK SAME ROUTE TO BENONI STATION TAXI RANK.
- 7.1.1.5 Benoni Taxi Rank (Origin), Leporogong(Lebowakgomo) (Lepelle-Nkumpi Rural) (Destination) -GPEMM(BTALD)0138B(1000XP520ALB10198777)FROM BENONI STATION TAXI RANK LOAD,ITURN LEFT INTO LUTON ROAD,TURN LEFT INTO LIVERPOOL ROAD, TURN RIGHT INTO HAPUR AVENUE,TURN LEFT INTO BUNYAN STREET,PROCEED STRAIGHT AND JOIN GREAT NORTH, TURN RIGHT INTO HIGH ROAD,TURN RIGHT INTO R21,OFF-RAMP AND TURN RIGHT INTO N1, OFF-RAMP AND TURN RIGHT INTO SETTLERS, PROCEED STRAIGHT AND PASS ROADTAN, ZEBEDIELA, GROOTHOEK, TURN RIGHT TO LEBOWA-KGOMO, HABAKUK CHIKOANE TAXI RANK DROP OFF AND LOAD AND RETURN BACK SAME ROUTE TO BENONI STATION TAXI RANK.
- 7.1.1.5 BENONI STATION TAXI RANK (Origin), Kwamhlanga (Kwamahlanga) (Destination) -GPEMM(BTALD)0101(1000P18201D610198778)FROM BENONI STATION TAXI RANK LOAD, PROCEED STRAIGHT INTO LUTON ROAD, TURN LEFT INTO LIVERPOOL ROAD, TURN RIGHT INTO HARPUR AVENUE, TURN RIGHT INTO VOORTREKKER STREET, TURN LEFT INTO RANGEVIEW ROAD, PROCEED STRAIGHT AND JOIN SNAKE ROAD, PROCEED STRAIGHT AND JOIN PRETORIA ROAD, PROCEED STRAIGHT AND JOIN R25, BAPSFONTEIN ROAD, TURN LEFT INTO R568, PROCEED STRAIGHT INTO EKANGALA DROP OFF ALONG THE ROUTE, PROCEED STRAIGHT INTO KWAMHLANGA DROP OFF ALONG THE ROUTE, PROCEED STRAIGHT AND TURN RIGHT INTO KWA MHLANGA TAXI RANK DROP OFF AND LOAD AND RETURN BACK SAME ROUTE TO BENONI STATION TAXI RANK.
- 7.1.1.5 DAVEYTON CENTRAL TAXI RANK (Origin), Ermelo (Ermelo) (Destination) -GPEMM(BTALD)0140(1001JU82026010198869)FROM DAVEYTON CBD TAXI RANK LOAD,TURN RIGHT INTO EISELEN STREET,PROCEED STRAIGHT AND JOIN HEALD STREET, TURN RIGHT KINGSWAY ROAD, TURN LEFT INTO PAUL KRUGER ROAD R51,TURN LEFT INTO FOURTH STREET, TURN LEFT INTO ERMELO ROAD R29 ,PROCEED STRAIGHT AND PASS BETHAL N17 ,PROCEED STRAIGHT AND TURN RIGHT INTO ERMELO TAXI RANK DROP OFF AND LOAD AND RETURN BACK SAME ROUTE TO DAVEYTON CBD TAXI RANK.
- 7.1.1.5 DAVEYTON MAIN TAXI RANK (Origin), Graskop (Graskop) (Destination) -

GPEMM(BTALD)0159(1001K08200XO10225148)FROM DAVEYTON TAXI RANK TO MATIBIDI TAXI RANK.

FORWARD JOURNEY:

FROM DAVEYTON MAIN TAXI RANK, DAVEYTON, DISTRICT BENONI IN EKURHULENI METROPOLITAN MUNICIPALITY AT GAUTENG PROVINCE, PROCEED TO HEALD STREET, TURN LEFT INTO KINGSWAY AND CONTINUE WITH KINGSWAY TO THE R22 ON-RAMP. PROCEED ALONG THE R22 TO WITBANK WHERE THE R22 BECOMES THE N4. CONTINUE ON THE N4 VIA MIDDLEBURG TO BELFAST. AT BELFAST TURN ONTO THE R540 TO LYDENBURG AT LYDENBURG TURN ONTO THE R36 AND TRAVEL VIA OHRIGSTAD TO MOGABA WHERETHE VEHILCE WILL TURN ONTO R532 AND TRAVEL TO 96 MATIBIDI LOCATION, SITUATED ON ELANDSFONTEIN 435, DISTRUCT PLIGRIMS REST IN MPUMALANGA PROVINCE.

### **RETURN JOURNEY:**

FROM 96 MATIBIDI LOCATION, SITUATED ON ELANDSFONTEIN 435 DISTRICT PILGRIMS REST, THE VEHICLE WILL TRAVEL ALONG R532 TO MOGABA AND THEN TURN ONTO THE R36 AND TRAVEL VIA OHRIGSTAD TO LYDENBURG AT LYDENBURG THE VEHICLE WILL TURN ONTO THE R540 AND TRAVEL TO BELFAST AT BELFAST CONTINUE ON THE N4 VIA MIDDLEBURG PROCEED ALONG N4 TO WITBANK WHERE THE N4 BECOMES THE R22 TAKE THE R22 OFF-RAMP AND TRAVEL TO KINGSWAY AND CONTINUE WITH KINGSWAY TURNING RIGHT INTO HEALD STREET AND PROCEED TO DAVEYTON MAIN TAXI RANK, DAVEYTON DISTRICT BENONI AT EKURHULENI METROPOLITAN MUNICIPALITY IN GAUTENG PROVINCE.

- 7.1.1.5 DAVEYTON CENTRAL TAXI RANK (Origin), KING WILLIAMSTOWN TAXI RANK (Destination) -GPEMM(BTALD)1121(1001JU10024Q00198871)FROM DAVEYTON CBD TAXI RANK LOAD,TURN RIGHT INTO EISELEN STREET, PROCEED STRAIGHT INTO HEADLD STREET,TURN RIGHT INTO KINGSWAY ROAD,TURN LEFT INTO PAUL KRUGER ROAD R51, TURN LEFT INTO N1, TURN RIGHT INTO 12, PROCEED STRAIGHT AND PASS THE FOLLOWING TOWNS :SASOL, KROONSTAD, VENTERSBURG,WYNBURG,BLOEMFONTEIN, RIEDERSBURG,SMITHFIELD,ROUXVILLE,PROCEED STRAIGHT INTO ALIWAL NORTH, DROP OFF,PROCEED STRAIGHT INTO JAMESTOWN DROP OFF,PROCEED STRAIGHT INTO QUEENSTOWN DROP OFF,PROCEED STRAIGHT INTO CATHCART DROP OFF,PROCEED STRAIGHT INTO STUTTERHEIM DROP OFF,PROCEED STRAIGHT AND TURN RIGHT INTO R46,PROCEED STRAIGHT INTO KING WILLIAM STOWN ,INTO KING WILLIAMSTOWN TAXI RANK DROP OFF AND LOAD AND RETURN BACK SAME ROUTE TO DAVEYTON CBD TAXI RANK .
- 7.1.1.5 BENONI STATION TAXI RANK (Origin), Jane Furse Taxi rank(Ngwaritsi) (Destination) -GPEMM(BTALD)0143(1000P15000ZM10198782)FROM BENONI STATION RAXI RANK LOAD TURN LEFT INOT LUTON ROAD TURN RIGHT INTO LIVERPOOL ROAD TURN LEFT IOHARPUR STREET TURN RIGHT INO VOORTREEKEER TURN LEFT IO SNAKE ROAD PROCEED STRAIGHT ADNJOIN PRETORIA ROAD PROCEED STRAIGHT INO BAPSFONTEIN R25 PROCEED STRAIGHT INTO BRONKHORSTSPRUIT PROCEES INO DENNILTON PROCEED STRAIGHT INO GROBLESDAL PROCEED INTO STRAIGHT INO MOTETEMA PROCEED STRAIGHT INO TEFELKOP PROCEED STRAIGHT INTO MOSTERLOOS PROCEED STRAIGHT INO VLEISBOOM (MALAITA) PROCEED STRAIGHT INO NEBO PROCEED STRAIGHT INO GLENCOWIE PROCEED STRAIGHT INTO JANE FURSE TAXI RANK DROP OFF AND LOAD AND RETURN BACK SME ROUTE TO BENONI STATION TAXI RANK. KRUGER ROAD R51 TURN LEFT INTO N12 WITBANK PROCEED STRAIGHT AND JOIN N4 TURN LEFT INTO R40 WHIT RIVER DROP OFF ALONG THE ROUTE PROCEED STRAIGHT WITH R40 TO RETURN BACK SAME ROUTE TO DAVEYTON CBD TAXI RANK.
- 7.1.1.5 Daveyton Central (Daveyton Central) (Origin), Bushbuckridge (Bushbuckridge Rural) (Destination) -GPEMM(BTALD)0144(1000P8820AMP10198781)FROM DAVEYTON CBD TAXI RANK LOAD ,TURN RIGHT INTO EISELEN STREET,PROCEED STRAIGHT AND JOIN HEALD STREET, TURN RIGHT INTO KINGSWAY STREET, TURN LEFT INTO PAUL KRUGER ROAD R51, TURN LEFT INTO N12 WITBANK, PROCEED STRAIGHT AND JOIN N4,TURN LEFT INTO R40 WHITE RIVER,DROP OFF ALONG THE ROUTE,PROCEED STRAIGHT WITH R40 TO HAZYVIEW DROP OFF,PROCEED STRAIGHT INTO PAULIAN DRO OFF,PROCEED STRAIGHT WITH R40 TO BUSHBUCKRIDGE TAXI RANK DROP OFF AND LOAD AND RETURN BACK SAME ROUTE TO DAVEYTON CBD TAXI RANK.
- 7.1.1.5 Daveyton Central (Daveyton Central) (Origin), Burgersfort Taxi Rank (Destination) -GPEMM(BTALD)0147(1000P85000ZA10198850)FROM DAVEYTON CBD TAXI RANK LOAD ,TURN RIGHT INTO EISELEN STREET,PROCEED STRAIGHT AND JOIN HEALD STREET, TURN RIGHT INTO KINGSWAY STREET, TURN LEFT INTO PAUL KRUGER ROAD R51, TURN LEFT INTO N12 WITBANK, PROCEED STRAIGHT AND JOIN N4,PROCEED STRAIGHT AND PASS TOLL GATE,TURN LEFT INTO VAN DYKSDRIFT,TURN RIGHT INTO HOSPITAL ROAD,PROCEED STRAIGHT INTO CHURCH STREET,TURN RIGHT INTO COWAN NTULI STREET,TURN LEFT INTO MEYER STREET,PROCEED STRAIGHT INTO R555,PROCEED STRAIGHT AND PASS STEELPOORT, TURN RIGHT INTO R555,TURN LEFT INTO BURGESFORT TAXI RANK DROP OFF AND LOAD AND RETURN BACK SAME ROUTE TO DAVEYTON CBD TAXI RANK.
- 7.1.1.6 Daveyton Central (Daveyton Central) (Origin), Umtata Main Rank (Destination) -

GPEMM(BTALD)0120(1000P830014B10198779)FROM DAVEYTON CBD TAXI RANK LOAD, TURN RIGHT INTO EISELEN STREET, PROCEED STRAIGHT INTO HEALD STREET, TURN RIGHT INTO KINGSWAY ROAD, TURN LEFT INTO PAUL KRUGER ROAD R51, TURN RIGHT INTO N12, TURN LEFT INTO N1, TURN RIGHT INTO 12, PROCEED STRAIGHT AND PASS THE FOLLOWING TOWNS SASOL, KROONSTAD,

VENTERSBURG, WYNBURG, BLOEMFONTEIN, RIEDERSBURG, SMITHFIELD, ROUXVILLE, PROCEED STRAIGHT INTO ALIWAL NORTH, DROP OFF, PROCEED STRAIGHT INTO JAMESTOWN DROP OFF, PROCEED STRAIGHT INTO DODRECHT DROP OFF, PROCEED STRAIGHT INTO INDWE DROP OFF, PROCEED STRAIGHT INTO ELLIOT DROP OFF, PROCEED STRAIGHT INTO CALA DROP OFF, PROCEED STRAIGHT INTO ENGCOBO, DROP OFF, PROCEED STRAIGHT INTO UMTATA EAGLES TEMPORARY ALLOCATED TAXI RANK, DROP OFF AND LOD AND RETURN BACK SAME ROUTE TO DAVEYTON CBD TAXI RANK.

- 7.1.1.6 Daveyton Central (Daveyton Central) (Origin), Umtata Main Rank (Destination) -GPEMM(BTALD)0120A1(1000P830014B10198780)FROM DAVEYTON CBD TAXI RANK LOAD, TURN RIGHT INTO EISELEN STREET, PROCEED STRAIGHT INTO HEADLD STREET, TURN RIGHT INTO KINGSWAY ROAD, TURN LEFT INTO PAUL KRUGER ROAD R51, TURN RIGHT INTO N12, PROCEED STRAIGHT AND PASS HEIDELBURG, VILLIERS, WARDEN, HARRY SMITH, ESCOURT, MOOI RIVER, HOWICK, OFF RAMP INTO R99, TURN RIGHT INTO PIETERMARITZBURG, PROCEED STRAIGHT AMND PASS THE FOLLWING TOWNS RICHMOND, IXOPO, DROP OFF, PROCEED STRAIGHT AINOT UM, ZIMKHULU TAXI RANK DROP OFF, PROCEED STRAIGHT INTO KOKSTAD, DROP OFF, PROCEED STRAIGHT INTO MOUNT AYLIFF, DROP OFF, PROCEED STRAIGHT INTO MOUNT FRERE, DROP OFF, PROCEED STRAIGHT INTO QUMBU DROP OFF, PROCEED STRAIGHT INTO TSOLO DROP OFF, PROCEED STRAIGHT AND TURN RIGHT INTO MADEIRA STREET INTO EAGLES STREET TEMPORARY ALLOCATED TAXI RANK AND RETUIRN BACK SAME ROUTE TO DAVEYTTON CBD TAXI RANK.
- 7.1.1.6 BENONI STATION TAXI RANK (Origin), Piet Retief (Piet Retief) (Destination) -GPEMM(BTALD)0141(1000P18201I410198861)FROM BENONI STATION TAXI RANK LOAD, TURN LEFT INTO LUTON ROAD, TURN RIGHT INTO LIVERPOOL ROAD, TURN LEFT INTO LANCASTER ROAD,TURN LEFT INTO R23,TURN RIGHT INTO MAIN REEF ROAD, TURN RIGHT INTO R51,TURN LEFT INTO FOURTH STREET,TURN LEFT INTO R29,ERMELO ROAD,PROCEED STRAIGHT AND PASS BETHAL N17,PROCEED STRAIGHT INTO ERMELLO R29,PROCEED STRAIGHT AND TURN RIGHT INTO PIET RETIEF, TURN RIGHT INTO VOORTREKKER STREET INTO PIET RETIEF TAXI RANK DROP OFF AND LOAD AND RETURN BACK SAME ROUTE TO BENONI STATION TAXI RANK.
- 7.1.1.6 DUNSWART STATION TAXI RANK (Origin), SIYABUSWA TAXI RANK (Destination) -GPEMM(BTALD)0166(1001JS10024O10198864)FROM DUNSWART STATION TAXI RANK LOAD, TURN LEFT COMMISSIONER STREET, TURN RIGHT INTO MAIN REEF ROAD PROCEED STRAIGHT AND JOIN PRINCESS AVENUE, PROCEED STRAIGHT AND JOIN NEW MODDER ROAD,TURN LEFT INTO SNAKE ROAD,PROCEED STRAIGHT AND JOIN PRETORIA ROAD, PROCEED STRAIGHT AND JOIN BAPSFONTAIN R25, TURN LEFT INTO EKANDUSTRIA R568,PROCEED STRAIGHT AND PASS KWA-MHLANGA, PROCEED STRAIGHT AND PASS VAALBANK TURN RIGHT INTO MAPHOHLA INTO SIYABUSWA TAXI RANK DROP OFF AND LOAD AND RETURN BACK SAME ROUTE TO DUNSWART STATION TAXI RANK.
- 7.1.1.6 DUNSWART STATION TAXI RANK (Origin), Dennilton (Greater Groblersdal Rural) (Destination) -GPEMM(BTALD)0145(1001JS5200UX10198863)FROM DUNSWART STATION TAXI RANK LOAD, TURN LEFT INTO COMMISIONER STREET,TURN RIGHT INTO MAIN REEF,PROCEED STRAIGHT INTO PRINCESS, PROCEED STRAIGHT AND JOIN NEW MODDER ROAD,TURN LEFT INTO SNAKE ROAD,INTO PRETORIA ROAD, PROCEED STRAIGHT INTO R25 (BAPSFONTEIN),PROCEED STRAIGHT AND PASS BRONKHORSTPRUIT,PROCEED STRAIGHT AND PASS VERENA DROP OFF ALONG THE ROUTE,PROCEED STRAIGHT INTO DENNILTON, TURN RIGHT INTO DENNILTON TAXI RANK DROP OFF AND LOAD AND RETURN SAME ROUTE TO DUNSWART STATION AXI RANK.
- 7.1.1.6 BENONI STATION TAXI RANK (Origin), Vryheid Taxi Rank (Destination) -GPEMM(BTALD)1133(1000P12001A410198868)BENONI STATION TAXI RANK VRYHEID TAXI RANK FROM BENONI STATION TAXI RANK LOAD, TURN RIGHT INTO LUTON ROAD, TURN RIGHT INTO LIVERPOOL STREET, TURN LEFT INTO LANCASTER ROAD, TURN RIGHT INTO R23 HEIDELBURG ROAD, TURN LEFT INTO N3, TURN LEFT ITNO R23,PROCEED STRAIGHT INTO BALFOUR ROAD,PROCEED STRAIGHT INTO STANDERTON,TURN RIGHT INTO WALTER SISULU DRIVE,TURN LEFT INTO DR. NELSON MANDELA DRIVE,RETURN BACK TO R23,PROCEED STRAIGHT INTO DAN PIENAAR STREET IN VOLKRUST,TURN LEFT INTO JOUBERT STREET, TURN RIGHT INTO LAINGSNEK STREET,PROCEED STRAIGHT INTO N11,PROCEED STRAIGHT AND TURN RIGHT INTO ALLEN STREET IN NEW CASTLE,INTO NEWCASTLE TAXI RANK DROP OFF,TURN LEFT INTO ALLEN STREET, PROCEED STRAIGHT AND JOIN N11, PROCEED STRAIGHT AND TURN LEFT INTO R68,TURN LEFT INTO R621,PROCEED STRAIGHT INTO KARREL LANDMAN STREET,TURN LEFT INTO VICTORIA STREET,INTO DUNDEE TAXI RANK DROP OFF, PROCEED STRAIGHT INTO R34,PROCEED STRAIGHT AND PASS KNGSLEY,BLOODRIVER,PROCEED STRAIGHT INTO CHURH STREET,TURNLEFT INTO VRYHEID TAXI RANK DROP OFF AND LOAD AND RETURN BACK SAME ROUTE TO BENONI STATION TAXI RANK.

7.1.1.6 BENONI STATION TAXI RANK (Origin), Groblersdal (Groblersdal) (Destination) -GPEMM(BTALD)0169(1000P15201NM10198865)FROM BENONI STATION TAXI RANK LOAD TURN LEFT INTO LUTON ROAD, TURN LEFT INTO LIVERPOOL ROAD, TURN RIGHT INTO HARPUR AVENUE, TURN RIGHT INTO VOORTREKKER STREET, TURN LEFT INTO R23, PROCEED STRAIGHT AND JOIN SNAKE ROAD, PROCEED STRAIGHT AND JOIN PRETORIA ROAD R25 (BAPSFONTEIN), PROCEED STRAIGHT AND PASS BRONKHORSPRUIT, PAS VERENA, PROCEED STRAIGHT AND PAASS DENNILTON. TURNRIGHTITNO R25, PROCEED STRAIGHT AND JOIN VAN RIEBEECK STREET, TURN RIGHT INTO VOORTREKKER STREET, TURN LEFT INTO KLIP STREET INTO GROBLERSDAL TAXI RANK DROP OFF AND LOAD AND RETURN BACK SAME ROUTE TO BENONI STATION TAXI RANK.

1) AOGPGP0125521 2) MP HLAKUDI 6	302286033082 3) 7692 MOKWAPANE STREET, DAVEYTON, BENONI, 1520 Benoni Taxi Association
4) not available New OL	5) 1 x 15 (Seating)
6)	Gazette Number: EKU - New App 31 (10 Sep 2018)

- 7.1.) Proposed List of Routes
- 7.1.1.) Minibus taxi-type service
- 7.1.1.1. BARCELONA TAXI RANK (Origin), DUNSWART STATION TAXI RANK (Destination) -GPEMMBTA0111(1000P81000J100050971)FROM BARCELONA TAXI RANK LOAD, PROCEED STRAIGHT INTO ETWATWA WEST TAXI RANK LOAD PROCEED STRAIGHT INTO KOPIE MOTEBANG AVENUE, TURN RIGHT INTO HOLLFONTEIN ROAD, TURN RIGHT INTO N12, OFF RAMP INTO ATLAS ROAD, TURN RIGHT INTO COMMISIONER STREET, PROCEED STRAIGHT INTO DUNSWARD STATION TAXI RANK DROP OFF AND LOAD AND RETURN BACK SAME ROUTE TO BARCELONA TAXI RANK.
- 7.1.1.2. BENONI MARKET TAXI RANK (Origin), MAMKELI STREET TEMPORARY ALLOCATED TAXI RANK (WATTVILLE) (Destination) - GPEMMBTA0115(1000XP1000P100050973)FROM BENONI MARKET TAXI RANK LOAD, TURN RIGHT INTO LURTON ROAD, TURN LEFT INTO BIRMINGHAM ROAD, TURN RIGHT INTO READING ROAD, PROCEED STRAIGHT AND JOIN MABUYA STREET DROP OFF AND LOAD, TURN LEFT INTO DUBE STREET DROP OFF AND LOAD PROCEED STRAIGHT AND TURN RIGHT INTO XABA STREET DROP OFF AND LOAD PROCEED STRAIGHT INTO MAMKELI STREET DROP OFF AND LOAD AND RETURN BACK SAME ROUTE TO BENONI MARKET TAXI RANK.
- 7.1.1.3. DAVEYTON MAIN TAXI RANK (Origin), DUNSWART STATION TAXI RANK (Destination) -GPEMMBTA0112(1000XP1000P800050972)FROM DAVEYTON MAIN TAXI RANK LOAD, PROCEED STRAIGHT INTO EISELEN STREET.PROCEED STRAIGHT AND JOIN HEALD STREET.PROCEED STRAIGHT INTO DAVEYTON ROAD, TURN RIGHT INTO NEW MODDER ROAD, PROCEED STRAIGHT AND JOIN AMPHILL AVENUE, PROCEED STRAIGHT AND JOIN MAIN REEF ROAD, TURN LEFT INTO COMMISSIONER STREET, TURN RIGHT INTO DUNSWART TAXI RANK DROP OFF AND LOAD AND RETURN BACK SAME ROUTE TO DAVEYTON MAIN TAXI RANK.
- 7.1.1.4. BENONI STATION TAXI RANK (Origin), DAVEYTON MAIN TAXI RANK (Destination) -GPEMMBTA0113(1000XP1001FJ10050974)FROM BENONI STATION TAXI RANK LOAD, TURN LEFT INTO LIVERPOOL ROAD, TURN RIGHT INTO HARPER AVENUE, TURN RIGHT INTO VOORTREKKER STREET, TURN LEFT INTO SNAKE ROAD, TURN RIGHT INTO MAIN REEF ROAD, TURN LEFT INTO DAVEYTON ROAD, PROCEED STRAIGHT AND JOIN HEALD STREET, PROCEED STRAIGHT INTO PHASWANE STREET DROP OFF AND LOAD.PROCEED STRAIGHT INTO NGOMANE STREET DROP OFF AND LOAD.PROCEED STRAIGHT INTO DUNGENI STREET DROP OFF AND LOAD, PROCEED STRAIGHT INTO SEHOKO STREET DROP OFF AND LOAD, PROCEED STRAIGHT INTO MOCKE STREET DROP OFF AND LOAD, PROCEED STRAIGHT INTO RAMZA STREET DROP OFF AND LOAD, PROCEED STRAIGHT INTO ITHONGA STREET DROP OFF AND LOAD, PROCEED STRAIGHT INTO ISIGALO STREET DROP OFF AND LOAD, PROCEED STRAIGHT INTO GUMEDE STREET DROP OFF AND LOAD , PROCEED STRAIGHT INTO TURTON STREET DROP OFF AND LOAD, PROCEED STRAIGHT INTO MOLOKO STREET DROP OFF AND LOAD, PROCEED STRAIGHT INTO EISELEN STREET DROP OFF AND LOAD, TURN LEFT INTO SEVISO STREET, TURN RIGHT INTO MOLOKO STREET, TURN RIGHT INTO INAMA STREET, TURN LEFT INTO EISELEN STREET, PROCEED STRAIGHT INTO DAVEYTON MAIN TAXI RANK DROP OFF AND LOAD AND RETURN BACK SAME ROUTE TO BENONI STATION TAXI RANK.
- 7.1.1.5. DAVEYTON MAIN TAXI RANK (Origin), NORTHMEAD TAXI RANK (Destination) -GPEMMBTA0131(1205LB1000P500050976)FROM DAVEYTON TAXI RANK LOAD, PROCEED STRAIGHT INTO TURTON STREET, PROCEED STRAIGHT INTO LURRIE ROAD, TURN LEFT INTO KERK STREET, TURN LEFT INTO R51,TURN RIGHT INTO PUTFONTEIN ROAD,TURN RIGHT INTO N12, OFF RAMP INTO SNAKE ROAD,TURN RIGHT INTO PRETORIA ROAD, TURN LEFT INTO ELEVENTH STREET, TURN RIGHT INTO O'LERRYMEIL STREET.PROCEED STRAIGHT INTO STOCKROSS STREET.PROCEED STRAIGHT AND JOIN HANNEKOM STREET, PROCEED STRAIGHT INTO WEBB STREET DROP OFF AND LOAD, TURN RIGHT INTO GREAT NBORTH

ROAD DROP OFF AND LOAD, TURN LEFT INTO HOSPITAL ROAD DROP OFF AND LOAD, TURN LEFT INTO NORTHMEAD TAXI RANK DROP OFF AND LOAD AND RETURN BACK SAME ROUTE TO DAVEYTON TAXI RANK .

- 7.1.1.6. BENONI STATION TAXI RANK (Origin), PRETORIA BOSMAN STATION TAXI RANK (Destination) -GPEMMBTA0114(1000P71000L810050975)FROM BENONI STATION TAXI RANK LOAD,PROCEED STRAIGHT INTO LURTON ROAD, TURN LEFT INTO LIVERPOOL STREET,TURN RIGHT INTO HARPUR AVENUE,TURN LEFT INTO BUNYAN STREET,PROCEED STRAIGHT AND JOIN GREAT NORTH ROAD,TURN RIGHT INTO HIGH ROAD,PROCEED STRAIGHT AND JOIN R25 (OLIFANTS ROAD) TURN RIGHT INTO FREEWAY R21,PROCEED STRAIGHT INTO MANDELA DRIVE ,TURN LEFT INTO BOSMAN STREET, PROCEED STRAIGHT INTO BOSMAN STATION TAXI RANK DROP OFF AND LOAD AND RETURN BACK SAME ROUTE TO BENONI TAXI RANK.
- 7.1.1.7. LAKESIDE TAXI RANK (Lake Side Mall) (Origin), SEYISO & EISELEN STREET TEMPORARY ALLOCATED TAXI RANK (DAVEYTON) (Destination) - GPEMMBTA0103(1384361A2UYM00050996)FROM TEMPORARY ALLOCATED TAXI RANK NEXT TO LAKESIDE MALL IN BENONI LOAD, TURN LEFT INTO VOORTREKKER STREET, TURN LEFT INTO KEMPSTON STREET, TURN RIGHT INTO WILLSTEAD STREET, TURN LEFT INTO PRINCESS STREET, PROCEED STRAIGHT AND JOIN NEW MODDER ROAD, TURN LEFT INTO DAVEYTON ROAD, PROCEED STRAIGHT INTO HEALD STREET DROP OFF AND LOAD, PROCEED STRAIGHT INTO MATHEWSON STREET DROP OFF AND LOAD, PROCEED STRAIGHT INTO PHASWANA STREET DROP OFF AND LOAD, PROCEED STREET INTO NGOMANE STREET DROP OFF AND LOAD.PROCEED STRAIGHT INTO MPISANE STREET DROP OFF AND LOAD, PROCEED STRAIGHT INTO TRAFFIC CIRCLE DROP OFF AND LOAD, PROCEED STRAIGHT INTO EISELEN STREEET DROP OFF AND LOAD, PROCEED STRAIGHT INTO DAVEYTON MALL TAXI RANK DROP OFF AND LOAD PROCEED STRAIGHT INTO EISELEN AND DUNGENI STREET DROP OFF AND LOAD PROCEED STRAIGHT INTO WESLEY, PROCEED STRAIGHT INTO GUMEDE STREET, PROCEED STRAIGHT INTO THITHA THEATRE DROP OFF AND LOAD, PROCEED STRAIGHT INTO TUTON STREET DROP OFF AND LOAD, PROCEED STRAIGHT INTO CATHOLIC CHURCH DROP OFF AND LOAD, PROCEED STRAIGHT INTO GUMBI STREET DROP OFF AND LOAD, PROCEEED STRAIGHT INTO KWA KHUMALO SHOP DROP OFF AND LOAD, PROCEED STRAIGHT INTO POLONY PASSAGE DROP OFF AND LOAD , PROCEED STRAIGHT INTO NKABINDE STREET DROP OFF AND LOAD.PROCEED STRAIGHT INTO BHEKUZULU AND EISELEN STREET DROP OFF AND LOAD.PROCEED STRAIGHT INTO INAMA STREET DROP OFF AND LOAD PROCEED STRAIGHT INTO SEVISO AND EISELEN TEMPORARY ALLOCATED TAXI RANK DROP- OFF AND LOAD AND RETURN BACK SAME ROUTE TO LAKESIDE TAXI RANK.
- 7.1.1.8. BARCELONA TAXI RANK (Origin), RYNFIELD TEMPORARY ALLOCATED TAXI RANK (Destination) -GPEMMBTA0133(1000PD1203E900050994)FROM BARCELONA TAXI RANK LOAD,PROCEED STRAIGHT INTO MORGAN MTEBATEBA ROAD,PROCEED STRAIGHT INTO DURANT ROAD, PROCEED STRAIGHT INTO SPRINGS ROAD DROP OFF AND LOAD,TURN LEFT INTO PRETORIA ROAD DROP OFF AND LOAD,PROCEED STRAIGHT INTO HASSIE PARK IN RYNFIELD DROP OFF AND LOAD AND RETURN BACK SAME ROUTE TO BARCELONA TAXI RANK.
- 7.1.1.9. DAVEYTON CENTRAL TAXI RANK (Origin), ATLASVILLE TAXI RANK (Destination) -GPEMMBTA0134(1000P81000P700050995)FROM DAVEYTON CENTRAL TAXI RANK LOAD, PROCEED STRAIGHT INTO TURTON STREET, PROCEED STRAIGHT AND JOIN LURRIE ROAD, TURN LEFT INTO KERK STREET, TURN LEFT INTO R51 PAUL KRUGER ROAD, DROP OFF AND LOAD, TURN RIGHT INTO BEDFONTEIN ROAD DROP OFF AND LOAD, TURN RIGHT INTO N12, OFF RAMP AND TURN RIGHT INTO ATLAS ROAD DROP OFF AND LOAD ALONG THE ROUTE, TURN RIGHT INTO FINCH ROAD, TURN LEFT INTO ATLAS TAXI RANK DROP OFF AND LOAD AND RETURN BACK SAME ROUTE TO DAVEYTON CENTRAL TAXI RANK.
- 7.1.1.1 LAS VEGAS TAXI RANK (ETWATWA) (Origin), SPRINGS STATION MAIN TAXI RANK (Destination) -GPEMMBTA0132(1000BX1000P500050993)FROM LASVEGAS TAXI RANK (ETWATWA) LOAD,TURN LEFT INTO EISELEN STREET,TURN RIGHT INTO R555, PROCEED STRAIGHT INTO PANSY STREET,PROCEED STRAIGHT INTO MAIN WELGEDACHT DROP OFF AND LOAD,TURN LEFT INTO R29 SPRINGS ROAD DROP OFF AND LOAD,TURN RIGHT INTO SECOND STREET DROP OFF AND LOAD,PROCEED STRAIGHT INTO SPRINGS STATION TAXI RANK DROP OFF AND LOAD AND RETURN BACK SAME ROUTE TO LASVEGAS TAXI RANK(ETWATWA).
- 7.1.1.1 DAVEYTON MAIN TAXI RANK (Origin), OAKMORE STATION TAXI RANK (Destination) -GPEMMBTA0118(1000J21000J300050980)FROM DAVEYTON MAIN TAXI RANK LOAD, TURN RIGHT INTO EISELEN STREET, PROCEED STRAIGHT INTO HEALD STREET, TURN RIGHT INTO KINGSWAY ROAD, TURN RIGHT INTO R51, TURN LEFT INTO SPRINGS ROAD, PROCEED STRAIGHT AND TURN RIGHT INTO PRETORIA ROAD, TURN LEFT INTO PUTFONTEIN ROAD, TURN RIGHT INTO R23, TURN RIGHT INTO OLD PRETORIA ROAD, TURN LEFT INTO OAKMOOR STATION TAXI RANK DROP OFF AND LOAD AND RETURN BACK SAME ROUTE TO DAVEYTON MAIN TAXI RANK.
- 7.1.1.1 BENONI STATION TAXI RANK (Origin), BARCELONA TAXI RANK (Destination) -GPEMMBTA0119(1000P11000PD00050981)FROM BENONI STATION TAXI RANK LOAD,TURN LEFT INTO LURTON ROAD,TURN LEFT INTO LIVERPOOL ROAD,TURN RIGHT INTO HAPUR AVENUE,TURN LEFT INTO BUNYAN STREET,TURN RIGHT INTO N12, OFF-RAMP AND TURN LEFT INTO PUTFONTEIN ROAD DROP OFF AND LOAD,TURN LEFT INTO R51 DROP OFF AND LOAD,PROCEED STRAIGHT INTO DURANT ROAD DROP OFF AND LOAD,PROCEED STRAIGHT INTO MORGAN TEBATABA ROAD DROP OFF AND LOAD,PROCEED STRAIGHT INTO BARCELONA TAXI RANK DROP OFF AND LOAD AND RETURN BACK SAME ROUTE TO BENONI STATION TAXI 430

RANK,

- 7.1.1.1 LAKESIDE TAXI RANK (Lake Side Mall) (Origin), DUNGENI (Daveyton) (Destination) -GPEMMBTA0102(1000P21383T900050992)FROM LAKESIDE MALL TAXI RANK LOAD, TURN LEFT INTO VOORTREKKER STREET, TURN LEFT INTO KEMPSTON STREET, TURN RIGHT INTO WILLSTEAD STREET, TURN LEFT INTO PRINCESS STREET, PROCEED STRAIGHT AND JOIN NEW MODDE ROAD, TURN LEFT INTO DAVEYTON ROAD, PROCEED STRAIGHT INTO HEALD STREET DROP OFF AND LOAD , PROCEED STRAIGHT INTO MATHEWSON STREET DROP OFF AND LOAD, PROCEED STRAIGHT INTO BRITS STREET DROP OFF AND LOAD, U-TURN AT MATHEWSON STREET, TURN LEFT INTO SEHOKO STREET DROP OFF AND LOAD, PROCEED STRAIGHT INTO THONGA STREET DROP OFF AND LOAD, TURN LEFT INTO DUNGENI STREET DROP OFF AND LOAD, U-TURN AT DUNGENI STREET, INTO EISELEN STREET DROP OFF AND LOAD AND RETURN BACK SAME ROUTE TO LAKESIDE TAXI RANK.
- 7.1.1.1 ETWATWA EAST LASVEGAS TAXI RANK (Origin), BENONI TRAFFIC CIRCLE CORNER OF LIVERPOOL, BIRNMINGHAM & READING STREET (Destination) - GPEMMBTA0116(1000P81000XP00050977)FROM ETWATWA EAST LASVEGAS TAXI RANK LOAD,INTO EISELEN STREET,PROCEED STRAIGHT AND TURN RIGHT INTO MADIKIZELA STREET,TURN RIGHT INTO HOLLFONTEIN PROCEED STRAIGHT AND JOIN N12, OFF RAMP INTO SNAKE ROAD TURN RIGHT INTO NEW MODDER ROAD,PROCEED STRAIGHT AND JOIN AMPHILL ROAD DROP OFF AND LOAD, TURN LEFT INTO TOM JONES STREET DROP OFF AND LOAD,TURN RIGHT INTO HAPUR AVENUE DROP OFF AND LOAD, TURN LEFT INTO LIVERPOOL ROAD,TURN RIGHT INTO LURTON ROAD DROP OFF AND LOAD,TURN LEFT INTO BIRMINGHAM ROAD DROP OFF AND LOAD,PROCEED STRAIGHT INTO TRAFFIC CIRCLE AT BIRMINGHAM,LIVERPOOL AND READING DROP OFF AND LOAD AND RETURN BACK SAME ROUTE TO ETWATWA EAST LASVEGAS TAXI RANK.
- 7.1.1.1 ETWATWA EAST LASVEGAS TAXI RANK (Origin), HOSPITAL ROAD TAXI RANK (FARAMEYER) (Destination) -GPEMMBTA0105(1001JI1000KP00051274)FROM ETWATWA EAST LASVEGAS TAXI RANK LOAD,PROCEED STRAIGHT EISELEN STREET,TURN RIGHT INTO MADIKIZELA STREET ,PROCEED STRAIGHT AND TURN RIGHT INTO HOLLFONTEIN ROAD,TURN RIGHT INTO N12,OFF RAMP INTO TOM JONES,TURN RIGHT INTO GREAT NORTH ROAD,TURN LEFT INTO MAIN STREET,TURN RIGHT INTO BAYLEY STREET,PROCEED STRAIGHT INTO SOUTH STREET,PROCEED STRAIGHT INTO KEI ROAD,TURN LEFT INTO HOSPITAL ROAD TAXI RANK DROP OFF AND LOAD AND RETURN BACK SAME ROUTE TO THWATHWA EAST LASVEGAS TAXI RANK.
- 7.1.1.1 BARCELONA TAXI RANK & ETWATWA WEST TAXI RANK (Origin), HOSPITAL ROAD TAXI RANK (FARAMEYER) (Destination) - GPEMMBTA0105A1(1000PD1000KP00051275)FROM BARCELONA TAXI RANK LOAD,PROCEED STRAIGHT INTO ETWATWA WEST TAXI RANK LOAD,PROCEED STRAIGHT INTO KOPIE MOTEBANG AVENUE,TURN RIGHT INTO HOLLFONTEIN ROAD,TURN RIGHT INTO N12,OFF RAMP INTO TOM JONES,TURN RIGHT INTO GREAT NORTH ROAD,TURN LEFT INTO MAIN STREET,TURN RIGHT INTO BAYLEY STREET,PROCEED STRAIGHT INTO SOUTHY STREET,PROCEED STRAIGHT INTO KEI ROAD,TURN LEFT INTO HOSPITAL ROAD TAXI RANK DROP OFF AND LOAD AND RETURN BACK SAME ROUTE TO THWATHWA EAST LASVEGAS TAXI RANK.
- 7.1.1.1 LAKESIDE TAXI RANK (Lake Side Mall) (Origin), SEYISO & EISELEN STREET TEMPORARY ALLOCATED TAXI RANK (DAVEYTON) (Destination) - GPEMMBTA0103A5(1000P21000P800051272)FROM TEMPORARY ALLOCATED TAXI RANK NEXT TO LAKESIDE MALL IN BENONI LOAD,TURN RIGHT INTO VOORTREKKER STREET,PROCEED STRAIGHT AND JOIN 7TH STREET,TURN RIGHT INTO 5TH STREEET,TURN LEFT INTO 2ND STREET DROP OFF AND LOAD,TURN RIGHT INTO ELEVENTH STREET DROP OFF AND LOAD,TURN LEFT INTO PRETORIA ROAD DROP OFF AND LOAD,TURN RIGHT INTO SPRINGS ROAD R51 DROP OFF AND LOAD,TURN RIGHT INTO CONCOURT STREET/SENTRAST STREET DROP OFF AND LOAD,TURN LEFT INTO TOTIUS STREET DROP OFF AND LOAD,TURN RIGHT AND JOIN SPRINGS ROAD DROP OFFAND LOAD,TURN RIGHT INTO KINGSWAY ROAD DROP OFF AND LOAD,TURN LEFT INTO HEALD STREET, DROP OFF AND LOAD AND PROCEED STRAIGHT INTO VARIOUS ALTERNATIVES,DROP OFF AND LOAD AND RETURN BACK TO LAKESIDE TAXI RANK.
- 7.1.1.1 SEYISO & EISELEN STREET TEMPORARY ALLOCATED TAXI RANK (DAVEYTON) (Origin), BENONI TRAFFIC CIRCLE CORNER OF LIVERPOOL, BIRNMINGHAM & READING STREET (Destination) GPEMMBTA0104(1000P81000XP00051273)FROM SEYISO & EISELEN TEMPORARY ALLOCATED TAXI RANK LOAD, TURN RIGHT INTO MOCKE STREET, TURN RIGHT5 INTO EISELEN STREET, PROCEED STRAIGHT INTO HEALD STREET, PROCEED STRAIGHT INTO DAVEYTON ROAD, TURN RIGHT INTO NEW MODDER ROAD, TURN RIGHT INTO AMPHILL AVENUE DROP OFF AND LOAD ALONG THE ROUTE, PROCEED STRAIGHT INTO KIMBOLTON ROAD DROP OFF AND LOAD ALONG THE ROUTE, PROCEED STRAIGHT INTO LUVERPOOL ROAD, TURN RIGHT INTO LUTON ROAD DROP OFF AND LOAD ALONG THE ROUTE, PROCEED STRAIGHT AND TURN LEFT INTO BIRMINGHAM ROAD DROP OFF AND LOAD ALONG THE ROUTE, PROCEED STRAIGHT AND TURN LEFT INTO BIRMINGHAM ROAD DROP OFF AND LOAD ALONG THE ROUTE ORDUTE PROCEED STRAIGHT INTO TURN LEFT INTO BIRMINGHAM ROAD DROP OFF AND LOAD ALONG THE ROUTE STRAIGHT INTO TRAFRIC CIRCLE CORNER OF LIVERPOOL, BIRMINGHSAM AND READING STREET DROP OFF AND LOAD AND RETRUN BACK SAME ROUTE TO SEYISO & EISELEN TEMPORARY ALLOCATED TAXI RANK. ORIGIN & DESTINATION VISA VERSA???????
- 7.1.1.1 LAKESIDE TAXI RANK (Lake Side Mall) (Origin), SEYISO & EISELEN STREET TEMPORARY ALLOCATED TAXI RANK (DAVEYTON) (Destination) - GPEMMBTA0103A4(1000P21000P800051271)FROM TEMPORARY ALLOCATED TAXI RANK NEXT TO LAKESIDE MALL LOAD,TURN LEFT INTO VOORTREKKER STREET,TURN LEFT INTO

KEMPSTON STREET, TURN RIGHT INTO WILLSTEAD STREET, TURN LEFT INTO PRINCESS STREET, PROCEED STRAIGHT AND JOIN NEW MODDE ROAD, TURN LEFT INTO DAVEYTON ROAD, PROCEED STRAIGHT INTO HEALD STREET DROP OFF AND LOAD, PROCEED STRAIGHT AND JOIN EISELEN STREET, TURTN LEFT INTO MOCKE STREET DROP OFF AND LOAD, PROCEED STRAIGHT AND TURN LEFT INTO EISELEN STREET, PROCEED STRAIGHT INTO SEYISO AND EISELEN TEMPORARY ALLOCATED TAXI RANK DROP OFF AND LOAD, AND RETURN BACK SAME ROUTE TO LAKESIDE TAXI RANK.

- 7.1.1.2 LAKESIDE TAXI RANK (Lake Side Mall) (Origin), SEYISO & EISELEN STREET TEMPORARY ALLOCATED TAXI RANK (DAVEYTON) (Destination) - GPEMMBTA0103A3(1000P21000P800051269)FROM TEMPORARY ALLOCATED TAXI RANK NEXT TO LAKESIDE MALL IN BENONI LOAD,TURN LEFT INTO VOORTREKKER STREET,TURN LEFT INTO KEMPSTON STREET,TURN RIGHT INTO WILLSTEAD STREET,TURN LEFT INTO PRINCESS STREET,PROCEED STRAIGHT AND JOIN NEW MODDER ROAD,TURN LEFT INTO DAVEYTON ROAD,PROCEED STRAIGHT INTO HEALD STREET DROP OFF AND LOAD,TURN LEFT INTO NGOMANI STREET DROP OFF AND LOAD,TUN RIGHT INTO SIGALO STREET DROP OFF AND LOAD,TURN RIGHT INTI GIJA STREET DROP-OFF AND LOAD,PROCEED STRAIGHT INTO HLAKWANE STREET DROP OFF AND LOAD,PROCEED STRAIGHT INTO EISELEN DROP OFF AND LOAD,PROCEED STRAIGHT INTO HLAKWANE STREET DROP OFF AND TURN RIGHT INTO EISELEN DROP OFF AND LOAD,PROCEED STRAIGHT INTO SEYISO AND EISELEN STREET TEMPORARY ALLCATED TAXI RANK DROP OFF AND LOAD AND RETURN BACK SAME ROUTE TO LAKESIDE MALL TAXI RANK(BENONI).
- 7.1.1.2 LAKESIDE TAXI RANK (Lake Side Mall) (Origin), SEYISO & EISELEN STREET TEMPORARY ALLOCATED TAXI RANK (DAVEYTON) (Destination) - GPEMMBTA0103A1(1000P21000P800051265)FROM TEMPORARY ALLOCATED TAXI RANK NEXT TO LAKESIDE MALL IN BENONI LOAD,TURN LEFT INTO VOORTREKKER STREET,TURN LEFT INTO KEMPSTON STREET,TURN RIGHT INTO WILLSTEAD STREET,TURN LEFT INTO PRINCESS STREET,PROCEED STRAIGHT AND JOIN NEW MODDER ROAD,TURN LEFT INTO DAVEYTON ROAD,PROCEED STRAIGHT INTO HEALD STREET DROP OFF AND LOAD ,PROCEED STRAIGHT INTO MATHEWSON STREET DROP OFF AND LOAD,PROCEED STRAIGHT INTO BRITS STREET DROP OFF AND LOAD,U-TURN AT MATHEWSON STREET,TURN LEFT INTO SEHOKO STREET DROP OFF AND LOAD,PROCEED STRAIGHT INTO THONGA STREET DROP OFF AND LOAD, TURN LEFT INTO DUNGENI STREET DROP OFF AND LOAD,U-TURN AT DUNGENI STREET, INTO EISELEN STREET TEMPORARY ALLOCATED TAXI RANK DROP OFF AND LOAD,U-TURN AT DUNGENI STREET, INTO EISELEN STREET TEMPORARY ALLOCATED TAXI RANK DROP OFF AND LOAD AND RETURN BACK SAME ROUTE TO LAKESIDE TAXI RANK.
- 7.1.1.2 LAKESIDE TAXI RANK (Lake Side Mall) (Origin), SEYISO & EISELEN STREET TEMPORARY ALLOCATED TAXI RANK (DAVEYTON) (Destination) - GPEMMBTA0103A2(1000P21000P800051268)FROM TEMPORARY ALLOCATED TAXI RANK NEXT TO LAKESIDE MALL IN BENONI LOAD, TURN LEFT INTO VOORTREKKER STREET, TURN LEFT INTO KEMPSTON STREET, TURN RIGHT INTO WILLSTEAD STREET, TURN LEFT INTO PRINCESS STREET, PROCEED STRAIGHT AND JOIN NEW MODDER ROAD, TURN LEFT INTO DAVEYTON ROAD, PROCEED STRAIGHT INTO HEALD STREET DROP OFF AND LOAD, PROCEED STRAIGHT INTO MATHEWSON STREET DROP OFF AND LOAD, TURN LEFT INTO PHASWANA STREET DROP OFF AND LOAD, PROCEED STRAIGHT AND TURN RIGHT INTO SEHOKO STREET DROP OFF AND LOAD, PROCEED STRAIGHT INTO THONGA STREET, DROP OFF AND LOAD, PROCEED STRAIGHT INTO RHAMZA STREET DROP OFF AND LOAD, PROCEED STRAIGHT AND TURN RIGHT INTO GUMEDE STREET DROP- OFF AND LOAD, TURN LEFT INTO MOCKE STREET DROP OFF AND LOAD, PROCEED STRAIGHT INTO RHAMZA STREET DROP OFF AND LOAD, PROCEED STRAIGHT AND TURN RIGHT INTO GUMEDE STREET DROP- OFF AND LOAD, TURN LEFT INTO MOCKE STREET DROP OFF AND LOAD, TURN LEFT INTO EISELEN STREET DROP-OFF AND LOAD, PROCEED STRAIGHT INTO EISELEN STREET TEMPORARY ALLOCATED TAXI RANK DROP OFF AND LOAD AND RETURN BACK SAME ROUTE TO LAKESIDE MALL TAXI RANK(BENONI).
- 7.1.1.2 BENONI STATION TAXI RANK (Origin), OAKMORE STATION TAXI RANK (Destination) -GPEMMBTA0129(1000P81000OS00051007)FROM BENONI STATION TAXI RANK LOAD,TURN LEFT INTO LURTON ROAD,TURN LEFT INTO LIVERPOOL ROAD, TURN RIGHT INTO HARPUR AVENUE,TURN LEFT INTO BUNYAN STREET, PROCEED STRAIGHT INTO GREAT NORTH ROAD,TURN RIGHT INTO HIGH ROAD,PROCEED STRAIGHT INTO R23,TURN RIGHT INTO WORTHS STREET,TURN LEFT INTO OAKMORE STATION TAXI RANK DROP OFF AND LOAD AND RETURN BACK SAME ROUTE TO BENONI STATION TAXI RANK.
- 7.1.1.2 DAVEYTON MAIN TAXI RANK (Origin), APEX-INDUSTRIES TAXI RANK (Destination) -GPEMMBTA0130(1000J11000P500051009)FROM DAVEYTON TAXI RANK LOAD, TURN RIGHT INTO EISELEN STREET, PROCEED STRAIGHT INTO HEALD STREET, PROCEED STRAIGHT INTO DAVEYTON ROAD, TURN LEFT INTO MAIN REEF ROAD, TURN RIGHT INTO APEX ROAD DROP OFF AND LOAD, TURN LEFT INTO DE TROIT ROAD, TURN RIGHT INTO APEX STREET, IN APEX INDUSTRIES DROP OFF AND LOAD AND RETURN BACK SAME ROUTE TO DAVEYTON TAXI RANK.
- 7.1.1.2 BENONI STATION TAXI RANK (Origin), BARCELONA TAXI RANK (Destination) -GPEMMBTA0127(1000P81000PM10051005)FROM BENONI STATION TAXI RANK LOAD,TURN LEFT INTO LURTON ROAD,TURN LEFT INTO LIVERPOOL ROAD,TURN RIGHT INTO HAPUR AVENUE,TURN LEFT INTO BUNYAN STREET,TURN RIGHT INTO N12, OFF-RAMP AND TURN LEFT INTO PUTFONTEIN ROAD DROP OFF AND LOAD,TURN LEFT INTO R51 DROP OFF AND LOAD,PROCEED STRAIGHT INTO DURANT ROAD DROP OFF AND LOAD,PROCEED STRAIGHT INTO MORGAN TEBATABA ROAD DROP OFF AND LOAD,PROCEED STRAIGHT INTO BARCELONA TAXI RANK DROP OFF AND LOAD AND RETURN BACK SAME ROUTE TO BENONI STATION TAXI RANK,
- 7.1.1.2 BENONI STATION TAXI RANK (Origin), KEMPTON PARK STATION TAXI RANK (Destination) -

GPEMMBTA0128(1000J41000P800051006)FROM BENONI STATION TAXI RANK LOAD.TURN LEFT INTO LURTON ROAD, TURN LEFT INTO LIVERPOOL ROAD, TURN RIGHT INTO HAPUR AVENUE, TURN LEFT INTO BUNYAN STREET , PROCEED STRAIGHT INTO GREAT NORTH ROAD, POMONA M32, TURN LEFT INTO ALBERTROSS ROAD, TURN RIGHT INTO LANGHOVEN STREET, TURN LEFT INTO CENTRAL AVENUE, TURN LEFT INTO PRETORIA ROAD, TURN RIGHT INTO KEPMTON PARK STATION TAXI RANK DROP OFF AND LOAD AND RETURN BACK SAME ROUTE TO BENONI STATION TAXI RANK.

- 7.1.1.2 LAS VEGAS TAXI RANK (ETWATWA) (Origin), ATLASVILLE TAXI RANK (Destination) -GPEMMBTA0126(1000PE1205LI00051004)FROM LASVEGAS TAXI RANK(ETWATWA) LOAD, TURN LEFT INTO EISELEN STREET, TURN RIGHT INTO MADIKIZELA STREET, TURN RIGHT INTO HOLLFONTEIN ROAD, TURN RIGHT INTO N12, OFF RAMP AND TURN RIGHT INTO ATLAS ROAD DROP OFF AND LOAD, TURN RIGHT INTO FINCH ROAD, TURN LEFT INTO FINCH ROAD DROP OFF AND LOAD AND RETURN BACK SAME ROUTE TO ETWATWA TAXI RANK (ETWATWA).
- 7.1.1.2 DAVEYTON CENTRAL TAXI RANK (Origin), ATLASVILLE TAXI RANK (Destination) -GPEMMBTA0125(1000P81205LI00051002)FROM DAVEYTON CENTRAL TAXI RANK LOAD, PROCEED STRAIGHT INTO TURTON STREET, PROCEED STRAIGHT AND JOIN LURRIE ROAD, TURN LEFT INTO KERK STREET, TURN LEFT INTO R51 PAUL KRUGER ROAD, DROP OFF AND LOAD, TURN RIGHT INTO BEDFONTEIN ROAD DROP OFF AND LOAD TURN RIGHT INTO N12 OFF RAMP AND TURN RIGHT INTO ATLAS ROAD DROP OFF AND LOAD ALONG THE ROUTE, TURN RIGHT INTO FINCH ROAD, TURN LEFT INTO ATLAS TAXI RANK DROP OFF AND LOAD AND RETURN BACK SAME ROUTE TO DAVEYTON CENTRAL TAXI RANK.
- 7.1.1.2 LAS VEGAS TAXI RANK (ETWATWA) (Origin), SPRINGS STATION MAIN TAXI RANK (Destination) -GPEMMBTA0124(1000PE1000OS00051000)FROM LASVEGAS TAXI RANK (ETHWATHWA) LOAD TURN LEFT INTO EISELEN STREET, TURN RIGHT INTO R555, PROCEED STRAIGHT INTO PANSY STREET, PROCEED STRAIGHT INTO MAIN WELGEDACHT DROP OFF AND LOAD, TURN LEFT INTO R29 SPRINGS ROAD DROP OFF AND LOAD TURN RIGHT INTO SECOND STREET DROP OFF AND LOAD PROCEED STRAIGHT INTO SPRINGS STATION TAXI RANK DROP OFF AND LOAD AND RETURN BACK SAME ROUTE TO LASVEGAS TAXI RANK(ETHWATHWA) .
- 7.1.1.3 DUNSWART STATION TAXI RANK (Origin), ATLAS TAXI RANK (Destination) -GPEMMBTA0123(1000P81000J400050998)FROM DUNSWART STATION TAXI RANK LOAD, TURN LEFT INTO COMMISIONER STREET, TURN RIGHT INTO MAIN REEF ROAD, TURN LEFT INTO EDWARD STREET DROP OFF AND LOAD, TURN RIGHT INTO SUNNYSIDE STREET DROP OFF AND LOAD, TURN RIGHT INTO LAKEFIELD ROAD DROP OFF AND LOAD, PROCEED STRAIGHT INTO MAIN REEF ROAD DROP OFF AND LOAD, TURN LEFT INTO FUELED STREET DROP OFF AND LOAD, PROCEED STRAIGHT INTO MERCURY STREET DROP OFF AND LOAD, PROCEED STRAIGHT INTO ATLAS TAXI RANK DROP OFF AND LOAD AND RETURN BACK SAME ROUTE TO DUNSWART STATION TAXI RANK.
- 7.1.1.3 BENONI STATION TAXI RANK (Origin), OAKMOOR A (OAKMOOR STATION) (Destination) -GPEMMBTA0121(1000P11000J000050997)FROM BENONI STATION TAXI RANK LOAD, TURN LEFT INTO LURTON ROAD.TURN LEFT INTO LIVERPOOL ROAD. TURN RIGHT INTO HARPUR AVENUE.TURN LEFT INTO BUNYAN STREET, PROCEED STRAIGHT INTO GREAT NORTH ROAD, TURN RIGHT INTO HIGH ROAD, PROCEED STRAIGHT INTO R23, TURN RIGHT INTO WORTHS STREET, TURN LEFT INTO OAKMORE STATION TAXI RANK DROP OFF AND LOAD AND RETURN BACK SAME ROUTE TO BENONI STATION TAXI RANK.
- 7.1.1.3 DAVEYTON MAIN TAXI RANK (Origin), MAMELODI DENNEBOOM TAXI RANK (Destination) -GPEMMBTA0136(1000P81000PM10051299)FROM DAVEYTON MAIN TAXI RANK LOAD TURN LEFT INTO EISELEN STREET, TURN LEFT INTO TURTON STREET PROCEED STRAIGHT AND JOIN LURRIE ROAD, TURN RIGHT INTO KERK STREET, TURN LEFT INTO GELDENHUIS ROAD, TURN RIGHT INTO R25 BAPSFONTEIN ROAD, TURN LEFT INTO WAPADRAND LYNWOOD ROAD, PROCEED STRAIGHT INTO SIMON VERMOOD ROAD, TURN RIGHT INTO WATLOO ROAD TURN RIGHT INTO TSAMAYA ROAD, TURN RIGHT INTO MAMELODI DENNEBOOM TAXI RANK DROP 0FF AND LOAD AND RETURN BACK SAME TO DAVEYTON MAIN TAXI RANK.
- 7.1.1.3 ETWATWA WEST TAXI RANK (Origin), BENONI TRAFFIC CIRCLE CORNER OF LIVERPOOL, BIRNMINGHAM & READING STREET (Destination) - GPEMMBTA0116A2(1001JI1000XP00051289)FROM BARCELONA TAXI RANK LOAD.PROCEED STRAIGHT INTO ETWATWA WEST TAXI RANK LOAD.PROCEED STRAIGHT INTO KOPIE MOTEBANG AVENUE, TURN RIGHT INTO HOLLFONTEIN ROAD, TURN RIGHT INTO N12, OFF RAMP INTO SNAKE ROAD, TURN RIGHT INTO NEW MODDER ROAD, PROCEED STRAIGHT AND JOIN AMPHILL ROAD DROP OFF AND LOAD, TURN LEFT INTO KIMBOLTON ROAD DROP OFF AND LOAD, PROCEED STRAIGHT AND JOIN LIVERPOOL ROAD TURN RIGHT INTO LURTON ROAD DROP OFF AND LOAD TURN LEFT INTO BIRMINGHAM ROAD DROP OFF AND LOAD, PROCEED STRAIGHT INTO TRAFFIC CIRCLE AT BIRMINGHAM, LIVERPOOL AND READING STREET DROP OFF AND LOAD AND RETURN BACK SAME ROUTE TO ETWATWA WEST TAXI RANK.
- 7.1.1.3 LAS VEGAS TAXI RANK (ETWATWA) (Origin), ATLAS TAXI RANK (Destination) -GPEMMBTA0135(1000PE1205LI00051298) FROM LASVEGAS TAXI RANK(ETWATWA) LOAD, TURN LEFT INTO EISELEN STREET, TURN RIGHT INTO MADIKIZELA STREET, TURN RIGHT INTO HOLLFONTEIN ROAD, TURN RIGHT INTO N12, OFF RAMP AND TURN RIGHT INTO ATLAS ROAD DROP OFF AND LOAD, TURN RIGHT INTO

FINCH ROAD, TURN LEFT INTO FINCH ROADAT ATLAS TAXI RANK DROP OFF AND LOAD AND RETURN BACK SAME ROUTE TO LASVEGAS TAXI RANK(ETWATWA).

- 7.1.1.3 LAKESIDE TAXI RANK (Lake Side Mall) (Origin), FOURWAY STOP BP GARAGE TEMPORARY ALLOCATED TAXI RANK (BAPSFONTEIN) (Destination) - GPEMMBTA0110(1000P21000P800051282)FROM BENONI LAKESIDE TAXI RANK LOAD, TURN RIGHT INTO VOORTREKKER STREET, PROCEED AND JOIN SEVENTH STREET, TURN RIGHT INTO FIFTH STREET, TURN LEFT INTO PRETORIA ROAD, PROCEED STRAIGHT INTO BAPSFONTEIN FOURWAY STOP BP GARAGE TEMPORARY ALLOCATED TAXI RANK DROP OFF AND LOAD AND RETURN BACK SAME ROUTE TO BENONI LAKESIDE TAXI RANK.
- 7.1.1.3 ETWATWA WEST TAXI RANK (Origin), BENONI TRAFFIC CIRCLE CORNER OF LIVERPOOL, BIRNMINGHAM & READING STREET (Destination) GPEMMBTA0116A1(1001JI1000XP00051288)FROM BARCELONA TAXI RANK LOAD,PROCEED STRAIGHT INTO ETWATWA WEST TAXI RANK LOAD,PROCEED STRAIGHT INTO KOPIE MOTEBANG AVENUE,TURN RIGHT INTO HOLLFONTEIN ROAD,TURN RIGHT INTO N12,OFF RAMP INTO TOM JONES,TURN RIGHT INTO HARPUR STREET DROP OFF AND LOAD,TURN LEFT INTO LIVERPOOL STREET DROP OFF AND LOAD ,TURN LEFT INTO BIRMINGHAM ROAD DROP OFF AND LOAD,PROCEED STRAIGHT INTO BIRMINGHAM ROAD DROP OFF AND LOAD,PROCEED STRAIGHT INTO AND READING STREET DROP OFF AND LOAD AND RETURN BACK SAME ROUTE TO ETWATWA WEST TAXI RANK.
- 7.1.1.3 DAVEYTON CENTRAL TAXI RANK (Origin), FARAMEYER HOSPITAL ROAD TAXI RANK (Destination) -GPEMMBTA0108(1000P81000KP00051280)FROM DAVEYTON CENTRAL TAXI RANK LOAD, PROCEED STRAIGHT INTO TURTON STREET, PROCEED STRAIGHT AND JOIN LURRIE ROAD, TURN LEFT INTO KERK STREET, PROCEED STRAIGHT INTO KINGSWAY ROAD, TURN RIGHT INTO PUTFONTEIN, PROCEED STRAIGHT INTO N12, TURN LEFT INTO TOM JONES STREET, TURN RIGHT INTO GREAT NORTH ROAD, TURN LEFT INTO MAIN ROAD, TURN RIGHT INTO BAILEY ROAD, PROCEED STRAIGHT AND JOIN MERCURY STREET, TURN RIGHT INTO SOUTHY STREET, PROCEED STRAIGHT INTO KEI STREET, PROCEED STRAIGHT INTO HOSPITAL ROAD TURN LEFT INTO HOSPITAL TAXI RANK DROP OFF AND LOAD AND RETURN BACK SAME ROUTE TO DAVEYTON CENTRAL TAXI RANK.
- 7.1.1.3 LAKESIDE TAXI RANK (Lake Side Mall) (Origin), NORTHMEAD TAXI RANK (Destination) -GPEMMBTA0109(1000P21000J400051281)FROM BENONI LAKESIDE TAXI RANK LOAD, PROCEED STRAIGHT INTO KEMPSTON STREET, TURN RIGHT INTO VOORTREKKER STREET, PROCEED STRAIGHT AND JOIN SEVENTH STREET, TURN RIGHT INTO WEBB STREET, PROCEED STRAIGHT AND JOIN HANNEKOM STREET, TURN LEFT INTO OAK STREET, PROCEED STRAIGHT AND JOIN BENONI ROAD, TURN RIGHT INTO QUEENSBERRY STREET DROP OFF AND LOAD, TURN LEFT AND TURN RIGHT INTO HIGH ROAD ,PROCEED STRAIGHT INTO GREAT NORTH ROAD DROP OFF AND LOAD, TURN RIGHT INTO BAILEY STREET DROP OFF AND LOAD, PROCEED STRAIGHT INTO STOCKROSS STREET, PROCEED STRAIGHT INTO SOUTHY STREET DROP OFF AND LOAD, PROCEED STRAIGHT INTO MAIN ROAD ,PROCEED STRAIGHT INTO NORTHMEAD TAXI RANK DROP OFF AND LOAD AND RETURN BACK SAME ROUTE BACK TO BENONI LAKESIDE TAXI RANK.
- 7.1.1.3 ETWATWA EAST LASVEGAS TAXI RANK (Origin), DUNSWART STATION TAXI RANK (Destination) -GPEMMBTA0107(1001JI1000J200051278)FROM ETWATWA EAST LASVEGAS TAXI RANK LOAD,PROCEED STRAIGHT INTO EISELEN STREET,TURN RIGHT INTO MADIKIZELA STREET,PROCEED STRAIGHT AND TURN RIGHT INTO HOLLFONTEIN ROAD,TURN RIGHT INTO N12,OFF RAMP INTO ATLAS ROAD,TURN RIGHT INTO COMMISIONER STREET,PROCEED STRAIGHT INTO DUNSWARD STATION TAXI RANK DROP OFF AND LOAD AND RETURN BACK SAME ROUTE TO THWATHWA EAST LASVEGAS TAXI RANK.
- 7.1.1.4 ETWATWA WEST TAXI RANK (Origin), DUNSWART STATION TAXI RANK (Destination) -GPEMMBTA0107A1(1001JI1000J300051279)FROM BARCELONA TAXI RANK LOAD,PROCEED STRAIGHT INTO TWATWA WEST TAXI RANK LOAD,PROCEED STRAIGHT INTO KOPIE MOTEBANG AVENUE,TURN RIGHT INTO HOLLFONTEIN ROAD,TURN RIGHT INTO N12,OFF RAMP INTO ATLAS ROAD, TURN RIGHT INTO COMMISIONER STREET,PROCEED STRAIGHT INTO DUNSWARD STATION TAXI RANK DROP OFF AND LOAD AND RETURN BACK SAME ROUTE TO TWATWA WEST TAXI RANK.
- 7.1.1.4 ETWATWA EAST LASVEGAS TAXI RANK (Origin), HOSPITAL ROAD TAXI RANK (NORTHMEAD) (Destination) -GPEMMBTA0106(1001JI1000KP00051276)FROM ETWATWA EAST LASVEGAS TAXI RANK LOAD,PROCEED STRAIGHT INTO EISELEN STREET, TURN RIGHT INTO MADIKIZELA STREET,TURN RIGHT INTO HOLLFONTEIN ROAD TURN RIGHT INTO N12,OFF RAMP INTO SNAKE ROAD ,TURN RIGHT INTO PRETORIA ROAD,TURN LEFT INTO 11TH STREET,TURN RIGHT INTO O'LLERYMEIL STREET DROP- OFF AND LOAD,PROCEED STRAIGHT INTO STOCKROS STREET,DROP OFF AND LOAD,PROCEED STRAIGHT INTO HANNEKOM STREET DROP OFF AND LOAD ALONG THE ROUTE,PROCEED STRAIGHT INTO OAKS STREET DROP OFF AND LOAD ALONG THE ROUTE,PROCEED STRAIGHT INTO GREAT NORTH ROAD DROP OFF ALONG THE ROUTE,PROCEED STRAIGHT INTO HOSPITAL ROAD DROP OFF,PROCEED STRAIGHT INTO WEBB STREET DROP OFF,PROCEED STRAIGHT INTO HOSPITAL ROAD TAXI RANK DROP OFF AND LOAD AND RETURN BACK SAME ROUTE TO ETWATWA EAST LASVEGAS TAXI RANK.
- 7.1.1.4 ETWATWA WEST TAXI RANK (Origin), HOSPITAL ROAD TAXI RANK (NORTHMEAD) (Destination) -GPEMMBTA0106A1(1001JI1000KP00051277)FROM BARCELONA TAXI RANK LOAD, PROCEED STRAIGHT INTO

ETWATWA WEST TAXI RANK LOAD, PROCEED STRAIGHT INTO KOPIE MOTEBANG AVENUE, TURN RIGHT INTO HOLLFONTEIN ROAD, TURN RIGHT INTO N12, OFF RAMP INTO SNAKE ROAD, TURN RIGHT INTO PRETORIA ROAD, TURN LEFT INTO 11TH STREET, TURN RIGHT INTO O'LLERYMEIL STREET DROP- OFF AND LOAD, PROCEED STRAIGHT INTO STOCKROS STREET, DROP OFF AND LOAD, PROCEED STRAIGHT INTO OAKS STREET DROP OFF AND LOAD ALONG THE ROUTE, PROCEED STRAIGHT INTO OAKS STREET DROP OFF AND LOAD ALONG THE ROUTE, PROCEED STRAIGHT INTO OFF AND LOAD DROP OFF AND LOAD ALONG THE ROUTE, PROCEED STRAIGHT INTO WEBB STREET DROP OFF, PROCEED STRAIGHT INTO HOSPITAL ROAD DROP OFF, AND LOAD AND RETURN BACK SAME ROUTE TO ETWATWA WEST TAXI RANK.

- 7.1.1.4 BENONI STATION TAXI RANK (Origin), Kwamhlanga (Kwamahlanga) (Destination) -GPEMM(BTALD)0101(1000P18201D610198778)FROM BENONI STATION TAXI RANK LOAD, PROCEED STRAIGHT INTO LUTON ROAD, TURN LEFT INTO LIVERPOOL ROAD, TURN RIGHT INTO HARPUR AVENUE, TURN RIGHT INTO VOORTREKKER STREET, TURN LEFT INTO RANGEVIEW ROAD, PROCEED STRAIGHT AND JOIN SNAKE ROAD, PROCEED STRAIGHT AND JOIN PRETORIA ROAD, PROCEED STRAIGHT AND JOIN R25, BAPSFONTEIN ROAD, TURN LEFT INTO R568, PROCEED STRAIGHT INTO EKANGALA DROP OFF ALONG THE ROUTE, PROCEED STRAIGHT INTO KWAMHLANGA DROP OFF ALONG THE ROUTE, PROCEED STRAIGHT AND TURN RIGHT INTO KWA MHLANGA TAXI RANK DROP OFF AND LOAD AND RETURN BACK SAME ROUTE TO BENONI STATION TAXI RANK.
- 7.1.1.4 BENONI STATION TAXI RANK (Origin), Polokwane Indian Centre Taxi rank (Destination) -GPEMM(BTA-LD)0137(1000P150023G10198710)BENONI STATION TAXI RANK TO POLOKWANE TAXI RANK FROM BENONI STATION TAXI RANK LOAD,TURN RIGHT INTO LUTON ROAD,TURN LEFT INTO LIVERPOOL STREET,TURN RIGHT INTO HARPUR STREET,TURN LEFT INTO BUNYAN STREET,PROCEED STRAIGHT AND JOIN GREAT NORTH,TURN RIGHT INTO HIGH ROAD,PROCEED STRAIGHT AND JOIN R23,TURN RIGHT INTO R21,OFF RAMP INTO NI NORTH,TURN LEFT INTO R101,PROCEED STRAIGHT AND PASS NABOOMSPRUIT,POTGIETERRUS,PROCEED STRAIGHT WITH R101, PROCEED STRAIGHT INTO POLOKWANE TOWNLANDS,TURN RIGHT INTO POLOKWANE TAXI RANK DROP OFF AND LOAD AND RETURN BACK SAME ROUTE TO BENONI STATION TAXI RANK.
- 7.1.1.4 Benoni Taxi Rank (Origin), Leporogong(Lebowakgomo) (Lepelle-Nkumpi Rural) (Destination) -GPEMM(BTALD)0138B(1000XP520ALB10198777)FROM BENONI STATION TAXI RANK LOAD,ITURN LEFT INTO LUTON ROAD,TURN LEFT INTO LIVERPOOL ROAD, TURN RIGHT INTO HAPUR AVENUE,TURN LEFT INTO BUNYAN STREET,PROCEED STRAIGHT AND JOIN GREAT NORTH, TURN RIGHT INTO HIGH ROAD,TURN RIGHT INTO R21,OFF-RAMP AND TURN RIGHT INTO N1, OFF-RAMP AND TURN RIGHT INTO SETTLERS, PROCEED STRAIGHT AND PASS ROADTAN, ZEBEDIELA, GROOTHOEK, TURN RIGHT TO LEBOWA-KGOMO, HABAKUK CHIKOANE TAXI RANK DROP OFF AND LOAD AND RETURN BACK SAME ROUTE TO BENONI STATION TAXI RANK.
- 7.1.1.4 DAVEYTON CENTRAL TAXI RANK (Origin), ETWATWA EAST LASVEGAS TAXI RANK (Destination) -GPEMMBTA0158(1000P61001JI00051307)FROM DAVEYTON MAIN TAXI RANK LOAD, TURN LEFT INTO EISELEN STREET,TURN RIGHT INTO EISELEN STREET,TURN LEFT INTO KOPPIE MOTIBANG STREET DROP OFF AND LOAD,PROCEED STRAIGHT INTO LONDON CITY STREET DROP OFF AND LOAD,TURN LEFT INTO NGUNGUNYANE STREET DROP OFF AND LOD,TURN RIGHT ITO EMPILWENI STREET DROP OFF AND LOAD,PROCEED STRAIGHT INTO STATION STREET DROP OFF AND LOAD,TURN LEFT INTO BROP OFF AND LOAD,TURN LEFT INTO CHRIS HANI DRIVE DROP OFF AND LOAD, TURN RIGHT INTO MADIKIZELA ROAD DROP OFF AND LOAD,TURN RIGHT INTO GUINEA FOUL STREET DROP OFF AND LOAD,PROCEED STRAIGHT INTO MAIN STREET DROP OFF AND LOAD,TURN LEFT INTO EISELEN STREET DROP OFF AND LOAD,TURN RIGHT INTO BIN RIGHT INTO GUINEA FOUL STREET DROP OFF AND LOAD,PROCEED STRAIGHT INTO MAIN STREET DROP OFF AND LOAD,TURN LEFT INTO EISELEN STREET DROP OFF AND LOAD TURN RIGHT INTO ETWATWA EAST (LASVEGAS) TAXI RANK DROP OFF AND LOAD AND RETURN BACK SAME ROUTE TO DAVEYTON MAIN TAXI RANK.
- 7.1.1.4 BARCELONA TAXI RANK (Origin), RYNFIELD TEMPORARY ALLOCATED TAXI RANK (Destination) -GPEMMBTA0155(1000PD1203E900051305)FROM BARCELONA TAXI RANK LOAD,PROCEED STRAIGHT INTO MORGAN MTEBATEBA ROAD,PROCEED STRAIGHT INTO DURANT ROAD, PROCEED STRAIGHT INTO SPRINGS ROAD DROP OFF AND LOAD,TURN LEFT INTO PRETORIA ROAD DROP OFF AND LOAD,PROCEED STRAIGHT INTO HASSIE PARK IN RYNFIELD DROP OFF AND LOAD AND RETURN BACK SAME ROUTE TO BARCELONA TAXI RANK.
- 7.1.1.4 DAVEYTON MAIN TAXI RANK (Origin), PRETORIA LONG DISTANCE TAX RANK (Destination) -GPEMMBTA0156(1000P81001FJ10051306)FROM DAVEYTON TAXI RANK LOAD,PROCEED STRAIGHT INTO EISELEN STREET,TURN LEFT INTO TURTON STREET,PROCEED STRAIGHT INTO LURRIE ROAD,TURN RIGHT INTO KERK STREET,TURN LEFT INTO GELDENHUIS STREET R32,PROCEED STRAIGHT INTO BIRCH ROAD,PROCEED STRAIGHT AND JOIN ELMA ROAD,PROCEED STRAIGHT AND JOIN THIRD STREET,TURN RIGHT INTO R23,TURN RIGHT INTO R21,PROCEED STRAIGHT INTO MANDELA DRIVE,TURN LEFT INTO BOSMAN STREET,PROCEED STRAIGHT INTO PRETORIA LONG DISTANCE TAXI RANK DROP OFF AND LOAD,AND RETURN BACK SAME ROUTE TO DAVEYTON TAXI RANK.

7.1.1.4 MAHAMBA TAXI RANK (Origin), KINGSWAY TAXI RANK (Destination) -

GPEMMBTA0154(1000BX1000P500051304)FROM APEX INDUSTRIAL TEMPORARY ALLOCATED TAXI RANK LOAD, PROCEED STRAIGHT INTO APEX STREET, TURN RIGHT INTO DE TROIT ROAD, PROCEED STRAIGHT INTO APEX ROAD, TURN LEFT INTO MAIN REEF ROAD, TURN RIGHT INTO R29, TURN LEFT INTO R51 DROP OFF AND LOAD, TURN LEFT INTO KINGSWAY TAXI RANK DROP OFF AND LOAD AND RETURN BACK SAME ROUTE TO APEX INDUSTRIAL TEMPORARY ALLOCATED TAXI RANK.,

- 7.1.1.5 ACTONVILLE CIRCLE TAXI RANK (Origin), KINGSWAY TAXI RANK (Destination) -GPEMMBTA0153(1000BW1000P500051303)FROM ACTONVILLE CIRCLE TAXI RANK LOAD, PROCEED STRAIGHT INTO READING ROAD TURN LEFT INTO LANCASTER ROAD TURN LEFT INTO R23 TURN RTGHT INTO MAIN REEF ROAD, TURN LOEFT INTO R29, TURN LEFT INTO R51, DROP OFF AND LOAD, TURN LEFT INTO KINGSWAY TAXI RANK DROP OFF AND LOAD AND RETURN BACK SAME ROUTE TO ACTONVILLE CIRCLE TAXI RANK.
- 7.1.1.5 DUNSWART STATION TAXI RANK (Origin), KINGSWAY TAXI RANK (Destination) -GPEMMBTA0151(1000J31000P500051302)FROM DUNSWART STATION TAXI RANK LOAD, TURN LEFT INTO LINCOLN STREET, TURN RIGHT INTO BENLEY STREET, TURN LEFT INTO READING ROAD, TURN LEFT INTO LANCASTER STREET, TURN LEFT INTO R23, TURN RIGHT INTO MAIN REEF ROAD, TURN LEFT INTO R29, TURN LEFT INTO R51, DROP OFF AND LOAD, TURN LEFT INTO KINGSWAY TAXI RANK DROP OFF LOAD AND RETURN BACK SAME ROUTE TO DUNSWART STATION TAXI RANK.
- 7.1.1.5 DAVEYTON MAIN TAXI RANK (Origin), SPRINGS STATION MAIN TAXI RANK (Destination) -GPEMMBTA0142(1000P81000OS00051301)FROM DAVEYTON STATION TAXI RANK LOAD TURN RIGHT INTO EISELEN STREET, PROCEED STRAIGHT INTO HEALD ROAD, TURN RIGHT INTO KINGSWAY ROAD, TURN LEFT INTO R51 PAUL KRUGER ROAD, TURN LEFT INTO FOURTH AVENUE DROP OFF AND LOAD, TURN RIGHT INTO FIRST AVENUE DROP OFF AND LOAD, TURN LEFT INTO FIRST STREET DROP OFF AND LOAD, PROCEED STRAIGHT INTO SPRINGS STATION TAXI RANK DROP OFF AND LOAD AND RETURN BACK SAME ROUTE TO DAVEYTON MAIN TAXI RANK.
- 7.1.1.5 NORTHMEAD MALL TAXI RANK (Origin), DAVEYTON MAIN TAXI RANK (Destination) -GPEMMBTA0139(1000J41000P800051300)FROM NORTHMEAD MALL TAXI RANK LOAD. PROCEED STRAIGHT INTO SECOND STREET, TURN LEFT INTO FIFTH STREET, TURN RIGHT INTO SNAKE ROAD, TURN LEFT INTO N12, OFF-RAMP AND TURN LEFT INTO R51 PAUL KRUGER ROAD, TURN RIGHT INTO KINGSWAY ROAD, TURN LEFT INTO HEALD ROAD DROP OFF AND LOAD, TURN LEFT INTO PASWANE STREET DROP OFF AND LOAD, TURN LEFT INTO NGOMANE STREET DROP OFF AND LOAD, TURN RIGHT INTO SEHOKO STREET DROP OFF AND LOAD, PROCEED STRAIGHT INTO SIGALO STREET DROP OFF AND LOAD ALONG THE ROUTE, PROCEED STRAIGHT INTO TONGA STREET DROP OFF ALONG THE ROUTE , PROCEED STRAIGHT INTO RAMZA STREET DROP OFF AND LOAD ALONG THE ROUTE, PROCEED STRAIGHT INTO DUNGENI STREET DROP OFF AND LOAD ALONG THE ROUTE, TURN RIGHT INTO GUMEDE STREETDROP OFF AND LOAD ALONG THE ROUTE, PROCEED STRAIGHT INTO TURTON STREET DROP OFF AND LOAD, PROCEED STRAIGHT INTO MOCKE STREET DROP OFF AND LOAD ALONG THE ROUTE, PROCEED STRAIGHT INTO EISELEN STREET DROP OFF AND LOAD, TURN RIGHT INTO SEYISO STREET DROP OFF AND LOAD, TURN RIGHT INTO MOLOKO STREET DROP OFF AND LOAD, TURN RIGHT INTO INAMA STREET DROP OFF AND LOAD, TURN LEFT INTO EISELEN STREET DROP OFF AND LOAD ALONG THE ROUTE, PROCEED STRAIGHT INTO DAVEYTON MAIN TAXI RANK DROP OFF AND LOAD AND RETURN BACK SAME ROUTE TO NORTHMEAD MALL TAXI RANK.
- 7.1.1.5 BENONI STATION TAXI RANK (Origin), Groblersdal (Groblersdal) (Destination) -GPEMM(BTALD)0169(1000P15201NM10198865)FROM BENONI STATION TAXI RANK LOAD, TURN LEFT INTO LUTON ROAD TURN LEFT INTO LIVERPOOL ROAD, TURN RIGHT INTO HARPUR AVENUE, TURN RIGHT INTO VOORTREKKER STREET, TURN LEFT INTO R23, PROCEED STRAIGHT AND JOIN SNAKE ROAD, PROCEED STRAIGHT AND JOIN PRETORIA ROAD R25 (BAPSFONTEIN), PROCEED STRAIGHT AND PASS BRONKHORSPRUIT, PAS VERENA, PROCEED STRAIGHT AND PAASS DENNILTON. TURNRIGHTITNO R25, PROCEED STRAIGHT AND JOIN VAN RIEBEECK STREET, TURN RIGHT INTO VOORTREKKER STREET, TURN LEFT INTO KLIP STREET INTO GROBLERSDAL TAXI RANK DROP OFF AND LOAD AND RETURN BACK SAME ROUTE TO BENONI STATION TAXI RANK.
- 7.1.1.5 DUNSWART STATION TAXI RANK (Origin), SIYABUSWA TAXI RANK (Destination) -GPEMM(BTALD)0166(1001JS10024O10198864)FROM DUNSWART STATION TAXI RANK LOAD, TURN LEFT COMMISSIONER STREET, TURN RIGHT INTO MAIN REEF ROAD PROCEED STRAIGHT AND JOIN PRINCESS AVENUE, PROCEED STRAIGHT AND JOIN NEW MODDER ROAD, TURN LEFT INTO SNAKE ROAD, PROCEED STRAIGHT AND JOIN PRETORIA ROAD, PROCEED STRAIGHT AND JOIN BAPSFONTAIN R25, TURN LEFT INTO EKANDUSTRIA R568, PROCEED STRAIGHT AND PASS KWA-MHLANGA, PROCEED STRAIGHT AND PASS VAALBANK TURN RIGHT INTO MAPHOHLA INTO SIYABUSWA TAXI RANK DROP OFF AND LOAD AND RETURN BACK SAME ROUTE TO DUNSWART STATION TAXI RANK.
- 7.1.1.5 BENONI STATION TAXI RANK (Origin), Piet Retief (Piet Retief) (Destination) -GPEMM(BTALD)0141(1000P182011410198861)FROM BENONI STATION TAXI RANK LOAD, TURN LEFT INTO LUTON ROAD, TURN RIGHT INTO LIVERPOOL ROAD, TURN LEFT INTO LANCASTER ROAD, TURN LEFT INTO

R23,TURN RIGHT INTO MAIN REEF ROAD, TURN RIGHT INTO R51,TURN LEFT INTO FOURTH STREET,TURN LEFT INTO R29,ERMELO ROAD,PROCEED STRAIGHT AND PASS BETHAL N17,PROCEED STRAIGHT INTO ERMELLO R29,PROCEED STRAIGHT AND TURN RIGHT INTO PIET RETIEF, TURN RIGHT INTO VOORTREKKER STREET INTO PIET RETIEF TAXI RANK DROP OFF AND LOAD AND RETURN BACK SAME ROUTE TO BENONI STATION TAXI RANK.

- 7.1.1.5 DUNSWART STATION TAXI RANK (Origin), Dennilton (Greater Groblersdal Rural) (Destination) -GPEMM(BTALD)0145(1001JS5200UX10198863)FROM DUNSWART STATION TAXI RANK LOAD, TURN LEFT INTO COMMISIONER STREET,TURN RIGHT INTO MAIN REEF,PROCEED STRAIGHT INTO PRINCESS, PROCEED STRAIGHT AND JOIN NEW MODDER ROAD,TURN LEFT INTO SNAKE ROAD,INTO PRETORIA ROAD, PROCEED STRAIGHT INTO R25 (BAPSFONTEIN),PROCEED STRAIGHT AND PASS BRONKHORSTPRUIT,PROCEED STRAIGHT AND PASS VERENA DROP OFF ALONG THE ROUTE,PROCEED STRAIGHT INTO DENNILTON, TURN RIGHT INTO DENNILTON TAXI RANK DROP OFF AND LOAD AND RETURN SAME ROUTE TO DUNSWART STATION AXI RANK.
- 7.1.1.5 Daveyton Central (Daveyton Central) (Origin), Umtata Main Rank (Destination) -GPEMM(BTALD)0120(1000P830014B10198779)FROM DAVEYTON CBD TAXI RANK LOAD, TURN RIGHT INTO EISELEN STREET, PROCEED STRAIGHT INTO HEALD STREET, TURN RIGHT INTO KINGSWAY ROAD, TURN LEFT INTO PAUL KRUGER ROAD R51, TURN RIGHT INTO N12, TURN LEFT INTO N1, TURN RIGHT INTO 12, PROCEED STRAIGHT AND PASS THE FOLLOWING TOWNS SASOL, KROONSTAD, VENTERSBURG, WYNBURG, BLOEMFONTEIN, RIEDERSBURG, SMITHFIELD, ROUXVILLE, PROCEED STRAIGHT INTO ALIWAL NORTH, DROP OFF, PROCEED STRAIGHT INTO JAMESTOWN DROP OFF, PROCEED STRAIGHT INTO DODRECHT DROP OFF, PROCEED STRAIGHT INTO INDWE DROP OFF, PROCEED STRAIGHT INTO ELLIOT DROP OFF, PROCEED STRAIGHT INTO CALA DROP OFF, PROCEED STRAIGHT INTO ENGCOBO, DROP OFF, PROCEED STRAIGHT INTO UMTATA EAGLES TEMPORARY ALLOCATED TAXI RANK, DROP OFF AND LOD AND RETURN BACK SAME ROUTE TO DAVEYTON CBD TAXI RANK.
- 7.1.1.5 Daveyton Central (Daveyton Central) (Origin), Umtata Main Rank (Destination) -GPEMM(BTALD)0120A1(1000P830014B10198780)FROM DAVEYTON CBD TAXI RANK LOAD, TURN RIGHT INTO EISELEN STREET, PROCEED STRAIGHT INTO HEADLD STREET, TURN RIGHT INTO KINGSWAY ROAD, TURN LEFT INTO PAUL KRUGER ROAD R51, TURN RIGHT INTO N12, PROCEED STRAIGHT AND PASS HEIDELBURG, VILLIERS, WARDEN, HARRY SMITH, ESCOURT, MOOI RIVER, HOWICK, OFF RAMP INTO R99, TURN RIGHT INTO PIETERMARITZBURG, PROCEED STRAIGHT AMND PASS THE FOLLWING TOWNS RICHMOND, IXOPO, DROP OFF, PROCEED STRAIGHT AINOT UM, ZIMKHULU TAXI RANK DROP OFF, PROCEED STRAIGHT INTO KOKSTAD, DROP OFF, PROCEED STRAIGHT INTO MOUNT AYLIFF, DROP OFF, PROCEED STRAIGHT INTO MOUNT FRERE, DROP OFF, PROCEED STRAIGHT INTO QUMBU DROP OFF, PROCEED STRAIGHT INTO TSOLO DROP OFF, PROCEED STRAIGHT AND TURN RIGHT INTO MADEIRA STREET INTO EAGLES STREET TEMPORARY ALLOCATED TAXI RANK AND RETUIRN BACK SAME ROUTE TO DAVEYTTON CBD TAXI RANK.
- 7.1.1.6 Daveyton Central (Daveyton Central) (Origin), Burgersfort Taxi Rank (Destination) -GPEMM(BTALD)0147(1000P85000ZA10198850)FROM DAVEYTON CBD TAXI RANK LOAD ,TURN RIGHT INTO EISELEN STREET,PROCEED STRAIGHT AND JOIN HEALD STREET, TURN RIGHT INTO KINGSWAY STREET, TURN LEFT INTO PAUL KRUGER ROAD R51, TURN LEFT INTO N12 WITBANK, PROCEED STRAIGHT AND JOIN N4,PROCEED STRAIGHT AND PASS TOLL GATE,TURN LEFT INTO VAN DYKSDRIFT,TURN RIGHT INTO HOSPITAL ROAD,PROCEED STRAIGHT INTO CHURCH STREET,TURN RIGHT INTO COWAN NTULI STREET,TURN LEFT INTO MEYER STREET,PROCEED STRAIGHT INTO R555,PROCEED STRAIGHT AND PASS STEELPOORT, TURN RIGHT INTO R555,TURN LEFT INTO BURGESFORT TAXI RANK DROP OFF AND LOAD AND RETURN BACK SAME ROUTE TO DAVEYTON CBD TAXI RANK.
- 7.1.1.6 BENONI STATION TAXI RANK (Origin), Jane Furse Taxi rank(Ngwaritsi) (Destination) -GPEMM(BTALD)0143(1000P15000ZM10198782)FROM BENONI STATION RAXI RANK LOAD TURN LEFT INOT LUTON ROAD TURN RIGHT INTO LIVERPOOL ROAD TURN LEFT IOHARPUR STREET TURN RIGHT INO VOORTREEKEER TURN LEFT IO SNAKE ROAD PROCEED STRAIGHT ADNJOIN PRETORIA ROAD PROCEED STRAIGHT INO BAPSFONTEIN R25 PROCEED STRAIGHT INTO BRONKHORSTSPRUIT PROCEES INO DENNILTON PROCEED STRAIGHT INO GROBLESDAL PROCEED INTO STRAIGHT INO MOTETEMA PROCEED STRAIGHT INO TEFELKOP PROCEED STRAIGHT INTO MOSTERLOOS PROCEED STRAIGHT INO VLEISBOOM (MALAITA) PROCEED STRAIGHT INO NEBO PROCEED STRAIGHT INO GLENCOWIE PROCEED STRAIGHT INTO JANE FURSE TAXI RANK DROP OFF AND LOAD AND RETURN BACK SME ROUTE TO BENONI STATION TAXI RANK. KRUGER ROAD R51 TURN LEFT INTO N12 WITBANK PROCEED STRAIGHT AND JOIN N4 TURN LEFT INTO R40 WHIT RIVER DROP OFF ALONG THE ROUTE PROCEED STRAIGHT WITH R40 TO HAZYVIEW DROP OFF PROCEED STRAIGHT INO PAULIAN DROP OFF PROCEED STRAIGHT WITH R40 TO RETURN BACK SAME ROUTE TO DAVEYTON CBD TAXI RANK.
- 7.1.1.6 Daveyton Central (Daveyton Central) (Origin), Bushbuckridge (Bushbuckridge Rural) (Destination) -

GPEMM(BTALD)0144(1000P8820AMP10198781)FROM DAVEYTON CBD TAXI RANK LOAD ,TURN RIGHT INTO EISELEN STREET,PROCEED STRAIGHT AND JOIN HEALD STREET, TURN RIGHT INTO KINGSWAY STREET, TURN LEFT INTO PAUL KRUGER ROAD R51, TURN LEFT INTO N12 WITBANK, PROCEED STRAIGHT AND JOIN N4,TURN LEFT INTO R40 WHITE RIVER,DROP OFF ALONG THE ROUTE,PROCEED STRAIGHT WITH R40 TO HAZYVIEW DROP OFF,PROCEED STRAIGHT INTO PAULIAN DRO OFF,PROCEED STRAIGHT WITH R40 TO BUSHBUCKRIDGE TAXI RANK DROP OFF AND LOAD AND RETURN BACK SAME ROUTE TO DAVEYTON CBD TAXI RANK.

- 7.1.1.6 DAVEYTON CENTRAL TAXI RANK (Origin), KING WILLIAMSTOWN TAXI RANK (Destination) -GPEMM(BTALD)1121(1001JU10024Q00198871)FROM DAVEYTON CBD TAXI RANK LOAD,TURN RIGHT INTO EISELEN STREET, PROCEED STRAIGHT INTO HEADLD STREET,TURN RIGHT INTO KINGSWAY ROAD,TURN LEFT INTO PAUL KRUGER ROAD R51, TURN LEFT INTO N1, TURN RIGHT INTO 12, PROCEED STRAIGHT AND PASS THE FOLLOWING TOWNS :SASOL, KROONSTAD, VENTERSBURG,WYNBURG,BLOEMFONTEIN, RIEDERSBURG,SMITHFIELD,ROUXVILLE,PROCEED STRAIGHT INTO ALIWAL NORTH, DROP OFF,PROCEED STRAIGHT INTO JAMESTOWN DROP OFF,PROCEED STRAIGHT INTO QUEENSTOWN DROP OFF, PROCEED STRAIGHT INTO CATHCART DROP OFF,PROCEED STRAIGHT INTO STUTTERHEIM DROP OFF,PROCEED STRAIGHT AND TURN RIGHT INTO R46,PROCEED STRAIGHT INTO KING WILLIAM STOWN ,INTO KING WILLIAMSTOWN TAXI RANK DROP OFF AND LOAD AND RETURN BACK SAME ROUTE TO DAVEYTON CBD TAXI RANK .
- 7.1.1.6 BENONI STATION TAXI RANK (Origin), Vryheid Taxi Rank (Destination) -GPEMM(BTALD)1133(1000P12001A410198868)BENONI STATION TAXI RANK VRYHEID TAXI RANK FROM BENONI STATION TAXI RANK LOAD, TURN RIGHT INTO LUTON ROAD, TURN RIGHT INTO LIVERPOOL STREET, TURN LEFT INTO LANCASTER ROAD, TURN RIGHT INTO R23 HEIDELBURG ROAD, TURN LEFT INTO N3, TURN LEFT ITNO R23, PROCEED STRAIGHT INTO BALFOUR ROAD, PROCEED STRAIGHT INTO STANDERTON, TURN RIGHT INTO WALTER SISULU DRIVE, TURN LEFT INTO DR. NELSON MANDELA DRIVE, RETURN BACK TO R23, PROCEED STRAIGHT INTO DAN PIENAAR STREET IN VOLKRUST, TURN LEFT INTO JOUBERT STREET, TURN RIGHT INTO LAINGSNEK STREET, PROCEED STRAIGHT INTO N11, PROCEED STRAIGHT AND TURN RIGHT INTO ALLEN STREET IN NEW CASTLE, INTO NEWCASTLE TAXI RANK DROP OFF, TURN LEFT INTO ALLEN STREET, PROCEED STRAIGHT AND JOIN N11, PROCEED STRAIGHT AND TURN LEFT INTO R68, TURN LEFT INTO R621, PROCEED STRAIGHT INTO KARREL LANDMAN STREET, TURN LEFT INTO VICTORIA STREET, INTO DUNDEE TAXI RANK DROP OFF, PROCEED STRAIGHT INTO R34, PROCEED STRAIGHT AND PASS KNGSLEY, BLOODRIVER, PROCEED STRAIGHT INTO CHURH STREEET, TURNLEFT INTO VRYHEID TAXI RANK DROP OFF AND LOAD AND RETURN BACK SAME ROUTE TO BENONI STATION TAXI RANK.
- 7.1.1.6 DAVEYTON CENTRAL TAXI RANK (Origin), Ermelo (Ermelo) (Destination) -GPEMM(BTALD)0140(1001JU82026010198869)FROM DAVEYTON CBD TAXI RANK LOAD,TURN RIGHT INTO EISELEN STREET,PROCEED STRAIGHT AND JOIN HEALD STREET, TURN RIGHT KINGSWAY ROAD, TURN LEFT INTO PAUL KRUGER ROAD R51,TURN LEFT INTO FOURTH STREET, TURN LEFT INTO ERMELO ROAD R29 ,PROCEED STRAIGHT AND PASS BETHAL N17 ,PROCEED STRAIGHT AND TURN RIGHT INTO ERMELO TAXI RANK DROP OFF AND LOAD AND RETURN BACK SAME ROUTE TO DAVEYTON CBD TAXI RANK.
- 7.1.1.6 DAVEYTON MAIN TAXI RANK (Origin), Graskop (Graskop) (Destination) -GPEMM(BTALD)0159(1001K08200XO10225148)FROM DAVEYTON TAXI RANK TO MATIBIDI TAXI RANK.

### FORWARD JOURNEY:

FROM DAVEYTON MAIN TAXI RANK, DAVEYTON, DISTRICT BENONI IN EKURHULENI METROPOLITAN MUNICIPALITY AT GAUTENG PROVINCE, PROCEED TO HEALD STREET, TURN LEFT INTO KINGSWAY AND CONTINUE WITH KINGSWAY TO THE R22 ON-RAMP. PROCEED ALONG THE R22 TO WITBANK WHERE THE R22 BECOMES THE N4. CONTINUE ON THE N4 VIA MIDDLEBURG TO BELFAST. AT BELFAST TURN ONTO THE R540 TO LYDENBURG AT LYDENBURG TURN ONTO THE R36 AND TRAVEL VIA OHRIGSTAD TO MOGABA WHERETHE VEHILCE WILL TURN ONTO R532 AND TRAVEL TO 96 MATIBIDI LOCATION, SITUATED ON ELANDSFONTEIN 435, DISTRUCT PLIGRIMS REST IN MPUMALANGA PROVINCE.

### **RETURN JOURNEY:**

FROM 96 MATIBIDI LOCATION, SITUATED ON ELANDSFONTEIN 435 DISTRICT PILGRIMS REST, THE VEHICLE WILL TRAVEL ALONG R532 TO MOGABA AND THEN TURN ONTO THE R36 AND TRAVEL VIA OHRIGSTAD TO LYDENBURG AT LYDENBURG THE VEHICLE WILL TURN ONTO THE R540 AND TRAVEL TO BELFAST AT BELFAST CONTINUE ON THE N4 VIA MIDDLEBURG PROCEED ALONG N4 TO WITBANK WHERE THE N4 BECOMES THE R22 TAKE THE R22 OFF-RAMP AND TRAVEL TO KINGSWAY AND CONTINUE WITH KINGSWAY TURNING RIGHT INTO HEALD STREET AND PROCEED TO DAVEYTON MAIN TAXI RANK, DAVEYTON DISTRICT BENONI AT EKURHULENI METROPOLITAN MUNICIPALITY IN GAUTENG PROVINCE.

- 1) AOGPGP0125521 2) P MUCHANGA 5905145875089
- 8
- 4) not available New OL
- 6)

- 3) 562 NGOMANE STREET, DAVEYTON, BENONI, 1520 Benoni Taxi Association
- 5) 1 x 15 (Seating)
- Gazette Number: EKU New App 31 (10 Sep 2018)

- 7.1.) Proposed List of Routes 7.1.1.) Minibus taxi-type service
- 7.1.1.1. ETWATWA WEST TAXI RANK (Origin), HOSPITAL ROAD TAXI RANK (NORTHMEAD) (Destination) -GPEMMBTA0106A1(1001JI1000KP00051277)FROM BARCELONA TAXI RANK LOAD, PROCEED STRAIGHT INTO ETWATWA WEST TAXI RANK LOAD, PROCEED STRAIGHT INTO KOPIE MOTEBANG AVENUE, TURN RIGHT INTO HOLLFONTEIN ROAD, TURN RIGHT INTO N12, OFF RAMP INTO SNAKE ROAD, TURN RIGHT INTO PRETORIA ROAD, TURN LEFT INTO 11TH STREET, TURN RIGHT INTO O'LLERYMEIL STREET DROP- OFF AND LOAD, PROCEED STRAIGHT INTO STOCKROS STREET, DROP OFF AND LOAD, PROCEED STRAIGHT INTO HANNEKOM STREET DROP OFF AND LOAD ALONG THE ROUTE, PROCEED STRAIGHT INTO OAKS STREET DROP OFF AND LOAD ALONG THE ROUTE PROCEED STRAIGHT INTO GREAT NORTH ROAD DROP OFF ALONG THE ROUTE, PROCEED STRAIGHT INTO HOSPITAL ROAD DROP OFF, PROCEED STRAIGHT INTO WEBB STREET DROP OFF, PROCEED STRAIGHT INTO HOSPITAL ROAD TAXI RANK DROP OFF AND LOAD AND RETURN BACK SAME ROUTE TO ETWATWA WEST TAXI RANK.
- 7.1.1.2. ETWATWA EAST LASVEGAS TAXI RANK (Origin), HOSPITAL ROAD TAXI RANK (NORTHMEAD) (Destination) -GPEMMBTA0106(1001JI1000KP00051276)FROM ETWATWA EAST LASVEGAS TAXI RANK LOAD, PROCEED STRAIGHT INTO EISELEN STREET, TURN RIGHT INTO MADIKIZELA STREET, TURN RIGHT INTO HOLLFONTEIN ROAD TURN RIGHT INTO N12, OFF RAMP INTO SNAKE ROAD, TURN RIGHT INTO PRETORIA ROAD, TURN LEFT INTO 11TH STREET, TURN RIGHT INTO O'LLERYMEIL STREET DROP- OFF AND LOAD, PROCEED STRAIGHT INTO STOCKROS STREET, DROP OFF AND LOAD, PROCEED STRAIGHT INTO HANNEKOM STREET DROP OFF AND LOAD ALONG THE ROUTE, PROCEED STRAIGHT INTO OAKS STREET DROP OFF AND LOAD ALONG THE ROUTE PROCEED STRAIGHT INTO GREAT NORTH ROAD DROP OFF ALONG THE ROUTE PROCEED STRAIGHT INTO HOSPITAL ROAD DROP OFF, PROCEED STRAIGHT INTO WEBB STREET DROP OFF, PROCEED STRAIGHT INTO HOSPITAL ROAD TAXI RANK DROP OFF AND LOAD AND RETURN BACK SAME ROUTE TO ETWATWA EAST LASVEGAS TAXI RANK.
- 7.1.1.3. ETWATWA WEST TAXI RANK (Origin), DUNSWART STATION TAXI RANK (Destination) -GPEMMBTA0107A1(1001JI1000J300051279)FROM BARCELONA TAXI RANK LOAD PROCEED STRAIGHT INTO TWATWA WEST TAXI RANK LOAD, PROCEED STRAIGHT INTO KOPIE MOTEBANG AVENUE, TURN RIGHT INTO HOLLFONTEIN ROAD, TURN RIGHT INTO N12, OFF RAMP INTO ATLAS ROAD, TURN RIGHT INTO COMMISIONER STREET, PROCEED STRAIGHT INTO DUNSWARD STATION TAXI RANK DROP OFF AND LOAD AND RETURN BACK SAME ROUTE TO TWATWA WEST TAXI RANK.
- 7.1.1.4. ETWATWA EAST LASVEGAS TAXI RANK (Origin), DUNSWART STATION TAXI RANK (Destination) -GPEMMBTA0107(1001JI1000J200051278) FROM ETWATWA EAST LASVEGAS TAXI RANK LOAD, PROCEED STRAIGHT INTO EISELEN STREET, TURN RIGHT INTO MADIKIZELA STREET, PROCEED STRAIGHT AND TURN RIGHT INTO HOLLFONTEIN ROAD TURN RIGHT INTO N12 OFF RAMP INTO ATLAS ROAD TURN RIGHT INTO COMMISIONER STREET, PROCEED STRAIGHT INTO DUNSWARD STATION TAXI RANK DROP OFF AND LOAD AND RETURN BACK SAME ROUTE TO THWATHWA EAST LASVEGAS TAXI RANK.
- 7.1.1.5. LAKESIDE TAXI RANK (Lake Side Mall) (Origin), NORTHMEAD TAXI RANK (Destination) -GPEMMBTA0109(1000P21000J400051281) FROM BENONI LAKESIDE TAXI RANK LOAD, PROCEED STRAIGHT INTO KEMPSTON STREET, TURN RIGHT INTO VOORTREKKER STREET, PROCEED STRAIGHT AND JOIN SEVENTH STREET, TURN RIGHT INTO WEBB STREET, PROCEED STRAIGHT AND JOIN HANNEKOM STREET, TURN LEFT INTO OAK STREET, PROCEED STRAIGHT AND JOIN BENONI ROAD, TURN RIGHT INTO QUEENSBERRY STREET DROP OFF AND LOAD TURN LEFT AND TURN RIGHT INTO HIGH ROAD PROCEED STRAIGHT INTO GREAT NORTH ROAD DROP OFF AND LOAD, TURN RIGHT INTO BAILEY STREET DROP OFF AND LOAD, PROCEED STRAIGHT INTO STOCKROSS STREET, PROCEED STRAIGHT INTO SOUTHY STREET DROP OFF AND LOAD, PROCEED STRAIGHT INTO MAIN ROAD, PROCEED STRAIGHT INTO NORTHMEAD TAXI RANK DROP OFF AND LOAD AND RETURN BACK SAME ROUTE BACK TO BENONI LAKESIDE TAXI RANK.
- 7.1.1.6. DAVEYTON CENTRAL TAXI RANK (Origin), FARAMEYER HOSPITAL ROAD TAXI RANK (Destination) -GPEMMBTA0108(1000P81000KP00051280)FROM DAVEYTON CENTRAL TAXI RANK LOAD, PROCEED STRAIGHT INTO TURTON STREET, PROCEED STRAIGHT AND JOIN LURRIE ROAD, TURN LEFT INTO KERK STREET, PROCEED STRAIGHT INTO KINGSWAY ROAD, TURN RIGHT INTO PUTFONTEIN, PROCEED STRAIGHT INTO N12,TURN LEFT INTO TOM JONES STREET,TURN RIGHT INTO GREAT NORTH ROAD,TURN LEFT INTO MAIN ROAD, TURN RIGHT INTO BAILEY ROAD, PROCEED STRAIGHT AND JOIN MERCURY STREET, TURN RIGHT INTO SOUTHY STREET, PROCEED STRAIGHT INTO KEI STREET, PROCEED STRAIGHT INTO HOSPITAL ROAD TURN LEFT INTO HOSPITAL TAXI RANK DROP OFF AND LOAD AND RETURN BACK SAME ROUTE TO DAVEYTON CENTRAL TAXI RANK.
- 7.1.1.7. ETWATWA WEST TAXI RANK (Origin), BENONI TRAFFIC CIRCLE CORNER OF LIVERPOOL, BIRNMINGHAM & READING STREET (Destination) - GPÉMMBTA0116A1(1001JI1000XP00051288)FROM BARCELONA TAXI RANK

LOAD, PROCEED STRAIGHT INTO ETWATWA WEST TAXI RANK LOAD, PROCEED STRAIGHT INTO KOPIE MOTEBANG AVENUE, TURN RIGHT INTO HOLLFONTEIN ROAD, TURN RIGHT INTO N12, OFF RAMP INTO TOM JONES, TURN RIGHT INTO HARPUR STREET DROP OFF AND LOAD, TURN LEFT INTO LIVERPOOL STREET DROP OFF AND LOAD, TURN LEFT INTO LURTON ROAD DROP OFF AND LOAD, TURN LEFT INTO BIRMINGHAM ROAD DROP OFF AND LOAD, PROCEED STRAIGHT INTO TRAFFIC CIRCLE AT BIRMINGHAM, LIVERPOOL AND READING STREET DROP OFF AND LOAD AND RETURN BACK SAME ROUTE TO ETWATWA WEST TAXI RANK.

- 7.1.1.8. LAKESIDE TAXI RANK (Lake Side Mall) (Origin), FOURWAY STOP BP GARAGE TEMPORARY ALLOCATED TAXI RANK (BAPSFONTEIN) (Destination) - GPEMMBTA0110(1000P21000P800051282)FROM BENONI LAKESIDE TAXI RANK LOAD, TURN RIGHT INTO VOORTREKKER STREET, PROCEED AND JOIN SEVENTH STREET, TURN RIGHT INTO FIFTH STREET, TURN LEFT INTO PRETORIA ROAD, PROCEED STRAIGHT INTO BAPSFONTEIN FOURWAY STOP BP GARAGE TEMPORARY ALLOCATED TAXI RANK DROP OFF AND LOAD AND RETURN BACK SAME ROUTE TO BENONI LAKESIDE TAXI RANK.
- 7.1.1.9. LAS VEGAS TAXI RANK (ETWATWA) (Origin), ATLAS TAXI RANK (Destination) -GPEMMBTA0135(1000PE1205LI00051298)FROM LASVEGAS TAXI RANK(ETWATWA) LOAD, TURN LEFT INTO EISELEN STREET, TURN RIGHT INTO MADIKIZELA STREET, TURN RIGHT INTO HOLLFONTEIN ROAD, TURN RIGHT INTO N12, OFF RAMP AND TURN RIGHT INTO ATLAS ROAD DROP OFF AND LOAD, TURN RIGHT INTO FINCH ROAD, TURN LEFT INTO FINCH ROADAT ATLAS TAXI RANK DROP OFF AND LOAD AND RETURN BACK SAME ROUTE TO LASVEGAS TAXI RANK(ETWATWA).
- 7.1.1.1 ETWATWA WEST TAXI RANK (Origin), BENONI TRAFFIC CIRCLE CORNER OF LIVERPOOL, BIRNMINGHAM & READING STREET (Destination) GPEMMBTA0116A2(1001JI1000XP00051289)FROM BARCELONA TAXI RANK LOAD,PROCEED STRAIGHT INTO ETWATWA WEST TAXI RANK LOAD,PROCEED STRAIGHT INTO KOPIE MOTEBANG AVENUE,TURN RIGHT INTO HOLLFONTEIN ROAD,TURN RIGHT INTO N12,OFF RAMP INTO SNAKE ROAD,TURN RIGHT INTO NEW MODDER ROAD,PROCEED STRAIGHT AND JOIN AMPHILL ROAD DROP OFF AND LOAD, TURN LEFT INTO KIMBOLTON ROAD DROP OFF AND LOAD,PROCEED STRAIGHT AND JOIN LIVERPOOL ROAD,TURN RIGHT INTO LURTON ROAD DROP OFF AND LOAD,TURN LEFT INTO BIRMINGHAM ROAD DROP OFF AND LOAD,PROCEED STRAIGHT INTO BIRMINGHAM ROAD DROP OFF AND LOAD,PROCEED STRAIGHT INTO BIRMINGHAM ROAD DROP OFF AND LOAD,PROCEED STRAIGHT INTO TRAFFIC CIRCLE AT BIRMINGHAM,LIVERPOOL AND READING STREET DROP OFF AND LOAD AND RETURN BACK SAME ROUTE TO ETWATWA WEST TAXI RANK.
- 7.1.1.1 DAVEYTON MAIN TAXI RANK (Origin), MAMELODI DENNEBOOM TAXI RANK (Destination) -GPEMMBTA0136(1000P81000PM10051299)FROM DAVEYTON MAIN TAXI RANK LOAD, TURN LEFT INTO EISELEN STREET, TURN LEFT INTO TURTON STREET PROCEED STRAIGHT AND JOIN LURRIE ROAD, TURN RIGHT INTO KERK STREET, TURN LEFT INTO GELDENHUIS ROAD, TURN RIGHT INTO R25 BAPSFONTEIN ROAD, TURN LEFT INTO WAPADRAND LYNWOOD ROAD, PROCEED STRAIGHT INTO SIMON VERMOOD ROAD, TURN RIGHT INTO WATLOO ROAD TURN RIGHT INTO TSAMAYA ROAD, TURN RIGHT INTO MAMELODI DENNEBOOM TAXI RANK DROP 0FF AND LOAD AND RETURN BACK SAME TO DAVEYTON MAIN TAXI RANK.
- 7.1.1.1 BENONI STATION TAXI RANK (Origin), OAKMOOR A (OAKMOOR STATION) (Destination) -GPEMMBTA0121(1000P11000J000050997)FROM BENONI STATION TAXI RANK LOAD,TURN LEFT INTO LURTON ROAD,TURN LEFT INTO LIVERPOOL ROAD, TURN RIGHT INTO HARPUR AVENUE,TURN LEFT INTO BUNYAN STREET, PROCEED STRAIGHT INTO GREAT NORTH ROAD,TURN RIGHT INTO HIGH ROAD,PROCEED STRAIGHT INTO R23,TURN RIGHT INTO WORTHS STREET,TURN LEFT INTO OAKMORE STATION TAXI RANK DROP OFF AND LOAD AND RETURN BACK SAME ROUTE TO BENONI STATION TAXI RANK.
- 7.1.1.1 LAS VEGAS TAXI RANK (ETWATWA) (Origin), SPRINGS STATION MAIN TAXI RANK (Destination) -GPEMMBTA0124(1000PE1000OS00051000)FROM LASVEGAS TAXI RANK (ETHWATHWA) LOAD, TURN LEFT INTO EISELEN STREET, TURN RIGHT INTO R555, PROCEED STRAIGHT INTO PANSY STREET, PROCEED STRAIGHT INTO MAIN WELGEDACHT DROP OFF AND LOAD, TURN LEFT INTO R29 SPRINGS ROAD DROP OFF AND LOAD, TURN RIGHT INTO SECOND STREET DROP OFF AND LOAD, PROCEED STRAIGHT INTO SPRINGS STATION TAXI RANK DROP OFF AND LOAD AND RETURN BACK SAME ROUTE TO LASVEGAS TAXI RANK(ETHWATHWA).
- 7.1.1.1 DUNSWART STATION TAXI RANK (Origin), ATLAS TAXI RANK (Destination) -GPEMMBTA0123(1000P81000J400050998)FROM DUNSWART STATION TAXI RANK LOAD, TURN LEFT INTO COMMISIONER STREET, TURN RIGHT INTO MAIN REEF ROAD, TURN LEFT INTO EDWARD STREET DROP OFF AND LOAD, TURN RIGHT INTO SUNNYSIDE STREET DROP OFF AND LOAD, TURN RIGHT INTO LAKEFIELD ROAD DROP OFF AND LOAD, PROCEED STRAIGHT INTO MAIN REEF ROAD DROP OFF AND LOAD , TURN LEFT INTO FUELED STREET DROP OFF AND LOAD, PROCEED STRAIGHT INTO MAIN REEF ROAD DROP OFF AND LOAD , TURN LEFT INTO FUELED STREET DROP OFF AND LOAD, PROCEED STRAIGHT INTO MERCURY STREET DROP OFF AND LOAD, PROCEED STRAIGHT INTO ATLAS TAXI RANK DROP OFF AND LOAD AND RETURN BACK SAME ROUTE TO DUNSWART STATION TAXI RANK.
- 7.1.1.1 DAVEYTON CENTRAL TAXI RANK (Origin), ATLASVILLE TAXI RANK (Destination) -GPEMMBTA0125(1000P81205L100051002)FROM DAVEYTON CENTRAL TAXI RANK LOAD, PROCEED STRAIGHT INTO TURTON STREET, PROCEED STRAIGHT AND JOIN LURRIE ROAD, TURN LEFT INTO KERK STREET, TURN LEFT INTO R51 PAUL KRUGER ROAD, DROP OFF AND LOAD, TURN RIGHT INTO BEDFONTEIN ROAD DROP OFF AND LOAD, TURN RIGHT INTO N12, OFF RAMP AND TURN RIGHT INTO ATLAS ROAD DROP OFF AND LOAD 440

This gazette is also available free online at www.gpwonline.co.za

ALONG THE ROUTE, TURN RIGHT INTO FINCH ROAD, TURN LEFT INTO ATLAS TAXI RANK DROP OFF AND LOAD AND RETURN BACK SAME ROUTE TO DAVEYTON CENTRAL TAXI RANK.

- 7.1.1.1 LAS VEGAS TAXI RANK (ETWATWA) (Origin), ATLASVILLE TAXI RANK (Destination) -GPEMMBTA0126(1000PE1205LI00051004)FROM LASVEGAS TAXI RANK(ETWATWA) LOAD,TURN LEFT INTO EISELEN STREET,TURN RIGHT INTO MADIKIZELA STREET,TURN RIGHT INTO HOLLFONTEIN ROAD,TURN RIGHT INTO N12,OFF RAMP AND TURN RIGHT INTO ATLAS ROAD DROP OFF AND LOAD,TURN RIGHT INTO FINCH ROAD,TURN LEFT INTO FINCH ROAD DROP OFF AND LOAD AND RETURN BACK SAME ROUTE TO ETWATWA TAXI RANK (ETWATWA).
- 7.1.1.1 BENONI STATION TAXI RANK (Origin), KEMPTON PARK STATION TAXI RANK (Destination) -GPEMMBTA0128(1000J41000P800051006)FROM BENONI STATION TAXI RANK LOAD,TURN LEFT INTO LURTON ROAD,TURN LEFT INTO LIVERPOOL ROAD,TURN RIGHT INTO HAPUR AVENUE,TURN LEFT INTO BUNYAN STREET ,PROCEED STRAIGHT INTO GREAT NORTH ROAD, POMONA M32,TURN LEFT INTO ALBERTROSS ROAD,TURN RIGHT INTO LANGHOVEN STREET,TURN LEFT INTO CENTRAL AVENUE, TURN LEFT INTO PRETORIA ROAD,TURN RIGHT INTO KEPMTON PARK STATION TAXI RANK DROP OFF AND LOAD AND RETURN BACK SAME ROUTE TO BENONI STATION TAXI RANK.
- 7.1.1.1 BENONI STATION TAXI RANK (Origin), BARCELONA TAXI RANK (Destination) -GPEMMBTA0127(1000P81000PM10051005)FROM BENONI STATION TAXI RANK LOAD, TURN LEFT INTO LURTON ROAD, TURN LEFT INTO LIVERPOOL ROAD, TURN RIGHT INTO HAPUR AVENUE, TURN LEFT INTO BUNYAN STREET, TURN RIGHT INTO N12, OFF-RAMP AND TURN LEFT INTO PUTFONTEIN ROAD DROP OFF AND LOAD, TURN LEFT INTO R51 DROP OFF AND LOAD, PROCEED STRAIGHT INTO DURANT ROAD DROP OFF AND LOAD, PROCEED STRAIGHT INTO MORGAN TEBATABA ROAD DROP OFF AND LOAD, PROCEED STRAIGHT INTO BARCELONA TAXI RANK DROP OFF AND LOAD AND RETURN BACK SAME ROUTE TO BENONI STATION TAXI RANK,
- 7.1.1.1 DAVEYTON MAIN TAXI RANK (Origin), APEX-INDUSTRIES TAXI RANK (Destination) -GPEMMBTA0130(1000J11000P500051009)FROM DAVEYTON TAXI RANK LOAD,TURN RIGHT INTO EISELEN STREET, PROCEED STRAIGHT INTO HEALD STREET,PROCEED STRAIGHT INTO DAVEYTON ROAD,TURN LEFT INTO MAIN REEF ROAD,TURN RIGHT INTO APEX ROAD DROP OFF AND LOAD,TURN LEFT INTO DE TROIT ROAD,TURN RIGHT INTO APEX STREET,IN APEX INDUSTRIES DROP OFF AND LOAD AND RETURN BACK SAME ROUTE TO DAVEYTON TAXI RANK.
- 7.1.1.2 BENONI STATION TAXI RANK (Origin), OAKMORE STATION TAXI RANK (Destination) -GPEMMBTA0129(1000P81000OS00051007)FROM BENONI STATION TAXI RANK LOAD, TURN LEFT INTO LURTON ROAD, TURN LEFT INTO LIVERPOOL ROAD, TURN RIGHT INTO HARPUR AVENUE, TURN LEFT INTO BUNYAN STREET, PROCEED STRAIGHT INTO GREAT NORTH ROAD, TURN RIGHT INTO HIGH ROAD, PROCEED STRAIGHT INTO R23, TURN RIGHT INTO WORTHS STREET, TURN LEFT INTO OAKMORE STATION TAXI RANK DROP OFF AND LOAD AND RETURN BACK SAME ROUTE TO BENONI STATION TAXI RANK.
- 7.1.1.2 LAKESIDE TAXI RANK (Lake Side Mall) (Origin), SEYISO & EISELEN STREET TEMPORARY ALLOCATED TAXI RANK (DAVEYTON) (Destination) - GPEMMBTA0103A2(1000P21000P800051268)FROM TEMPORARY ALLOCATED TAXI RANK NEXT TO LAKESIDE MALL IN BENONI LOAD,TURN LEFT INTO VOORTREKKER STREET,TURN LEFT INTO KEMPSTON STREET,TURN RIGHT INTO WILLSTEAD STREET,TURN LEFT INTO PRINCESS STREET,PROCEED STRAIGHT AND JOIN NEW MODDER ROAD,TURN LEFT INTO DAVEYTON ROAD,PROCEED STRAIGHT INTO HEALD STREET DROP OFF AND LOAD,PROCEED STRAIGHT INTO MATHEWSON STREET DROP OFF AND LOAD,TURN LEFT INTO PHASWANA STREET DROP OFF AND LOAD,PROCEED STRAIGHT AND TURN RIGHT INTO SEHOKO STREET DROP OFF AND LOAD,PROCEED STRAIGHT INTO THONGA STREET,DROP OFF AND LOAD, PROCEED STRAIGHT INTO RHAMZA STREET DROP OFF AND LOAD,PROCEED STRAIGHT AND TURN RIGHT INTO GUMEDE STREET DROP- OFF AND LOAD,TURN LEFT INTO MOCKE STREET DROP OFF AND LOAD, PROCEED STRAIGHT INTO RHAMZA STREET DROP OFF AND LOAD,PROCEED STRAIGHT AND TURN RIGHT INTO GUMEDE STREET DROP- OFF AND LOAD,TURN LEFT INTO MOCKE STREET DROP OFF AND LOAD,TURN LEFT INTO EISELEN STREET DROP-OFF AND LOAD,PROCEED STRAIGHT INTO EISELEN STREET TEMPORARY ALLOCATED TAXI RANK DROP OFF AND LOAD,PROCEED STRAIGHT INTO EISELEN STREET MALL TAXI RANK(BENONI).
- 7.1.1.2 LAKESIDE TAXI RANK (Lake Side Mall) (Origin), SEYISO & EISELEN STREET TEMPORARY ALLOCATED TAXI RANK (DAVEYTON) (Destination) - GPEMMBTA0103A1(1000P21000P800051265)FROM TEMPORARY ALLOCATED TAXI RANK NEXT TO LAKESIDE MALL IN BENONI LOAD,TURN LEFT INTO VOORTREKKER STREET,TURN LEFT INTO KEMPSTON STREET,TURN RIGHT INTO WILLSTEAD STREET,TURN LEFT INTO PRINCESS STREET,PROCEED STRAIGHT AND JOIN NEW MODDER ROAD,TURN LEFT INTO DAVEYTON ROAD,PROCEED STRAIGHT INTO HEALD STREET DROP OFF AND LOAD ,PROCEED STRAIGHT INTO MATHEWSON STREET DROP OFF AND LOAD,PROCEED STRAIGHT INTO BRITS STREET DROP OFF AND LOAD,U-TURN AT MATHEWSON STREET,TURN LEFT INTO SEHOKO STREET DROP OFF AND LOAD,PROCEED STRAIGHT INTO THONGA STREET DROP OFF AND LOAD, TURN LEFT INTO DUNGENI STREET DROP OFF AND LOAD,U-TURN AT DUNGENI STREET, INTO EISELEN STREET TEMPORARY ALLOCATED TAXI RANK DROP OFF AND LOAD,U-TURN AT DUNGENI STREET, INTO EISELEN STREET TEMPORARY ALLOCATED TAXI RANK DROP OFF AND LOAD AND RETURN BACK SAME ROUTE TO LAKESIDE TAXI RANK.
- 7.1.1.2 LAKESIDE TAXI RANK (Lake Side Mall) (Origin), SEYISO & EISELEN STREET TEMPORARY ALLOCATED TAXI

RANK (DAVEYTON) (Destination) - GPEMMBTA0103A3(1000P21000P800051269)FROM TEMPORARY ALLOCATED TAXI RANK NEXT TO LAKESIDE MALL IN BENONI LOAD,TURN LEFT INTO VOORTREKKER STREET,TURN LEFT INTO KEMPSTON STREET,TURN RIGHT INTO WILLSTEAD STREET,TURN LEFT INTO PRINCESS STREET,PROCEED STRAIGHT AND JOIN NEW MODDER ROAD,TURN LEFT INTO DAVEYTON ROAD,PROCEED STRAIGHT INTO HEALD STREET DROP OFF AND LOAD,TURN LEFT INTO NGOMANI STREET DROP OFF AND LOAD,TURN RIGHT INTO SIGALO STREET DROP OFF AND LOAD,TURN RIGHT INTI GIJA STREET DROP-OFF AND LOAD,PROCEED STRAIGHT INTO HILAKWANE STREET DROP OFF AND LOAD,PROCEED STRAIGHT AND TURN RIGHT INTO HILAKWANE STREET DROP OFF AND LOAD,PROCEED STRAIGHT INTO SIGALO STREET DROP-OFF AND LOAD,PROCEED STRAIGHT INTO EISELEN DROP OFF AND LOAD,PROCEED STRAIGHT INTO STREET DROP-OFF AND LOAD,PROCEED STRAIGHT INTO SEYISO AND EISELEN STREET TEMPORARY ALLCATED TAXI RANK DROP OFF AND LOAD AND RETURN BACK SAME ROUTE TO LAKESIDE MALL TAXI RANK(BENONI).

- 7.1.1.2 LAKESIDE TAXI RANK (Lake Side Mall) (Origin), SEYISO & EISELEN STREET TEMPORARY ALLOCATED TAXI RANK (DAVEYTON) (Destination) - GPEMMBTA0103A4(1000P21000P800051271)FROM TEMPORARY ALLOCATED TAXI RANK NEXT TO LAKESIDE MALL LOAD,TURN LEFT INTO VOORTREKKER STREET,TURN LEFT INTO KEMPSTON STREET,TURN RIGHT INTO WILLSTEAD STREET,TURN LEFT INTO PRINCESS STREET,PROCEED STRAIGHT AND JOIN NEW MODDE ROAD,TURN LEFT INTO DAVEYTON ROAD,PROCEED STRAIGHT INTO HEALD STREET DROP OFF AND LOAD,PROCEED STRAIGHT AND JOIN EISELEN STREET,TURN LEFT INTO MOCKE STREET DROP OFF AND LOAD,PROCEED STRAIGHT AND TURN LEFT INTO EISELEN STREET,PROCEED STRAIGHT INTO SEYISO AND EISELEN TEMPORARY ALLOCATED TAXI RANK DROP OFF AND LOAD,AND RETURN BACK SAME ROUTE TO LAKESIDE TAXI RANK.
- 7.1.1.2 SEYISO & EISELEN STREET TEMPORARY ALLOCATED TAXI RANK (DAVEYTON) (Origin), BENONI TRAFFIC CIRCLE CORNER OF LIVERPOOL, BIRNMINGHAM & READING STREET (Destination) GPEMMBTA0104(1000P81000XP00051273)FROM SEYISO & EISELEN TEMPORARY ALLOCATED TAXI RANK LOAD, TURN RIGHT INTO MOCKE STREET, TURN RIGHT5 INTO EISELEN STREET, PROCEED STRAIGHT INTO HEALD STREET, PROCEED STRAIGHT INTO DAVEYTON ROAD, TURN RIGHT INTO NEW MODDER ROAD, TURN RIGHT INTO AMPHILL AVENUE DROP OFF AND LOAD ALONG THE ROUTE, PROCEED STRAIGHT INTO KIMBOLTON ROAD DROP OFF ANHD LOAD ALONG THE ROUTE, PROCEED STRAIGHT INTO LIVERPOOL ROAD, TURN RIGHT INTO LUTON ROAD DROP OFF AN DLOAD ALONG THE ROUTE, PROCEED STRAIGHT INTO LIVERPOOL ROAD, TURN RIGHT INTO LUTON ROAD DROP OFF AND LOAD ALONG THE ROUTE, PROCEED STRAIGHT AND TURN LEFT INTO BIRMINGHAM ROAD DROP OFF AND LOAD ALONG THE ROUTE PROCEED STRAIGHT INTO TAFRIC CIRCLE CORNER OF LIVERPOOL, BIRMINGHSAM AND READING STREET DROP OFF AND LOAD AND RETRUN BACK SAME ROUTE TO SEYISO & EISELEN TEMPORARY ALLOCATED TAXI RANK. ORIGIN & DESTINATION VISA VERSA???????
- 7.1.1.2 LAKESIDE TAXI RANK (Lake Side Mall) (Origin), SEYISO & EISELEN STREET TEMPORARY ALLOCATED TAXI RANK (DAVEYTON) (Destination) - GPEMMBTA0103A5(1000P21000P800051272)FROM TEMPORARY ALLOCATED TAXI RANK NEXT TO LAKESIDE MALL IN BENONI LOAD,TURN RIGHT INTO VOORTREKKER STREET,PROCEED STRAIGHT AND JOIN 7TH STREET,TURN RIGHT INTO 5TH STREEET,TURN LEFT INTO 2ND STREET DROP OFF AND LOAD,TURN RIGHT INTO ELEVENTH STREET DROP OFF AND LOAD,TURN LEFT INTO PRETORIA ROAD DROP OFF AND LOAD,TURN RIGHT INTO SPRINGS ROAD R51 DROP OFF AND LOAD,TURN RIGHT INTO CONCOURT STREET/SENTRAST STREET DROP OFF AND LOAD,TURN LEFT INTO TOTIUS STREET DROP OFF AND LOAD,TURN RIGHT AND JOIN SPRINGS ROAD DROP OFFAND LOAD,TURN RIGHT INTO KINGSWAY ROAD DROP OFF AND LOAD,TURN LEFT INTO HEALD STREET, DROP OFF AND LOAD AND PROCEED STRAIGHT INTO VARIOUS ALTERNATIVES,DROP OFF AND LOAD AND RETURN BACK TO LAKESIDE TAXI RANK.
- 7.1.1.2 BARCELONA TAXI RANK & ETWATWA WEST TAXI RANK (Origin), HOSPITAL ROAD TAXI RANK (FARAMEYER) (Destination) - GPEMMBTA0105A1(1000PD1000KP00051275)FROM BARCELONA TAXI RANK LOAD,PROCEED STRAIGHT INTO ETWATWA WEST TAXI RANK LOAD,PROCEED STRAIGHT INTO KOPIE MOTEBANG AVENUE,TURN RIGHT INTO HOLLFONTEIN ROAD,TURN RIGHT INTO N12,OFF RAMP INTO TOM JONES,TURN RIGHT INTO GREAT NORTH ROAD,TURN LEFT INTO MAIN STREET,TURN RIGHT INTO BAYLEY STREET,PROCEED STRAIGHT INTO SOUTHY STREET,PROCEED STRAIGHT INTO KEI ROAD,TURN LEFT INTO HOSPITAL ROAD TAXI RANK DROP OFF AND LOAD AND RETURN BACK SAME ROUTE TO THWATHWA EAST LASVEGAS TAXI RANK.
- 7.1.1.2 ETWATWA EAST LASVEGAS TAXI RANK (Origin), HOSPITAL ROAD TAXI RANK (FARAMEYER) (Destination) -GPEMMBTA0105(1001JI1000KP00051274)FROM ETWATWA EAST LASVEGAS TAXI RANK LOAD,PROCEED STRAIGHT EISELEN STREET,TURN RIGHT INTO MADIKIZELA STREET ,PROCEED STRAIGHT AND TURN RIGHT INTO HOLLFONTEIN ROAD,TURN RIGHT INTO N12,OFF RAMP INTO TOM JONES,TURN RIGHT INTO GREAT NORTH ROAD,TURN LEFT INTO MAIN STREET,TURN RIGHT INTO BAYLEY STREET,PROCEED STRAIGHT INTO SOUTH STREET,PROCEED STRAIGHT INTO KEI ROAD,TURN LEFT INTO HOSPITAL ROAD TAXI RANK DROP OFF AND LOAD AND RETURN BACK SAME ROUTE TO THWATHWA EAST LASVEGAS TAXI RANK.
- 7.1.1.2 ETWATWA EAST LASVEGAS TAXI RANK (Origin), BENONI TRAFFIC CIRCLE CORNER OF LIVERPOOL, BIRNMINGHAM & READING STREET (Destination) - GPEMMBTA0116(1000P81000XP00050977)FROM ETWATWA EAST LASVEGAS TAXI RANK LOAD,INTO EISELEN STREET,PROCEED STRAIGHT AND TURN RIGHT INTO MADIKIZELA STREET,TURN RIGHT INTO HOLLFONTEIN PROCEED STRAIGHT AND JOIN N12, OFF RAMP INTO SNAKE ROAD TURN RIGHT INTO NEW MODDER ROAD,PROCEED STRAIGHT AND JOIN AMPHILL ROAD DROP OFF AND LOAD, TURN LEFT INTO TOM JONES STREET DROP OFF AND LOAD,TURN RIGHT INTO HAPUR AVENUE DROP OFF AND LOAD, TURN LEFT INTO LIVERPOOL ROAD,TURN RIGHT INTO LURTON ROAD DROP OFF AND LOAD,TURN LEFT INTO BIRMINGHAM ROAD DROP OFF AND LOAD,PROCEED STRAIGHT INTO

TRAFFIC CIRCLE AT BIRMINGHAM, LIVERPOOL AND READING DROP OFF AND LOAD AND RETURN BACK SAME ROUTE TO ETWATWA EAST LASVEGAS TAXI RANK.

- 7.1.1.3 DAVEYTON MAIN TAXI RANK (Origin), NORTHMEAD TAXI RANK (Destination) -GPEMMBTA0131(1205LB1000P500050976)FROM DAVEYTON TAXI RANK LOAD, PROCEED STRAIGHT INTO TURTON STREET, PROCEED STRAIGHT INTO LURRIE ROAD, TURN LEFT INTO KERK STREET, TURN LEFT INTO R51, TURN RIGHT INTO PUTFONTEIN ROAD, TURN RIGHT INTO N12, OFF RAMP INTO SNAKE ROAD, TURN RIGHT INTO PRETORIA ROAD, TURN LEFT INTO ELEVENTH STREET, TURN RIGHT INTO O'LERRYMEIL STREET, PROCEED STRAIGHT INTO STOCKROSS STREET, PROCEED STRAIGHT AND JOIN HANNEKOM STREET, PROCEED STRAIGHT INTO WEBB STREET DROP OFF AND LOAD, TURN RIGHT INTO GREAT NBORTH ROAD DROP OFF AND LOAD, TURN LEFT INTO HOSPITAL ROAD DROP OFF AND LOAD, TURN LEFT INTO NORTHMEAD TAXI RANK DROP OFF AND LOAD AND RETURN BACK SAME ROUTE TO DAVEYTON TAXI RANK.
- 7.1.1.3 DAVEYTON MAIN TAXI RANK (Origin), OAKMORE STATION TAXI RANK (Destination) -GPEMMBTA0118(1000J21000J300050980)FROM DAVEYTON MAIN TAXI RANK LOAD, TURN RIGHT INTO EISELEN STREET, PROCEED STRAIGHT INTO HEALD STREET, TURN RIGHT INTO KINGSWAY ROAD, TURN RIGHT INTO R51, TURN LEFT INTO SPRINGS ROAD, PROCEED STRAIGHT AND TURN RIGHT INTO PRETORIA ROAD, TURN LEFT INTO PUTFONTEIN ROAD, TURN RIGHT INTO R23, TURN RIGHT INTO OLD PRETORIA ROAD, TURN LEFT INTO OAKMOOR STATION TAXI RANK DROP OFF AND LOAD AND RETURN BACK SAME ROUTE TO DAVEYTON MAIN TAXI RANK.
- 7.1.1.3 LAKESIDE TAXI RANK (Lake Side Mall) (Origin), DUNGENI (Daveyton) (Destination) -GPEMMBTA0102(1000P21383T900050992)FROM LAKESIDE MALL TAXI RANK LOAD, TURN LEFT INTO VOORTREKKER STREET, TURN LEFT INTO KEMPSTON STREET, TURN RIGHT INTO WILLSTEAD STREET, TURN LEFT INTO PRINCESS STREET, PROCEED STRAIGHT AND JOIN NEW MODDE ROAD, TURN LEFT INTO DAVEYTON ROAD, PROCEED STRAIGHT INTO HEALD STREET DROP OFF AND LOAD , PROCEED STRAIGHT INTO MATHEWSON STREET DROP OFF AND LOAD, PROCEED STRAIGHT INTO BRITS STREET DROP OFF AND LOAD, U-TURN AT MATHEWSON STREET, TURN LEFT INTO SEHOKO STREET DROP OFF AND LOAD, PROCEED STRAIGHT INTO THONGA STREET DROP OFF AND LOAD, TURN LEFT INTO DUNGENI STREET DROP OFF AND LOAD, U-TURN AT DUNGENI STREET, INTO EISELEN STREET DROP OFF AND LOAD AND RETURN BACK SAME ROUTE TO LAKESIDE TAXI RANK.
- 7.1.1.3 BENONI STATION TAXI RANK (Origin), BARCELONA TAXI RANK (Destination) -GPEMMBTA0119(1000P11000PD00050981)FROM BENONI STATION TAXI RANK LOAD, TURN LEFT INTO LURTON ROAD, TURN LEFT INTO LIVERPOOL ROAD, TURN RIGHT INTO HAPUR AVENUE, TURN LEFT INTO BUNYAN STREET, TURN RIGHT INTO N12, OFF-RAMP AND TURN LEFT INTO PUTFONTEIN ROAD DROP OFF AND LOAD, TURN LEFT INTO R51 DROP OFF AND LOAD, PROCEED STRAIGHT INTO DURANT ROAD DROP OFF AND LOAD, PROCEED STRAIGHT INTO MORGAN TEBATABA ROAD DROP OFF AND LOAD, PROCEED STRAIGHT INTO BARCELONA TAXI RANK DROP OFF AND LOAD AND RETURN BACK SAME ROUTE TO BENONI STATION TAXI RANK,
- 7.1.1.3 LAS VEGAS TAXI RANK (ETWATWA) (Origin), SPRINGS STATION MAIN TAXI RANK (Destination) -GPEMMBTA0132(1000BX1000P500050993)FROM LASVEGAS TAXI RANK (ETWATWA) LOAD, TURN LEFT INTO EISELEN STREET, TURN RIGHT INTO R555, PROCEED STRAIGHT INTO PANSY STREET, PROCEED STRAIGHT INTO MAIN WELGEDACHT DROP OFF AND LOAD, TURN LEFT INTO R29 SPRINGS ROAD DROP OFF AND LOAD, TURN RIGHT INTO SECOND STREET DROP OFF AND LOAD, PROCEED STRAIGHT INTO SPRINGS STATION TAXI RANK DROP OFF AND LOAD AND RETURN BACK SAME ROUTE TO LASVEGAS TAXI RANK(ETWATWA).
- 7.1.1.3 BARCELONA TAXI RANK (Origin), RYNFIELD TEMPORARY ALLOCATED TAXI RANK (Destination) -GPEMMBTA0133(1000PD1203E900050994)FROM BARCELONA TAXI RANK LOAD, PROCEED STRAIGHT INTO MORGAN MTEBATEBA ROAD, PROCEED STRAIGHT INTO DURANT ROAD, PROCEED STRAIGHT INTO SPRINGS ROAD DROP OFF AND LOAD, TURN LEFT INTO PRETORIA ROAD DROP OFF AND LOAD, PROCEED STRAIGHT INTO HASSIE PARK IN RYNFIELD DROP OFF AND LOAD AND RETURN BACK SAME ROUTE TO BARCELONA TAXI RANK.
- 7.1.1.3 DAVEYTON CENTRAL TAXI RANK (Origin), ATLASVILLE TAXI RANK (Destination) -GPEMMBTA0134(1000P81000P700050995)FROM DAVEYTON CENTRAL TAXI RANK LOAD, PROCEED STRAIGHT INTO TURTON STREET, PROCEED STRAIGHT AND JOIN LURRIE ROAD, TURN LEFT INTO KERK STREET, TURN LEFT INTO R51 PAUL KRUGER ROAD, DROP OFF AND LOAD, TURN RIGHT INTO BEDFONTEIN ROAD DROP OFF AND LOAD, TURN RIGHT INTO N12, OFF RAMP AND TURN RIGHT INTO ATLAS ROAD DROP OFF AND LOAD ALONG THE ROUTE, TURN RIGHT INTO FINCH ROAD, TURN LEFT INTO ATLAS TAXI RANK DROP OFF AND LOAD AND RETURN BACK SAME ROUTE TO DAVEYTON CENTRAL TAXI RANK.
- 7.1.1.3 LAKESIDE TAXI RANK (Lake Side Mall) (Origin), SEYISO & EISELEN STREET TEMPORARY ALLOCATED TAXI RANK (DAVEYTON) (Destination) - GPEMMBTA0103(1384361A2UYM00050996)FROM TEMPORARY ALLOCATED TAXI RANK NEXT TO LAKESIDE MALL IN BENONI LOAD,TURN LEFT INTO VOORTREKKER STREET,TURN LEFT INTO KEMPSTON STREET,TURN RIGHT INTO WILLSTEAD STREET,TURN LEFT INTO PRINCESS

STREET.PROCEED STRAIGHT AND JOIN NEW MODDER ROAD.TURN LEFT INTO DAVEYTON ROAD.PROCEED STRAIGHT INTO HEALD STREET DROP OFF AND LOAD, PROCEED STRAIGHT INTO MATHEWSON STREET DROP OFF AND LOAD, PROCEED STRAIGHT INTO PHASWANA STREET DROP OFF AND LOAD, PROCEED STREET INTO NGOMANE STREET DROP OFF AND LOAD.PROCEED STRAIGHT INTO MPISANE STREET DROP OFF AND LOAD, PROCEED STRAIGHT INTO TRAFFIC CIRCLE DROP OFF AND LOAD, PROCEED STRAIGHT INTO EISELEN STREEET DROP OFF AND LOAD, PROCEED STRAIGHT INTO DAVEYTON MALL TAXI RANK DROP OFF AND LOAD PROCEED STRAIGHT INTO EISELEN AND DUNGENI STREET DROP OFF AND LOAD PROCEED STRAIGHT INTO WESLEY, PROCEED STRAIGHT INTO GUMEDE STREET, PROCEED STRAIGHT INTO THITHA THEATRE DROP OFF AND LOAD, PROCEED STRAIGHT INTO TUTON STREET DROP OFF AND LOAD, PROCEED STRAIGHT INTO CATHOLIC CHURCH DROP OFF AND LOAD, PROCEED STRAIGHT INTO GUMBI STREET DROP OFF AND LOAD, PROCEEED STRAIGHT INTO KWA KHUMALO SHOP DROP OFF AND LOAD, PROCEED STRAIGHT INTO POLONY PASSAGE DROP OFF AND LOAD , PROCEED STRAIGHT INTO NKABINDE STREET DROP OFF AND LOAD, PROCEED STRAIGHT INTO BHEKUZULU AND EISELEN STREET DROP OFF AND LOAD, PROCEED STRAIGHT INTO INAMA STREET DROP OFF AND LOAD PROCEED STRAIGHT INTO SEYISO AND EISELEN TEMPORARY ALLOCATED TAXI RANK DROP- OFF AND LOAD AND RETURN BACK SAME ROUTE TO LAKESIDE TAXI RANK.

# 7.1.1.3 BENONI STATION TAXI RANK (Origin), DAVEYTON MAIN TAXI RANK (Destination) -

- GPEMMBTA0113(1000XP1001FJ10050974)FROM BENONI STATION TAXI RANK LOAD, TURN LEFT INTO LIVERPOOL ROAD, TURN RIGHT INTO HARPER AVENUE, TURN RIGHT INTO VOORTREKKER STREET, TURN LEFT INTO SNAKE ROAD, TURN RIGHT INTO MAIN REEF ROAD, TURN LEFT INTO DAVEYTON ROAD, PROCEED STRAIGHT AND JOIN HEALD STREET, PROCEED STRAIGHT INTO PHASWANE STREET DROP OFF AND LOAD, PROCEED STRAIGHT INTO NGOMANE STREET DROP OFF AND LOAD, PROCEED STRAIGHT INTO DUNGENI STREET DROP OFF AND LOAD, PROCEED STRAIGHT INTO SEHOKO STREET DROP OFF AND LOAD, PROCEED STRAIGHT INTO MOCKE STREET DROP OFF AND LOAD, PROCEED STRAIGHT INTO RAMZA STREET DROP OFF AND LOAD, PROCEED STRAIGHT INTO SEHOKO STREET DROP OFF AND LOAD, PROCEED STRAIGHT INTO MOCKE STREET DROP OFF AND LOAD, PROCEED STRAIGHT INTO RAMZA STREET DROP OFF AND LOAD, PROCEED STRAIGHT INTO ITHONGA STREET DROP OFF AND LOAD, PROCEED STRAIGHT INTO ISIGALO STREET DROP OFF AND LOAD, PROCEED STRAIGHT INTO GUMEDE STREET DROP OFF AND LOAD, PROCEED STRAIGHT INTO TURTON STREET DROP OFF AND LOAD, PROCEED STRAIGHT INTO MOLOKO STREET DROP OFF AND LOAD, PROCEED STRAIGHT INTO EISELEN STREET DROP OFF AND LOAD,TURN LEFT INTO SEYISO STREET,TURN RIGHT INTO MOLOKO STREET DROP OFF AND LOAD,TURN LEFT INTO EISELEN STREET,PROCEED STRAIGHT INTO DAVEYTON MAIN TAXI RANK DROP OFF AND LOAD AND RETURN BACK SAME ROUTE TO BENONI STATION TAXI RANK.
- 7.1.1.3 BENONI STATION TAXI RANK (Origin), PRETORIA BOSMAN STATION TAXI RANK (Destination) -GPEMMBTA0114(1000P71000L810050975)FROM BENONI STATION TAXI RANK LOAD,PROCEED STRAIGHT INTO LURTON ROAD, TURN LEFT INTO LIVERPOOL STREET,TURN RIGHT INTO HARPUR AVENUE,TURN LEFT INTO BUNYAN STREET,PROCEED STRAIGHT AND JOIN GREAT NORTH ROAD,TURN RIGHT INTO HIGH ROAD,PROCEED STRAIGHT AND JOIN R25 (OLIFANTS ROAD) TURN RIGHT INTO FREEWAY R21,PROCEED STRAIGHT INTO MANDELA DRIVE ,TURN LEFT INTO BOSMAN STREET, PROCEED STRAIGHT INTO BOSMAN STATION TAXI RANK DROP OFF AND LOAD AND RETURN BACK SAME ROUTE TO BENONI TAXI RANK.
- 7.1.1.4 DAVEYTON MAIN TAXI RANK (Origin), DUNSWART STATION TAXI RANK (Destination) -GPEMMBTA0112(1000XP1000P800050972)FROM DAVEYTON MAIN TAXI RANK LOAD,PROCEED STRAIGHT INTO EISELEN STREET,PROCEED STRAIGHT AND JOIN HEALD STREET,PROCEED STRAIGHT INTO DAVEYTON ROAD,TURN RIGHT INTO NEW MODDER ROAD,PROCEED STRAIGHT AND JOIN AMPHILL AVENUE,PROCEED STRAIGHT AND JOIN MAIN REEF ROAD,TURN LEFT INTO COMMISSIONER STREET,TURN RIGHT INTO DUNSWART TAXI RANK DROP OFF AND LOAD AND RETURN BACK SAME ROUTE TO DAVEYTON MAIN TAXI RANK.
- 7.1.1.4 BENONI MARKET TAXI RANK (Origin), MAMKELI STREET TEMPORARY ALLOCATED TAXI RANK (WATTVILLE) (Destination) - GPEMMBTA0115(1000XP1000P100050973)FROM BENONI MARKET TAXI RANK LOAD, TURN RIGHT INTO LURTON ROAD, TURN LEFT INTO BIRMINGHAM ROAD, TURN RIGHT INTO READING ROAD, PROCEED STRAIGHT AND JOIN MABUYA STREET DROP OFF AND LOAD, TURN LEFT INTO DUBE STREET DROP OFF AND LOAD, PROCEED STRAIGHT AND TURN RIGHT INTO XABA STREET DROP OFF AND LOAD, PROCEED STRAIGHT INTO MAMKELI STREET DROP OFF AND LOAD AND RETURN BACK SAME ROUTE TO BENONI MARKET TAXI RANK.
- 7.1.1.4 BARCELONA TAXI RANK (Origin), DUNSWART STATION TAXI RANK (Destination) -GPEMMBTA0111(1000P81000J100050971)FROM BARCELONA TAXI RANK LOAD, PROCEED STRAIGHT INTO ETWATWA WEST TAXI RANK LOAD,PROCEED STRAIGHT INTO KOPIE MOTEBANG AVENUE,TURN RIGHT INTO HOLLFONTEIN ROAD,TURN RIGHT INTO N12,OFF RAMP INTO ATLAS ROAD, TURN RIGHT INTO COMMISIONER STREET,PROCEED STRAIGHT INTO DUNSWARD STATION TAXI RANK DROP OFF AND LOAD AND RETURN BACK SAME ROUTE TO BARCELONA TAXI RANK.
- 7.1.1.4 NORTHMEAD MALL TAXI RANK (Origin), DAVEYTON MAIN TAXI RANK (Destination) -GPEMMBTA0139(1000J41000P800051300)FROM NORTHMEAD MALL TAXI RANK LOAD, PROCEED STRAIGHT INTO SECOND STREET,TURN LEFT INTO FIFTH STREET,TURN RIGHT INTO SNAKE ROAD,TURN LEFT INTO N12, OFF-RAMP AND TURN LEFT INTO R51 PAUL KRUGER ROAD,TURN RIGHT INTO KINGSWAY ROAD,TURN LEFT INTO HEALD ROAD DROP OFF AND LOAD,TURN LEFT INTO PASWANE STREET DROP OFF AND LOAD,TURN

LEFT INTO NGOMANE STREET DROP OFF AND LOAD, TURN RIGHT INTO SEHOKO STREET DROP OFF AND LOAD, PROCEED STRAIGHT INTO SIGALO STREET DROP OFF AND LOAD ALONG THE ROUTE, PROCEED STRAIGHT INTO TONGA STREET DROP OFF ALONG THE ROUTE, PROCEED STRAIGHT INTO RAMZA STREET DROP OFF AND LOAD ALONG THE ROUTE, PROCEED STRAIGHT INTO DUNGENI STREET DROP OFF AND LOAD ALONG THE ROUTE, TURN RIGHT INTO GUMEDE STREETDROP OFF AND LOAD ALONG THE ROUTE, PROCEED STRAIGHT INTO MOCKE STREET DROP OFF AND LOAD ALONG THE ROUTE, PROCEED STRAIGHT INTO MOCKE STREET DROP OFF AND LOAD, PROCEED STRAIGHT INTO MOCKE STREET DROP OFF AND LOAD, PROCEED STRAIGHT INTO MOCKE STREET DROP OFF AND LOAD, PROCEED STRAIGHT INTO MOCKE STREET DROP OFF AND LOAD, TURN RIGHT INTO SEYISO STREET DROP OFF AND LOAD, TURN RIGHT INTO EISELEN STREET DROP OFF AND LOAD, TURN RIGHT INTO EISELEN STREET DROP OFF AND LOAD, TURN RIGHT INTO EISELEN STREET DROP OFF AND LOAD, TURN RIGHT INTO EISELEN STREET DROP OFF AND LOAD, TURN RIGHT INTO EISELEN STREET DROP OFF AND LOAD, TURN RIGHT INTO EISELEN STREET DROP OFF AND LOAD, TURN RIGHT INTO EISELEN STREET DROP OFF AND LOAD, TURN RIGHT INTO EISELEN STREET DROP OFF AND LOAD, TURN RIGHT INTO EISELEN STREET DROP OFF AND LOAD, TURN RIGHT INTO EISELEN STREET DROP OFF AND LOAD, TURN RIGHT INTO EISELEN STREET DROP OFF AND LOAD, TURN RIGHT INTO EISELEN STREET DROP OFF AND LOAD, TURN RIGHT INTO EISELEN STREET DROP OFF AND LOAD, TURN RIGHT INTO EISELEN STREET DROP OFF AND LOAD, TURN RIGHT INTO EISELEN STREET DROP OFF AND LOAD, TURN RIGHT INTO EISELEN STREET DROP OFF AND LOAD, TURN RIGHT INTO EISELEN STREET DROP OFF AND LOAD, TURN RIGHT INTO EISELEN STREET DROP OFF AND LOAD, TURN RIGHT INTO EISELEN STREET DROP OFF AND LOAD, TURN BACK SAME ROUTE, PROCEED STRAIGHT INTO DAVEYTON MAIN TAXI RANK DROP OFF AND LOAD AND RETURN BACK SAME ROUTE TO NORTHMEAD MALL TAXI RANK.

- 7.1.1.4 DUNSWART STATION TAXI RANK (Origin), KINGSWAY TAXI RANK (Destination) -GPEMMBTA0151(1000J31000P500051302)FROM DUNSWART STATION TAXI RANK LOAD, TURN LEFT INTO LINCOLN STREET, TURN RIGHT INTO BENLEY STREET, TURN LEFT INTO READING ROAD, TURN LEFT INTO LANCASTER STREET, TURN LEFT INTO R23, TURN RIGHT INTO MAIN REEF ROAD, TURN LEFT INTO R29, TURN LEFT INTO R51, DROP OFF AND LOAD, TURN LEFT INTO KINGSWAY TAXI RANK DROP OFF LOAD AND RETURN BACK SAME ROUTE TO DUNSWART STATION TAXI RANK.
- 7.1.1.4 DAVEYTON MAIN TAXI RANK (Origin), SPRINGS STATION MAIN TAXI RANK (Destination) -GPEMMBTA0142(1000P81000OS00051301)FROM DAVEYTON STATION TAXI RANK LOAD,TURN RIGHT INTO EISELEN STREET, PROCEED STRAIGHT INTO HEALD ROAD,TURN RIGHT INTO KINGSWAY ROAD,TURN LEFT INTO R51 PAUL KRUGER ROAD,TURN LEFT INTO FOURTH AVENUE DROP OFF AND LOAD,TURN RIGHT INTO FIRST AVENUE DROP OFF AND LOAD,TURN LEFT INTO FIRST STREET DROP OFF AND LOAD,PROCEED STRAIGHT INTO SPRINGS STATION TAXI RANK DROP OFF AND LOAD AND RETURN BACK SAME ROUTE TO DAVEYTON MAIN TAXI RANK.
- 7.1.1.4 ACTONVILLE CIRCLE TAXI RANK (Origin), KINGSWAY TAXI RANK (Destination) -GPEMMBTA0153(1000BW1000P500051303)FROM ACTONVILLE CIRCLE TAXI RANK LOAD,PROCEED STRAIGHT INTO READING ROAD,TURN LEFT INTO LANCASTER ROAD,TURN LEFT INTO R23,TURN RTGHT INTO MAIN REEF ROAD,TURN LOEFT INTO R29,TURN LEFT INTO R51, DROP OFF AND LOAD,TURN LEFT INTO KINGSWAY TAXI RANK DROP OFF AND LOAD AND RETURN BACK SAME ROUTE TO ACTONVILLE CIRCLE TAXI RANK.
- 7.1.1.4 MAHAMBA TAXI RANK (Origin), KINGSWAY TAXI RANK (Destination) -GPEMMBTA0154(1000BX1000P500051304)FROM APEX INDUSTRIAL TEMPORARY ALLOCATED TAXI RANK LOAD, PROCEED STRAIGHT INTO APEX STREET, TURN RIGHT INTO DE TROIT ROAD, PROCEED STRAIGHT INTO APEX ROAD, TURN LEFT INTO MAIN REEF ROAD, TURN RIGHT INTO R29, TURN LEFT INTO R51 DROP OFF AND LOAD, TURN LEFT INTO KINGSWAY TAXI RANK DROP OFF AND LOAD AND RETURN BACK SAME ROUTE TO APEX INDUSTRIAL TEMPORARY ALLOCATED TAXI RANK.,
- 7.1.1.4 DAVEYTON MAIN TAXI RANK (Origin), PRETORIA LONG DISTANCE TAX RANK (Destination) -GPEMMBTA0156(1000P81001FJ10051306)FROM DAVEYTON TAXI RANK LOAD,PROCEED STRAIGHT INTO EISELEN STREET,TURN LEFT INTO TURTON STREET,PROCEED STRAIGHT INTO LURRIE ROAD,TURN RIGHT INTO KERK STREET,TURN LEFT INTO GELDENHUIS STREET R32,PROCEED STRAIGHT INTO BIRCH ROAD,PROCEED STRAIGHT AND JOIN ELMA ROAD,PROCEED STRAIGHT AND JOIN THIRD STREET,TURN RIGHT INTO R23,TURN RIGHT INTO R21,PROCEED STRAIGHT INTO MANDELA DRIVE,TURN LEFT INTO BOSMAN STREET,PROCEED STRAIGHT INTO PRETORIA LONG DISTANCE TAXI RANK DROP OFF AND LOAD,AND RETURN BACK SAME ROUTE TO DAVEYTON TAXI RANK.
- 7.1.1.4 BARCELONA TAXI RANK (Origin), RYNFIELD TEMPORARY ALLOCATED TAXI RANK (Destination) -GPEMMBTA0155(1000PD1203E900051305)FROM BARCELONA TAXI RANK LOAD, PROCEED STRAIGHT INTO MORGAN MTEBATEBA ROAD, PROCEED STRAIGHT INTO DURANT ROAD, PROCEED STRAIGHT INTO SPRINGS ROAD DROP OFF AND LOAD, TURN LEFT INTO PRETORIA ROAD DROP OFF AND LOAD, PROCEED STRAIGHT INTO HASSIE PARK IN RYNFIELD DROP OFF AND LOAD AND RETURN BACK SAME ROUTE TO BARCELONA TAXI RANK.
- 7.1.1.5 DAVEYTON CENTRAL TAXI RANK (Origin), ETWATWA EAST LASVEGAS TAXI RANK (Destination) -GPEMMBTA0158(1000P61001JI00051307)FROM DAVEYTON MAIN TAXI RANK LOAD, TURN LEFT INTO EISELEN STREET,TURN RIGHT INTO EISELEN STREET,TURN LEFT INTO KOPPIE MOTIBANG STREET DROP OFF AND LOAD,PROCEED STRAIGHT INTO LONDON CITY STREET DROP OFF AND LOAD,TURN LEFT INTO NGUNGUNYANE STREET DROP OFF AND LOD,TURN RIGHT ITO EMPILWENI STREET DROP OFF AND LOAD,PROCEED STRAIGHT INTO STATION STREET DROP OFF AND LOAD,TURN LEFT INTO EISELEN STREET DROP OFF AND LOAD,TURN LEFT INTO CHRIS HANI DRIVE DROP OFF AND LOAD, TURN RIGHT INTO MADIKIZELA ROAD DROP OFF AND LOAD,TURN RIGHT INTO GUINEA FOUL STREET DROP OFF AND LOAD,PROCEED STRAIGHT INTO MAIN STREET DROP OFF AND LOAD,TURN LEFT INTO EISELEN STREET DROP OFF AND LOAD TURN RIGHT INTO MAIN STREET DROP OFF AND LOAD,TURN LEFT INTO EISELEN STREET DROP OFF AND LOAD TURN RIGHT INTO MAIN STREET DROP OFF AND LOAD,TURN LEFT INTO EISELEN STREET DROP OFF AND LOAD TURN RIGHT INTO ETWATWA EAST (LASVEGAS) TAXI RANK DROP OFF AND LOAD AND RETURN BACK SAME ROUTE TO DAVEYTON MAIN TAXI RANK.

### 7.1.1.5 BENONI STATION TAXI RANK (Origin), Polokwane Indian Centre Taxi rank (Destination) -

GPEMM(BTA-LD)0137(1000P150023G10198710)BENONI STATION TAXI RANK TO POLOKWANE TAXI RANK FROM BENONI STATION TAXI RANK LOAD, TURN RIGHT INTO LUTON ROAD, TURN LEFT INTO LIVERPOOL STREET, TURN RIGHT INTO HARPUR STREET, TURN LEFT INTO BUNYAN STREET, PROCEED STRAIGHT AND JOIN GREAT NORTH, TURN RIGHT INTO HIGH ROAD, PROCEED STRAIGHT AND JOIN R23, TURN RIGHT INTO R21, OFF RAMP INTO NI NORTH, TURN LEFT INTO R101, PROCEED STRAIGHT AND PASS NABOOMSPRUIT, POTGIETERRUS, PROCEED STRAIGHT WITH R101, PROCEED STRAIGHT INTO POLOKWANE TOWNLANDS, TURN RIGHT INTO POLOKWANE TAXI RANK DROP OFF AND LOAD AND RETURN BACK SAME ROUTE TO BENONI STATION TAXI RANK.

7.1.1.5 BENONI STATION TAXI RANK (Origin), Kwamhlanga (Kwamahlanga) (Destination) -GPEMM(BTALD)0101(1000P18201D610198778)FROM BENONI STATION TAXI RANK LOAD, PROCEED STRAIGHT INTO LUTON ROAD, TURN LEFT INTO LIVERPOOL ROAD, TURN RIGHT INTO HARPUR AVENUE, TURN RIGHT INTO VOORTREKKER STREET, TURN LEFT INTO RANGEVIEW ROAD, PROCEED STRAIGHT AND JOIN SNAKE ROAD, PROCEED STRAIGHT AND JOIN PRETORIA ROAD, PROCEED STRAIGHT AND JOIN R25, BAPSFONTEIN ROAD, TURN LEFT INTO R568, PROCEED STRAIGHT INTO EKANGALA DROP OFF ALONG THE ROUTE, PROCEED STRAIGHT INTO KWAMHLANGA DROP OFF ALONG THE ROUTE, PROCEED STRAIGHT AND TURN RIGHT INTO KWA MHLANGA TAXI RANK DROP OFF AND LOAD AND RETURN BACK SAME ROUTE TO BENONI STATION TAXI RANK.

- 7.1.1.5 Benoni Taxi Rank (Origin), Leporogong(Lebowakgomo) (Lepelle-Nkumpi Rural) (Destination) -GPEMM(BTALD)0138B(1000XP520ALB10198777)FROM BENONI STATION TAXI RANK LOAD,ITURN LEFT INTO LUTON ROAD,TURN LEFT INTO LIVERPOOL ROAD, TURN RIGHT INTO HAPUR AVENUE,TURN LEFT INTO BUNYAN STREET,PROCEED STRAIGHT AND JOIN GREAT NORTH, TURN RIGHT INTO HIGH ROAD,TURN RIGHT INTO R21,OFF-RAMP AND TURN RIGHT INTO N1, OFF-RAMP AND TURN RIGHT INTO SETTLERS, PROCEED STRAIGHT AND PASS ROADTAN, ZEBEDIELA, GROOTHOEK, TURN RIGHT TO LEBOWA-KGOMO, HABAKUK CHIKOANE TAXI RANK DROP OFF AND LOAD AND RETURN BACK SAME ROUTE TO BENONI STATION TAXI RANK.
- 7.1.1.5 DAVEYTON MAIN TAXI RANK (Origin), Graskop (Graskop) (Destination) -GPEMM(BTALD)0159(1001K08200XO10225148)FROM DAVEYTON TAXI RANK TO MATIBIDI TAXI RANK.

# FORWARD JOURNEY:

FROM DAVEYTON MAIN TAXI RANK, DAVEYTON, DISTRICT BENONI IN EKURHULENI METROPOLITAN MUNICIPALITY AT GAUTENG PROVINCE, PROCEED TO HEALD STREET, TURN LEFT INTO KINGSWAY AND CONTINUE WITH KINGSWAY TO THE R22 ON-RAMP. PROCEED ALONG THE R22 TO WITBANK WHERE THE R22 BECOMES THE N4. CONTINUE ON THE N4 VIA MIDDLEBURG TO BELFAST. AT BELFAST TURN ONTO THE R540 TO LYDENBURG AT LYDENBURG TURN ONTO THE R36 AND TRAVEL VIA OHRIGSTAD TO MOGABA WHERETHE VEHILCE WILL TURN ONTO R532 AND TRAVEL TO 96 MATIBIDI LOCATION, SITUATED ON ELANDSFONTEIN 435, DISTRUCT PLIGRIMS REST IN MPUMALANGA PROVINCE.

### **RETURN JOURNEY:**

FROM 96 MATIBIDI LOCATION, SITUATED ON ELANDSFONTEIN 435 DISTRICT PILGRIMS REST, THE VEHICLE WILL TRAVEL ALONG R532 TO MOGABA AND THEN TURN ONTO THE R36 AND TRAVEL VIA OHRIGSTAD TO LYDENBURG AT LYDENBURG THE VEHICLE WILL TURN ONTO THE R540 AND TRAVEL TO BELFAST AT BELFAST CONTINUE ON THE N4 VIA MIDDLEBURG PROCEED ALONG N4 TO WITBANK WHERE THE N4 BECOMES THE R22 TAKE THE R22 OFF-RAMP AND TRAVEL TO KINGSWAY AND CONTINUE WITH KINGSWAY TURNING RIGHT INTO HEALD STREET AND PROCEED TO DAVEYTON MAIN TAXI RANK, DAVEYTON DISTRICT BENONI AT EKURHULENI METROPOLITAN MUNICIPALITY IN GAUTENG PROVINCE.

- 7.1.1.5 DAVEYTON CENTRAL TAXI RANK (Origin), Ermelo (Ermelo) (Destination) -GPEMM(BTALD)0140(1001JU82026010198869)FROM DAVEYTON CBD TAXI RANK LOAD,TURN RIGHT INTO EISELEN STREET,PROCEED STRAIGHT AND JOIN HEALD STREET, TURN RIGHT KINGSWAY ROAD, TURN LEFT INTO PAUL KRUGER ROAD R51,TURN LEFT INTO FOURTH STREET, TURN LEFT INTO ERMELO ROAD R29 ,PROCEED STRAIGHT AND PASS BETHAL N17 ,PROCEED STRAIGHT AND TURN RIGHT INTO ERMELO TAXI RANK DROP OFF AND LOAD AND RETURN BACK SAME ROUTE TO DAVEYTON CBD TAXI RANK.
- 7.1.1.5 Daveyton Central (Daveyton Central) (Origin), Bushbuckridge (Bushbuckridge Rural) (Destination) -GPEMM(BTALD)0144(1000P8820AMP10198781)FROM DAVEYTON CBD TAXI RANK LOAD ,TURN RIGHT INTO EISELEN STREET,PROCEED STRAIGHT AND JOIN HEALD STREET, TURN RIGHT INTO KINGSWAY STREET, TURN LEFT INTO PAUL KRUGER ROAD R51, TURN LEFT INTO N12 WITBANK, PROCEED STRAIGHT AND JOIN N4,TURN LEFT INTO R40 WHITE RIVER,DROP OFF ALONG THE ROUTE,PROCEED STRAIGHT WITH R40 TO HAZYVIEW DROP OFF,PROCEED STRAIGHT INTO PAULIAN DRO OFF,PROCEED STRAIGHT WITH R40 TO BUSHBUCKRIDGE TAXI RANK DROP OFF AND LOAD AND RETURN BACK SAME ROUTE TO DAVEYTON CBD TAXI RANK.

- 7.1.1.5 BENONI STATION TAXI RANK (Origin), Jane Furse Taxi rank(Ngwaritsi) (Destination) -GPEMM(BTALD)0143(1000P15000ZM10198782)FROM BENONI STATION RAXI RANK LOAD TURN LEFT INOT LUTON ROAD TURN RIGHT INTO LIVERPOOL ROAD TURN LEFT IOHARPUR STREET TURN RIGHT INO VOORTREEKEER TURN LEFT IO SNAKE ROAD PROCEED STRAIGHT ADNJOIN PRETORIA ROAD PROCEED STRAIGHT INO BAPSFONTEIN R25 PROCEED STRAIGHT INTO BRONKHORSTSPRUIT PROCEES INO DENNILTON PROCEED STRAIGHT INO GROBLESDAL PROCEED INTO STRAIGHT INO MOTETEMA PROCEED STRAIGHT INO TEFELKOP PROCEED STRAIGHT INTO MOSTERLOOS PROCEED STRAIGHT INO VLEISBOOM (MALAITA) PROCEED STRAIGHT INO NEBO PROCEED STRAIGHT INO GLENCOWIE PROCEED STRAIGHT INTO JANE FURSE TAXI RANK DROP OFF AND LOAD AND RETURN BACK SME ROUTE TO BENONI STATION TAXI RANK. KRUGER ROAD R51 TURN LEFT INTO N12 WITBANK PROCEED STRAIGHT AND JOIN N4 TURN LEFT INTO R40 WHIT RIVER DROP OFF ALONG THE ROUTE PROCEED STRAIGHT WITH R40 TO RETURN BACK SAME ROUTE TO DAVEYTON CBD TAXI RANK.
- 7.1.1.5 Daveyton Central (Daveyton Central) (Origin), Umtata Main Rank (Destination) -GPEMM(BTALD)0120A1(1000P830014B10198780)FROM DAVEYTON CBD TAXI RANK LOAD, TURN RIGHT INTO EISELEN STREET, PROCEED STRAIGHT INTO HEADLD STREET, TURN RIGHT INTO KINGSWAY ROAD, TURN LEFT INTO PAUL KRUGER ROAD R51, TURN RIGHT INTO N12, PROCEED STRAIGHT AND PASS HEIDELBURG, VILLIERS, WARDEN , HARRY SMITH, ESCOURT, MOOI RIVER , HOWICK, OFF RAMP INTO R99, TURN RIGHT INTO PIETERMARITZBURG, PROCEED STRAIGHT AMND PASS THE FOLLWING TOWNS RICHMOND, IXOPO, DROP OFF, PROCEED STRAIGHT AINOT UM, ZIMKHULU TAXI RANK DROP OFF, PROCEED STRAIGHT INTO KOKSTAD, DROP OFF, PROCEED STRAIGHT INTO MOUNT AYLIFF, DROP OFF, PROCEED STRAIGHT INTO MOUNT FRERE, DROP OFF, PROCEED STRAIGHT INTO QUMBU DROP OFF, PROCEED STRAIGHT INTO TSOLO DROP OFF, PROCEED STRAIGHT AND TURN RIGHT INTO MADEIRA STREET INTO EAGLES STREET TEMPORARY ALLOCATED TAXI RANK AND RETUIRN BACK SAME ROUTE TO DAVEYTTON CBD TAXI RANK.
- 7.1.1.5 Daveyton Central (Daveyton Central) (Origin), Umtata Main Rank (Destination) -GPEMM(BTALD)0120(1000P830014B10198779)FROM DAVEYTON CBD TAXI RANK LOAD, TURN RIGHT INTO EISELEN STREET, PROCEED STRAIGHT INTO HEALD STREET, TURN RIGHT INTO KINGSWAY ROAD, TURN LEFT INTO PAUL KRUGER ROAD R51, TURN RIGHT INTO N12, TURN LEFT INTO N1, TURN RIGHT INTO 12, PROCEED STRAIGHT AND PASS THE FOLLOWING TOWNS SASOL, KROONSTAD, VENTERSBURG, WYNBURG, BLOEMFONTEIN, RIEDERSBURG, SMITHFIELD, ROUXVILLE, PROCEED STRAIGHT INTO ALIWAL NORTH, DROP OFF, PROCEED STRAIGHT INTO JAMESTOWN DROP OFF, PROCEED STRAIGHT INTO DODRECHT DROP OFF, PROCEED STRAIGHT INTO INDWE DROP OFF, PROCEED STRAIGHT INTO ELLIOT DROP OFF, PROCEED STRAIGHT INTO CALA DROP OFF, PROCEED STRAIGHT INTO ENGCOBO, DROP OFF, PROCEED STRAIGHT INTO UMTATA EAGLES TEMPORARY ALLOCATED TAXI RANK, DROP OFF AND LOD AND RETURN BACK SAME ROUTE TO DAVEYTON CBD TAXI RANK.
- 7.1.1.6 DUNSWART STATION TAXI RANK (Origin), Dennilton (Greater Groblersdal Rural) (Destination) -GPEMM(BTALD)0145(1001JS5200UX10198863)FROM DUNSWART STATION TAXI RANK LOAD, TURN LEFT INTO COMMISIONER STREET,TURN RIGHT INTO MAIN REEF,PROCEED STRAIGHT INTO PRINCESS, PROCEED STRAIGHT AND JOIN NEW MODDER ROAD,TURN LEFT INTO SNAKE ROAD,INTO PRETORIA ROAD, PROCEED STRAIGHT INTO R25 (BAPSFONTEIN),PROCEED STRAIGHT AND PASS BRONKHORSTPRUIT,PROCEED STRAIGHT AND PASS VERENA DROP OFF ALONG THE ROUTE,PROCEED STRAIGHT INTO DENNILTON, TURN RIGHT INTO DENNILTON TAXI RANK DROP OFF AND LOAD AND RETURN SAME ROUTE TO DUNSWART STATION AXI RANK.
- 7.1.1.6 BENONI STATION TAXI RANK (Origin), Piet Retief (Piet Retief) (Destination) -GPEMM(BTALD)0141(1000P18201I410198861)FROM BENONI STATION TAXI RANK LOAD, TURN LEFT INTO LUTON ROAD, TURN RIGHT INTO LIVERPOOL ROAD, TURN LEFT INTO LANCASTER ROAD,TURN LEFT INTO R23,TURN RIGHT INTO MAIN REEF ROAD, TURN RIGHT INTO R51,TURN LEFT INTO FOURTH STREET,TURN LEFT INTO R29,ERMELO ROAD,PROCEED STRAIGHT AND PASS BETHAL N17,PROCEED STRAIGHT INTO ERMELLO R29,PROCEED STRAIGHT AND TURN RIGHT INTO PIET RETIEF,TURN RIGHT INTO VOORTREKKER STREET INTO PIET RETIEF TAXI RANK DROP OFF AND LOAD AND RETURN BACK SAME ROUTE TO BENONI STATION TAXI RANK.
- 7.1.1.6 Daveyton Central (Daveyton Central) (Origin), Burgersfort Taxi Rank (Destination) -GPEMM(BTALD)0147(1000P85000ZA10198850)FROM DAVEYTON CBD TAXI RANK LOAD ,TURN RIGHT INTO EISELEN STREET,PROCEED STRAIGHT AND JOIN HEALD STREET, TURN RIGHT INTO KINGSWAY STREET, TURN LEFT INTO PAUL KRUGER ROAD R51, TURN LEFT INTO N12 WITBANK, PROCEED STRAIGHT AND JOIN N4,PROCEED STRAIGHT AND PASS TOLL GATE,TURN LEFT INTO VAN DYKSDRIFT,TURN RIGHT INTO HOSPITAL ROAD,PROCEED STRAIGHT INTO CHURCH STREET,TURN RIGHT INTO COWAN NTULI STREET,TURN LEFT INTO MEYER STREET,PROCEED STRAIGHT INTO R555,PROCEED STRAIGHT AND PASS

STEELPOORT, TURN RIGHT INTO R555, TURN LEFT INTO BURGESFORT TAXI RANK DROP OFF AND LOAD AND RETURN BACK SAME ROUTE TO DAVEYTON CBD TAXI RANK.

- 7.1.1.6 DUNSWART STATION TAXI RANK (Origin), SIYABUSWA TAXI RANK (Destination) -GPEMM(BTALD)0166(1001JS10024O10198864)FROM DUNSWART STATION TAXI RANK LOAD, TURN LEFT COMMISSIONER STREET, TURN RIGHT INTO MAIN REEF ROAD PROCEED STRAIGHT AND JOIN PRINCESS AVENUE, PROCEED STRAIGHT AND JOIN NEW MODDER ROAD,TURN LEFT INTO SNAKE ROAD,PROCEED STRAIGHT AND JOIN PRETORIA ROAD, PROCEED STRAIGHT AND JOIN BAPSFONTAIN R25, TURN LEFT INTO EKANDUSTRIA R568,PROCEED STRAIGHT AND PASS KWA-MHLANGA, PROCEED STRAIGHT AND PASS VAALBANK TURN RIGHT INTO MAPHOHLA INTO SIYABUSWA TAXI RANK DROP OFF AND LOAD AND RETURN BACK SAME ROUTE TO DUNSWART STATION TAXI RANK.
- 7.1.1.6 BENONI STATION TAXI RANK (Origin), Groblersdal (Groblersdal) (Destination) -GPEMM(BTALD)0169(1000P15201NM10198865)FROM BENONI STATION TAXI RANK LOAD, TURN LEFT INTO LUTON ROAD, TURN LEFT INTO LIVERPOOL ROAD, TURN RIGHT INTO HARPUR AVENUE, TURN RIGHT INTO VOORTREKKER STREET, TURN LEFT INTO R23, PROCEED STRAIGHT AND JOIN SNAKE ROAD, PROCEED STRAIGHT AND JOIN PRETORIA ROAD R25 (BAPSFONTEIN), PROCEED STRAIGHT AND PASS BRONKHORSPRUIT, PAS VERENA, PROCEED STRAIGHT AND PASS DENNILTON .TURNRIGHTITNO R25, PROCEED STRAIGHT AND JOIN VAN RIEBEECK STREET, TURN RIGHT INTO VOORTREKKER STREET, TURN LEFT INTO KLIP STREET INTO GROBLERSDAL TAXI RANK DROP OFF AND LOAD AND RETURN BACK SAME ROUTE TO BENONI STATION TAXI RANK.
- 7.1.1.6 BENONI STATION TAXI RANK (Origin), Vryheid Taxi Rank (Destination) -GPEMM(BTALD)1133(1000P12001A410198868)BENONI STATION TAXI RANK VRYHEID TAXI RANK FROM BENONI STATION TAXI RANK LOAD, TURN RIGHT INTO LUTON ROAD, TURN RIGHT INTO LIVERPOOL STREET, TURN LEFT INTO LANCASTER ROAD, TURN RIGHT INTO R23 HEIDELBURG ROAD, TURN LEFT INTO N3, TURN LEFT ITNO R23, PROCEED STRAIGHT INTO BALFOUR ROAD, PROCEED STRAIGHT INTO STANDERTON, TURN RIGHT INTO WALTER SISULU DRIVE, TURN LEFT INTO DR. NELSON MANDELA DRIVE, RETURN BACK TO R23, PROCEED STRAIGHT INTO DAN PIENAAR STREET IN VOLKRUST, TURN LEFT INTO JOUBERT STREET, TURN RIGHT INTO LAINGSNEK STREET, PROCEED STRAIGHT INTO N11, PROCEED STRAIGHT AND TURN RIGHT INTO ALLEN STREET IN NEW CASTLE INTO NEWCASTLE TAXI RANK DROP OFF TURN LEFT INTO ALLEN STREET, PROCEED STRAIGHT AND JOIN N11, PROCEED STRAIGHT AND TURN LEFT INTO R68, TURN LEFT INTO R621, PROCEED STRAIGHT INTO KARREL LANDMAN STREET, TURN LEFT INTO VICTORIA STREET, INTO DUNDEE TAXI RANK DROP OFF, PROCEED STRAIGHT INTO R34, PROCEED STRAIGHT AND PASS KNGSLEY, BLOODRIVER, PROCEED STRAIGHT INTO CHURH STREEET, TURNLEFT INTO VRYHEID TAXI RANK DROP OFF AND LOAD AND RETURN BACK SAME ROUTE TO BENONI STATION TAXI RANK.

1) AOGPGP0125522 2) MP HLAKUDI 7302286033082	3) 7692 MOKWAPANE STREET, DAVEYTON, BENONI,
0	1520 Benoni Taxi Association
4) not available New OL	5) 1 x 15 (Seating)
6)	Gazette Number: EKU - New App 31 (10 Sep 2018)

7.1.) Proposed List of Routes

7.1.1.) Minibus taxi-type service

- 7.1.1.1. BARCELONA TAXI RANK (Origin), DUNSWART STATION TAXI RANK (Destination) -GPEMMBTA0111(1000P81000J100050971)FROM BARCELONA TAXI RANK LOAD, PROCEED STRAIGHT INTO ETWATWA WEST TAXI RANK LOAD,PROCEED STRAIGHT INTO KOPIE MOTEBANG AVENUE,TURN RIGHT INTO HOLLFONTEIN ROAD,TURN RIGHT INTO N12,OFF RAMP INTO ATLAS ROAD, TURN RIGHT INTO COMMISIONER STREET,PROCEED STRAIGHT INTO DUNSWARD STATION TAXI RANK DROP OFF AND LOAD AND RETURN BACK SAME ROUTE TO BARCELONA TAXI RANK.
- 7.1.1.2. DAVEYTON MAIN TAXI RANK (Origin), DUNSWART STATION TAXI RANK (Destination) -GPEMMBTA0112(1000XP1000P800050972)FROM DAVEYTON MAIN TAXI RANK LOAD,PROCEED STRAIGHT INTO EISELEN STREET,PROCEED STRAIGHT AND JOIN HEALD STREET,PROCEED STRAIGHT INTO DAVEYTON ROAD,TURN RIGHT INTO NEW MODDER ROAD,PROCEED STRAIGHT AND JOIN AMPHILL AVENUE,PROCEED STRAIGHT AND JOIN MAIN REEF ROAD,TURN LEFT INTO COMMISSIONER STREET,TURN RIGHT INTO DUNSWART TAXI RANK DROP OFF AND LOAD AND RETURN BACK SAME ROUTE TO DAVEYTON MAIN TAXI RANK.
- 7.1.1.3. BENONI MARKET TAXI RANK (Origin), MAMKELI STREET TEMPORARY ALLOCATED TAXI RANK (WATTVILLE) (Destination) - GPEMMBTA0115(1000XP1000P100050973)FROM BENONI MARKET TAXI RANK LOAD, TURN RIGHT INTO LURTON ROAD, TURN LEFT INTO BIRMINGHAM ROAD, TURN RIGHT INTO READING ROAD, PROCEED

STRAIGHT AND JOIN MABUYA STREET DROP OFF AND LOAD, TURN LEFT INTO DUBE STREET DROP OFF AND LOAD, PROCEED STRAIGHT AND TURN RIGHT INTO XABA STREET DROP OFF AND LOAD, PROCEED STRAIGHT INTO MAMKELI STREET DROP OFF AND LOAD AND RETURN BACK SAME ROUTE TO BENONI MARKET TAXI RANK.

- 7.1.1.4. BENONI STATION TAXI RANK (Origin), PRETORIA BOSMAN STATION TAXI RANK (Destination) -GPEMMBTA0114(1000P71000L810050975)FROM BENONI STATION TAXI RANK LOAD,PROCEED STRAIGHT INTO LURTON ROAD, TURN LEFT INTO LIVERPOOL STREET,TURN RIGHT INTO HARPUR AVENUE,TURN LEFT INTO BUNYAN STREET,PROCEED STRAIGHT AND JOIN GREAT NORTH ROAD,TURN RIGHT INTO HIGH ROAD,PROCEED STRAIGHT AND JOIN R25 (OLIFANTS ROAD) TURN RIGHT INTO FREEWAY R21,PROCEED STRAIGHT INTO MANDELA DRIVE ,TURN LEFT INTO BOSMAN STREET, PROCEED STRAIGHT INTO BOSMAN STATION TAXI RANK DROP OFF AND LOAD AND RETURN BACK SAME ROUTE TO BENONI TAXI RANK.
- 7.1.1.5. BENONI STATION TAXI RANK (Origin), DAVEYTON MAIN TAXI RANK (Destination) -GPEMMBTA0113(1000XP1001FJ10050974)FROM BENONI STATION TAXI RANK LOAD, TURN LEFT INTO LIVERPOOL ROAD, TURN RIGHT INTO HARPER AVENUE, TURN RIGHT INTO VOORTREKKER STREET, TURN LEFT INTO SNAKE ROAD, TURN RIGHT INTO MAIN REEF ROAD, TURN LEFT INTO DAVEYTON ROAD, PROCEED STRAIGHT AND JOIN HEALD STREET, PROCEED STRAIGHT INTO PHASWANE STREET DROP OFF AND LOAD, PROCEED STRAIGHT INTO NGOMANE STREET DROP OFF AND LOAD, PROCEED STRAIGHT INTO MOLOAD, PROCEED STRAIGHT INTO DUNGENI STREET DROP OFF AND LOAD, PROCEED STRAIGHT INTO MOCKE STREET DROP OFF AND LOAD, PROCEED STRAIGHT INTO RAMZA STREET DROP OFF AND LOAD, PROCEED STRAIGHT INTO SEHOKO STREET DROP OFF AND LOAD, PROCEED STRAIGHT INTO MOCKE STREET DROP OFF AND LOAD, PROCEED STRAIGHT INTO RAMZA STREET DROP OFF AND LOAD, PROCEED STRAIGHT INTO ITHONGA STREET DROP OFF AND LOAD, PROCEED STRAIGHT INTO ISIGALO STREET DROP OFF AND LOAD, PROCEED STRAIGHT INTO GUMEDE STREET DROP OFF AND LOAD, PROCEED STRAIGHT INTO TURTON STREET DROP OFF AND LOAD, PROCEED STRAIGHT INTO MOLOKO STREET DROP OFF AND LOAD, PROCEED STRAIGHT INTO GUMEDE STREET DROP OFF AND LOAD, PROCEED STRAIGHT INTO TURTON STREET DROP OFF AND LOAD, PROCEED STRAIGHT INTO MOLOKO STREET DROP OFF AND LOAD, PROCEED STRAIGHT INTO INAMA STREET, TURN LEFT INTO SEYISO STREET, TURN RIGHT INTO MOLOKO STREET , TURN RIGHT INTO INAMA STREET, TURN LEFT INTO EISELEN STREET, PROCEED STRAIGHT INTO DAVEYTON MAIN TAXI RANK DROP OFF AND LOAD AND RETURN BACK SAME ROUTE TO BENONI STATION TAXI RANK.
- 7.1.1.6. LAKESIDE TAXI RANK (Lake Side Mall) (Origin), SEYISO & EISELEN STREET TEMPORARY ALLOCATED TAXI RANK (DAVEYTON) (Destination) - GPEMMBTA0103(1384361A2UYM00050996)FROM TEMPORARY ALLOCATED TAXI RANK NEXT TO LAKESIDE MALL IN BENONI LOAD, TURN LEFT INTO VOORTREKKER STREET, TURN LEFT INTO KEMPSTON STREET, TURN RIGHT INTO WILLSTEAD STREET, TURN LEFT INTO PRINCESS STREET.PROCEED STRAIGHT AND JOIN NEW MODDER ROAD.TURN LEFT INTO DAVEYTON ROAD.PROCEED STRAIGHT INTO HEALD STREET DROP OFF AND LOAD, PROCEED STRAIGHT INTO MATHEWSON STREET DROP OFF AND LOAD, PROCEED STRAIGHT INTO PHASWANA STREET DROP OFF AND LOAD, PROCEED STREET INTO NGOMANE STREET DROP OFF AND LOAD, PROCEED STRAIGHT INTO MPISANE STREET DROP OFF AND LOAD, PROCEED STRAIGHT INTO TRAFFIC CIRCLE DROP OFF AND LOAD, PROCEED STRAIGHT INTO EISELEN STREEET DROP OFF AND LOAD, PROCEED STRAIGHT INTO DAVEYTON MALL TAXI RANK DROP OFF AND LOAD, PROCEED STRAIGHT INTO EISELEN AND DUNGENI STREET DROP OFF AND LOAD, PROCEED STRAIGHT INTO WESLEY PROCEED STRAIGHT INTO GUMEDE STREET PROCEED STRAIGHT INTO THITHA THEATRE DROP OFF AND LOAD, PROCEED STRAIGHT INTO TUTON STREET DROP OFF AND LOAD, PROCEED STRAIGHT INTO CATHOLIC CHURCH DROP OFF AND LOAD PROCEED STRAIGHT INTO GUMBI STREET DROP OFF AND LOAD, PROCEEED STRAIGHT INTO KWA KHUMALO SHOP DROP OFF AND LOAD, PROCEED STRAIGHT INTO POLONY PASSAGE DROP OFF AND LOAD , PROCEED STRAIGHT INTO NKABINDE STREET DROP OFF AND LOAD, PROCEED STRAIGHT INTO BHEKUZULU AND EISELEN STREET DROP OFF AND LOAD, PROCEED STRAIGHT INTO INAMA STREET DROP OFF AND LOAD.PROCEED STRAIGHT INTO SEYISO AND EISELEN TEMPORARY ALLOCATED TAXI RANK DROP- OFF AND LOAD AND RETURN BACK SAME ROUTE TO LAKESIDE TAXI RANK.
- 7.1.1.7. BENONI STATION TAXI RANK (Origin), OAKMOOR A (OAKMOOR STATION) (Destination) -GPEMMBTA0121(1000P11000J000050997)FROM BENONI STATION TAXI RANK LOAD,TURN LEFT INTO LURTON ROAD,TURN LEFT INTO LIVERPOOL ROAD, TURN RIGHT INTO HARPUR AVENUE,TURN LEFT INTO BUNYAN STREET, PROCEED STRAIGHT INTO GREAT NORTH ROAD,TURN RIGHT INTO HIGH ROAD,PROCEED STRAIGHT INTO R23,TURN RIGHT INTO WORTHS STREET,TURN LEFT INTO OAKMORE STATION TAXI RANK DROP OFF AND LOAD AND RETURN BACK SAME ROUTE TO BENONI STATION TAXI RANK.
- 7.1.1.8. BARCELONA TAXI RANK (Origin), RYNFIELD TEMPORARY ALLOCATED TAXI RANK (Destination) -GPEMMBTA0133(1000PD1203E900050994)FROM BARCELONA TAXI RANK LOAD,PROCEED STRAIGHT INTO MORGAN MTEBATEBA ROAD,PROCEED STRAIGHT INTO DURANT ROAD, PROCEED STRAIGHT INTO SPRINGS ROAD DROP OFF AND LOAD,TURN LEFT INTO PRETORIA ROAD DROP OFF AND LOAD,PROCEED STRAIGHT INTO HASSIE PARK IN RYNFIELD DROP OFF AND LOAD AND RETURN BACK SAME ROUTE TO BARCELONA TAXI RANK.
- 7.1.1.9. DAVEYTON CENTRAL TAXI RANK (Origin), ATLASVILLE TAXI RANK (Destination) -GPEMMBTA0134(1000P81000P700050995)FROM DAVEYTON CENTRAL TAXI RANK LOAD, PROCEED STRAIGHT INTO TURTON STREET, PROCEED STRAIGHT AND JOIN LURRIE ROAD, TURN LEFT INTO KERK STREET, TURN LEFT INTO R51 PAUL KRUGER ROAD, DROP OFF AND LOAD, TURN RIGHT INTO BEDFONTEIN ROAD DROP OFF AND LOAD, TURN RIGHT INTO N12, OFF RAMP AND TURN RIGHT INTO ATLAS ROAD DROP OFF AND LOAD ALONG THE ROUTE, TURN RIGHT INTO FINCH ROAD, TURN LEFT INTO ATLAS TAXI RANK DROP OFF AND LOAD

AND RETURN BACK SAME ROUTE TO DAVEYTON CENTRAL TAXI RANK.

- 7.1.1.1 LAS VEGAS TAXI RANK (ETWATWA) (Origin), SPRINGS STATION MAIN TAXI RANK (Destination) -GPEMMBTA0132(1000BX1000P500050993)FROM LASVEGAS TAXI RANK (ETWATWA) LOAD,TURN LEFT INTO EISELEN STREET,TURN RIGHT INTO R555, PROCEED STRAIGHT INTO PANSY STREET,PROCEED STRAIGHT INTO MAIN WELGEDACHT DROP OFF AND LOAD,TURN LEFT INTO R29 SPRINGS ROAD DROP OFF AND LOAD,TURN RIGHT INTO SECOND STREET DROP OFF AND LOAD,PROCEED STRAIGHT INTO SPRINGS STATION TAXI RANK DROP OFF AND LOAD AND RETURN BACK SAME ROUTE TO LASVEGAS TAXI RANK(ETWATWA).
- 7.1.1.1 BENONI STATION TAXI RANK (Origin), BARCELONA TAXI RANK (Destination) -GPEMMBTA0119(1000P11000PD00050981)FROM BENONI STATION TAXI RANK LOAD, TURN LEFT INTO LURTON ROAD, TURN LEFT INTO LIVERPOOL ROAD, TURN RIGHT INTO HAPUR AVENUE, TURN LEFT INTO BUNYAN STREET, TURN RIGHT INTO N12, OFF-RAMP AND TURN LEFT INTO PUTFONTEIN ROAD DROP OFF AND LOAD, TURN LEFT INTO R51 DROP OFF AND LOAD, PROCEED STRAIGHT INTO DURANT ROAD DROP OFF AND LOAD, PROCEED STRAIGHT INTO MORGAN TEBATABA ROAD DROP OFF AND LOAD, PROCEED STRAIGHT INTO BARCELONA TAXI RANK DROP OFF AND LOAD AND RETURN BACK SAME ROUTE TO BENONI STATION TAXI RANK,
- 7.1.1.1 LAKESIDE TAXI RANK (Lake Side Mall) (Origin), DUNGENI (Daveyton) (Destination) -GPEMMBTA0102(1000P21383T900050992)FROM LAKESIDE MALL TAXI RANK LOAD, TURN LEFT INTO VOORTREKKER STREET, TURN LEFT INTO KEMPSTON STREET, TURN RIGHT INTO WILLSTEAD STREET, TURN LEFT INTO PRINCESS STREET, PROCEED STRAIGHT AND JOIN NEW MODDE ROAD, TURN LEFT INTO DAVEYTON ROAD, PROCEED STRAIGHT INTO HEALD STREET DROP OFF AND LOAD , PROCEED STRAIGHT INTO MATHEWSON STREET DROP OFF AND LOAD, PROCEED STRAIGHT INTO BRITS STREET DROP OFF AND LOAD, U-TURN AT MATHEWSON STREET, TURN LEFT INTO SEHOKO STREET DROP OFF AND LOAD, PROCEED STRAIGHT INTO THONGA STREET DROP OFF AND LOAD, TURN LEFT INTO DUNGENI STREET DROP OFF AND LOAD, U-TURN AT DUNGENI STREET, INTO EISELEN STREET DROP OFF AND LOAD AND RETURN BACK SAME ROUTE TO LAKESIDE TAXI RANK.
- 7.1.1.1 DAVEYTON MAIN TAXI RANK (Origin), OAKMORE STATION TAXI RANK (Destination) -GPEMMBTA0118(1000J21000J300050980)FROM DAVEYTON MAIN TAXI RANK LOAD, TURN RIGHT INTO EISELEN STREET, PROCEED STRAIGHT INTO HEALD STREET, TURN RIGHT INTO KINGSWAY ROAD, TURN RIGHT INTO R51, TURN LEFT INTO SPRINGS ROAD, PROCEED STRAIGHT AND TURN RIGHT INTO PRETORIA ROAD, TURN LEFT INTO PUTFONTEIN ROAD, TURN RIGHT INTO R23, TURN RIGHT INTO OLD PRETORIA ROAD, TURN LEFT INTO OAKMOOR STATION TAXI RANK DROP OFF AND LOAD AND RETURN BACK SAME ROUTE TO DAVEYTON MAIN TAXI RANK.
- 7.1.1.1 DAVEYTON MAIN TAXI RANK (Origin), NORTHMEAD TAXI RANK (Destination) -GPEMMBTA0131(1205LB1000P500050976)FROM DAVEYTON TAXI RANK LOAD, PROCEED STRAIGHT INTO TURTON STREET, PROCEED STRAIGHT INTO LURRIE ROAD, TURN LEFT INTO KERK STREET, TURN LEFT INTO R51, TURN RIGHT INTO PUTFONTEIN ROAD, TURN RIGHT INTO N12, OFF RAMP INTO SNAKE ROAD, TURN RIGHT INTO PRETORIA ROAD, TURN LEFT INTO ELEVENTH STREET, TURN RIGHT INTO O'LERRYMEIL STREET, PROCEED STRAIGHT INTO STOCKROSS STREET, PROCEED STRAIGHT AND JOIN HANNEKOM STREET, PROCEED STRAIGHT INTO WEBB STREET DROP OFF AND LOAD, TURN RIGHT INTO GREAT NBORTH ROAD DROP OFF AND LOAD, TURN LEFT INTO HOSPITAL ROAD DROP OFF AND LOAD, TURN LEFT INTO NORTHMEAD TAXI RANK DROP OFF AND LOAD AND RETURN BACK SAME ROUTE TO DAVEYTON TAXI RANK.
- 7.1.1.1 ETWATWA EAST LASVEGAS TAXI RANK (Origin), BENONI TRAFFIC CIRCLE CORNER OF LIVERPOOL, BIRNMINGHAM & READING STREET (Destination) - GPEMMBTA0116(1000P81000XP00050977)FROM ETWATWA EAST LASVEGAS TAXI RANK LOAD,INTO EISELEN STREET,PROCEED STRAIGHT AND TURN RIGHT INTO MADIKIZELA STREET,TURN RIGHT INTO HOLLFONTEIN PROCEED STRAIGHT AND JOIN N12, OFF RAMP INTO SNAKE ROAD TURN RIGHT INTO NEW MODDER ROAD,PROCEED STRAIGHT AND JOIN AMPHILL ROAD DROP OFF AND LOAD, TURN LEFT INTO TOM JONES STREET DROP OFF AND LOAD,TURN RIGHT INTO HAPUR AVENUE DROP OFF AND LOAD, TURN LEFT INTO LIVERPOOL ROAD,TURN RIGHT INTO LURTON ROAD DROP OFF AND LOAD,TURN LEFT INTO BIRMINGHAM ROAD DROP OFF AND LOAD,PROCEED STRAIGHT INTO TRAFFIC CIRCLE AT BIRMINGHAM,LIVERPOOL AND READING DROP OFF AND LOAD AND RETURN BACK SAME ROUTE TO ETWATWA EAST LASVEGAS TAXI RANK.
- 7.1.1.1 ETWATWA EAST LASVEGAS TAXI RANK (Origin), HOSPITAL ROAD TAXI RANK (FARAMEYER) (Destination) -GPEMMBTA0105(1001JI1000KP00051274)FROM ETWATWA EAST LASVEGAS TAXI RANK LOAD,PROCEED STRAIGHT EISELEN STREET,TURN RIGHT INTO MADIKIZELA STREET ,PROCEED STRAIGHT AND TURN RIGHT INTO HOLLFONTEIN ROAD,TURN RIGHT INTO N12,OFF RAMP INTO TOM JONES,TURN RIGHT INTO GREAT NORTH ROAD,TURN LEFT INTO MAIN STREET,TURN RIGHT INTO BAYLEY STREET,PROCEED STRAIGHT INTO SOUTH STREET,PROCEED STRAIGHT INTO KEI ROAD,TURN LEFT INTO HOSPITAL ROAD TAXI RANK DROP OFF AND LOAD AND RETURN BACK SAME ROUTE TO THWATHWA EAST LASVEGAS TAXI RANK.
- 7.1.1.1 BARCELONA TAXI RANK & ETWATWA WEST TAXI RANK (Origin), HOSPITAL ROAD TAXI RANK (FARAMEYER) 450

(Destination) - GPEMMBTA0105A1(1000PD1000KP00051275)FROM BARCELONA TAXI RANK LOAD,PROCEED STRAIGHT INTO ETWATWA WEST TAXI RANK LOAD,PROCEED STRAIGHT INTO KOPIE MOTEBANG AVENUE,TURN RIGHT INTO HOLLFONTEIN ROAD,TURN RIGHT INTO N12,OFF RAMP INTO TOM JONES,TURN RIGHT INTO GREAT NORTH ROAD,TURN LEFT INTO MAIN STREET,TURN RIGHT INTO BAYLEY STREET,PROCEED STRAIGHT INTO SOUTHY STREET,PROCEED STRAIGHT INTO KEI ROAD,TURN LEFT INTO HOSPITAL ROAD TAXI RANK DROP OFF AND LOAD AND RETURN BACK SAME ROUTE TO THWATHWA EAST LASVEGAS TAXI RANK.

- 7.1.1.1 LAKESIDE TAXI RANK (Lake Side Mall) (Origin), SEYISO & EISELEN STREET TEMPORARY ALLOCATED TAXI RANK (DAVEYTON) (Destination) - GPEMMBTA0103A5(1000P21000P800051272)FROM TEMPORARY ALLOCATED TAXI RANK NEXT TO LAKESIDE MALL IN BENONI LOAD,TURN RIGHT INTO VOORTREKKER STREET,PROCEED STRAIGHT AND JOIN 7TH STREET,TURN RIGHT INTO 5TH STREEET,TURN LEFT INTO 2ND STREET DROP OFF AND LOAD,TURN RIGHT INTO ELEVENTH STREET DROP OFF AND LOAD,TURN LEFT INTO PRETORIA ROAD DROP OFF AND LOAD,TURN RIGHT INTO SPRINGS ROAD R51 DROP OFF AND LOAD,TURN RIGHT INTO CONCOURT STREET/SENTRAST STREET DROP OFF AND LOAD,TURN LEFT INTO TOTIUS STREET DROP OFF AND LOAD,TURN RIGHT AND JOIN SPRINGS ROAD DROP OFFAND LOAD,TURN RIGHT INTO KINGSWAY ROAD DROP OFF AND LOAD,TURN LEFT INTO HEALD STREET, DROP OFF AND LOAD AND PROCEED STRAIGHT INTO VARIOUS ALTERNATIVES,DROP OFF AND LOAD AND RETURN BACK TO LAKESIDE TAXI RANK.
- 7.1.1.1 SEYISO & EISELEN STREET TEMPORARY ALLOCATED TAXI RANK (DAVEYTON) (Origin), BENONI TRAFFIC CIRCLE CORNER OF LIVERPOOL, BIRNMINGHAM & READING STREET (Destination) GPEMMBTA0104(1000P81000XP00051273)FROM SEYISO & EISELEN TEMPORARY ALLOCATED TAXI RANK LOAD, TURN RIGHT INTO MOCKE STREET, TURN RIGHT5 INTO EISELEN STREET, PROCEED STRAIGHT INTO HEALD STREET, PROCEED STRAIGHT INTO DAVEYTON ROAD, TURN RIGHT INTO NEW MODDER ROAD, TURN RIGHT INTO AMPHILL AVENUE DROP OFF AND LOAD ALONG THE ROUTE, PROCEED STRAIGHT INTO KIMBOLTON ROAD DROP OFF ANHD LOAD ALONG THE ROUTE, PROCEED STRAIGHT INTO LUVERPOOL ROAD, TURN RIGHT INTO LUTON ROAD DROP OFF AND LOAD ALONG THE ROUTE, PROCEED STRAIGHT INTO LIVERPOOL ROAD, TURN RIGHT INTO LUTON ROAD DROP OFF AND LOAD ALONG THE ROUTE, PROCEED STRAIGHT INTO TURN LEFT INTO BIRMINGHAM ROAD DROP OFF AND LOAD ALONG THE ROUTE PROCEED STRAIGHT INTO TURN LEFT INTO BIRMINGHAM AND READING STREET DROP OFF AND LOAD AND RETRUN BACK SAME ROUTE TO SEYISO & EISELEN TEMPORARY ALLOCATED TAXI RANK. ORIGIN & DESTINATION VISA VERSA??????
- 7.1.1.2 LAKESIDE TAXI RANK (Lake Side Mall) (Origin), SEYISO & EISELEN STREET TEMPORARY ALLOCATED TAXI RANK (DAVEYTON) (Destination) - GPEMMBTA0103A4(1000P21000P800051271)FROM TEMPORARY ALLOCATED TAXI RANK NEXT TO LAKESIDE MALL LOAD,TURN LEFT INTO VOORTREKKER STREET,TURN LEFT INTO KEMPSTON STREET,TURN RIGHT INTO WILLSTEAD STREET,TURN LEFT INTO PRINCESS STREET,PROCEED STRAIGHT AND JOIN NEW MODDE ROAD,TURN LEFT INTO DAVEYTON ROAD,PROCEED STRAIGHT INTO HEALD STREET DROP OFF AND LOAD,PROCEED STRAIGHT AND JOIN EISELEN STREET,TURN LEFT INTO MOCKE STREET DROP OFF AND LOAD,PROCEED STRAIGHT AND TURN LEFT INTO EISELEN STREET,PROCEED STRAIGHT INTO SEYISO AND EISELEN TEMPORARY ALLOCATED TAXI RANK DROP OFF AND LOAD,AND RETURN BACK SAME ROUTE TO LAKESIDE TAXI RANK.
- 7.1.1.2 LAKESIDE TAXI RANK (Lake Side Mall) (Origin), SEYISO & EISELEN STREET TEMPORARY ALLOCATED TAXI RANK (DAVEYTON) (Destination) - GPEMMBTA0103A3(1000P21000P800051269)FROM TEMPORARY ALLOCATED TAXI RANK NEXT TO LAKESIDE MALL IN BENONI LOAD,TURN LEFT INTO VOORTREKKER STREET,TURN LEFT INTO KEMPSTON STREET,TURN RIGHT INTO WILLSTEAD STREET,TURN LEFT INTO PRINCESS STREET,PROCEED STRAIGHT AND JOIN NEW MODDER ROAD,TURN LEFT INTO DAVEYTON ROAD,PROCEED STRAIGHT INTO HEALD STREET DROP OFF AND LOAD,TURN LEFT INTO NGOMANI STREET DROP OFF AND LOAD,TUN RIGHT INTO SIGALO STREET DROP OFF AND LOAD,TURN RIGHT INTI GIJA STREET DROP-OFF AND LOAD,PROCEED STRAIGHT INTO HLAKWANE STREET DROP OFF AND LOAD,PROCEED STRAIGHT INTO EISELEN DROP OFF AND LOAD,PROCEED STRAIGHT INTO SEYISO AND EISELEN STREET TEMPORARY ALLCATED TAXI RANK DROP OFF AND LOAD AND RETURN BACK SAME ROUTE TO LAKESIDE MALL TAXI RANK(BENONI).
- 7.1.1.2 LAKESIDE TAXI RANK (Lake Side Mall) (Origin), SEYISO & EISELEN STREET TEMPORARY ALLOCATED TAXI RANK (DAVEYTON) (Destination) - GPEMMBTA0103A1(1000P21000P800051265)FROM TEMPORARY ALLOCATED TAXI RANK NEXT TO LAKESIDE MALL IN BENONI LOAD,TURN LEFT INTO VOORTREKKER STREET,TURN LEFT INTO KEMPSTON STREET,TURN RIGHT INTO WILLSTEAD STREET,TURN LEFT INTO PRINCESS STREET,PROCEED STRAIGHT AND JOIN NEW MODDER ROAD,TURN LEFT INTO DAVEYTON ROAD,PROCEED STRAIGHT INTO HEALD STREET DROP OFF AND LOAD ,PROCEED STRAIGHT INTO MATHEWSON STREET DROP OFF AND LOAD,PROCEED STRAIGHT INTO BRITS STREET DROP OFF AND LOAD,U-TURN AT MATHEWSON STREET,TURN LEFT INTO SEHOKO STREET DROP OFF AND LOAD,PROCEED STRAIGHT INTO THONGA STREET DROP OFF AND LOAD, TURN LEFT INTO DUNGENI STREET DROP OFF AND LOAD,U-TURN AT DUNGENI STREET, INTO EISELEN STREET TEMPORARY ALLOCATED TAXI RANK DROP OFF AND LOAD,U-TURN AT DUNGENI STREET, INTO EISELEN STREET TEMPORARY ALLOCATED TAXI RANK DROP OFF AND LOAD AND RETURN BACK SAME ROUTE TO LAKESIDE TAXI RANK.
- 7.1.1.2 LAKESIDE TAXI RANK (Lake Side Mall) (Origin), SEYISO & EISELEN STREET TEMPORARY ALLOCATED TAXI RANK (DAVEYTON) (Destination) - GPEMMBTA0103A2(1000P21000P800051268)FROM TEMPORARY ALLOCATED TAXI RANK NEXT TO LAKESIDE MALL IN BENONI LOAD,TURN LEFT INTO VOORTREKKER STREET,TURN LEFT INTO KEMPSTON STREET,TURN RIGHT INTO WILLSTEAD STREET,TURN LEFT INTO PRINCESS

STREET.PROCEED STRAIGHT AND JOIN NEW MODDER ROAD.TURN LEFT INTO DAVEYTON ROAD.PROCEED STRAIGHT INTO HEALD STREET DROP OFF AND LOAD, PROCEED STRAIGHT INTO MATHEWSON STREET DROP OFF AND LOAD, TURN LEFT INTO PHASWANA STREET DROP OFF AND LOAD, PROCEED STRAIGHT AND TURN RIGHT INTO SEHOKO STREET DROP OFF AND LOAD, PROCEED STRAIGHT INTO THONGA STREET, DROP OFF AND LOAD , PROCEED STRAIGHT INTO RHAMZA STREET DROP OFF AND LOAD, PROCEED STRAIGHT AND TURN RIGHT INTO GUMEDE STREET DROP- OFF AND LOAD, TURN LEFT INTO MOCKE STREET DROP OFF AND LOAD ,TURN LEFT INTO EISELEN STREET DROP-OFF AND LOAD,PROCEED STRAIGHT INTO EISELEN STREET TEMPORARY ALLOCATED TAXI RANK DROP OFF AND LOAD AND RETURN BACK SAME ROUTE TO LAKESIDE MALL TAXI RANK(BENONI).

- 7.1.1.2 BENONI STATION TAXI RANK (Origin), OAKMORE STATION TAXI RANK (Destination) -GPEMMBTA0129(1000P81000OS00051007)FROM BENONI STATION TAXI RANK LOAD, TURN LEFT INTO LURTON ROAD, TURN LEFT INTO LIVERPOOL ROAD, TURN RIGHT INTO HARPUR AVENUE, TURN LEFT INTO BUNYAN STREET, PROCEED STRAIGHT INTO GREAT NORTH ROAD, TURN RIGHT INTO HIGH ROAD, PROCEED STRAIGHT INTO R23, TURN RIGHT INTO WORTHS STREET, TURN LEFT INTO OAKMORE STATION TAXI RANK DROP OFF AND LOAD AND RETURN BACK SAME ROUTE TO BENONI STATION TAXI RANK.
- 7.1.1.2 DAVEYTON MAIN TAXI RANK (Origin), APEX-INDUSTRIES TAXI RANK (Destination) -GPEMMBTA0130(1000J11000P500051009)FROM DAVEYTON TAXI RANK LOAD.TURN RIGHT INTO EISELEN STREET, PROCEED STRAIGHT INTO HEALD STREET, PROCEED STRAIGHT INTO DAVEYTON ROAD, TURN LEFT INTO MAIN REEF ROAD, TURN RIGHT INTO APEX ROAD DROP OFF AND LOAD, TURN LEFT INTO DE TROIT ROAD TURN RIGHT INTO APEX STREET IN APEX INDUSTRIES DROP OFF AND LOAD AND RETURN BACK SAME ROUTE TO DAVEYTON TAXI RANK.
- 7.1.1.2 BENONI STATION TAXI RANK (Origin), BARCELONA TAXI RANK (Destination) -GPEMMBTA0127(1000P81000PM10051005)FROM BENONI STATION TAXI RANK LOAD, TURN LEFT INTO LURTON ROAD, TURN LEFT INTO LIVERPOOL ROAD, TURN RIGHT INTO HAPUR AVENUE, TURN LEFT INTO BUNYAN STREET TURN RIGHT INTO N12. OFF-RAMP AND TURN LEFT INTO PUTFONTEIN ROAD DROP OFF AND LOAD, TURN LEFT INTO R51 DROP OFF AND LOAD, PROCEED STRAIGHT INTO DURANT ROAD DROP OFF AND LOAD, PROCEED STRAIGHT INTO MORGAN TEBATABA ROAD DROP OFF AND LOAD, PROCEED STRAIGHT INTO BARCELONA TAXI RANK DROP OFF AND LOAD AND RETURN BACK SAME ROUTE TO BENONI STATION TAXI RANK.
- 7.1.1.2 BENONI STATION TAXI RANK (Origin), KEMPTON PARK STATION TAXI RANK (Destination) -GPEMMBTA0128(1000J41000P800051006)FROM BENONI STATION TAXI RANK LOAD, TURN LEFT INTO LURTON ROAD, TURN LEFT INTO LIVERPOOL ROAD, TURN RIGHT INTO HAPUR AVENUE, TURN LEFT INTO BUNYAN STREET , PROCEED STRAIGHT INTO GREAT NORTH ROAD, POMONA M32, TURN LEFT INTO ALBERTROSS ROAD, TURN RIGHT INTO LANGHOVEN STREET, TURN LEFT INTO CENTRAL AVENUE, TURN LEFT INTO PRETORIA ROAD, TURN RIGHT INTO KEPMTON PARK STATION TAXI RANK DROP OFF AND LOAD AND RETURN BACK SAME ROUTE TO BENONI STATION TAXI RANK.
- 7.1.1.2 LAS VEGAS TAXI RANK (ETWATWA) (Origin), ATLASVILLE TAXI RANK (Destination) -GPEMMBTA0126(1000PE1205LI00051004)FROM LASVEGAS TAXI RANK(ETWATWA) LOAD, TURN LEFT INTO EISELEN STREET, TURN RIGHT INTO MADIKIZELA STREET, TURN RIGHT INTO HOLLFONTEIN ROAD, TURN RIGHT INTO N12, OFF RAMP AND TURN RIGHT INTO ATLAS ROAD DROP OFF AND LOAD, TURN RIGHT INTO FINCH ROAD, TURN LEFT INTO FINCH ROAD DROP OFF AND LOAD AND RETURN BACK SAME ROUTE TO ETWATWA TAXI RANK (ETWATWA).
- 7.1.1.2 DAVEYTON CENTRAL TAXI RANK (Origin), ATLASVILLE TAXI RANK (Destination) -GPEMMBTA0125(1000P81205LI00051002)FROM DAVEYTON CENTRAL TAXI RANK LOAD, PROCEED STRAIGHT INTO TURTON STREET PROCEED STRAIGHT AND JOIN LURRIE ROAD TURN LEFT INTO KERK STREET TURN LEFT INTO R51 PAUL KRUGER ROAD, DROP OFF AND LOAD, TURN RIGHT INTO BEDFONTEIN ROAD DROP OFF AND LOAD, TURN RIGHT INTO N12, OFF RAMP AND TURN RIGHT INTO ATLAS ROAD DROP OFF AND LOAD ALONG THE ROUTE TURN RIGHT INTO FINCH ROAD TURN LEFT INTO ATLAS TAXI RANK DROP OFF AND LOAD AND RETURN BACK SAME ROUTE TO DAVEYTON CENTRAL TAXI RANK.
- 7.1.1.3 DUNSWART STATION TAXI RANK (Origin), ATLAS TAXI RANK (Destination) -GPEMMBTA0123(1000P81000J400050998)FROM DUNSWART STATION TAXI RANK LOAD, TURN LEFT INTO COMMISIONER STREET, TURN RIGHT INTO MAIN REEF ROAD, TURN LEFT INTO EDWARD STREET DROP OFF AND LOAD, TURN RIGHT INTO SUNNYSIDE STREET DROP OFF AND LOAD, TURN RIGHT INTO LAKEFIELD ROAD DROP OFF AND LOAD, PROCEED STRAIGHT INTO MAIN REEF ROAD DROP OFF AND LOAD, TURN LEFT INTO FUELED STREET DROP OFF AND L0AD, PROCEED STRAIGHT INTO MERCURY STREET DROP OFF AND LOAD, PROCEED STRAIGHT INTO ATLAS TAXI RANK DROP OFF AND LOAD AND RETURN BACK SAME ROUTE TO DUNSWART STATION TAXI RANK.
- 7.1.1.3 LAS VEGAS TAXI RANK (ETWATWA) (Origin), SPRINGS STATION MAIN TAXI RANK (Destination) -GPEMMBTA0124(1000PE1000OS00051000)FROM LASVEGAS TAXI RANK (ETHWATHWA) LOAD, TURN LEFT INTO EISELEN STREET, TURN RIGHT INTO R555, PROCEED STRAIGHT INTO PANSY STREET, PROCEED STRAIGHT

INTO MAIN WELGEDACHT DROP OFF AND LOAD, TURN LEFT INTO R29 SPRINGS ROAD DROP OFF AND LOAD, TURN RIGHT INTO SECOND STREET DROP OFF AND LOAD, PROCEED STRAIGHT INTO SPRINGS STATION TAXI RANK DROP OFF AND LOAD AND RETURN BACK SAME ROUTE TO LASVEGAS TAXI RANK(ETHWATHWA).

- 7.1.1.3 DAVEYTON MAIN TAXI RANK (Origin), MAMELODI DENNEBOOM TAXI RANK (Destination) -GPEMMBTA0136(1000P81000PM10051299)FROM DAVEYTON MAIN TAXI RANK LOAD, TURN LEFT INTO EISELEN STREET, TURN LEFT INTO TURTON STREET PROCEED STRAIGHT AND JOIN LURRIE ROAD, TURN RIGHT INTO KERK STREET, TURN LEFT INTO GELDENHUIS ROAD, TURN RIGHT INTO R25 BAPSFONTEIN ROAD, TURN LEFT INTO WAPADRAND LYNWOOD ROAD, PROCEED STRAIGHT INTO SIMON VERMOOD ROAD, TURN RIGHT INTO WATLOO ROAD TURN RIGHT INTO TSAMAYA ROAD, TURN RIGHT INTO MAMELODI DENNEBOOM TAXI RANK DROP 0FF AND LOAD AND RETURN BACK SAME TO DAVEYTON MAIN TAXI RANK.
- 7.1.1.3 ETWATWA WEST TAXI RANK (Origin), BENONI TRAFFIC CIRCLE CORNER OF LIVERPOOL, BIRNMINGHAM & READING STREET (Destination) GPEMMBTA0116A2(1001JI1000XP00051289)FROM BARCELONA TAXI RANK LOAD,PROCEED STRAIGHT INTO ETWATWA WEST TAXI RANK LOAD,PROCEED STRAIGHT INTO KOPIE MOTEBANG AVENUE,TURN RIGHT INTO HOLLFONTEIN ROAD,TURN RIGHT INTO N12,OFF RAMP INTO SNAKE ROAD,TURN RIGHT INTO NEW MODDER ROAD,PROCEED STRAIGHT AND JOIN AMPHILL ROAD DROP OFF AND LOAD, TURN LEFT INTO KIMBOLTON ROAD DROP OFF AND LOAD,PROCEED STRAIGHT AND JOIN LIVERPOOL ROAD,TURN RIGHT INTO LURTON ROAD DROP OFF AND LOAD,TURN LEFT INTO BIRMINGHAM ROAD DROP OFF AND LOAD,PROCEED STRAIGHT INTO BIRMINGHAM ROAD DROP OFF AND LOAD,PROCEED STRAIGHT INTO TRAFFIC CIRCLE AT BIRMINGHAM,LIVERPOOL AND READING STREET DROP OFF AND LOAD AND RETURN BACK SAME ROUTE TO ETWATWA WEST TAXI RANK.
- 7.1.1.3 LAS VEGAS TAXI RANK (ETWATWA) (Origin), ATLAS TAXI RANK (Destination) -GPEMMBTA0135(1000PE1205LI00051298)FROM LASVEGAS TAXI RANK(ETWATWA) LOAD, TURN LEFT INTO EISELEN STREET, TURN RIGHT INTO MADIKIZELA STREET, TURN RIGHT INTO HOLLFONTEIN ROAD, TURN RIGHT INTO N12, OFF RAMP AND TURN RIGHT INTO ATLAS ROAD DROP OFF AND LOAD, TURN RIGHT INTO FINCH ROAD, TURN LEFT INTO FINCH ROADAT ATLAS TAXI RANK DROP OFF AND LOAD AND RETURN BACK SAME ROUTE TO LASVEGAS TAXI RANK(ETWATWA).
- 7.1.1.3 LAKESIDE TAXI RANK (Lake Side Mall) (Origin), FOURWAY STOP BP GARAGE TEMPORARY ALLOCATED TAXI RANK (BAPSFONTEIN) (Destination) - GPEMMBTA0110(1000P21000P800051282)FROM BENONI LAKESIDE TAXI RANK LOAD, TURN RIGHT INTO VOORTREKKER STREET, PROCEED AND JOIN SEVENTH STREET, TURN RIGHT INTO FIFTH STREET, TURN LEFT INTO PRETORIA ROAD, PROCEED STRAIGHT INTO BAPSFONTEIN FOURWAY STOP BP GARAGE TEMPORARY ALLOCATED TAXI RANK DROP OFF AND LOAD AND RETURN BACK SAME ROUTE TO BENONI LAKESIDE TAXI RANK.
- 7.1.1.3 ETWATWA WEST TAXI RANK (Origin), BENONI TRAFFIC CIRCLE CORNER OF LIVERPOOL, BIRNMINGHAM & READING STREET (Destination) GPEMMBTA0116A1(1001JI1000XP00051288)FROM BARCELONA TAXI RANK LOAD,PROCEED STRAIGHT INTO ETWATWA WEST TAXI RANK LOAD,PROCEED STRAIGHT INTO KOPIE MOTEBANG AVENUE,TURN RIGHT INTO HOLLFONTEIN ROAD,TURN RIGHT INTO N12,OFF RAMP INTO TOM JONES,TURN RIGHT INTO HARPUR STREET DROP OFF AND LOAD,TURN LEFT INTO LIVERPOOL STREET DROP OFF AND LOAD ,TURN LEFT INTO BIRMINGHAM ROAD DROP OFF AND LOAD,PROCEED STRAIGHT INTO BIRMINGHAM ROAD DROP OFF AND LOAD,PROCEED STRAIGHT INTO AND READING STREET DROP OFF AND LOAD AND RETURN BACK SAME ROUTE TO ETWATWA WEST TAXI RANK.
- 7.1.1.3 DAVEYTON CENTRAL TAXI RANK (Origin), FARAMEYER HOSPITAL ROAD TAXI RANK (Destination) -GPEMMBTA0108(1000P81000KP00051280)FROM DAVEYTON CENTRAL TAXI RANK LOAD, PROCEED STRAIGHT INTO TURTON STREET, PROCEED STRAIGHT AND JOIN LURRIE ROAD, TURN LEFT INTO KERK STREET, PROCEED STRAIGHT INTO KINGSWAY ROAD, TURN RIGHT INTO PUTFONTEIN, PROCEED STRAIGHT INTO N12, TURN LEFT INTO TOM JONES STREET, TURN RIGHT INTO GREAT NORTH ROAD, TURN LEFT INTO MAIN ROAD, TURN RIGHT INTO BAILEY ROAD, PROCEED STRAIGHT AND JOIN MERCURY STREET, TURN RIGHT INTO SOUTHY STREET, PROCEED STRAIGHT INTO KEI STREET, PROCEED STRAIGHT INTO HOSPITAL ROAD TURN LEFT INTO HOSPITAL TAXI RANK DROP OFF AND LOAD AND RETURN BACK SAME ROUTE TO DAVEYTON CENTRAL TAXI RANK.
- 7.1.1.3 LAKESIDE TAXI RANK (Lake Side Mall) (Origin), NORTHMEAD TAXI RANK (Destination) -GPEMMBTA0109(1000P21000J400051281)FROM BENONI LAKESIDE TAXI RANK LOAD, PROCEED STRAIGHT INTO KEMPSTON STREET, TURN RIGHT INTO VOORTREKKER STREET, PROCEED STRAIGHT AND JOIN SEVENTH STREET, TURN RIGHT INTO WEBB STREET, PROCEED STRAIGHT AND JOIN HANNEKOM STREET, TURN LEFT INTO OAK STREET, PROCEED STRAIGHT AND JOIN BENONI ROAD, TURN RIGHT INTO QUEENSBERRY STREET DROP OFF AND LOAD, TURN LEFT AND TURN RIGHT INTO HIGH ROAD, PROCEED STRAIGHT INTO GREAT NORTH ROAD DROP OFF AND LOAD, TURN RIGHT INTO BAILEY STREET DROP OFF AND LOAD, PROCEED STRAIGHT INTO STOCKROSS STREET, PROCEED STRAIGHT INTO SOUTHY STREET DROP OFF AND LOAD, PROCEED STRAIGHT INTO MAIN ROAD, PROCEED STRAIGHT INTO NORTHMEAD TAXI RANK DROP OFF AND LOAD AND RETURN BACK SAME ROUTE BACK TO BENONI LAKESIDE TAXI RANK.

- 7.1.1.3 ETWATWA EAST LASVEGAS TAXI RANK (Origin), DUNSWART STATION TAXI RANK (Destination) -GPEMMBTA0107(1001JI1000J200051278)FROM ETWATWA EAST LASVEGAS TAXI RANK LOAD,PROCEED STRAIGHT INTO EISELEN STREET,TURN RIGHT INTO MADIKIZELA STREET ,PROCEED STRAIGHT AND TURN RIGHT INTO HOLLFONTEIN ROAD,TURN RIGHT INTO N12,OFF RAMP INTO ATLAS ROAD,TURN RIGHT INTO COMMISIONER STREET,PROCEED STRAIGHT INTO DUNSWARD STATION TAXI RANK DROP OFF AND LOAD AND RETURN BACK SAME ROUTE TO THWATHWA EAST LASVEGAS TAXI RANK.
- 7.1.1.4 ETWATWA WEST TAXI RANK (Origin), DUNSWART STATION TAXI RANK (Destination) -GPEMMBTA0107A1(1001JI1000J300051279)FROM BARCELONA TAXI RANK LOAD,PROCEED STRAIGHT INTO TWATWA WEST TAXI RANK LOAD,PROCEED STRAIGHT INTO KOPIE MOTEBANG AVENUE,TURN RIGHT INTO HOLLFONTEIN ROAD,TURN RIGHT INTO N12,OFF RAMP INTO ATLAS ROAD, TURN RIGHT INTO COMMISIONER STREET,PROCEED STRAIGHT INTO DUNSWARD STATION TAXI RANK DROP OFF AND LOAD AND RETURN BACK SAME ROUTE TO TWATWA WEST TAXI RANK.
- 7.1.1.4 ETWATWA EAST LASVEGAS TAXI RANK (Origin), HOSPITAL ROAD TAXI RANK (NORTHMEAD) (Destination) -GPEMMBTA0106(1001JI1000KP00051276)FROM ETWATWA EAST LASVEGAS TAXI RANK LOAD,PROCEED STRAIGHT INTO EISELEN STREET, TURN RIGHT INTO MADIKIZELA STREET,TURN RIGHT INTO HOLLFONTEIN ROAD TURN RIGHT INTO N12,OFF RAMP INTO SNAKE ROAD,TURN RIGHT INTO PRETORIA ROAD,TURN LEFT INTO 11TH STREET,TURN RIGHT INTO O'LLERYMEIL STREET DROP- OFF AND LOAD,PROCEED STRAIGHT INTO STOCKROS STREET,DROP OFF AND LOAD,PROCEED STRAIGHT INTO HANNEKOM STREET DROP OFF AND LOAD ALONG THE ROUTE,PROCEED STRAIGHT INTO OAKS STREET DROP OFF AND LOAD ALONG THE ROUTE,PROCEED STRAIGHT INTO GREAT NORTH ROAD DROP OFF ALONG THE ROUTE,PROCEED STRAIGHT INTO HOSPITAL ROAD DROP OFF,PROCEED STRAIGHT INTO WEBB STREET DROP OFF,PROCEED STRAIGHT INTO HOSPITAL ROAD TAXI RANK DROP OFF AND LOAD AND RETURN BACK SAME ROUTE TO ETWATWA EAST LASVEGAS TAXI RANK.
- 7.1.1.4 ETWATWA WEST TAXI RANK (Origin), HOSPITAL ROAD TAXI RANK (NORTHMEAD) (Destination) -GPEMMBTA0106A1(1001JI1000KP00051277)FROM BARCELONA TAXI RANK LOAD,PROCEED STRAIGHT INTO ETWATWA WEST TAXI RANK LOAD,PROCEED STRAIGHT INTO KOPIE MOTEBANG AVENUE,TURN RIGHT INTO HOLLFONTEIN ROAD,TURN RIGHT INTO N12,OFF RAMP INTO SNAKE ROAD,TURN RIGHT INTO PRETORIA ROAD,TURN LEFT INTO 11TH STREET,TURN RIGHT INTO O'LLERYMEIL STREET DROP- OFF AND LOAD,PROCEED STRAIGHT INTO STOCKROS STREET,DROP OFF AND LOAD,PROCEED STRAIGHT INTO HANNEKOM STREET DROP OFF AND LOAD ALONG THE ROUTE,PROCEED STRAIGHT INTO OAKS STREET DROP OFF AND LOAD ALONG THE ROUTE,PROCEED STRAIGHT INTO OAKS STREET ALONG THE ROUTE,PROCEED STRAIGHT INTO HOSPITAL ROAD DROP OFF,PROCEED STRAIGHT INTO WEBB STREET DROP OFF,PROCEED STRAIGHT INTO HOSPITAL ROAD TAXI RANK DROP OFF AND LOAD AND RETURN BACK SAME ROUTE TO ETWATWA WEST TAXI RANK.
- 7.1.1.4 Benoni Taxi Rank (Origin), Leporogong(Lebowakgomo) (Lepelle-Nkumpi Rural) (Destination) -GPEMM(BTALD)0138B(1000XP520ALB10198777)FROM BENONI STATION TAXI RANK LOAD,ITURN LEFT INTO LUTON ROAD,TURN LEFT INTO LIVERPOOL ROAD, TURN RIGHT INTO HAPUR AVENUE,TURN LEFT INTO BUNYAN STREET,PROCEED STRAIGHT AND JOIN GREAT NORTH, TURN RIGHT INTO HIGH ROAD,TURN RIGHT INTO R21,OFF-RAMP AND TURN RIGHT INTO N1, OFF-RAMP AND TURN RIGHT INTO SETTLERS, PROCEED STRAIGHT AND PASS ROADTAN, ZEBEDIELA, GROOTHOEK, TURN RIGHT TO LEBOWA-KGOMO, HABAKUK CHIKOANE TAXI RANK DROP OFF AND LOAD AND RETURN BACK SAME ROUTE TO BENONI STATION TAXI RANK.
- 7.1.1.4 BENONI STATION TAXI RANK (Origin), Kwamhlanga (Kwamahlanga) (Destination) -GPEMM(BTALD)0101(1000P18201D610198778)FROM BENONI STATION TAXI RANK LOAD, PROCEED STRAIGHT INTO LUTON ROAD, TURN LEFT INTO LIVERPOOL ROAD, TURN RIGHT INTO HARPUR AVENUE, TURN RIGHT INTO VOORTREKKER STREET, TURN LEFT INTO RANGEVIEW ROAD, PROCEED STRAIGHT AND JOIN SNAKE ROAD, PROCEED STRAIGHT AND JOIN PRETORIA ROAD, PROCEED STRAIGHT AND JOIN R25, BAPSFONTEIN ROAD, TURN LEFT INTO R568, PROCEED STRAIGHT INTO EKANGALA DROP OFF ALONG THE ROUTE, PROCEED STRAIGHT INTO KWAMHLANGA DROP OFF ALONG THE ROUTE, PROCEED STRAIGHT AND TURN RIGHT INTO KWA MHLANGA TAXI RANK DROP OFF AND LOAD AND RETURN BACK SAME ROUTE TO BENONI STATION TAXI RANK.
- 7.1.1.4 BENONI STATION TAXI RANK (Origin), Polokwane Indian Centre Taxi rank (Destination) -GPEMM(BTA-LD)0137(1000P150023G10198710)BENONI STATION TAXI RANK TO POLOKWANE TAXI RANK FROM BENONI STATION TAXI RANK LOAD,TURN RIGHT INTO LUTON ROAD,TURN LEFT INTO LIVERPOOL STREET,TURN RIGHT INTO HARPUR STREET,TURN LEFT INTO BUNYAN STREET,PROCEED STRAIGHT AND JOIN GREAT NORTH,TURN RIGHT INTO HIGH ROAD,PROCEED STRAIGHT AND JOIN R23,TURN RIGHT INTO R21,OFF RAMP INTO NI NORTH,TURN LEFT INTO R101,PROCEED STRAIGHT AND PASS NABOOMSPRUIT,POTGIETERRUS,PROCEED STRAIGHT WITH R101, PROCEED STRAIGHT INTO POLOKWANE TOWNLANDS,TURN RIGHT INTO POLOKWANE TAXI RANK DROP OFF AND LOAD AND RETURN BACK SAME ROUTE TO BENONI STATION TAXI RANK.
- 7.1.1.4 DAVEYTON CENTRAL TAXI RANK (Origin), ETWATWA EAST LASVEGAS TAXI RANK (Destination) -

GPEMMBTA0158(1000P61001JI00051307)FROM DAVEYTON MAIN TAXI RANK LOAD, TURN LEFT INTO EISELEN STREET, TURN RIGHT INTO EISELEN STREET, TURN LEFT INTO KOPPIE MOTIBANG STREET DROP OFF AND LOAD, PROCEED STRAIGHT INTO LONDON CITY STREET DROP OFF AND LOAD, TURN LEFT INTO NGUNGUNYANE STREET DROP OFF AND LOD, TURN RIGHT ITO EMPILWENI STREET DROP OFF AND LOAD, PROCEED STRAIGHT INTO STATION STREET DROP OFF AND LOAD, TURN LEFT INTO EISELEN STREET DROP OFF AND LOAD, TURN LEFT INTO EISELEN STREET DROP OFF AND LOAD, TURN LEFT INTO CHRIS HANI DRIVE DROP OFF AND LOAD, TURN RIGHT INTO MADIKIZELA ROAD DROP OFF AND LOAD, TURN RIGHT INTO GUINEA FOUL STREET DROP OFF AND LOAD, TURN RIGHT INTO EISELEN STREET DROP OFF AND LOAD, TURN RIGHT INTO MAIN STREET DROP OFF AND LOAD, TURN LEFT INTO CHRIS HANI DRIVE DROP OFF AND LOAD, TURN RIGHT INTO MAIN STREET DROP OFF AND LOAD, TURN LEFT DROP OFF AND LOAD, TURN RIGHT INTO EISELEN STREET DROP OFF AND LOAD, TURN RIGHT INTO MAIN STREET DROP OFF AND LOAD, TURN LEFT INTO EISELEN STREET DROP OFF AND LOAD, TURN RIGHT INTO MAIN STREET DROP OFF AND LOAD, TURN LEFT INTO EISELEN STREET DROP OFF AND LOAD, TURN RIGHT INTO EISELEN STREET DROP OFF AND LOAD, TURN RIGHT INTO EISELEN STREET DROP OFF AND LOAD, TURN LEFT INTO EISELEN STREET DROP OFF AND LOAD, TURN RIGHT INTO EISELEN STREET DROP OFF AND LOAD, TURN LEFT INTO EISELEN STREET DROP OFF AND LOAD, TURN LEFT INTO EISELEN STREET DROP OFF AND LOAD, TURN LEFT INTO EISELEN STREET DROP OFF AND LOAD AND TURN RIGHT INTO EISELEN STREET DROP OFF AND LOAD, TURN LEFT INTO EISELEN STREET DROP OFF AND LOAD TURN RIGHT INTO EISELEN STREET DROP OFF AND LOAD, TURN LEFT INTO EISELEN STREET DROP OFF AND LOAD AND RETURN BACK SAME ROUTE TO DAVEYTON MAIN TAXI RANK.

- 7.1.1.4 BARCELONA TAXI RANK (Origin), RYNFIELD TEMPORARY ALLOCATED TAXI RANK (Destination) -GPEMMBTA0155(1000PD1203E900051305)FROM BARCELONA TAXI RANK LOAD,PROCEED STRAIGHT INTO MORGAN MTEBATEBA ROAD,PROCEED STRAIGHT INTO DURANT ROAD, PROCEED STRAIGHT INTO SPRINGS ROAD DROP OFF AND LOAD,TURN LEFT INTO PRETORIA ROAD DROP OFF AND LOAD,PROCEED STRAIGHT INTO HASSIE PARK IN RYNFIELD DROP OFF AND LOAD AND RETURN BACK SAME ROUTE TO BARCELONA TAXI RANK.
- 7.1.1.4 DAVEYTON MAIN TAXI RANK (Origin), PRETORIA LONG DISTANCE TAX RANK (Destination) -GPEMMBTA0156(1000P81001FJ10051306)FROM DAVEYTON TAXI RANK LOAD,PROCEED STRAIGHT INTO EISELEN STREET,TURN LEFT INTO TURTON STREET,PROCEED STRAIGHT INTO LURRIE ROAD,TURN RIGHT INTO KERK STREET,TURN LEFT INTO GELDENHUIS STREET R32,PROCEED STRAIGHT INTO BIRCH ROAD,PROCEED STRAIGHT AND JOIN ELMA ROAD,PROCEED STRAIGHT AND JOIN THIRD STREET,TURN RIGHT INTO R23,TURN RIGHT INTO R21,PROCEED STRAIGHT INTO MANDELA DRIVE,TURN LEFT INTO BOSMAN STREET,PROCEED STRAIGHT INTO PRETORIA LONG DISTANCE TAXI RANK DROP OFF AND LOAD,AND RETURN BACK SAME ROUTE TO DAVEYTON TAXI RANK.
- 7.1.1.4 MAHAMBA TAXI RANK (Origin), KINGSWAY TAXI RANK (Destination) -GPEMMBTA0154(1000BX1000P500051304)FROM APEX INDUSTRIAL TEMPORARY ALLOCATED TAXI RANK LOAD, PROCEED STRAIGHT INTO APEX STREET, TURN RIGHT INTO DE TROIT ROAD, PROCEED STRAIGHT INTO APEX ROAD, TURN LEFT INTO MAIN REEF ROAD, TURN RIGHT INTO R29, TURN LEFT INTO R51 DROP OFF AND LOAD, TURN LEFT INTO KINGSWAY TAXI RANK DROP OFF AND LOAD AND RETURN BACK SAME ROUTE TO APEX INDUSTRIAL TEMPORARY ALLOCATED TAXI RANK.,
- 7.1.1.5 ACTONVILLE CIRCLE TAXI RANK (Origin), KINGSWAY TAXI RANK (Destination) -GPEMMBTA0153(1000BW1000P500051303)FROM ACTONVILLE CIRCLE TAXI RANK LOAD, PROCEED STRAIGHT INTO READING ROAD, TURN LEFT INTO LANCASTER ROAD, TURN LEFT INTO R23, TURN RTGHT INTO MAIN REEF ROAD, TURN LOEFT INTO R29, TURN LEFT INTO R51, DROP OFF AND LOAD, TURN LEFT INTO KINGSWAY TAXI RANK DROP OFF AND LOAD AND RETURN BACK SAME ROUTE TO ACTONVILLE CIRCLE TAXI RANK.
- 7.1.1.5 DAVEYTON MAIN TAXI RANK (Origin), SPRINGS STATION MAIN TAXI RANK (Destination) -GPEMMBTA0142(1000P81000OS00051301)FROM DAVEYTON STATION TAXI RANK LOAD,TURN RIGHT INTO EISELEN STREET, PROCEED STRAIGHT INTO HEALD ROAD,TURN RIGHT INTO KINGSWAY ROAD,TURN LEFT INTO R51 PAUL KRUGER ROAD,TURN LEFT INTO FOURTH AVENUE DROP OFF AND LOAD,TURN RIGHT INTO FIRST AVENUE DROP OFF AND LOAD,TURN LEFT INTO FIRST STREET DROP OFF AND LOAD,PROCEED STRAIGHT INTO SPRINGS STATION TAXI RANK DROP OFF AND LOAD AND RETURN BACK SAME ROUTE TO DAVEYTON MAIN TAXI RANK.
- 7.1.1.5 DUNSWART STATION TAXI RANK (Origin), KINGSWAY TAXI RANK (Destination) -GPEMMBTA0151(1000J31000P500051302)FROM DUNSWART STATION TAXI RANK LOAD, TURN LEFT INTO LINCOLN STREET, TURN RIGHT INTO BENLEY STREET, TURN LEFT INTO READING ROAD, TURN LEFT INTO LANCASTER STREET, TURN LEFT INTO R23, TURN RIGHT INTO MAIN REEF ROAD, TURN LEFT INTO R29, TURN LEFT INTO R51, DROP OFF AND LOAD, TURN LEFT INTO KINGSWAY TAXI RANK DROP OFF LOAD AND RETURN BACK SAME ROUTE TO DUNSWART STATION TAXI RANK.
- 7.1.1.5 NORTHMEAD MALL TAXI RANK (Origin), DAVEYTON MAIN TAXI RANK (Destination) -GPEMMBTA0139(1000J41000P800051300)FROM NORTHMEAD MALL TAXI RANK LOAD, PROCEED STRAIGHT INTO SECOND STREET, TURN LEFT INTO FIFTH STREET, TURN RIGHT INTO SNAKE ROAD, TURN LEFT INTO N12, OFF-RAMP AND TURN LEFT INTO R51 PAUL KRUGER ROAD, TURN RIGHT INTO KINGSWAY ROAD, TURN LEFT INTO HEALD ROAD DROP OFF AND LOAD, TURN LEFT INTO PASWANE STREET DROP OFF AND LOAD, TURN LEFT INTO NGOMANE STREET DROP OFF AND LOAD, TURN RIGHT INTO SEHOKO STREET DROP OFF AND LOAD, PROCEED STRAIGHT INTO SIGALO STREET DROP OFF AND LOAD ALONG THE ROUTE, PROCEED STRAIGHT INTO TONGA STREET DROP OFF ALONG THE ROUTE , PROCEED STRAIGHT INTO RAMZA STREET DROP OFF AND LOAD ALONG THE ROUTE, PROCEED STRAIGHT INTO DUNGENI STREET DROP OFF AND LOAD ALONG THE ROUTE, TURN RIGHT INTO GUMEDE STREETDROP OFF AND LOAD ALONG THE ROUTE, PROCEED STRAIGHT INTO TURTON STREET DROP OFF AND LOAD, PROCEED STRAIGHT INTO MOCKE STREET DROP OFF AND LOAD ALONG THE ROUTE, PROCEED STRAIGHT INTO MOCKE STREET DROP OFF AND LOAD ALONG THE ROUTE, PROCEED STRAIGHT INTO MOCKE STREET DROP OFF AND LOAD ALONG THE ROUTE, PROCEED STRAIGHT INTO MOCKE STREET DROP OFF AND LOAD ALONG THE ROUTE, PROCEED STRAIGHT INTO MOCKE STREET DROP OFF AND LOAD ALONG THE ROUTE, PROCEED STRAIGHT INTO MOCKE STREET DROP OFF AND LOAD ALONG THE ROUTE, PROCEED STRAIGHT INTO MOCKE STREET DROP

LOAD, TURN RIGHT INTO INAMA STREET DROP OFF AND LOAD, TURN LEFT INTO EISELEN STREET DROP OFF AND LOAD ALONG THE ROUTE, PROCEED STRAIGHT INTO DAVEYTON MAIN TAXI RANK DROP OFF AND LOAD AND RETURN BACK SAME ROUTE TO NORTHMEAD MALL TAXI RANK.

- 7.1.1.5 BENONI STATION TAXI RANK (Origin), Groblersdal (Groblersdal) (Destination) -GPEMM(BTALD)0169(1000P15201NM10198865)FROM BENONI STATION TAXI RANK LOAD,TURN LEFT INTO LUTON ROAD,TURN LEFT INTO LIVERPOOL ROAD, TURN RIGHT INTO HARPUR AVENUE, TURN RIGHT INTO VOORTREKKER STREET,TURN LEFT INTO R23, PROCEED STRAIGHT AND JOIN SNAKE ROAD,PROCEED STRAIGHT AND JOIN PRETORIA ROAD R25 (BAPSFONTEIN),PROCEED STRAIGHT AND PASS BRONKHORSPRUIT,PAS VERENA,PROCEED STRAIGHT AND PAASS DENNILTON .TURNRIGHTITNO R25,PROCEED STRAIGHT AND JOIN VAN RIEBEECK STREET,TURN RIGHT INTO VOORTREKKER STREET,TURN LEFT INTO KLIP STREET INTO GROBLERSDAL TAXI RANK DROP OFF AND LOAD AND RETURN BACK SAME ROUTE TO BENONI STATION TAXI RANK.
- 7.1.1.5 BENONI STATION TAXI RANK (Origin), Vryheid Taxi Rank (Destination) -GPEMM(BTALD)1133(1000P12001A410198868)BENONI STATION TAXI RANK VRYHEID TAXI RANK FROM BENONI STATION TAXI RANK LOAD, TURN RIGHT INTO LUTON ROAD, TURN RIGHT INTO LIVERPOOL STREET, TURN LEFT INTO LANCASTER ROAD, TURN RIGHT INTO R23 HEIDELBURG ROAD, TURN LEFT INTO N3, TURN LEFT INTO WALTER SISULU DRIVE, TURN LEFT INTO DR. NELSON MANDELA DRIVE, RETURN BACK TO R23, PROCEED STRAIGHT INTO DAN PIENAAR STREET IN VOLKRUST, TURN LEFT INTO JOUBERT STREET, TURN RIGHT INTO LAINGSNEK STREET, PROCEED STRAIGHT INTO N11, PROCEED STRAIGHT AND TURN RIGHT INTO ALLEN STREET IN NEW CASTLE, INTO NEWCASTLE TAXI RANK DROP OFF, TURN LEFT INTO ALLEN STREET, PROCEED STRAIGHT AND JOIN N11, PROCEED STRAIGHT AND TURN LEFT INTO ALLEN STREET, PROCEED STRAIGHT INTO KARREL LANDMAN STREET, TURN LEFT INTO VICTORIA STREET, INTO DUNDEE TAXI RANK DROP OFF, PROCEED STRAIGHT INTO R34, PROCEED STRAIGHT AND PASS KNGSLEY, BLOODRIVER, PROCEED STRAIGHT INTO CHURH STREET, TURNLEFT INTO VRYHEID TAXI RANK DROP OFF AND LOAD AND RETURN BACK SAME ROUTE TO BENONI STATION TAXI RANK.
- 7.1.1.5 Daveyton Central (Daveyton Central) (Origin), Burgersfort Taxi Rank (Destination) -GPEMM(BTALD)0147(1000P85000ZA10198850)FROM DAVEYTON CBD TAXI RANK LOAD ,TURN RIGHT INTO EISELEN STREET,PROCEED STRAIGHT AND JOIN HEALD STREET, TURN RIGHT INTO KINGSWAY STREET, TURN LEFT INTO PAUL KRUGER ROAD R51, TURN LEFT INTO N12 WITBANK, PROCEED STRAIGHT AND JOIN N4,PROCEED STRAIGHT AND PASS TOLL GATE,TURN LEFT INTO VAN DYKSDRIFT,TURN RIGHT INTO HOSPITAL ROAD,PROCEED STRAIGHT INTO CHURCH STREET,TURN RIGHT INTO COWAN NTULI STREET,TURN LEFT INTO MEYER STREET,PROCEED STRAIGHT INTO R555,PROCEED STRAIGHT AND PASS STEELPOORT, TURN RIGHT INTO R555,TURN LEFT INTO BURGESFORT TAXI RANK DROP OFF AND LOAD AND RETURN BACK SAME ROUTE TO DAVEYTON CBD TAXI RANK.
- 7.1.1.5 BENONI STATION TAXI RANK (Origin), Piet Retief (Piet Retief) (Destination) -GPEMM(BTALD)0141(1000P18201I410198861)FROM BENONI STATION TAXI RANK LOAD, TURN LEFT INTO LUTON ROAD, TURN RIGHT INTO LIVERPOOL ROAD, TURN LEFT INTO LANCASTER ROAD,TURN LEFT INTO R23,TURN RIGHT INTO MAIN REEF ROAD, TURN RIGHT INTO R51,TURN LEFT INTO FOURTH STREET,TURN LEFT INTO R29,ERMELO ROAD,PROCEED STRAIGHT AND PASS BETHAL N17,PROCEED STRAIGHT INTO ERMELLO R29,PROCEED STRAIGHT AND TURN RIGHT INTO PIET RETIEF ,TURN RIGHT INTO VOORTREKKER STREET INTO PIET RETIEF TAXI RANK DROP OFF AND LOAD AND RETURN BACK SAME ROUTE TO BENONI STATION TAXI RANK.
- 7.1.1.5 DUNSWART STATION TAXI RANK (Origin), Dennilton (Greater Groblersdal Rural) (Destination) -GPEMM(BTALD)0145(1001JS5200UX10198863)FROM DUNSWART STATION TAXI RANK LOAD, TURN LEFT INTO COMMISIONER STREET,TURN RIGHT INTO MAIN REEF,PROCEED STRAIGHT INTO PRINCESS, PROCEED STRAIGHT AND JOIN NEW MODDER ROAD,TURN LEFT INTO SNAKE ROAD,INTO PRETORIA ROAD, PROCEED STRAIGHT INTO R25 (BAPSFONTEIN),PROCEED STRAIGHT AND PASS BRONKHORSTPRUIT,PROCEED STRAIGHT AND PASS VERENA DROP OFF ALONG THE ROUTE,PROCEED STRAIGHT INTO DENNILTON, TURN RIGHT INTO DENNILTON TAXI RANK DROP OFF AND LOAD AND RETURN SAME ROUTE TO DUNSWART STATION AXI RANK.
- 7.1.1.5 DUNSWART STATION TAXI RANK (Origin), SIYABUSWA TAXI RANK (Destination) -GPEMM(BTALD)0166(1001JS10024O10198864)FROM DUNSWART STATION TAXI RANK LOAD, TURN LEFT COMMISSIONER STREET, TURN RIGHT INTO MAIN REEF ROAD PROCEED STRAIGHT AND JOIN PRINCESS AVENUE, PROCEED STRAIGHT AND JOIN NEW MODDER ROAD,TURN LEFT INTO SNAKE ROAD,PROCEED STRAIGHT AND JOIN PRETORIA ROAD, PROCEED STRAIGHT AND JOIN BAPSFONTAIN R25, TURN LEFT INTO EKANDUSTRIA R568,PROCEED STRAIGHT AND PASS KWA-MHLANGA, PROCEED STRAIGHT AND PASS VAALBANK TURN RIGHT INTO MAPHOHLA INTO SIYABUSWA TAXI RANK DROP OFF AND LOAD AND RETURN 456

BACK SAME ROUTE TO DUNSWART STATION TAXI RANK.

- 7.1.1.6 Daveyton Central (Daveyton Central) (Origin), Umtata Main Rank (Destination) -GPEMM(BTALD)0120(1000P830014B10198779)FROM DAVEYTON CBD TAXI RANK LOAD, TURN RIGHT INTO EISELEN STREET, PROCEED STRAIGHT INTO HEALD STREET, TURN RIGHT INTO KINGSWAY ROAD, TURN LEFT INTO PAUL KRUGER ROAD R51, TURN RIGHT INTO N12, TURN LEFT INTO N1, TURN RIGHT INTO 12, PROCEED STRAIGHT AND PASS THE FOLLOWING TOWNS SASOL, KROONSTAD, VENTERSBURG, WYNBURG, BLOEMFONTEIN, RIEDERSBURG, SMITHFIELD, ROUXVILLE, PROCEED STRAIGHT INTO ALIWAL NORTH, DROP OFF, PROCEED STRAIGHT INTO JAMESTOWN DROP OFF, PROCEED STRAIGHT INTO DODRECHT DROP OFF, PROCEED STRAIGHT INTO INDWE DROP OFF, PROCEED STRAIGHT INTO ELLIOT DROP OFF, PROCEED STRAIGHT INTO CALA DROP OFF, PROCEED STRAIGHT INTO ENGCOBO, DROP OFF, PROCEED STRAIGHT INTO UMTATA EAGLES TEMPORARY ALLOCATED TAXI RANK, DROP OFF AND LOD AND RETURN BACK SAME ROUTE TO DAVEYTON CBD TAXI RANK.
- 7.1.1.6 Daveyton Central (Daveyton Central) (Origin), Umtata Main Rank (Destination) -GPEMM(BTALD)0120A1(1000P830014B10198780)FROM DAVEYTON CBD TAXI RANK LOAD, TURN RIGHT INTO EISELEN STREET, PROCEED STRAIGHT INTO HEADLD STREET, TURN RIGHT INTO KINGSWAY ROAD, TURN LEFT INTO PAUL KRUGER ROAD R51, TURN RIGHT INTO N12, PROCEED STRAIGHT AND PASS HEIDELBURG, VILLIERS, WARDEN , HARRY SMITH, ESCOURT, MOOI RIVER , HOWICK, OFF RAMP INTO R99, TURN RIGHT INTO PIETERMARITZBURG, PROCEED STRAIGHT ANND PASS THE FOLLWING TOWNS RICHMOND, IXOPO, DROP OFF, PROCEED STRAIGHT AINOT UM, ZIMKHULU TAXI RANK DROP OFF, PROCEED STRAIGHT INTO KOKSTAD, DROP OFF, PROCEED STRAIGHT INTO MOUNT AYLIFF, DROP OFF, PROCEED STRAIGHT INTO MOUNT FRERE, DROP OFF, PROCEED STRAIGHT INTO QUMBU DROP OFF, PROCEED STRAIGHT INTO TSOLO DROP OFF, PROCEED STRAIGHT AND TURN RIGHT INTO MADEIRA STREET INTO EAGLES STREET TEMPORARY ALLOCATED TAXI RANK AND RETUIRN BACK SAME ROUTE TO DAVEYTTON CBD TAXI RANK.
- 7.1.1.6 Daveyton Central (Daveyton Central) (Origin), Bushbuckridge (Bushbuckridge Rural) (Destination) -GPEMM(BTALD)0144(1000P8820AMP10198781)FROM DAVEYTON CBD TAXI RANK LOAD ,TURN RIGHT INTO EISELEN STREET,PROCEED STRAIGHT AND JOIN HEALD STREET, TURN RIGHT INTO KINGSWAY STREET, TURN LEFT INTO PAUL KRUGER ROAD R51, TURN LEFT INTO N12 WITBANK, PROCEED STRAIGHT AND JOIN N4,TURN LEFT INTO R40 WHITE RIVER,DROP OFF ALONG THE ROUTE,PROCEED STRAIGHT WITH R40 TO HAZYVIEW DROP OFF,PROCEED STRAIGHT INTO PAULIAN DRO OFF,PROCEED STRAIGHT WITH R40 TO BUSHBUCKRIDGE TAXI RANK DROP OFF AND LOAD AND RETURN BACK SAME ROUTE TO DAVEYTON CBD TAXI RANK.
- 7.1.1.6 BENONI STATION TAXI RANK (Origin), Jane Furse Taxi rank(Ngwaritsi) (Destination) -GPEMM(BTALD)0143(1000P15000ZM10198782)FROM BENONI STATION RAXI RANK LOAD TURN LEFT INOT LUTON ROAD TURN RIGHT INTO LIVERPOOL ROAD TURN LEFT IOHARPUR STREET TURN RIGHT INO VOORTREEKEER TURN LEFT IO SNAKE ROAD PROCEED STRAIGHT ADNJOIN PRETORIA ROAD PROCEED STRAIGHT INO BAPSFONTEIN R25 PROCEED STRAIGHT INTO BRONKHORSTSPRUIT PROCEES INO DENNILTON PROCEED STRAIGHT INO GROBLESDAL PROCEED INTO STRAIGHT INO MOTETEMA PROCEED STRAIGHT INO TEFELKOP PROCEED STRAIGHT INTO MOSTERLOOS PROCEED STRAIGHT INO VLEISBOOM (MALAITA) PROCEED STRAIGHT INO NEBO PROCEED STRAIGHT INO GLENCOWIE PROCEED STRAIGHT INTO JANE FURSE TAXI RANK DROP OFF AND LOAD AND RETURN BACK SME ROUTE TO BENONI STATION TAXI RANK. KRUGER ROAD R51 TURN LEFT INTO N12 WITBANK PROCEED STRAIGHT AND JOIN NA TURN LEFT INTO R40 WHIT RIVER DROP OFF ALONG THE ROUTE PROCEED STRAIGHT WITH R40 TO RETURN BACK SAME ROUTE TO DAVEYTON CBD TAXI RANK.
- 7.1.1.6 DAVEYTON CENTRAL TAXI RANK (Origin), Ermelo (Ermelo) (Destination) -GPEMM(BTALD)0140(1001JU82026010198869)FROM DAVEYTON CBD TAXI RANK LOAD,TURN RIGHT INTO EISELEN STREET,PROCEED STRAIGHT AND JOIN HEALD STREET, TURN RIGHT KINGSWAY ROAD, TURN LEFT INTO PAUL KRUGER ROAD R51,TURN LEFT INTO FOURTH STREET, TURN LEFT INTO ERMELO ROAD R29 ,PROCEED STRAIGHT AND PASS BETHAL N17 ,PROCEED STRAIGHT AND TURN RIGHT INTO ERMELO TAXI RANK DROP OFF AND LOAD AND RETURN BACK SAME ROUTE TO DAVEYTON CBD TAXI RANK.
- 7.1.1.6 DAVEYTON CENTRAL TAXI RANK (Origin), KING WILLIAMSTOWN TAXI RANK (Destination) -GPEMM(BTALD)1121(1001JU10024Q00198871)FROM DAVEYTON CBD TAXI RANK LOAD, TURN RIGHT INTO EISELEN STREET, PROCEED STRAIGHT INTO HEADLD STREET, TURN RIGHT INTO KINGSWAY ROAD, TURN LEFT INTO PAUL KRUGER ROAD R51, TURN LEFT INTO N1, TURN RIGHT INTO 12, PROCEED STRAIGHT AND PASS THE FOLLOWING TOWNS :SASOL, KROONSTAD, VENTERSBURG, WYNBURG, BLOEMFONTEIN, RIEDERSBURG, SMITHFIELD, ROUXVILLE, PROCEED STRAIGHT INTO ALIWAL NORTH, DROP OFF, PROCEED STRAIGHT INTO JAMESTOWN DROP OFF, PROCEED STRAIGHT INTO QUEENSTOWN DROP OFF, PROCEED STRAIGHT INTO CATHCART DROP OFF, PROCEED STRAIGHT INTO STUTTERHEIM DROP OFF, PROCEED STRAIGHT AND TURN RIGHT INTO R46, PROCEED STRAIGHT INTO KING WILLIAM STOWN, INTO KING

WILLIAMSTOWN TAXI RANK DROP OFF AND LOAD AND RETURN BACK SAME ROUTE TO DAVEYTON CBD TAXI RANK .

7.1.1.6 DAVEYTON MAIN TAXI RANK (Origin), Graskop (Graskop) (Destination) -GPEMM(BTALD)0159(1001K08200XO10225148)FROM DAVEYTON TAXI RANK TO MATIBIDI TAXI RANK.

FORWARD JOURNEY:

FROM DAVEYTON MAIN TAXI RANK, DAVEYTON, DISTRICT BENONI IN EKURHULENI METROPOLITAN MUNICIPALITY AT GAUTENG PROVINCE, PROCEED TO HEALD STREET, TURN LEFT INTO KINGSWAY AND CONTINUE WITH KINGSWAY TO THE R22 ON-RAMP. PROCEED ALONG THE R22 TO WITBANK WHERE THE R22 BECOMES THE N4. CONTINUE ON THE N4 VIA MIDDLEBURG TO BELFAST. AT BELFAST TURN ONTO THE R540 TO LYDENBURG AT LYDENBURG TURN ONTO THE R36 AND TRAVEL VIA OHRIGSTAD TO MOGABA WHERETHE VEHILCE WILL TURN ONTO R532 AND TRAVEL TO 96 MATIBIDI LOCATION, SITUATED ON ELANDSFONTEIN 435, DISTRUCT PLIGRIMS REST IN MPUMALANGA PROVINCE.

**RETURN JOURNEY:** 

FROM 96 MATIBIDI LOCATION, SITUATED ON ELANDSFONTEIN 435 DISTRICT PILGRIMS REST, THE VEHICLE WILL TRAVEL ALONG R532 TO MOGABA AND THEN TURN ONTO THE R36 AND TRAVEL VIA OHRIGSTAD TO LYDENBURG AT LYDENBURG THE VEHICLE WILL TURN ONTO THE R540 AND TRAVEL TO BELFAST AT BELFAST CONTINUE ON THE N4 VIA MIDDLEBURG PROCEED ALONG N4 TO WITBANK WHERE THE N4 BECOMES THE R22 TAKE THE R22 OFF-RAMP AND TRAVEL TO KINGSWAY AND CONTINUE WITH KINGSWAY TURNING RIGHT INTO HEALD STREET AND PROCEED TO DAVEYTON MAIN TAXI RANK, DAVEYTON DISTRICT BENONI AT EKURHULENI METROPOLITAN MUNICIPALITY IN GAUTENG PROVINCE.

1) AOGPGP0125522 2) LL MTIMKULU 7504190345086	<ol> <li>8806 ALBATROS STREET, EMAPHUPHENI,</li></ol>
3	DAVEYTON, 1520 Benoni Taxi Association
<ul><li>4) not available New OL</li><li>6)</li></ul>	5) 1 x 15 (Seating) Gazette Number: EKU - New App 31 (10 Sep 2018)

7.1.) Proposed List of Routes

- 7.1.1.) Minibus taxi-type service
- 7.1.1.1. ETWATWA WEST TAXI RANK (Origin), HOSPITAL ROAD TAXI RANK (NORTHMEAD) (Destination) -GPEMMBTA0106A1(1001JI1000KP00051277)FROM BARCELONA TAXI RANK LOAD,PROCEED STRAIGHT INTO ETWATWA WEST TAXI RANK LOAD,PROCEED STRAIGHT INTO KOPIE MOTEBANG AVENUE,TURN RIGHT INTO HOLLFONTEIN ROAD,TURN RIGHT INTO N12,OFF RAMP INTO SNAKE ROAD,TURN RIGHT INTO PRETORIA ROAD,TURN LEFT INTO 11TH STREET,TURN RIGHT INTO O'LLERYMEIL STREET DROP- OFF AND LOAD,PROCEED STRAIGHT INTO STOCKROS STREET,DROP OFF AND LOAD,PROCEED STRAIGHT INTO HANNEKOM STREET DROP OFF AND LOAD ALONG THE ROUTE,PROCEED STRAIGHT INTO OAKS STREET DROP OFF AND LOAD ALONG THE ROUTE,PROCEED STRAIGHT INTO OFF ALONG THE ROUTE,PROCEED STRAIGHT INTO HOSPITAL ROAD DROP OFF,PROCEED STRAIGHT INTO WEBB STREET DROP OFF,PROCEED STRAIGHT INTO HOSPITAL ROAD TAXI RANK DROP OFF AND LOAD AND RETURN BACK SAME ROUTE TO ETWATWA WEST TAXI RANK.
- 7.1.1.2. ETWATWA EAST LASVEGAS TAXI RANK (Origin), HOSPITAL ROAD TAXI RANK (NORTHMEAD) (Destination) -GPEMMBTA0106(1001JI1000KP00051276)FROM ETWATWA EAST LASVEGAS TAXI RANK LOAD,PROCEED STRAIGHT INTO EISELEN STREET, TURN RIGHT INTO MADIKIZELA STREET,TURN RIGHT INTO HOLLFONTEIN ROAD TURN RIGHT INTO N12,OFF RAMP INTO SNAKE ROAD,TURN RIGHT INTO PRETORIA ROAD,TURN LEFT INTO 11TH STREET,TURN RIGHT INTO O'LLERYMEIL STREET DROP- OFF AND LOAD,PROCEED STRAIGHT INTO STOCKROS STREET,DROP OFF AND LOAD,PROCEED STRAIGHT INTO HANNEKOM STREET DROP OFF AND LOAD ALONG THE ROUTE,PROCEED STRAIGHT INTO OAKS STREET DROP OFF AND LOAD ALONG THE ROUTE,PROCEED STRAIGHT INTO GREAT NORTH ROAD DROP OFF ALONG THE ROUTE,PROCEED STRAIGHT INTO HOSPITAL ROAD DROP OFF,PROCEED STRAIGHT INTO WEBB STREET DROP OFF,PROCEED STRAIGHT INTO HOSPITAL ROAD TAXI RANK DROP OFF AND LOAD AND RETURN BACK SAME ROUTE TO ETWATWA EAST LASVEGAS TAXI RANK.
- 7.1.1.3. ETWATWA WEST TAXI RANK (Origin), DUNSWART STATION TAXI RANK (Destination) -GPEMMBTA0107A1(1001JI1000J300051279)FROM BARCELONA TAXI RANK LOAD,PROCEED STRAIGHT INTO TWATWA WEST TAXI RANK LOAD,PROCEED STRAIGHT INTO KOPIE MOTEBANG AVENUE,TURN RIGHT INTO HOLLFONTEIN ROAD,TURN RIGHT INTO N12,OFF RAMP INTO ATLAS ROAD, TURN RIGHT INTO COMMISIONER STREET,PROCEED STRAIGHT INTO DUNSWARD STATION TAXI RANK DROP OFF AND LOAD AND RETURN BACK SAME ROUTE TO TWATWA WEST TAXI RANK.
- 7.1.1.4. ETWATWA EAST LASVEGAS TAXI RANK (Origin), DUNSWART STATION TAXI RANK (Destination) -GPEMMBTA0107(1001JI1000J200051278)FROM ETWATWA EAST LASVEGAS TAXI RANK LOAD,PROCEED STRAIGHT INTO EISELEN STREET,TURN RIGHT INTO MADIKIZELA STREET ,PROCEED STRAIGHT AND TURN

RIGHT INTO HOLLFONTEIN ROAD, TURN RIGHT INTO N12, OFF RAMP INTO ATLAS ROAD, TURN RIGHT INTO COMMISIONER STREET, PROCEED STRAIGHT INTO DUNSWARD STATION TAXI RANK DROP OFF AND LOAD AND RETURN BACK SAME ROUTE TO THWATHWA EAST LASVEGAS TAXI RANK.

- 7.1.1.5. DAVEYTON CENTRAL TAXI RANK (Origin), FARAMEYER HOSPITAL ROAD TAXI RANK (Destination) -GPEMMBTA0108(1000P81000KP00051280)FROM DAVEYTON CENTRAL TAXI RANK LOAD,PROCEED STRAIGHT INTO TURTON STREET,PROCEED STRAIGHT AND JOIN LURRIE ROAD,TURN LEFT INTO KERK STREET,PROCEED STRAIGHT INTO KINGSWAY ROAD, TURN RIGHT INTO PUTFONTEIN, PROCEED STRAIGHT INTO N12,TURN LEFT INTO TOM JONES STREET,TURN RIGHT INTO GREAT NORTH ROAD,TURN LEFT INTO MAIN ROAD,TURN RIGHT INTO BAILEY ROAD,PROCEED STRAIGHT AND JOIN MERCURY STREET,TURN RIGHT INTO SOUTHY STREET,PROCEED STRAIGHT INTO KEI STREET,PROCEED STRAIGHT INTO HOSPITAL ROAD TURN LEFT INTO HOSPITAL TAXI RANK DROP OFF AND LOAD AND RETURN BACK SAME ROUTE TO DAVEYTON CENTRAL TAXI RANK.
- 7.1.1.6. LAKESIDE TAXI RANK (Lake Side Mall) (Origin), NORTHMEAD TAXI RANK (Destination) -GPEMMBTA0109(1000P21000J400051281)FROM BENONI LAKESIDE TAXI RANK LOAD, PROCEED STRAIGHT INTO KEMPSTON STREET, TURN RIGHT INTO VOORTREKKER STREET, PROCEED STRAIGHT AND JOIN SEVENTH STREET, TURN RIGHT INTO WEBB STREET, PROCEED STRAIGHT AND JOIN HANNEKOM STREET, TURN LEFT INTO OAK STREET, PROCEED STRAIGHT AND JOIN BENONI ROAD, TURN RIGHT INTO QUEENSBERRY STREET DROP OFF AND LOAD, TURN LEFT AND TURN RIGHT INTO HIGH ROAD ,PROCEED STRAIGHT INTO GREAT NORTH ROAD DROP OFF AND LOAD, TURN RIGHT INTO BAILEY STREET DROP OFF AND LOAD, PROCEED STRAIGHT INTO STOCKROSS STREET, PROCEED STRAIGHT INTO SOUTHY STREET DROP OFF AND LOAD, PROCEED STRAIGHT INTO MAIN ROAD ,PROCEED STRAIGHT INTO NORTHMEAD TAXI RANK DROP OFF AND LOAD AND RETURN BACK SAME ROUTE BACK TO BENONI LAKESIDE TAXI RANK.
- 7.1.1.7. LAKESIDE TAXI RANK (Lake Side Mall) (Origin), FOURWAY STOP BP GARAGE TEMPORARY ALLOCATED TAXI RANK (BAPSFONTEIN) (Destination) - GPEMMBTA0110(1000P21000P800051282)FROM BENONI LAKESIDE TAXI RANK LOAD, TURN RIGHT INTO VOORTREKKER STREET, PROCEED AND JOIN SEVENTH STREET, TURN RIGHT INTO FIFTH STREET, TURN LEFT INTO PRETORIA ROAD, PROCEED STRAIGHT INTO BAPSFONTEIN FOURWAY STOP BP GARAGE TEMPORARY ALLOCATED TAXI RANK DROP OFF AND LOAD AND RETURN BACK SAME ROUTE TO BENONI LAKESIDE TAXI RANK.
- 7.1.1.8. ETWATWA WEST TAXI RANK (Origin), BENONI TRAFFIC CIRCLE CORNER OF LIVERPOOL, BIRNMINGHAM & READING STREET (Destination) GPEMMBTA0116A1(1001JI1000XP00051288)FROM BARCELONA TAXI RANK LOAD,PROCEED STRAIGHT INTO ETWATWA WEST TAXI RANK LOAD,PROCEED STRAIGHT INTO KOPIE MOTEBANG AVENUE,TURN RIGHT INTO HOLLFONTEIN ROAD,TURN RIGHT INTO N12,OFF RAMP INTO TOM JONES,TURN RIGHT INTO HARPUR STREET DROP OFF AND LOAD,TURN LEFT INTO LIVERPOOL STREET DROP OFF AND LOAD ,TURN LEFT INTO BIRMINGHAM ROAD DROP OFF AND LOAD,PROCEED STRAIGHT INTO BIRMINGHAM ROAD DROP OFF AND LOAD,PROCEED STRAIGHT INTO TRAFFIC CIRCLE AT BIRMINGHAM,LIVERPOOL AND READING STREET DROP OFF AND LOAD AND RETURN BACK SAME ROUTE TO ETWATWA WEST TAXI RANK.
- 7.1.1.9. LAS VEGAS TAXI RANK (ETWATWA) (Origin), ATLAS TAXI RANK (Destination) -GPEMMBTA0135(1000PE1205LI00051298)FROM LASVEGAS TAXI RANK(ETWATWA) LOAD, TURN LEFT INTO EISELEN STREET, TURN RIGHT INTO MADIKIZELA STREET, TURN RIGHT INTO HOLLFONTEIN ROAD, TURN RIGHT INTO N12, OFF RAMP AND TURN RIGHT INTO ATLAS ROAD DROP OFF AND LOAD, TURN RIGHT INTO FINCH ROAD, TURN LEFT INTO FINCH ROADAT ATLAS TAXI RANK DROP OFF AND LOAD AND RETURN BACK SAME ROUTE TO LASVEGAS TAXI RANK(ETWATWA).
- 7.1.1.1 ETWATWA WEST TAXI RANK (Origin), BENONI TRAFFIC CIRCLE CORNER OF LIVERPOOL, BIRNMINGHAM & READING STREET (Destination) GPEMMBTA0116A2(1001JI1000XP00051289)FROM BARCELONA TAXI RANK LOAD,PROCEED STRAIGHT INTO ETWATWA WEST TAXI RANK LOAD,PROCEED STRAIGHT INTO KOPIE MOTEBANG AVENUE,TURN RIGHT INTO HOLLFONTEIN ROAD,TURN RIGHT INTO N12,OFF RAMP INTO SNAKE ROAD,TURN RIGHT INTO NEW MODDER ROAD,PROCEED STRAIGHT AND JOIN AMPHILL ROAD DROP OFF AND LOAD, TURN LEFT INTO KIMBOLTON ROAD DROP OFF AND LOAD,PROCEED STRAIGHT AND JOIN LIVERPOOL ROAD,TURN RIGHT INTO LURTON ROAD DROP OFF AND LOAD,TURN LEFT INTO BIRMINGHAM ROAD DROP OFF AND LOAD,PROCEED STRAIGHT INTO BIRMINGHAM ROAD DROP OFF AND LOAD,ROCEED STRAIGHT INTO TRAFFIC CIRCLE AT BIRMINGHAM,LIVERPOOL AND READING STREET DROP OFF AND LOAD AND RETURN BACK SAME ROUTE TO ETWATWA WEST TAXI RANK.
- 7.1.1.1 DAVEYTON MAIN TAXI RANK (Origin), MAMELODI DENNEBOOM TAXI RANK (Destination) -GPEMMBTA0136(1000P81000PM10051299)FROM DAVEYTON MAIN TAXI RANK LOAD, TURN LEFT INTO EISELEN STREET, TURN LEFT INTO TURTON STREET PROCEED STRAIGHT AND JOIN LURRIE ROAD, TURN RIGHT INTO KERK STREET, TURN LEFT INTO GELDENHUIS ROAD, TURN RIGHT INTO R25 BAPSFONTEIN ROAD, TURN LEFT INTO WAPADRAND LYNWOOD ROAD, PROCEED STRAIGHT INTO SIMON VERMOOD ROAD, TURN RIGHT INTO WATLOO ROAD TURN RIGHT INTO TSAMAYA ROAD, TURN RIGHT INTO MAMELODI DENNEBOOM TAXI RANK DROP 0FF AND LOAD AND RETURN BACK SAME TO DAVEYTON MAIN TAXI RANK.
- 7.1.1.1 LAS VEGAS TAXI RANK (ETWATWA) (Origin), SPRINGS STATION MAIN TAXI RANK (Destination) -

GPEMMBTA0124(1000PE1000OS00051000)FROM LASVEGAS TAXI RANK (ETHWATHWA) LOAD,TURN LEFT INTO EISELEN STREET,TURN RIGHT INTO R555, PROCEED STRAIGHT INTO PANSY STREET,PROCEED STRAIGHT INTO MAIN WELGEDACHT DROP OFF AND LOAD,TURN LEFT INTO R29 SPRINGS ROAD DROP OFF AND LOAD,TURN RIGHT INTO SECOND STREET DROP OFF AND LOAD,PROCEED STRAIGHT INTO SPRINGS STATION TAXI RANK DROP OFF AND LOAD AND RETURN BACK SAME ROUTE TO LASVEGAS TAXI RANK(ETHWATHWA).

- 7.1.1.1 DUNSWART STATION TAXI RANK (Origin), ATLAS TAXI RANK (Destination) -GPEMMBTA0123(1000P81000J400050998)FROM DUNSWART STATION TAXI RANK LOAD, TURN LEFT INTO COMMISIONER STREET, TURN RIGHT INTO MAIN REEF ROAD, TURN LEFT INTO EDWARD STREET DROP OFF AND LOAD, TURN RIGHT INTO SUNNYSIDE STREET DROP OFF AND LOAD, TURN RIGHT INTO LAKEFIELD ROAD DROP OFF AND LOAD, PROCEED STRAIGHT INTO MAIN REEF ROAD DROP OFF AND LOAD , TURN LEFT INTO FUELED STREET DROP OFF AND LOAD, PROCEED STRAIGHT INTO MAIN REEF ROAD DROP OFF AND LOAD , TURN LEFT INTO FUELED STREET DROP OFF AND LOAD, PROCEED STRAIGHT INTO MERCURY STREET DROP OFF AND LOAD, PROCEED STRAIGHT INTO ATLAS TAXI RANK DROP OFF AND LOAD AND RETURN BACK SAME ROUTE TO DUNSWART STATION TAXI RANK.
- 7.1.1.1 BENONI STATION TAXI RANK (Origin), OAKMOOR A (OAKMOOR STATION) (Destination) -GPEMMBTA0121(1000P11000J00050997)FROM BENONI STATION TAXI RANK LOAD,TURN LEFT INTO LURTON ROAD,TURN LEFT INTO LIVERPOOL ROAD, TURN RIGHT INTO HARPUR AVENUE,TURN LEFT INTO BUNYAN STREET, PROCEED STRAIGHT INTO GREAT NORTH ROAD,TURN RIGHT INTO HIGH ROAD,PROCEED STRAIGHT INTO R23,TURN RIGHT INTO WORTHS STREET,TURN LEFT INTO OAKMORE STATION TAXI RANK DROP OFF AND LOAD AND RETURN BACK SAME ROUTE TO BENONI STATION TAXI RANK.
- 7.1.1.1 DAVEYTON CENTRAL TAXI RANK (Origin), ATLASVILLE TAXI RANK (Destination) -GPEMMBTA0125(1000P81205LI00051002)FROM DAVEYTON CENTRAL TAXI RANK LOAD,PROCEED STRAIGHT INTO TURTON STREET,PROCEED STRAIGHT AND JOIN LURRIE ROAD,TURN LEFT INTO KERK STREET,TURN LEFT INTO R51 PAUL KRUGER ROAD,DROP OFF AND LOAD,TURN RIGHT INTO BEDFONTEIN ROAD DROP OFF AND LOAD,TURN RIGHT INTO N12,OFF RAMP AND TURN RIGHT INTO ATLAS ROAD DROP OFF AND LOAD ALONG THE ROUTE,TURN RIGHT INTO FINCH ROAD,TURN LEFT INTO ATLAS TAXI RANK DROP OFF AND LOAD AND RETURN BACK SAME ROUTE TO DAVEYTON CENTRAL TAXI RANK.
- 7.1.1.1 LAS VEGAS TAXI RANK (ETWATWA) (Origin), ATLASVILLE TAXI RANK (Destination) -GPEMMBTA0126(1000PE1205LI00051004)FROM LASVEGAS TAXI RANK(ETWATWA) LOAD,TURN LEFT INTO EISELEN STREET,TURN RIGHT INTO MADIKIZELA STREET,TURN RIGHT INTO HOLLFONTEIN ROAD,TURN RIGHT INTO N12,OFF RAMP AND TURN RIGHT INTO ATLAS ROAD DROP OFF AND LOAD,TURN RIGHT INTO FINCH ROAD,TURN LEFT INTO FINCH ROAD DROP OFF AND LOAD AND RETURN BACK SAME ROUTE TO ETWATWA TAXI RANK (ETWATWA).
- 7.1.1.1 BENONI STATION TAXI RANK (Origin), BARCELONA TAXI RANK (Destination) -GPEMMBTA0127(1000P81000PM10051005)FROM BENONI STATION TAXI RANK LOAD, TURN LEFT INTO LURTON ROAD, TURN LEFT INTO LIVERPOOL ROAD, TURN RIGHT INTO HAPUR AVENUE, TURN LEFT INTO BUNYAN STREET, TURN RIGHT INTO N12, OFF-RAMP AND TURN LEFT INTO PUTFONTEIN ROAD DROP OFF AND LOAD, TURN LEFT INTO R51 DROP OFF AND LOAD, PROCEED STRAIGHT INTO DURANT ROAD DROP OFF AND LOAD, PROCEED STRAIGHT INTO MORGAN TEBATABA ROAD DROP OFF AND LOAD, PROCEED STRAIGHT INTO BARCELONA TAXI RANK DROP OFF AND LOAD AND RETURN BACK SAME ROUTE TO BENONI STATION TAXI RANK,
- 7.1.1.1 BENONI STATION TAXI RANK (Origin), KEMPTON PARK STATION TAXI RANK (Destination) -GPEMMBTA0128(1000J41000P800051006)FROM BENONI STATION TAXI RANK LOAD, TURN LEFT INTO LURTON ROAD, TURN LEFT INTO LIVERPOOL ROAD, TURN RIGHT INTO HAPUR AVENUE, TURN LEFT INTO BUNYAN STREET , PROCEED STRAIGHT INTO GREAT NORTH ROAD, POMONA M32, TURN LEFT INTO ALBERTROSS ROAD, TURN RIGHT INTO LANGHOVEN STREET, TURN LEFT INTO CENTRAL AVENUE, TURN LEFT INTO PRETORIA ROAD, TURN RIGHT INTO KEPMTON PARK STATION TAXI RANK DROP OFF AND LOAD AND RETURN BACK SAME ROUTE TO BENONI STATION TAXI RANK.
- 7.1.1.1 DAVEYTON MAIN TAXI RANK (Origin), APEX-INDUSTRIES TAXI RANK (Destination) -GPEMMBTA0130(1000J11000P500051009)FROM DAVEYTON TAXI RANK LOAD, TURN RIGHT INTO EISELEN STREET, PROCEED STRAIGHT INTO HEALD STREET, PROCEED STRAIGHT INTO DAVEYTON ROAD, TURN LEFT INTO MAIN REEF ROAD, TURN RIGHT INTO APEX ROAD DROP OFF AND LOAD, TURN LEFT INTO DE TROIT ROAD, TURN RIGHT INTO APEX STREET, IN APEX INDUSTRIES DROP OFF AND LOAD AND RETURN BACK SAME ROUTE TO DAVEYTON TAXI RANK.
- 7.1.1.2 BENONI STATION TAXI RANK (Origin), OAKMORE STATION TAXI RANK (Destination) -GPEMMBTA0129(1000P81000OS00051007)FROM BENONI STATION TAXI RANK LOAD, TURN LEFT INTO LURTON ROAD, TURN LEFT INTO LIVERPOOL ROAD, TURN RIGHT INTO HARPUR AVENUE, TURN LEFT INTO BUNYAN STREET, PROCEED STRAIGHT INTO GREAT NORTH ROAD, TURN RIGHT INTO HIGH ROAD, PROCEED STRAIGHT INTO R23, TURN RIGHT INTO WORTHS STREET, TURN LEFT INTO OAKMORE STATION TAXI RANK DROP OFF AND LOAD AND RETURN BACK SAME ROUTE TO BENONI STATION TAXI RANK.

- 7.1.1.2 LAKESIDE TAXI RANK (Lake Side Mall) (Origin), SEYISO & EISELEN STREET TEMPORARY ALLOCATED TAXI RANK (DAVEYTON) (Destination) - GPEMMBTA0103A2(1000P21000P800051268)FROM TEMPORARY ALLOCATED TAXI RANK NEXT TO LAKESIDE MALL IN BENONI LOAD, TURN LEFT INTO VOORTREKKER STREET, TURN LEFT INTO KEMPSTON STREET, TURN RIGHT INTO WILLSTEAD STREET, TURN LEFT INTO PRINCESS STREET, PROCEED STRAIGHT AND JOIN NEW MODDER ROAD, TURN LEFT INTO DAVEYTON ROAD, PROCEED STRAIGHT INTO HEALD STREET DROP OFF AND LOAD, PROCEED STRAIGHT INTO MATHEWSON STREET DROP OFF AND LOAD, TURN LEFT INTO PHASWANA STREET DROP OFF AND LOAD, PROCEED STRAIGHT AND TURN RIGHT INTO SEHOKO STREET DROP OFF AND LOAD, PROCEED STRAIGHT INTO THONGA STREET, DROP OFF AND LOAD, PROCEED STRAIGHT INTO RHAMZA STREET DROP OFF AND LOAD, PROCEED STRAIGHT AND TURN RIGHT INTO GUMEDE STREET DROP- OFF AND LOAD, TURN LEFT INTO MOCKE STREET DROP OFF AND LOAD, TURN LEFT INTO FISELEN STREET DROP- OFF AND LOAD, PROCEED STRAIGHT AND TURN RIGHT INTO GUMEDE STREET DROP- OFF AND LOAD, TURN LEFT INTO MOCKE STREET DROP OFF AND LOAD, TURN LEFT INTO EISELEN STREET DROP-OFF AND LOAD, PROCEED STRAIGHT INTO EISELEN STREET TEMPORARY ALLOCATED TAXI RANK DROP OFF AND LOAD AND RETURN BACK SAME ROUTE TO LAKESIDE MALL TAXI RANK(BENONI).
- 7.1.1.2 LAKESIDE TAXI RANK (Lake Side Mall) (Origin), SEYISO & EISELEN STREET TEMPORARY ALLOCATED TAXI RANK (DAVEYTON) (Destination) - GPEMMBTA0103A1(1000P21000P800051265)FROM TEMPORARY ALLOCATED TAXI RANK NEXT TO LAKESIDE MALL IN BENONI LOAD,TURN LEFT INTO VOORTREKKER STREET,TURN LEFT INTO KEMPSTON STREET,TURN RIGHT INTO WILLSTEAD STREET,TURN LEFT INTO PRINCESS STREET,PROCEED STRAIGHT AND JOIN NEW MODDER ROAD,TURN LEFT INTO DAVEYTON ROAD,PROCEED STRAIGHT INTO HEALD STREET DROP OFF AND LOAD ,PROCEED STRAIGHT INTO MATHEWSON STREET DROP OFF AND LOAD,PROCEED STRAIGHT INTO BRITS STREET DROP OFF AND LOAD,U-TURN AT MATHEWSON STREET,TURN LEFT INTO SEHOKO STREET DROP OFF AND LOAD,PROCEED STRAIGHT INTO THONGA STREET DROP OFF AND LOAD, TURN LEFT INTO DUNGENI STREET DROP OFF AND LOAD,U-TURN AT DUNGENI STREET, INTO EISELEN STREET TEMPORARY ALLOCATED TAXI RANK DROP OFF AND LOAD,U-TURN AT DUNGENI STREET, INTO EISELEN STREET TEMPORARY ALLOCATED TAXI RANK DROP OFF AND LOAD AND RETURN BACK SAME ROUTE TO LAKESIDE TAXI RANK.
- 7.1.1.2 LAKESIDE TAXI RANK (Lake Side Mall) (Origin), SEYISO & EISELEN STREET TEMPORARY ALLOCATED TAXI RANK (DAVEYTON) (Destination) - GPEMMBTA0103A3(1000P21000P800051269)FROM TEMPORARY ALLOCATED TAXI RANK NEXT TO LAKESIDE MALL IN BENONI LOAD,TURN LEFT INTO VOORTREKKER STREET,TURN LEFT INTO KEMPSTON STREET,TURN RIGHT INTO WILLSTEAD STREET,TURN LEFT INTO PRINCESS STREET,PROCEED STRAIGHT AND JOIN NEW MODDER ROAD,TURN LEFT INTO DAVEYTON ROAD,PROCEED STRAIGHT INTO HEALD STREET DROP OFF AND LOAD,TURN LEFT INTO NGOMANI STREET DROP OFF AND LOAD,TUN RIGHT INTO SIGALO STREET DROP OFF AND LOAD,TURN RIGHT INTI GIJA STREET DROP-OFF AND LOAD,PROCEED STRAIGHT INTO HLAKWANE STREET DROP OFF AND LOAD,PROCEED STRAIGHT INTO EISELEN DROP OFF AND LOAD,PROCEED STRAIGHT INTO SEYISO AND EISELEN STREET TEMPORARY ALLCATED TAXI RANK DROP OFF AND LOAD AND RETURN BACK SAME ROUTE TO LAKESIDE MALL TAXI RANK(BENONI).
- 7.1.1.2 LAKESIDE TAXI RANK (Lake Side Mall) (Origin), SEYISO & EISELEN STREET TEMPORARY ALLOCATED TAXI RANK (DAVEYTON) (Destination) - GPEMMBTA0103A4(1000P21000P800051271)FROM TEMPORARY ALLOCATED TAXI RANK NEXT TO LAKESIDE MALL LOAD,TURN LEFT INTO VOORTREKKER STREET,TURN LEFT INTO KEMPSTON STREET,TURN RIGHT INTO WILLSTEAD STREET,TURN LEFT INTO PRINCESS STREET,PROCEED STRAIGHT AND JOIN NEW MODDE ROAD,TURN LEFT INTO DAVEYTON ROAD,PROCEED STRAIGHT INTO HEALD STREET DROP OFF AND LOAD,PROCEED STRAIGHT AND JOIN EISELEN STREET,TURN LEFT INTO MOCKE STREET DROP OFF AND LOAD,PROCEED STRAIGHT AND TURN LEFT INTO EISELEN STREET,PROCEED STRAIGHT INTO SEYISO AND EISELEN TEMPORARY ALLOCATED TAXI RANK DROP OFF AND LOAD,AND RETURN BACK SAME ROUTE TO LAKESIDE TAXI RANK.
- 7.1.1.2 LAKESIDE TAXI RANK (Lake Side Mall) (Origin), SEYISO & EISELEN STREET TEMPORARY ALLOCATED TAXI RANK (DAVEYTON) (Destination) - GPEMMBTA0103A5(1000P21000P800051272)FROM TEMPORARY ALLOCATED TAXI RANK NEXT TO LAKESIDE MALL IN BENONI LOAD,TURN RIGHT INTO VOORTREKKER STREET,PROCEED STRAIGHT AND JOIN 7TH STREET,TURN RIGHT INTO 5TH STREET,TURN LEFT INTO 2ND STREET DROP OFF AND LOAD,TURN RIGHT INTO ELEVENTH STREET DROP OFF AND LOAD,TURN LEFT INTO PRETORIA ROAD DROP OFF AND LOAD,TURN RIGHT INTO SPRINGS ROAD R51 DROP OFF AND LOAD,TURN RIGHT INTO CONCOURT STREET/SENTRAST STREET DROP OFF AND LOAD,TURN LEFT INTO TOTIUS STREET DROP OFF AND LOAD,TURN RIGHT AND JOIN SPRINGS ROAD DROP OFF AND LOAD,TURN RIGHT INTO BROP OFF AND LOAD,TURN LEFT INTO HEALD STREET, DROP OFF AND LOAD,TURN RIGHT INTO KINGSWAY ROAD DROP OFF AND LOAD,TURN LEFT INTO HEALD STREET, DROP OFF AND LOAD AND PROCEED STRAIGHT INTO VARIOUS ALTERNATIVES,DROP OFF AND LOAD AND RETURN BACK TO LAKESIDE TAXI RANK.
- 7.1.1.2 SEYISO & EISELEN STREET TEMPORARY ALLOCATED TAXI RANK (DAVEYTON) (Origin), BENONI TRAFFIC CIRCLE CORNER OF LIVERPOOL, BIRNMINGHAM & READING STREET (Destination) GPEMMBTA0104(1000P81000XP00051273)FROM SEYISO & EISELEN TEMPORARY ALLOCATED TAXI RANK LOAD, TURN RIGHT INTO MOCKE STREET, TURN RIGHT5 INTO EISELEN STREET, PROCEED STRAIGHT INTO HEALD STREET, PROCEED STRAIGHT INTO DAVEYTON ROAD, TURN RIGHT INTO NEW MODDER ROAD, TURN RIGHT INTO AMPHILL AVENUE DROP OFF AND LOAD ALONG THE ROUTE, PROCEED STRAIGHT INTO KIMBOLTON ROAD DROP OFF ANHD LOAD ALONG THE ROUTE, PROCEED STRAIGHT INTO LIVERPOOL ROAD, TURN RIGHT INTO LUTON ROAD DROP OFF AN DLOAD ALONG THE ROUTE, PROCEED STRAIGHT AND TURN LEFT INTO BIRMINGHAM ROAD DROP OFF AND LOAD, PROCEED STRAIGHT INTO TRAFRIC CIRCLE CORNER OF LIVERPOOL, BIRMINGHSAM AND READING STREET DROP OFF AND LOAD AND RETRUN BACK

SAME ROUTE TO SEYISO & EISELEN TEMPORARY ALLOCATED TAXI RANK. ORIGIN & DESTINATION VISA VERSA???????

- 7.1.1.2 ETWATWA EAST LASVEGAS TAXI RANK (Origin), HOSPITAL ROAD TAXI RANK (FARAMEYER) (Destination) -GPEMMBTA0105(1001JI1000KP00051274)FROM ETWATWA EAST LASVEGAS TAXI RANK LOAD, PROCEED STRAIGHT EISELEN STREET, TURN RIGHT INTO MADIKIZELA STREET, PROCEED STRAIGHT AND TURN RIGHT INTO HOLLFONTEIN ROAD, TURN RIGHT INTO N12, OFF RAMP INTO TOM JONES, TURN RIGHT INTO GREAT NORTH ROAD, TURN LEFT INTO MAIN STREET, TURN RIGHT INTO BAYLEY STREET, PROCEED STRAIGHT INTO SOUTH STREET, PROCEED STRAIGHT INTO KEI ROAD, TURN LEFT INTO HOSPITAL ROAD TAXI RANK DROP OFF AND LOAD AND RETURN BACK SAME ROUTE TO THWATHWA EAST LASVEGAS TAXI RANK.
- 7.1.1.2 BARCELONA TAXI RANK & ETWATWA WEST TAXI RANK (Origin), HOSPITAL ROAD TAXI RANK (FARAMEYER) (Destination) - GPEMMBTA0105A1(1000PD1000KP00051275)FROM BARCELONA TAXI RANK LOAD,PROCEED STRAIGHT INTO ETWATWA WEST TAXI RANK LOAD,PROCEED STRAIGHT INTO KOPIE MOTEBANG AVENUE,TURN RIGHT INTO HOLLFONTEIN ROAD,TURN RIGHT INTO N12,OFF RAMP INTO TOM JONES,TURN RIGHT INTO GREAT NORTH ROAD,TURN LEFT INTO MAIN STREET,TURN RIGHT INTO BAYLEY STREET,PROCEED STRAIGHT INTO SOUTHY STREET,PROCEED STRAIGHT INTO KEI ROAD,TURN LEFT INTO HOSPITAL ROAD TAXI RANK DROP OFF AND LOAD AND RETURN BACK SAME ROUTE TO THWATHWA EAST LASVEGAS TAXI RANK.
- 7.1.1.2 DAVEYTON MAIN TAXI RANK (Origin), NORTHMEAD TAXI RANK (Destination) -GPEMMBTA0131(1205LB1000P500050976)FROM DAVEYTON TAXI RANK LOAD, PROCEED STRAIGHT INTO TURTON STREET, PROCEED STRAIGHT INTO LURRIE ROAD, TURN LEFT INTO KERK STREET, TURN LEFT INTO R51, TURN RIGHT INTO PUTFONTEIN ROAD, TURN RIGHT INTO N12, OFF RAMP INTO SNAKE ROAD, TURN RIGHT INTO PRETORIA ROAD, TURN LEFT INTO ELEVENTH STREET, TURN RIGHT INTO O'LERRYMEIL STREET, PROCEED STRAIGHT INTO STOCKROSS STREET, PROCEED STRAIGHT AND JOIN HANNEKOM STREET, PROCEED STRAIGHT INTO WEBB STREET DROP OFF AND LOAD, TURN RIGHT INTO GREAT NBORTH ROAD DROP OFF AND LOAD, TURN LEFT INTO HOSPITAL ROAD DROP OFF AND LOAD, TURN LEFT INTO NORTHMEAD TAXI RANK DROP OFF AND LOAD AND RETURN BACK SAME ROUTE TO DAVEYTON TAXI RANK.
- 7.1.1.3 ETWATWA EAST LASVEGAS TAXI RANK (Origin), BENONI TRAFFIC CIRCLE CORNER OF LIVERPOOL, BIRNMINGHAM & READING STREET (Destination) - GPEMMBTA0116(1000P81000XP00050977)FROM ETWATWA EAST LASVEGAS TAXI RANK LOAD,INTO EISELEN STREET,PROCEED STRAIGHT AND TURN RIGHT INTO MADIKIZELA STREET,TURN RIGHT INTO HOLLFONTEIN PROCEED STRAIGHT AND JOIN N12, OFF RAMP INTO SNAKE ROAD TURN RIGHT INTO NEW MODDER ROAD,PROCEED STRAIGHT AND JOIN AMPHILL ROAD DROP OFF AND LOAD, TURN LEFT INTO TOM JONES STREET DROP OFF AND LOAD,TURN RIGHT INTO HAPUR AVENUE DROP OFF AND LOAD, TURN LEFT INTO LIVERPOOL ROAD,TURN RIGHT INTO LURTON ROAD DROP OFF AND LOAD,TURN LEFT INTO BIRMINGHAM ROAD DROP OFF AND LOAD,PROCEED STRAIGHT INTO TRAFFIC CIRCLE AT BIRMINGHAM,LIVERPOOL AND READING DROP OFF AND LOAD AND RETURN BACK SAME ROUTE TO ETWATWA EAST LASVEGAS TAXI RANK.
- 7.1.1.3 DAVEYTON MAIN TAXI RANK (Origin), OAKMORE STATION TAXI RANK (Destination) -GPEMMBTA0118(1000J21000J300050980)FROM DAVEYTON MAIN TAXI RANK LOAD, TURN RIGHT INTO EISELEN STREET, PROCEED STRAIGHT INTO HEALD STREET, TURN RIGHT INTO KINGSWAY ROAD, TURN RIGHT INTO R51, TURN LEFT INTO SPRINGS ROAD, PROCEED STRAIGHT AND TURN RIGHT INTO PRETORIA ROAD, TURN LEFT INTO PUTFONTEIN ROAD, TURN RIGHT INTO R23, TURN RIGHT INTO OLD PRETORIA ROAD, TURN LEFT INTO OAKMOOR STATION TAXI RANK DROP OFF AND LOAD AND RETURN BACK SAME ROUTE TO DAVEYTON MAIN TAXI RANK.
- 7.1.1.3 LAKESIDE TAXI RANK (Lake Side Mall) (Origin), DUNGENI (Daveyton) (Destination) -GPEMMBTA0102(1000P21383T900050992)FROM LAKESIDE MALL TAXI RANK LOAD, TURN LEFT INTO VOORTREKKER STREET, TURN LEFT INTO KEMPSTON STREET, TURN RIGHT INTO WILLSTEAD STREET, TURN LEFT INTO PRINCESS STREET, PROCEED STRAIGHT AND JOIN NEW MODDE ROAD, TURN LEFT INTO DAVEYTON ROAD, PROCEED STRAIGHT INTO HEALD STREET DROP OFF AND LOAD , PROCEED STRAIGHT INTO MATHEWSON STREET DROP OFF AND LOAD, PROCEED STRAIGHT INTO BRITS STREET DROP OFF AND LOAD, U-TURN AT MATHEWSON STREET, TURN LEFT INTO SEHOKO STREET DROP OFF AND LOAD, PROCEED STRAIGHT INTO THONGA STREET DROP OFF AND LOAD, TURN LEFT INTO DUNGENI STREET DROP OFF AND LOAD, U-TURN AT DUNGENI STREET, INTO EISELEN STREET DROP OFF AND LOAD AND RETURN BACK SAME ROUTE TO LAKESIDE TAXI RANK.
- 7.1.1.3 BENONI STATION TAXI RANK (Origin), BARCELONA TAXI RANK (Destination) -GPEMMBTA0119(1000P11000PD00050981)FROM BENONI STATION TAXI RANK LOAD, TURN LEFT INTO LURTON ROAD, TURN LEFT INTO LIVERPOOL ROAD, TURN RIGHT INTO HAPUR AVENUE, TURN LEFT INTO BUNYAN STREET, TURN RIGHT INTO N12, OFF-RAMP AND TURN LEFT INTO PUTFONTEIN ROAD DROP OFF AND LOAD, TURN LEFT INTO R51 DROP OFF AND LOAD, PROCEED STRAIGHT INTO DURANT ROAD DROP OFF AND LOAD, PROCEED STRAIGHT INTO MORGAN TEBATABA ROAD DROP OFF AND LOAD, PROCEED STRAIGHT INTO BARCELONA TAXI RANK DROP OFF AND LOAD AND RETURN BACK SAME ROUTE TO BENONI STATION TAXI RANK,

- 7.1.1.3 LAS VEGAS TAXI RANK (ETWATWA) (Origin), SPRINGS STATION MAIN TAXI RANK (Destination) -GPEMMBTA0132(1000BX1000P500050993)FROM LASVEGAS TAXI RANK (ETWATWA) LOAD,TURN LEFT INTO EISELEN STREET,TURN RIGHT INTO R555, PROCEED STRAIGHT INTO PANSY STREET,PROCEED STRAIGHT INTO MAIN WELGEDACHT DROP OFF AND LOAD,TURN LEFT INTO R29 SPRINGS ROAD DROP OFF AND LOAD,TURN RIGHT INTO SECOND STREET DROP OFF AND LOAD,PROCEED STRAIGHT INTO SPRINGS STATION TAXI RANK DROP OFF AND LOAD AND RETURN BACK SAME ROUTE TO LASVEGAS TAXI RANK(ETWATWA).
- 7.1.1.3 BARCELONA TAXI RANK (Origin), RYNFIELD TEMPORARY ALLOCATED TAXI RANK (Destination) -GPEMMBTA0133(1000PD1203E900050994)FROM BARCELONA TAXI RANK LOAD, PROCEED STRAIGHT INTO MORGAN MTEBATEBA ROAD, PROCEED STRAIGHT INTO DURANT ROAD, PROCEED STRAIGHT INTO SPRINGS ROAD DROP OFF AND LOAD, TURN LEFT INTO PRETORIA ROAD DROP OFF AND LOAD, PROCEED STRAIGHT INTO HASSIE PARK IN RYNFIELD DROP OFF AND LOAD AND RETURN BACK SAME ROUTE TO BARCELONA TAXI RANK.
- 7.1.1.3 LAKESIDE TAXI RANK (Lake Side Mall) (Origin), SEYISO & EISELEN STREET TEMPORARY ALLOCATED TAXI RANK (DAVEYTON) (Destination) - GPEMMBTA0103(1384361A2UYM00050996)FROM TEMPORARY ALLOCATED TAXI RANK NEXT TO LAKESIDE MALL IN BENONI LOAD TURN LEFT INTO VOORTREKKER STREET TURN LEFT INTO KEMPSTON STREET, TURN RIGHT INTO WILLSTEAD STREET, TURN LEFT INTO PRINCESS STREET, PROCEED STRAIGHT AND JOIN NEW MODDER ROAD, TURN LEFT INTO DAVEYTON ROAD, PROCEED STRAIGHT INTO HEALD STREET DROP OFF AND LOAD.PROCEED STRAIGHT INTO MATHEWSON STREET DROP OFF AND LOAD, PROCEED STRAIGHT INTO PHASWANA STREET DROP OFF AND LOAD, PROCEED STREET INTO NGOMANE STREET DROP OFF AND LOAD, PROCEED STRAIGHT INTO MPISANE STREET DROP OFF AND LOAD, PROCEED STRAIGHT INTO TRAFFIC CIRCLE DROP OFF AND LOAD, PROCEED STRAIGHT INTO EISELEN STREEET DROP OFF AND LOAD, PROCEED STRAIGHT INTO DAVEYTON MALL TAXI RANK DROP OFF AND LOAD, PROCEED STRAIGHT INTO EISELEN AND DUNGENI STREET DROP OFF AND LOAD, PROCEED STRAIGHT INTO WESLEY.PROCEED STRAIGHT INTO GUMEDE STREET.PROCEED STRAIGHT INTO THITHA THEATRE DROP OFF AND LOAD, PROCEED STRAIGHT INTO TUTON STREET DROP OFF AND LOAD, PROCEED STRAIGHT INTO CATHOLIC CHURCH DROP OFF AND LOAD, PROCEED STRAIGHT INTO GUMBI STREET DROP OFF AND LOAD, PROCEEED STRAIGHT INTO KWA KHUMALO SHOP DROP OFF AND LOAD, PROCEED STRAIGHT INTO POLONY PASSAGE DROP OFF AND LOAD , PROCEED STRAIGHT INTO NKABINDE STREET DROP OFF AND LOAD, PROCEED STRAIGHT INTO BHEKUZULU AND EISELEN STREET DROP OFF AND LOAD, PROCEED STRAIGHT INTO INAMA STREET DROP OFF AND LOAD PROCEED STRAIGHT INTO SEYISO AND EISELEN TEMPORARY ALLOCATED TAXI RANK DROP- OFF AND LOAD AND RETURN BACK SAME ROUTE TO LAKESIDE TAXI RANK.
- 7.1.1.3 DAVEYTON CENTRAL TAXI RANK (Origin), ATLASVILLE TAXI RANK (Destination) -GPEMMBTA0134(1000P81000P700050995)FROM DAVEYTON CENTRAL TAXI RANK LOAD, PROCEED STRAIGHT INTO TURTON STREET, PROCEED STRAIGHT AND JOIN LURRIE ROAD, TURN LEFT INTO KERK STREET, TURN LEFT INTO R51 PAUL KRUGER ROAD, DROP OFF AND LOAD, TURN RIGHT INTO BEDFONTEIN ROAD DROP OFF AND LOAD, TURN RIGHT INTO N12, OFF RAMP AND TURN RIGHT INTO ATLAS ROAD DROP OFF AND LOAD ALONG THE ROUTE, TURN RIGHT INTO FINCH ROAD, TURN LEFT INTO ATLAS TAXI RANK DROP OFF AND LOAD AND RETURN BACK SAME ROUTE TO DAVEYTON CENTRAL TAXI RANK.
- 7.1.1.3 BENONI STATION TAXI RANK (Origin), DAVEYTON MAIN TAXI RANK (Destination) -GPEMMBTA0113(1000XP1001FJ10050974)FROM BENONI STATION TAXI RANK LOAD, TURN LEFT INTO LIVERPOOL ROAD, TURN RIGHT INTO HARPER AVENUE, TURN RIGHT INTO VOORTREKKER STREET, TURN LEFT INTO SNAKE ROAD, TURN RIGHT INTO MAIN REEF ROAD, TURN LEFT INTO DAVEYTON ROAD, PROCEED STRAIGHT AND JOIN HEALD STREET, PROCEED STRAIGHT INTO PHASWANE STREET DROP OFF AND LOAD, PROCEED STRAIGHT INTO NGOMANE STREET DROP OFF AND LOAD, PROCEED STRAIGHT INTO DUNGENI STREET DROP OFF AND LOAD, PROCEED STRAIGHT INTO SEHOKO STREET DROP OFF AND LOAD, PROCEED STRAIGHT INTO MOCKE STREET DROP OFF AND LOAD, PROCEED STRAIGHT INTO RAMZA STREET DROP OFF AND LOAD, PROCEED STRAIGHT INTO SEHOKO STREET DROP OFF AND LOAD, PROCEED STRAIGHT INTO MOCKE STREET DROP OFF AND LOAD, PROCEED STRAIGHT INTO RAMZA STREET DROP OFF AND LOAD, PROCEED STRAIGHT INTO ITHONGA STREET DROP OFF AND LOAD, PROCEED STRAIGHT INTO ISIGALO STREET DROP OFF AND LOAD, PROCEED STRAIGHT INTO GUMEDE STREET DROP OFF AND LOAD, PROCEED STRAIGHT INTO TURTON STREET DROP OFF AND LOAD, PROCEED STRAIGHT INTO MOLOKO STREET DROP OFF AND LOAD, PROCEED STRAIGHT INTO EISELEN STREET DROP OFF AND LOAD, TURN LEFT INTO SEYISO STREET, TURN RIGHT INTO MOLOKO STREET JROP OFF AND LOAD, TURN LEFT INTO SEYISO STREET, TURN RIGHT INTO MOLOKO STREET, TURN RIGHT INTO STREET, PROCEED STRAIGHT INTO MAIN TAXI RANK DROP OFF AND LOAD AND RETURN BACK SAME ROUTE TO BENONI STATION TAXI RANK.
- 7.1.1.3 BENONI STATION TAXI RANK (Origin), PRETORIA BOSMAN STATION TAXI RANK (Destination) -GPEMMBTA0114(1000P71000L810050975)FROM BENONI STATION TAXI RANK LOAD,PROCEED STRAIGHT INTO LURTON ROAD, TURN LEFT INTO LIVERPOOL STREET,TURN RIGHT INTO HARPUR AVENUE,TURN LEFT INTO BUNYAN STREET,PROCEED STRAIGHT AND JOIN GREAT NORTH ROAD,TURN RIGHT INTO HIGH ROAD,PROCEED STRAIGHT AND JOIN R25 (OLIFANTS ROAD) TURN RIGHT INTO FREEWAY R21,PROCEED STRAIGHT INTO MANDELA DRIVE ,TURN LEFT INTO BOSMAN STREET, PROCEED STRAIGHT INTO BOSMAN STATION TAXI RANK DROP OFF AND LOAD AND RETURN BACK SAME ROUTE TO BENONI TAXI RANK.
- 7.1.1.4 BENONI MARKET TAXI RANK (Origin), MAMKELI STREET TEMPORARY ALLOCATED TAXI RANK (WATTVILLE) 463

(Destination) - GPEMMBTA0115(1000XP1000P100050973)FROM BENONI MARKET TAXI RANK LOAD, TURN RIGHT INTO LURTON ROAD, TURN LEFT INTO BIRMINGHAM ROAD, TURN RIGHT INTO READING ROAD, PROCEED STRAIGHT AND JOIN MABUYA STREET DROP OFF AND LOAD, TURN LEFT INTO DUBE STREET DROP OFF AND LOAD, PROCEED STRAIGHT AND TURN RIGHT INTO XABA STREET DROP OFF AND LOAD, PROCEED STRAIGHT INTO MAMKELI STREET DROP OFF AND LOAD AND RETURN BACK SAME ROUTE TO BENONI MARKET TAXI RANK.

- 7.1.1.4 DAVEYTON MAIN TAXI RANK (Origin), DUNSWART STATION TAXI RANK (Destination) -GPEMMBTA0112(1000XP1000P800050972)FROM DAVEYTON MAIN TAXI RANK LOAD,PROCEED STRAIGHT INTO EISELEN STREET,PROCEED STRAIGHT AND JOIN HEALD STREET,PROCEED STRAIGHT INTO DAVEYTON ROAD,TURN RIGHT INTO NEW MODDER ROAD,PROCEED STRAIGHT AND JOIN AMPHILL AVENUE,PROCEED STRAIGHT AND JOIN MAIN REEF ROAD,TURN LEFT INTO COMMISSIONER STREET,TURN RIGHT INTO DUNSWART TAXI RANK DROP OFF AND LOAD AND RETURN BACK SAME ROUTE TO DAVEYTON MAIN TAXI RANK.
- 7.1.1.4 BARCELONA TAXI RANK (Origin), DUNSWART STATION TAXI RANK (Destination) -GPEMMBTA0111(1000P81000J100050971)FROM BARCELONA TAXI RANK LOAD, PROCEED STRAIGHT INTO ETWATWA WEST TAXI RANK LOAD,PROCEED STRAIGHT INTO KOPIE MOTEBANG AVENUE,TURN RIGHT INTO HOLLFONTEIN ROAD,TURN RIGHT INTO N12,OFF RAMP INTO ATLAS ROAD, TURN RIGHT INTO COMMISIONER STREET,PROCEED STRAIGHT INTO DUNSWARD STATION TAXI RANK DROP OFF AND LOAD AND RETURN BACK SAME ROUTE TO BARCELONA TAXI RANK.
- 7.1.1.4 NORTHMEAD MALL TAXI RANK (Origin), DAVEYTON MAIN TAXI RANK (Destination) -GPEMMBTA0139(1000J41000P800051300)FROM NORTHMEAD MALL TAXI RANK LOAD, PROCEED STRAIGHT INTO SECOND STREET, TURN LEFT INTO FIFTH STREET, TURN RIGHT INTO SNAKE ROAD, TURN LEFT INTO N12, OFF-RAMP AND TURN LEFT INTO R51 PAUL KRUGER ROAD, TURN RIGHT INTO KINGSWAY ROAD, TURN LEFT INTO HEALD ROAD DROP OFF AND LOAD.TURN LEFT INTO PASWANE STREET DROP OFF AND LOAD.TURN LEFT INTO NGOMANE STREET DROP OFF AND LOAD, TURN RIGHT INTO SEHOKO STREET DROP OFF AND LOAD, PROCEED STRAIGHT INTO SIGALO STREET DROP OFF AND LOAD ALONG THE ROUTE, PROCEED STRAIGHT INTO TONGA STREET DROP OFF ALONG THE ROUTE , PROCEED STRAIGHT INTO RAMZA STREET DROP OFF AND LOAD ALONG THE ROUTE, PROCEED STRAIGHT INTO DUNGENI STREET DROP OFF AND LOAD ALONG THE ROUTE, TURN RIGHT INTO GUMEDE STREETDROP OFF AND LOAD ALONG THE ROUTE, PROCEED STRAIGHT INTO TURTON STREET DROP OFF AND LOAD, PROCEED STRAIGHT INTO MOCKE STREET DROP OFF AND LOAD ALONG THE ROUTE, PROCEED STRAIGHT INTO EISELEN STREET DROP OFF AND LOAD, TURN RIGHT INTO SEVISO STREET DROP OFF AND LOAD, TURN RIGHT INTO MOLOKO STREET DROP OFF AND LOAD, TURN RIGHT INTO INAMA STREET DROP OFF AND LOAD, TURN LEFT INTO EISELEN STREET DROP OFF AND LOAD ALONG THE ROUTE, PROCEED STRAIGHT INTO DAVEYTON MAIN TAXI RANK DROP OFF AND LOAD AND RETURN BACK SAME ROUTE TO NORTHMEAD MALL TAXI RANK.
- 7.1.1.4 DUNSWART STATION TAXI RANK (Origin), KINGSWAY TAXI RANK (Destination) -GPEMMBTA0151(1000J31000P500051302)FROM DUNSWART STATION TAXI RANK LOAD, TURN LEFT INTO LINCOLN STREET, TURN RIGHT INTO BENLEY STREET, TURN LEFT INTO READING ROAD, TURN LEFT INTO LANCASTER STREET, TURN LEFT INTO R23, TURN RIGHT INTO MAIN REEF ROAD, TURN LEFT INTO R29, TURN LEFT INTO R51, DROP OFF AND LOAD, TURN LEFT INTO KINGSWAY TAXI RANK DROP OFF LOAD AND RETURN BACK SAME ROUTE TO DUNSWART STATION TAXI RANK.
- 7.1.1.4 DAVEYTON MAIN TAXI RANK (Origin), SPRINGS STATION MAIN TAXI RANK (Destination) -GPEMMBTA0142(1000P81000OS00051301)FROM DAVEYTON STATION TAXI RANK LOAD,TURN RIGHT INTO EISELEN STREET, PROCEED STRAIGHT INTO HEALD ROAD,TURN RIGHT INTO KINGSWAY ROAD,TURN LEFT INTO R51 PAUL KRUGER ROAD,TURN LEFT INTO FOURTH AVENUE DROP OFF AND LOAD,TURN RIGHT INTO FIRST AVENUE DROP OFF AND LOAD,TURN LEFT INTO FIRST STREET DROP OFF AND LOAD,PROCEED STRAIGHT INTO SPRINGS STATION TAXI RANK DROP OFF AND LOAD AND RETURN BACK SAME ROUTE TO DAVEYTON MAIN TAXI RANK.
- 7.1.1.4 ACTONVILLE CIRCLE TAXI RANK (Origin), KINGSWAY TAXI RANK (Destination) -GPEMMBTA0153(1000BW1000P500051303)FROM ACTONVILLE CIRCLE TAXI RANK LOAD, PROCEED STRAIGHT INTO READING ROAD, TURN LEFT INTO LANCASTER ROAD, TURN LEFT INTO R23, TURN RTGHT INTO MAIN REEF ROAD, TURN LOEFT INTO R29, TURN LEFT INTO R51, DROP OFF AND LOAD, TURN LEFT INTO KINGSWAY TAXI RANK DROP OFF AND LOAD AND RETURN BACK SAME ROUTE TO ACTONVILLE CIRCLE TAXI RANK.
- 7.1.1.4 MAHAMBA TAXI RANK (Origin), KINGSWAY TAXI RANK (Destination) -GPEMMBTA0154(1000BX1000P500051304)FROM APEX INDUSTRIAL TEMPORARY ALLOCATED TAXI RANK LOAD, PROCEED STRAIGHT INTO APEX STREET, TURN RIGHT INTO DE TROIT ROAD, PROCEED STRAIGHT INTO APEX ROAD, TURN LEFT INTO MAIN REEF ROAD, TURN RIGHT INTO R29, TURN LEFT INTO R51 DROP OFF AND LOAD, TURN LEFT INTO KINGSWAY TAXI RANK DROP OFF AND LOAD AND RETURN BACK SAME ROUTE TO APEX INDUSTRIAL TEMPORARY ALLOCATED TAXI RANK.,
- 7.1.1.4 BARCELONA TAXI RANK (Origin), RYNFIELD TEMPORARY ALLOCATED TAXI RANK (Destination) -

GPEMMBTA0155(1000PD1203E900051305)FROM BARCELONA TAXI RANK LOAD, PROCEED STRAIGHT INTO MORGAN MTEBATEBA ROAD, PROCEED STRAIGHT INTO DURANT ROAD, PROCEED STRAIGHT INTO SPRINGS ROAD DROP OFF AND LOAD, TURN LEFT INTO PRETORIA ROAD DROP OFF AND LOAD, PROCEED STRAIGHT INTO HASSIE PARK IN RYNFIELD DROP OFF AND LOAD AND RETURN BACK SAME ROUTE TO BARCELONA TAXI RANK.

- 7.1.1.4 DAVEYTON MAIN TAXI RANK (Origin), PRETORIA LONG DISTANCE TAX RANK (Destination) -GPEMMBTA0156(1000P81001FJ10051306)FROM DAVEYTON TAXI RANK LOAD,PROCEED STRAIGHT INTO EISELEN STREET,TURN LEFT INTO TURTON STREET,PROCEED STRAIGHT INTO LURRIE ROAD,TURN RIGHT INTO KERK STREET,TURN LEFT INTO GELDENHUIS STREET R32,PROCEED STRAIGHT INTO BIRCH ROAD,PROCEED STRAIGHT AND JOIN ELMA ROAD,PROCEED STRAIGHT AND JOIN THIRD STREET,TURN RIGHT INTO R23,TURN RIGHT INTO R21,PROCEED STRAIGHT INTO MANDELA DRIVE,TURN LEFT INTO BOSMAN STREET,PROCEED STRAIGHT INTO PRETORIA LONG DISTANCE TAXI RANK DROP OFF AND LOAD,AND RETURN BACK SAME ROUTE TO DAVEYTON TAXI RANK.
- 7.1.1.5 DAVEYTON CENTRAL TAXI RANK (Origin), ETWATWA EAST LASVEGAS TAXI RANK (Destination) -GPEMMBTA0158(1000P61001JI00051307)FROM DAVEYTON MAIN TAXI RANK LOAD, TURN LEFT INTO EISELEN STREET,TURN RIGHT INTO EISELEN STREET,TURN LEFT INTO KOPPIE MOTIBANG STREET DROP OFF AND LOAD,PROCEED STRAIGHT INTO LONDON CITY STREET DROP OFF AND LOAD,TURN LEFT INTO NGUNGUNYANE STREET DROP OFF AND LOD,TURN RIGHT ITO EMPILWENI STREET DROP OFF AND LOAD,PROCEED STRAIGHT INTO STATION STREET DROP OFF AND LOAD,TURN LEFT INTO EISELEN STREET DROP OFF AND LOAD,TURN LEFT INTO CHRIS HANI DRIVE DROP OFF AND LOAD, TURN RIGHT INTO MADIKIZELA ROAD DROP OFF AND LOAD,TURN RIGHT INTO GUINEA FOUL STREET DROP OFF AND LOAD,PROCEED STRAIGHT INTO MAIN STREET DROP OFF AND LOAD,TURN LEFT INTO EISELEN STREET DROP OFF AND LOAD TURN RIGHT INTO MAIN STREET DROP OFF AND LOAD,TURN LEFT INTO EISELEN STREET DROP OFF AND LOAD TURN RIGHT INTO ETWATWA EAST (LASVEGAS) TAXI RANK DROP OFF AND LOAD AND RETURN BACK SAME ROUTE TO DAVEYTON MAIN TAXI RANK.
- 7.1.1.5 BENONI STATION TAXI RANK (Origin), Polokwane Indian Centre Taxi rank (Destination) -GPEMM(BTA-LD)0137(1000P150023G10198710)BENONI STATION TAXI RANK TO POLOKWANE TAXI RANK FROM BENONI STATION TAXI RANK LOAD,TURN RIGHT INTO LUTON ROAD,TURN LEFT INTO LIVERPOOL STREET,TURN RIGHT INTO HARPUR STREET,TURN LEFT INTO BUNYAN STREET,PROCEED STRAIGHT AND JOIN GREAT NORTH,TURN RIGHT INTO HIGH ROAD,PROCEED STRAIGHT AND JOIN R23,TURN RIGHT INTO R21,OFF RAMP INTO NI NORTH,TURN LEFT INTO R101,PROCEED STRAIGHT AND PASS NABOOMSPRUIT,POTGIETERRUS,PROCEED STRAIGHT WITH R101, PROCEED STRAIGHT INTO POLOKWANE TOWNLANDS,TURN RIGHT INTO POLOKWANE TAXI RANK DROP OFF AND LOAD AND RETURN BACK SAME ROUTE TO BENONI STATION TAXI RANK.
- 7.1.1.5 BENONI STATION TAXI RANK (Origin), Kwamhlanga (Kwamahlanga) (Destination) -GPEMM(BTALD)0101(1000P18201D610198778)FROM BENONI STATION TAXI RANK LOAD,PROCEED STRAIGHT INTO LUTON ROAD,TURN LEFT INTO LIVERPOOL ROAD,TURN RIGHT INTO HARPUR AVENUE,TURN RIGHT INTO VOORTREKKER STREET,TURN LEFT INTO RANGEVIEW ROAD,PROCEED STRAIGHT AND JOIN SNAKE ROAD,PROCEED STRAIGHT AND JOIN PRETORIA ROAD,PROCEED STRAIGHT AND JOIN R25,BAPSFONTEIN ROAD,TURN LEFT INTO R568,PROCEED STRAIGHT INTO EKANGALA DROP OFF ALONG THE ROUTE,PROCEED STRAIGHT INTO KWAMHLANGA DROP OFF ALONG THE ROUTE, PROCEED STRAIGHT AND TURN RIGHT INTO KWA MHLANGA TAXI RANK DROP OFF AND LOAD AND RETURN BACK SAME ROUTE TO BENONI STATION TAXI RANK.
- 7.1.1.5 Benoni Taxi Rank (Origin), Leporogong(Lebowakgomo) (Lepelle-Nkumpi Rural) (Destination) -GPEMM(BTALD)0138B(1000XP520ALB10198777)FROM BENONI STATION TAXI RANK LOAD,ITURN LEFT INTO LUTON ROAD,TURN LEFT INTO LIVERPOOL ROAD, TURN RIGHT INTO HAPUR AVENUE,TURN LEFT INTO BUNYAN STREET,PROCEED STRAIGHT AND JOIN GREAT NORTH, TURN RIGHT INTO HIGH ROAD,TURN RIGHT INTO R21,OFF-RAMP AND TURN RIGHT INTO N1, OFF-RAMP AND TURN RIGHT INTO SETTLERS, PROCEED STRAIGHT AND PASS ROADTAN, ZEBEDIELA, GROOTHOEK, TURN RIGHT TO LEBOWA-KGOMO, HABAKUK CHIKOANE TAXI RANK DROP OFF AND LOAD AND RETURN BACK SAME ROUTE TO BENONI STATION TAXI RANK.
- 7.1.1.5 DAVEYTON MAIN TAXI RANK (Origin), Graskop (Graskop) (Destination) -GPEMM(BTALD)0159(1001K08200XO10225148)FROM DAVEYTON TAXI RANK TO MATIBIDI TAXI RANK.

## FORWARD JOURNEY:

FROM DAVEYTON MAIN TAXI RANK, DAVEYTON, DISTRICT BENONI IN EKURHULENI METROPOLITAN MUNICIPALITY AT GAUTENG PROVINCE, PROCEED TO HEALD STREET, TURN LEFT INTO KINGSWAY AND CONTINUE WITH KINGSWAY TO THE R22 ON-RAMP. PROCEED ALONG THE R22 TO WITBANK WHERE THE R22 BECOMES THE N4. CONTINUE ON THE N4 VIA MIDDLEBURG TO BELFAST. AT BELFAST TURN ONTO THE R540 TO LYDENBURG AT LYDENBURG TURN ONTO THE R36 AND TRAVEL VIA OHRIGSTAD TO MOGABA WHERETHE VEHILCE WILL TURN ONTO R532 AND TRAVEL TO 96 MATIBIDI LOCATION, SITUATED ON ELANDSFONTEIN 435, DISTRUCT PLIGRIMS REST IN MPUMALANGA PROVINCE.

**RETURN JOURNEY:** 

FROM 96 MATIBIDI LOCATION, SITUATED ON ELANDSFONTEIN 435 DISTRICT PILGRIMS REST, THE VEHICLE WILL TRAVEL ALONG R532 TO MOGABA AND THEN TURN ONTO THE R36 AND TRAVEL VIA OHRIGSTAD TO LYDENBURG AT LYDENBURG THE VEHICLE WILL TURN ONTO THE R540 AND TRAVEL TO BELFAST AT BELFAST CONTINUE ON THE N4 VIA MIDDLEBURG PROCEED ALONG N4 TO WITBANK WHERE THE N4 BECOMES THE R22 TAKE THE R22 OFF-RAMP AND TRAVEL TO KINGSWAY AND CONTINUE WITH KINGSWAY TURNING RIGHT INTO HEALD STREET AND PROCEED TO DAVEYTON MAIN TAXI RANK, DAVEYTON DISTRICT BENONI AT EKURHULENI METROPOLITAN MUNICIPALITY IN GAUTENG PROVINCE.

- 7.1.1.5 DAVEYTON CENTRAL TAXI RANK (Origin), Ermelo (Ermelo) (Destination) -GPEMM(BTALD)0140(1001JU82026010198869)FROM DAVEYTON CBD TAXI RANK LOAD, TURN RIGHT INTO EISELEN STREET, PROCEED STRAIGHT AND JOIN HEALD STREET, TURN RIGHT KINGSWAY ROAD, TURN LEFT INTO PAUL KRUGER ROAD R51, TURN LEFT INTO FOURTH STREET, TURN LEFT INTO ERMELO ROAD R29 , PROCEED STRAIGHT AND PASS BETHAL N17 , PROCEED STRAIGHT AND TURN RIGHT INTO ERMELO TAXI RANK DROP OFF AND LOAD AND RETURN BACK SAME ROUTE TO DAVEYTON CBD TAXI RANK.
- 7.1.1.5 BENONI STATION TAXI RANK (Origin), Jane Furse Taxi rank(Ngwaritsi) (Destination) -GPEMM(BTALD)0143(1000P15000ZM10198782)FROM BENONI STATION RAXI RANK LOAD TURN LEFT INOT LUTON ROAD TURN RIGHT INTO LIVERPOOL ROAD TURN LEFT IOHARPUR STREET TURN RIGHT INO VOORTREEKEER TURN LEFT IO SNAKE ROAD PROCEED STRAIGHT ADNJOIN PRETORIA ROAD PROCEED STRAIGHT INO BAPSFONTEIN R25 PROCEED STRAIGHT INTO BRONKHORSTSPRUIT PROCEES INO DENNILTON PROCEED STRAIGHT INO GROBLESDAL PROCEED INTO STRAIGHT INO MOTETEMA PROCEED STRAIGHT INO TEFELKOP PROCEED STRAIGHT INTO MOSTERLOOS PROCEED STRAIGHT INO VLEISBOOM (MALAITA) PROCEED STRAIGHT INO NEBO PROCEED STRAIGHT INO GLENCOWIE PROCEED STRAIGHT INTO JANE FURSE TAXI RANK DROP OFF AND LOAD AND RETURN BACK SME ROUTE TO BENONI STATION TAXI RANK. KRUGER ROAD R51 TURN LEFT INTO N12 WITBANK PROCEED STRAIGHT AND JOIN N4 TURN LEFT INTO R40 WHIT RIVER DROP OFF ALONG THE ROUTE PROCEED STRAIGHT WITH R40 TO RETURN BACK SAME ROUTE TO DAVEYTON CBD TAXI RANK.
- 7.1.1.5 Daveyton Central (Daveyton Central) (Origin), Bushbuckridge (Bushbuckridge Rural) (Destination) -GPEMM(BTALD)0144(1000P8820AMP10198781)FROM DAVEYTON CBD TAXI RANK LOAD ,TURN RIGHT INTO EISELEN STREET,PROCEED STRAIGHT AND JOIN HEALD STREET, TURN RIGHT INTO KINGSWAY STREET, TURN LEFT INTO PAUL KRUGER ROAD R51, TURN LEFT INTO N12 WITBANK, PROCEED STRAIGHT AND JOIN N4,TURN LEFT INTO R40 WHITE RIVER,DROP OFF ALONG THE ROUTE,PROCEED STRAIGHT WITH R40 TO HAZYVIEW DROP OFF,PROCEED STRAIGHT INTO PAULIAN DRO OFF,PROCEED STRAIGHT WITH R40 TO BUSHBUCKRIDGE TAXI RANK DROP OFF AND LOAD AND RETURN BACK SAME ROUTE TO DAVEYTON CBD TAXI RANK.
- 7.1.1.5 DUNSWART STATION TAXI RANK (Origin), SIYABUSWA TAXI RANK (Destination) -GPEMM(BTALD)0166(1001JS10024O10198864)FROM DUNSWART STATION TAXI RANK LOAD, TURN LEFT COMMISSIONER STREET, TURN RIGHT INTO MAIN REEF ROAD PROCEED STRAIGHT AND JOIN PRINCESS AVENUE, PROCEED STRAIGHT AND JOIN NEW MODDER ROAD,TURN LEFT INTO SNAKE ROAD,PROCEED STRAIGHT AND JOIN PRETORIA ROAD, PROCEED STRAIGHT AND JOIN BAPSFONTAIN R25, TURN LEFT INTO EKANDUSTRIA R568,PROCEED STRAIGHT AND PASS KWA-MHLANGA, PROCEED STRAIGHT AND PASS VAALBANK TURN RIGHT INTO MAPHOHLA INTO SIYABUSWA TAXI RANK DROP OFF AND LOAD AND RETURN BACK SAME ROUTE TO DUNSWART STATION TAXI RANK.
- 7.1.1.5 DUNSWART STATION TAXI RANK (Origin), Dennilton (Greater Groblersdal Rural) (Destination) -GPEMM(BTALD)0145(1001JS5200UX10198863)FROM DUNSWART STATION TAXI RANK LOAD, TURN LEFT INTO COMMISIONER STREET, TURN RIGHT INTO MAIN REEF, PROCEED STRAIGHT INTO PRINCESS, PROCEED STRAIGHT AND JOIN NEW MODDER ROAD, TURN LEFT INTO SNAKE ROAD, INTO PRETORIA ROAD, PROCEED STRAIGHT INTO R25 (BAPSFONTEIN), PROCEED STRAIGHT AND PASS BRONKHORSTPRUIT, PROCEED STRAIGHT AND PASS VERENA DROP OFF ALONG THE ROUTE, PROCEED STRAIGHT INTO DENNILTON, TURN RIGHT INTO DENNILTON TAXI RANK DROP OFF AND LOAD AND RETURN SAME ROUTE TO DUNSWART STATION AXI RANK.
- 7.1.1.6 BENONI STATION TAXI RANK (Origin), Piet Retief (Piet Retief) (Destination) -GPEMM(BTALD)0141(1000P18201I410198861)FROM BENONI STATION TAXI RANK LOAD, TURN LEFT INTO LUTON ROAD, TURN RIGHT INTO LIVERPOOL ROAD, TURN LEFT INTO LANCASTER ROAD,TURN LEFT INTO R23,TURN RIGHT INTO MAIN REEF ROAD, TURN RIGHT INTO R51,TURN LEFT INTO FOURTH STREET,TURN LEFT INTO R29,ERMELO ROAD,PROCEED STRAIGHT AND PASS BETHAL N17,PROCEED STRAIGHT INTO

ERMELLO R29, PROCEED STRAIGHT AND TURN RIGHT INTO PIET RETIEF, TURN RIGHT INTO VOORTREKKER STREET INTO PIET RETIEF TAXI RANK DROP OFF AND LOAD AND RETURN BACK SAME ROUTE TO BENONI STATION TAXI RANK.

- 7.1.1.6 Daveyton Central (Daveyton Central) (Origin), Burgersfort Taxi Rank (Destination) -GPEMM(BTALD)0147(1000P85000ZA10198850)FROM DAVEYTON CBD TAXI RANK LOAD ,TURN RIGHT INTO EISELEN STREET,PROCEED STRAIGHT AND JOIN HEALD STREET, TURN RIGHT INTO KINGSWAY STREET, TURN LEFT INTO PAUL KRUGER ROAD R51, TURN LEFT INTO N12 WITBANK, PROCEED STRAIGHT AND JOIN N4,PROCEED STRAIGHT AND PASS TOLL GATE,TURN LEFT INTO VAN DYKSDRIFT,TURN RIGHT INTO HOSPITAL ROAD,PROCEED STRAIGHT INTO CHURCH STREET,TURN RIGHT INTO COWAN NTULI STREET,TURN LEFT INTO MEYER STREET,PROCEED STRAIGHT INTO R555,PROCEED STRAIGHT AND PASS STEELPOORT, TURN RIGHT INTO R555,TURN LEFT INTO BURGESFORT TAXI RANK DROP OFF AND LOAD AND RETURN BACK SAME ROUTE TO DAVEYTON CBD TAXI RANK.
- 7.1.1.6 BENONI STATION TAXI RANK (Origin), Vryheid Taxi Rank (Destination) -GPEMM(BTALD)1133(1000P12001A410198868)BENONI STATION TAXI RANK VRYHEID TAXI RANK FROM BENONI STATION TAXI RANK LOAD, TURN RIGHT INTO LUTON ROAD, TURN RIGHT INTO LIVERPOOL STREET, TURN LEFT INTO LANCASTER ROAD, TURN RIGHT INTO R23 HEIDELBURG ROAD, TURN LEFT INTO N3, TURN LEFT INTO VALTER SISULU DRIVE, TURN LEFT INTO DR. NELSON MANDELA DRIVE, RETURN BACK TO R23, PROCEED STRAIGHT INTO DAN PIENAAR STREET IN VOLKRUST, TURN LEFT INTO JOUBERT STREET, TURN RIGHT INTO LAINGSNEK STREET, PROCEED STRAIGHT INTO N11, PROCEED STRAIGHT AND TURN RIGHT INTO ALLEN STREET IN NEW CASTLE, INTO NEWCASTLE TAXI RANK DROP OFF, TURN LEFT INTO ALLEN STREET, PROCEED STRAIGHT INTO KARREL LANDMAN STREET, TURN LEFT INTO R68, TURN LEFT INTO R621, PROCEED STRAIGHT INTO KARREL LANDMAN STREET, TURN LEFT INTO VICTORIA STREET, INTO DUNDEE TAXI RANK DROP OFF, PROCEED STRAIGHT INTO R34, PROCEED STRAIGHT AND PASS KNGSLEY, BLOODRIVER, PROCEED STRAIGHT INTO CHURH STREET, TURNLEFT INTO VRYHEID TAXI RANK DROP OFF AND LOAD AND RETURN BACK SAME ROUTE TO BENONI STATION TAXI RANK.

7.1.1.6 BENONI STATION TAXI RANK (Origin), Groblersdal (Groblersdal) (Destination) -GPEMM(BTALD)0169(1000P15201NM10198865)FROM BENONI STATION TAXI RANK LOAD, TURN LEFT INTO LUTON ROAD, TURN LEFT INTO LIVERPOOL ROAD, TURN RIGHT INTO HARPUR AVENUE, TURN RIGHT INTO VOORTREKKER STREET, TURN LEFT INTO R23, PROCEED STRAIGHT AND JOIN SNAKE ROAD, PROCEED STRAIGHT AND JOIN PRETORIA ROAD R25 (BAPSFONTEIN), PROCEED STRAIGHT AND PASS BRONKHORSPRUIT, PAS VERENA, PROCEED STRAIGHT AND PAASS DENNILTON .TURNRIGHTITNO R25, PROCEED STRAIGHT AND JOIN VAN RIEBEECK STREET, TURN RIGHT INTO VOORTREKKER STREET, TURN LEFT INTO KLIP STREET INTO GROBLERSDAL TAXI RANK DROP OFF AND LOAD AND RETURN BACK SAME ROUTE TO BENONI STATION TAXI RANK.

1) AOGPGP0125522 2) LL MTIMKULU 7504190345086	3) 8806 ALBATROS STREET, EMAPHUPHENI,
4	DAVEYTON, 1520 Benoni Taxi Association
4) not available New OL	5) 1 x 15 (Seating)
6)	Gazette Number: EKU - New App 31 (10 Sep 2018)

7.1.) Proposed List of Routes

7.1.1.) Minibus taxi-type service

- 7.1.1.1. BARCELONA TAXI RANK (Origin), DUNSWART STATION TAXI RANK (Destination) -GPEMMBTA0111(1000P81000J100050971)FROM BARCELONA TAXI RANK LOAD, PROCEED STRAIGHT INTO ETWATWA WEST TAXI RANK LOAD,PROCEED STRAIGHT INTO KOPIE MOTEBANG AVENUE,TURN RIGHT INTO HOLLFONTEIN ROAD,TURN RIGHT INTO N12,OFF RAMP INTO ATLAS ROAD, TURN RIGHT INTO COMMISIONER STREET,PROCEED STRAIGHT INTO DUNSWARD STATION TAXI RANK DROP OFF AND LOAD AND RETURN BACK SAME ROUTE TO BARCELONA TAXI RANK.
- 7.1.1.2. DAVEYTON MAIN TAXI RANK (Origin), DUNSWART STATION TAXI RANK (Destination) -GPEMMBTA0112(1000XP1000P800050972)FROM DAVEYTON MAIN TAXI RANK LOAD,PROCEED STRAIGHT INTO EISELEN STREET,PROCEED STRAIGHT AND JOIN HEALD STREET,PROCEED STRAIGHT INTO DAVEYTON ROAD,TURN RIGHT INTO NEW MODDER ROAD,PROCEED STRAIGHT AND JOIN AMPHILL AVENUE,PROCEED STRAIGHT AND JOIN MAIN REEF ROAD,TURN LEFT INTO COMMISSIONER STREET,TURN RIGHT INTO DUNSWART TAXI RANK DROP OFF AND LOAD AND RETURN BACK SAME ROUTE TO DAVEYTON MAIN TAXI RANK.

7.1.1.3. BENONI MARKET TAXI RANK (Origin), MAMKELI STREET TEMPORARY ALLOCATED TAXI RANK (WATTVILLE) 467 (Destination) - GPEMMBTA0115(1000XP1000P100050973)FROM BENONI MARKET TAXI RANK LOAD, TURN RIGHT INTO LURTON ROAD, TURN LEFT INTO BIRMINGHAM ROAD, TURN RIGHT INTO READING ROAD, PROCEED STRAIGHT AND JOIN MABUYA STREET DROP OFF AND LOAD, TURN LEFT INTO DUBE STREET DROP OFF AND LOAD, PROCEED STRAIGHT AND TURN RIGHT INTO XABA STREET DROP OFF AND LOAD, PROCEED STRAIGHT INTO MAMKELI STREET DROP OFF AND LOAD AND RETURN BACK SAME ROUTE TO BENONI MARKET TAXI RANK.

- 7.1.1.4. BENONI STATION TAXI RANK (Origin), PRETORIA BOSMAN STATION TAXI RANK (Destination) -GPEMMBTA0114(1000P71000L810050975)FROM BENONI STATION TAXI RANK LOAD,PROCEED STRAIGHT INTO LURTON ROAD, TURN LEFT INTO LIVERPOOL STREET,TURN RIGHT INTO HARPUR AVENUE,TURN LEFT INTO BUNYAN STREET,PROCEED STRAIGHT AND JOIN GREAT NORTH ROAD,TURN RIGHT INTO HIGH ROAD,PROCEED STRAIGHT AND JOIN R25 (OLIFANTS ROAD) TURN RIGHT INTO FREEWAY R21,PROCEED STRAIGHT INTO MANDELA DRIVE ,TURN LEFT INTO BOSMAN STREET, PROCEED STRAIGHT INTO BOSMAN STATION TAXI RANK DROP OFF AND LOAD AND RETURN BACK SAME ROUTE TO BENONI TAXI RANK.
- 7.1.1.5. BENONI STATION TAXI RANK (Origin), DAVEYTON MAIN TAXI RANK (Destination) -GPEMMBTA0113(1000XP1001FJ10050974)FROM BENONI STATION TAXI RANK LOAD, TURN LEFT INTO LIVERPOOL ROAD, TURN RIGHT INTO HARPER AVENUE, TURN RIGHT INTO VOORTREKKER STREET, TURN LEFT INTO SNAKE ROAD, TURN RIGHT INTO MAIN REEF ROAD, TURN LEFT INTO DAVEYTON ROAD, PROCEED STRAIGHT AND JOIN HEALD STREET, PROCEED STRAIGHT INTO PHASWANE STREET DROP OFF AND LOAD, PROCEED STRAIGHT INTO NGOMANE STREET DROP OFF AND LOAD, PROCEED STRAIGHT INTO NGOMANE STREET DROP OFF AND LOAD, PROCEED STRAIGHT INTO MOCKE STREET DROP OFF AND LOAD, PROCEED STRAIGHT INTO SEHOKO STREET DROP OFF AND LOAD, PROCEED STRAIGHT INTO MOCKE STREET DROP OFF AND LOAD, PROCEED STRAIGHT INTO RAMZA STREET DROP OFF AND LOAD, PROCEED STRAIGHT INTO SEHOKO STREET DROP OFF AND LOAD, PROCEED STRAIGHT INTO ISIGALO STREET DROP OFF AND LOAD, PROCEED STRAIGHT INTO GUMEDE STREET DROP OFF AND LOAD, PROCEED STRAIGHT INTO TURTON STREET DROP OFF AND LOAD, PROCEED STRAIGHT INTO MOLOKO STREET DROP OFF AND LOAD, PROCEED STRAIGHT INTO GUMEDE STREET DROP OFF AND LOAD, PROCEED STRAIGHT INTO TURTON STREET DROP OFF AND LOAD, PROCEED STRAIGHT INTO MOLOKO STREET DROP OFF AND LOAD, PROCEED STRAIGHT INTO EISELEN STREET DROP OFF AND LOAD, TURN LEFT INTO SEYISO STREET, TURN RIGHT INTO MOLOKO STREET TROP OFF AND LOAD, TURN LEFT INTO EISELEN STREET, PROCEED STRAIGHT INTO DAVEYTON MAIN TAXI RANK DROP OFF AND LOAD AND RETURN BACK SAME ROUTE TO BENONI STATION TAXI RANK.
- 7.1.1.6. DAVEYTON MAIN TAXI RANK (Origin), NORTHMEAD TAXI RANK (Destination) -GPEMMBTA0131(1205LB1000P500050976)FROM DAVEYTON TAXI RANK LOAD, PROCEED STRAIGHT INTO TURTON STREET, PROCEED STRAIGHT INTO LURRIE ROAD, TURN LEFT INTO KERK STREET, TURN LEFT INTO R51, TURN RIGHT INTO PUTFONTEIN ROAD, TURN RIGHT INTO N12, OFF RAMP INTO SNAKE ROAD, TURN RIGHT INTO PRETORIA ROAD, TURN LEFT INTO ELEVENTH STREET, TURN RIGHT INTO O'LERRYMEIL STREET, PROCEED STRAIGHT INTO STOCKROSS STREET, PROCEED STRAIGHT AND JOIN HANNEKOM STREET, PROCEED STRAIGHT INTO WEBB STREET DROP OFF AND LOAD, TURN RIGHT INTO GREAT NBORTH ROAD DROP OFF AND LOAD, TURN LEFT INTO HOSPITAL ROAD DROP OFF AND LOAD, TURN LEFT INTO NORTHMEAD TAXI RANK DROP OFF AND LOAD AND RETURN BACK SAME ROUTE TO DAVEYTON TAXI RANK.
- 7.1.1.7. DAVEYTON CENTRAL TAXI RANK (Origin), ATLASVILLE TAXI RANK (Destination) -GPEMMBTA0134(1000P81000P700050995)FROM DAVEYTON CENTRAL TAXI RANK LOAD, PROCEED STRAIGHT INTO TURTON STREET, PROCEED STRAIGHT AND JOIN LURRIE ROAD, TURN LEFT INTO KERK STREET, TURN LEFT INTO R51 PAUL KRUGER ROAD, DROP OFF AND LOAD, TURN RIGHT INTO BEDFONTEIN ROAD DROP OFF AND LOAD, TURN RIGHT INTO N12, OFF RAMP AND TURN RIGHT INTO ATLAS ROAD DROP OFF AND LOAD ALONG THE ROUTE, TURN RIGHT INTO FINCH ROAD, TURN LEFT INTO ATLAS TAXI RANK DROP OFF AND LOAD AND RETURN BACK SAME ROUTE TO DAVEYTON CENTRAL TAXI RANK.
- 7.1.1.8. LAKESIDE TAXI RANK (Lake Side Mall) (Origin), SEYISO & EISELEN STREET TEMPORARY ALLOCATED TAXI RANK (DAVEYTON) (Destination) - GPEMMBTA0103(1384361A2UYM00050996)FROM TEMPORARY ALLOCATED TAXI RANK NEXT TO LAKESIDE MALL IN BENONI LOAD TURN LEFT INTO VOORTREKKER STREET TURN LEFT INTO KEMPSTON STREET, TURN RIGHT INTO WILLSTEAD STREET, TURN LEFT INTO PRINCESS STREET, PROCEED STRAIGHT AND JOIN NEW MODDER ROAD, TURN LEFT INTO DAVEYTON ROAD, PROCEED STRAIGHT INTO HEALD STREET DROP OFF AND LOAD PROCEED STRAIGHT INTO MATHEWSON STREET DROP OFF AND LOAD, PROCEED STRAIGHT INTO PHASWANA STREET DROP OFF AND LOAD, PROCEED STREET INTO NGOMANE STREET DROP OFF AND LOAD, PROCEED STRAIGHT INTO MPISANE STREET DROP OFF AND LOAD, PROCEED STRAIGHT INTO TRAFFIC CIRCLE DROP OFF AND LOAD, PROCEED STRAIGHT INTO EISELEN STREEET DROP OFF AND LOAD, PROCEED STRAIGHT INTO DAVEYTON MALL TAXI RANK DROP OFF AND LOAD, PROCEED STRAIGHT INTO EISELEN AND DUNGENI STREET DROP OFF AND LOAD, PROCEED STRAIGHT INTO WESLEY, PROCEED STRAIGHT INTO GUMEDE STREET, PROCEED STRAIGHT INTO THITHA THEATRE DROP OFF AND LOAD, PROCEED STRAIGHT INTO TUTON STREET DROP OFF AND LOAD, PROCEED STRAIGHT INTO CATHOLIC CHURCH DROP OFF AND LOAD, PROCEED STRAIGHT INTO GUMBI STREET DROP OFF AND LOAD, PROCEEED STRAIGHT INTO KWA KHUMALO SHOP DROP OFF AND LOAD, PROCEED STRAIGHT INTO POLONY PASSAGE DROP OFF AND LOAD. PROCEED STRAIGHT INTO NKABINDE STREET DROP OFF AND LOAD, PROCEED STRAIGHT INTO BHEKUZULU AND EISELEN STREET DROP OFF AND LOAD, PROCEED STRAIGHT INTO INAMA STREET DROP OFF AND LOAD, PROCEED STRAIGHT INTO SEYISO AND EISELEN TEMPORARY ALLOCATED TAXI RANK DROP- OFF AND LOAD AND RETURN BACK SAME ROUTE TO LAKESIDE TAXI RANK

- 7.1.1.9. BARCELONA TAXI RANK (Origin), RYNFIELD TEMPORARY ALLOCATED TAXI RANK (Destination) -GPEMMBTA0133(1000PD1203E900050994)FROM BARCELONA TAXI RANK LOAD, PROCEED STRAIGHT INTO MORGAN MTEBATEBA ROAD, PROCEED STRAIGHT INTO DURANT ROAD, PROCEED STRAIGHT INTO SPRINGS ROAD DROP OFF AND LOAD, TURN LEFT INTO PRETORIA ROAD DROP OFF AND LOAD, PROCEED STRAIGHT INTO HASSIE PARK IN RYNFIELD DROP OFF AND LOAD AND RETURN BACK SAME ROUTE TO BARCELONA TAXI RANK.
- 7.1.1.1 LAS VEGAS TAXI RANK (ETWATWA) (Origin), SPRINGS STATION MAIN TAXI RANK (Destination) -GPEMMBTA0132(1000BX1000P500050993)FROM LASVEGAS TAXI RANK (ETWATWA) LOAD, TURN LEFT INTO EISELEN STREET, TURN RIGHT INTO R555, PROCEED STRAIGHT INTO PANSY STREET, PROCEED STRAIGHT INTO MAIN WELGEDACHT DROP OFF AND LOAD, TURN LEFT INTO R29 SPRINGS ROAD DROP OFF AND LOAD, TURN RIGHT INTO SECOND STREET DROP OFF AND LOAD, PROCEED STRAIGHT INTO SPRINGS STATION TAXI RANK DROP OFF AND LOAD AND RETURN BACK SAME ROUTE TO LASVEGAS TAXI RANK(ETWATWA).
- 7.1.1.1 LAKESIDE TAXI RANK (Lake Side Mall) (Origin), DUNGENI (Daveyton) (Destination) -GPEMMBTA0102(1000P21383T900050992)FROM LAKESIDE MALL TAXI RANK LOAD, TURN LEFT INTO VOORTREKKER STREET, TURN LEFT INTO KEMPSTON STREET, TURN RIGHT INTO WILLSTEAD STREET, TURN LEFT INTO PRINCESS STREET, PROCEED STRAIGHT AND JOIN NEW MODDE ROAD, TURN LEFT INTO DAVEYTON ROAD, PROCEED STRAIGHT INTO HEALD STREET DROP OFF AND LOAD, PROCEED STRAIGHT INTO MATHEWSON STREET DROP OFF AND LOAD, PROCEED STRAIGHT INTO BRITS STREET DROP OFF AND LOAD, U-TURN AT MATHEWSON STREET, TURN LEFT INTO SEHOKO STREET DROP OFF AND LOAD, PROCEED STRAIGHT INTO THONGA STREET DROP OFF AND LOAD, TURN LEFT INTO DUNGENI STREET DROP OFF AND LOAD, U-TURN AT DUNGENI STREET, INTO EISELEN STREET DROP OFF AND LOAD AND RETURN BACK SAME ROUTE TO LAKESIDE TAXI RANK.
- 7.1.1.1 BENONI STATION TAXI RANK (Origin), BARCELONA TAXI RANK (Destination) -GPEMMBTA0119(1000P11000PD00050981)FROM BENONI STATION TAXI RANK LOAD, TURN LEFT INTO LURTON ROAD, TURN LEFT INTO LIVERPOOL ROAD, TURN RIGHT INTO HAPUR AVENUE, TURN LEFT INTO BUNYAN STREET, TURN RIGHT INTO N12, OFF-RAMP AND TURN LEFT INTO PUTFONTEIN ROAD DROP OFF AND LOAD, TURN LEFT INTO R51 DROP OFF AND LOAD, PROCEED STRAIGHT INTO DURANT ROAD DROP OFF AND LOAD, PROCEED STRAIGHT INTO MORGAN TEBATABA ROAD DROP OFF AND LOAD, PROCEED STRAIGHT INTO BARCELONA TAXI RANK DROP OFF AND LOAD AND RETURN BACK SAME ROUTE TO BENONI STATION TAXI RANK,
- 7.1.1.1 DAVEYTON MAIN TAXI RANK (Origin), OAKMORE STATION TAXI RANK (Destination) -GPEMMBTA0118(1000J21000J300050980)FROM DAVEYTON MAIN TAXI RANK LOAD, TURN RIGHT INTO EISELEN STREET, PROCEED STRAIGHT INTO HEALD STREET, TURN RIGHT INTO KINGSWAY ROAD, TURN RIGHT INTO R51, TURN LEFT INTO SPRINGS ROAD, PROCEED STRAIGHT AND TURN RIGHT INTO PRETORIA ROAD, TURN LEFT INTO PUTFONTEIN ROAD, TURN RIGHT INTO R23, TURN RIGHT INTO OLD PRETORIA ROAD, TURN LEFT INTO OAKMOOR STATION TAXI RANK DROP OFF AND LOAD AND RETURN BACK SAME ROUTE TO DAVEYTON MAIN TAXI RANK.
- 7.1.1.1 ETWATWA EAST LASVEGAS TAXI RANK (Origin), BENONI TRAFFIC CIRCLE CORNER OF LIVERPOOL, BIRNMINGHAM & READING STREET (Destination) - GPEMMBTA0116(1000P81000XP00050977)FROM ETWATWA EAST LASVEGAS TAXI RANK LOAD,INTO EISELEN STREET,PROCEED STRAIGHT AND TURN RIGHT INTO MADIKIZELA STREET,TURN RIGHT INTO HOLLFONTEIN PROCEED STRAIGHT AND JOIN N12, OFF RAMP INTO SNAKE ROAD TURN RIGHT INTO NEW MODDER ROAD,PROCEED STRAIGHT AND JOIN AMPHILL ROAD DROP OFF AND LOAD, TURN LEFT INTO TOM JONES STREET DROP OFF AND LOAD,TURN RIGHT INTO HAPUR AVENUE DROP OFF AND LOAD, TURN LEFT INTO LIVERPOOL ROAD,TURN RIGHT INTO LURTON ROAD DROP OFF AND LOAD,TURN LEFT INTO BIRMINGHAM ROAD DROP OFF AND LOAD,PROCEED STRAIGHT INTO TRAFFIC CIRCLE AT BIRMINGHAM,LIVERPOOL AND READING DROP OFF AND LOAD AND RETURN BACK SAME ROUTE TO ETWATWA EAST LASVEGAS TAXI RANK.
- 7.1.1.1 BARCELONA TAXI RANK & ETWATWA WEST TAXI RANK (Origin), HOSPITAL ROAD TAXI RANK (FARAMEYER) (Destination) - GPEMMBTA0105A1(1000PD1000KP00051275)FROM BARCELONA TAXI RANK LOAD,PROCEED STRAIGHT INTO ETWATWA WEST TAXI RANK LOAD,PROCEED STRAIGHT INTO KOPIE MOTEBANG AVENUE,TURN RIGHT INTO HOLLFONTEIN ROAD,TURN RIGHT INTO N12,OFF RAMP INTO TOM JONES,TURN RIGHT INTO GREAT NORTH ROAD,TURN LEFT INTO MAIN STREET,TURN RIGHT INTO BAYLEY STREET,PROCEED STRAIGHT INTO SOUTHY STREET,PROCEED STRAIGHT INTO KEI ROAD,TURN LEFT INTO HOSPITAL ROAD TAXI RANK DROP OFF AND LOAD AND RETURN BACK SAME ROUTE TO THWATHWA EAST LASVEGAS TAXI RANK.
- 7.1.1.1 ETWATWA EAST LASVEGAS TAXI RANK (Origin), HOSPITAL ROAD TAXI RANK (FARAMEYER) (Destination) -GPEMMBTA0105(1001JI1000KP00051274)FROM ETWATWA EAST LASVEGAS TAXI RANK LOAD,PROCEED STRAIGHT EISELEN STREET,TURN RIGHT INTO MADIKIZELA STREET ,PROCEED STRAIGHT AND TURN RIGHT INTO HOLLFONTEIN ROAD,TURN RIGHT INTO N12,OFF RAMP INTO TOM JONES,TURN RIGHT INTO GREAT NORTH ROAD,TURN LEFT INTO MAIN STREET,TURN RIGHT INTO BAYLEY STREET,PROCEED STRAIGHT INTO 469

692 No. 41911

SOUTH STREET, PROCEED STRAIGHT INTO KEI ROAD, TURN LEFT INTO HOSPITAL ROAD TAXI RANK DROP OFF AND LOAD AND RETURN BACK SAME ROUTE TO THWATHWA EAST LASVEGAS TAXI RANK.

- 7.1.1.1 SEYISO & EISELEN STREET TEMPORARY ALLOCATED TAXI RANK (DAVEYTON) (Origin), BENONI TRAFFIC CIRCLE CORNER OF LIVERPOOL, BIRNMINGHAM & READING STREET (Destination) GPEMMBTA0104(1000P81000XP00051273)FROM SEYISO & EISELEN TEMPORARY ALLOCATED TAXI RANK LOAD, TURN RIGHT INTO MOCKE STREET, TURN RIGHT5 INTO EISELEN STREET, PROCEED STRAIGHT INTO HEALD STREET, PROCEED STRAIGHT INTO DAVEYTON ROAD, TURN RIGHT INTO NEW MODDER ROAD, TURN RIGHT INTO AMPHILL AVENUE DROP OFF AND LOAD ALONG THE ROUTE, PROCEED STRAIGHT INTO KIMBOLTON ROAD DROP OFF ANHD LOAD ALONG THE ROUTE, PROCEED STRAIGHT INTO LIVERPOOL ROAD, TURN RIGHT INTO LUTON ROAD DROP OFF AND LOAD ALONG THE ROUTE, PROCEED STRAIGHT AND TURN LEFT INTO BIRMINGHAM ROAD DROP OFF AND LOAD ALONG THE ROUTE, PROCEED STRAIGHT AND TURN LEFT INTO BIRMINGHAM ROAD DROP OFF AND LOAD ALONG THE ROUTE ORDER STRAIGHT INTO RAFRIC CIRCLE CORNER OF LIVERPOOL, BIRMINGHSAM AND READING STREET DROP OFF AND LOAD AND RETRUN BACK SAME ROUTE TO SEYISO & EISELEN TEMPORARY ALLOCATED TAXI RANK. ORIGIN & DESTINATION VISA VERSA???????
- 7.1.1.1 LAKESIDE TAXI RANK (Lake Side Mall) (Origin), SEYISO & EISELEN STREET TEMPORARY ALLOCATED TAXI RANK (DAVEYTON) (Destination) - GPEMMBTA0103A5(1000P21000P800051272)FROM TEMPORARY ALLOCATED TAXI RANK NEXT TO LAKESIDE MALL IN BENONI LOAD,TURN RIGHT INTO VOORTREKKER STREET,PROCEED STRAIGHT AND JOIN 7TH STREET,TURN RIGHT INTO 5TH STREET,TURN LEFT INTO 2ND STREET DROP OFF AND LOAD,TURN RIGHT INTO ELEVENTH STREET DROP OFF AND LOAD,TURN LEFT INTO PRETORIA ROAD DROP OFF AND LOAD,TURN RIGHT INTO SPRINGS ROAD R51 DROP OFF AND LOAD,TURN RIGHT INTO CONCOURT STREET/SENTRAST STREET DROP OFF AND LOAD,TURN LEFT INTO TOTIUS STREET DROP OFF AND LOAD,TURN RIGHT AND JOIN SPRINGS ROAD DROP OFFAND LOAD,TURN RIGHT INTO KINGSWAY ROAD DROP OFF AND LOAD,TURN LEFT INTO HEALD STREET, DROP OFF AND LOAD AND PROCEED STRAIGHT INTO VARIOUS ALTERNATIVES,DROP OFF AND LOAD AND RETURN BACK TO LAKESIDE TAXI RANK.
- 7.1.1.1 LAKESIDE TAXI RANK (Lake Side Mall) (Origin), SEYISO & EISELEN STREET TEMPORARY ALLOCATED TAXI RANK (DAVEYTON) (Destination) - GPEMMBTA0103A4(1000P21000P800051271)FROM TEMPORARY ALLOCATED TAXI RANK NEXT TO LAKESIDE MALL LOAD, TURN LEFT INTO VOORTREKKER STREET, TURN LEFT INTO KEMPSTON STREET, TURN RIGHT INTO WILLSTEAD STREET, TURN LEFT INTO PRINCESS STREET, PROCEED STRAIGHT AND JOIN NEW MODDE ROAD, TURN LEFT INTO DAVEYTON ROAD, PROCEED STRAIGHT INTO HEALD STREET DROP OFF AND LOAD, PROCEED STRAIGHT AND JOIN EISELEN STREET, TURN LEFT INTO MOCKE STREET DROP OFF AND LOAD, PROCEED STRAIGHT AND TURN LEFT INTO EISELEN STREET, PROCEED STRAIGHT INTO SEYISO AND EISELEN TEMPORARY ALLOCATED TAXI RANK DROP OFF AND LOAD, AND RETURN BACK SAME ROUTE TO LAKESIDE TAXI RANK.
- 7.1.1.2 LAKESIDE TAXI RANK (Lake Side Mall) (Origin), SEYISO & EISELEN STREET TEMPORARY ALLOCATED TAXI RANK (DAVEYTON) (Destination) - GPEMMBTA0103A3(1000P21000P800051269)FROM TEMPORARY ALLOCATED TAXI RANK NEXT TO LAKESIDE MALL IN BENONI LOAD,TURN LEFT INTO VOORTREKKER STREET,TURN LEFT INTO KEMPSTON STREET,TURN RIGHT INTO WILLSTEAD STREET,TURN LEFT INTO PRINCESS STREET,PROCEED STRAIGHT AND JOIN NEW MODDER ROAD,TURN LEFT INTO DAVEYTON ROAD,PROCEED STRAIGHT INTO HEALD STREET DROP OFF AND LOAD,TURN LEFT INTO NGOMANI STREET DROP OFF AND LOAD,TUN RIGHT INTO SIGALO STREET DROP OFF AND LOAD,TURN RIGHT INTI GIJA STREET DROP-OFF AND LOAD,PROCEED STRAIGHT INTO HLAKWANE STREET DROP OFF AND LOAD,PROCEED STRAIGHT AND TURN LEFT INTO TUTON STREET DROP-OFF AND LOAD,PROCEED STRAIGHT AND TURN LEFT INTO TUTON STREET DROP-OFF AND LOAD,PROCEED STRAIGHT INTO EISELEN DROP OFF AND LOAD,PROCEED STRAIGHT INTO SEYISO AND EISELEN STREET TEMPORARY ALLCATED TAXI RANK DROP OFF AND LOAD AND RETURN BACK SAME ROUTE TO LAKESIDE MALL TAXI RANK(BENONI).
- 7.1.1.2 LAKESIDE TAXI RANK (Lake Side Mall) (Origin), SEYISO & EISELEN STREET TEMPORARY ALLOCATED TAXI RANK (DAVEYTON) (Destination) - GPEMMBTA0103A2(1000P21000P800051268)FROM TEMPORARY ALLOCATED TAXI RANK NEXT TO LAKESIDE MALL IN BENONI LOAD, TURN LEFT INTO VOORTREKKER STREET, TURN LEFT INTO KEMPSTON STREET, TURN RIGHT INTO WILLSTEAD STREET, TURN LEFT INTO PRINCESS STREET, PROCEED STRAIGHT AND JOIN NEW MODDER ROAD, TURN LEFT INTO DAVEYTON ROAD, PROCEED STRAIGHT INTO HEALD STREET DROP OFF AND LOAD, PROCEED STRAIGHT INTO MATHEWSON STREET DROP OFF AND LOAD, TURN LEFT INTO PHASWANA STREET DROP OFF AND LOAD, PROCEED STRAIGHT AND TURN RIGHT INTO SEHOKO STREET DROP OFF AND LOAD, PROCEED STRAIGHT INTO THONGA STREET, DROP OFF AND LOAD, PROCEED STRAIGHT INTO RHAMZA STREET DROP OFF AND LOAD, PROCEED STRAIGHT AND TURN RIGHT INTO GUMEDE STREET DROP- OFF AND LOAD, TURN LEFT INTO MOCKE STREET DROP OFF AND LOAD, TURN LEFT INTO FISELEN STREET DROP- OFF AND LOAD, TURN LEFT INTO SEHOKO STREET DROP. OFF AND LOAD, TURN STREET DROP OFF AND LOAD, PROCEED STRAIGHT INTO EISELEN STREET TEMPORARY ALLOCATED TAXI RANK DROP OFF AND LOAD AND RETURN BACK SAME ROUTE TO LAKESIDE MALL TAXI RANK(BENONI).
- 7.1.1.2 LAKESIDE TAXI RANK (Lake Side Mall) (Origin), SEYISO & EISELEN STREET TEMPORARY ALLOCATED TAXI RANK (DAVEYTON) (Destination) - GPEMMBTA0103A1(1000P21000P800051265)FROM TEMPORARY ALLOCATED TAXI RANK NEXT TO LAKESIDE MALL IN BENONI LOAD,TURN LEFT INTO VOORTREKKER STREET,TURN LEFT INTO KEMPSTON STREET,TURN RIGHT INTO WILLSTEAD STREET,TURN LEFT INTO PRINCESS STREET,PROCEED STRAIGHT AND JOIN NEW MODDER ROAD,TURN LEFT INTO DAVEYTON ROAD,PROCEED STRAIGHT INTO HEALD STREET DROP OFF AND LOAD ,PROCEED STRAIGHT INTO MATHEWSON STREET DROP OFF AND LOAD,PROCEED STRAIGHT INTO BRITS STREET DROP OFF AND LOAD,U-TURN AT

MATHEWSON STREET, TURN LEFT INTO SEHOKO STREET DROP OFF AND LOAD, PROCEED STRAIGHT INTO THONGA STREET DROP OFF AND LOAD, TURN LEFT INTO DUNGENI STREET DROP OFF AND LOAD, U-TURN AT DUNGENI STREET, INTO EISELEN STREET TEMPORARY ALLOCATED TAXI RANK DROP OFF AND LOAD AND RETURN BACK SAME ROUTE TO LAKESIDE TAXI RANK.

- 7.1.1.2 BENONI STATION TAXI RANK (Origin), OAKMORE STATION TAXI RANK (Destination) -GPEMMBTA0129(1000P81000OS00051007)FROM BENONI STATION TAXI RANK LOAD, TURN LEFT INTO LURTON ROAD, TURN LEFT INTO LIVERPOOL ROAD, TURN RIGHT INTO HARPUR AVENUE, TURN LEFT INTO BUNYAN STREET, PROCEED STRAIGHT INTO GREAT NORTH ROAD, TURN RIGHT INTO HIGH ROAD, PROCEED STRAIGHT INTO R23, TURN RIGHT INTO WORTHS STREET, TURN LEFT INTO OAKMORE STATION TAXI RANK DROP OFF AND LOAD AND RETURN BACK SAME ROUTE TO BENONI STATION TAXI RANK.
- 7.1.1.2 BENONI STATION TAXI RANK (Origin), KEMPTON PARK STATION TAXI RANK (Destination) -GPEMMBTA0128(1000J41000P800051006)FROM BENONI STATION TAXI RANK LOAD, TURN LEFT INTO LURTON ROAD, TURN LEFT INTO LIVERPOOL ROAD, TURN RIGHT INTO HAPUR AVENUE, TURN LEFT INTO BUNYAN STREET , PROCEED STRAIGHT INTO GREAT NORTH ROAD, POMONA M32, TURN LEFT INTO ALBERTROSS ROAD, TURN RIGHT INTO LANGHOVEN STREET, TURN LEFT INTO CENTRAL AVENUE, TURN LEFT INTO PRETORIA ROAD, TURN RIGHT INTO KEPMTON PARK STATION TAXI RANK DROP OFF AND LOAD AND RETURN BACK SAME ROUTE TO BENONI STATION TAXI RANK.
- 7.1.1.2 DAVEYTON MAIN TAXI RANK (Origin), APEX-INDUSTRIES TAXI RANK (Destination) -GPEMMBTA0130(1000J11000P500051009)FROM DAVEYTON TAXI RANK LOAD, TURN RIGHT INTO EISELEN STREET, PROCEED STRAIGHT INTO HEALD STREET, PROCEED STRAIGHT INTO DAVEYTON ROAD, TURN LEFT INTO MAIN REEF ROAD, TURN RIGHT INTO APEX ROAD DROP OFF AND LOAD, TURN LEFT INTO DE TROIT ROAD, TURN RIGHT INTO APEX STREET, IN APEX INDUSTRIES DROP OFF AND LOAD AND RETURN BACK SAME ROUTE TO DAVEYTON TAXI RANK.
- 7.1.1.2 BENONI STATION TAXI RANK (Origin), BARCELONA TAXI RANK (Destination) -GPEMMBTA0127(1000P81000PM10051005)FROM BENONI STATION TAXI RANK LOAD, TURN LEFT INTO LURTON ROAD, TURN LEFT INTO LIVERPOOL ROAD, TURN RIGHT INTO HAPUR AVENUE, TURN LEFT INTO BUNYAN STREET, TURN RIGHT INTO N12, OFF-RAMP AND TURN LEFT INTO PUTFONTEIN ROAD DROP OFF AND LOAD, TURN LEFT INTO R51 DROP OFF AND LOAD, PROCEED STRAIGHT INTO DURANT ROAD DROP OFF AND LOAD, PROCEED STRAIGHT INTO MORGAN TEBATABA ROAD DROP OFF AND LOAD, PROCEED STRAIGHT INTO BARCELONA TAXI RANK DROP OFF AND LOAD AND RETURN BACK SAME ROUTE TO BENONI STATION TAXI RANK,
- 7.1.1.2 LAS VEGAS TAXI RANK (ETWATWA) (Origin), ATLASVILLE TAXI RANK (Destination) -GPEMMBTA0126(1000PE1205LI00051004)FROM LASVEGAS TAXI RANK(ETWATWA) LOAD,TURN LEFT INTO EISELEN STREET,TURN RIGHT INTO MADIKIZELA STREET,TURN RIGHT INTO HOLLFONTEIN ROAD,TURN RIGHT INTO N12,OFF RAMP AND TURN RIGHT INTO ATLAS ROAD DROP OFF AND LOAD,TURN RIGHT INTO FINCH ROAD,TURN LEFT INTO FINCH ROAD DROP OFF AND LOAD AND RETURN BACK SAME ROUTE TO ETWATWA TAXI RANK (ETWATWA).
- 7.1.1.2 DAVEYTON CENTRAL TAXI RANK (Origin), ATLASVILLE TAXI RANK (Destination) -GPEMMBTA0125(1000P81205LI00051002)FROM DAVEYTON CENTRAL TAXI RANK LOAD,PROCEED STRAIGHT INTO TURTON STREET,PROCEED STRAIGHT AND JOIN LURRIE ROAD,TURN LEFT INTO KERK STREET,TURN LEFT INTO R51 PAUL KRUGER ROAD,DROP OFF AND LOAD,TURN RIGHT INTO BEDFONTEIN ROAD DROP OFF AND LOAD,TURN RIGHT INTO N12,OFF RAMP AND TURN RIGHT INTO ATLAS ROAD DROP OFF AND LOAD ALONG THE ROUTE,TURN RIGHT INTO FINCH ROAD,TURN LEFT INTO ATLAS TAXI RANK DROP OFF AND LOAD AND RETURN BACK SAME ROUTE TO DAVEYTON CENTRAL TAXI RANK.
- 7.1.1.2 LAS VEGAS TAXI RANK (ETWATWA) (Origin), SPRINGS STATION MAIN TAXI RANK (Destination) -GPEMMBTA0124(1000PE1000OS00051000)FROM LASVEGAS TAXI RANK (ETHWATHWA) LOAD,TURN LEFT INTO EISELEN STREET,TURN RIGHT INTO R555, PROCEED STRAIGHT INTO PANSY STREET,PROCEED STRAIGHT INTO MAIN WELGEDACHT DROP OFF AND LOAD,TURN LEFT INTO R29 SPRINGS ROAD DROP OFF AND LOAD,TURN RIGHT INTO SECOND STREET DROP OFF AND LOAD,PROCEED STRAIGHT INTO SPRINGS STATION TAXI RANK DROP OFF AND LOAD AND RETURN BACK SAME ROUTE TO LASVEGAS TAXI RANK(ETHWATHWA).
- 7.1.1.3 BENONI STATION TAXI RANK (Origin), OAKMOOR A (OAKMOOR STATION) (Destination) -GPEMMBTA0121(1000P11000J000050997)FROM BENONI STATION TAXI RANK LOAD,TURN LEFT INTO LURTON ROAD,TURN LEFT INTO LIVERPOOL ROAD, TURN RIGHT INTO HARPUR AVENUE,TURN LEFT INTO BUNYAN STREET, PROCEED STRAIGHT INTO GREAT NORTH ROAD,TURN RIGHT INTO HIGH ROAD,PROCEED STRAIGHT INTO R23,TURN RIGHT INTO WORTHS STREET,TURN LEFT INTO OAKMORE STATION TAXI RANK DROP OFF AND LOAD AND RETURN BACK SAME ROUTE TO BENONI STATION TAXI RANK.
- 7.1.1.3 DUNSWART STATION TAXI RANK (Origin), ATLAS TAXI RANK (Destination) -GPEMMBTA0123(1000P81000J400050998)FROM DUNSWART STATION TAXI RANK LOAD, TURN LEFT INTO

COMMISIONER STREET, TURN RIGHT INTO MAIN REEF ROAD, TURN LEFT INTO EDWARD STREET DROP OFF AND LOAD, TURN RIGHT INTO SUNNYSIDE STREET DROP OFF AND LOAD, TURN RIGHT INTO LAKEFIELD ROAD DROP OFF AND LOAD, PROCEED STRAIGHT INTO MAIN REEF ROAD DROP OFF AND LOAD , TURN LEFT INTO FUELED STREET DROP OFF AND LOAD, PROCEED STRAIGHT INTO MERCURY STREET DROP OFF AND LOAD, PROCEED STRAIGHT INTO ATLAS TAXI RANK DROP OFF AND LOAD AND RETURN BACK SAME ROUTE TO DUNSWART STATION TAXI RANK.

- 7.1.1.3 DAVEYTON MAIN TAXI RANK (Origin), MAMELODI DENNEBOOM TAXI RANK (Destination) -GPEMMBTA0136(1000P81000PM10051299)FROM DAVEYTON MAIN TAXI RANK LOAD, TURN LEFT INTO EISELEN STREET, TURN LEFT INTO TURTON STREET PROCEED STRAIGHT AND JOIN LURRIE ROAD, TURN RIGHT INTO KERK STREET, TURN LEFT INTO GELDENHUIS ROAD, TURN RIGHT INTO R25 BAPSFONTEIN ROAD, TURN LEFT INTO WAPADRAND LYNWOOD ROAD, PROCEED STRAIGHT INTO SIMON VERMOOD ROAD, TURN RIGHT INTO WATLOO ROAD TURN RIGHT INTO TSAMAYA ROAD, TURN RIGHT INTO MAMELODI DENNEBOOM TAXI RANK DROP 0FF AND LOAD AND RETURN BACK SAME TO DAVEYTON MAIN TAXI RANK.
- 7.1.1.3 ETWATWA WEST TAXI RANK (Origin), BENONI TRAFFIC CIRCLE CORNER OF LIVERPOOL, BIRNMINGHAM & READING STREET (Destination) GPEMMBTA0116A2(1001JI1000XP00051289)FROM BARCELONA TAXI RANK LOAD,PROCEED STRAIGHT INTO ETWATWA WEST TAXI RANK LOAD,PROCEED STRAIGHT INTO KOPIE MOTEBANG AVENUE,TURN RIGHT INTO HOLLFONTEIN ROAD,TURN RIGHT INTO N12,OFF RAMP INTO SNAKE ROAD,TURN RIGHT INTO NEW MODDER ROAD,PROCEED STRAIGHT AND JOIN AMPHILL ROAD DROP OFF AND LOAD, TURN LEFT INTO KIMBOLTON ROAD DROP OFF AND LOAD,PROCEED STRAIGHT AND JOIN LIVERPOOL ROAD,TURN RIGHT INTO LURTON ROAD DROP OFF AND LOAD,TURN LEFT INTO BIRMINGHAM ROAD DROP OFF AND LOAD,PROCEED STRAIGHT INTO BIRMINGHAM ROAD DROP OFF AND LOAD,PROCEED STRAIGHT INTO TRAFFIC CIRCLE AT BIRMINGHAM,LIVERPOOL AND READING STREET DROP OFF AND LOAD AND RETURN BACK SAME ROUTE TO ETWATWA WEST TAXI RANK.
- 7.1.1.3 LAS VEGAS TAXI RANK (ETWATWA) (Origin), ATLAS TAXI RANK (Destination) -GPEMMBTA0135(1000PE1205LI00051298)FROM LASVEGAS TAXI RANK(ETWATWA) LOAD, TURN LEFT INTO EISELEN STREET, TURN RIGHT INTO MADIKIZELA STREET, TURN RIGHT INTO HOLLFONTEIN ROAD, TURN RIGHT INTO N12, OFF RAMP AND TURN RIGHT INTO ATLAS ROAD DROP OFF AND LOAD, TURN RIGHT INTO FINCH ROAD, TURN LEFT INTO FINCH ROADAT ATLAS TAXI RANK DROP OFF AND LOAD AND RETURN BACK SAME ROUTE TO LASVEGAS TAXI RANK(ETWATWA).
- 7.1.1.3 ETWATWA WEST TAXI RANK (Origin), BENONI TRAFFIC CIRCLE CORNER OF LIVERPOOL, BIRNMINGHAM & READING STREET (Destination) GPEMMBTA0116A1(1001JI1000XP00051288)FROM BARCELONA TAXI RANK LOAD,PROCEED STRAIGHT INTO ETWATWA WEST TAXI RANK LOAD,PROCEED STRAIGHT INTO KOPIE MOTEBANG AVENUE,TURN RIGHT INTO HOLLFONTEIN ROAD,TURN RIGHT INTO N12,OFF RAMP INTO TOM JONES,TURN RIGHT INTO HARPUR STREET DROP OFF AND LOAD,TURN LEFT INTO LIVERPOOL STREET DROP OFF AND LOAD ,TURN LEFT INTO BIRMINGHAM ROAD DROP OFF AND LOAD,PROCEED STRAIGHT INTO BIRMINGHAM ROAD DROP OFF AND LOAD,PROCEED STRAIGHT INTO AND READING STREET DROP OFF AND LOAD AND RETURN BACK SAME ROUTE TO ETWATWA WEST TAXI RANK.
- 7.1.1.3 LAKESIDE TAXI RANK (Lake Side Mall) (Origin), FOURWAY STOP BP GARAGE TEMPORARY ALLOCATED TAXI RANK (BAPSFONTEIN) (Destination) - GPEMMBTA0110(1000P21000P800051282)FROM BENONI LAKESIDE TAXI RANK LOAD, TURN RIGHT INTO VOORTREKKER STREET, PROCEED AND JOIN SEVENTH STREET, TURN RIGHT INTO FIFTH STREET, TURN LEFT INTO PRETORIA ROAD, PROCEED STRAIGHT INTO BAPSFONTEIN FOURWAY STOP BP GARAGE TEMPORARY ALLOCATED TAXI RANK DROP OFF AND LOAD AND RETURN BACK SAME ROUTE TO BENONI LAKESIDE TAXI RANK.
- 7.1.1.3 LAKESIDE TAXI RANK (Lake Side Mall) (Origin), NORTHMEAD TAXI RANK (Destination) -GPEMMBTA0109(1000P21000J400051281)FROM BENONI LAKESIDE TAXI RANK LOAD, PROCEED STRAIGHT INTO KEMPSTON STREET, TURN RIGHT INTO VOORTREKKER STREET, PROCEED STRAIGHT AND JOIN SEVENTH STREET, TURN RIGHT INTO WEBB STREET, PROCEED STRAIGHT AND JOIN HANNEKOM STREET, TURN LEFT INTO OAK STREET, PROCEED STRAIGHT AND JOIN BENONI ROAD, TURN RIGHT INTO QUEENSBERRY STREET DROP OFF AND LOAD, TURN LEFT AND TURN RIGHT INTO HIGH ROAD, PROCEED STRAIGHT INTO GREAT NORTH ROAD DROP OFF AND LOAD, TURN RIGHT INTO BAILEY STREET DROP OFF AND LOAD, PROCEED STRAIGHT INTO STOCKROSS STREET, PROCEED STRAIGHT INTO SOUTHY STREET DROP OFF AND LOAD, PROCEED STRAIGHT INTO MAIN ROAD, PROCEED STRAIGHT INTO NORTHMEAD TAXI RANK DROP OFF AND LOAD AND RETURN BACK SAME ROUTE BACK TO BENONI LAKESIDE TAXI RANK.
- 7.1.1.3 DAVEYTON CENTRAL TAXI RANK (Origin), FARAMEYER HOSPITAL ROAD TAXI RANK (Destination) -GPEMMBTA0108(1000P81000KP00051280)FROM DAVEYTON CENTRAL TAXI RANK LOAD,PROCEED STRAIGHT INTO TURTON STREET,PROCEED STRAIGHT AND JOIN LURRIE ROAD,TURN LEFT INTO KERK STREET,PROCEED STRAIGHT INTO KINGSWAY ROAD, TURN RIGHT INTO PUTFONTEIN, PROCEED STRAIGHT INTO N12,TURN LEFT INTO TOM JONES STREET,TURN RIGHT INTO GREAT NORTH ROAD,TURN LEFT INTO MAIN ROAD,TURN RIGHT INTO BAILEY ROAD,PROCEED STRAIGHT AND JOIN MERCURY STREET,TURN RIGHT INTO SOUTHY STREET,PROCEED STRAIGHT INTO KEI STREET,PROCEED STRAIGHT INTO HOSPITAL ROAD TURN LEFT INTO HOSPITAL TAXI RANK DROP OFF AND LOAD AND RETURN BACK SAME ROUTE TO

DAVEYTON CENTRAL TAXI RANK.

- 7.1.1.3 ETWATWA EAST LASVEGAS TAXI RANK (Origin), DUNSWART STATION TAXI RANK (Destination) -GPEMMBTA0107(1001JI1000J200051278)FROM ETWATWA EAST LASVEGAS TAXI RANK LOAD,PROCEED STRAIGHT INTO EISELEN STREET,TURN RIGHT INTO MADIKIZELA STREET ,PROCEED STRAIGHT AND TURN RIGHT INTO HOLLFONTEIN ROAD,TURN RIGHT INTO N12,OFF RAMP INTO ATLAS ROAD,TURN RIGHT INTO COMMISIONER STREET,PROCEED STRAIGHT INTO DUNSWARD STATION TAXI RANK DROP OFF AND LOAD AND RETURN BACK SAME ROUTE TO THWATHWA EAST LASVEGAS TAXI RANK.
- 7.1.1.4 ETWATWA WEST TAXI RANK (Origin), DUNSWART STATION TAXI RANK (Destination) -GPEMMBTA0107A1(1001JI1000J300051279)FROM BARCELONA TAXI RANK LOAD,PROCEED STRAIGHT INTO TWATWA WEST TAXI RANK LOAD,PROCEED STRAIGHT INTO KOPIE MOTEBANG AVENUE,TURN RIGHT INTO HOLLFONTEIN ROAD,TURN RIGHT INTO N12,OFF RAMP INTO ATLAS ROAD, TURN RIGHT INTO COMMISIONER STREET,PROCEED STRAIGHT INTO DUNSWARD STATION TAXI RANK DROP OFF AND LOAD AND RETURN BACK SAME ROUTE TO TWATWA WEST TAXI RANK.
- 7.1.1.4 ETWATWA EAST LASVEGAS TAXI RANK (Origin), HOSPITAL ROAD TAXI RANK (NORTHMEAD) (Destination) -GPEMMBTA0106(1001JI1000KP00051276)FROM ETWATWA EAST LASVEGAS TAXI RANK LOAD,PROCEED STRAIGHT INTO EISELEN STREET, TURN RIGHT INTO MADIKIZELA STREET,TURN RIGHT INTO HOLLFONTEIN ROAD TURN RIGHT INTO N12,OFF RAMP INTO SNAKE ROAD,TURN RIGHT INTO PRETORIA ROAD,TURN LEFT INTO 11TH STREET,TURN RIGHT INTO O'LLERYMEIL STREET DROP- OFF AND LOAD,PROCEED STRAIGHT INTO STOCKROS STREET,DROP OFF AND LOAD,PROCEED STRAIGHT INTO HANNEKOM STREET DROP OFF AND LOAD ALONG THE ROUTE,PROCEED STRAIGHT INTO OAKS STREET DROP OFF AND LOAD ALONG THE ROUTE,PROCEED STRAIGHT INTO GREAT NORTH ROAD DROP OFF ALONG THE ROUTE,PROCEED STRAIGHT INTO HOSPITAL ROAD DROP OFF,PROCEED STRAIGHT INTO WEBB STREET DROP OFF,PROCEED STRAIGHT INTO HOSPITAL ROAD TAXI RANK DROP OFF AND LOAD AND RETURN BACK SAME ROUTE TO ETWATWA EAST LASVEGAS TAXI RANK.
- 7.1.1.4 ETWATWA WEST TAXI RANK (Origin), HOSPITAL ROAD TAXI RANK (NORTHMEAD) (Destination) -GPEMMBTA0106A1(1001JI1000KP00051277)FROM BARCELONA TAXI RANK LOAD,PROCEED STRAIGHT INTO ETWATWA WEST TAXI RANK LOAD,PROCEED STRAIGHT INTO KOPIE MOTEBANG AVENUE,TURN RIGHT INTO HOLLFONTEIN ROAD,TURN RIGHT INTO N12,OFF RAMP INTO SNAKE ROAD,TURN RIGHT INTO PRETORIA ROAD,TURN LEFT INTO 11TH STREET,TURN RIGHT INTO O'LLERYMEIL STREET DROP- OFF AND LOAD,PROCEED STRAIGHT INTO STOCKROS STREET,DROP OFF AND LOAD,PROCEED STRAIGHT INTO HANNEKOM STREET DROP OFF AND LOAD ALONG THE ROUTE,PROCEED STRAIGHT INTO OKS STREET DROP OFF AND LOAD ALONG THE ROUTE,PROCEED STRAIGHT INTO OFF ALONG THE ROUTE,PROCEED STRAIGHT INTO HOSPITAL ROAD DROP OFF,PROCEED STRAIGHT INTO WEBB STREET DROP OFF,PROCEED STRAIGHT INTO HOSPITAL ROAD TAXI RANK DROP OFF AND LOAD AND RETURN BACK SAME ROUTE TO ETWATWA WEST TAXI RANK.
- 7.1.1.4 BENONI STATION TAXI RANK (Origin), Kwamhlanga (Kwamahlanga) (Destination) -GPEMM(BTALD)0101(1000P18201D610198778)FROM BENONI STATION TAXI RANK LOAD, PROCEED STRAIGHT INTO LUTON ROAD, TURN LEFT INTO LIVERPOOL ROAD, TURN RIGHT INTO HARPUR AVENUE, TURN RIGHT INTO VOORTREKKER STREET, TURN LEFT INTO RANGEVIEW ROAD, PROCEED STRAIGHT AND JOIN SNAKE ROAD, PROCEED STRAIGHT AND JOIN PRETORIA ROAD, PROCEED STRAIGHT AND JOIN SNAKE ROAD, TURN LEFT INTO ROBE STRAIGHT AND JOIN PRETORIA ROAD, PROCEED STRAIGHT AND JOIN R25, BAPSFONTEIN ROAD, TURN LEFT INTO R568, PROCEED STRAIGHT INTO EKANGALA DROP OFF ALONG THE ROUTE, PROCEED STRAIGHT INTO KWAMHLANGA DROP OFF ALONG THE ROUTE, PROCEED STRAIGHT AND TURN RIGHT INTO KWA MHLANGA TAXI RANK DROP OFF AND LOAD AND RETURN BACK SAME ROUTE TO BENONI STATION TAXI RANK.
- 7.1.1.4 BENONI STATION TAXI RANK (Origin), Polokwane Indian Centre Taxi rank (Destination) -GPEMM(BTA-LD)0137(1000P150023G10198710)BENONI STATION TAXI RANK TO POLOKWANE TAXI RANK FROM BENONI STATION TAXI RANK LOAD,TURN RIGHT INTO LUTON ROAD,TURN LEFT INTO LIVERPOOL STREET,TURN RIGHT INTO HARPUR STREET,TURN LEFT INTO BUNYAN STREET,PROCEED STRAIGHT AND JOIN GREAT NORTH,TURN RIGHT INTO HIGH ROAD,PROCEED STRAIGHT AND JOIN R23,TURN RIGHT INTO R21,OFF RAMP INTO NI NORTH,TURN LEFT INTO R101,PROCEED STRAIGHT AND PASS NABOOMSPRUIT,POTGIETERRUS,PROCEED STRAIGHT WITH R101, PROCEED STRAIGHT INTO POLOKWANE TOWNLANDS,TURN RIGHT INTO POLOKWANE TAXI RANK DROP OFF AND LOAD AND RETURN BACK SAME ROUTE TO BENONI STATION TAXI RANK.
- 7.1.1.4 Benoni Taxi Rank (Origin), Leporogong(Lebowakgomo) (Lepelle-Nkumpi Rural) (Destination) -GPEMM(BTALD)0138B(1000XP520ALB10198777)FROM BENONI STATION TAXI RANK LOAD,ITURN LEFT INTO LUTON ROAD,TURN LEFT INTO LIVERPOOL ROAD, TURN RIGHT INTO HAPUR AVENUE,TURN LEFT INTO BUNYAN STREET,PROCEED STRAIGHT AND JOIN GREAT NORTH, TURN RIGHT INTO HIGH ROAD,TURN RIGHT INTO R21,OFF-RAMP AND TURN RIGHT INTO N1, OFF-RAMP AND TURN RIGHT INTO SETTLERS, PROCEED STRAIGHT AND PASS ROADTAN, ZEBEDIELA, GROOTHOEK, TURN RIGHT TO LEBOWA-KGOMO, HABAKUK CHIKOANE TAXI RANK DROP OFF AND LOAD AND RETURN BACK SAME ROUTE TO BENONI STATION TAXI RANK.

- 7.1.1.4 DAVEYTON CENTRAL TAXI RANK (Origin), ETWATWA EAST LASVEGAS TAXI RANK (Destination) -GPEMMBTA0158(1000P61001JI00051307)FROM DAVEYTON MAIN TAXI RANK LOAD, TURN LEFT INTO EISELEN STREET,TURN RIGHT INTO EISELEN STREET,TURN LEFT INTO KOPPIE MOTIBANG STREET DROP OFF AND LOAD,PROCEED STRAIGHT INTO LONDON CITY STREET DROP OFF AND LOAD,TURN LEFT INTO NGUNGUNYANE STREET DROP OFF AND LOD,TURN RIGHT ITO EMPILWENI STREET DROP OFF AND LOAD,PROCEED STRAIGHT INTO STATION STREET DROP OFF AND LOAD,TURN LEFT INTO EISELEN STREET DROP OFF AND LOAD,TURN LEFT INTO CHRIS HANI DRIVE DROP OFF AND LOAD, TURN RIGHT INTO MADIKIZELA ROAD DROP OFF AND LOAD,TURN RIGHT INTO GUINEA FOUL STREET DROP OFF AND LOAD,PROCEED STRAIGHT INTO MAIN STREET DROP OFF AND LOAD,TURN LEFT INTO EISELEN STREET DROP OFF AND LOAD TURN RIGHT INTO GUINEA FOUL STREET DROP OFF AND LOAD,PROCEED STRAIGHT INTO MAIN STREET DROP OFF AND LOAD,TURN LEFT INTO EISELEN STREET DROP OFF AND LOAD TURN RIGHT INTO ETWATWA EAST (LASVEGAS) TAXI RANK DROP OFF AND LOAD AND RETURN BACK SAME ROUTE TO DAVEYTON MAIN TAXI RANK.
- 7.1.1.4 DAVEYTON MAIN TAXI RANK (Origin), PRETORIA LONG DISTANCE TAX RANK (Destination) -GPEMMBTA0156(1000P81001FJ10051306)FROM DAVEYTON TAXI RANK LOAD,PROCEED STRAIGHT INTO EISELEN STREET,TURN LEFT INTO TURTON STREET,PROCEED STRAIGHT INTO LURRIE ROAD,TURN RIGHT INTO KERK STREET,TURN LEFT INTO GELDENHUIS STREET R32,PROCEED STRAIGHT INTO BIRCH ROAD,PROCEED STRAIGHT AND JOIN ELMA ROAD,PROCEED STRAIGHT AND JOIN THIRD STREET,TURN RIGHT INTO R23,TURN RIGHT INTO R21,PROCEED STRAIGHT INTO MANDELA DRIVE,TURN LEFT INTO BOSMAN STREET,PROCEED STRAIGHT INTO PRETORIA LONG DISTANCE TAXI RANK DROP OFF AND LOAD,AND RETURN BACK SAME ROUTE TO DAVEYTON TAXI RANK.
- 7.1.1.4 BARCELONA TAXI RANK (Origin), RYNFIELD TEMPORARY ALLOCATED TAXI RANK (Destination) -GPEMMBTA0155(1000PD1203E900051305)FROM BARCELONA TAXI RANK LOAD,PROCEED STRAIGHT INTO MORGAN MTEBATEBA ROAD,PROCEED STRAIGHT INTO DURANT ROAD, PROCEED STRAIGHT INTO SPRINGS ROAD DROP OFF AND LOAD,TURN LEFT INTO PRETORIA ROAD DROP OFF AND LOAD,PROCEED STRAIGHT INTO HASSIE PARK IN RYNFIELD DROP OFF AND LOAD AND RETURN BACK SAME ROUTE TO BARCELONA TAXI RANK.
- 7.1.1.4 MAHAMBA TAXI RANK (Origin), KINGSWAY TAXI RANK (Destination) -GPEMMBTA0154(1000BX1000P500051304)FROM APEX INDUSTRIAL TEMPORARY ALLOCATED TAXI RANK LOAD, PROCEED STRAIGHT INTO APEX STREET, TURN RIGHT INTO DE TROIT ROAD, PROCEED STRAIGHT INTO APEX ROAD, TURN LEFT INTO MAIN REEF ROAD, TURN RIGHT INTO R29, TURN LEFT INTO R51 DROP OFF AND LOAD, TURN LEFT INTO KINGSWAY TAXI RANK DROP OFF AND LOAD AND RETURN BACK SAME ROUTE TO APEX INDUSTRIAL TEMPORARY ALLOCATED TAXI RANK.,
- 7.1.1.5 ACTONVILLE CIRCLE TAXI RANK (Origin), KINGSWAY TAXI RANK (Destination) -GPEMMBTA0153(1000BW1000P500051303)FROM ACTONVILLE CIRCLE TAXI RANK LOAD,PROCEED STRAIGHT INTO READING ROAD,TURN LEFT INTO LANCASTER ROAD,TURN LEFT INTO R23,TURN RTGHT INTO MAIN REEF ROAD,TURN LOEFT INTO R29,TURN LEFT INTO R51, DROP OFF AND LOAD,TURN LEFT INTO KINGSWAY TAXI RANK DROP OFF AND LOAD AND RETURN BACK SAME ROUTE TO ACTONVILLE CIRCLE TAXI RANK.
- 7.1.1.5 DUNSWART STATION TAXI RANK (Origin), KINGSWAY TAXI RANK (Destination) -GPEMMBTA0151(1000J31000P500051302)FROM DUNSWART STATION TAXI RANK LOAD, TURN LEFT INTO LINCOLN STREET, TURN RIGHT INTO BENLEY STREET, TURN LEFT INTO READING ROAD, TURN LEFT INTO LANCASTER STREET, TURN LEFT INTO R23, TURN RIGHT INTO MAIN REEF ROAD, TURN LEFT INTO R29, TURN LEFT INTO R51, DROP OFF AND LOAD, TURN LEFT INTO KINGSWAY TAXI RANK DROP OFF LOAD AND RETURN BACK SAME ROUTE TO DUNSWART STATION TAXI RANK.
- 7.1.1.5 DAVEYTON MAIN TAXI RANK (Origin), SPRINGS STATION MAIN TAXI RANK (Destination) -GPEMMBTA0142(1000P81000OS00051301)FROM DAVEYTON STATION TAXI RANK LOAD,TURN RIGHT INTO EISELEN STREET, PROCEED STRAIGHT INTO HEALD ROAD,TURN RIGHT INTO KINGSWAY ROAD,TURN LEFT INTO R51 PAUL KRUGER ROAD,TURN LEFT INTO FOURTH AVENUE DROP OFF AND LOAD,TURN RIGHT INTO FIRST AVENUE DROP OFF AND LOAD,TURN LEFT INTO FIRST STREET DROP OFF AND LOAD,PROCEED STRAIGHT INTO SPRINGS STATION TAXI RANK DROP OFF AND LOAD AND RETURN BACK SAME ROUTE TO DAVEYTON MAIN TAXI RANK.
- 7.1.1.5 NORTHMEAD MALL TAXI RANK (Origin), DAVEYTON MAIN TAXI RANK (Destination) -GPEMMBTA0139(1000J41000P800051300)FROM NORTHMEAD MALL TAXI RANK LOAD, PROCEED STRAIGHT INTO SECOND STREET, TURN LEFT INTO FIFTH STREET, TURN RIGHT INTO SNAKE ROAD, TURN LEFT INTO N12, OFF-RAMP AND TURN LEFT INTO R51 PAUL KRUGER ROAD, TURN RIGHT INTO KINGSWAY ROAD, TURN LEFT INTO HEALD ROAD DROP OFF AND LOAD, TURN LEFT INTO PASWANE STREET DROP OFF AND LOAD, TURN LEFT INTO NGOMANE STREET DROP OFF AND LOAD, TURN RIGHT INTO SEHOKO STREET DROP OFF AND LOAD, PROCEED STRAIGHT INTO SIGALO STREET DROP OFF AND LOAD ALONG THE ROUTE, PROCEED STRAIGHT INTO TONGA STREET DROP OFF ALONG THE ROUTE , PROCEED STRAIGHT INTO RAMZA STREET DROP OFF AND LOAD ALONG THE ROUTE, PROCEED STRAIGHT INTO RAMZA STREET DROP OFF AND LOAD ALONG THE ROUTE, PROCEED STRAIGHT INTO RAMZA STREET DROP OFF AND LOAD ALONG THE ROUTE, PROCEED STRAIGHT INTO MOCKE STREET DROP OFF AND LOAD ALONG THE ROUTE, TURN RIGHT INTO GUMEDE STREETDROP OFF AND LOAD ALONG THE ROUTE, PROCEED STRAIGHT INTO TURTON STREET DROP OFF AND LOAD, PROCEED STRAIGHT INTO MOCKE STREET DROP ATA

OFF AND LOAD ALONG THE ROUTE, PROCEED STRAIGHT INTO EISELEN STREET DROP OFF AND LOAD, TURN RIGHT INTO SEYISO STREET DROP OFF AND LOAD, TURN RIGHT INTO MOLOKO STREET DROP OFF AND LOAD, TURN RIGHT INTO INAMA STREET DROP OFF AND LOAD, TURN LEFT INTO EISELEN STREET DROP OFF AND LOAD ALONG THE ROUTE, PROCEED STRAIGHT INTO DAVEYTON MAIN TAXI RANK DROP OFF AND LOAD AND RETURN BACK SAME ROUTE TO NORTHMEAD MALL TAXI RANK.

- 7.1.1.5 BENONI STATION TAXI RANK (Origin), Groblersdal (Groblersdal) (Destination) -GPEMM(BTALD)0169(1000P15201NM10198865)FROM BENONI STATION TAXI RANK LOAD, TURN LEFT INTO LUTON ROAD, TURN LEFT INTO LIVERPOOL ROAD, TURN RIGHT INTO HARPUR AVENUE, TURN RIGHT INTO VOORTREKKER STREET, TURN LEFT INTO R23, PROCEED STRAIGHT AND JOIN SNAKE ROAD, PROCEED STRAIGHT AND JOIN PRETORIA ROAD R25 (BAPSFONTEIN), PROCEED STRAIGHT AND PASS BRONKHORSPRUIT, PAS VERENA, PROCEED STRAIGHT AND PASS DENNILTON .TURNRIGHTITNO R25, PROCEED STRAIGHT AND JOIN VAN RIEBEECK STREET, TURN RIGHT INTO VOORTREKKER STREET, TURN LEFT INTO KLIP STREET INTO GROBLERSDAL TAXI RANK DROP OFF AND LOAD AND RETURN BACK SAME ROUTE TO BENONI STATION TAXI RANK.
- 7.1.1.5 DUNSWART STATION TAXI RANK (Origin), SIYABUSWA TAXI RANK (Destination) -GPEMM(BTALD)0166(1001JS10024O10198864)FROM DUNSWART STATION TAXI RANK LOAD, TURN LEFT COMMISSIONER STREET, TURN RIGHT INTO MAIN REEF ROAD PROCEED STRAIGHT AND JOIN PRINCESS AVENUE, PROCEED STRAIGHT AND JOIN NEW MODDER ROAD,TURN LEFT INTO SNAKE ROAD,PROCEED STRAIGHT AND JOIN PRETORIA ROAD, PROCEED STRAIGHT AND JOIN BAPSFONTAIN R25, TURN LEFT INTO EKANDUSTRIA R568,PROCEED STRAIGHT AND PASS KWA-MHLANGA, PROCEED STRAIGHT AND PASS VAALBANK TURN RIGHT INTO MAPHOHLA INTO SIYABUSWA TAXI RANK DROP OFF AND LOAD AND RETURN BACK SAME ROUTE TO DUNSWART STATION TAXI RANK.
- 7.1.1.5 BENONI STATION TAXI RANK (Origin), Piet Retief (Piet Retief) (Destination) -GPEMM(BTALD)0141(1000P18201I410198861)FROM BENONI STATION TAXI RANK LOAD, TURN LEFT INTO LUTON ROAD, TURN RIGHT INTO LIVERPOOL ROAD, TURN LEFT INTO LANCASTER ROAD,TURN LEFT INTO R23,TURN RIGHT INTO MAIN REEF ROAD, TURN RIGHT INTO R51,TURN LEFT INTO FOURTH STREET,TURN LEFT INTO R29,ERMELO ROAD,PROCEED STRAIGHT AND PASS BETHAL N17,PROCEED STRAIGHT INTO ERMELLO R29,PROCEED STRAIGHT AND TURN RIGHT INTO PIET RETIEF ,TURN RIGHT INTO VOORTREKKER STREET INTO PIET RETIEF TAXI RANK DROP OFF AND LOAD AND RETURN BACK SAME ROUTE TO BENONI STATION TAXI RANK.
- 7.1.1.5 DUNSWART STATION TAXI RANK (Origin), Dennilton (Greater Groblersdal Rural) (Destination) -GPEMM(BTALD)0145(1001JS5200UX10198863)FROM DUNSWART STATION TAXI RANK LOAD, TURN LEFT INTO COMMISIONER STREET,TURN RIGHT INTO MAIN REEF,PROCEED STRAIGHT INTO PRINCESS, PROCEED STRAIGHT AND JOIN NEW MODDER ROAD,TURN LEFT INTO SNAKE ROAD,INTO PRETORIA ROAD, PROCEED STRAIGHT INTO R25 (BAPSFONTEIN),PROCEED STRAIGHT AND PASS BRONKHORSTPRUIT,PROCEED STRAIGHT AND PASS VERENA DROP OFF ALONG THE ROUTE,PROCEED STRAIGHT INTO DENNILTON, TURN RIGHT INTO DENNILTON TAXI RANK DROP OFF AND LOAD AND RETURN SAME ROUTE TO DUNSWART STATION AXI RANK.
- 7.1.1.5 Daveyton Central (Daveyton Central) (Origin), Bushbuckridge (Bushbuckridge Rural) (Destination) -GPEMM(BTALD)0144(1000P8820AMP10198781)FROM DAVEYTON CBD TAXI RANK LOAD ,TURN RIGHT INTO EISELEN STREET,PROCEED STRAIGHT AND JOIN HEALD STREET, TURN RIGHT INTO KINGSWAY STREET, TURN LEFT INTO PAUL KRUGER ROAD R51, TURN LEFT INTO N12 WITBANK, PROCEED STRAIGHT AND JOIN N4,TURN LEFT INTO R40 WHITE RIVER,DROP OFF ALONG THE ROUTE,PROCEED STRAIGHT WITH R40 TO HAZYVIEW DROP OFF,PROCEED STRAIGHT INTO PAULIAN DRO OFF,PROCEED STRAIGHT WITH R40 TO BUSHBUCKRIDGE TAXI RANK DROP OFF AND LOAD AND RETURN BACK SAME ROUTE TO DAVEYTON CBD TAXI RANK.
- 7.1.1.5 BENONI STATION TAXI RANK (Origin), Jane Furse Taxi rank(Ngwaritsi) (Destination) -GPEMM(BTALD)0143(1000P15000ZM10198782)FROM BENONI STATION RAXI RANK LOAD TURN LEFT INOT LUTON ROAD TURN RIGHT INTO LIVERPOOL ROAD TURN LEFT IOHARPUR STREET TURN RIGHT INO VOORTREEKEER TURN LEFT IO SNAKE ROAD PROCEED STRAIGHT ADNJOIN PRETORIA ROAD PROCEED STRAIGHT INO BAPSFONTEIN R25 PROCEED STRAIGHT INTO BRONKHORSTSPRUIT PROCEES INO DENNILTON PROCEED STRAIGHT INO GROBLESDAL PROCEED INTO STRAIGHT INO MOTETEMA PROCEED STRAIGHT INO TEFELKOP PROCEED STRAIGHT INTO MOSTERLOOS PROCEED STRAIGHT INO VLEISBOOM (MALAITA) PROCEED STRAIGHT INO NEBO PROCEED STRAIGHT INO GLENCOWIE PROCEED STRAIGHT INTO JANE FURSE TAXI RANK DROP OFF AND LOAD AND RETURN BACK SME ROUTE TO BENONI STATION TAXI RANK. KRUGER ROAD R51 TURN LEFT INTO N12 WITBANK PROCEED STRAIGHT AND JOIN N4 TURN LEFT INTO R40 WHIT RIVER DROP OFF ALONG THE ROUTE PROCEED STRAIGHT WITH R40 TO RETURN BACK SAME 475

ROUTE TO DAVEYTON CBD TAXI RANK.

- 7.1.1.6 Daveyton Central (Daveyton Central) (Origin), Burgersfort Taxi Rank (Destination) -GPEMM(BTALD)0147(1000P85000ZA10198850)FROM DAVEYTON CBD TAXI RANK LOAD ,TURN RIGHT INTO EISELEN STREET,PROCEED STRAIGHT AND JOIN HEALD STREET, TURN RIGHT INTO KINGSWAY STREET, TURN LEFT INTO PAUL KRUGER ROAD R51, TURN LEFT INTO N12 WITBANK, PROCEED STRAIGHT AND JOIN N4,PROCEED STRAIGHT AND PASS TOLL GATE,TURN LEFT INTO VAN DYKSDRIFT,TURN RIGHT INTO HOSPITAL ROAD,PROCEED STRAIGHT INTO CHURCH STREET,TURN RIGHT INTO COWAN NTULI STREET,TURN LEFT INTO MEYER STREET,PROCEED STRAIGHT INTO R555,PROCEED STRAIGHT AND PASS STEELPOORT, TURN RIGHT INTO R555,TURN LEFT INTO BURGESFORT TAXI RANK DROP OFF AND LOAD AND RETURN BACK SAME ROUTE TO DAVEYTON CBD TAXI RANK.
- 7.1.1.6 Daveyton Central (Daveyton Central) (Origin), Umtata Main Rank (Destination) -GPEMM(BTALD)0120(1000P830014B10198779)FROM DAVEYTON CBD TAXI RANK LOAD, TURN RIGHT INTO EISELEN STREET, PROCEED STRAIGHT INTO HEALD STREET, TURN RIGHT INTO KINGSWAY ROAD, TURN LEFT INTO PAUL KRUGER ROAD R51, TURN RIGHT INTO N12, TURN LEFT INTO N1, TURN RIGHT INTO 12, PROCEED STRAIGHT AND PASS THE FOLLOWING TOWNS SASOL, KROONSTAD, VENTERSBURG, WYNBURG, BLOEMFONTEIN, RIEDERSBURG, SMITHFIELD, ROUXVILLE, PROCEED STRAIGHT INTO ALIWAL NORTH, DROP OFF, PROCEED STRAIGHT INTO JAMESTOWN DROP OFF, PROCEED STRAIGHT INTO DODRECHT DROP OFF, PROCEED STRAIGHT INTO INDWE DROP OFF, PROCEED STRAIGHT INTO ELLIOT DROP OFF, PROCEED STRAIGHT INTO CALA DROP OFF, PROCEED STRAIGHT INTO ENGCOBO, DROP OFF, PROCEED STRAIGHT INTO UMTATA EAGLES TEMPORARY ALLOCATED TAXI RANK, DROP OFF AND LOD AND RETURN BACK SAME ROUTE TO DAVEYTON CBD TAXI RANK.
- 7.1.1.6 Daveyton Central (Daveyton Central) (Origin), Umtata Main Rank (Destination) -GPEMM(BTALD)0120A1(1000P830014B10198780)FROM DAVEYTON CBD TAXI RANK LOAD, TURN RIGHT INTO EISELEN STREET, PROCEED STRAIGHT INTO HEADLD STREET, TURN RIGHT INTO KINGSWAY ROAD, TURN LEFT INTO PAUL KRUGER ROAD R51, TURN RIGHT INTO N12, PROCEED STRAIGHT AND PASS HEIDELBURG, VILLIERS, WARDEN, HARRY SMITH, ESCOURT, MOOI RIVER, HOWICK, OFF RAMP INTO R99, TURN RIGHT INTO PIETERMARITZBURG, PROCEED STRAIGHT AMND PASS THE FOLLWING TOWNS RICHMOND, IXOPO, DROP OFF, PROCEED STRAIGHT AINOT UM, ZIMKHULU TAXI RANK DROP OFF, PROCEED STRAIGHT INTO KOKSTAD, DROP OFF, PROCEED STRAIGHT INTO MOUNT AYLIFF, DROP OFF, PROCEED STRAIGHT INTO MOUNT FRERE, DROP OFF, PROCEED STRAIGHT INTO QUMBU DROP OFF, PROCEED STRAIGHT INTO TSOLO DROP OFF, PROCEED STRAIGHT AND TURN RIGHT INTO MADEIRA STREET INTO EAGLES STREET TEMPORARY ALLOCATED TAXI RANK AND RETUIRN BACK SAME ROUTE TO DAVEYTTON CBD TAXI RANK.
- 7.1.1.6 DAVEYTON CENTRAL TAXI RANK (Origin), KING WILLIAMSTOWN TAXI RANK (Destination) -GPEMM(BTALD)1121(1001JU10024Q00198871)FROM DAVEYTON CBD TAXI RANK LOAD,TURN RIGHT INTO EISELEN STREET, PROCEED STRAIGHT INTO HEADLD STREET,TURN RIGHT INTO KINGSWAY ROAD,TURN LEFT INTO PAUL KRUGER ROAD R51, TURN LEFT INTO N1, TURN RIGHT INTO 12, PROCEED STRAIGHT AND PASS THE FOLLOWING TOWNS :SASOL, KROONSTAD, VENTERSBURG,WYNBURG,BLOEMFONTEIN, RIEDERSBURG,SMITHFIELD,ROUXVILLE,PROCEED STRAIGHT INTO ALIWAL NORTH, DROP OFF,PROCEED STRAIGHT INTO JAMESTOWN DROP OFF,PROCEED STRAIGHT INTO QUEENSTOWN DROP OFF, PROCEED STRAIGHT INTO CATHCART DROP OFF,PROCEED STRAIGHT INTO STUTTERHEIM DROP OFF,PROCEED STRAIGHT AND TURN RIGHT INTO R46,PROCEED STRAIGHT INTO KING WILLIAM STOWN ,INTO KING WILLIAMSTOWN TAXI RANK DROP OFF AND LOAD AND RETURN BACK SAME ROUTE TO DAVEYTON CBD TAXI RANK .
- 7.1.1.6 DAVEYTON CENTRAL TAXI RANK (Origin), Ermelo (Ermelo) (Destination) -GPEMM(BTALD)0140(1001JU82026010198869)FROM DAVEYTON CBD TAXI RANK LOAD,TURN RIGHT INTO EISELEN STREET,PROCEED STRAIGHT AND JOIN HEALD STREET, TURN RIGHT KINGSWAY ROAD, TURN LEFT INTO PAUL KRUGER ROAD R51,TURN LEFT INTO FOURTH STREET, TURN LEFT INTO ERMELO ROAD R29 ,PROCEED STRAIGHT AND PASS BETHAL N17 ,PROCEED STRAIGHT AND TURN RIGHT INTO ERMELO TAXI RANK DROP OFF AND LOAD AND RETURN BACK SAME ROUTE TO DAVEYTON CBD TAXI RANK.
- 7.1.1.6 BENONI STATION TAXI RANK (Origin), Vryheid Taxi Rank (Destination) -GPEMM(BTALD)1133(1000P12001A410198868)BENONI STATION TAXI RANK VRYHEID TAXI RANK FROM BENONI STATION TAXI RANK LOAD, TURN RIGHT INTO LUTON ROAD, TURN RIGHT INTO LIVERPOOL STREET, TURN LEFT INTO LANCASTER ROAD, TURN RIGHT INTO R23 HEIDELBURG ROAD,TURN LEFT INTO N3, TURN LEFT INTO R23,PROCEED STRAIGHT INTO BALFOUR ROAD,PROCEED STRAIGHT INTO STANDERTON,TURN RIGHT INTO WALTER SISULU DRIVE,TURN LEFT INTO DR. NELSON MANDELA DRIVE,RETURN BACK TO R23,PROCEED STRAIGHT INTO DAN PIENAAR STREET IN VOLKRUST,TURN LEFT INTO JOUBERT STREET, TURN RIGHT INTO LAINGSNEK STREET,PROCEED STRAIGHT INTO N11,PROCEED STRAIGHT AND TURN RIGHT INTO ALLEN STREET IN NEW CASTLE,INTO NEWCASTLE TAXI RANK DROP OFF,TURN LEFT INTO ALLEN STREET, PROCEED STRAIGHT AND JOIN N11, PROCEED STRAIGHT AND TURN LEFT INTO R621,PROCEED STRAIGHT INTO KARREL LANDMAN STREET,TURN LEFT INTO VICTORIA STREET,INTO 476

DUNDEE TAXI RANK DROP OFF, PROCEED STRAIGHT INTO R34,PROCEED STRAIGHT AND PASS KNGSLEY,BLOODRIVER,PROCEED STRAIGHT INTO CHURH STREEET,TURNLEFT INTO VRYHEID TAXI RANK DROP OFF AND LOAD AND RETURN BACK SAME ROUTE TO BENONI STATION TAXI RANK.

7.1.1.6 DAVEYTON MAIN TAXI RANK (Origin), Graskop (Graskop) (Destination) -GPEMM(BTALD)0159(1001K08200XO10225148)FROM DAVEYTON TAXI RANK TO MATIBIDI TAXI RANK.

## FORWARD JOURNEY:

FROM DAVEYTON MAIN TAXI RANK, DAVEYTON, DISTRICT BENONI IN EKURHULENI METROPOLITAN MUNICIPALITY AT GAUTENG PROVINCE, PROCEED TO HEALD STREET, TURN LEFT INTO KINGSWAY AND CONTINUE WITH KINGSWAY TO THE R22 ON-RAMP. PROCEED ALONG THE R22 TO WITBANK WHERE THE R22 BECOMES THE N4. CONTINUE ON THE N4 VIA MIDDLEBURG TO BELFAST. AT BELFAST TURN ONTO THE R540 TO LYDENBURG AT LYDENBURG TURN ONTO THE R36 AND TRAVEL VIA OHRIGSTAD TO MOGABA WHERETHE VEHILCE WILL TURN ONTO R532 AND TRAVEL TO 96 MATIBIDI LOCATION, SITUATED ON ELANDSFONTEIN 435, DISTRUCT PLIGRIMS REST IN MPUMALANGA PROVINCE.

RETURN JOURNEY:

FROM 96 MATIBIDI LOCATION, SITUATED ON ELANDSFONTEIN 435 DISTRICT PILGRIMS REST, THE VEHICLE WILL TRAVEL ALONG R532 TO MOGABA AND THEN TURN ONTO THE R36 AND TRAVEL VIA OHRIGSTAD TO LYDENBURG AT LYDENBURG THE VEHICLE WILL TURN ONTO THE R540 AND TRAVEL TO BELFAST AT BELFAST CONTINUE ON THE N4 VIA MIDDLEBURG PROCEED ALONG N4 TO WITBANK WHERE THE N4 BECOMES THE R22 TAKE THE R22 OFF-RAMP AND TRAVEL TO KINGSWAY AND CONTINUE WITH KINGSWAY TURNING RIGHT INTO HEALD STREET AND PROCEED TO DAVEYTON MAIN TAXI RANK, DAVEYTON DISTRICT BENONI AT EKURHULENI METROPOLITAN MUNICIPALITY IN GAUTENG PROVINCE.

1) AOGPGP0125522 5	2 2) RL MOLOBELA 4912255834089	<ol> <li>PO BOX 27019, BENROSE, BENROSE, 2011 Bushbuck Transport Service</li> </ol>
<ol> <li>not available</li> <li>6)</li> </ol>	New OL	5) 1 x 15 (Seating) Gazette Number: EKU - New App 31 (10 Sep 2018)

7.1.) Proposed List of Routes

- 7.1.1.) Minibus taxi-type service
- 7.1.1.1. GERMISTON MAIN TAXI RANK (Origin), BUSHBUCK RIDGE TELKOM TAXI RANK\* (Destination) -GPEMM(BTS)0201(1001MM1001WY10056298)FROM GERMISTON TAXI RANK LOAD PROCEED STRAIGHT AND TURN LEFT INTO RAILWAY STREET, TURN LEFT INTO LINTON JONES STREET PROCEED STRAIGHT AND TURN LEFT INTO WITDEEP STREET, PROCEED STRAIGHT TURN LEFT INTO MAIN REEF ROAD, TURN LEFT INTO MAIN ROAD TURN RIGHT INTO JET PARK STREET OFF RAMP LEFT ONTO N12 MOTOR HIGHWAY PROCEED AND JOIN N4, OFF RAMP INTO BLACKHILL ROAD TURN RIGHT INTO BLACKHILL STREET PROCEED STRAIGHT AND DROP OFF AT WITBANK TAXI RANK BACK ON THE SAME ROUTE TO N4 PROCEED STRAIGHT TURN RIGHT INTO OLD WITBANK ROAD (R544)AT THE FOURWAYS STOP TURN RIGHT INTO VOORTREKKER STREET PROCEED STRAIGHT AND DROP OFF IN MIDDLEBURG TAXI RANK. PROCEED STRAIGHT ON VOORTREKKER STREET AND JOIN N4, PASS WONDERFONTEIN, OFF RAMP LEFT INTO R33 INTO BELFAST TAXI RANK DROP OFF, RETURN THE SAME ROUTE TO N4 PASS MACHODODORP, PASS WATERBOVEN, PASS NGODWANA, PROCEED STRAIGHT AND TURN LEFT INTO OLD PRETORIA ROAD PROCEED STRAIGHT INTO ANDREW ROAD DROP OFF AND LOAD AT NELSPRUIT TAXI RANK BACK TO R40 AND TURN RIGHT AND JOIN R40 TO WHITE RIVER TAXI RANK DRO OFF JOIN R40 OR R538 DROP OFF AT HAZYVIEW TAXI RANK TURN RIGHT INTO SKUKUZA TAXI RANK DROP OFF AT MKUHLU TAXI RANK RETURN BACK TO R40 PROCEED STRAIGHT TO BUSHBUCK RIDGE TELKOM TAXI RANK PROCEED STRAIGHT ON R40 TO ACKONHOEK RAILWAY STATION DROP OFF AND RETURN TO BUSHBUCKRIDGE TAXI RANK AND RETRN BACK SAME ROUTE DROP OFF AT THE FOLLOWING PLACES, OFF RAMP AT R42 TO DELMAS TAXI RANK BACK SAME ROUTE TO N12 OFF RAMP ON LEFT AT R555 PROCEED STRAIGHT TO WELGEDACHT ROAD PROCEED AND TURN LEFT INTO 1ST AVENUE TURN RIGHT INTO 1ST AVENJE DROP OFF AT SPRINGS TAXI RANK PROCEED WITH 1ST AVENUE TURN LEFT INTO 4TH AVENUE TURN RIGHT INTO PAUL KRUGER ROAD (R51) PROCEED STRAIGHT AND TURN RIGHT INTO KINGSWAY STREET TURN LEFT INTO HEALD STREET TO ISLAND STREET DROP OFF AT DAVEYTON TAXI RANK RETURN BACK SAME TO JOIN R12 OFF RAMP AT SNAKE ROAD TURN LEFT AT SNAKE ROAD TURN RIGHT INTO NEW MODDER ROAD TURN RIGHT INTO MAIN REEF ROAD PROCEED STRAIGHT INTO AMPTHILL ROAD TURN LEFT INTO VOORTREKKER STREET TURN RIGHT TO HARPER ROAD DROP OFF AT BENONI TAXI RANK PROCEED AT HARPER ROAD TURN RIGHT INTO HARRISON ROAD TURN LEFT INTO AMPTHILL ROAD PROCEED STRAIGHT INTO MAIN REEF ROAD TURN LEFT INTO COMMISIONER STREET PROCEED STREET INTO LEEUWPOORT ROAD DROP OFF AT BOKSBURG TAXI RANK NEXT TO THE POST OFFICE, RETURN ROUTE FROM BOKSBURG TURN RIGHT INTO RONDEBULT ROAD PROCEED STRAIGHT INTO (M46) AND JOIN COMMISSIONER STREET PROCEED STRAIGHT INTO LOWER BOKSBURG ROAD INTO LINTON JONES ROAD TURN RIGHT INTO RAILWAY STREET INTO GERMISTON TAXI RANK.

- 7.1.1.2. GERMISTON MAIN TAXI RANK (Origin), NAAS(KOMATIPOORT) TAXI RANK\* (Destination) -
  - GPEMM(BTS)0202(1001MM1001WZ10056299)FROM GERMISTON TAXI RANK LOAD PROCEED STRAIGHT AND TURN LEFT INTO RAILWAY STREET, TURN LEFT INTO LINTON JONES STREET PROCEED STRAIGHT AND TURN LEFT INTO WITDEEP STREET, PROCEED STRAIGHT TURN LEFT INTO MAIN REEF ROAD, TURN RIGHT INTO MAIN ROAD TURN RIGHT INTO JET PARK STREET OFF RAMP LEFT ONTO N12 MOTOR HIGHWAY PROCEED AND JOIN N4, OFF RAMP INTO BLACKHILL ROAD TURN RIGHT INTO BLACKHILL STREET PROCEED STRAIGHT AND DROP OFF AT WITBANK TAXI RANK BACK ON THE SAME ROUTE TO N4 PROCEED STRAIGHT AND TURN RIGHT INTO OLD WITBANK ROAD (R544)THE FOURWAYS STOP TURN RIGHT INTO VOORTREKKER STREET PROCEED STRAIGHT AND DROP OFF IN MIDDLEBURG TAXI RANK. PROCEED STRAIGHT ON VOORTREKKER STREET AND JOIN N4, PASS WONDERFONTEIN, OFF RAMP LEFT INTO BELFAST TAXI RANK DROP OFF. RETURN THE SAME ROUTE TO N4 PASS MACHODODORP, WATERBOVEN , PASS NGODWANA PROCEED STRAIGHT AND TURN LEFT INTO OLD PRETORIA ROAD PROCEED STRAIGHT INTO ANDREW ROAD PROCEED STRAIGHT INTO NELSPRUIT TAXI RANK DROP OFF AND RETURN BACK TO N4 PROCEED STRAIGHT ON N4 DROP OFF AT KAPMADEN RAXI RANK BACK TO N4 PROCEED STRAIGHT TO MALELANE TAXI RANK DROP OFFT PROCEED STRAIGHT ON N4 TURN RIGHT INTO CHAPPIES RIVER ROAD TURN LEFT INTO TONGA(RESIDENTIAL AREA) PROCEED TO NAAS IN KOMATIPOORT TAXI RANK DROP OFF AND LOAD RETURN BACK SAME ROUTE TO GERMISTON TAXI RANK.

7.1.1.3. GERMISTON MAIN TAXI RANK (Origin), Thulamahashe (Bushbuckridge Rural) (Destination) -GPEMM(BTS)0205(1001MM1209BH10258496)FROM GERMISTON TAXI RANK LOAD PROCEED STRAIGHT AND TURN LEFT INTO RAILWAY STREEET, TURN LEFT INTO LINTON JONES STREET PROCEED STRAIGHT TURN LEFT INTO MAIN REEF ROAD, TURN LEFT INTO MAIN ROAD TURN RIGHT INTO JET PARK STREET OFF RAMP LEFT TO JOIN N12 EAST MOTOR HIGHWAY PROCEED AND JOIN N4, PROCEED AND JOIN R40, PASS WHITE RIVER, PASS HAZYVIEW, PASS MKHUHLU, PROCEED AND PASS OAKLEY, CUNNINGMORE "A", CUNNINGMORE "B", XIMHUNGWE POST OFFICE PROCEED TO CROGUETLAWN LOCATION PROCEED ANGINCOURT, MP STREAM, QHITHANI, PROCEED TO WISANI SCHOOL, PROCEED TO TWALA CROSSING PROCEED/PASS MAPHATI AND ERIC TURN LEFT INTO ROLLE ROAD PASS ERIC PROCEED STRAIGHT TO THULAMAHASHE TAXI RANK, DROP OFF AND LOAD AND RETURN SAME ROUTE TO GERMISTON TAXI RANK.

## 7.1.1.4. GERMISTON MAIN TAXI RANK (Origin), Malelane (Malelane) (Destination) -

GPEMM(BTS)0206(1001MM1207B110270039)FROM GERMÍSTON TAXI KANK LOAD PROCEED STRAIGHT AND TURN LEFT INTO RAILWAY STREEET, TURN LEFT INTO LINTON JONES STREET, PROCEED STRAIGHT TURN LEFT INTO MAIN REEF ROAD, TURN LEFT INTO MAIN ROAD TURN RIGHT INTO JET PARK STRRET OFF RAMP LEFT ONTO N12 MOTOR HIGHWAY PROCEED AND JOIN N4, OFF RAMP INTO BLACKHILL ROAD TURN RIGHT INTO BLACKHILL STREET PROCEED STRAIGHT AND DROP OFF AT WITBANK TAXI RANK BACK ON THE SAME ROUTE TO N4 PROCEED STRAIGHT TURN RIGHT INTO OLD WITBANK ROAD (544) AT THE FOURWAYS STOP TURN RIGHTT INTO VORTREKKER STREET PROCEED STRAIGHT AND DROP OFF IN MIDDLEBURG TAXI RANK. PROCEED STRAIGHT ON VOORTREKKER STREET AND JOIN N4, PASS WONDERFONTEIN, OFF RAMP LEFT INTO R33 INTO BELFAST TAXI RNK DROP OFF, RETURN THE SAME ROUTE TO N4 PASS MACHODODORP, PASS WATERBOVEN, PASS NGODWANA, PROCEED STRAIGHT AND TURN LEFT INTO OLD PRETORIA ROAD PROCEED STRAIGHT INTO ANDREW ROAD DROP OFF AT NELSPRUIT TAXI RANK PROCEED TO MALELANE TAXI RANK DROP OFF AND LOAD AND RETURN BACK SAME ROUTE TO GERMISTON TAXI RANK.

1) AOGPGP0125522 6	2) RL MOLOBELA 4912255834089	<ol> <li>PO BOX 27019, BENROSE, BENROSE, 2011 Bushbuck Transport Service</li> </ol>
4) not available	New OL	5) 1 x 15 (Seating)
6)		Gazette Number: EKU - New App 31 (10 Sep 2018)

7.1.) Proposed List of Routes

- 7.1.1.) Minibus taxi-type service
- 7.1.1.1. GERMISTON MAIN TAXI RANK (Origin), NAAS(KOMATIPOORT) TAXI RANK\* (Destination) -
  - GPEMM(BTS)0202(1001MM1001WZ10056299)FROM GERMISTON TAXI RANK LOAD PROCEED STRAIGHT AND TURN LEFT INTO RAILWAY STREET, TURN LEFT INTO LINTON JONES STREET PROCEED STRAIGHT AND TURN LEFT INTO WITDEEP STREET, PROCEED STRAIGHT TURN LEFT INTO MAIN REEF ROAD, TURN RIGHT INTO MAIN ROAD TURN RIGHT INTO JET PARK STREET OFF RAMP LEFT ONTO N12 MOTOR HIGHWAY PROCEED AND JOIN N4, OFF RAMP INTO BLACKHILL ROAD TURN RIGHT INTO BLACKHILL STREET PROCEED STRAIGHT AND DROP OFF AT WITBANK TAXI RANK BACK ON THE SAME ROUTE TO N4 PROCEED STRAIGHT AND TURN RIGHT INTO OLD WITBANK ROAD (R544)THE FOURWAYS STOP TURN RIGHT INTO VOORTREKKER STREET PROCEED STRAIGHT AND DROP OFF IN MIDDLEBURG TAXI RANK. PROCEED STRAIGHT ON VOORTREKKER STREET AND JOIN N4, PASS WONDERFONTEIN, OFF RAMP LEFT INTO BLFAST TAXI RANK DROP OFF, RETURN THE SAME ROUTE TO N4 PASS MACHODODORP, WATERBOVEN, PASS NGODWANA PROCEED STRAIGHT AND TURN LEFT INTO OLD PRETORIA ROAD PROCEED STRAIGHT INTO ANDREW ROAD PROCEED STRAIGHT INTO NELSPRUIT TAXI RANK DROP OFF AND RETURN BACK TO N4 PROCEED STRAIGHT ON N4 DROP OFF AT KAPMADEN RAXI RANK BACK TO N4 PROCEED STRAIGHT INTO ANDREW ROAD PROCEED STRAIGHT INTO NELSPRUIT TAXI RANK BACK TO N4 PROCEED STRAIGHT INTO MALELANE TAXI RANK DROP OFF AT KAPMADEN RAXI RANK BACK TO N4 PROCEED STRAIGHT TO MALELANE TAXI RANK DROP OFFT PROCEED STRAIGHT ON N4 TURN RIGHT INTO CHAPPIES RIVER ROAD TURN LEFT INTO TONGA(RESIDENTIAL AREA) PROCEED TO NAAS IN KOMATIPOORT TAXI RANK DROP OFF AND LOAD RETURN

BACK SAME ROUTE TO GERMISTON TAXI RANK.

- 7.1.1.2. GERMISTON MAIN TAXI RANK (Origin), BUSHBUCK RIDGE TELKOM TAXI RANK\* (Destination) -GPEMM(BTS)0201(1001MM1001WY10056298)FROM GERMISTON TAXI RANK LOAD PROCEED STRAIGHT AND TURN LEFT INTO RAILWAY STREET, TURN LEFT INTO LINTON JONES STREET PROCEED STRAIGHT AND TURN LEFT INTO WITDEEP STREET, PROCEED STRAIGHT TURN LEFT INTO MAIN REEF ROAD, TURN LEFT INTO MAIN ROAD TURN RIGHT INTO JET PARK STREET OFF RAMP LEFT ONTO N12 MOTOR HIGHWAY PROCEED AND JOIN N4, OFF RAMP INTO BLACKHILL ROAD TURN RIGHT INTO BLACKHILL STREET PROCEED STRAIGHT AND DROP OFF AT WITBANK TAXI RANK BACK ON THE SAME ROUTE TO N4 PROCEED STRAIGHT TURN RIGHT INTO OLD WITBANK ROAD (R544)AT THE FOURWAYS STOP TURN RIGHT INTO VOORTREKKER STREET PROCEED STRAIGHT AND DROP OFF IN MIDDLEBURG TAXI RANK. PROCEED STRAIGHT ON VOORTREKKER STREET AND JOIN N4, PASS WONDERFONTEIN, OFF RAMP LEFT INTO R33 INTO BELFAST TAXI RANK DROP OFF, RETURN THE SAME ROUTE TO N4 PASS MACHODODORP, PASS WATERBOVEN, PASS NGODWANA, PROCEED STRAIGHT AND TURN LEFT INTO OLD PRETORIA ROAD PROCEED STRAIGHT INTO ANDREW ROAD DROP OFF AND LOAD AT NELSPRUIT TAXI RANK BACK TO R40 AND TURN RIGHT AND JOIN R40 TO WHITE RIVER TAXI RANK DRO OFF JOIN R40 OR R538 DROP OFF AT HAZYVIEW TAXI RANK TURN RIGHT INTO SKUKUZA TAXI RANK DROP OFF AT MKUHLU TAXI RANK RETURN BACK TO R40 PROCEED STRAIGHT TO BUSHBUCK RIDGE TELKOM TAXI RANK PROCEED STRAIGHT ON R40 TO ACKONHOEK RAILWAY STATION DROP OFF AND RETURN TO BUSHBUCKRIDGE TAXI RANK AND RETRN BACK SAME ROUTE DROP OFF AT THE FOLLOWING PLACES, OFF RAMP AT R42 TO DELMAS TAXI RANK BACK SAME ROUTE TO N12 OFF RAMP ON LEFT AT R555 PROCEED STRAIGHT TO WELGEDACHT ROAD PROCEED AND TURN LEFT INTO 1ST AVENUE TURN RIGHT INTO 1ST AVENJE DROP OFF AT SPRINGS TAXI RANK PROCEED WITH 1ST AVENUE TURN LEFT INTO 4TH AVENUE TURN RIGHT INTO PAUL KRUGER ROAD (R51) PROCEED STRAIGHT AND TURN RIGHT INTO KINGSWAY STREET TURN LEFT INTO HEALD STREET TO ISLAND STREET DROP OFF AT DAVEYTON TAXI RANK RETURN BACK SAME TO JOIN R12 OFF RAMP AT SNAKE ROAD TURN LEFT AT SNAKE ROAD TURN RIGHT INTO NEW MODDER ROAD TURN RIGHT INTO MAIN REEF ROAD PROCEED STRAIGHT INTO AMPTHILL ROAD TURN LEFT INTO VOORTREKKER STREET TURN RIGHT TO HARPER ROAD DROP OFF AT BENONI TAXI RANK PROCEED AT HARPER ROAD TURN RIGHT INTO HARRISON ROAD TURN LEFT INTO AMPTHILL ROAD PROCEED STRAIGHT INTO MAIN REEF ROAD TURN LEFT INTO COMMISIONER STREET PROCEED STREET INTO LEEUWPOORT ROAD DROP OFF AT BOKSBURG TAXI RANK NEXT TO THE POST OFFICE ,RETURN ROUTE FROM BOKSBURG TURN RIGHT INTO RONDEBULT ROAD PROCEED STRAIGHT INTO (M46) AND JOIN COMMISSIONER STREET PROCEED STRAIGHT INTO LOWER BOKSBURG ROAD INTO LINTON JONES ROAD TURN RIGHT INTO RAILWAY STREET INTO GERMISTON TAXI RANK.
- 7.1.1.3. GERMISTON MAIN TAXI RANK (Origin), Malelane (Malelane) (Destination) -GPEMM(BTS)0206(1001MM1207B110270039)FROM GERMISTON TAXI RANK LOAD PROCEED STRAIGHT AND TURN LEFT INTO RAILWAY STREEET, TURN LEFT INTO LINTON JONES STREET, PROCEED STRAIGHT TURN LEFT INTO MAIN REEF ROAD, TURN LEFT INTO MAIN ROAD TURN RIGHT INTO JET PARK STRRET OFF RAMP LEFT ONTO N12 MOTOR HIGHWAY PROCEED AND JOIN N4, OFF RAMP INTO BLACKHILL ROAD TURN RIGHT INTO BLACKHILL STREET PROCEED STRAIGHT AND DROP OFF AT WITBANK TAXI RANK BACK ON THE SAME ROUTE TO N4 PROCEED STRAIGHT TURN RIGHT INTO OLD WITBANK ROAD (544) AT THE FOURWAYS STOP TURN RIGHTT INTO VORTREKKER STREET PROCEED STRAIGHT AND DROP OFF IN MIDDLEBURG TAXI RANK. PROCEED STRAIGHT ON VOORTREKKER STREET AND JOIN N4, PASS WONDERFONTEIN, OFF RAMP LEFT INTO R33 INTO BELFAST TAXI RNK DROP OFF, RETURN THE SAME ROUTE TO N4 PASS MACHODODORP, PASS WATERBOVEN, PASS NGODWANA, PROCEED STRAIGHT AND TURN LEFT INTO OLD PRETORIA ROAD PROCEED STRAIGHT INTO ANDREW ROAD DROP OFF AT NELSPRUIT TAXI RANK PROCEED TO MALELANE TAXI RANK DROP OFF AND LOAD AND RETURN BACK SAME ROUTE TO GERMISTON TAXI RANK.
- 7.1.1.4. GERMISTON MAIN TAXI RANK (Origin), Thulamahashe (Bushbuckridge Rural) (Destination) -GPEMM(BTS)0205(1001MM1209BH10258496)FROM GERMISTON TAXI RANK LOAD PROCEED STRAIGHT AND TURN LEFT INTO RAILWAY STREEET, TURN LEFT INTO LINTON JONES STREET PROCEED STRAIGHT TURN LEFT INTO MAIN REEF ROAD, TURN LEFT INTO MAIN ROAD TURN RIGHT INTO JET PARK STREET OFF RAMP LEFT TO JOIN N12 EAST MOTOR HIGHWAY PROCEED AND JOIN N4, PROCEED AND JOIN R40, PASS WHITE RIVER, PASS HAZYVIEW, PASS MKHUHLU, PROCEED AND PASS OAKLEY, CUNNINGMORE "A", CUNNINGMORE "B", XIMHUNGWE POST OFFICE PROCEED TO CROGUETLAWN LOCATION PROCEED ANGINCOURT, MP STREAM, QHITHANI, PROCEED TO WISANI SCHOOL, PROCEED TO TWALA CROSSING PROCEED/PASS MAPHATI AND ERIC TURN LEFT INTO ROLLE ROAD PASS ERIC PROCEED STRAIGHT TO THULAMAHASHE TAXI RANK, DROP OFF AND LOAD AND RETURN SAME ROUTE TO GERMISTON TAXI RANK.
- 1) AOGPGP0125523 2) SM DIAGO 7912295832082
   3) 172 BLUESKY STREET, BOKSBURG, EKURHULENI, 1475 Vosloorus & Boksburg District Taxi Association

   4) not available
   New OL
   5) 1 x 15 (Seating)

   6)
   Gazette Number:
   EKU New App 31 (10 Sep 2018)

   7.1.) Proposed List of Routes
   Salestic State St

7.1.1.) Minibus taxi-type service

- 7.1.1.1. VOSLOORUS TRANSFER TAXI RANK (Origin), JOHANNESBURG JACK MINCER TAXI RANK (Destination) -GPEMM(VBDTA)3101(10010V1001YI10057213)FROM VOSLOORUS TRANSFER TAXI RANK LOAD, PROCEED STRAIGHT INTO N3, PROCEED STRAIGHT INTO M2 WEST PROCEED OFF RAMP LEFT INTO CLEVELAND DROP OFF, RETURN BACK TO M2 WEST OFF RAMP LEFT INTO BENROSE DROP OFF, RETURN BACK TO M2 WEST PROCEED STRAIGHT AND OFF RAMP INTO JOE SLOVO DRIVE PROCEED AND TURN LEFT INTO MOSELEY STREET DROP OFF TURN RIGHT INTO END STREET DROP OFF, TURN LEFT INTO JEPPE STREET DROP OFF PROCEED STRAIGHT AND TURN RIGHT INTO KRUIS STREET DROP OFF, TURN RIGHT INTO BREE STREET DROP OFF AND TURN LEFT INTO WANDERERS STREET DROP OFF, TURN RIGHT INTO PLEIN STREET DROP OFF PROCEED STRAIGHT INTO JOHANNESBURG JACK MINCER TAXI RANK DROP OFF AND LOAD. IN RETURN TURN RIGHT INTO PLEIN STREET, TURN RIGHT INTO BANKET STREET, TURN LEFT INTO BREE STREET, TURN LEFT INTO END STREET, TURN RIGHT INTO BANKET STREET, TURN LEFT INTO BREE STREET, TURN LEFT INTO END STREET, TURN RIGHT INTO BANKET STREET, TURN RIGHT INTO SIVERWRIGHT AVENUE M2 EAST, RETURN BACK THE SAME ROUTE TO VOSLOORUS TRANSFER TAXI RANK.
- 7.1.1.2. VOSLOORUS TRANSFER TAXI RANK (Origin), JOHANNESBURG JACK MINCER TAXI RANK (Destination) -GPEMM(VBDTA)3101A1(10010V1001YI10057214)FROM VOSLOORUS TRANSFER TAXI RANK LOAD, PROCEED STRAIGHT INTO N3, PROCEED STRAIGHT INTO M2 WEST PROCEED OFF RAMP LEFT INTO CLEVELAND DROP OFF, RETURN BACK TO M2 WEST OFF RAMP LEFT INTO BENROSE DROP OFF, RETURN BACK TO M2 WEST PROCEED STRAIGHT AND OFF RAMP LEFT INTO JOE SLOVO DRIVE PROCEED AND TURN LEFT INTO ANDERSON STREET DROP OFF, TURN RIGHT INTO TROYE STREET DROP OFF, TURN LEFT INTO JEPPE STREET DROP OFF, TURN RIGHT INTO KRUIS STREET DROP OFF, TURN RIGHT INTO BREE STREET DROP OFF AND TURN LEFT INTO WANDERERS STREET DROP OFF, TURN RIGHT INTO BREE STREET DROP OFF PROCEED STRAIGHT INTO JOHANNESBURG JACK MINCER TAXI RANK DROP OFF AND LOAD. IN RETURN TURN RIGHT INTO PLEIN STREET, TURN RIGHT INTO BANKET STREET, TURN LEFT INTO BREE STREET, TURN LEFT INTO PLEIN STREET, TURN RIGHT INTO BANKET STREET, TURN LEFT INTO BREE STREET, TURN LEFT INTO END STREET, TURN RIGHT INTO BANKET STREET, TURN LEFT INTO BREE STREET, TURN LEFT INTO END STREET, TURN RIGHT INTO BANKET STREET, TURN RIGHT INTO SIVERWRIGHT AVENUE M2 EAST, RETURN BACK THE SAME ROUTE TO VOSLOORUS TRANSFER TAXI RANK.
- 7.1.1.3. VOSLOORUS CORNER MZUKUZA STREET & KUSASA STREET TEMPORARY ALLOCATED TAXI RANK (Origin), JOHANNESBURG JACK MINCER TAXI RANK (Destination) - GPEMM(VBDTA)3103(10022N1001Y110057217)FROM VOSLOORUS CORNER MZUKUZA STREET & KUSASA STREET TEMPORARY ALLOCATED TAXI RANK LOAD, TURN LEFT INTO KUSASA STREET, TURN RIGHT INTO NGUZA STREET, OR PROCEED AND JOIN SAM SEKOATI AVENUE, TURN LEFT SITHOHIMELA STREET, TURN RIGHT INTO SAM SEKOATI AVENUE, TURN RIGHT INTO BARRY MARIAS STREET AND TURN LEFT INTO N3 , PROCEED STRAIGHT INTO M2 WEST PROCEED OFF RAMP LEFT INTO CLEVELAND DROP OFF, RETURN BACK TO M2 WEST OFF RAMP LEFT INTO BENROSE DROP OFF, RETURN BACK TO M2 WEST PROCEED STRAIGHT AND OFF RAMP LEFT INTO JOE SLOVO DRIVE PROCEED AND TURN LEFT INTO ANDERSON STREET DROP OFF, TURN RIGHT INTO TROYE STREET DROP OFF, TURN LEFT INTO JEPPE STREET DROP OFF, TURN RIGHT INTO KUIS STREET DROP OFF, TURN RIGHT INTO BREE STREET DROP OFF AND TURN LEFT INTO WANDERERS STREET DROP OFF, TURN RIGHT INTO PLEIN STREET DROP OFF AND TURN LEFT INTO JOHANNESBURG JACK MINCER TAXI RANK DROP OFF AND LOAD. IN RETURN TURN RIGHT INTO PLEIN STREET, TURN RIGHT INTO BANKET STREET, TURN LEFT INTO BREE STREET, TURN LEFT INTO END STREET, TURN RIGHT INTO ROCKEY STREET, TURN LEFT INTO BREE STREET, TURN LEFT INTO PLEIN STREET, TURN RIGHT INTO BANKET STREET, TURN LEFT INTO BREE STREET, TURN LEFT INTO PLEIN STREET, TURN RIGHT INTO BANKET STREET, TURN LEFT INTO BREE STREET, TURN LEFT INTO END STREET, TURN RIGHT INTO ROCKEY STREET, TURN RIGHT INTO SIVERWRIGHT AVENUE M2 EAST, RETURN BACK THE SAME ROUTE TO VOSLOORUS CORNER MZUKUZA STREET & KUSASA STREET TEMPORARY ALLOCATED TAXI RANK.
- 7.1.1.4. VOSLOORUS CORNER MZUKUZA STREET & KUSASA STREET TEMPORARY ALLOCATED TAXI RANK (Origin), JOHANNESBURG JACK MINCER TAXI RANK (Destination) - GPEMM(VBDTA)3103A1(10022N1001YI10057218)FROM VOSLOORUS CORNER MZUKUZA STREET & KUSASA STREET TEMPORARY ALLOCATED TAXI RANK LOAD, TURN LEFT INTO KUSASA STREET, TURN RIGHT INTO NGUZA STREET, OR PROCEED STRAIGHT AND JOIN SAM SEKOATI AVENUE, TURN LEFT INTO SITHOHIMELA STREET, TURN RIGHT INTO SAM SEKOATI AVENUE, TURN RIGHT INTO BARRY MARIAS STREET AND TURN LEFT INTO N3 , PROCEED STRAIGHT INTO M2 WEST PROCEED OFF RAMP LEFT INTO CLEVELAND DROP OFF, RETURN BACK TO M2 WEST OFF RAMP LEFT INTO BENROSE DROP OFF, RETURN BACK TO M2 WEST PROCEED STRAIGHT AND OFF RAMP LEFT INTO JOE SLOVO DRIVE PROCEED AND TURN LEFT, PROCEED STRAIGHT AND OFF RAMP LEFT INTO JOE SLOVO DRIVE PROCEED AND TURN LEFT, PROCEED STRAIGHT AND OFF RAMP LEFT INTO JOE SLOVO DRIVE PROCEED AND TURN LEFT INTO MOSELEY STREET DROP OFF TURN RIGHT INTO END STREET DROP OFF, TURN LEFT INTO JEPPE STREET DROP OFF PROCEED STRAIGHT AND TURN RIGHT INTO KRUIS STREET DROP OFF, TURN RIGHT INTO BREE STREET DROP OFF AND TURN LEFT INTO WANDERERS STREET DROP OFF, TURN RIGHT INTO PLEIN STREET DROP OFF PROCEED STRAIGHT INTO JOHANNESBURG JACK MINCER TAXI RANK DROP OFF AND LOAD.

IN RETURN TURN RIGHT INTO PLEIN STREET, TURN RIGHT INTO BANKET STREET, TURN LEFT INTO BREE STREET, TURN LEFT INTO END STREET, TURN RIGHT INTO ROCKEY STREET, TURN RIGHT INTO SIVERWRIGHT AVENUE M2 EAST, RETURN BACK THE SAME ROUTE TO VOSLOORUS TRANSFER TAXI RANK.

7.1.1.5. Vosloorus Taxi Rank (Origin), JOHANNESBURG JACK MINCER TAXI RANK (Destination) -GPEMM(VBDTA)3102(10017V1001YI10057215)FROM VOSLOORUS SEBENZA TAXI RANK LOAD, TURN RIGHT INTO SAM SEKOATI STREET, TURN RIGHT INTO BARRY MARIAS STREET AND TURN LEFT INTO N3 , PROCEED STRAIGHT INTO M2 WEST PROCEED OFF RAMP LEFT INTO CLEVELAND DROP OFF, RETURN BACK TO M2 WEST OFF RAMP LEFT INTO BENROSE DROP OFF, RETURN BACK TO M2 WEST PROCEED STRAIGHT AND OFF RAMP LEFT INTO JOE SLOVO DRIVE PROCEED AND TURN LEFT INTO MOSELEY STREET DROP OFF TURN RIGHT INTO END STREET DROP OFF, TURN LEFT INTO JEPPE STREET DROP OFF PROCEED STRAIGHT AND TURN RIGHT INTO KRUIS STREET DROP OFF, TURN RIGHT INTO BREE STREET DROP OFF AND TURN LEFT INTO WANDERERS STREET DROP OFF, TURN RIGHT INTO PLEIN STREET DROP OFF PROCEED STRAIGHT

INTO JOHANNESBURG JACK MINCER TAXI RANK DROP OFF AND LOAD. IN RETURN TURN RIGHT INTO PLEIN STREET, TURN RIGHT INTO BANKET STREET, TURN LEFT INTO BREE STREET, TURN LEFT INTO END STREET, TURN RIGHT INTO ROCKEY STREET, TURN RIGHT INTO SIVERWRIGHT AVENUE M2 EAST, RETURN BACK THE SAME ROUTE TO VOSLOORUS TRANSFER TAXI RANK.

7.1.1.6. Vosloorus Taxi Rank (Origin), JOHANNESBURG JACK MINCER TAXI RANK (Destination) -GPEMM(VBDTA)3102A1(10017V1001YI10057216)FROM SEBENZA TAXI RANK LOAD, TURN RIGHT INTO SAM SEKOATI STREET, TURN RIGHT INTO BARRY MARIAS STREET AND TURN LEFT INTO N3 , PROCEED STRAIGHT INTO M2 WEST PROCEED OFF RAMP LEFT INTO CLEVELAND DROP OFF, RETURN BACK TO M2 WEST OFF RAMP LEFT INTO BENROSE DROP OFF, RETURN BACK TO M2 WEST PROCEED STRAIGHT AND OFF RAMP LEFT INTO JOE SLOVO DRIVE PROCEED AND TURN LEFT INTO ANDERSON STREET DROP OFF, TURN RIGHT INTO TROYE STREET DROP OFF, TURN LEFT INTO JEPPE STREET DROP OFF, TURN RIGHT INTO KRUIS STREET DROP OFF, TURN RIGHT INTO BREE STREET DROP OFF AND TURN LEFT INTO WANDERERS STREET DROP OFF, TURN RIGHT INTO PLEIN STREET DROP OFF PROCEED STRAIGHT INTO JOHANNESBURG JACK MINCER TAXI RANK DROP OFF AND LOAD.

IN RETURN TURN RIGHT INTO PLEIN STREET, TURN RIGHT INTO BANKET STREET, TURN LEFT INTO BREE STREET, TURN LEFT INTO END STREET, TURN RIGHT INTO ROCKEY STREET, TURN RIGHT INTO SIVERWRIGHT AVENUE M2 EAST, RETURN BACK THE SAME ROUTE TO VOSLOORUS TRANSFER TAXI RANK.

7.1.1.7. VOSLOORUS LESEDI TAXI RANK (Origin), JOHANNESBURG JACK MINCER TAXI RANK (Destination) -GPEMM(VBDTA)3104(1002201001YI10057219)FROM VOSLOORUS LESEDI TAXI RANK LOAD, TURN RIGHT INTO MC BOTHA STREET, TURN LEFT INTO MOAGI STREET PROCEED AND JOIN T.P SILUMA DRIVE AND TURN RIGHT INTO BRICKFIELD ROAD AND TURN LEFT INTO N3 WEST PROCEED STRAIGHT INTO M2 WEST PROCEED OFF RAMP LEFT INTO CLEVELAND DROP OFF, RETURN BACK TO M2 WEST OFF RAMP LEFT INTO BENROSE DROP OFF, RETURN BACK TO M2 WEST PROCEED STRAIGHT AND OFF RAMP LEFT INTO JOE SLOVO DRIVE PROCEED AND TURN LEFT, PROCEED STRAIGHT AND OFF RAMP LEFT INTO JOE SLOVO DRIVE PROCEED AND TURN LEFT, PROCEED STRAIGHT AND OFF RAMP LEFT INTO JOE SLOVO DRIVE PROCEED AND TURN LEFT, PROCEED STRAIGHT AND OFF RAMP LEFT INTO JOE SLOVO DRIVE PROCEED AND TURN LEFT INTO MOSELEY STREET DROP OFF TURN RIGHT INTO END STREET DROP OFF, TURN LEFT INTO JEPPE STREET DROP OFF PROCEED STRAIGHT AND TURN RIGHT INTO KRUIS STREET DROP OFF, TURN RIGHT INTO BREE STREET DROP OFF AND TURN LEFT INTO WANDERERS STREET DROP OFF, TURN RIGHT INTO PLEIN STREET DROP OFF PROCEED STRAIGHT INTO JOHANNESBURG JACK MINCER TAXI RANK DROP OFF AND LOAD. IN RETURN TURN RIGHT INTO PLEIN STREET, TURN RIGHT INTO BANKET STREET, TURN LEFT INTO BREE

IN RETURN TURN RIGHT INTO PLEIN STREET, TURN RIGHT INTO BANKET STREET, TURN LEFT INTO BREE STREET, TURN LEFT INTO END STREET, TURN RIGHT INTO ROCKEY STREET, TURN RIGHT INTO SIVERWRIGHT AVENUE M2 EAST, RETURN BACK THE SAME ROUTE TO VOSLOORUS LESEDI TAXI RANK.

7.1.1.8. VOSLOORUS LESEDI TAXI RANK (Origin), JOHANNESBURG JACK MINCER TAXI RANK (Destination) -GPEMM(VBDTA)3104A1(1002201001YI10057220)FROM VOSLOORUS LESEDI TAXI RANK LOAD, TURN RIGHT INTO MC BOTHA STREET, TURN LEFT INTO MOAGI STREET PROCEED AND JOIN T.P SILUMA DRIVE AND TURN RIGHT INTO BRICKFIELD ROAD AND TURN LEFT INTO N3 WEST PROCEED STRAIGHT INTO M2 WEST PROCEED OFF RAMP LEFT INTO CLEVELAND DROP OFF, RETURN BACK TO M2 WEST OFF RAMP LEFT INTO BENROSE DROP OFF, RETURN BACK TO M2 WEST PROCEED STRAIGHT AND OFF RAMP LEFT INTO JOE SLOVO DRIVE PROCEED AND TURN LEFT, PROCEED STRAIGHT AND OFF RAMP LEFT INTO JOE SLOVO DRIVE PROCEED AND TURN LEFT, PROCEED STRAIGHT AND OFF RAMP LEFT INTO JOE SLOVO DRIVE PROCEED AND TURN LEFT INTO ANDERSON STREET DROP OFF, TURN RIGHT INTO TROYE STREET DROP OFF, TURN LEFT INTO JEPPE STREET DROP OFF, TURN RIGHT INTO KRUIS STREET DROP OFF, TURN RIGHT INTO BREE STREET DROP OFF AND TURN LEFT INTO WANDERERS STREET DROP OFF, TURN RIGHT INTO PLEIN STREET DROP OFF PROCEED STRAIGHT INTO JOHANNESBURG JACK MINCER TAXI RANK DROP OFF AND LOAD.

IN RETURN TURN RIGHT INTO PLEIN STREET, TURN RIGHT INTO BANKET STREET, TURN LEFT INTO BREE STREET, TURN LEFT INTO END STREET, TURN RIGHT INTO ROCKEY STREET, TURN RIGHT INTO SIVERWRIGHT AVENUE M2 EAST, RETURN BACK THE SAME ROUTE TO VOSLOORUS LESEDI TAXI RANK.

7.1.1.9. VOSLOORUS TRANSFER TAXI RANK (Origin), JOHANNESBURG JACK MINCER TAXI RANK (Destination) -GPEMM(VBDTA)3106(10010V1001YI10057223)FROM VOSLOORUS TRANSFER TAXI RANK LOAD,PROCEED STRAIGHT INTO N3,PROCEED STRAIGHT AND JOIN M2,PROCEED STRAIGHT AND TURN RIGHT INTO REFINERY ROAD,TURN LEFT INTO PARK STREET,PROCEED STRAIGHT INTO JACK STREET,PROCEED STRAIGHT AND TURN RIGHT INTO RAILWAY STREET,TURN LEFT INTO PLANTATION STREET DROP OFF AND LOAD.

RETURN ROUTE: FROM TAXI RANK PROCEED STRAIGHT INTO PLANTATION STREET, TURN RIGHT INTO PARK ROAD, PROCEED STRAIGHT INTO JACK STREET AND RETURN BACK SAME ROUTE TO VOSLOORUS TRANSFER TAXI RANK.

7.1.1.1 DUNSWART STATION TAXI RANK (Origin), ELANDSFONTEIN STATION TAXI RANK (Destination) -GPEMM(VBDTA)3107(1001JS1000IP00057224)FROM DUNSWART TAXI RANK LOAD,TURN LEFT INTO MAIN REEF ROAD,PROCEED STRAIGHT INTO CASON ROAD, PROCEED STRAIGHT AND PASS ANGELO AND LILLIANTON,PROCEED STRAIGHT INTO KNIGHTS HOSPITAL DROP OFF AND LOAD,TURN LEFT INTO MAIN STREET,PROCEED STRAIGHT AND PASS WITFIELD INDUSTRIA,PROCEED STRAIGHT INTO N12,TURN LEFT

INTO JET PARK ROAD, TURN RIGHT INTO JET PARK ROAD, PROCEED STRAIGHT INTO ELANDSFONTEIN TAXI RANK DROP OFF AND LOAD AND RETURN BACK SAME ROUTE TO DUNSWART TAXI RANK.

ALTERNATIVE RETURN ROUTE:FROM ELANDSFONTEIN TAXI RANK,PROCEED STRAIGHT INTO J.P.ROAD,TURN RIGHT INTO GRIFFITHS ROAD,TURN LEFT INTO JONES ROAD,PROCEED STRAIGHT AND PASS E MPERORS PALACE DROP OFF AND LOAD,RETURN BACK TO JONES ROAD,TURN RIGHT INTO JONES ROAD,TURN LEFT INTO SPRINGBOK ROAD DROP OFF A AND LOAD,TURN LEFT INTO YALDWYN ROAD DROP OFF AND LOAD,PROCEED STRAIGHT INTO RICH ROAD,TUR LEFT INTO ATLAS ROAD,TURN RIGHT IN TO MERCURY STREET,PASS FINCH STREET,PROCEED STRAIGHT AN D TURN LEFT INTO VERNUS STREET,TURN LEFT INTO REIER STREET DROP OFF AND LOAD,TURN RIGHT INTO ATLAS VILLE TAXI RANK DROP OFF AND LOAD,TURN RIGHT INTO FINCH STREET.PROCEED STRAIGHT INTO ELIZABETH ROAD,PROCEED STRAIGHT INTO BARTLET ROAD,PASS THE FOLLOWING TOWNS: BEYERS PARK,IMPALA PARK,TURN LEFT INTO DOMEHL ROAD,PROCEED STRAIGHT AND TURN RIGHT INTO SKEW ROAD,TURN LEFT INTO PAUL SMITH ROAD,TURN RIGHT INTO ATLAS ROAD,TURN LEFT INTO COMMISIONER STREET,TURN RIGHT INTO CASON STREET INTO MAIN REEF ROAD INTO DUNSWART TAXI RANK.

7.1.1.1 VOSLOORUS PHASE 1 NGANU STREET TEMPORARY ALLOCATED TAXI RANK (Origin), JOHANNESBURG JACK MINCER TAXI RANK (Destination) - GPEMM(VBDTA)3105(10022P1001YI10057221)FROM VOSLOORUS PHASE 1 NGANU STREET TEMPORARY ALLOCATED TAXI RANK LOAD, TURN RIGHT INTO NGUNU STREET PROCEED AND TURN RIGHT INTO KHOZA STREET, TURN LEFT INTO ROETS DRIVE PROCEED AND TURN RIGHT INTO KHOZA STREET, TURN LEFT INTO ROETS DRIVE PROCEED AND TURN RIGHT INTO KOC BOTHA STREET, TURN LEFT INTO MOAGI STREET PROCEED AND JOIN T.P SILUMA DRIVE AND TURN RIGHT INTO BRICKFIELD ROAD AND TURN LEFT INTO N3 WEST PROCEED STRAIGHT INTO M2 WEST PROCEED OFF RAMP LEFT INTO CLEVELAND DROP OFF, RETURN BACK TO M2 WEST OFF RAMP LEFT INTO BENROSE DROP OFF, RETURN BACK TO M2 WEST PROCEED STRAIGHT AND OFF RAMP LEFT INTO JOE SLOVO DRIVE PROCEED AND TURN LEFT, PROCEED STRAIGHT AND OFF RAMP LEFT INTO JOE SLOVO DRIVE PROCEED AND TURN LEFT. INTO MOSELEY STREET DROP OFF TURN RIGHT INTO END STREET DROP OFF, TURN LEFT INTO JEPPE STREET DROP OFF PROCEED STRAIGHT AND TURN RIGHT INTO KRUIS STREET DROP OFF, TURN RIGHT INTO BREE STREET DROP OFF AND TURN LEFT INTO WANDERERS STREET DROP OFF, TURN RIGHT INTO PLEIN STREET DROP OFF PROCEED STRAIGHT INTO JOHANNESBURG JACK MINCER TAXI RANK DROP OFF AND LOAD.

IN RETURN TURN RIGHT INTO PLEIN STREET, TURN RIGHT INTO BANKET STREET, TURN LEFT INTO BREE STREET, TURN LEFT INTO END STREET, TURN RIGHT INTO ROCKEY STREET, TURN RIGHT INTO SIVERWRIGHT AVENUE M2 EAST, RETURN BACK THE SAME ROUTE TO VOSLOORUS LESEDI TAXI RANK.

7.1.1.1 VOSLOORUS PHASE 1 NGANU STREET TEMPORARY ALLOCATED TAXI RANK (Origin), JOHANNESBURG JACK MINCER TAXI RANK (Destination) - GPEMM(VBDTA)3105A1(10022P1001YI10057222)FROM VOSLOORUS PHASE 1 NGANU STREET TEMPORARY ALLOCATED TAXI RANK LOAD, , TURN RIGHT INTO NGUNU STREET PROCEED AND TURN RIGHT INTO KHOZA STREET, TURN LEFT INTO ROETS DRIVE PROCEED AND TURN RIGHT INTO KHOZA STREET, TURN LEFT INTO ROETS DRIVE PROCEED AND TURN RIGHT INTO KHOZA STREET, TURN LEFT INTO NO AGI STREET PROCEED AND JOIN T.P SILUMA DRIVE AND TURN RIGHT INTO BRICKFIELD ROAD AND TURN LEFT INTO N3 WEST PROCEED STRAIGHT INTO M2 WEST PROCEED OFF RAMP LEFT INTO CLEVELAND DROP OFF, RETURN BACK TO M2 WEST OFF RAMP LEFT INTO BENROSE DROP OFF, RETURN BACK TO M2 WEST PROCEED STRAIGHT AND OFF RAMP LEFT INTO JOE SLOVO DRIVE PROCEED AND TURN LEFT, PROCEED STRAIGHT AND OFF RAMP LEFT INTO JOE SLOVO DRIVE PROCEED AND TURN LEFT INTO ANDERSON STREET DROP OFF, TURN RIGHT INTO TROYE STREET DROP OFF, TURN LEFT INTO JEPPE STREET DROP OFF, TURN RIGHT INTO KRUIS STREET DROP OFF, TURN RIGHT INTO BREE STREET DROP OFF AND TURN LEFT INTO JEPPE STREET DROP OFF, TURN RIGHT INTO KRUIS STREET DROP OFF, TURN RIGHT INTO BREE STREET DROP OFF AND TURN LEFT INTO WANDERERS STREET DROP OFF, TURN RIGHT INTO RAWK DROP OFF AND TURN LEFT INTO JOHANNESBURG JACK MINCER TAXI RANK DROP OFF AND LOAD.

IN RETURN TURN RIGHT INTO PLEIN STREET, TURN RIGHT INTO BANKET STREET, TURN LEFT INTO BREE STREET, TURN LEFT INTO END STREET, TURN RIGHT INTO ROCKEY STREET, TURN RIGHT INTO SIVERWRIGHT AVENUE M2 EAST, RETURN BACK THE SAME ROUTE TO VOSLOORUS PHASE 1 NGANU STREET TEMPORARY ALLOCATED TAXI RANK.

7.1.1.1 VOSLOORUS TRANSFER TAXI RANK (Origin), Ulundi Plaza Taxi Rank (Destination) -GPEMM(VBDTA)3112.INP(10010V20019I10119229)FROM VOSLOORUS TRANSFER TAXI RANK LOAD TURN RIGHT INTO BARRY MARAIS, TURN LEFT INTO N3, TURN LEFT INTO R23 BALFOUR ROAD, PROCEED STRAIGHT INTO MPUMALANGA, PROCEED STRAIGHT INTO R23, PROCEED STRAIGHT INTO STANDERTON TAXI RANK DROP OFF RETURN BACK TO R23, TURN RIGHT INTO ROMBARD STREET, TURN LEFT INTO HANDEL STREET, PROCEED STRAIGHT INTO VOLKRUST TAXI RANK DROP OFF, PROCEED STRAIGHT INTO N11, TURN LEFT INTO R34, PASS UTRECHT R33, TURN LEFT INTO R34, PROCEED STRAIGHT INTO VRYHEID ROAD, INTO VRYHEID TAXI RANK DROP OFF, PASS BABANANGO, PROCEED STRAIGHT INTO R34 MELMOTH ROAD, PROCEED STRAIGHT INTO MELMOTH TAXI RANK DROP OFF, TURN RIGHT INTO PRINCESS MAGOGO STREET, PROCEED STRAIGHT INTO R66 MAHLABATHINI, TURN RIGHT INTO MKABAYI STREET, PROCEED STRAIGHT INTO ULUNDI TAXI RANK DROP OFF AND LOAD AND RETURN BACK SAME ROUTE TO VOSLOORUS TRANSFER TAXI RANK.

- 7.1.1.1 VOSLOORUS TRANSFER TAXI RANK (Origin), Ulundi Plaza Taxi Rank (Destination) -GPEMM(VBDTA)3112..A1.INP(10010V20019I10119230)FROM VOSLOORUS TRANSFER TAXI RANK LOAD TURN RIGHT INTO BARRY MARAIS, TURN LEFT INTO N3, TURN LEFT INTO R23 BALFOUR ROAD, PROCEED STRAIGHT INTO MPUMALANGA, PROCEED STRAIGHT INTO R23, PROCEED STRAIGHT INTO STANDERTON TAXI RANK DROP OFF RETURN BACK TO R23, TURN RIGHT INTO ROMBARD STREET, TURN LEFT INTO HANDEL STREET, PROCEED STRAIGHT INTO VOLKRUST TAXI RANK DROP OFF, PROCEED STRAIGHT INTO N11, TURN LEFT INTO R34, PASS UTRECHT R33, TURN LEFT INTO R34, PROCEED STRAIGHT INTO VRYHEID ROAD, INTO VRYHEID TAXI RANK DROP OFF, PASS BABANANGO, PROCEED STRAIGHT INTO R34 MELMOTH ROAD, PROCEED STRAIGHT INTO MELMOTH TAXI RANK DROP OFF, TURN RIGHT INTO PRINCESS MAGOGO STREET, PROCEED STRAIGHT INTO R66 MAHLABATHINI, TURN LEFT INTO R244 NTLAZATSHE ROAD, TURN LEFT INTO R700 DLEBE ROAD, PROCEED STRAIGHT INTO ULUNDI TAXI RANK DROP OFF AND LOAD AND RETURN BACK SAME ROUTE TO VOSLOORUS TRANSFER TAXI RANK.
- 7.1.1.1 VOSLOORUS TRANSFER TAXI RANK (Origin), Pietermaritzburg Taxi Rank (Destination) -GPEMM(VBDTA)3109.INP(10010V20018310119226)FROM VOSLOORUS TRANSFER TAXI RANK LOAD, TURN RIGHT INTO BARRY MARAIS ROAD, TURN LEFT INTO N3, PROCEED STRAIGHT INTO HEIDELBERG, PASS THE FOLLOWING TOWNS: VILLIERS, WARDEN, HARRYSMITH, DROP OFF, VAN REENEN, PROCEED STRAIGHT INTO LADYSMITH TAXI RANK DROP OFF, PROCEED STRAIGHT INTO COLENZO, ESCOURT, MOOI RIVER INTO PIETERMARITZBURG TAXI RANK DROP OFF ONLY AND RETURN BACK SAME ROUTE TO LADYSMITH TAXI RANK LOAD AND RETURN BACK SAME ROUTE TO VOSLOORUS TRANSFER TAXI RANK.
- 7.1.1.1 VOSLOORUS TRANSFER TAXI RANK (Origin), Pietersburg Central (Pietersburg) (Destination) -GPEMM(VBDTA)3110.INP(10010V52090G10119227)FROM VOSLOORUS TRANSFER TAXI RANK, TURN RIGHT INTO BARRY MARAIS ROAD, TURN LEFT INTO M43, TURN LEFT INTO RIETFONTEIN ROAD, PROCCED STRAIGHT AND JOIN R21, AND PASS JOHANNESBURG INTERNATIONAL AIRPORT, PROCEED AND TURN LEFT ON THE OFF RAMP JOINING N1, PROCEED STRAIGHT INTO PIETERSBURG FREEWAY AND INTO PIETERSBURG STATION DROP OFF AND LOAD AND RETURN BACK SAME ROUTE TO VOSLOORUS TRANSFER TAXI RANK.
- 7.1.1.1 EAST RAND MALL TEMPORARY ALLOCATED TAXI RANK (Origin), DAVEYTON MAIN TAXI RANK (Destination) -GPEMM(VBDTA)3134(1001001001K000057251)FROM EAST RAND MALL ALLOCATED TAXI RANK LOAD, TURN RIGHT INTO NORTH RAND ROAD DROP OFF AND LOAD,TURN LEFT INTO ATLAS ROAD DROP OFF LOAD,PROCEED STRAIGHT AND JOIN N12,OFF RAMP INTO HEALD ROAD,TURN RIGHT INTO R51 DROP OFF AND LOAD,PROCEED STRAIGHT INTO DAVEYTON TAXI RANK DROP OFF AND LOAD AND RETURN BACK SAME ROUTE TO EAST RAND MALL TEMPORARY ALLOCATED TAXI RANK.

ALTERNATIVE RETURN ROUTE: FROM THE TAXI RANK, TURN LEFT INTO EISELEN STREET, TURN RIGHT INTO HEALD ROAD, PROCEED STRAIGHT AND JOIN HARRY GWALA, PROCEED STRAIGHT INTO CLOVERDEAN, TURN LEFT INTO PUTFONTEIN ROAD, PROCEED STRAIGHT AND TURN RIGHT INTO N12, TURN LEFT INTO RIETFONTEIN ROAD, INTO EAST RAND MALL TEMPORARY ALLOCATED TAXI RANK.

- 7.1.1.1 DUNSWART STATION TAXI RANK (Origin), Pongola Taxi Rank (Destination) -GPEMM(VBDTA)3108.INP(1001JS20019F10119225)FROM DUNSWART STATION TAXI RANK LOAD, TURN RIGHT INTO MAIN REEF ROAD, TURN RIGHT INTO VAN DYK, TURN LEFT INTO JUBILEE ROAD, TURN RIGHT INTO HEIDELBERG ROAD AND TURN LEFT INTO N17 FREEWAY TO LEANDRA, TURN RIGHT INTO N2 ROAD, PROCEED STRAIGHT INTO KINROSS DROP OFF, PASS THE FOLLOWING TOWNS: TRICHARDT DROP OFF, BETHAL DROP OFF, ERMELO DROP OFF, PIET RETIEF TAXI RANK DROP OFF, PROCEED STRAIGHT AND JOIN N2, PROCEED STRAIGHT INTO PONGOLA TAXI RANK DROP OFF AND LOAD AND RETURN BACK SAME ROUTE TO DUNSWART STATION TAXI RANK.
- 7.1.1.1 VOSLOORUS TRANSFER TAXI RANK (Origin), BENONI STATION-LAKESIDE MAIN TAXI RANK (Destination) -GPEMM(VBDTA)3132(10010V1001SY00057249)FROM VOSLOORUS TRANSFER TAXI RANK LOAD, TURN RIGHT INTO BARRY MARAIS STREET, TURN RIGHT INTO VAN DYK STREET, TURN RIGHT INTO BRAKPAN ROAD, DROP OFF AT CARNIVAL CITY, TURN LEFT INTO HEIDELBURG ROAD, PROCEED STRAIGHT ANDN TURN LEFT INTO ACTOVILLE, TURN RIGHT INTO LUTON STREET, INTO BENONI STATION TAXI RANK DROP OFF AND LOAD, PROCEED STRAIGHT INTO LUVERPOOL STREET, TURN RIGHT INTO HARPUR STREET, TURN LEFT INTO VOORTREKKER STREET, PROCEED STRAIGHT INTO NORTHMEAD, PROCEED STRAIGHT INTO SOUTH AND MAIN STREET DROP OFF AND LOAD, PROCEED STRAIGHT INTO LAKEIDE MALL TAXI RANK DROP OFF AND LOAD.

RETURN ROUTE: FROM LAKESIDE MALL TAXI RANK, TURN LEFT INTO WILLSTEAD STREET, TURN LEFT INTO VOORTREKKER STREET, TURN RIGHT INTO TOM JONES STREET, INTO HEIDELBURG ROAD INTO VOSLOORUS TRANFER TAXI RANK.

7.1.1.2 VOSLOORUS TRANSFER TAXI RANK (Origin), BENONI STATION-LAKESIDE MAIN TAXI RANK (Destination) -GPEMM(VBDTA)3132A1(10010V1001SY00057250)FROM VOSLOORUS TRANSFER TAXI RANK LOAD,TURN RIGHT INTO BARRY MARAIS STREET,PROCEED STRAIGHT AND JOIN VAN DYK STREET,TURN RIGHT INTI JUBILLEE STREET, PROCEED STRAIGHT INTO CARNIVAL MALL DROP OFF AND LOAD, TURN LEFT INTO HEIDELBURG ROAD, PROCEED STRAIGHT ANDN TURN LEFT INTO ACTOVILLE, TURN RIGHT INTO LUTON STREET, INTO BENONI STATION TAXI RANK DROP OFF AND LOAD, PROCEED STRAIGHT INTO LIVERPOOL STREET, TURN RIGHT INTO HARPUR STREET, TURN LEFT INTO VOORTREKKER STREET, PROCEED STRAIGHT INTO NORTHMEAD, PROCEED STRAIGHT INTO SOUTH AND MAIN STREET DROP OFF AND LOAD, PROCEED STRAIGHT INTO LAKESIDE MALL TAXI RANK DROP OFF AND LOAD.

RETURN ROUTE: FROM LAKESIDE MALL TAXI RANK, TURN LEFT INTO WILLSTEAD STREET, TURN LEFT INTO VOORTREKKER STREET, TURN RIGHT INTO TOM JONES STREET, INTO HEIDELBURG ROAD INTO VOSLOORUS TRANFER TAXI RANK.

- 7.1.1.2 BOKSBURG TOWN MARKET TAXI RANK (Origin), GERMISTON STATION MAIN TAXI RANK (Destination) -GPEMM(VBDTA)3130(1001NW1001N300057247)ROM BOKSBURG TAXI RANK LOAD, TURN LEFT INTO LEEWPOORT STREET, TURN RIGHT INTO RONDEBULT ROAD, OFF RAMP INTO M46, TURN LEFT INTO COMMISSIONER STREET, PROCEED STRAIGHT INTO EAST RAND STATION DROP OFF AND LOAD, PROCEED STRAIGHT INTO LINTON JONES STREET DROP OFF AND LOAD,PROCEED STRAIGHT INTO RAMOPHOSA SQUATTER CAMP DROP OFF AND LOAD,PROCEED STRAIGHT INTO DELMO GARDENS,PROCEED STRAIGHT INTO DELMO PARK DROP OFF AND LOAD,PROCEED STRAIGHT INTO ANGELO HOSTEL, TURN RIGHT INTO RAILWAY STREET,TURN RIGHT INTO PLANTATION STREET INTO GERMISTON STATION TAXI RANK DROP OFF AND LOAD AND RETURN BACK SAME ROUTE TO DUNSWART STATION TAXI RANK.
- 7.1.1.2 BOKSBURG TOWN MARKET TAXI RANK (Origin), BENONI STATION TAXI RANK (Destination) -GPEMM(VBDTA)3131(1001NW1000P100057248)3131 FROM BOKSBURG TAXI RANK LOAD, PROCEED STRAIGHT INTO LEEUWPOORT STREET DROP OFF AND LOAD, PROCEED STRAIGHT INTO COMMISSIONER STREET DROP OFF AND LOAD,TURN RIGHT INTO LINCOLN ROAD DROP OFF AND LOAD,TURN RIGHT INTO BIRMINGHAM STREET DROP OFF AND LOAD,TURN LEFT INTO LUTON ROAD INTO BENONI STATION TAXI RANK DROP OFF AND LOAD AND RETURN BACK SAME ROUTE TO BOSBURG TAXI RANK.
- 7.1.1.2 DUNSWART STATION TAXI RANK (Origin), GERMISTON STATION MAIN TAXI RANK (Destination) -GPEMM(VBDTA)3128(1001JS1001N300057245)FROM DUNSWART STATION TAXI RANK LOAD, PROCEED STRAIGHT INTO ATLAS ROAD,TURN RIGHT INTO MAIN REEF ROAD, TURN RIGHT INTO COMMISSIONER STREET,PROCEED STRAIGHT INTO LEEUPORT, PROCEED STRAIGHT AND PASS BOKSBURG TAXI RANK DROP OFF AND LOAD, PROCEED STRAIGHT AND TURN RIGHT INTO RONDEBULT ROAD,OFF RAMP INTO M46, TURN LEFT INTO COMMISSIONER STREET, PROCEED STRAIGHT INTO EAST RAND STATION DROP OFF AND LOAD, PROCEED STRAIGHT INTO LINTON JONES STREET DROP OFF AND LOAD,PROCEED STRAIGHT INTO RAMAPHOSA SQUATTER CAMP DROP OFF AND LOAD,PROCEED STRAIGHT INTO DELMO GARDENS,PROCEED STRAIGHT INTO DELMO PARK DROP OFF AND LOAD,PROCEED STRAIGHT INTO ANGELO HOSTEL, TURN RIGHT INTO RAILWAY STREET,TURN RIGHT INTO PLANTATION STREET INTO GERMISTON STATION TAXI RANK DROP OFF AND LOAD AND RETURN BACK SAME ROUTE TO DUNSWART STATION TAXI RANK.
- 7.1.1.2 DUNSWART STATION TAXI RANK (Origin), JOHANNESBURG JACK MINCER TAXI RANK (Destination) -GPEMM(VBDTA)3129(1001JS1001YI10057246)FROM DUNSWART TAXI RAN LOAD, TURN LEFT INTO MIAN REEF ROAD, PROCEED STRAIGHT INTO CASON ROAD DROP OFF AND LOAD, TURN RIGHT INTO RIETFONTEIN ROAD, TURN RIGHT INTO BENTEL ROAD DROP OFF AND LOAD, PROCEED STRAIGHT INTO EAST RAND MALL DROP OFF AND LOAD, RETURN BACK TO BENTEL ROAD, TURN RIGHT INTO RIETFONTEIN ROAD, PROCEED STRAIGHT INTO R21, OFF RAMP INTO N12 TO WEST, PROCEED STRAIGHT AND OFF RAMP INTO R29, PROCEED STRAIGHT INTO BROADWAY ROAD, PROCEED STRAIGHT INTO KISHENER STREET, PROCEED STRAIGHT INTO BEZUIDENHOUT DROP OFF AND LOAD, PROCEED STRAIGHT INTO COMMISSIONER STREET, TURN RIGHT INTO TROY STREET, PROCEED STRAIGHT INTO TWIST STREET, TURN LEFT INTO PLEIN STREET INTO JOHANNEBURG JACK MINCER TAXI RANK DROP OFF AND LOAD.

RETURN ROUTE: FROM TAXI RANK, TURN LEFT INTO TWIST STREET, PROCEED STRAIGHT INTO SMITH STREET, TURN LEFT INTO BEZUIDENHOUT STREET ANDN RETURN BACK SAME ROUTE TO DUNSWART TAXI RANK.

7.1.1.2 SUNWARD PARK PICK' PAY TEMPORARY ALLOCATED TAXI RANK (Origin), GERMISTON STATION MAIN TAXI RANK (Destination) - GPEMM(VBDTA)3125(10022U1001N300057243)FROM SUNWARD PARK PICK 'N PAY TAXI RANK LOAD, PROCEED STRAIGHT INTO KING FISHER STREET, PROCEED STRAIGHT INTO FREEWAY PARK, TURN RIGHT INTO HEIDELBURG ROAD, PROCEED STRAIGHT INTO GRACELAND DROP OFF AND LOAD, PROCEED STRAIGHT AND TURN LEFT INTO BRUG STREET, TURN RIGHT INTO VOORTREKKER STREET DROP OFF AND LOAD, TURN LEFT INTO ELSBURG ROAD, PROCEED STRAIGHT INTO PRESIDENT STREET DROP OFF AND LOAD, PROCEED STRAIGHT AND JOIN MEYER STREET DROP OFF AND LOAD, PROCEED STRAIGHT AND JOIN JACK STREET DROP OFF, TURN RIGHT INTO RAILWAY STREET, TURN LEFT INTO PLANTATION STREET INTO GERMISTON STATION TAXI RANK DROP OFF AND LOAD.

RETURN ROUTE: FROM THE TAXI RANK, TURN LEFT INT0 RAILWAY STREET, TURN LEFT INTO LINTON JONES STREET, PROCEED STRAIGHT AND JOIN LOWER STREET, TURN RIGHT INTO ELSBURG ROAD, TURN LEFT INTO 484

HEIDELBURG ROAD, PROCEED STRAIGHT INTO KING FISHER STREET, AND RETURN BACK SAME ROUTE TO SUNWARD PARK PICK' PAY TEMPORARY ALLOCATED TAXI RANK.

- 7.1.1.2 DUNSWART STATION TAXI RANK (Origin), KINGFISHER (Freeway Park) (Destination) -GPEMM(VBDTA)3127(1001JS1001N300057244)FROM DUNSWART TAXI RANK LOAD,TURN RIGHT INTO MAIN REEF ROAD,TURN LEFT INTO COMMISSIONER TREET,TURN LEFT INTO ATLAS ROAD,PROCEED STRAIGHT INTO VAN DYK ROAD,TURN RIGHT INJTO MIMOSA STREET,PROCEED STRAIGHT INTO PARK RAND SHOPPING COMPLEX DROP OFF AND LOAD,PROCEED STRAIGHT INTO VAN WYK RYLAAN,TURN LEFT INTO OPPERMAN STREET DROP OFF AND LOAD,TURN LEFT INTO SLATTER STREET DROP OFF AND LOAD,TURN RIGHT INTO KIRSCH STREET DROP OFF AND LOAD,TURN LEFT INTO TRICHARD TREET DROP OFF AND LOAD,PROCEED STRAIGHT INTO PARK RAND DROP OFF AND LOAD,TURN RIGHT INTO KING FISHER AVENUE DROP OFF AND LOAD,PROCEED STRAIGHT AND TURN LEFT INTO MORGENSTER ROAD DROP OFF AND LOAD,TURN LEFT INTO RONDEBULT ROAD,TURN RIGHT INTO KING FISHER AVENUE DROP OFF AND LOAD,TURN BACK SAME ROUTE TO DUNSWART TAXI RANK.
- 7.1.1.2 DUNSWART STATION TAXI RANK (Origin), DUDUZA TAXI RANK BAY NO.803 (Destination) -GPEMM(VBDTA)3122A1(1001JS1001V800057241)FROM DUNSWART STATION TAXI RANK LOAD, TURN RIGHT INTO MAIN REEF ROAD ,TURN LEFT INTO COMMISSIONER STREE,TURN LEFT INTO ATLAS STREET, PROCEED STRAIGHT INTO VAN DYK ROAD,TURN LEFT INTO JUBILLEE ROAD,PROCEED STRAIGHT AND PASS CARNIVAL MALL DROP OFF AND LOAD,TURN RIGHT INTO HEIDELBURG ROAD, ,TURN LEFT INTO GELUKSDAL ROAD DROP OFF AND LOAD,TURN RIGHT INTO 12TH STREET,PROCEED STRAIGHT AND JOIN ZULU STREET,TURN LEFT INTO MALANDELA STREET DROP OFF AND LOAD,TURN LEFT INTO NDABEZITHA STRAIGHT DROP OFF AND LOAD,PROCEED STRAIGHT INTO DUDUZA TAXI RANJK DROP OFF AND LOAD. RETURN ROUTE: FROM TAXI RANK TURN LEFT INTO VLAKFONTEIN ROAD,PROCEED STRAIGHT INTO 12TH STREET,PROCEED STRAIGHT AND TURN LEFT INTO GO STREET,TURN LEFT INTO SPRINGS ROAD,TURN RIGHT INTO R23 BENONI,TURN LEFT INTO JUBILEE STREET AND RETURN SAME ROUTE TO DUNSWART TAXI RANK.
- 7.1.1.2 VALELISA TEMPORARY ALLOCATED TAXI RANK(DAWN PARK) (Origin), GERMISTON STATION MAIN TAXI RANK (Destination) - GPEMM(VBDTA)3123(10022T1001N300057242)FROM VALELISA TEMPORARY ALLOCATED TAXI RANK LOAD,PROCEED STRAIGHT INTO LAMA STREET,TURN RIGHT INTO WATERBUCK STREET,TURN RIGHT INTO ELEPHANT STREET,TURN LEFT INTO PATRIDGE STREET,PROCEED STRAIGHT INTO DAWN PARK TAXI RANK LOAD,RETURN BACK TO PATRIDGE STREET,TURN LEFT INTO BARRY MARAIS STREET,PROCEED STRAIGHT AND PASS HOLOMISA,TURN LEFT INTO EAST CENTRAL ROAD,PRO CEED STRAIGHT AND PASS WINDMILL PARK,TURN RIGHT INTO RONDEBULT ROAD,TURN LEFT INTO VAN DYK ROAD, PROCEED STRAIGHT AND TURN RIGHT INTO OLD HEIDELBURG ROAD,PROCEED STRAIGHT INTO ELSPARK PICK'N PAY DROP OFF AND LOAD,PROCEED STRAIGHT INTO GRACELAND DROP OFF AND LOAD,PROCEED STRAIGHT AND TURN LEFT INTO BURG ROAD,TURN RIGHT INTO VOORTREKKER STREET,TURN RIGHT INTO VOORTREKKER STREET,PROCEED STRAIGHT AND PASS ELISBURG STATION DROP OFF AND LOAD,TURN LEFT INTO ELSBURG ROAD,PROCEED STRAIGHT AND PASS PARK HILL,PROCEED STRAIGHT AND JOIN PRESIDENT STREET,PROCEED STRAIGHT AND PASS PARK HILL,PROCEED STRAIGHT AND JOIN PRESIDENT STREET,PROCEED STRAIGHT AND PASS PARK HILL,PROCEED STRAIGHT AND JOIN PRESIDENT STREET,PROCEED STRAIGHT AND PASS PARK HILL,PROCEED STRAIGHT AND JOIN PRESIDENT STREET,PROCEED STRAIGHT AND PASS PARK HILL,PROCEED STRAIGHT AND JOIN PRESIDENT STREET,PROCEED STRAIGHT AND PASS PARK HILL,PROCEED STRAIGHT AND JOIN PRESIDENT STREET,PROCEED STRAIGHT AND PASS PARK HILL,PROCEED STRAIGHT AND JOIN PRESIDENT STREET,PROCEED STRAIGHT AND PASS PARK HILL,PROCEED STRAIGHT AND JOIN STREET INTO GERMISTON STATION TAXI RANK DROP OFF AND LOAD.

RETURN ROUTE: FROM THE TAXI RANK, TURN LEFT INTO RAILWAY STREET, TURN LEFT INTO LINTON JONES STREET, PROCEED STRAIGHT AND JOIN LOWER STREET, TURN RIGHT INTO ELBURG ROAD, TURN LEFT INTO HEIDELBURG ROAD, TURN LEFT INTO WEST CENTRAL, PROCEED STRAIGHT INTO SOUTH BOUNDARY, TURN RIGHT INTO EAST CENTRAL , AND RETURN BACK ROUTE TO VALELISA TEMPORARY ALLOCATED TAXI RANK(DAWN PARK)

- 7.1.1.2 PHUMULA TEMPORARY ALLOCATED TAXI RANK (Origin), JOHANNESBURG JACK MINCER TAXI RANK (Destination) - GPEMM(VBDTA)3121(10022S1001YI10057239)FROM PHUMULA TEMPORARY ALLOCATED TAXI RANK LOAD,TURN LEFT INTO OLD HEIDELBURG ROAD,PROCEED STRAIGHT AND PASS ROODEKOP DROP OFF,PROCEED STRAIGHT AND TURN RIGHT INTO N3,PROCEED STRAIGHT INTO M2 WEST,TURN LOEFT INTO JOE SLOVO DRIVE,TURN LEFT INTO SIMMET STREET DROP OFF,PROCEED STRAIGHT INTO JEPPE STREET DROP OFF,TURN RIGHT INTO KRUIS STREET DROP OFF,TURN RIGHT INTO WANDERERS STREET DROP OFF,TURN RIGHT INTO PLEIN STREET DROP OFF,TURN RIGHT INTO KLEIN STREET DROP OFF,TURN LEFT INTO BREE STREET DROP OFF,TURN LEFT INTO TROY STREET DROP OFF,TURN LEFT INTO JACK MINCER TAXI RANK DROP OFF AND LOAD AND RETURN BACK SAME ROUTE TO PHUMULA TEMPORARY ALLOCATED TAXI RANK.
- 7.1.1.3 DUNSWART STATION TAXI RANK (Origin), Malandela(Tsakane) (Malandela) (Destination) -GPEMM(VBDTA)3122(1001JS1000O900057240)FROM DUNSWART STATION TAXI RANK LOAD, TURNN RIGHT INTO MAINREEF ROAD, TURN LEFT INTO COMMISSIONER STREE, TURN LEFT INTO ATLAS STREET, PROCEED STRAIGHT INTO VAN DYK ROAD, TURN LEFT INTO JUBILLEE ROAD, PROCEED STRAIGHT INTO LOUW STREET, PROCEED STRAIGHT INTO R554 BRAKPAN ROAD, PROCEED STRAIGHT INTO CARNIVAL CITY DROP OFF AND LOAD, TURN RIGHT INTO HEIDELBURG ROAD, PROCEED STRAIGHT AND PASS DALPARK EXT.1 DROP 485

OFF AND LOAD, PROCEED STRAIGHT INTO HEIDELBURG ROAD, TURN LEFT INTO GELUKSDAL ROAD DROP OFF AND LOAD, TURN RIGHT INTO 12TH STREET, PROCEED STRAIGHT AND JOIN ZULU STREET, TURN LEFT INTO MALANDELA STREET, TURN LEFT INTO MHLAMBE STREET, INTO MALANDELA TAXI RANK DROP OFF AND LOAD AND RETURN BACK SAME ROUTE TO DUNSWART TAXI RANK.

- 7.1.1.3 VOSLOORUS LESEDI TAXI RANK (Origin), GERMISTON STATION MAIN TAXI RANK (Destination) -GPEMM(VBDTA)3119(10022O1001N300057237)FROM VOSLOORUS LESEDI TAXI RANK LOAD, TURN RIGHT INTO M.C BOTHA ROAD, PROCEED STRAIGHT AND JOIN BARRY MARAIS, TURN LEFT INTO OLD HEIDELBERG ROAD, PROCEED STRAIGHT AND TURN RIGHT TO VAN DYK ROAD, TURN LEFT INTO OSBORN STREET, PROCEED STRAIGHT INTO OLIVER STREET DROP OFF, PROCEED STRAIGHT INTO VOORTREKKER STREET, TURN LEFT INTO ELISBURG ROAD, PROCEED STRAIGHT INTO PRESIDENT STREET, TURN LEFT INTO MEYER STREET DROP OFF, TURN RIGHT INTO JACK STREET, TURN RIGHT INTO RAILWAY STREET, TURN LEFT INTO PLANTATION STREET INTO GERMISTON STATION TAXI RANK DROP OFF AND LOAD AND RETURN BACK SAME ROUTE TO VOSLOORUS LESEDI TAXI RANK.
- 7.1.1.3 SPRUITVIEW SHOPPING CENTRE (Origin), GERMISTON STATION MAIN TAXI RANK (Destination) -GPEMM(VBDTA)3120(1001US1001N300057238)FROM SPRUITVIEW SHOPPING COMPLEX TAXI RANK LOAD,TURN RIGHT INTO MOAGI STREET,TURN RIGHT INTO BRICKFIELD STREET,PROCEED STRAIGHT INTO LEONDALE ROAD,PROCEED STRAIGHT AND PASS PHUMULA, PROCEED STRAIGHT INTO OSBORN ROAD, PROCEED STRAIGHT INTO OLIVIER STREET,PROCEED STRAIGHT INTO VOORTREKKER STREET,PROCEED STRAIGHT INTO TURN LEFT INTO ELSBURG ROAD,PROCEED STRAIGHT AND PASS PARK HILL,PROCEED STRAIGHT AND JOIN PRESIDENT STREET,PROCEED STRAIGHT AND DASS PARK HILL,PROCEED STRAIGHT AND JOIN PRESIDENT STREET,PROCEED STRAIGHT AND JOIN MEYER STREET DROP OFF AND LOAD,PROCEED STRAIGHT AND JOIN JACK STREET DROP OFF,TURN RIGHT INTO RAILWAY STREET,TURN LEFT INTO PLANTATION STREET INTO GERMISTON STATION TAXI RANK DROP OFF AND LOAD. RETURN ROUTE: FROM THE TAXI RANK,TURN LEFT INTO RAILWAY STREET,TURN LEFT INTO LINTON JONES STREET,PROCEED STRAIGHT AND JOIN LOWER STREET,TURN RIGHT INTO ELBURG ROAD, TURN LEFT INTO HEIDELBURG ROAD AND RETURN BACK AME ROUTE TO SPRUITVIEW SHOPPING COMPLEX TAXI RANK.
- 7.1.1.3 VOSLOORUS TRANSFER TAXI RANK (Origin), GERMISTON STATION MAIN TAXI RANK (Destination) -GPEMM(VBDTA)3117(10010V1001N300057235)FROM VOSLOORUS TRANSFER TAXI RANK LOAD, TURN RIGHT INTO BARRY MARAIS STREET, TURN RIGHT INTO OLD HEIDELBURG ROAD, TURN LEFT INTO HEIDELBURG ROAD, PROCEEED STRAIGHT INTO PLANTATION FARM DROP OFF AND LOAD, PROCEED STRAIGHT AND PASS RONDEBULT SCHOOL DROP OFF AND LOAD, PROCEED STRAIGHT INTO VEGIELAND DROP OFF AND LOAD, PROCEED STRAIGHT INTO ELSPARK PICK'N PAY DROP OFF AND LOAD, PROCEED STRAIGHT INTO GRACELAND DROP OFF AND LOAD, PROCEED STRAIGHT AND TURN LEFT INTO BURG ROAD, TURN RIGHT INTO VOORTREKKER STREET, TURN RIGHT INTO VOORTRELKKER STREET, PROCEED STRAIGHT AND PASS ELISBSURG STATION DROP OFF AND LOAD, TURN LEFT INTO ELSBURG ROAD, PROCEED STRAIGHT AND PASS PARK HILL, PROCEED STRAIGHT AND JOIN PRESIDENT STREET, PROCEED STRAIGHT AND JOIN MEYER STREET DROP OFF AND LOAD, PROCEED STRAIGHT AND JOIN JACK STREET DROP OFF, TURN RIGHT INTO RAILWAY STREET, TURN LEFT INTO PLANTATION STREET INTO GERMISTON STATION TAXI RANK DROP OFF AND LOAD.

RETURN ROUTE: FROM THE TAXI RANK,TURN LEFT INTO RAILWAY STREET,TURN LEFT INTO LINTON JONES STREET,PROCEED STRAIGHT AND JOIN LOWER STREET,TURN RIGHT INTO ELBURG ROAD, TURN LEFT INTO HEIDELBURG ROAD AND RETURN BACK SAME ROUTE TO VOSLOORUS TRANSFER TAXI RANK.

- 7.1.1.3 MAILULA TAXI RANK(VOSLOORUS) (Origin), GERMISTON STATION MAIN TAXI RANK (Destination) -GPEMM(VBDTA)3118(10022Q1001N300057236)FROM MAILULA TAXI RANK LOAD,TURN LEFT INTO MAHOOADISA ROAD,TURN RIGHT INTO BIERMAN STREET,PROCEEED STRAIGHT INTO BRINKFIELD STREET,PROCEED STRAIGHT INTO LEONDALE ROAD,PROCEED STRAIGHT AND TURN LEFT INTO OLD HEIDELBURG ROAD,TURN RIGHT INTO VAN DYK ROAD,TURN LEFT INTO OSBORN ROAD,PROCEED STRAIGHT INTO OLIVER STREET DROP OFF, PROCEED STRAIGHT INTO VORDTREKKER STREET,TURN LEFT INTO ELIBURG ROAD,PROCEED STRAIGHT INTO PRESIDENT STREET,TURN LEFT INTO MEYER STREET DROP OFF,TURN RIGHT INTO JACK STREET,TURN RIGHT INTO RAILWAY STREET,TURN LEFT INTO PLANTATION STREET INTO GERMISTON STATION TAXI RANK DROP OFF AND LOAD AND RETURN BACK SAME ROUTE TO MAILULA TAXI RANK.
- 7.1.1.3 VOSLOORUS TRANSFER TAXI RANK (Origin), ALBERTON TAXI RANK (Destination) -GPEMM(VBDTA)3116(10010V10010U00057233)FROM VOSLOORUS TRANSFER TAXI RANK LOAD, PROCEED STRAIGHT INTO N3,PROCEED STRAIGHT AND OFF RAMP INTO GREY AVENUE,TURN LEFT INTO KRITZINGER ROAD,PROCEED STRAIGHT AND TURN RIGHT INTO KRITZINGER ROAD DROP OFF AND LOAD,TURN RIGHT INTO BLOWTALP STREET,PROCEED STRAIGHT AND TURN LEFT INTO RADIO ROAD DROP OFF AND LOAD,TURN RIGHT INTO ANDRIES PRETORIUS ROAD DROP OFF AND LOAD,TURN LEFT INTO 2ND AVENUE DROP OFF AND LOAD,TURN RIGHT INTO HENDRICK POT GIETER DROP OFF AND LOAD,TURN LEFT INTO 7TH STREET,PROCEED STRAIGHT AND JOIN REDRUTHN STREET DROP OFF AND LOAD,TURN LEFT INTO CLINTON ROAD,PROCEED STRAIGHT INTO SHOPRITE DROP OFF AND LOAD,PROCEEE TRAIGHT INTO UNION HOSPITAL DROP OFF AND LOAD,TURN RIGHT INTO RINGPAD WEG,TURN LEFT INTO HELSTON ROAD,TURN RIGHT INTO

VOORTREKKER STREET, TURN LEFT INTO RING ROAD EAST INTO ALBERTON TAXI RANK DROP OFF AND LOAD.

RETURN ROUTE: FROM TAXI RANK TURN LEFT INTO PADSTOW STREET, TURN LEFT INTO VOORTREKKER STREET, TURN RIGHT INTO RING ROAD EAST, TURN LEFT INTO HEIDELBURG ROAD, PROCEED STRAIGHT AND OFF RAMP INTO N3, OFF RAMP INTO VOSLOORUS, TURN RIGHT INTO BARRY MARAIS DRIVE INTO VOSLOORUS TRANSFER TAXI RANK.

ALTERNATIVE RETURN ROUTE:FROM TAXI RANK RETURN UNTIL BARRY MARAIS DRIVE,TURN RIGHT INTO M.C. BOTHA DRIVE, TURN LEFT INTO SAM SEKOATI DRIVE, TURN RIGHT INTO MASIANOKE STREET,PROCEED STRAIGHT AND PASS KINGDOM HALL,PROCEED TRAIGHT AND TURN LEFT INTO MOAGI STREET,PROCEED STRAIGHT AND TURN RIGHT INTO ROETS DRIVE DROP OFF AND LOAD,PROCEED STRAIGHT AND TURN RIGHT INTO DIBETSO STREET DROP OFF AND LOAD,TURN LEFT INTO MOAGI STREET,TURN RIGHT INTO HATTINGH DRIVE,TURN LEFT INTO M.C.BOTHA DRIVE INTO VOSLOORUS TRANSFER TAXI RANK DROP OFF AND LOAD.

7.1.1.3 VOSLOORUS TRANSFER TAXI RANK (Origin), ALBERTON TAXI RANK (Destination) - GPEMM(VBDTA)3116 A1(10010V10010U00057234)FROM VOSLOORUS TRANSFER TAXI RANK LOAD, PROCEED STRAIGHT INTO N3,OFF RAMP INTO HEIDELBURG ROAD,TURN RIGHT INTO HEIDELBURG ROAD ,TURN LEFT INTO VEREENIGING ROAD,TURN RIGHT INTO ANDRE MARIUS STREET,PROCEED STRAIGHT AND JOIN BOSWORTH STREET DROP OFF AND LOAD,TURN RIGHT INTO POT GIETER STREET DROP OFF AND LOAD,TURN RIGHT INTO DAN JACOBS STREET,TURN LEFT INTO VEREENIGING ROAD,TURN LEFT INTO HEIDELBURGB ROAD,TURN RIGHT INTO VOORTREKKER STREET,TURN RIGHT INTO RING ROAD EAST,INTO ALBERTON TAXI RANK DROP OFF AND LOAD AND RETURN BACK SAME ROUTE TO VOSLOORUS TRANSFER TAXI RANK.

ALTERNATIVE RETURN ROUTE: FROM TAXI RANK TURN LEFT INTO PADSTOW STREET, TURN LEFT INTO VOORTREKKER STREET, TURN RIGHT INTO RING ROAD EAS, TURN LEFT INTO HEIDELBURG ROAD, PROCEED STRAIGHT AND PASS LEONDALE, ROODEKOP, TURN RIGHT INTO OLD HEIDELBURG ROAD, TURN RIGHT INTO LEONDALE ROAD, TURN RIGHT INTO BRINKFIELD STREET, TURN LEFT INTO MOAGI STREET, INTO SPRUITVIEW SHOPPING COMPLEX DROP OFF AND LOAD, TURN LEFT INTO NOMBHELA DRIVE, PROCEED STRAIGHT AND TURN LEFT INTO M.C. BOTHA DRIVE INTO VOSLOORUS TRANSFRER TAXI RANK DROP OFF AND LOAD.

7.1.1.3 DUNSWART STATION TAXI RANK (Origin), KEMPTON PARK STATION TAXI RANK (Destination) -GPEMM(VBDTA)3114(1001JS1001K600057231)FROM DUNSWART TAXI RANK LOAD,TURN LEFT INTO MAIN REEFR ROAD,PROCEED STRAIGHT INTO CASON ROAD,PROCEED STRAIGHT AN DTUR RIGHT INTO RIETFONTEIN ROAD,PROCFEED TRAIGHT INTO R21,OFF RAMP INTO GRIFFITHS ROAD,TURNN RIGHT INTO GRIFFITHS ROAD,TURN LEFT INTO JONES ROAD,PROCEED STRAIGHT AND PASS EMPERORS PALACE DROP OFF AND LOAD,TURN RIGHT INTO PRETORIA ROAD, PROCEED STRAIGHT INTO RHODES FIELD DROP OFF AND LOAD,TURN LEFT INTO KEMPTON PARK STATION TAXI RANK DROP OFF AND LOAD AND RETURN BACK SAME ROUTE TO DUNSWART TAXI RANK.

ALTERNATIVE RETURN ROUTE: FROM TAXI RANK TURN LEFT INTO PRETORIA ROAD, TURN RIGHT INTO CENTRAL AVENUE, TURN RIGHT INTO LANGENHOVEN ROAD, TURN LEFT INTO ALBETROS STREET, PROCEED STRAIGHT AND OFF RAMP INTO R23 BENONI ROAD, TURN RIGHT INTO ATLAS ROAD, PROCEED STRAIGHT INTO M43, TURN LEFT INTO COMMISSIONER STREET, TURN RIGHT INTO MAIN REEF ROAD INTO DUNSWART TAXI RANK.

7.1.1.3 ZONKIZIZWE EXTENSION 2 (SUNRISE) (Origin), GERMISTON STATION MAIN TAXI RANK (Destination) -GPEMM(VBDTA)3115(10022R1001N300057232)FROM ZONKIZIZWE EXTENSION 2(SUNRISE) TEMPORARY ALLOCATED TAXI RANK LOAD,PROCEED STRAIGHT INTO KHOTSO STREET,TURN LEFT INTO MERCURY STREET AND VERNUS STREET DROP OFF AND LOAD,PROCEED STRAIGHT INTO BIERMAN STREET,PROCEED STRAIGHT AND JOIN BRICKFIELD ROAD,PROCEED STRAIGHT AND JOIN LEONDALE ROAD DROP OFF AND LOAD,PROCEED STRAIGHT AND JOIN OSBORN ROAD DROP OFF AND LOAD,TURN LEFT INTO ROSSOUW STREET,PROCEED STRAIGHT AND JOIN WADEVILLE ROAD,TURN LEFT INTO DAVIDSON STREET,PRPOCEED STRAIGHT AND TURN LEFT INTO DEKEMA STREET,PROCEED STRAIGHT AND TURN LEFT INTO OSBORN STREET,PROCEED STRAIGHT AND JOIN OLIVIER ROAD,PROCEED STRAIGHT INTO VOORTREKKER STREET,TURN LEFT INTO ELSBURG ROAD DROP OFF AND LOAD,PROCEED STRAIGHT INTO MEYER STREET DROP OFF AND LOAD,TURN RIGHT INTO JACK STREET DROP OFF AND LOAD,PROCEED STRAIGHT AND JOIN PARK,TURN RIGHT INTO RAILWAY STREET TURN LEFT INTO GERMISTON STATION TAXI RANK DROP OFF AND LOAD.

RETURN ROUTE: FROM THE TAXI RANK TURN RIGHT INTO PLANTATION ROAD, TURN LEFT INTO RAILWAY STREET,TURN RIGHT INTO LINTON JONES,TURN LEFT INTO VICTORIA STREET,TURN LEFT INTO ELSBURG AND RETURN BACK THE SAME ROUTE TO ZONKIZIZWE EXTENION 2 (SUNRISE) TEMPORARY ALLOCATED TAXI RANK.

7.1.1.3 VOSLOORUS TRANSFER TAXI RANK (Origin), DUNSWART STATION TAXI RANK (Destination) - GPEMM (VBDTA)3113(10010V1001JS00057229)FROM VOSLOORUS TRANSFER TAXI RANK LOAD,PROCEED STRAIGHT INTO BARRY MARAIS ROAD,PROCEED STRAIGHT INTO OLD HEIDELBURG ROAD DROP OFF AND

LOAD, PROCEED STRAIGHT WITH BARRY MARAIS DRIVE, TO VILLA LIZA DROP OFF AND LOAD, PROCEED STRAIGHT INTO DAWN PARK DROP OFF AND LOAD, PROCEED STRAIGHT INTO DAWN PARK DROP OFF AND LOAD, PROCEED STRAIGHT INTO BOKSBURG PRISON DROP OFF AND LOAD, PROCEED STRAIGHT INTO BOKSBURG PRISON DROP OFF AND LOAD, PROCEED STRAIGHT INTO VAN DYK ROAD, PROCEED STRAIGHT INTO ATLAS ROAD, PROCEED STRAIGHT INTO PAUL SMITH ROAD, PROCEED STRAIGHT INTO ATLAS ROAD, PROCEED STRAIGHT INTO PAUL SMITH ROAD, PROCEED STRAIGHT INTO MAIN REEF ROAD, INTO DUNSWART STATION TAXI RANK DROP OFF AND LOAD.

- 7.1.1.4 VOSLOORUS TRANSFER TAXI RANK (Origin), DUNSWART STATION TAXI RANK (Destination) GPEMM (VBDTA)3113 A1(10010V1001JS00057230)FROM VOSLOORUS TRANSFER TAXI RANK LOAD,PROCEED STRAIGHT INTO BARRY MARAIS ROAD,PROCEED STRAIGHT INTO OLD HEIDELBURG ROAD DROP OFF AND LOAD,PROCEED STRAIGHT WITH BARRY MARAIS DRIVE,TO VILLA LIZA DROP OFF AND LOAD,PROCEED STRAIGHT INTO DAWN PARK DROPOFF AND LOAD,PROCEED STRAIGHT INTO HOLOMISA DROP OFF AND LOAD,PROCEED STRAIGHT INTO BOKSBURG PRISON DROP OFF AND LOAD,PROCEED STRAIGHT INTO VAN DYK ROAD, TURN LEFT INTO BAKPAN ROAD,TURN RIGHT INTO COMMISSIONER STREET INTO LEVER BROTHERS DROP OFF AND LOAD,PASS COLGATE PALMOLIVE,PROCEED STRAIGHT AND TURN LEFT INTO MAIN REEF ROAD INTO DUNSWART STATION TAXI RANK DROP OFF AND LOAD AND RETURN BACK SAME ROUTE TO VOSLOORUS TRANSFER TAXI RANK.
- 7.1.1.4 MAILULA TAXI RANK(VOSLOORUS) (Origin), BOKSBURG TOWN MARKET TAXI RANK (Destination) GPEMM (VBDTA)3111(10022Q1001NW00057227)FROM VOSLOORUS MAILULA TAXI RANK LOAD, TURN RIGHT INTO ROETS DRIVE, TURN LEFT INTO MOAGI STREET TURN RIGHT INTO GAMPU STREET TURN RIGHT INTO MABASO STREET, PROCEED STRAIGHT AND JOIN M.C. BOTHA DRIVE, PROCEED STRAIGHT AND JOIN BARRY MARAIS DRIVE, TURN RIGHT INTO OLD HEIDELBURG ROAD, TURN LEFT INTO HEIDELBURG ROAD, PROCEED STRAIGHT AND PASS VEGIELAND DROP OFF AND LOAD , TURN RIGHT INTO NORTH BOUNDARY ROAD, TURN RIGHT INTO AGULHAAS STREET, PASS GROENEVALE AND KLIPOORTJIE DROP OFF AND LOAD, TURN LEFT INTO RONDEBULT DROP OFF AND LOAD, PROCEED STRAIGHT AND OFF RAMP INTO M46, TURN LEFT INTO COMMISSIONER STREET INTO EAST RAND STATION DROP OFF AND LOAD RETURN BACK TO COMMISSIONER STREET TURN LEFT INTO RISSIK STREET PROCEED STRAIGHT INTO COMET ROAD PROCED STRAIGHT AND TURN RIGHT INTO RONDEBULT ROAD, PROCEED STRAIGHT AND TURN LEFT INTO RIETFONTEIN DROP OFF AND LOAD DROP OFF AND LOAD, PROCEED STRAIGHT INTO EAST RAND MALL DROP OFF AND LOAD, TURN RIGHT INTO NORTH RAND ROAD, PROCEED STRAIGHT AND TURN RIGHT INTO PRITCHARD STREET, PROCEED STRAIGHT AND TURN RIUGHT INTO LEEWPOORT STREET, TURN LEFT INTO PRETORIA ROAD, TURN LEFT INTO ADDERLEY ROAD INTO BOKSBURG TAXI RANK DROP OFF AND LOAD AND RETURN BACK SAME ROUTE TO MAILULA TAXI RANK (VOSLOORUS).
- 7.1.1.4 VOSLOORUS TRANSFER TAXI RANK (Origin), BOKSBURG TOWN MARKET TAXI RANK (Destination) GPEMM (VBDTA)3111 A1(10010V1001NW00057228)FROM VOSLOORUS TRANSFER TAXI RANK LOAD,PROCEED STRAIGHT INTO BARRY MARAIS DRIVE,TURN LEFT INTO VILLA LIZA DROP OFF AND LOAD ALONG THE ROUTE,PROCEED STRAIGHT INTO DAWN PARK DROP OFF AND LOAD ALONG THE ROUTE,TURN LEFT INTO RONDEBULT,TURN RIGHT INTO KING FISHER STREET,PROCEED STRAIGHT AND PASS SUNWARD PARK HOSPITAL DROP OFF AND LOAD ALONG THE ROUTE ,TURN LEFT INTO TRICHART STREET, PROCEED STRAIGHT AND PASS PARK RAND DROP OFF AND LOAD,TURN LEFT INTO ADDERLEY ROAD INTO BOKSBURG TAXI RANK DROP OFF AND LOAD AND RETURN BACK SAME ROUTE TO VOSLOORUS TAXI RANK.
- 7.1.1.4 DUNSWART STATION TAXI RANK (Origin), ELANDSFONTEIN STATION TAXI RANK (Destination) GPEMM (VBDTA)3107(1001JS1000IP00057225)FROM DUNSWART TAXI RANK LOAD,TURN LEFT INTO MAIN REEF ROAD,PROCEED STRAIGHT INTO CASON ROAD,TURN RIGHT INTO PRETORIA ROAD, PROCEED STRAIGHT INTO JET PARK ROAD,TURN RIGHT INTO JET PARK ROAD,TURN LEFT INTO JET PARK ROAD,INTO ELANDSFONTEIN TAXI RANK DROP OFF AND LOAD,AND RETURN BACK SAME ROUTE TO DUNSWART TAXI RANK.
- 7.1.1.4 DUNSWART STATION TAXI RANK (Origin), ELANDSFONTEIN STATION TAXI RANK (Destination) GPEMM (VBDTA)3107A1(1001JS1000IP00057226)FROM DUNSWART TAXI RANK LOAD, TURN LEFT INTO MAIN REEF ROAD, PROCEED STRAIGHT INTO CASON ROAD, TURN RIGHT INTO PRETORIA ROAD, PROCEED STRAIGHT INTO JET PARK ROAD, TURN RIGHT INTO JET PARK ROAD, TURN LEFT INTO JET PARK ROAD, INTO ELANDSFONTEIN TAXI RANK DROP OFF AND LOAD, AND RETURN BACK SAME ROUTE TO DUNSWART TAXI RANK.
- 7.1.1.4 VOSLOORUS TRANSFER TAXI RANK (Origin), Dundee Taxi Rank (Destination) -GPEMM(VBDTA)3143.INP(10010V2001AT10119241)FROM VOSLOORUS TRANSFER TAXI RANK LOAD, TURN RIGHT INTO BARRY MARAIS ROAD, TURN LEFT INTO N3, PASS HEIDELBURG, TURN LEFT INTO R23, PASS BALFOUR, GREYLINGSTAD, STANDERTON, VOLKRAST, PROCEED STRAIGHT AND JOIN N11, PASS NEW CASTLE, TURN LEFT INTO DUNHOUSER R621, TURN LEFT INTO DUNDEE TAXI RANK DROP OFF AND LOAD AND RETURN BACK SAME ROUTE TO VOSLOORUS TRANSFER TAXI RANK.
- 7.1.1.4 VOSLOORUS TRANSFER TAXI RANK (Origin), Nongoma Taxi Rank (Destination) -

GPEMM(VBDTA)3144.INP(10010V20019H10119242)FROM VOSLOORUS TRANSFER TAXI RANK LOAD, TURN RIGHT INTO BARRY MARAIS ROAD, TURN LEFT INTO N3, PASS HEIDELBURG, TURN LEFT INTO R23, PASS BALFOUR, GREYLINGSTAD, STANDERTON, BOMBARD STREET, HANDEL STREET, BOTHA ROAD, STANDERTON TOWN, VOLKRAST, JUBERT LAINGSNER VOLKRAST TOWNPROCEED STRAIGHT AND JOIN N11, TURN LEFT INTO R34, PASS UTRECHT ROAD, TURN LEFT INTO BLOOD RIVER, PROCEED STRAIGHT INTO VRYHEID TOWN, TURN LEFT INTO HLOBANE R69, PASS ALFA, PASS NGOME, TURN RIGHT INTO R618, PROCEED STRAIGHT INTO NONGOMA TAXI RANK DROP OFF AND LOAD AND RETURN BACK SAME ROUTE TO VOSLOORUS TRANSFER TAXI RANK.

- 7.1.1.4 VOSLOORUS TRANSFER TAXI RANK (Origin), Nkandla Taxi Rank (Destination) -GPEMM(VBDTA)3141.INP(10010V20019Z10119238)FROM VOSLOORUS TRANSFER TAXI RANK LOAD, TURN RIGHT INTO BARRY MARAIS ROAD, TURN LEFT INTO N3, PASS HEIDELBURG, PROCEED STRAIGHT AND OFF RAMP INTO R23, PROCEED STRAIGHT INTO BALFOUR, PROCEED STRAIGHT AND PASS STANDERTON,TURN RIGHT INTO N11, TURN LEFT INTO R34, PROCEED STRAIGHT INTO UTRECHT, PROCEED STRAIGHT AND PASS BLOOD RIVER, PROCEED STRAIGHT AND PASS NQUTHU,PROCEED STRAIGHT AND TURN RIGHT INTO PS0/3 ROAD, PROCEED STRAIGHT INTO FORTRUIS SHOP,DROP OFF, PROCEED STRAIGHT INTO NKANDLA, TURN RIGHT INTO NKANDLA TAXI RANK DROP OFF AND LOAD AND RETURN BACK SAME ROUTE TO VOSLOORUS TRANSFER TAXI RANK.
- 7.1.1.4 VOSLOORUS TRANSFER TAXI RANK (Origin), Babanango Taxi Rank (Destination) -GPEMM(VBDTA)3142.INP(10010V20019R10119240)FROM VOSLOORUS TRANSFER TAXI RANK LOAD TURN RIGHT INTO BARRY MARAIS ROAD, TURN LEFT INTO N3, PASS HEIDELBURG, TURN LEFT INTO R23, PASS BALFOUR, GREYLINGSTAD, STANDERTON, VOLKRAST, PROCEED STRAIGHT AND JOIN N11, TURN LEFT INTO UTRECHT R34, PROCEED STRAIGHT INTO BLOOD RIVER, PROCEED STRAIGHT INTO NQUTHU TAXI RANK, PROCEED STRAIGHT INTO BABANANGO TAXI RANK DROP OFF AND LOAD AND RETURN BACK SAME ROUTE TO VOSLOORUS TRANSFER TAXI RANK.
- 7.1.1.4 VOSLOORUS TRANSFER TAXI RANK (Origin), Newcastle Taxi Rank (Destination) -GPEMM(VBDTA)3133.INP(10010V20018Z10119234)FROM VOSLOORUS TRANSFER TAXI RANK LOAD, TURN RIGHT INTO BARRY MARAIS ROAD, TURN LEFT INTO N3 FREEWAY, PASS HEIDELBURG AND TURN LEFT INTO R23, PASS THE FOLLOWING TOWNS: BALFOUR, GREYLINGSTAD, STANDERTON, VOLKSRAST, PROCEED STRAIGHT AND JOIN N11, PROCEED STRAIGHT INTO NEWCASTLE TAXI RANK DROP OFF AND LOAD AND RETURN BACK SAME ROUTE TO VOSLOORUS TRANSFER TAXI RANK.
- 7.1.1.5 VOSLOORUS TRANSFER TAXI RANK (Origin), Dennilton (Greater Groblersdal Rural) (Destination) -GPEMM(VBDTA)3137.INP(10010V8200UX10119236)FROM DUNSWARTSTATION TAXI RANK LOAD, PROCEED STRAIGHT INTO ATLAS ROAD, TURN RIGHT INTO N12 FREEWAY OFF-RAMP, PROCEED STRAIGHT INTO OLD PRETORIA ROAD R25, PROCEED STRAIGHT INTO BAPSFONTEIN DROP OFF, PROCEED STRAIGHT INTO BRONKHORSPRUIT DROP OFF, PROCEED STRAIGHT INTO VERENA DROP OFF, PROCEED STRAIGHT INTO DENNILTON TAXI RANK DROP OFF AND LOAD, AND RETURN BACK THE SAME ROUTE TO VOSLOORUS TRAN SFER TAXI RANK.
- 7.1.1.5 VOSLOORUS TRANSFER TAXI RANK (Origin), Vryheid Taxi Rank (Destination) -GPEMM(VBDTA)3124.INP(10010V2001A410119231)FROM VOSLOORUS TRANSFER TAXI RANK LOAD, TURN RIGHT INTO BARRY MARAIS, TURN LEFT INTO N3, TURN LEFT INTO R23 BALFOUR ROAD, PROCEED STRAIGHT INTO MPUMALANGA, PROCEED STRAIGHT INTO R23, PROCEED STRAIGHT INTO STANDERTON TAXI RANK DROP OFF RETURN BACK TO R23, TURN RIGHT INTO ROMBARD STREET, TURN LEFT INTO HANDEL STREET, PROCEED STRAIGHT INTO VOLKRUST TAXI RANK DROP OFF, TURN LEFT INTO N11, TURN LEFT INTO R34 UTRECHT, PROCEED STRAIGHT AND TURN LEFT INTO VRYHEID TOWN INTO VRYHEID TAXI RANK DROP OFF, PROCEED STRAIGHT INTO MONDLO TAXI RANK DROP OFF AND LOAD AND RETURN BACK SAME ROUTE TO VOSLOORUS TRANSFER TAXI RANK.
- 7.1.1.5 VOSLOORUS TRANSFER TAXI RANK (Origin), Nqutu Taxi Rank (Destination) -GPEMM(VBDTA)3126.INP(10010V2001A010119233)FROM VOSLOORUS TRANSFER TAXI RANK LOAD, TURN RIGHT INTO BARRY MARAIS ROAD, TURN LEFT INTO N3 FREEWAY, PASS HEIDELBURG AND TURN LEFT INTO R23, PASS THE FOLLOWING TOWNS :BALFOUR, GREYLINGSTAD, STANDERTON, VOLKSRAST, PROCEED STRAIGHT AND JOIN N11, PASS NEWCASTLE, TURN LEFT INTO DUNNOUSER, TURN LEFT INTO R621, DUNDEE ROAD, TURN LEFT INTO DUNDEE TAXI RANK DROP OFF, RETURN BACK TO R621, TURN LEFT INTO R68, PROCEED STRAIGHT INTO NQUTU TAXI RANK DROP OFF AND LOAD AND RETURN BACK SAME ROUTE TO VOSLOORUS TRANSFER TAXI RANK.

ALTERNATIVE RETURN ROUTE: FROM NQUTHU TAXI RANK TURN RIGHT INTO R34, PROCEED STRAIGHT INTO BLOOD RIVER, PROCEEED STRAIGHT INTO UTRECHT, PROCEED STRAIGHT AND JOIN N11, BACK SAME ROUTE TO VOSLOORUS TRANSFER TAXI RANK.

<ol> <li>AOGPGP0125523 2) SM DIAGO 7912295832082</li> <li>not available New OL</li> <li>6)</li> </ol>	<ol> <li>3) 172 BLUESKY STREET, BOKSBURG, EKURHULENI, 1475 Vosloorus &amp; Boksburg District Taxi Association</li> <li>5) 1 x 15 (Seating)</li> <li>Gazette Number: EKU - New App 31 (10 Sep 2018)</li> </ol>
7.1.) Proposed List of Routes	

- 7.1.1.) Minibus taxi-type service
- 7.1.1.1. Vosloorus Taxi Rank (Origin), JOHANNESBURG JACK MINCER TAXI RANK (Destination) -GPEMM(VBDTA)3102A1(10017V1001YI10057216)FROM SEBENZA TAXI RANK LOAD, TURN RIGHT INTO SAM SEKOATI STREET, TURN RIGHT INTO BARRY MARIAS STREET AND TURN LEFT INTO N3 , PROCEED STRAIGHT INTO M2 WEST PROCEED OFF RAMP LEFT INTO CLEVELAND DROP OFF, RETURN BACK TO M2 WEST OFF RAMP LEFT INTO BENROSE DROP OFF, RETURN BACK TO M2 WEST PROCEED STRAIGHT AND OFF RAMP LEFT INTO JOE SLOVO DRIVE PROCEED AND TURN LEFT INTO ANDERSON STREET DROP OFF, TURN RIGHT INTO TROYE STREET DROP OFF, TURN LEFT INTO JEPPE STREET DROP OFF, TURN RIGHT INTO KRUIS STREET DROP OFF, TURN RIGHT INTO BREE STREET DROP OFF AND TURN LEFT INTO WANDERERS STREET DROP OFF, TURN RIGHT INTO PLEIN STREET DROP OFF PROCEED STRAIGHT INTO JOHANNESBURG JACK MINCER TAXI RANK DROP OFF AND LOAD.

IN RETURN TURN RIGHT INTO PLEIN STREET, TURN RIGHT INTO BANKET STREET, TURN LEFT INTO BREE STREET, TURN LEFT INTO END STREET, TURN RIGHT INTO ROCKEY STREET, TURN RIGHT INTO SIVERWRIGHT AVENUE M2 EAST, RETURN BACK THE SAME ROUTE TO VOSLOORUS TRANSFER TAXI RANK.

- 7.1.1.2. VOSLOORUS CORNER MZUKUZA STREET & KUSASA STREET TEMPORARY ALLOCATED TAXI RANK (Origin), JOHANNESBURG JACK MINCER TAXI RANK (Destination) - GPEMM(VBDTA)3103(10022N1001YI10057217)FROM VOSLOORUS CORNER MZUKUZA STREET & KUSASA STREET TEMPORARY ALLOCATED TAXI RANK LÓAD. TURN LEFT INTO KUSASA STREET, TURN RIGHT INTO NGUZA STREET, OR PROCEED AND JOIN SAM SEKOATI AVENUE, TURN LEFT SITHOHIMELA STREET, TURN RIGHT INTO SAM SEKOATI AVENUE, TURN RIGHT INTO BARRY MARIAS STREET AND TURN LEFT INTO N3, PROCEED STRAIGHT INTO M2 WEST PROCEED OFF RAMP LEFT INTO CLEVELAND DROP OFF, RETURN BACK TO M2 WEST OFF RAMP LEFT INTO BENROSE DROP OFF, RETURN BACK TO M2 WEST PROCEED STRAIGHT AND OFF RAMP LEFT INTO JOE SLOVO DRIVE PROCEED AND TURN LEFT INTO ANDERSON STREET DROP OFF, TURN RIGHT INTO TROYE STREET DROP OFF. TURN LEFT INTO JEPPE STREET DROP OFF, TURN RIGHT INTO KRUIS STREET DROP OFF, TURN RIGHT INTO BREE STREET DROP OFF AND TURN LEFT INTO WANDERERS STREET DROP OFF, TURN RIGHT INTO PLEIN STREET DROP OFF PROCEED STRAIGHT INTO JOHANNESBURG JACK MINCER TAXI RANK DROP OFF AND LOAD. IN RETURN TURN RIGHT INTO PLEIN STREET, TURN RIGHT INTO BANKET STREET, TURN LEFT INTO BREE STREET, TURN LEFT INTO END STREET, TURN RIGHT INTO ROCKEY STREET, TURN RIGHT INTO SIVERWRIGHT AVENUE M2 EAST. RETURN BACK THE SAME ROUTE TO VOSLOORUS CORNER MZUKUZA STREET & KUSASA STREET TEMPORARY ALLOCATED TAXI RANK.
- 7.1.1.3. VOSLOORUS CORNER MZUKUZA STREET & KUSASA STREET TEMPORARY ALLOCATED TAXI RANK (Origin), JOHANNESBURG JACK MINCER TAXI RANK (Destination) - GPEMM(VBDTA)3103A1(10022N1001Y110057218)FROM VOSLOORUS CORNER MZUKUZA STREET & KUSASA STREET TEMPORARY ALLOCATED TAXI RANK LOAD, TURN LEFT INTO KUSASA STREET, TURN RIGHT INTO NGUZA STREET, OR PROCEED STRAIGHT AND JOIN SAM SEKOATI AVENUE, TURN LEFT INTO SITHOHIMELA STREET, TURN RIGHT INTO SAM SEKOATI AVENUE, TURN RIGHT INTO BARRY MARIAS STREET AND TURN LEFT INTO N3, PROCEED STRAIGHT INTO M2 WEST PROCEED OFF RAMP LEFT INTO CLEVELAND DROP OFF, RETURN BACK TO M2 WEST OFF RAMP LEFT INTO JOE SLOVO DRIVE PROCEED AND TURN LEFT, PROCEED STRAIGHT AND OFF RAMP LEFT INTO JOE SLOVO DRIVE PROCEED AND TURN LEFT, PROCEED STRAIGHT AND OFF RAMP LEFT INTO JOE SLOVO DRIVE PROCEED AND TURN LEFT, PROCEED STRAIGHT AND OFF RAMP LEFT INTO JOE SLOVO DRIVE PROCEED AND TURN LEFT, PROCEED STRAIGHT AND OFF RAMP LEFT INTO JOE SLOVO DRIVE PROCEED AND TURN LEFT, PROCEED STRAIGHT AND OFF RAMP LEFT INTO JOE SLOVO DRIVE PROCEED AND TURN LEFT, PROCEED STRAIGHT AND TURN RIGHT INTO END STREET DROP OFF, TURN LEFT INTO JEPPE STREET DROP OFF PROCEED STRAIGHT AND TURN RIGHT INTO KRUIS STREET DROP OFF, TURN RIGHT INTO BREE STREET DROP OFF AND TURN LEFT INTO JOHANNESBURG JACK MINCER TAXI RANK DROP OFF AND LOAD.

IN RETURN TURN RIGHT INTO PLEIN STREET, TURN RIGHT INTO BANKET STREET, TURN LEFT INTO BREE STREET, TURN LEFT INTO END STREET, TURN RIGHT INTO ROCKEY STREET, TURN RIGHT INTO SIVERWRIGHT AVENUE M2 EAST, RETURN BACK THE SAME ROUTE TO VOSLOORUS TRANSFER TAXI RANK.

7.1.1.4. VOSLOORUS LESEDI TAXI RANK (Origin), JOHANNESBURG JACK MINCER TAXI RANK (Destination) -GPEMM(VBDTA)3104(1002201001YI10057219)FROM VOSLOORUS LESEDI TAXI RANK LOAD, TURN RIGHT INTO MC BOTHA STREET, TURN LEFT INTO MOAGI STREET PROCEED AND JOIN T.P SILUMA DRIVE AND TURN RIGHT INTO BRICKFIELD ROAD AND TURN LEFT INTO N3 WEST PROCEED STRAIGHT INTO M2 WEST PROCEED OFF RAMP LEFT INTO CLEVELAND DROP OFF, RETURN BACK TO M2 WEST OFF RAMP LEFT INTO BENROSE DROP OFF, RETURN BACK TO M2 WEST PROCEED STRAIGHT AND OFF RAMP LEFT INTO JOE SLOVO DRIVE PROCEED AND TURN LEFT, PROCEED STRAIGHT AND OFF RAMP LEFT INTO JOE SLOVO DRIVE PROCEED AND TURN LEFT, PROCEED STRAIGHT AND OFF RAMP LEFT INTO JOE SLOVO DRIVE PROCEED AND TURN LEFT INTO MOSELEY STREET DROP OFF TURN RIGHT INTO END STREET DROP OFF, TURN LEFT INTO JEPPE STREET DROP OFF PROCEED STRAIGHT AND TURN RIGHT INTO KRUIS STREET DROP OFF, TURN RIGHT INTO BREE STREET DROP OFF AND TURN LEFT INTO WANDERERS STREET DROP

OFF, TURN RIGHT INTO PLEIN STREET DROP OFF PROCEED STRAIGHT INTO JOHANNESBURG JACK MINCER TAXI RANK DROP OFF AND LOAD.

IN RETURN TURN RIGHT INTO PLEIN STREET, TURN RIGHT INTO BANKET STREET, TURN LEFT INTO BREE STREET, TURN LEFT INTO END STREET, TURN RIGHT INTO ROCKEY STREET, TURN RIGHT INTO SIVERWRIGHT AVENUE M2 EAST, RETURN BACK THE SAME ROUTE TO VOSLOORUS LESEDI TAXI RANK.

- 7.1.1.5. VOSLOORUS TRANSFER TAXI RANK (Origin), JOHANNESBURG JACK MINCER TAXI RANK (Destination) -GPEMM(VBDTA)3101A1(10010V1001YI10057214)FROM VOSLOORUS TRANSFER TAXI RANK LOAD, PROCEED STRAIGHT INTO N3, PROCEED STRAIGHT INTO M2 WEST PROCEED OFF RAMP LEFT INTO CLEVELAND DROP OFF, RETURN BACK TO M2 WEST OFF RAMP LEFT INTO BENROSE DROP OFF, RETURN BACK TO M2 WEST PROCEED STRAIGHT AND OFF RAMP LEFT INTO JOE SLOVO DRIVE PROCEED AND TURN LEFT INTO ANDERSON STREET DROP OFF, TURN RIGHT INTO TROYE STREET DROP OFF, TURN LEFT INTO JEPPE STREET DROP OFF, TURN RIGHT INTO KRUIS STREET DROP OFF, TURN RIGHT INTO BREE STREET DROP OFF AND TURN LEFT INTO WANDERERS STREET DROP OFF, TURN RIGHT INTO PLEIN STREET DROP OFF PROCEED STRAIGHT INTO VANDERERS STREET DROP OFF, TURN RIGHT INTO PLEIN STREET DROP OFF PROCEED STRAIGHT INTO JOHANNESBURG JACK MINCER TAXI RANK DROP OFF AND LOAD. IN RETURN TURN RIGHT INTO PLEIN STREET, TURN RIGHT INTO BANKET STREET, TURN LEFT INTO BREE STREET, TURN LEFT INTO PLEIN STREET, TURN RIGHT INTO BANKET STREET, TURN RIGHT INTO BREE STREET, TURN LEFT INTO PLEIN STREET, TURN RIGHT INTO BANKET STREET, TURN RIGHT INTO BREE STREET, TURN LEFT INTO PLEIN STREET, TURN RIGHT INTO BANKET STREET, TURN RIGHT INTO SIVERWRIGHT AVENUE M2 EAST, RETURN BACK THE SAME ROUTE TO VOSLOORUS TRANSFER TAXI RANK.
- 7.1.1.6. Vosloorus Taxi Rank (Origin), JOHANNESBURG JACK MINCER TAXI RANK (Destination) -GPEMM(VBDTA)3102(10017V1001YI10057215)FROM VOSLOORUS SEBENZA TAXI RANK LOAD, TURN RIGHT INTO SAM SEKOATI STREET, TURN RIGHT INTO BARRY MARIAS STREET AND TURN LEFT INTO N3 , PROCEED STRAIGHT INTO M2 WEST PROCEED OFF RAMP LEFT INTO CLEVELAND DROP OFF, RETURN BACK TO M2 WEST OFF RAMP LEFT INTO BENROSE DROP OFF, RETURN BACK TO M2 WEST PROCEED STRAIGHT AND OFF RAMP LEFT INTO JOE SLOVO DRIVE PROCEED AND TURN LEFT INTO MOSELEY STREET DROP OFF TURN RIGHT INTO END STREET DROP OFF, TURN LEFT INTO JEPPE STREET DROP OFF PROCEED STRAIGHT AND TURN RIGHT INTO KRUIS STREET DROP OFF, TURN RIGHT INTO BEE STREET DROP OFF AND TURN LEFT INTO WANDERERS STREET DROP OFF, TURN RIGHT INTO BEIN STREET DROP OFF PROCEED STRAIGHT INTO JOHANNESBURG JACK MINCER TAXI RANK DROP OFF AND LOAD. IN RETURN TURN RIGHT INTO PLEIN STREET, TURN RIGHT INTO BANKET STREET, TURN LEFT INTO BREE STREET, TURN LEFT INTO PLEIN STREET, TURN RIGHT INTO BANKET STREET, TURN LEFT INTO BREE STREET, TURN LEFT INTO PLEIN STREET, TURN RIGHT INTO BANKET STREET, TURN LEFT INTO BREE STREET, TURN LEFT INTO PLEIN STREET, TURN RIGHT INTO BANKET STREET, TURN RIGHT INTO SIVERWRIGHT AVENUE M2 EAST, RETURN BACK THE SAME ROUTE TO VOSLOORUS TRANSFER TAXI RANK.
- 7.1.1.7. VOSLOORUS TRANSFER TAXI RANK (Origin), JOHANNESBURG JACK MINCER TAXI RANK (Destination) -GPEMM(VBDTA)3101(10010V1001YI10057213)FROM VOSLOORUS TRANSFER TAXI RANK LOAD, PROCEED STRAIGHT INTO N3, PROCEED STRAIGHT INTO M2 WEST PROCEED OFF RAMP LEFT INTO CLEVELAND DROP OFF, RETURN BACK TO M2 WEST OFF RAMP LEFT INTO BENROSE DROP OFF, RETURN BACK TO M2 WEST PROCEED STRAIGHT AND OFF RAMP INTO JOE SLOVO DRIVE PROCEED AND TURN LEFT INTO MOSELEY STREET DROP OFF TURN RIGHT INTO END STREET DROP OFF, TURN LEFT INTO JEPPE STREET DROP OFF PROCEED STRAIGHT AND TURN RIGHT INTO END STREET DROP OFF, TURN RIGHT INTO BREE STREET DROP OFF AND TURN LEFT INTO WANDERERS STREET DROP OFF, TURN RIGHT INTO PLEIN STREET DROP OFF PROCEED STRAIGHT INTO JOHANNESBURG JACK MINCER TAXI RANK DROP OFF AND LOAD. IN RETURN TURN RIGHT INTO PLEIN STREET, TURN RIGHT INTO BANKET STREET, TURN LEFT INTO BREE STREET, TURN LEFT INTO END STREET, TURN RIGHT INTO BANKET STREET, TURN LEFT INTO BREE STREET, TURN LEFT INTO END STREET, TURN RIGHT INTO BANKET STREET, TURN LEFT INTO BREE STREET, TURN LEFT INTO END STREET, TURN RIGHT INTO BANKET STREET, TURN RIGHT INTO SIVERWRIGHT AVENUE M2 EAST, RETURN BACK THE SAME ROUTE TO VOSLOORUS TRANSFER TAXI RANK.

7.1.1.8. VOSLOORUS TRANSFER TAXI RANK (Origin), Nqutu Taxi Rank (Destination) -GPEMM(VBDTA)3126.INP(10010V2001A010119233)FROM VOSLOORUS TRANSFER TAXI RANK LOAD, TURN RIGHT INTO BARRY MARAIS ROAD, TURN LEFT INTO N3 FREEWAY, PASS HEIDELBURG AND TURN LEFT INTO R23, PASS THE FOLLOWING TOWNS :BALFOUR, GREYLINGSTAD, STANDERTON, VOLKSRAST, PROCEED STRAIGHT AND JOIN N11, PASS NEWCASTLE, TURN LEFT INTO DUNNOUSER, TURN LEFT INTO R621, DUNDEE ROAD, TURN LEFT INTO DUNDEE TAXI RANK DROP OFF, RETURN BACK TO R621, TURN LEFT INTO R68, PROCEED STRAIGHT INTO NQUTU TAXI RANK DROP OFF AND LOAD AND RETURN BACK SAME ROUTE TO VOSLOORUS TRANSFER TAXI RANK. ALTERNATIVE RETURN ROUTE: FROM NQUTHU TAXI RANK TURN RIGHT INTO R34, PROCEED STRAIGHT INTO

ALTERNATIVE RETORN ROUTE: FROM NOUTHUTAXI RANK TURN RIGHT INTO R34, PROCEED STRAIGHT INTO BLOOD RIVER, PROCEEED STRAIGHT INTO UTRECHT, PROCEED STRAIGHT AND JOIN N11, BACK SAME ROUTE TO VOSLOORUS TRANSFER TAXI RANK.

- 7.1.1.9. VOSLOORUS TRANSFER TAXI RANK (Origin), Newcastle Taxi Rank (Destination) -GPEMM(VBDTA)3133.INP(10010V20018Z10119234)FROM VOSLOORUS TRANSFER TAXI RANK LOAD, TURN RIGHT INTO BARRY MARAIS ROAD,TURN LEFT INTO N3 FREEWAY, PASS HEIDELBURG AND TURN LEFT INTO R23, PASS THE FOLLOWING TOWNS: BALFOUR, GREYLINGSTAD, STANDERTON, VOLKSRAST, PROCEED STRAIGHT AND JOIN N11, PROCEED STRAIGHT INTO NEWCASTLE TAXI RANK DROP OFF AND LOAD AND RETURN BACK SAME ROUTE TO VOSLOORUS TRANSFER TAXI RANK.
- 7.1.1.1 VOSLOORUS TRANSFER TAXI RANK (Origin), Dennilton (Greater Groblersdal Rural) (Destination) -GPEMM(VBDTA)3137.INP(10010V8200UX10119236)FROM DUNSWARTSTATION TAXI RANK LOAD, PROCEED

STRAIGHT INTO ATLAS ROAD, TURN RIGHT INTO N12 FREEWAY OFF-RAMP, PROCEED STRAIGHT INTO OLD PRETORIA ROAD R25, PROCEED STRAIGHT INTO BAPSFONTEIN DROP OFF, PROCEED STRAIGHT INTO BRONKHORSPRUIT DROP OFF, PROCEED STRAIGHT INTO VERENA DROP OFF, PROCEED STRAIGHT INTO DENNILTON TAXI RANK DROP OFF AND LOAD, AND RETURN BACK THE SAME ROUTE TO VOSLOORUS TRAN SFER TAXI RANK.

7.1.1.1 VOSLOORUS TRANSFER TAXI RANK (Origin), Nkandla Taxi Rank (Destination) -GPEMM(VBDTA)3141.INP(10010V20019Z10119238)FROM VOSLOORUS TRANSFER TAXI RANK LOAD, TURN RIGHT INTO BARRY MARAIS ROAD, TURN LEFT INTO N3, PASS HEIDELBURG, PROCEED STRAIGHT AND OFF RAMP INTO R23, PROCEED STRAIGHT INTO BALFOUR, PROCEED STRAIGHT AND PASS STANDERTON,TURN RIGHT INTO N11, TURN LEFT INTO R34, PROCEED STRAIGHT INTO UTRECHT, PROCEED STRAIGHT AND PASS BLOOD RIVER, PROCEED STRAIGHT AND PASS NQUTHU,PROCEED STRAIGHT AND TURN RIGHT INTO PROCEED STRAIGHT INTO F0/3 ROAD, PROCEED STRAIGHT INTO FORTRUIS SHOP,DROP OFF, PROCEED STRAIGHT INTO NKANDLA, TURN RIGHT INTO NKANDLA TAXI RANK DROP OFF AND LOAD AND RETURN BACK SAME ROUTE TO VOSLOORUS TRANSFER TAXI RANK.

- 7.1.1.1 VOSLOORUS TRANSFER TAXI RANK (Origin), Babanango Taxi Rank (Destination) -GPEMM(VBDTA)3142.INP(10010V20019R10119240)FROM VOSLOORUS TRANSFER TAXI RANK LOAD TURN RIGHT INTO BARRY MARAIS ROAD, TURN LEFT INTO N3, PASS HEIDELBURG, TURN LEFT INTO R23, PASS BALFOUR, GREYLINGSTAD, STANDERTON, VOLKRAST, PROCEED STRAIGHT AND JOIN N11, TURN LEFT INTO UTRECHT R34, PROCEED STRAIGHT INTO BLOOD RIVER, PROCEED STRAIGHT INTO NQUTHU TAXI RANK, PROCEED STRAIGHT INTO BABANANGO TAXI RANK DROP OFF AND LOAD AND RETURN BACK SAME ROUTE TO VOSLOORUS TRANSFER TAXI RANK.
- 7.1.1.1 VOSLOORUS TRANSFER TAXI RANK (Origin), Dundee Taxi Rank (Destination) -GPEMM(VBDTA)3143.INP(10010V2001AT10119241)FROM VOSLOORUS TRANSFER TAXI RANK LOAD, TURN RIGHT INTO BARRY MARAIS ROAD, TURN LEFT INTO N3, PASS HEIDELBURG, TURN LEFT INTO R23, PASS BALFOUR, GREYLINGSTAD, STANDERTON, VOLKRAST, PROCEED STRAIGHT AND JOIN N11, PASS NEW CASTLE, TURN LEFT INTO DUNHOUSER R621, TURN LEFT INTO DUNDEE TAXI RANK DROP OFF AND LOAD AND RETURN BACK SAME ROUTE TO VOSLOORUS TRANSFER TAXI RANK.
- 7.1.1.1 VOSLOORUS TRANSFER TAXI RANK (Origin), Nongoma Taxi Rank (Destination) -GPEMM(VBDTA)3144.INP(10010V20019H10119242)FROM VOSLOORUS TRANSFER TAXI RANK LOAD, TURN RIGHT INTO BARRY MARAIS ROAD, TURN LEFT INTO N3, PASS HEIDELBURG, TURN LEFT INTO R23, PASS BALFOUR, GREYLINGSTAD, STANDERTON, BOMBARD STREET, HANDEL STREET, BOTHA ROAD, STANDERTON TOWN, VOLKRAST, JUBERT LAINGSNER VOLKRAST TOWNPROCEED STRAIGHT AND JOIN N11, TURN LEFT INTO R34, PASS UTRECHT ROAD, TURN LEFT INTO BLOOD RIVER, PROCEED STRAIGHT INTO VRYHEID TOWN, TURN LEFT INTO HLOBANE R69, PASS ALFA, PASS NGOME, TURN RIGHT INTO R618, PROCEED STRAIGHT INTO NONGOMA TAXI RANK DROP OFF AND LOAD AND RETURN BACK SAME ROUTE TO VOSLOORUS TRANSFER TAXI RANK.
- 7.1.1.1 DUNSWART STATION TAXI RANK (Origin), ELANDSFONTEIN STATION TAXI RANK (Destination) GPEMM (VBDTA)3107A1(1001JS1000IP00057226)FROM DUNSWART TAXI RANK LOAD,TURN LEFT INTO MAIN REEF ROAD,PROCEED STRAIGHT INTO CASON ROAD,TURN RIGHT INTO PRETORIA ROAD, PROCEED STRAIGHT INTO JET PARK ROAD,TURN RIGHT INTO JET PARK ROAD,TURN LEFT INTO JET PARK ROAD,INTO ELANDSFONTEIN TAXI RANK DROP OFF AND LOAD,AND RETURN BACK SAME ROUTE TO DUNSWART TAXI RANK.
- 7.1.1.1 MAILULA TAXI RANK(VOSLOORUS) (Origin), BOKSBURG TOWN MARKET TAXI RANK (Destination) GPEMM (VBDTA)3111(10022Q1001NW00057227)FRÓM VOSLOORUS MAILULA TAXI RANK LOAD, TURN RÍGHT INTO ROETS DRIVE, TURN LEFT INTO MOAGI STREET, TURN RIGHT INTO GAMPU STREET, TURN RIGHT INTO MABASO STREET, PROCEED STRAIGHT AND JOIN M.C. BOTHA DRIVE, PROCEED STRAIGHT AND JOIN BARRY MARAIS DRIVE, TURN RIGHT INTO OLD HEIDELBURG ROAD, TURN LEFT INTO HEIDELBURG ROAD, PROCEED STRAIGHT AND PASS VEGIELAND DROP OFF AND LOAD , TURN RIGHT INTO NORTH BOUNDARY ROAD, TURN RIGHT INTO AGULHAAS STREET PASS GROENEVALE AND KLIPOORTJIE DROP OFF AND LOAD TURN LEFT INTO RONDEBULT DROP OFF AND LOAD, PROCEED STRAIGHT AND OFF RAMP INTO M46, TURN LEFT INTO COMMISSIONER STREET INTO EAST RAND STATION DROP OFF AND LOAD, RETURN BACK TO COMMISSIONER STREET, TURN LEFT INTO RISSIK STREET, PROCEED STRAIGHT INTO COMET ROAD, PROCED STRAIGHT AND TURN RIGHT INTO RONDEBULT ROAD PROCEED STRAIGHT AND TURN LEFT INTO RIETFONTEIN DROP OFF AND LOAD DROP OFF AND LOAD, PROCEED STRAIGHT INTO EAST RAND MALL DROP OFF AND LOAD, TURN RIGHT INTO NORTH RAND ROAD, PROCEED STRAIGHT AND TURN RIGHT INTO PRITCHARD STREET, PROCEED STRAIGHT AND TURN RIUGHT INTO LEEWPOORT STREET, TURN LEFT INTO PRETORIA ROAD, TURN LEFT INTO ADDERLEY ROAD INTO BOKSBURG TAXI RANK DROP OFF AND LOAD AND RETURN BACK SAME ROUTE TO MAILULA TAXI RANK (VOSLOORUS).

- 7.1.1.1 VOSLOORUS TRANSFER TAXI RANK (Origin), BOKSBURG TOWN MARKET TAXI RANK (Destination) GPEMM (VBDTA)3111 A1(10010V1001NW00057228)FROM VOSLOORUS TRANSFER TAXI RANK LOAD, PROCEED STRAIGHT INTO BARRY MARAIS DRIVE, TURN LEFT INTO VILLA LIZA DROP OFF AND LOAD ALONG THE ROUTE, PROCEED STRAIGHT INTO DAWN PARK DROP OFF AND LOAD ALONG THE ROUTE, TURN LEFT INTO RONDEBULT, TURN RIGHT INTO KING FISHER STREET, PROCEED STRAIGHT AND PASS SUNWARD PARK HOSPITAL DROP OFF AND LOAD ALONG THE ROUTE , TURN LEFT INTO TRICHART STREET, PROCEED STRAIGHT AND PASS PARK RAND DROP OFF AND LOAD, TURN LEFT INTO ADDERLEY ROAD INTO BOKSBURG TAXI RANK DROP OFF AND LOAD AND RETURN BACK SAME ROUTE TO VOSLOORUS TAXI RANK.
- 7.1.1.1 VOSLOORUS TRANSFER TAXI RANK (Origin), DUNSWART STATION TAXI RANK (Destination) GPEMM (VBDTA)3113(10010V1001JS00057229)FROM VOSLOORUS TRANSFER TAXI RANK LOAD,PROCEED STRAIGHT INTO BARRY MARAIS ROAD,PROCEED STRAIGHT INTO OLD HEIDELBURG ROAD DROP OFF AND LOAD,PROCEED STRAIGHT WITH BARRY MARAIS DRIVE,TO VILLA LIZA DROP OFF AND LOAD,PROCEED STRAIGHT INTO DAWN PARK DROP OFF AND LOAD,PROCEED STRAIGHT INTO HOLOMISA DROP OFF AND LOAD,PROCEED STRAIGHT INTO BOKSBURG PRISON DROP OFF AND LOAD,PROCEED STRAIGHT INTO VAN DYK ROAD,PROCEED STRAIGHT INTO ATLAS ROAD,PROCEED STRAIGHT INTO PAUL SMITH ROAD,PROCEED STRAIGHT INTO INDUSTRIAL SITE DROP OFF AND LOAD,TURN LEFT INTO 14TH AVENUE,TURN LEFT INTO MAIN REEF ROAD,INTO DUNSWART STATION TAXI RANK DROP OFF AND LOAD.
- 7.1.1.1 VOSLOORUS TRANSFER TAXI RANK (Origin), DUNSWART STATION TAXI RANK (Destination) GPEMM (VBDTA)3113 A1(10010V1001JS00057230)FROM VOSLOORUS TRANSFER TAXI RANK LOAD,PROCEED STRAIGHT INTO BARRY MARAIS ROAD,PROCEED STRAIGHT INTO OLD HEIDELBURG ROAD DROP OFF AND LOAD,PROCEED STRAIGHT WITH BARRY MARAIS DRIVE,TO VILLA LIZA DROP OFF AND LOAD,PROCEED STRAIGHT INTO DAWN PARK DROPOFF AND LOAD,PROCEED STRAIGHT INTO HOLOMISA DROP OFF AND LOAD,PROCEED STRAIGHT INTO BOKSBURG PRISON DROP OFF AND LOAD,PROCEED STRAIGHT INTO VAN DYK ROAD, TURN LEFT INTO BAKPAN ROAD,TURN RIGHT INTO COMMISSIONER STREET INTO LEVER BROTHERS DROP OFF AND LOAD,PASS COLGATE PALMOLIVE,PROCEED STRAIGHT AND TURN LEFT INTO MAIN REEF ROAD INTO DUNSWART STATION TAXI RANK DROP OFF AND LOAD AND RETURN BACK SAME ROUTE TO VOSLOORUS TRANSFER TAXI RANK.
- 7.1.1.2 DUNSWART STATION TAXI RANK (Origin), KEMPTON PARK STATION TAXI RANK (Destination) -GPEMM(VBDTA)3114(1001JS1001K600057231)FROM DUNSWART TAXI RANK LOAD,TURN LEFT INTO MAIN REEFR ROAD,PROCEED STRAIGHT INTO CASON ROAD,PROCEED STRAIGHT AN DTUR RIGHT INTO RIETFONTEIN ROAD,PROCFEED TRAIGHT INTO R21,OFF RAMP INTO GRIFFITHS ROAD,TURNN RIGHT INTO GRIFFITHS ROAD,TURN LEFT INTO JONES ROAD,PROCEED STRAIGHT AND PASS EMPERORS PALACE DROP OFF AND LOAD,TURN RIGHT INTO PRETORIA ROAD, PROCEED STRAIGHT INTO RHODES FIELD DROP OFF AND LOAD,TURN LEFT INTO KEMPTON PARK STATION TAXI RANK DROP OFF AND LOAD AND RETURN BACK SAME ROUTE TO DUNSWART TAXI RANK.

ALTERNATIVE RETURN ROUTE: FROM TAXI RANK TURN LEFT INTO PRETORIA ROAD, TURN RIGHT INTO CENTRAL AVENUE, TURN RIGHT INTO LANGENHOVEN ROAD, TURN LEFT INTO ALBETROS STREET, PROCEED STRAIGHT AND OFF RAMP INTO R23 BENONI ROAD, TURN RIGHT INTO ATLAS ROAD, PROCEED STRAIGHT INTO M43, TURN LEFT INTO COMMISSIONER STREET, TURN RIGHT INTO MAIN REEF ROAD INTO DUNSWART TAXI RANK.

7.1.1.2 ZONKIZIZWE EXTENSION 2 (SUNRISE) (Origin), GERMISTON STATION MAIN TAXI RANK (Destination) -GPEMM(VBDTA)3115(10022R1001N300057232)FROM ZONKIZIZWE EXTENSION 2(SUNRISE) TEMPORARY ALLOCATED TAXI RANK LOAD,PROCEED STRAIGHT INTO KHOTSO STREET,TURN LEFT INTO MERCURY STREET AND VERNUS STREET DROP OFF AND LOAD,PROCEED STRAIGHT INTO BIERMAN STREET,PROCEED STRAIGHT AND JOIN BRICKFIELD ROAD,PROCEED STRAIGHT AND JOIN LEONDALE ROAD DROP OFF AND LOAD,PROCEED STRAIGHT AND JOIN OSBORN ROAD DROP OFF AND LOAD,TURN LEFT INTO ROSSOUW STREET,PROCEED STRAIGHT AND JOIN WADEVILLE ROAD,TURN LEFT INTO DAVIDSON STREET,PRPOCEED STRAIGHT AND TURN LEFT INTO DEKEMA STREET,PROCEED STRAIGHT AND TURN LEFT INTO OSBORN STREET,PROCEED STRAIGHT AND JOIN OLIVIER ROAD,PROCEED STRAIGHT INTO VOORTREKKER STREET,TURN LEFT INTO ELSBURG ROAD DROP OFF AND LOAD,PROCEED STRAIGHT INTO MEYER STREET DROP OFF AND LOAD,TURN RIGHT INTO JACK STREET DROP OFF AND LOAD,PROCEED STRAIGHT AND JOIN PARK,TURN RIGHT INTO RAILWAY STREET TURN LEFT INTO GERMISTON STATION TAXI RANK DROP OFF AND LOAD.

RETURN ROUTE: FROM THE TAXI RANK TURN RIGHT INTO PLANTATION ROAD, TURN LEFT INTO RAILWAY STREET,TURN RIGHT INTO LINTON JONES,TURN LEFT INTO VICTORIA STREET,TURN LEFT INTO ELSBURG AND RETURN BACK THE SAME ROUTE TO ZONKIZIZWE EXTENION 2 (SUNRISE) TEMPORARY ALLOCATED TAXI RANK.

7.1.1.2 VOSLOORUS TRANSFER TAXI RANK (Origin), ALBERTON TAXI RANK (Destination) -GPEMM(VBDTA)3116(10010V10010U00057233)FROM VOSLOORUS TRANSFER TAXI RANK LOAD, PROCEED

STRAIGHT INTO N3,PROCEED STRAIGHT AND OFF RAMP INTO GREY AVENUE,TURN LEFT INTO KRITZINGER ROAD,PROCEED STRAIGHT AND TURN RIGHT INTO KRITZINGER ROAD DROP OFF AND LOAD,TURN RIGHT INTO BLOWTALP STREET,PROCEED STRAIGHT AND TURN LEFT INTO RADIO ROAD DROP OFF AND LOAD,TURN RIGHT INTO ANDRIES PRETORIUS ROAD DROP OFF AND LOAD,TURN LEFT INTO 2ND AVENUE DROP OFF AND LOAD,TURN RIGHT INTO HENDRICK POT GIETER DROP OFF AND LOAD,TURN LEFT INTO 7TH STREET,PROCEED STRAIGHT AND JOIN REDRUTHN STREET DROP OFF AND LOAD,TURN LEFT INTO CLINTON ROAD,PROCEED STRAIGHT INTO SHOPRITE DROP OFF AND LOAD,PROCEEE TRAIGHT INTO UNION HOSPITAL DROP OFF AND LOAD,TURN RIGHT INTO RINGPAD WEG,TURN LEFT INTO HELSTON ROAD,TURN RIGHT INTO VOORTREKKER STREET,TURN LEFT INTO RING ROAD EAST INTO ALBERTON TAXI RANK DROP OFF AND LOAD.

RETURN ROUTE: FROM TAXI RANK TURN LEFT INTO PADSTOW STREET, TURN LEFT INTO VOORTREKKER STREET, TURN RIGHT INTO RING ROAD EAST, TURN LEFT INTO HEIDELBURG ROAD, PROCEED STRAIGHT AND OFF RAMP INTO N3, OFF RAMP INTO VOSLOORUS, TURN RIGHT INTO BARRY MARAIS DRIVE INTO VOSLOORUS TRANSFER TAXI RANK.

ALTERNATIVE RETURN ROUTE:FROM TAXI RANK RETURN UNTIL BARRY MARAIS DRIVE, TURN RIGHT INTO M.C. BOTHA DRIVE, TURN LEFT INTO SAM SEKOATI DRIVE, TURN RIGHT INTO MASIANOKE STREET,PROCEED STRAIGHT AND PASS KINGDOM HALL,PROCEED TRAIGHT AND TURN LEFT INTO MOAGI STREET,PROCEED STRAIGHT AND TURN RIGHT INTO ROETS DRIVE DROP OFF AND LOAD,PROCEED STRAIGHT AND TURN RIGHT INTO DIBETSO STREET DROP OFF AND LOAD,TURN LEFT INTO MOAGI STREET,TURN RIGHT INTO HATTINGH DRIVE,TURN LEFT INTO M.C.BOTHA DRIVE INTO VOSLOORUS TRANSFER TAXI RANK DROP OFF AND LOAD.

7.1.1.2 VOSLOORUS TRANSFER TAXI RANK (Origin), ALBERTON TAXI RANK (Destination) - GPEMM(VBDTA)3116 A1(10010V10010U00057234)FROM VOSLOORUS TRANSFER TAXI RANK LOAD, PROCEED STRAIGHT INTO N3,OFF RAMP INTO HEIDELBURG ROAD,TURN RIGHT INTO HEIDELBURG ROAD ,TURN LEFT INTO VEREENIGING ROAD,TURN RIGHT INTO ANDRE MARIUS STREET,PROCEED STRAIGHT AND JOIN BOSWORTH STREET DROP OFF AND LOAD,TURN RIGHT INTO POT GIETER STREET DROP OFF AND LOAD,TURN RIGHT INTO DAN JACOBS STREET,TURN LEFT INTO VEREENIGING ROAD,TURN LEFT INTO HEIDELBURGB ROAD,TURN RIGHT INTO VOORTREKKER STREET,TURN RIGHT INTO RING ROAD EAST,INTO ALBERTON TAXI RANK DROP OFF AND LOAD AND RETURN BACK SAME ROUTE TO VOSLOORUS TRANSFER TAXI RANK.

ALTERNATIVE RETURN ROUTE: FROM TAXI RANK TURN LEFT INTO PADSTOW STREET, TURN LEFT INTO VOORTREKKER STREET, TURN RIGHT INTO RING ROAD EAS, TURN LEFT INTO HEIDELBURG ROAD, PROCEED STRAIGHT AND PASS LEONDALE, ROODEKOP, TURN RIGHT INTO OLD HEIDELBURG ROAD, TURN RIGHT INTO LEONDALE ROAD, TURN RIGHT INTO BRINKFIELD STREET, TURN LEFT INTO MOAGI STREET, INTO SPRUITVIEW SHOPPING COMPLEX DROP OFF AND LOAD, TURN LEFT INTO NOMBHELA DRIVE, PROCEED STRAIGHT AND TURN LEFT INTO M.C. BOTHA DRIVE INTO VOSLOORUS TRANSFRER TAXI RANK DROP OFF AND LOAD.

7.1.1.2 VOSLOORUS TRANSFER TAXI RANK (Origin), GERMISTON STATION MAIN TAXI RANK (Destination) -GPEMM(VBDTA)3117(10010V1001N300057235)FROM VOSLOORUS TRANSFER TAXI RANK LOAD, TURN RIGHT INTO BARRY MARAIS STREET, TURN RIGHT INTO OLD HEIDELBURG ROAD, TURN LEFT INTO HEIDELBURG ROAD, PROCEEED STRAIGHT INTO PLANTATION FARM DROP OFF AND LOAD, PROCEED STRAIGHT AND PASS RONDEBULT SCHOOL DROP OFF AND LOAD, PROCEED STRAIGHT INTO VEGIELAND DROP OFF AND LOAD, PROCEED STRAIGHT INTO ELSPARK PICK'N PAY DROP OFF AND LOAD, PROCEED STRAIGHT INTO GRACELAND DROP OFF AND LOAD, PROCEED STRAIGHT AND TURN LEFT INTO BURG ROAD, TURN RIGHT INTO VOORTREKKER STREET, TURN RIGHT INTO VOORTRELKKER STREET, PROCEED STRAIGHT AND PASS ELISBSURG STATION DROP OFF AND LOAD, TURN LEFT INTO ELSBURG ROAD, PROCEED STRAIGHT AND PASS PARK HILL, PROCEED STRAIGHT AND JOIN PRESIDENT STREET, PROCEED STRAIGHT AND JOIN MEYER STREET DROP OFF AND LOAD, PROCEED STRAIGHT AND JOIN JACK STREET DROP OFF, TURN RIGHT INTO RAILWAY STREET, TURN LEFT INTO PLANTATION STREET INTO GERMISTON STATION TAXI RANK DROP OFF AND LOAD.

RETURN ROUTE: FROM THE TAXI RANK,TURN LEFT INT0 RAILWAY STREET,TURN LEFT INTO LINTON JONES STREET,PROCEED STRAIGHT AND JOIN LOWER STREET,TURN RIGHT INTO ELBURG ROAD, TURN LEFT INTO HEIDELBURG ROAD AND RETURN BACK SAME ROUTE TO VOSLOORUS TRANSFER TAXI RANK.

7.1.1.2 MAILULA TAXI RANK(VOSLOORUS) (Origin), GERMISTON STATION MAIN TAXI RANK (Destination) -GPEMM(VBDTA)3118(10022Q1001N300057236)FROM MAILULA TAXI RANK LOAD,TURN LEFT INTO MAHOOADISA ROAD,TURN RIGHT INTO BIERMAN STREET,PROCEEED STRAIGHT INTO BRINKFIELD STREET,PROCEED STRAIGHT INTO LEONDALE ROAD,PROCEED STRAIGHT AND TURN LEFT INTO OLD HEIDELBURG ROAD,TURN RIGHT INTO VAN DYK ROAD,TURN LEFT INTO OSBORN ROAD,PROCEED STRAIGHT INTO OLIVER STREET DROP OFF, PROCEED STRAIGHT INTO VOORTREKKER STREET,TURN LEFT INTO ELIBURG ROAD,PROCEED STRAIGHT INTO PRESIDENT STREET,TURN LEFT INTO MEYER STREET DROP OFF,TURN RIGHT INTO JACK STREET,TURN RIGHT INTO RAILWAY STREET,TURN LEFT INTO PLANTATION STREET INTO GERMISTON STATION TAXI RANK DROP OFF AND LOAD AND RETURN BACK SAME ROUTE TO MAILULA TAXI RANK.

- 7.1.1.2 VOSLOORUS LESEDI TAXI RANK (Origin), GERMISTON STATION MAIN TAXI RANK (Destination) -GPEMM(VBDTA)3119(1002201001N300057237)FROM VOSLOORUS LESEDI TAXI RANK LOAD,TURN RIGHT INTO M.C BOTHA ROAD,PROCEED STRAIGHT AND JOIN BARRY MARAIS, TURN LEFT INTO OLD HEIDELBERG ROAD, PROCEED STRAIGHT AND TURN RIGHT TO VAN DYK ROAD,TURN LEFT INTO OSBORN STREET, PROCEED STRAIGHT INTO OLIVER STREET DROP OFF, PROCEED STRAIGHT INTO VOORTREKKER STREET,TURN LEFT INTO ELISBURG ROAD,PROCEED STRAIGHT INTO PRESIDENT STREET,TURN LEFT INTO MEYER STREET DROP OFF,TURN RIGHT INTO JACK STREET,TURN RIGHT INTO RAILWAY STREET,TURN LEFT INTO PLANTATION STREET INTO GERMISTON STATION TAXI RANK DROP OFF AND LOAD AND RETURN BACK SAME ROUTE TO VOSLOORUS LESEDI TAXI RANK.
- 7.1.1.2 SPRUITVIEW SHOPPING CENTRE (Origin), GERMISTON STATION MAIN TAXI RANK (Destination) -GPEMM(VBDTA)3120(1001US1001N300057238)FROM SPRUITVIEW SHOPPING COMPLEX TAXI RANK LOAD, TURN RIGHT INTO MOAGI STREET, TURN RIGHT INTO BRICKFIELD STREET, PROCEED STRAIGHT INTO LEONDALE ROAD, PROCEED STRAIGHT AND PASS PHUMULA, PROCEED STRAIGHT INTO OSBORN ROAD, PROCEED STRAIGHT INTO OLIVIER STREET, PROCEED STRAIGHT INTO VOORTREKKER STREET, PROCEED STRAIGHT INTO TURN LEFT INTO ELSBURG ROAD, PROCEED STRAIGHT AND PASS PARK HILL, PROCEED STRAIGHT AND JOIN PRESIDENT STREET, PROCEED STRAIGHT AND DASS PARK HILL, PROCEED STRAIGHT AND JOIN PRESIDENT STREET, PROCEED STRAIGHT AND DASS PARK HILL, PROCEED STRAIGHT AND JOIN PRESIDENT STREET, PROCEED STRAIGHT AND DASS PARK HILL, PROCEED STRAIGHT AND JOIN PRESIDENT STREET, PROCEED STRAIGHT AND DASS PARK HILL, PROCEED STRAIGHT AND JOIN PRESIDENT STREET, PROCEED STRAIGHT AND PASS PARK HILL, PROCEED STRAIGHT AND JOIN PRESIDENT STREET, PROCEED STRAIGHT AND DASS PARK HILL, PROCEED STRAIGHT AND JOIN PRESIDENT STREET, PROCEED STRAIGHT AND DASS PARK HILL, PROCEED STRAIGHT AND JOIN PRESIDENT STREET, PROCEED STRAIGHT AND DASY STREET, TURN LEFT INTO PLANTATION STREET INTO GERMISTON STATION TAXI RANK DROP OFF AND LOAD. RETURN ROUTE: FROM THE TAXI RANK, TURN LEFT INTO RAILWAY STREET, TURN LEFT INTO LINTON JONES STREET, PROCEED STRAIGHT AND JOIN LOWER STREET, TURN RIGHT INTO ELBURG ROAD, TURN LEFT INTO HEIDELBURG ROAD AND RETURN BACK AME ROUTE TO SPRUITVIEW SHOPPING COMPLEX TAXI RANK.
- 7.1.1.2 PHUMULA TEMPORARY ALLOCATED TAXI RANK (Origin), JOHANNESBURG JACK MINCER TAXI RANK (Destination) - GPEMM(VBDTA)3121(10022S1001YI10057239)FROM PHUMULA TEMPORARY ALLOCATED TAXI RANK LOAD, TURN LEFT INTO OLD HEIDELBURG ROAD, PROCEED STRAIGHT AND PASS ROODEKOP DROP OFF, PROCEED STRAIGHT AND TURN RIGHT INTO N3, PROCEED STRAIGHT INTO M2 WEST, TURN LOEFT INTO JOE SLOVO DRIVE, TURN LEFT INTO SIMMET STREET DROP OFF, PROCEED STRAIGHT INTO JEPPE STREET DROP OFF, TURN RIGHT INTO KRUIS STREET DROP OFF, TURN RIGHT INTO WANDERERS STREET DROP OFF, TURN RIGHT INTO PLEIN STREET DROP OFF, TURN RIGHT INTO WANDERERS STREET DROP OFF, TURN RIGHT INTO PLEIN STREET DROP OFF, TURN RIGHT INTO KLEIN STREET DROP OFF, TURN LEFT INTO BREE STREET DROP OFF, TURN LEFT INTO TROY STREET DROP OFF, TURN LEFT INTO JACK MINCER TAXI RANK DROP OFF AND LOAD AND RETURN BACK SAME ROUTE TO PHUMULA TEMPORARY ALLOCATED TAXI RANK.
- 7.1.1.2 DUNSWART STATION TAXI RANK (Origin), Malandela(Tsakane) (Malandela) (Destination) -GPEMM(VBDTA)3122(1001JS10000900057240)FROM DUNSWART STATION TAXI RANK LOAD, TURNN RIGHT INTO MAINREEF ROAD, TURN LEFT INTO COMMISSIONER STREE, TURN LEFT INTO ATLAS STREET, PROCEED STRAIGHT INTO VAN DYK ROAD, TURN LEFT INTO JUBILLEE ROAD, PROCEED STRAIGHT INTO LOUW STREET, PROCEED STRAIGHT INTO R554 BRAKPAN ROAD, PROCEED STRAIGHT INTO CARNIVAL CITY DROP OFF AND LOAD, TURN RIGHT INTO HEIDELBURG ROAD, PROCEED STRAIGHT AND PASS DALPARK EXT.1 DROP OFF AND LOAD, PROCEED STRAIGHT INTO HEIDELBURG ROAD, TURN LEFT INTO GELUKSDAL ROAD DROP OFF AND LOAD, TURN RIGHT INTO 12TH STREET, PROCEED STRAIGHT AND JOIN ZULU STREET, TURN LEFT INTO MALANDELA STREET, TURN LEFT INTO MHLAMBE STREET, INTO MALANDELA TAXI RANK DROP OFF AND LOAD AND RETURN BACK SAME ROUTE TO DUNSWART TAXI RANK.
- 7.1.1.3 DUNSWART STATION TAXI RANK (Origin), DUDUZA TAXI RANK BAY NO.803 (Destination) -GPEMM(VBDTA)3122A1(1001JS1001V800057241)FROM DUNSWART STATION TAXI RANK LOAD, TURN RIGHT INTO MAIN REEF ROAD, TURN LEFT INTO COMMISSIONER STREE, TURN LEFT INTO ATLAS STREET, PROCEED STRAIGHT INTO VAN DYK ROAD, TURN LEFT INTO JUBILLEE ROAD, PROCEED STRAIGHT AND PASS CARNIVAL MALL DROP OFF AND LOAD, TURN RIGHT INTO HEIDELBURG ROAD, TURN LEFT INTO GELUKSDAL ROAD DROP OFF AND LOAD, TURN RIGHT INTO 12TH STREET, PROCEED STRAIGHT AND JOIN ZULU STREET, TURN LEFT INTO MALANDELA STREET DROP OFF AND LOAD, TURN LEFT INTO NDABEZITHA STRAIGHT DROP OFF AND LOAD, PROCEED STRAIGHT INTO DUDUZA TAXI RANJK DROP OFF AND LOAD. RETURN ROUTE: FROM TAXI RANK TURN LEFT INTO VLAKFONTEIN ROAD, PROCEED STRAIGHT INTO 12TH STREET, PROCEED STRAIGHT AND TURN LEFT INTO VLAKFONTEIN ROAD, PROCEED STRAIGHT INTO 12TH RIGHT INTO R23 BENONI, TURN LEFT INTO JUBILEE STREET AND RETURN SAME ROUTE TO DUNSWART TAXI RANK.
- 7.1.1.3 VALELISA TEMPORARY ALLOCATED TAXI RANK(DAWN PARK) (Origin), GERMISTON STATION MAIN TAXI RANK (Destination) - GPEMM(VBDTA)3123(10022T1001N300057242)FROM VALELISA TEMPORARY ALLOCATED TAXI RANK LOAD,PROCEED STRAIGHT INTO LAMA STREET,TURN RIGHT INTO WATERBUCK STREET,TURN RIGHT INTO ELEPHANT STREET,TURN LEFT INTO PATRIDGE STREET,PROCEED STRAIGHT INTO DAWN PARK TAXI RANK LOAD,RETURN BACK TO PATRIDGE STREET,TURN LEFT INTO BARRY MARAIS STREET,PROCEED STRAIGHT AND PASS HOLOMISA,TURN LEFT INTO EAST CENTRAL ROAD,PRO CEED STRAIGHT AND PASS WINDMILL PARK,TURN RIGHT INTO RONDEBULT ROAD,TURN LEFT INTO VAN DYK ROAD, PROCEED STRAIGHT AND TURN RIGHT INTO OLD HEIDELBURG ROAD,PROCEED STRAIGHT INTO ELSPARK PICK'N PAY DROP OFF AND LOAD,PROCEED STRAIGHT INTO GRACELAND DROP OFF AND LOAD,PROCEED STRAIGHT AND TURN 495

LEFT INTO BURG ROAD, TURN RIGHT INTO VOORTREKKER STREET, TURN RIGHT INTO VOORTREKKER STREET, PROCEED STRAIGHT AND PASS ELISBURG STATION DROP OFF AND LOAD, TURN LEFT INTO ELSBURG ROAD, PROCEED STRAIGHT AND PASS PARK HILL, PROCEED STRAIGHT AND JOIN PRESIDENT STREET, PROCEED STRAIGHT AND JOIN MEYER STREET DROP OFF AND LOAD, PROCEED STRAIGHT AND JOIN JACK STREET DROP OFF, TURN RIGHT INTO RAILWAY STREET, TURN LEFT INTO PLANTATION STREET INTO GERMISTON STATION TAXI RANK DROP OFF AND LOAD.

RETURN ROUTE: FROM THE TAXI RANK, TURN LEFT INTO RAILWAY STREET, TURN LEFT INTO LINTON JONES STREET, PROCEED STRAIGHT AND JOIN LOWER STREET, TURN RIGHT INTO ELBURG ROAD, TURN LEFT INTO HEIDELBURG ROAD, TURN LEFT INTO WEST CENTRAL, PROCEED STRAIGHT INTO SOUTH BOUNDARY, TURN RIGHT INTO EAST CENTRAL , AND RETURN BACK ROUTE TO VALELISA TEMPORARY ALLOCATED TAXI RANK(DAWN PARK)

7.1.1.3 SUNWARD PARK PICK' PAY TEMPORARY ALLOCATED TAXI RANK (Origin), GERMISTON STATION MAIN TAXI RANK (Destination) - GPEMM(VBDTA)3125(10022U1001N300057243)FROM SUNWARD PARK PICK 'N PAY TAXI RANK LOAD,PROCEED STRAIGHT INTO KING FISHER STREET, PROCEED STRAIGHT INTO FREEWAY PARK,TURN RIGHT INTO HEIDELBURG ROAD,PROCEED STRAIGHT INTO GRACELAND DROP OFF AND LOAD,PROCEED STRAIGHT AND TURN LEFT INTO BRUG STREET,TURN RIGHT INTO VOORTREKKER STREET DROP OFF AND LOAD,TURN LEFT INTO ELSBURG ROAD,PROCEED STRAIGHT INTO PRESIDENT STREET DROP OFF AND LOAD, PROCEED STRAIGHT AND JOIN MEYER STREET DROP OFF AND LOAD,PROCEED STRAIGHT AND JOIN JACK STREET DROP OFF,TURN RIGHT INTO RAILWAY STREET,TURN LEFT INTO PLANTATION STREET INTO GERMISTON STATION TAXI RANK DROP OFF AND LOAD.

RETURN ROUTE: FROM THE TAXI RANK,TURN LEFT INT0 RAILWAY STREET,TURN LEFT INTO LINTON JONES STREET,PROCEED STRAIGHT AND JOIN LOWER STREET,TURN RIGHT INTO ELSBURG ROAD, TURN LEFT INTO HEIDELBURG ROAD,PROCEED STRAIGHT INTO KING FISHER STREET,AND RETURN BACK SAME ROUTE TO SUNWARD PARK PICK' PAY TEMPORARY ALLOCATED TAXI RANK.

- 7.1.1.3 DUNSWART STATION TAXI RANK (Origin), KINGFISHER (Freeway Park) (Destination) -GPEMM(VBDTA)3127(1001JS1001N300057244)FROM DUNSWART TAXI RANK LOAD,TURN RIGHT INTO MAIN REEF ROAD,TURN LEFT INTO COMMISSIONER TREET,TURN LEFT INTO ATLAS ROAD,PROCEED STRAIGHT INTO VAN DYK ROAD,TURN RIGHT INJTO MIMOSA STREET,PROCEED STRAIGHT INTO PARK RAND SHOPPING COMPLEX DROP OFF AND LOAD,PROCEED STRAIGHT INTO VAN WYK RYLAAN,TURN LEFT INTO OPPERMAN STREET DROP OFF AND LOAD,TURN LEFT INTO SLATTER STREET DROP OFF AND LOAD,TURN RIGHT INTO KIRSCH STREET DROP OFF AND LOAD,TURN LEFT INTO TRICHARD TREET DROP OFF AND LOAD,PROCEED STRAIGHT INTO PARK RAND DROP OFF AND LOAD,TURN RIGHT INTO KING FISHER AVENUE DROP OFF AND LOAD,PROCEED STRAIGHT AND TURN LEFT INTO MORGENSTER ROAD DROP OFF AND LOAD,TURN LEFT INTO RONDEBULT ROAD,TURN RIGHT INTO KING FISHER AVENUE DROP OFF AND LOAD,TURN BACK SAME ROUTE TO DUNSWART TAXI RANK.
- 7.1.1.3 DUNSWART STATION TAXI RANK (Origin), GERMISTON STATION MAIN TAXI RANK (Destination) -GPEMM(VBDTA)3128(1001JS1001N300057245)FROM DUNSWART STATION TAXI RANK LOAD, PROCEED STRAIGHT INTO ATLAS ROAD,TURN RIGHT INTO MAIN REEF ROAD, TURN RIGHT INTO COMMISSIONER STREET,PROCEED STRAIGHT INTO LEEUPORT, PROCEED STRAIGHT AND PASS BOKSBURG TAXI RANK DROP OFF AND LOAD, PROCEED STRAIGHT AND TURN RIGHT INTO RONDEBULT ROAD,OFF RAMP INTO M46, TURN LEFT INTO COMMISSIONER STREET, PROCEED STRAIGHT INTO EAST RAND STATION DROP OFF AND LOAD, PROCEED STRAIGHT INTO LINTON JONES STREET DROP OFF AND LOAD,PROCEED STRAIGHT INTO RAMAPHOSA SQUATTER CAMP DROP OFF AND LOAD,PROCEED STRAIGHT INTO DELMO GARDENS,PROCEED STRAIGHT INTO DELMO PARK DROP OFF AND LOAD,PROCEED STRAIGHT INTO ANGELO HOSTEL, TURN RIGHT INTO RAILWAY STREET,TURN RIGHT INTO PLANTATION STREET INTO GERMISTON STATION TAXI RANK DROP OFF AND LOAD AND RETURN BACK SAME ROUTE TO DUNSWART STATION TAXI RANK.
- 7.1.1.3 DUNSWART STATION TAXI RANK (Origin), JOHANNESBURG JACK MINCER TAXI RANK (Destination) -GPEMM(VBDTA)3129(1001JS1001YI10057246)FROM DUNSWART TAXI RAN LOAD,TURN LEFT INTO MIAN REEF ROAD,PROCEED STRAIGHT INTO CASON ROAD DROP OFF AND LOAD,TURN RIGHT INTO RIETFONTEIN ROAD,TURN RIGHT INTO BENTEL ROAD DROP OFF AND LOAD,PROCEED STRAIGHT INTO EAST RAND MALL DROP OFF AND LOAD,RETURN BACK TO BENTEL ROAD,TURN RIGHT INTO RIETFONTEIN ROAD,PROCEED STRAIGHT INTO R21,OFF RAMP INTO N12 TO WEST,PROCEED STRAIGHT AND OFF RAMP INTO R29,PROCEED STRAIGHT INTO BROADWAY ROAD,PROCEED STRAIGHT INTO KISHENER STREET,PROCEED STRAIGHT INTO BEZUIDENHOUT DROP OFF AND LOAD,PROCEED STRAIGHT INTO COMMISSIONER STREET,TURN RIGHT INTO TROY STREET,PROCEED STRAIGHT INTO TWIST STREET,TURN LEFT INTO PLEIN STREET INTO JOHANNEBURG JACK MINCER TAXI RANK DROP OFF AND LOAD.

RETURN ROUTE: FROM TAXI RANK, TURN LEFT INTO TWIST STREET, PROCEED STRAIGHT INTO SMITH STREET, TURN LEFT INTO BEZUIDENHOUT STREET ANDN RETURN BACK SAME ROUTE TO DUNSWART TAXI RANK.

- 7.1.1.3 BOKSBURG TOWN MARKET TAXI RANK (Origin), GERMISTON STATION MAIN TAXI RANK (Destination) -GPEMM(VBDTA)3130(1001NW1001N300057247)ROM BOKSBURG TAXI RANK LOAD,TURN LEFT INTO LEEWPOORT STREET, TURN RIGHT INTO RONDEBULT ROAD, OFF RAMP INTO M46, TURN LEFT INTO COMMISSIONER STREET, PROCEED STRAIGHT INTO EAST RAND STATION DROP OFF AND LOAD, PROCEED STRAIGHT INTO LINTON JONES STREET DROP OFF AND LOAD,PROCEED STRAIGHT INTO RAMOPHOSA SQUATTER CAMP DROP OFF AND LOAD,PROCEED STRAIGHT INTO DELMO GARDENS,PROCEED STRAIGHT INTO DELMO PARK DROP OFF AND LOAD,PROCEED STRAIGHT INTO ANGELO HOSTEL, TURN RIGHT INTO RAILWAY STREET,TURN RIGHT INTO PLANTATION STREET INTO GERMISTON STATION TAXI RANK DROP OFF AND LOAD AND RETURN BACK SAME ROUTE TO DUNSWART STATION TAXI RANK.
- 7.1.1.3 BOKSBURG TOWN MARKET TAXI RANK (Origin), BENONI STATION TAXI RANK (Destination) -GPEMM(VBDTA)3131(1001NW1000P100057248)3131 FROM BOKSBURG TAXI RANK LOAD, PROCEED STRAIGHT INTO LEEUWPOORT STREET DROP OFF AND LOAD, PROCEED STRAIGHT INTO COMMISSIONER STREET DROP OFF AND LOAD, TURN RIGHT INTO LINCOLN ROAD DROP OFF AND LOAD, TURN RIGHT INTO BIRMINGHAM STREET DROP OFF AND LOAD, TURN LEFT INTO LUTON ROAD INTO BENONI STATION TAXI RANK DROP OFF AND LOAD AND RETURN BACK SAME ROUTE TO BOSBURG TAXI RANK.
- 7.1.1.3 VOSLOORUS TRANSFER TAXI RANK (Origin), BENONI STATION-LAKESIDE MAIN TAXI RANK (Destination) -GPEMM(VBDTA)3132(10010V1001SY00057249)FROM VOSLOORUS TRANSFER TAXI RANK LOAD, TURN RIGHT INTO BARRY MARAIS STREET, TURN RIGHT INTO VAN DYK STREET, TURN RIGHT INTO BRAKPAN ROAD, DROP OFF AT CARNIVAL CITY, TURN LEFT INTO HEIDELBURG ROAD, PROCEED STRAIGHT ANDN TURN LEFT INTO ACTOVILLE, TURN RIGHT INTO LUTON STREET, INTO BENONI STATION TAXI RANK MOOP OFF AND LOAD, PROCEED STRAIGHT INTO LIVERPOOL STREET, TURN RIGHT INTO HARPUR STREET, TURN LEFT INTO VOORTREKKER STREET, PROCEED STRAIGHT INTO NORTHMEAD, PROCEED STRAIGHT INTO SOUTH AND MAIN STREET DROP OFF AND LOAD, PROCEED STRAIGHT INTO LAKEIDE MALL TAXI RANK DROP OFF AND LOAD.

RETURN ROUTE: FROM LAKESIDE MALL TAXI RANK, TURN LEFT INTO WILLSTEAD STREET, TURN LEFT INTO VOORTREKKER STREET, TURN RIGHT INTO TOM JONES STREET, INTO HEIDELBURG ROAD INTO VOSLOORUS TRANFER TAXI RANK.

7.1.1.3 VOSLOORUS TRANSFER TAXI RANK (Origin), BENONI STATION-LAKESIDE MAIN TAXI RANK (Destination) -GPEMM(VBDTA)3132A1(10010V1001SY00057250)FROM VOSLOORUS TRANSFER TAXI RANK LOAD,TURN RIGHT INTO BARRY MARAIS STREET,PROCEED STRAIGHT AND JOIN VAN DYK STREET,TURN RIGHT INTI JUBILLEE STREET,PROCEED STRAIGHT INTO CARNIVAL MALL DROP OFF AND LOAD,TURN LEFT INTO HEIDELBURG ROAD, PROCEED STRAIGHT ANDN TURN LEFT INTO ACTOVILLE,TURN RIGHT INTO LUTON STREET,INTO BENONI STATION TAXI RANK DROP OFF AND LOAD,PROCEED STRAIGHT INTO LOTON STREET,TURN RIGHT INTO HARPUR STREET,TURN LEFT INTO VOORTREKKER STREET,PROCEED STRAIGHT INTO NORTHMEAD,PROCEED STRAIGHT INTO SOUTH AND MAIN STREET DROP OFF AND LOAD,PROCEED STRAIGHT INTO LAKESIDE MALL TAXI RANK DROP OFF AND LOAD.

RETURN ROUTE: FROM LAKESIDE MALL TAXI RANK,TURN LEFT INTO WILLSTEAD STREET ,TURN LEFT INTO VOORTREKKER STREET,TURN RIGHT INTO TOM JONES STREET, INTO HEIDELBURG ROAD INTO VOSLOORUS TRANFER TAXI RANK.

7.1.1.4 EAST RAND MALL TEMPORARY ALLOCATED TAXI RANK (Origin), DAVEYTON MAIN TAXI RANK (Destination) -GPEMM(VBDTA)3134(1001001001K000057251)FROM EAST RAND MALL ALLOCATED TAXI RANK LOAD, TURN RIGHT INTO NORTH RAND ROAD DROP OFF AND LOAD,TURN LEFT INTO ATLAS ROAD DROP OFF LOAD,PROCEED STRAIGHT AND JOIN N12,OFF RAMP INTO HEALD ROAD,TURN RIGHT INTO R51 DROP OFF AND LOAD,PROCEED STRAIGHT INTO DAVEYTON TAXI RANK DROP OFF AND LOAD AND RETURN BACK SAME ROUTE TO EAST RAND MALL TEMPORARY ALLOCATED TAXI RANK.

ALTERNATIVE RETURN ROUTE: FROM THE TAXI RANK, TURN LEFT INTO EISELEN STREET, TURN RIGHT INTO HEALD ROAD, PROCEED STRAIGHT AND JOIN HARRY GWALA, PROCEED STRAIGHT INTO CLOVERDEAN, TURN LEFT INTO PUTFONTEIN ROAD, PROCEED STRAIGHT AND TURN RIGHT INTO N12, TURN LEFT INTO RIETFONTEIN ROAD, INTO EAST RAND MALL TEMPORARY ALLOCATED TAXI RANK.

- 7.1.1.4 DUNSWART STATION TAXI RANK (Origin), Pongola Taxi Rank (Destination) -GPEMM(VBDTA)3108.INP(1001JS20019F10119225)FROM DUNSWART STATION TAXI RANK LOAD,TURN RIGHT INTO MAIN REEF ROAD, TURN RIGHT INTO VAN DYK, TURN LEFT INTO JUBILEE ROAD, TURN RIGHT INTO HEIDELBERG ROAD AND TURN LEFT INTO N17 FREEWAY TO LEANDRA, TURN RIGHT INTO N2 ROAD, PROCEED STRAIGHT INTO KINROSS DROP OFF, PASS THE FOLLOWING TOWNS: TRICHARDT DROP OFF, BETHAL DROP OFF, ERMELO DROP OFF, PIET RETIEF TAXI RANK DROP OFF, PROCEED STRAIGHT INTO PONGOLA TAXI RANK DROP OFF AND LOAD AND RETURN BACK SAME ROUTE TO DUNSWART STATION TAXI RANK.
- 7.1.1.4 VOSLOORUS TRANSFER TAXI RANK (Origin), Pietermaritzburg Taxi Rank (Destination) -

GPEMM(VBDTA)3109.INP(10010V20018310119226)FROM VOSLOORUS TRANSFER TAXI RANK LOAD, TURN RIGHT INTO BARRY MARAIS ROAD, TURN LEFT INTO N3, PROCEED STRAIGHT INTO HEIDELBERG, PASS THE FOLLOWING TOWNS: VILLIERS, WARDEN, HARRYSMITH, DROP OFF, VAN REENEN, PROCEED STRAIGHT INTO LADYSMITH TAXI RANK DROP OFF, PROCEED STRAIGHT INTO COLENZO, ESCOURT, MOOI RIVER INTO PIETERMARITZBURG TAXI RANK DROP OFF ONLY AND RETURN BACK SAME ROUTE TO LADYSMITH TAXI RANK LOAD AND RETURN BACK SAME ROUTE TO VOSLOORUS TRANSFER TAXI RANK.

- 7.1.1.4 VOSLOORUS TRANSFER TAXI RANK (Origin), Pietersburg Central (Pietersburg) (Destination) -GPEMM(VBDTA)3110.INP(10010V52090G10119227)FROM VOSLOORUS TRANSFER TAXI RANK, TURN RIGHT INTO BARRY MARAIS ROAD, TURN LEFT INTO M43, TURN LEFT INTO RIETFONTEIN ROAD, PROCCED STRAIGHT AND JOIN R21, AND PASS JOHANNESBURG INTERNATIONAL AIRPORT, PROCEED AND TURN LEFT ON THE OFF RAMP JOINING N1, PROCEED STRAIGHT INTO PIETERSBURG FREEWAY AND INTO PIETERSBURG STATION DROP OFF AND LOAD AND RETURN BACK SAME ROUTE TO VOSLOORUS TRANSFER TAXI RANK.
- 7.1.1.4 VOSLOORUS TRANSFER TAXI RANK (Origin), Ulundi Plaza Taxi Rank (Destination) -GPEMM(VBDTA)3112.INP(10010V20019I10119229)FROM VOSLOORUS TRANSFER TAXI RANK LOAD TURN RIGHT INTO BARRY MARAIS, TURN LEFT INTO N3, TURN LEFT INTO R23 BALFOUR ROAD, PROCEED STRAIGHT INTO MPUMALANGA, PROCEED STRAIGHT INTO R23, PROCEED STRAIGHT INTO STANDERTON TAXI RANK DROP OFF RETURN BACK TO R23, TURN RIGHT INTO ROMBARD STREET, TURN LEFT INTO HANDEL STREET, PROCEED STRAIGHT INTO VOLKRUST TAXI RANK DROP OFF, PROCEED STRAIGHT INTO N11, TURN LEFT INTO R34, PASS UTRECHT R33, TURN LEFT INTO R34, PROCEED STRAIGHT INTO VRYHEID ROAD, INTO VRYHEID TAXI RANK DROP OFF, PASS BABANANGO, PROCEED STRAIGHT INTO R34 MELMOTH ROAD, PROCEED STRAIGHT INTO MELMOTH TAXI RANK DROP OFF, TURN RIGHT INTO PRINCESS MAGOGO STREET, PROCEED STRAIGHT INTO R66 MAHLABATHINI, TURN RIGHT INTO MKABAYI STREET, PROCEED STRAIGHT INTO ULUNDI TAXI RANK DROP OFF AND LOAD AND RETURN BACK SAME ROUTE TO VOSLOORUS TRANSFER TAXI RANK.
- 7.1.1.4 VOSLOORUS TRANSFER TAXI RANK (Origin), Ulundi Plaza Taxi Rank (Destination) -GPEMM(VBDTA)3112..A1.INP(10010V20019I10119230)FROM VOSLOORUS TRANSFER TAXI RANK LOAD TURN RIGHT INTO BARRY MARAIS, TURN LEFT INTO N3, TURN LEFT INTO R23 BALFOUR ROAD, PROCEED STRAIGHT INTO MPUMALANGA, PROCEED STRAIGHT INTO R23, PROCEED STRAIGHT INTO STANDERTON TAXI RANK DROP OFF RETURN BACK TO R23, TURN RIGHT INTO ROMBARD STREET, TURN LEFT INTO HANDEL STREET, PROCEED STRAIGHT INTO VOLKRUST TAXI RANK DROP OFF, PROCEED STRAIGHT INTO N11, TURN LEFT INTO R34, PASS UTRECHT R33, TURN LEFT INTO R34, PROCEED STRAIGHT INTO VRYHEID ROAD, INTO VRYHEID TAXI RANK DROP OFF, PASS BABANANGO, PROCEED STRAIGHT INTO R34 MELMOTH ROAD, PROCEED STRAIGHT INTO MELMOTH TAXI RANK DROP OFF, TURN RIGHT INTO PRINCESS MAGOGO STREET, PROCEED STRAIGHT INTO R66 MAHLABATHINI, TURN LEFT INTO R244 NTLAZATSHE ROAD, TURN LEFT INTO R700 DLEBE ROAD, PROCEED STRAIGHT INTO ULUNDI TAXI RANK DROP OFF AND LOAD AND RETURN BACK SAME ROUTE TO VOSLOORUS TRANSFER TAXI RANK.
- 7.1.1.4 VOSLOORUS TRANSFER TAXI RANK (Origin), Vryheid Taxi Rank (Destination) -GPEMM(VBDTA)3124.INP(10010V2001A410119231)FROM VOSLOORUS TRANSFER TAXI RANK LOAD, TURN RIGHT INTO BARRY MARAIS, TURN LEFT INTO N3, TURN LEFT INTO R23 BALFOUR ROAD, PROCEED STRAIGHT INTO MPUMALANGA, PROCEED STRAIGHT INTO R23, PROCEED STRAIGHT INTO STANDERTON TAXI RANK DROP OFF RETURN BACK TO R23, TURN RIGHT INTO ROMBARD STREET, TURN LEFT INTO HANDEL STREET, PROCEED STRAIGHT INTO VOLKRUST TAXI RANK DROP OFF, TURN LEFT INTO N11, TURN LEFT INTO R34 UTRECHT, PROCEED STRAIGHT AND TURN LEFT INTO VRYHEID TOWN INTO VRYHEID TAXI RANK DROP OFF, PROCEED STRAIGHT INTO MONDLO TAXI RANK DROP OFF AND LOAD AND RETURN BACK SAME ROUTE TO VOSLOORUS TRANSFER TAXI RANK.
- 7.1.1.4 VOSLOORUS PHASE 1 NGANU STREET TEMPORARY ALLOCATED TAXI RANK (Origin), JOHANNESBURG JACK MINCER TAXI RANK (Destination) GPEMM(VBDTA)3105A1(10022P1001YI10057222)FROM VOSLOORUS PHASE 1 NGANU STREET TEMPORARY ALLOCATED TAXI RANK LOAD, , TURN RIGHT INTO NGUNU STREET PROCEED AND TURN RIGHT INTO KHOZA STREET, TURN LEFT INTO ROETS DRIVE PROCEED AND TURN RIGHT INTO KHOZA STREET, TURN LEFT INTO ROETS DRIVE PROCEED AND TURN RIGHT INTO MOAGI STREET PROCEED AND JOIN T.P SILUMA DRIVE AND TURN RIGHT INTO MOAGI STREET PROCEED AND JOIN T.P SILUMA DRIVE AND TURN RIGHT INTO BRICKFIELD ROAD AND TURN LEFT INTO N3 WEST PROCEED STRAIGHT INTO M2 WEST PROCEED OFF RAMP LEFT INTO CLEVELAND DROP OFF, RETURN BACK TO M2 WEST OFF RAMP LEFT INTO BENROSE DROP OFF, RETURN BACK TO M2 WEST PROCEED STRAIGHT AND OFF RAMP LEFT INTO JOE SLOVO DRIVE PROCEED AND TURN LEFT INTO ANDERSON STREET DROP OFF, TURN RIGHT INTO TROYE STREET DROP OFF, TURN LEFT INTO JEPPE STREET DROP OFF, TURN RIGHT INTO KRUIS STREET DROP OFF, TURN RIGHT INTO BREE STREET DROP OFF AND TURN LEFT INTO JEPPE STREET DROP OFF, TURN RIGHT INTO KRUIS STREET DROP OFF, TURN RIGHT INTO BREE STREET DROP OFF AND TURN LEFT INTO JOHANNESBURG JACK MINCER TAXI RANK DROP OFF AND LOAD.

IN RETURN TURN RIGHT INTO PLEIN STREET, TURN RIGHT INTO BANKET STREET, TURN LEFT INTO BREE STREET, TURN LEFT INTO END STREET, TURN RIGHT INTO ROCKEY STREET, TURN RIGHT INTO

SIVERWRIGHT AVENUE M2 EAST, RETURN BACK THE SAME ROUTE TO VOSLOORUS PHASE 1 NGANU STREET TEMPORARY ALLOCATED TAXI RANK.

7.1.1.4 VOSLOORUS TRANSFER TAXI RANK (Origin), JOHANNESBURG JACK MINCER TAXI RANK (Destination) -GPEMM(VBDTA)3106(10010V1001YI10057223)FROM VOSLOORUS TRANSFER TAXI RANK LOAD,PROCEED STRAIGHT INTO N3,PROCEED STRAIGHT AND JOIN M2,PROCEED STRAIGHT AND TURN RIGHT INTO REFINERY ROAD,TURN LEFT INTO PARK STREET,PROCEED STRAIGHT INTO JACK STREET,PROCEED STRAIGHT AND TURN RIGHT INTO RAILWAY STREET,TURN LEFT INTO PLANTATION STREET DROP OFF AND LOAD.

RETURN ROUTE: FROM TAXI RANK PROCEED STRAIGHT INTO PLANTATION STREET, TURN RIGHT INTO PARK ROAD, PROCEED STRAIGHT INTO JACK STREET AND RETURN BACK SAME ROUTE TO VOSLOORUS TRANSFER TAXI RANK.

7.1.1.4 DUNSWART STATION TAXI RANK (Origin), ELANDSFONTEIN STATION TAXI RANK (Destination) -GPEMM(VBDTA)3107(1001JS1000IP00057224)FROM DUNSWART TAXI RANK LOAD,TURN LEFT INTO MAIN REEF ROAD,PROCEED STRAIGHT INTO CASON ROAD, PROCEED STRAIGHT AND PASS ANGELO AND LILLIANTON,PROCEED STRAIGHT INTO KNIGHTS HOSPITAL DROP OFF AND LOAD,TURN LEFT INTO MAIN STREET,PROCEED STRAIGHT AND PASS WITFIELD INDUSTRIA,PROCEED STRAIGHT INTO N12,TURN LEFT INTO JET PARK ROAD,TURN RIGHT INTO JET PARK ROAD,PROCEED STRAIGHT INTO ELANDSFONTEIN TAXI RANK DROP OFF AND LOAD AND RETURN BACK SAME ROUTE TO DUNSWART TAXI RANK.

ALTERNATIVE RETURN ROUTE:FROM ELANDSFONTEIN TAXI RANK,PROCEED STRAIGHT INTO J.P.ROAD,TURN RIGHT INTO GRIFFITHS ROAD,TURN LEFT INTO JONES ROAD,PROCEED STRAIGHT AND PASS E MPERORS PALACE DROP OFF AND LOAD,RETURN BACK TO JONES ROAD,TURN RIGHT INTO JONES ROAD,TURN LEFT INTO SPRINGBOK ROAD DROP OFF A AND LOAD,TURN LEFT INTO YALDWYN ROAD DROP OFF AND LOAD,PROCEED STRAIGHT INTO RICH ROAD,TUR LEFT INTO ATLAS ROAD,TURN RIGHT IN TO MERCURY STREET,PASS FINCH STREET,PROCEED STRAIGHT AN D TURN LEFT INTO VERNUS STREET,TURN LEFT INTO REIER STREET DROP OFF AND LOAD,TURN RIGHT INTO ATLAS VILLE TAXI RANK DROP OFF AND LOAD,TURN RIGHT INTO FINCH STREET.PROCEED STRAIGHT INTO ELIZABETH ROAD,PROCEED STRAIGHT INTO BARTLET ROAD,PASS THE FOLLOWING TOWNS: BEYERS PARK,IMPALA PARK,TURN LEFT INTO DOMEHL ROAD,PROCEED STRAIGHT AND TURN RIGHT INTO SKEW ROAD,TURN LEFT INTO DAUL SMITH ROAD,TURN RIGHT INTO ATLAS ROAD,TURN LEFT INTO COMMISIONER STREET,TURN RIGHT INTO CASON STREET INTO MAIN REEF ROAD INTO DUNSWART TAXI RANK.

- 7.1.1.5 DUNSWART STATION TAXI RANK (Origin), ELANDSFONTEIN STATION TAXI RANK (Destination) GPEMM (VBDTA)3107(1001JS1000IP00057225)FROM DUNSWART TAXI RANK LOAD,TURN LEFT INTO MAIN REEF ROAD,PROCEED STRAIGHT INTO CASON ROAD,TURN RIGHT INTO PRETORIA ROAD, PROCEED STRAIGHT INTO JET PARK ROAD,TURN RIGHT INTO JET PARK ROAD,TURN LEFT INTO JET PARK ROAD,INTO ELANDSFONTEIN TAXI RANK DROP OFF AND LOAD,AND RETURN BACK SAME ROUTE TO DUNSWART TAXI RANK.
- 7.1.1.5 VOSLOORUS LESEDI TAXI RANK (Origin), JOHANNESBURG JACK MINCER TAXI RANK (Destination) -GPEMM(VBDTA)3104A1(1002201001YI10057220)FROM VOSLOORUS LESEDI TAXI RANK LOAD, TURN RIGHT INTO MC BOTHA STREET, TURN LEFT INTO MOAGI STREET PROCEED AND JOIN T.P SILUMA DRIVE AND TURN RIGHT INTO BRICKFIELD ROAD AND TURN LEFT INTO N3 WEST PROCEED STRAIGHT INTO M2 WEST PROCEED OFF RAMP LEFT INTO CLEVELAND DROP OFF, RETURN BACK TO M2 WEST OFF RAMP LEFT INTO BENROSE DROP OFF, RETURN BACK TO M2 WEST PROCEED STRAIGHT AND OFF RAMP LEFT INTO JOE SLOVO DRIVE PROCEED AND TURN LEFT, PROCEED STRAIGHT AND OFF RAMP LEFT INTO JOE SLOVO DRIVE PROCEED AND TURN LEFT, PROCEED STRAIGHT AND OFF RAMP LEFT INTO JOE OFF, TURN LEFT INTO ANDERSON STREET DROP OFF, TURN RIGHT INTO TROYE STREET DROP OFF, TURN LEFT INTO JEPPE STREET DROP OFF, TURN RIGHT INTO KRUIS STREET DROP OFF, TURN RIGHT INTO BREE STREET DROP OFF AND TURN LEFT INTO WANDERERS STREET DROP OFF, TURN RIGHT INTO PLEIN STREET DROP OFF PROCEED STRAIGHT INTO JOHANNESBURG JACK MINCER TAXI RANK DROP OFF AND LOAD.

IN RETURN TURN RIGHT INTO PLEIN STREET, TURN RIGHT INTO BANKET STREET, TURN LEFT INTO BREE STREET, TURN LEFT INTO END STREET, TURN RIGHT INTO ROCKEY STREET, TURN RIGHT INTO SIVERWRIGHT AVENUE M2 EAST, RETURN BACK THE SAME ROUTE TO VOSLOORUS LESEDI TAXI RANK.

7.1.1.5 VOSLOORUS PHASE 1 NGANU STREET TEMPORARY ALLOCATED TAXI RANK (Origin), JOHANNESBURG JACK MINCER TAXI RANK (Destination) - GPEMM(VBDTA)3105(10022P1001YI10057221)FROM VOSLOORUS PHASE 1 NGANU STREET TEMPORARY ALLOCATED TAXI RANK LOAD, TURN RIGHT INTO NGUNU STREET PROCEED AND TURN RIGHT INTO KHOZA STREET, TURN LEFT INTO ROETS DRIVE PROCEED AND TURN RIGHT INTO MC BOTHA STREET, TURN LEFT INTO MOAGI STREET PROCEED AND JOIN T.P SILUMA DRIVE AND TURN RIGHT INTO BRICKFIELD ROAD AND TURN LEFT INTO N3 WEST PROCEED STRAIGHT INTO M2 WEST PROCEED OFF RAMP LEFT INTO CLEVELAND DROP OFF, RETURN BACK TO M2 WEST OFF RAMP LEFT INTO BENROSE DROP 499 OFF, RETURN BACK TO M2 WEST PROCEED STRAIGHT AND OFF RAMP LEFT INTO JOE SLOVO DRIVE PROCEED AND TURN LEFT, PROCEED STRAIGHT AND OFF RAMP LEFT INTO JOE SLOVO DRIVE PROCEED AND TURN LEFT INTO MOSELEY STREET DROP OFF TURN RIGHT INTO END STREET DROP OFF, TURN LEFT INTO JEPPE STREET DROP OFF PROCEED STRAIGHT AND TURN RIGHT INTO KRUIS STREET DROP OFF, TURN RIGHT INTO BREE STREET DROP OFF AND TURN LEFT INTO WANDERERS STREET DROP OFF, TURN RIGHT INTO PLEIN STREET DROP OFF PROCEED STRAIGHT INTO JOHANNESBURG JACK MINCER TAXI RANK DROP OFF AND LOAD.

IN RETURN TURN RIGHT INTO PLEIN STREET, TURN RIGHT INTO BANKET STREET, TURN LEFT INTO BREE STREET, TURN LEFT INTO END STREET, TURN RIGHT INTO ROCKEY STREET, TURN RIGHT INTO SIVERWRIGHT AVENUE M2 EAST, RETURN BACK THE SAME ROUTE TO VOSLOORUS LESEDI TAXI RANK.

1) AOGPGP0125526 2) LI CHABEDI 6602095	5414089 3) 12 JAMES WRIGHT, NORKEM PARK, KEMPTON
4	PARK, 1618 TEMBISA LOCAL TAXI ASSOCIATION
<ol> <li>4) not available New OL</li> <li>6)</li> </ol>	5) 1 x 15 (Seating) Gazette Number: EKU - New App 31 (10 Sep 2018)

7.1.) Proposed List of Routes

- 7.1.1.) Minibus taxi-type service
- 7.1.1.1. TEMBISA HOSPITAL TAXI RANK(MAIN LINE) (Origin), PHOMOLONG TAXI RANK (Destination) -GPEMMTELTA2606A2(1001SE1001MS00054002)FROM OAKMOOR TAXI RANK LOAD, TURN LEFT INTO NYARHI STREET, PROCEED STRAIGHT AT THE ROBOTS TURN LEFT INTO BRIAN MAZIBUKO STREET, PROCEED STRAIGHT DROP OFF AND LOAD AT EMMANGWENI BRIDGE NEXT TO BRIANS CHICKEN, TURN LEFT INTO BENJAMIN NTHLANE DROP OFF AND LOAD, PROCEED STRAIGHT AND PASS T.C.C SUPERMARKET(ZNICO), PROCEED STRAIGHT INTO THITENG TAXI RANK DROP OFF AND LOAD, AT ROBOTS NEXT TO ZAB MOTOR SPARES, TURN LEFT INTO ANDREW MAPHETHO DRIVE DROP OFF AND LOAD, PROCEED STRAIGHT AND JOIN ZUURFONTEIN, PASS ROBOTS NEXT TO SASOL GARAGE, TURN RIGHT INTO FREEDOM ROAD DROP OFF AND LOAD, PROCEED STRAIGHT AND TURN RIGHT INTO MDAKA STREET, PROCEED STRAIGHT AND PASS FOURWAY STOP INTO PHOMOLONG TAXI RANK DROP OFF AND LOAD, AND RETURN BACK SAME ROUTE TO TEMBISA HOSPITAL TAXI RANK.
- 7.1.1.2. SWAZI INN TEMPORARY ALLOCATED TAXI RANK(RABASOTHO) (Origin), HOSPITAL VIEW TANK RANK (Destination) - GPEMMTELTA2607(1001SM1001SL00054003)FROM SWAZI INN TEMPORARY ALLOCATED TAXI RANK LOAD, TURN LEFT INTO GEORGE NYANGA STREET, PROCEED STRAIGHT INTO B.P GARAGE DROP OFF AND LOAD,PROCEED STRAIGHT AND TURN LEFT INTO A. MAPHETHO STREET DROP OFF AND LOAD,PROCEED STRAIGHT AND PASS TEMBISA HIGH SCHOOL.PROCEED STRAIGHT INTO MAKHULONG ROBOTS, TURN RIGHT INTO R.T.J. NAMANI DRIVE DROP OFF AND LOAD,PASS MORITING PRIMARY SCHOOL,PROCEED STRAIGHT AND TURN RIGHT INTO SAMORA MACHEL STREET, DROP OFF AND LOAD,PROCEED STRAIGHT INTO HOSPITAL VIEW TAXI RANK DROP OFF AND LOAD AND RETURN BACK SAM ROUTE TO SWAZI INN TEMPORARY ALLOCATED TAXI RANK.
- 7.1.1.3. SWAZI INN TEMPORARY ALLOCATED TAXI RANK(STRAIGHTLINE) (Origin), HOSPITAL VIEW TANK RANK (Destination) - GPEMMTELTA2607A1(1001SN1001SL00054004)FROM SWAZI INN TEMPORARY ALLOCATED TAXI RANK LOAD, TURN LEFT INTO GEORGE NYANGA STREET, PROCEED STRAIGHT INTO B.P GARAGE DROP OFF AND LOAD,TURN LEFT INTO R.T.J.NAMANI DRIVE,PROCEED STRAIGHT AND PASS MORITING PRIMARY SCHOOL DROP OFF AND LOAD,PROCEED STRAIGHT AND PASS TOTAL GARAGE,TURN LEFT INTO FLINT MAZIBUKO STREET,PROCEED STRAIGHT INTO HOSPITAL TAXI RANK DRO OFF AND LOAD AND RETURN BACK SAME ROUTE TO SWAZI INN TEMPORARY ALLOCATED TAXI RANK.
- 7.1.1.4. OAKMOOR TAXI RANK (Origin), WINNIE MANDELA TAXI RANK (Destination) -GPEMMTELTA2608(1001SP1001SO00054005)FROM OAKMOOR TAXI RANK LOAD,TURN LEFT INTO NYARHI STREET,PROCEED STRAIGHT AT THE ROBOTS TURN LEFT INTO BRIAN MAZIBUKO STREET, PROCEED STRAIGHT DRROP OFF AND LOAD,TURN LEFT ITNO R.T.J. NAMANI DRIVE,PASS MORITING PRIMARY SCHOOL,PROCEED STRAIGHT AND PASS MAKHULONG ROBOTS DROP OFF AND LOAD,PROCEED STRAIGHT AN DTURN RIGHT INTO JABU MDUNGE STREET,PROCEED STRAIGHT DROP OFF AND LOAD,PASS WINNIE MANDELA CLINIC,TURN LEFT INTO TSELOPELO TEMPORARY ALLOCATED TAXI RANK DROP OFF AND LOAD,TURN LEFT INTO WINNIE MANDELA TAXI RANK DROP OFF AND LOAD AND RETURN BACK SAME ROUTE TO OAKMOOR TAXI RANK.
- 7.1.1.5. OAKMOOR TAXI RANK(MAINLINE) (Origin), PHOMOLONG TAXI RANK (Destination) -GPEMMTELTA2604(1001SJ1001MS00053992)FROM OAKMOOR TAXI RANK LOAD, TURN LEFT INTO NYARHI STREET, PROCEED STRAIGHT AT THE ROBOTS TURN LEFT INTO BRIAN MAZIBUKO STREET, PROCEED STRAIGHT DROP OFF AND LOAD AT EMMANGWENI BRIDGE NEXT TO BRIANS CHICKEN, TURN LEFT INTO BENJAMIN NTHLANE DROP OFF AND LOAD, PROCEED STRAIGHT AND PASS T.C.C SUPERMARKET(ZNICO), PROCEED STRAIGHT INTO THITENG TAXI RANK DROP OFF AND LOAD, AT ROBOTS NEXT TO ZEB MOTOR SPARES, TURN LEFT INTO ANDREW MAPHETHO DRIVE DROP OFF AND LOAD, PROCEED STRAIGHT AND JOIN ZUURFONTEIN , PASS ROBOTS NEXT TO SASOL GARAGE, TURN RIGHT INTO FREEDOM

ROAD DROP OFF AND LOAD, PROCEED STRAIGHT AND TURN RIGHT INTO MDAKA STREET, PROCEED STRAIGHT AND PASS FOURWAY STOP INTO PHOMOLONG TAXI RANK DROP OFF AND LAOD AND RETURN BACK SAME ROUTE TO OAKMOOR TAXI RANK (MAINLINE JIYANE)

- 7.1.1.6. OAKMOOR TAXI RANK(MAINLINE) (Origin), PHOMOLONG TAXI RANK (Destination) -GPEMMTELTA2604A1(1001SJ1001MS00053993)FROM OAKMOOR TAXI RANK LOAD, TURN LEFT INTO NYARHI STREET, PROCEED STRAIGHT AT THE ROBOTS TURN LEFT INTO BRIAN MAZIBUKO STREET, PROCEED STRAIGHT DROP OFF AND LOAD AT EMMANGWENI BRIDGE NEXT TO BRIANS CHICKEN, PROCEED STRAIGHT AND PASS ISIZIBA PRIMARY SCHOOL, TURN LEFT INTO MAPHETHO DRIVE, PROCEED STRAIGHT DROP OFF AND LOAD, TURN LEFT INTO N.Z. MATHEBULA STREET, DROP OFF AND LOAD, PROCEED STRAIGHT AND TURN RIGHT INTO BENJAMIN NTLHANE DRIVE, DROP OFF AND LOAD, PROCEED STRAIGHT AND PASS T.C.C. SUPERMARKET(ZNIKO)DROP OFF AND LOAD, PROCEED STRAIGHT AND TURN RIGHT INTO THITENG TAXI RANK DROP OFF AND LOAD, TURN RIGHT INTO BENJAMEN NTHLANE DRIVE, PROCEED STRAIGHT INTO ROBOTS NEXT TO ZAB.MOTOR SPARES, TURN LEFT INTO A.MAPHETHU DRIVE ,PROCEED STRAIGHT AND DROP OFF AND LOAD, PROCEED STRAIGHT AND PASS ROBOTS NEXT TO SASOL GARAGE, PROCEED STRAIGHT AND DROP OFF AND LOAD, TURN RIGHT INTO FREEDOM ROAD DROP OFF AND LOAD, TURN RIGHT INTO MDAKA STREET, PROCEED STRAIGHT AND PASS FOURWAY STOP TURN LEFT INTO PHOMOLONG TAXI RANK DROP OFF AND LOAD AND RETURN BACK SAME ROUTE TO OAKMOOR TAXI RANK(MAINLINE).
- 7.1.1.7. OAKMOOR TAXI RANK(RABASOTHO) (Origin), PHOMOLONG TAXI RANK (Destination) -GPEMMTELTA2604A2(1001SH1001MS00053994)FROM OAKMOOR TAXI RANK(RABASOTHO) LOAD, TURN LEFT INTO NYARHI STREET PROCEED STRAIGHT AT THE ROBOTS TURN RIGHT INTO BRIAN MÁZIBUKO STREET, PROCEED STRAIGHT AND TURN LEFT INTO R.T.J.NAMANI DRIVE, PROCEED STRAIGHT AND PASS MORITING PRIMARY SCHOOL DROF OFF AND LOAD, TURN LEFT INTO ANDREW MAPHETHO DRIVE, DROP OFF AND LOAD, PROCEED STRAIGHT AND PASS Z.C.C. CHURCH DROP OFF AND LOAD, PROCEED STRAIGHT AND PASS ROBOTS, PROCEED STRAIGHT AND PASS TEMBISA HIGH SCHOOL DROP OFF AND LOAD, PROCEED STRAIGHT AND PASS FIRE STATION, PROCEED STRAIGHT INTO ANDREW MAPHETHO DRIVE DROP OFF AND LOAD, PROCEED STRAIGHT AND PASS ROBOTS DROP OFF AND LOAD, TURN LEFT INTO MAKGALAKWENA STREET, TURN RIGHT INTO TLHOOME STREET, PROCEED STRAIGHT INTO THITENG TAXI RANK DROP OFF AND LOAD AND TURN RIGHT INTO BENJAMEN NTHLANE DRIVE, PROCEED STRAIGHT INTO ROBOTS NEXT TO ZAB.MOTOR SPARES, TURN LEFT INTO A.MAPHETHU DRIVE , PROCEED STRAIGHT AND DROP OFF AND LOAD, PROCEED STRAIGHT AND PASS ROBOTS NEXT TO SASOL GARAGE, PROCEED STRAIGHT AND DROP OFF AND LOAD, TURN RIGHT INTO NYATHI STREET, PROCEED STRAIGHT AND TURN LEFT INTO MADUNA DRIVE DROP OFF AND LOAD, PASS FOURWAY STOP, TURN RIGHT INTO MDAKA STREET DROP OFF AND LOAD.TURN RIGHT INTO PHOMOLONG TAXI RANK DROP OFF AND LOAD AND RETURN BACK SAME ROUTE TO OAKMOOR TAXI RANK(RABASOTHO).
- 7.1.1.8. OAKMOOR TAXI RANK(STRAIGHTLINE) (Origin), PHOMOLONG TAXI RANK (Destination) -GPEMMTELTA2604A3(1001SK1001MS00053995)FROM OAKMOOR TAXI RANK(RABASOTHO) LOAD, TURN LEFT INTO NYARHI STREET, PROCEED STRAIGHT AT THE ROBOTS TURN RIGHT INTO BRIAN MAZIBUKO STREET, PROCEED STRAIGHT AND TURN LEFT INTO R.T.J.NAMANI DRIVE, DROF OFF AND LOAD, PROCEED STRAIGHT AND PASS MORITING ROBOTS, DROP OFF AND LOAD, PROCEED STRAIGHT AND PASS MAKHULONG ROBOTS, PROCEED STRAIGHT DROP OFF AND LOAD, PROCEED STRAIGHT DROP OFF AND LOAD ALONG THE ROUTE, PASS B.P.GARAGE DROP OFF AND LOAD, PROCEED STRAIGHT DROP OFF AND LOAD ALONG THE ROUTE, PASS B.P.GARAGE DROP OFF AND LOAD, PROCEED STRAIGHT DROP OFF AND LOAD ALONG THE ROUTE, PASS NOKENG SUPERMARKET DROP OFF AND LOAD ALONG THE ROUTE, AT FOURWAY STOP PROCEED STRAIGHT DROP OFF AND LOAD ALONG THE ROUTE, AT FOURWAY STOP PROCEED STRAIGHT DROP OFF AND LOAD ALONG THE ROUTE, AT FOURWAY STOP PROCEED STRAIGHT AND DOP OFF AND LOAD ALONG THE ROUTE, AND JOIN MOGORORO STREET, DROP OFF AND LOAD ALONG THE ROUTE PROCEED STRAIGHT AND TURN RIGHT INTO MDAKA STREET, PROCEED STRAIGHT AND PASS FOURWAY STOP TURN LEFT INTO PHOMOLONG TAXI RANK DROP OFF AND LOAD AND RETURN BACK SAME ROUTE TO OAKMOOR TAXI RANK(STRAIGHTLINE).
- 7.1.1.9. OAKMOOR TAXI RANK(RABASOTHO) (Origin), SWAZI INN TEMPORARY ALLOCATED TAXI RANK (Destination) -GPEMMTELTA2605(1001SH1001NC00053996)FROM OAKMOOR TAXI RANK(RABASOTHO) LOAD, TURN LEFT INTO NYARHI STREET, PROCEED STRAIGHT AT THE ROBOTS TURN RIGHT INTO BRIAN MAZIBUKO STREET, PROCEED STRAIGHT AND TURN LEFT INTO R.T.J.NAMANI DRIVE, PROCEED STRAIGHT AND PASS MORITING PRIMARY SCHOOL DROF OFF AND LOAD, TURN LEFT INTO ANDREW MAPHETHO DRIVE, DROP OFF AND LOAD, PROCEED STRAIGHT AND PASS Z.C.C. CHURCH DROP OFF AND LOAD, PROCEED STRAIGHT AND PASS ROBOTS, PROCEED STRAIGHT AND PASS TEMBISA HIGH SCHOOL DROP OFF AND LOAD, TURN RIGHT INTO GEORGE NYANGA DRIVE, PROCEED STRAIGHT DROP OFF AND LOAD, PROCEED STRAIGHT AND PASS ROBOTS, TURNNRIGHT INTO SWAZI INN TEMPORARY ALLOCATED TAXI RANK DROP OFF AND LOAD AND RETURN BACK SAME ROUTE TO OAKMOOR TAXI RANK.
- 7.1.1.1 OAKMOOR TAXI RANK(STRAIGHTLINE) (Origin), SWAZI INN TEMPORARY ALLOCATED TAXI RANK (Destination) -GPEMMTELTA2605A1(1001SK1001NC00053997)FROM OAKMOOR TAXI RANK(RABASOTHO) LOAD, TURN LEFT INTO NYARHI STREET, PROCEED STRAIGHT AT THE ROBOTS TURN RIGHT INTO BRIAN MAZIBUKO STREET, PROCEED STRAIGHT AND TURN LEFT INTO R.T.J.NAMANI DRIVE, DROF OFF AND LOAD, PROCEED STRAIGHT AND PASS MORITING ROBOTS, DROP OFF AND LOAD, PROCEED STRAIGHT AND PASS MAKHULONG ROBOTS, PROCEED STRAIGHT DROP OFF AND LOAD, PROCEED STRAIGHT DROP OFF AND LOAD ALONG THE ROUTE, PASS B.P.GARAGE DROP OFF AND LOAD TURN RIGHT INTO GEORGE NYANGA DRIVE, PROCEED STRAIGHT DROP OFF AND LOAD, PROCEED STRAIGHT AND PASS ROBOTS, TURN RIGHT

INTO SWAZI INN TEMPORARY ALLOCATED TAXI RANK DROP OFF AND LOAD AND RETURN BACK SAME ROUTE TO OAKMOOR TAXI RANK (STRAIGHT LINE).

- 7.1.1.1 TEMBISA HOSPITAL TAXI RANK(RABASOTHO) (Origin), PHOMOLONG TAXI RANK (Destination) -GPEMMTELTA2606(1001SC1001MS00053998)FROM TEMBISA HOSPITAL TAXI RANK(RABASOTHO) LOAD,TURN LEFT INTO SAMORA MACHEL STREET , TURN RIGHT INTO R.T.J. NAMANI DRIVE,PROCEED STRAIGHT AND PASS MORITING ROBOTS,DROP OFF AND LOAD,PROCEED STRAIGHT AND TURN LEFT INTO A.MAPHETHO DRIVE DROP OFF AND LOAD,PROCEED STRAIGHT AND PASS Z.C.C. CHURCH DROP OFF AND LOAD,PROCEED STRAIGHT AND PASS ROBOTS,PROCEED STRAIGHT AND PASS TEMBISA HIGH SCHOOL DROP OFF AND LOAD,PROCEED STRAIGHT AND PASS FIRE STATION,PROCEED STRAIGHT AND PASS ISIVANA ROBOTS,PROCEED STRAIGHT AND PASS ISIVANA BRIDGE DROP OFF AND LOAD,TURN LEFT INTO SEAGULL STREET,PROCEED STRAIGHT DROP OFF AND LOAD,PROCEED STRAIGHT AND TURN RIGHT INTO BENJAMIN NTLHANE DRIVE,DROP OFF AND LOAD,PROCEED STRAIGHT ANND TURN RIGHT INTO BENJAMIN NTLHANE DRIVE,DROP OFF AND LOAD,PROCEED STRAIGHT ANND TURN RIGHT INTO BENJAMIN DROP OFF AND LOAD,AT ROBOTS NEXT TO ZEB MOTOR SPARES,TURN LEFT INTO ANDREW MAPHETHO DRIVE DROP OFF AND LOAD,PROCEED STRAIGHT AND JOIN ZUURFONTEIN,PASS ROBOTS NEXT TO SASOL GARAGE,TURN RIGHT INTO FREEDOM ROAD DROP OFF AND LOAD,PROCEED STRAIGHT AND TURN RIGHT INTO MDAKA STREET,PROCEED STRAIGHT AND PASS FOURWAY STOP INTO PHOMOLONG TAXI RANK DROP OFF AND LOAD,AND RETURN BACK SAME ROUTE TO TEMBISA HOSPITAL TAXI RANK.
- 7.1.1.1 TEMBISA HOSPITAL TAXI RANK(STRAIGHTLINE) (Origin), PHOMOLONG TAXI RANK (Destination) -GPEMMTELTA2606A1(1001SG1001MS00054001)FROM TEMBISA HOSPITAL TAXI RANK(STRAIGHT LINE) LOAD, PROCEED STRAIGHT INTO FLINT MAZIBUKO STREET, TURN RIGHT INTO R.T.J. NAMANI DRIVE, PROCEED STRAIGHT AND PASS MORITING ROBOTS, DROP OFF AND LOAD, PROCEED STRAIGHT AND PASS MAKHULONG ROBOTS, PROCEED STRAIGHT DROP OFF AND LOAD, PROCEED STRAIGHT DROP OFF AND LOAD ALONG THE ROUTE, PASS B.P. GARAGE DROP OFF AND LOAD ALONG THE ROUTE, TURN RIGHT INTO A. MAPHETHO DRIVE, PROCEED STRAIGHT DROP OFF AND LOAD, TURN LEFT INTO MAKGELEKWANE STREET, TURN RIGHT INTO DAN NTHLOME STREET, PROCEED STRAIGHT AND TURN LEFT INTO THITENG TAXI RANK DROP OFF AND LOAD.PROCEEDS STRAIGHT INTO TURN RIGHT INTO BENJAMEN NTHLANE DRIVE.PROCEED STRAIGHT INTO ROBOTS NEXT TO ZAB.MOTOR SPARES, PROCEED STRAIGHT WITH BENJAMIN NTLANE DROP OFF AND LOAD ALONG THE ROUTE, PROCEED STRAIGHT AND PASS MATABANE HARDWARE, PROCEED STRAIGHT AND JOIN CONGO DRIVE DROP OFF AND LOAD, PROCEED STRAIGHT AND TURN RIGHT INTO NKABINDE STREET, PROCEED STRAIGHT DROP OFF AND LOAD, PASS ROBOTS NEXT TO SASOL GARAGE, NEXT ROBOTS TURN RIGHT INTO FREEDOM ROAD, PROCEED STRAIGHT DROP OFF AND LOAD ALONG THE ROUTE, TURN RIGHT AT FOURWAY STOP INTO S.M.SONGO DRIVE DROP POFF AND LOAD, TURN LEFT INTO MADUNA DRIVE PASS FOURWAY STOP PROCEED STRAIGHT AND TURN RIGHT INTO MDAKA STREET PROCEED STRAIGHT AND PASS FOURWAY STOP TURN LEFT INTO PHOMOLONG TAXI RANK DROP OFF AND LOAD AND RETURN BACK SAME ROUTE TO TEMBISA HOSPITAL TAXI RANK.
- 7.1.1.1 SWAZI INN TEMPORARY ALLOCATED TAXI RANK (Origin), PHOMOLONG TAXI RANK (Destination) -GPEMMTELTA2601(1001NC1001MS00053977)FROM SWAZI INN TEMPORARY ALLOCATED TAXI RANK LOAD, TURN LEFT INTO GEORGE NYANGA STREET, PROCEED STRAIGHT INTO B.P GARAGE DROP OFF AND LOAD,TURN RIGHT INTO REV.R.T.J. NAMANE DRIVE,PROCEED STRAIGHT AND DROP OFF ALONG THE ROUTE,PROCEED STRAIGHT INTO LEKANENG ROBOTS,TURN RIGHT INTO A.MAPHETHU DRIVE,PROCEED STRAIGHT AND TURN LEFT INTO MOKGALAKWENA STREET,PROCEED STRAIGHT AND TURN RIGHT INTO DAN TLOOME STREET,PROCEED STRAIGHT AND TURN LEFT INTO THITENG TAXI RANK DROP OFF AND LOAD,FROM THITENG TAXI RANK TURN RIGHT INTO BENJAMEN NTHLANE DRIVE,PROCEED STRAIGHT AND ROBOTS NEXT TO ZAB.MOTOR SPARES, TURN LEFT INTO A.MAPHETHU DRIVE,PROCEED STRAIGHT AND DROP OFF AND LOAD,PROCEED STRAIGHT AND PASS ROBOTS NEXT TO SASOL GARAGE,PROCEED STRAIGHT AND DROP OFF AND LOAD,TURN RIGHT INTO NYATHI STREET,PROCEED STRAIGHT AND TURN LEFT INTO MADUNA DRIVE DROP OFF AND LOAD,PASS FOURWAY STOP,TURN RIGHT INTO MDAKA STREET DROP OFF AND LOAD,TURN RIGHT INTO PHOMOLONG TAXI RANK DROP OFF AND LOAD AND RETURN BACK SAME ROUTE TO SWAZI INN TEMPORARY ALLOCATED TAXI RANK.
- 7.1.1.1 SWAZI INN TEMPORARY ALLOCATED TAXI RANK (Origin), PHOMOLONG TAXI RANK (Destination) -GPEMMTELTA2601A1(1001NC1001MS00053978)FROM SWAZI INN TEMPORARY ALLOCATED TAXI RANK LOAD, TURN LEFT INTO GEORGE NYANGA STREET, PROCEED STRAIGHT INTO B.P GARAGE DROP OFF AND LOAD,TURN RIGHT INTO REV.R.T.J. NAMANE DRIVE,PROCEED STRAIGHT AND DROP OFF ALONG THE ROUTE,PROCEED STRAIGHT INTO LEKANENG ROBOTS,TURN RIGHT INTO A.MAPHETHU DRIVE,PROCEED STRAIGHT AND TURN LEFT INTO MOKGALAKWENA STREET,PROCEED STRAIGHT AND TURN RIGHT INTO DAN TLOOME STREET,PROCEED STRAIGHT AND TURN LEFT INTO THITENG TAXI RANK DROP OFF AND LOAD,FROM THITENG TAXI RANK TURN RIGHT INTO BENJAMEN NTHLANE DRIVE,PROCEED STRAIGHT INTO ROBOTS NEXT TO ZAB.MOTOR SPARES, TURN LEFT INTO A.MAPHETHU DRIVE,PROCEED STRAIGHT AND DROP OFF AND LOAD,PROCEED STRAIGHT AND PASS ROBOTS NEXT TO SASOL GARAGE,PROCEED STRAIGHT AND DROP OFF AND LOAD,TURN RIGHT INTO FREEDOM ROAD DROP OFF AND LOAD,TURN RIGHT INTO MDAKA STREET,PROCEED STRAIGHT AND PASS FOURWAY STOP TURN LEFT INTO PHOMOLONG TAXI RANK DROP OFF AND LOAD AND RETURN BACK SAME ROUTE TO SWAZI INN TEMPORARY ALLOCATED TAXI RANK.
- 7.1.1.1 SWAZI INN TEMPORARY ALLOCATED TAXI RANK (Origin), PHOMOLONG TAXI RANK (Destination) -GPEMMTELTA2601A2(1001NC1001MS00053979)FROM SWAZI INN TEMPORARY ALLOCATED TAXI RANK LOAD,

TURN LEFT INTO GEORGE NYANGA STREET, PROCEED STRAIGHT INTO B.P GARAGE DROP OFF AND LOAD, TURN RIGHT INTO REV.R.TJ. NAMANE DRIVE, PROCEED STRAIGHT AND DROP OFF ALONG THE ROUTE, PROCEED STRAIGHT INTO LEKANENG ROBOTS, TURN RIGHT INTO A.MAPHETHU DRIVE, PROCEED STRAIGHT AND TURN LEFT INTO MOKGALAKWENA STREET, PROCEED STRAIGHT AND TURN RIGHT INTO DAN TLOOME STREET, PROCEED STRAIGHT AND TURN LEFT INTO MOKGALAKWENA STREET, PROCEED STRAIGHT AND TURN RIGHT INTO DAN TLOOME STREET, PROCEED STRAIGHT AND TURN LEFT INTO THITENG TAXI RANK DROP OFF AND LOAD, FROM THITENG TAXI RANK TURN RIGHT INTO BENJAMEN NTHLANE DRIVE, PROCEED STRAIGHT INTO ROBOTS NEXT TO ZAB.MOTOR SPARES, PROCEED STRAIGHT WITH BENJAMIN NTLANE DROP OFF AND LOAD ALONG THE ROUTE, PROCEED STRAIGHT AND PASS MATABANE HARDWARE, PROCEED STRAIGHT AND JOIN CONGO DRIVE DROP OFF AND LOAD, PROCEED STRAIGHT AND TURN RIGHT INTO NKABINDE STREET, PROCEED STRAIGHT DROP OFF AND LOAD, PROSED STRAIGHT DROP OFF AND LOAD, PROSED STRAIGHT DROP OFF AND LOAD, PROSED STRAIGHT DROP OFF AND LOAD, ALONG THE ROUTE, TURN RIGHT INTO FREEDOM ROAD, PROCEED STRAIGHT DROP OFF AND LOAD ALONG THE ROUTE, TURN RIGHT INTO S.M.SONGO DRIVE DROP OFF AND LOAD ALONG THE ROUTE, TURN RIGHT AT FOURWAY STOP INTO S.M.SONGO DRIVE DROP POFF AND LOAD, TURN LEFT INTO MADUNA DRIVE, PASS FOURWAY STOP, PROCEED STRAIGHT AND TURN RIGHT INTO MDAKA STREET, PROCEED STRAIGHT AND TURN LEFT INTO PHOMOLONG TAXI RANK DROP OFF AND LOAD AND RETURN BACK SAME ROUTE TO SWAZI INN TEMPORARY ALLOCATED TAXI RANK.

- 7.1.1.1 SWAZI INN TEMPORARY ALLOCATED TAXI RANK (Origin), PHOMOLONG TAXI RANK (Destination) -GPEMMTELTA2601A3(1001NC1001MS00053980)FROM SWAZI INN TEMPORARY ALLOCATED TAXI RANK LOAD, TURN LEFT INTO GEORGE NYANGA STREET, PROCEED STRAIGHT INTO B.P GARAGE DROP OFF AND LOAD, TURN RIGHT INTO REV.R.T.J. NAMANE DRIVE,TURN RIGHT INTO MMAMASHIANOKE STREET NEXT TO CAPRIVI BOTTLE STORE,PROCEED STRIGHT DROIP OFF AND LOAD ALONG THE ROUTE,PASS NOKENG SUPERMARKET DROP OFF AND LOAD ALONG THE ROUTE,AT FOURWAY STOP PROCEED STRAIGHT DROP OFF AND LOAD ALONG THE ROUTE,PROCEED STRAIGHT AND JOIN MOGORORO STREET,DROP OFF AND LOAD ALONG THE ROUTE,PROCEED STRAIGHT AND TURN RIGHT INTO MDAKA STREET,PROCEED STRAIGHT AND PASS FOURWAY STOP TURN LEFT INTO PHOMOLONG TAXI RANK DROP OFF AND LOAD AND RETURN BACK SAME ROUTE TO SWAZI INN TEMPORARY ALLOCATED TAXI RANK.
- 7.1.1.1 TEMBISA HOSPITAL TAXI RANK(RABASOTHO) (Origin), THITENG TAXI RANK (Destination) -GPEMMTELTA2602(1001SC1001SD00053981)FROM TEMBISA HOSPITAL TAXI RANK(RABASOTHO) LOAD,PROCEED STRAIGHT INTO FLINT MAZIBUKO STREET,TURN RIGHT INTO R.T.J. NAMANI DRIVE,PROCEED STRAIGHT AND PASS MORITING ROBOTS,DROP OFF AND LOAD,PROCEED STRAIGHT AND TURN LEFT INTO A.MAPHETHO DRIVE DROP OFF AND LOAD,TURN RIGHT AND PASS Z.C.C. CHURCH DROP OFF AND LOAD,PROCEED STRAIGHT AND PASS ROBOTS,PROCEED STRAIGHT AND PASS TEMBISA HIGH SCHOOLDROP OFF AND LOAD,PROCEED STRAIGHT AND PASS FIRE STATION,PROCEED STRAIGHT AND TURN LEFT INTO N.Z. MATHEBULA STREET DROP OFF AND LOAD,PROCEED STRAIGHTAND TURN RIGHT INTO BENJAMIN NTHLANE DROP OFF AND LOAD,PROCEED STRAIGHT AND PASS T.C.C. SUPERMARKET(SNICO) DROP OFF AND LOAD,PROCEED STRAIGHT AND TURN RIGHT INTO THITENG TAXI RANK ANND RETURN BACK SAME ROUTE TO SWAZI INN TEMPORARY ALLCATED TAXI RANK.
- 7.1.1.1 TEMBISA HOSPITAL TAXI RANK(RABASOTHO) (Origin), THITENG TAXI RANK (Destination) -GPEMMTELTA2602A1(1001SC1001SD00053982)FROM TEMBISA HOSPITAL TAXI RANK(RABASOTHO) LOAD, TURN LEFT INTO SAMORA MACHEL STREET, , TURN RIGHT INTO R.T.J. NAMANI DRIVE, PROCEED STRAIGHT AND PASS MORITING ROBOTS, DROP OFF AND LOAD, PROCEED STRAIGHT AND TURN LEFT INTO A.MAPHETHO DRIVE DROP OFF AND LOAD, PROCEED STRAIGHT AND PASS Z.C.C. CHURCH DROP OFF AND LOAD, PROCEED STRAIGHT AND PASS ROBOTS, PROCEED STRAIGHT AND PASS TEMBISA HIGH SCHOOL DROP OFF AND LOAD, PROCEED STRAIGHT AND PASS FIRE STATION, PROCEED STRAIGHT AND PASS ISIVANA ROBOTS, PROCEED STRAIGHT AND PASS ISIVANA BRIDGE DROP OFF AND LOAD, PROCEED STRAIGHT AND PASS ROBOTS DROP OF AND LOAD, TURN LEFT INTO MOKGALAKWENA STREET, TUREN RIGHT INTO DAN NTHLOME STREET, PROCEED STRAIGHT AND TURN LEFT INO THITENG TAXI RANK DROP OFF AND LOAD AND RETURN BACK SAME ROUTE TO TEMBISA HOSPITAL TAXI RANK.
- 7.1.1.1 TEMBISA HOSPITAL TAXI RANK(RABASOTHO) (Origin), THITENG TAXI RANK (Destination) -GPEMMTELTA2602A2(1001SC1001SD00053983)FROM TEMBISA HOSPITAL TAXI RANK(RABASOTHO) LOAD, TURN LEFT INTO SAMORA MACHEL STREET, , TURN RIGHT INTO R.T.J. NAMANI DRIVE, PROCEED STRAIGHT AND PASS MORITING ROBOTS, DROP OFF AND LOAD, PROCEED STRAIGHT AND TURN LEFT INTO A.MAPHETHO DRIVE DROP OFF AND LOAD, PROCEED STRAIGHT AND PASS Z.C.C. CHURCH DROP OFF AND LOAD, PROCEED STRAIGHT AND PASS ROBOTS, PROCEED STRAIGHT AND PASS TEMBISA HIGH SCHOOL DROP OFF AND LOAD, PROCEED STRAIGHT AND PASS FIRE STATION, PROCEED STRAIGHT AND PASS ISIVANA ROBOTS, PROCEED STRAIGHT AND PASS ISIVANA BRIDGE DROP OFF AND LOAD, TURN LEFT INTO SEAGULL STREET, PROCEED STRAIGHT DROP OFF AND LOAD, PROCEED STRAIGHT AND TURN RIGHT INTO BENJAMIN NTLHANE DRIVE, DROP OFF AND LOAD, PROCEED STRIAGHT AND TURN RIGHT INTO BENJAMIN NTLHANE DRIVE, DROP OFF AND LOAD, PROCEED STRAIGHT AND TURN RIGHT INTO BENJAMIN NTLHANE DRIVE, DROP OFF AND LOAD, PROCEED STRAIGHT AND TURN RIGHT INTO THITENG TAXI RANK DROP OFF AND LOAD AND RETURN BACK SAME ROUTE TO TEMBISA HOSPITAL TAXI RANK.
- 7.1.1.2 TEMBISA HOSPITAL TAXI RANK(MAIN LINE) (Origin), THITENG TAXI RANK (Destination) -GPEMMTELTA2602A3(1001SE1001SD00053984)FROM TEMBISA HOSPITAL TAXI RANK(MAINLINE) LOAD,PROCEED STRAIGHT INTO FLINT MAZIBUKO STREET,TURN RIGHT INTO R.T.J. NAMANI DRIVE,PROCEED STRAIGHT DROP OFF AND LOAD,TURN LEFT INTO BRIAN MAZIBUKO STREET,PROCEED STRAIGHT DROO OFF AND LOAD ALONG THE ROUTE,TURN LEFT INTO NYARHI STREET,PROCEED STRAIGHT AND TURN RIGHT INTO OAKMOOR TAXI RANK DROP OFF AND LOAD,PROCEED STRAIGHT AND TURN LEFT INTO NYARHI STREET,PROCEED STRAIGHT,AT THE ROBOTS TURN LEFT INTO BRIAN ,MAZIBUKO STREET,PROCEED

STRAIGHT DROP OFF AND LOAD, PROCEED STRAIGHT AND PASS EMANGWENI BRIDGE, DROP OFF AND LOAD, PROCEED STRAIGHT AND PASS ISIZIBA PRIMARY SCHOOL, TURN LEFT INTO MAPHETHO DRIVE, PROCEED STRAIGHT DROP OFF AND LOAD, TURN LEFT INTO N.Z. MATHEBULA STREET, DROP OFF AND LOAD, PROCEED STRAIGHT AND TURN RIGHT INTO BENJAMIN NTLHANE DRIVE, DROP OFF AND LOAD, PROCEED STRAIGHT AND PASS T.C.C. SUPERMARKET (ZNIKO) DROP OFF AND LOAD, PROCEED STRAIGHT INTO THITENG TAXI RANK DROP OFF AND LOAD AND RETURN BACK SAME ROUTE TO TEMBISA HOSPITAL TAXI RANK (MAINLINE).

- 7.1.1.2 TEMBISA HOSPITAL TAXI RANK(MAIN LINE JIYANE) (Origin), THITENG TAXI RANK (Destination) -GPEMMTELTA2602A4(1001SF1001SD00053985)FROM TEMBISA HOSPITAL TAXI RANK(MAINLINE JIYANE) LOAD, TURN LEFT INTO SAMORA MACHEL STREET, ,TURN RIGHT INTO R.T.J. NAMANI DRIVE, PROCEED STRAIGHT AND PASS MORITING ROBOTS, DROP OFF AND LOAD, TURN LEFT INTO BRIAN MAZIBUKO STREET, PROCEED STRAIGHT DROP OFF AND LOAD AT MANGWENI BRIDGE, PROCEED STRAIGHT AND TURN LEFT INTO BENJAMIN NTLHANE DRIVE, PROCEED STRAIGHT DROP OFF AND LOAD PASS T.C.C. SUPERMARKET(ZNIKO)DROP OFF AND LOAD, PROCEED STRAIGHT AND TURN RIGHT INTO THITENG TAXI RANK DROP OFF AND LOAD AND RETURN BACK SAME ROUTE TO TEMBISA HOSPITAL TAXI RANK(MAINLINE GIYANE ).
- 7.1.1.2 TEMBISA HOSPITAL TAXI RANK(STRAIGHTLINE) (Origin), THITENG TAXI RANK (Destination) -GPEMMTELTA2602A5(1001SG1001SD00053986)FROM TEMBISA HOSPITAL TAXI RANK(STRAIGHT LINE) LOAD,PROCEED STRAIGHT INTO FLINT MAZIBUKO STREET,TURN RIGHT INTO R.T.J. NAMANI DRIVE,PROCEED STRAIGHT AND PASS MORITING ROBOTS,DROP OFF AND LOAD,PROCEED STRAIGHT AND PASS MAKHULONG ROBOTS,PROCEED STRAIGHT DROP OFF AND LOAD,PROCEED STRAIGHT DROP OFF AND LOAD ALONG THE ROUTE,PASS B.P.GARAGE DROP OFF AND LOAD ALONG THE ROUTE,TURN RIGHT INTO A. MAPHETHO DRIVE,PROCEED STRAIGHT DROP OFF AND LOAD,TURN LEFT INTO MAKGELEKWANE STREET,TURN RIGHT INTO DAN NTHLOME STREET,PROCEED STRAIGHT AND TURN LEFT INTO THITENG TAXI RANK DROP OFF AND LOAD AND RETURN BACK SAME ROUTE TO TEMBISA HOSPITAL TAXI RANK(STRAIGHT LINE)
- 7.1.1.2 TEMBISA HOSPITAL TAXI RANK(STRAIGHTLINE) (Origin), THITENG TAXI RANK (Destination) -GPEMMTELTA2602A6(1001SG1001SD00053987)FROM TEMBISA HOSPITAL TAXI RANK(STRAIGHT LINE) LOAD,TURN LEFT INTO SAMORA MACHEL STREET, ,TURN RIGHT INTO R.T.J. NAMANI DRIVE,PROCEED STRAIGHT AND PASS MORITING ROBOTS,DROP OFF AND LOAD,TURN LEFT INTO BRIAN MAZIBUKO STREET,PROCEED STRAIGHT DROP OFF AND LOAD AT EMMANGWENI BRIDGE,PROCEED STRAIGHT AND TURN LEFT INTO BENJAMIN NTLHANE DRIVE ,PROCEED STRAIGHT DROP OFF AND LOAD PASS T.C.C. SUPERMARKET(ZNIKO)DROP OFF AND LOAD,PROCEED STRAIGHT AND TURN RIGHT INTO THITENG TAXI RANK DROP OFF AND LOAD AND RETURN BACK SAME ROUTE TO TEMBISA HOSPITAL TAXI RANK(MAINLINE JIYANE )
- 7.1.1.2 OAKMOOR TAXI RANK(RABASOTHO) (Origin), THITENG TAXI RANK (Destination) -GPEMMTELTA2603(1001SH1001SD00053988)FROM OAKMOOR TAXI RANK(RABASOTHO) LOAD, TURN LEFT ITNO NYARHI STREET, PROCEED STRAIGHT AT THE ROBOTS TURN RIGHT INTO BRIAN MAZIBUKO STREET, PROCEED STRAIGHT AND TURN LEFT INTO R.T.J.NAMANI DRIVE, PROCEED STRAIGHT AND PASS MORITING PRIMARY SCHOOL DROF OFF AND LOAD, TURN LEFT INTO ANDREW MAPHETHO DRIVE, DROP OFF AND LOAD, PROCEED STRAIGHT AND PASS Z.C.C. CHURCH DROP OFF AND LOAD, PROCEED STRAIGHT AND PASS STRAIGHT AND PASS TEMBISA HIGH SCHOOL DROP OFF AND LOAD, PROCEED STRAIGHT AND PASS FIRE STATION, TURN LEFT INTO N.Z. MATHEBULA STREET DROP OFF AND LOAD, PROCEED STRAIGHT INTO BENJAMIN NTLHANE DRIVE, PROCEED STRAIGHT DROP OFF AND LOAD, PROCEED STRAIGHT INTO BENJAMIN NTLHANE DRIVE, PROCEED STRAIGHT AND TURN RIGHT INTO THITENG TAXI RANK DROP OFF AND LOAD AND RETURN BACK SAME ROUTE TO OAKMOOR TAXI RANK.
- 7.1.1.2 OAKMOOR TAXI RANK(RABASOTHO) (Origin), THITENG TAXI RANK (Destination) -GPEMMTELTA2603A1(1001SH1001SD00053989)FROM OAKMOOR TAXI RANK(RABASOTHO) LOAD,TURN LEFT INTO NYARHI STREET,PROCEED STRAIGHT AT THE ROBOTS TURN RIGHT INTO BRIAN MAZIBUKO STREET,PROCEED STRAIGHT AND TURN LEFT INTO R.T.J.NAMANI DRIVE,PROCEED STRAIGHT AND PASS MORITING PRIMARY SCHOOL DROF OFF AND LOAD,TURN LEFT INTO ANDREW MAPHETHO DRIVE, DROP OFF AND LOAD,PROCEED STRAIGHT AND PASS Z.C.C. CHURCH DROP OFF AND LOAD,PROCEED STRAIGHT AND PASS ROBOTS,PROCEED STRAIGHT AND PASS TEMBISA HIGH SCHOOL DROP OFF AND LOAD,PROCEED STRAIGHT AND PASS FIRE STATION,PROCEED STRAIGHT INTO ANDREW MAPHETHO DRIVE DROP OFF AND LOAD,PROCEED STRAIGHT AND PASS ROBOTS DROP OFF AND LOAD,TURN LEFT INTO MAKGALAKWENA STREET,TURN RIGHT INTO TLHOOME STREET,PROCEED STRAIGHT INTO THITENG TAXI RANK DROP OFF AND LOAD AND RETURN BACK SAME ROUTE TO OAKMOOR TAXI RANK.
- 7.1.1.2 OAKMOOR TAXI RANK(MAINLINE JIYANE) (Origin), THITENG TAXI RANK (Destination) -GPEMMTELTA2603A2(1001SI1001SD00053990)FROM OAKMOOR TAXI RANK(MAINLINE JIYANE) LOAD, TURN LEFT INTO NYARHI STREET, PROCEED STRAIGHT AT THE ROBOTS TURN LEFT INTO BRIAN MAZIBUKO STREET, PROCEED STRAIGHT DROP OFF AND LOAD AT EMMANGWENI BRIDGE, PROCEED STRAIGHT AND TURN LEFT INTO BENJAMIN NTLHANE DRIVE ,PROCEED STRAIGHT DROP OFF AND LOAD PASS T.C.C. SUPERMARKET(ZNIKO)DROP OFF AND LOAD, PROCEED STRAIGHT AND TURN RIGHT INTO THITENG TAXI RANK DROP OFF AND LOAD AND RETURN BACK SAME ROUTE TO OAKMOOR TAXI RANK(MAINLINE JIYANE )

7.1.1.2 OAKMOOR TAXI RANK(MAINLINE) (Origin), THITENG TAXI RANK (Destination) -

GPEMMTELTA2603A3(1001SJ1001SD00053991)FROM OAKMOOR TAXI RANK LOAD, TURN LEFT INTO NYARHI STREET, PROCEED STRAIGHT AT THE ROBOTS TURN LEFT INTO BRIAN MAZIBUKO STREET, PROCEED STRAIGHT DROP OFF AND LOAD AT EMANGWENI BRIDGE, PROCEED STRAIGHT AND PASS ISIZIBA PRIMARY SCHOOL, TURN LEFT INTO MAPHETHO DRIVE, PROCEED STRAIGHT DROP OFF AND LOAD, TURN LEFT INTO N.Z. MATHEBULA STREET, DROP OFF AND LOAD, PROCEED STRAIGHT AND TURN RIGHT INTO BENJAMIN NTLHANE DRIVE, DROP OFF AND LOAD, PROCEED STRAIGHT AND PASS T.C.C. SUPERMARKET(ZNIKO)DROP OFF AND LOAD, PROCEED STRAIGHT INTO THITENG TAXI RANK DROP OFF AND LOAD AND RETURN BACK SAME ROUTE TO OAKMOOR TAXI RANK(MAINLINE).

5) 1 x 15 (Seating)

3) 53 IBAZELO SECTION, TEMBISA, KEMPTON PARK,

1632 TEMBISA LOCAL TAXI ASSOCIATION

Gazette Number: EKU - New App 31 (10 Sep 2018)

1) AOGPGP0125527 2) IT MUGABE 7708080269088

4) not available New OL

6)

7.1.) Proposed List of Routes

7.1.1.) Minibus taxi-type service

7.1.1.1. OAKMOOR TAXI RANK(MAINLINE) (Origin), THITENG TAXI RANK (Destination) -GPEMMTELTA2603A3(1001SJ1001SD00053991)FROM OAKMOOR TAXI RANK LOAD, TURN LEFT INTO NYARHI STREET, PROCEED STRAIGHT AT THE ROBOTS TURN LEFT INTO BRIAN MAZIBUKO STREET, PROCEED STRAIGHT DROP OFF AND LOAD AT EMANGWENI BRIDGE, PROCEED STRAIGHT AND PASS ISIZIBA PRIMARY SCHOOL, TURN LEFT INTO MAPHETHO DRIVE, PROCEED STRAIGHT DROP OFF AND LOAD, TURN LEFT INTO N.Z. MATHEBULA STREET, DROP OFF AND LOAD, PROCEED STRAIGHT AND TURN RIGHT INTO BENJAMIN NTLHANE DRIVE, DROP OFF AND LOAD, PROCEED STRAIGHT AND TURN RIGHT INTO BENJAMIN OFF AND LOAD, PROCEED STRAIGHT AND PASS T.C.C. SUPERMARKET(ZNIKO)DROP OFF AND LOAD, PROCEED STRAIGHT INTO THITENG TAXI RANK DROP OFF AND LOAD AND RETURN BACK SAME ROUTE TO OAKMOOR TAXI RANK(MAINLINE).

- 7.1.1.2. OAKMOOR TAXI RANK(MAINLINE) (Origin), PHOMOLONG TAXI RANK (Destination) -GPEMMTELTA2604(1001SJ1001MS00053992)FROM OAKMOOR TAXI RANK LOAD,TURN LEFT INTO NYARHI STREET,PROCEED STRAIGHT AT THE ROBOTS TURN LEFT INTO BRIAN MAZIBUKO STREET, PROCEED STRAIGHT DROP OFF AND LOAD AT EMMANGWENI BRIDGE NEXT TO BRIANS CHICKEN,TURN LEFT INTO BENJAMIN NTHLANE DROP OFF AND LOAD,PROCEED STRAIGHT AND PASS T.C.C SUPERMARKET(ZNICO),PROCEED STRAIGHT INTO THITENG TAXI RANK DROP OFF AND LOAD,AT ROBOTS NEXT TO ZEB MOTOR SPARES,TURN LEFT INTO ANDREW MAPHETHO DRIVE DROP OFF AND LOAD,PROCEED STRAIGHT AND JOIN ZUURFONTEIN ,PASS ROBOTS NEXT TO SASOL GARAGE,TURN RIGHT INTO FREEDOM ROAD DROP OFF AND LOAD,PROCEED STRAIGHT AND TURN RIGHT INTO MDAKA STREET,PROCEED STRAIGHT AND PASS FOURWAY STOP INTO PHOMOLONG TAXI RANK DROP OFF AND LAOD AND RETURN BACK SAME ROUTE TO OAKMOOR TAXI RANK (MAINLINE JIYANE)
- 7.1.1.3. OAKMOOR TAXI RANK(RABASOTHO) (Origin), THITENG TAXI RANK (Destination) -GPEMMTELTA2603A1(1001SH1001SD00053989)FROM OAKMOOR TAXI RANK(RABASOTHO) LOAD, TURN LEFT INTO NYARHI STREET, PROCEED STRAIGHT AT THE ROBOTS TURN RIGHT INTO BRIAN MAZIBUKO STREET, PROCEED STRAIGHT AND TURN LEFT INTO R.T.J.NAMANI DRIVE, PROCEED STRAIGHT AND PASS MORITING PRIMARY SCHOOL DROF OFF AND LOAD, TURN LEFT INTO ANDREW MAPHETHO DRIVE, DROP OFF AND LOAD, PROCEED STRAIGHT AND PASS Z.C.C. CHURCH DROP OFF AND LOAD, PROCEED STRAIGHT AND PASS ROBOTS, PROCEED STRAIGHT AND PASS TEMBISA HIGH SCHOOL DROP OFF AND LOAD, PROCEED STRAIGHT AND PASS FIRE STATION, PROCEED STRAIGHT INTO ANDREW MAPHETHO DRIVE DROP OFF AND LOAD, PROCEED STRAIGHT AND PASS ROBOTS DROP OFF AND LOAD, TURN LEFT INTO MAKGALAKWENA STREET, TURN RIGHT INTO TLHOOME STREET, PROCEED STRAIGHT INTO THITENG TAXI RANK DROP OFF AND LOAD AND RETURN BACK SAME ROUTE TO OAKMOOR TAXI RANK.
- 7.1.1.4. OAKMOOR TAXI RANK(MAINLINE JIYANE) (Origin), THITENG TAXI RANK (Destination) -GPEMMTELTA2603A2(1001SI1001SD00053990)FROM OAKMOOR TAXI RANK(MAINLINE JIYANE) LOAD, TURN LEFT INTO NYARHI STREET, PROCEED STRAIGHT AT THE ROBOTS TURN LEFT INTO BRIAN MAZIBUKO STREET, PROCEED STRAIGHT DROP OFF AND LOAD AT EMMANGWENI BRIDGE, PROCEED STRAIGHT AND TURN LEFT INTO BENJAMIN NTLHANE DRIVE , PROCEED STRAIGHT DROP OFF AND LOAD PASS T.C.C. SUPERMARKET(ZNIKO)DROP OFF AND LOAD, PROCEED STRAIGHT AND TURN RIGHT INTO THITENG TAXI RANK DROP OFF AND LOAD AND RETURN BACK SAME ROUTE TO OAKMOOR TAXI RANK(MAINLINE JIYANE )
- 7.1.1.5. TEMBISA HOSPITAL TAXI RANK(STRAIGHTLINE) (Origin), THITENG TAXI RANK (Destination) -GPEMMTELTA2602A6(1001SG1001SD00053987)FROM TEMBISA HOSPITAL TAXI RANK(STRAIGHT LINE) LOAD, TURN LEFT INTO SAMORA MACHEL STREET, , TURN RIGHT INTO R.T.J. NAMANI DRIVE, PROCEED STRAIGHT AND PASS MORITING ROBOTS, DROP OFF AND LOAD, TURN LEFT INTO BRIAN MAZIBUKO STREET, PROCEED STRAIGHT DROP OFF AND LOAD AT EMMANGWENI BRIDGE, PROCEED STRAIGHT AND TURN LEFT INTO BENJAMIN NTLHANE DRIVE , PROCEED STRAIGHT DROP OFF AND LOAD PASS T.C.C. SUPERMARKET(ZNIKO)DROP OFF AND LOAD, PROCEED STRAIGHT AND TURN RIGHT INTO THITENG TAXI RANK DROP OFF AND LOAD AND RETURN BACK SAME ROUTE TO TEMBISA HOSPITAL TAXI RANK(MAININE

JIYANE)

- 7.1.1.6. OAKMOOR TAXI RANK(RABASOTHO) (Origin), THITENG TAXI RANK (Destination) -GPEMMTELTA2603(1001SH1001SD00053988)FROM OAKMOOR TAXI RANK(RABASOTHO) LOAD, TURN LEFT ITNO NYARHI STREET, PROCEED STRAIGHT AT THE ROBOTS TURN RIGHT INTO BRIAN MAZIBUKO STREET, PROCEED STRAIGHT AND TURN LEFT INTO R.T.J.NAMANI DRIVE, PROCEED STRAIGHT AND PASS MORITING PRIMARY SCHOOL DROF OFF AND LOAD, TURN LEFT INTO ANDREW MAPHETHO DRIVE, DROP OFF AND LOAD, PROCEED STRAIGHT AND PASS Z.C.C. CHURCH DROP OFF AND LOAD, PROCEED STRAIGHT AND PASS ROBOTS, PROCEED STRAIGHT AND PASS TEMBISA HIGH SCHOOL DROP OFF AND LOAD, PROCEED STRAIGHT AND PASS FIRE STATION, TURN LEFT INTO N.Z. MATHEBULA STREET DROP OFF AND LOAD, PROCEED STRAIGHT INTO BENJAMIN NTLHANE DRIVE, PROCEED STRAIGHT DROP OFF AND LOAD PASS T.C.C. SUPERMARKET(ZNIKO)DROP OFF AND LOAD, PROCEED STRAIGHT AND TURN RIGHT INTO THITENG TAXI RANK DROP OFF AND LOAD AND RETURN BACK SAME ROUTE TO OAKMOOR TAXI RANK.
- 7.1.1.7. TEMBISA HOSPITAL TAXI RANK(MAIN LINE JIYANE) (Origin), THITENG TAXI RANK (Destination) -GPEMMTELTA2602A4(1001SF1001SD00053985)FROM TEMBISA HOSPITAL TAXI RANK(MAINLINE JIYANE) LOAD, TURN LEFT INTO SAMORA MACHEL STREET, ,TURN RIGHT INTO R.T.J. NAMANI DRIVE, PROCEED STRAIGHT AND PASS MORITING ROBOTS, DROP OFF AND LOAD, TURN LEFT INTO BRIAN MAZIBUKO STREET, PROCEED STRAIGHT DROP OFF AND LOAD AT MANGWENI BRIDGE, PROCEED STRAIGHT AND TURN LEFT INTO BENJAMIN NTLHANE DRIVE, PROCEED STRAIGHT DROP OFF AND LOAD PASS T.C.C. SUPERMARKET(ZNIKO)DROP OFF AND LOAD, PROCEED STRAIGHT AND TURN RIGHT INTO THITENG TAXI RANK DROP OFF AND LOAD AND RETURN BACK SAME ROUTE TO TEMBISA HOSPITAL TAXI RANK(MAINLINE GIYANE ).
- 7.1.1.8. TEMBISA HOSPITAL TAXI RANK(STRAIGHTLINE) (Origin), THITENG TAXI RANK (Destination) -GPEMMTELTA2602A5(1001SG1001SD00053986)FROM TEMBISA HOSPITAL TAXI RANK(STRAIGHT LINE) LOAD,PROCEED STRAIGHT INTO FLINT MAZIBUKO STREET,TURN RIGHT INTO R.T.J. NAMANI DRIVE,PROCEED STRAIGHT AND PASS MORITING ROBOTS,DROP OFF AND LOAD,PROCEED STRAIGHT AND PASS MAKHULONG ROBOTS,PROCEED STRAIGHT DROP OFF AND LOAD,PROCEED STRAIGHT DROP OFF AND LOAD ALONG THE ROUTE,PASS B.P.GARAGE DROP OFF AND LOAD ALONG THE ROUTE,TURN RIGHT INTO A. MAPHETHO DRIVE,PROCEED STRAIGHT DROP OFF AND LOAD,TURN LEFT INTO MAKGELEKWANE STREET,TURN RIGHT INTO DAN NTHLOME STREET,PROCEED STRAIGHT AND TURN LEFT INTO THITENG TAXI RANK DROP OFF AND LOAD AND RETURN BACK SAME ROUTE TO TEMBISA HOSPITAL TAXI RANK(STRAIGHT LINE)
- 7.1.1.9. TEMBISA HOSPITAL TAXI RANK(RABASOTHO) (Origin), THITENG TAXI RANK (Destination) -GPEMMTELTA2602A2(1001SC1001SD00053983)FROM TEMBISA HOSPITAL TAXI RANK(RABASOTHO) LOAD,TURN LEFT INTO SAMORA MACHEL STREET, ,TURN RIGHT INTO R.T.J. NAMANI DRIVE,PROCEED STRAIGHT AND PASS MORITING ROBOTS,DROP OFF AND LOAD,PROCEED STRAIGHT AND TURN LEFT INTO A.MAPHETHO DRIVE DROP OFF AND LOAD,PROCEED STRAIGHT AND PASS Z.C.C. CHURCH DROP OFF AND LOAD,PROCEED STRAIGHT AND PASS ROBOTS,PROCEED STRAIGHT AND PASS TEMBISA HIGH SCHOOL DROP OFF AND LOAD,PROCEED STRAIGHT AND PASS FIRE STATION,PROCEED STRAIGHT AND PASS ISIVANA ROBOTS,PROCEED STRAIGHT AND PASS ISIVANA BRIDGE DROP OFF AND LOAD,TURN LEFT INTO SEAGULL STREET,PROCEED STRAIGHT DROP OFF AND LOAD,PROCEED STRAIGHT AND TURN RIGHT INTO BENJAMIN NTLHANE DRIVE,DROP OFF AND LOAD,PROCEED STRIAGHT ANND TURN RIGHT INTO THITENG TAXI RANK DROP OFF AND LOAD AND RETURN BACK SAME ROUTE TO TEMBISA HOSPITAL TAXI RANK.
- 7.1.1.1 TEMBISA HOSPITAL TAXI RANK(MAIN LINE) (Origin), THITENG TAXI RANK (Destination) -GPEMMTELTA2602A3(1001SE1001SD00053984)FROM TEMBISA HOSPITAL TAXI RANK(MAINLINE) LOAD,PROCEED STRAIGHT INTO FLINT MAZIBUKO STREET,TURN RIGHT INTO R.T.J. NAMANI DRIVE,PROCEED STRAIGHT DROP OFF AND LOAD,TURN LEFT INTO BRIAN MAZIBUKO STREET,PROCEED STRAIGHT DROO OFF AND LOAD ALONG THE ROUTE,TURN LEFT INTO NYARHI STREET,PROCEED STRAIGHT AND TURN RIGHT INTO OAKMOOR TAXI RANK DROP OFF AND LOAD,PROCEED STRAIGHT AND TURN LEFT INTO NYARHI STREET,PROCEED STRAIGHT,AT THE ROBOTS TURN LEFT INTO BRIAN ,MAZIBUKO STREET,PROCEED STRAIGHT DROP OFF AND LOAD,PROCEED STRAIGHT AND PASS EMANGWENI BRIDGE,DROP OFF AND LOAD,PROCEED STRAIGHT,AND PASS ISIZIBA PRIMARY SCHOOL,TURN LEFT INTO MAPHETHO DRIVE,PROCEED STRAIGHT DROP OFF AND LOAD,TURN LEFT INTO N.Z. MATHEBULA STREET,DROP OFF AND LOAD,PROCEED STRAIGHT AND TURN RIGHT INTO BENJAMIN NTLHANE DRIVE,DROP OFF AND LOAD,PROCEED STRAIGHT AND TURN RIGHT INTO BENJAMIN NTLHANE DRIVE,DROP OFF AND LOAD,PROCEED STRAIGHT AND TURN RIGHT INTO BENJAMIN NTLHANE DRIVE,DROP OFF AND LOAD,PROCEED STRAIGHT AND PASS T.C.C. SUPERMARKET(ZNIKO)DROP OFF AND LOAD,PROCEED STRAIGHT AND TURN RIGHT INTO THITENG TAXI RANK DROP OFF AND LOAD AND RETURN BACK SAME ROUTE TO TEMBISA HOSPITAL TAXI RANK(MAINLINE).
- 7.1.1.1 TEMBISA HOSPITAL TAXI RANK(RABASOTHO) (Origin), THITENG TAXI RANK (Destination) -GPEMMTELTA2602(1001SC1001SD00053981)FROM TEMBISA HOSPITAL TAXI RANK(RABASOTHO) LOAD,PROCEED STRAIGHT INTO FLINT MAZIBUKO STREET,TURN RIGHT INTO R.T.J. NAMANI DRIVE,PROCEED STRAIGHT AND PASS MORITING ROBOTS,DROP OFF AND LOAD,PROCEED STRAIGHT AND TURN LEFT INTO A.MAPHETHO DRIVE DROP OFF AND LOAD,TURN RIGHT AND PASS Z.C.C. CHURCH DROP OFF AND LOAD,PROCEED STRAIGHT AND PASS ROBOTS,PROCEED STRAIGHT AND PASS TEMBISA HIGH SCHOOLDROP OFF AND LOAD,PROCEED STRAIGHT AND PASS FIRE STATION,PROCEED STRAIGHT AND TURN LEFT INTO N.Z. MATHEBULA STREET DROP OFF AND LOAD,PROCEED STRAIGHT AND TURN RIGHT INTO BENJAMIN NTHLANE DROP OFF AND LOAD,PROCEED STRAIGHT AND PASS T.C.C.

SUPERMARKET(SNICO) DROP OFF AND LOAD, PROCEED STRAIGHT AND TURN RIGHT INTO THITENG TAXI RANK ANND RETURN BACK SAME ROUTE TO SWAZI INN TEMPORARY ALLCATED TAXI RANK.

- 7.1.1.1 TEMBISA HOSPITAL TAXI RANK(RABASOTHO) (Origin), THITENG TAXI RANK (Destination) -GPEMMTELTA2602A1(1001SC1001SD00053982)FROM TEMBISA HOSPITAL TAXI RANK(RABASOTHO) LOAD, TURN LEFT INTO SAMORA MACHEL STREET, , TURN RIGHT INTO R.T.J. NAMANI DRIVE, PROCEED STRAIGHT AND PASS MORITING ROBOTS, DROP OFF AND LOAD, PROCEED STRAIGHT AND TURN LEFT INTO A.MAPHETHO DRIVE DROP OFF AND LOAD, PROCEED STRAIGHT AND PASS Z.C.C. CHURCH DROP OFF AND LOAD, PROCEED STRAIGHT AND PASS ROBOTS, PROCEED STRAIGHT AND PASS TEMBISA HIGH SCHOOL DROP OFF AND LOAD, PROCEED STRAIGHT AND PASS FIRE STATION, PROCEED STRAIGHT AND PASS ISIVANA ROBOTS, PROCEED STRAIGHT AND PASS ISIVANA BRIDGE DROP OFF AND LOAD, PROCEED STRAIGHT AND PASS ROBOTS DROP OF AND LOAD, TURN LEFT INTO MOKGALAKWENA STREET, TUREN RIGHT INTO DAN NTHLOME STREET, PROCEED STRAIGHT AND TURN LEFT INTO THITENG TAXI RANK DROP OFF AND LOAD AND RETURN BACK SAME ROUTE TO TEMBISA HOSPITAL TAXI RANK.
- 7.1.1.1 SWAZI INN TEMPORARY ALLOCATED TAXI RANK (Origin), PHOMOLONG TAXI RANK (Destination) -GPEMMTELTA2601A2(1001NC1001MS00053979)FROM SWAZI INN TEMPORARY ALLOCATED TAXI RANK LOAD, TURN LEFT INTO GEORGE NYANGA STREET, PROCEED STRAIGHT INTO B.P GARAGE DROP OFF AND LOAD, TURN RIGHT INTO REV.R.T.J. NAMANE DRIVE, PROCEED STRAIGHT AND DROP OFF ALONG THE ROUTE, PROCEED STRAIGHT INTO LEKANENG ROBOTS, TURN RIGHT INTO A MAPHETHU DRIVE, PROCEED STRAIGHT AND TURN LEFT INTO MOKGALAKWENA STREET, PROCEED STRAIGHT AND TURN RIGHT INTO DAN TLOOME STREET PROCEED STRAIGHT AND TURN LEFT INTO THITENG TAXI RANK DROP OFF AND LOAD, FROM THITENG TAXI RANK TURN RIGHT INTO BENJAMEN NTHLANE DRIVE, PROCEED STRAIGHT INTO ROBOTS NEXT TO ZAB.MOTOR SPARES, PROCEED STRAIGHT WITH BENJAMIN NTLANE DROP OFF AND LOAD ALONG THE ROUTE, PROCEED STRAIGHT AND PASS MATABANE HARDWARE, PROCEED STRAIGHT AND JOIN CONGO DRIVE DROP OFF AND LOAD, PROCEED STRAIGHT AND TURN RIGHT INTO NKABINDE STREET, PROCEED STRAIGHT DROP OFF AND LOAD, PASS ROBOTS NEXT TO SASOL GARAGE, NEXT ROBOTS TURN RIGHT INTO FREEDOM ROAD PROCEED STRAIGHT DROP OFF AND LOAD ALONG THE ROUTE TURN RIGHT AT FOURWAY STOP INTO S.M.SONGO DRIVE DROP POFF AND LOAD.TURN LEFT INTO MADUNA DRIVE, PASS FOURWAY STOP, PROCEED STRAIGHT AND TURN RIGHT INTO MDAKA STREET, PROCEED STRAIGHT AND PASS FOURWAY STOP TURN LEFT INTO PHOMOLONG TAXI RANK DROP OFF AND LOAD AND RETURN BACK SAME ROUTE TO SWAZI INN TEMPORARY ALLOCATED TAXI RANK.
- 7.1.1.1 SWAZI INN TEMPORARY ALLOCATED TAXI RANK (Origin), PHOMOLONG TAXI RANK (Destination) -GPEMMTELTA2601A3(1001NC1001MS00053980)FROM SWAZI INN TEMPORARY ALLOCATED TAXI RANK LOAD, TURN LEFT INTO GEORGE NYANGA STREET, PROCEED STRAIGHT INTO B.P GARAGE DROP OFF AND LOAD, TURN RIGHT INTO REV.R.TJ. NAMANE DRIVE,TURN RIGHT INTO MMAMASHIANOKE STREET NEXT TO CAPRIVI BOTTLE STORE,PROCEED STRIGHT DROIP OFF AND LOAD ALONG THE ROUTE,PASS NOKENG SUPERMARKET DROP OFF AND LOAD ALONG THE ROUTE,AT FOURWAY STOP PROCEED STRAIGHT DROP OFF AND LOAD ALONG THE ROUTE,PROCEED STRAIGHT AND JOIN MOGORORO STREET,DROP OFF AND LOAD ALONG THE ROUTE PROCEED STRAIGHT AND TURN RIGHT INTO MDAKA STREET,PROCEED STRAIGHT AND PASS FOURWAY STOP TURN LEFT INTO PHOMOLONG TAXI RANK DROP OFF AND LOAD AND RETURN BACK SAME ROUTE TO SWAZI INN TEMPORARY ALLOCATED TAXI RANK.
- 7.1.1.1 SWAZI INN TEMPORARY ALLOCATED TAXI RANK (Origin), PHOMOLONG TAXI RANK (Destination) -GPEMMTELTA2601(1001NC1001MS00053977)FROM SWAZI INN TEMPORARY ALLOCATED TAXI RANK LOAD, TURN LEFT INTO GEORGE NYANGA STREET, PROCEED STRAIGHT INTO B.P GARAGE DROP OFF AND LOAD, TURN RIGHT INTO REV.R.T.J. NAMANE DRIVE,PROCEED STRAIGHT AND DROP OFF ALONG THE ROUTE,PROCEED STRAIGHT INTO LEKANENG ROBOTS,TURN RIGHT INTO A.MAPHETHU DRIVE,PROCEED STRAIGHT AND TURN LEFT INTO MOKGALAKWENA STREET,PROCEED STRAIGHT AND TURN RIGHT INTO DAN TLOOME STREET,PROCEED STRAIGHT AND TURN LEFT INTO THITENG TAXI RANK DROP OFF AND LOAD,FROM THITENG TAXI RANK TURN RIGHT INTO BENJAMEN NTHLANE DRIVE,PROCEED STRAIGHT INTO ROBOTS NEXT TO ZAB.MOTOR SPARES, TURN LEFT INTO A.MAPHETHU DRIVE,PROCEED STRAIGHT AND DROP OFF AND LOAD,PROCEED STRAIGHT AND PASS ROBOTS NEXT TO SASOL GARAGE,PROCEED STRAIGHT AND DROP OFF AND LOAD,TURN RIGHT INTO NYATHI STREET,PROCEED STRAIGHT AND TURN LEFT INTO MADUNA DRIVE DROP OFF AND LOAD,PASS FOURWAY STOP,TURN RIGHT INTO MDAKA STREET DROP OFF AND LOAD,TURN RIGHT INTO PHOMOLONG TAXI RANK DROP OFF AND LOAD AND RETURN BACK SAME ROUTE TO SWAZI INN TEMPORARY ALLOCATED TAXI RANK.
- 7.1.1.1 SWAZI INN TEMPORARY ALLOCATED TAXI RANK (Origin), PHOMOLONG TAXI RANK (Destination) -GPEMMTELTA2601A1(1001NC1001MS00053978)FROM SWAZI INN TEMPORARY ALLOCATED TAXI RANK LOAD, TURN LEFT INTO GEORGE NYANGA STREET, PROCEED STRAIGHT INTO B.P GARAGE DROP OFF AND LOAD,TURN RIGHT INTO REV.R.T.J. NAMANE DRIVE,PROCEED STRAIGHT AND DROP OFF ALONG THE ROUTE,PROCEED STRAIGHT INTO LEKANENG ROBOTS,TURN RIGHT INTO A.MAPHETHU DRIVE,PROCEED STRAIGHT AND TURN LEFT INTO MOKGALAKWENA STREET,PROCEED STRAIGHT AND TURN RIGHT INTO DAN TLOOME STREET,PROCEED STRAIGHT AND TURN LEFT INTO THITENG TAXI RANK DROP OFF AND LOAD,FROM THITENG TAXI RANK TURN RIGHT INTO BENJAMEN NTHLANE DRIVE,PROCEED STRAIGHT INTO ROBOTS NEXT TO ZAB.MOTOR SPARES, TURN LEFT INTO A.MAPHETHU DRIVE,PROCEED STRAIGHT AND DROP OFF AND LOAD,PROCEED STRAIGHT AND PASS ROBOTS NEXT TO SASOL GARAGE,PROCEED STRAIGHT AND DROP OFF AND LOAD,TURN RIGHT INTO FREEDOM ROAD DROP OFF AND LOAD,TURN RIGHT

INTO MDAKA STREET, PROCEED STRAIGHT AND PASS FOURWAY STOP TURN LEFT INTO PHOMOLONG TAXI RANK DROP OFF AND LOAD AND RETURN BACK SAME ROUTE TO SWAZI INN TEMPORARY ALLOCATED TAXI RANK.

- 7.1.1.1 TEMBISA HOSPITAL TAXI RANK(STRAIGHTLINE) (Origin), PHOMOLONG TAXI RANK (Destination) -GPEMMTELTA2606A1(1001SG1001MS00054001)FROM TEMBISA HOSPITAL TAXI RANK(STRAIGHT LINE) LOAD, PROCEED STRAIGHT INTO FLINT MAZIBUKO STREET, TURN RIGHT INTO R.T.J. NAMANI DRIVE, PROCEED STRAIGHT AND PASS MORITING ROBOTS, DROP OFF AND LOAD, PROCEED STRAIGHT AND PASS MAKHULONG ROBOTS, PROCEED STRAIGHT DROP OFF AND LOAD, PROCEED STRAIGHT DROP OFF AND LOAD ALONG THE ROUTE, PASS B.P.GARAGE DROP OFF AND LOAD ALONG THE ROUTE, TURN RIGHT INTO A. MAPHETHO DRIVE, PROCEED STRAIGHT DROP OFF AND LOAD, TURN LEFT INTO MAKGELEKWANE STREET, TURN RIGHT INTO DAN NTHLOME STREET, PROCEED STRAIGHT AND TURN LEFT INTO THITENG TAXI RANK DROP OFF AND LOAD.PROCEEDS STRAIGHT INTO TURN RIGHT INTO BENJAMEN NTHLANE DRIVE.PROCEED STRAIGHT INTO ROBOTS NEXT TO ZAB.MOTOR SPARES, PROCEED STRAIGHT WITH BENJAMIN NTLANE DROP OFF AND LOAD ALONG THE ROUTE, PROCEED STRAIGHT AND PASS MATABANE HARDWARE, PROCEED STRAIGHT AND JOIN CONGO DRIVE DROP OFF AND LOAD, PROCEED STRAIGHT AND TURN RIGHT INTO NKABINDE STREET, PROCEED STRAIGHT DROP OFF AND LOAD, PASS ROBOTS NEXT TO SASOL GARAGE, NEXT ROBOTS TURN RIGHT INTO FREEDOM ROAD, PROCEED STRAIGHT DROP OFF AND LOAD ALONG THE ROUTE, TURN RIGHT AT FOURWAY STOP INTO S.M.SONGO DRIVE DROP POFF AND LOAD, TURN LEFT INTO MADUNA DRIVE PASS FOURWAY STOP PROCEED STRAIGHT AND TURN RIGHT INTO MDAKA STREET PROCEED STRAIGHT AND PASS FOURWAY STOP TURN LEFT INTO PHOMOLONG TAXI RANK DROP OFF AND LOAD AND RETURN BACK SAME ROUTE TO TEMBISA HOSPITAL TAXI RANK.
- 7.1.1.1 TEMBISA HOSPITAL TAXI RANK(MAIN LINE) (Origin), PHOMOLONG TAXI RANK (Destination) -GPEMMTELTA2606A2(1001SE1001MS00054002)FROM OAKMOOR TAXI RANK LOAD, TURN LEFT INTO NYARHI STREET, PROCEED STRAIGHT AT THE ROBOTS TURN LEFT INTO BRIAN MAZIBUKO STREET, PROCEED STRAIGHT DROP OFF AND LOAD AT EMMANGWENI BRIDGE NEXT TO BRIANS CHICKEN, TURN LEFT INTO BENJAMIN NTHLANE DROP OFF AND LOAD, PROCEED STRAIGHT AND PASS T.C.C SUPERMARKET(ZNICO), PROCEED STRAIGHT INTO THITENG TAXI RANK DROP OFF AND LOAD, AT ROBOTS NEXT TO ZAB MOTOR SPARES, TURN LEFT INTO ANDREW MAPHETHO DRIVE DROP OFF AND LOAD, PROCEED STRAIGHT AND JOIN ZUURFONTEIN, PASS ROBOTS NEXT TO SASOL GARAGE, TURN RIGHT INTO FREEDOM ROAD DROP OFF AND LOAD, PROCEED STRAIGHT AND TURN RIGHT INTO MDAKA STREET, PROCEED STRAIGHT AND PASS FOURWAY STOP INTO PHOMOLONG TAXI RANK DROP OFF AND LOAD, AND RETURN BACK SAME ROUTE TO TEMBISA HOSPITAL TAXI RANK.
- 7.1.1.1 OAKMOOR TAXI RANK(STRAIGHTLINE) (Origin), SWAZI INN TEMPORARY ALLOCATED TAXI RANK (Destination) -GPEMMTELTA2605A1(1001SK1001NC00053997)FROM OAKMOOR TAXI RANK(RABASOTHO) LOAD,TURN LEFT INTO NYARHI STREET,PROCEED STRAIGHT AT THE ROBOTS TURN RIGHT INTO BRIAN MAZIBUKO STREET,PROCEED STRAIGHT AND TURN LEFT INTO R.T.J.NAMANI DRIVE, DROF OFF AND LOAD,PROCEED STRAIGHT AND PASS MORITING ROBOTS,DROP OFF AND LOAD,PROCEED STRAIGHT AND PASS MAKHULONG ROBOTS,PROCEED STRAIGHT DROP OFF AND LOAD,PROCEED STRAIGHT DROP OFF AND LOAD ALONG THE ROUTE,PASS B.P.GARAGE DROP OFF AND LOAD TURN RIGHT INTO GEORGE NYANGA DRIVE,PROCEED STRAIGHT DROP OFF AND LOAD,PROCEED STRAIGHT AND PASS ROBOTS,TURN RIGHT INTO SWAZI INN TEMPORARY ALLOCATED TAXI RANK DROP OFF AND LOAD AND RETURN BACK SAME ROUTE TO OAKMOOR TAXI RANK (STRAIGHT LINE).
- 7.1.1.2 TEMBISA HOSPITAL TAXI RANK(RABASOTHO) (Origin), PHOMOLONG TAXI RANK (Destination) -GPEMMTELTA2606(1001SC1001MS00053998)FROM TEMBISA HOSPITAL TAXI RANK(RABASOTHO) LOAD, TURN LEFT INTO SAMORA MACHEL STREET , TURN RIGHT INTO R.T.J. NAMANI DRIVE,PROCEED STRAIGHT AND PASS MORITING ROBOTS,DROP OFF AND LOAD,PROCEED STRAIGHT AND TURN LEFT INTO A.MAPHETHO DRIVE DROP OFF AND LOAD,PROCEED STRAIGHT AND PASS Z.C.C. CHURCH DROP OFF AND LOAD,PROCEED STRAIGHT AND PASS ROBOTS,PROCEED STRAIGHT AND PASS TEMBISA HIGH SCHOOL DROP OFF AND LOAD,PROCEED STRAIGHT AND PASS FIRE STATION,PROCEED STRAIGHT AND PASS ISIVANA ROBOTS,PROCEED STRAIGHT AND PASS ISIVANA BRIDGE DROP OFF AND LOAD,TURN LEFT INTO SEAGULL STREET,PROCEED STRAIGHT DROP OFF AND LOAD,PROCEED STRAIGHT AND TURN RIGHT INTO BENJAMIN NTLHANE DRIVE,DROP OFF AND LOAD,PROCEED STRAIGHT ANND TURN RIGHT INTO BENJAMIN NTLHANE DRIVE,DROP OFF AND LOAD,PROCEED STRAIGHT ANND TURN RIGHT INTO BENJAMIN DROP OFF AND LOAD,AT ROBOTS NEXT TO ZEB MOTOR SPARES,TURN LEFT INTO ANDREW MAPHETHO DRIVE DROP OFF AND LOAD,PROCEED STRAIGHT AND JOIN ZUURFONTEIN, PASS ROBOTS NEXT TO SASOL GARAGE,TURN RIGHT INTO FREEDOM ROAD DROP OFF AND LOAD,PROCEED STRAIGHT AND TURN RIGHT INTO MDAKA STREET,PROCEED STRAIGHT AND PASS FOURWAY STOP INTO PHOMOLONG TAXI RANK DROP OFF AND LOAD AND RETURN BACK SAME ROUTE TO TEMBISA HOSPITAL TAXI RANK.
- 7.1.1.2 OAKMOOR TAXI RANK(STRAIGHTLINE) (Origin), PHOMOLONG TAXI RANK (Destination) -GPEMMTELTA2604A3(1001SK1001MS00053995)FROM OAKMOOR TAXI RANK(RABASOTHO) LOAD,TURN LEFT INTO NYARHI STREET,PROCEED STRAIGHT AT THE ROBOTS TURN RIGHT INTO BRIAN MAZIBUKO STREET,PROCEED STRAIGHT AND TURN LEFT INTO R.T.J.NAMANI DRIVE, DROF OFF AND LOAD,PROCEED STRAIGHT AND PASS MORITING ROBOTS,DROP OFF AND LOAD,PROCEED STRAIGHT AND PASS MAKHULONG ROBOTS,PROCEED STRAIGHT DROP OFF AND LOAD,PROCEED STRAIGHT DROP OFF AND LOAD ALONG THE ROUTE,PASS B.P.GARAGE DROP OFF AND LOAD,PROCEED STRAIGHT AND TURN RIGHT INTO MMAMASHIANOKE STREET NEXT TO CAPRIVI BOTTLE STORE,PROCEED STRIGHT DROP OFF AND LOAD

ALONG THE ROUTE, PASS NOKENG SUPERMARKET DROP OFF AND LOAD ALONG THE ROUTE, AT FOURWAY STOP PROCEED STRAIGHT DROP OFF AND LOAD ALONG THE ROUTE, PROCEED STRAIGHT AND JOIN MOGORORO STREET, DROP OFF AND LOAD ALONG THE ROUTE PROCEED STRAIGHT AND TURN RIGHT INTO MDAKA STREET, PROCEED STRAIGHT AND PASS FOURWAY STOP TURN LEFT INTO PHOMOLONG TAXI RANK DROP OFF AND LOAD AND RETURN BACK SAME ROUTE TO OAKMOOR TAXI RANK(STRAIGHTLINE).

7.1.1.2 OAKMOOR TAXI RANK(RABASOTHO) (Origin), SWAZI INN TEMPORARY ALLOCATED TAXI RANK (Destination) -GPEMMTELTA2605(1001SH1001NC00053996)FROM OAKMOOR TAXI RANK(RABASOTHO) LOAD, TURN LEFT INTO NYARHI STREET, PROCEED STRAIGHT AT THE ROBOTS TURN RIGHT INTO BRIAN MAZIBUKO STREET, PROCEED STRAIGHT AND TURN LEFT INTO R.T.J.NAMANI DRIVE, PROCEED STRAIGHT AND PASS MORITING PRIMARY SCHOOL DROF OFF AND LOAD, TURN LEFT INTO ANDREW MAPHETHO DRIVE, DROP OFF AND LOAD, PROCEED STRAIGHT AND PASS Z.C.C. CHURCH DROP OFF AND LOAD, PROCEED STRAIGHT AND PASS ROBOTS, PROCEED STRAIGHT AND PASS TEMBISA HIGH SCHOOL DROP OFF AND LOAD, TURN RIGHT INTO GEORGE NYANGA DRIVE, PROCEED STRAIGHT DROP OFF AND LOAD, PROCEED STRAIGHT AND PASS ROBOTS, TURNNRIGHT INTO SWAZI INN TEMPORARY ALLOCATED TAXI RANK DROP OFF AND LOAD AND RETURN BACK SAME ROUTE TO OAKMOOR TAXI RANK.

## 7.1.1.2 OAKMOOR TAXI RANK(MAINLINE) (Origin), PHOMOLONG TAXI RANK (Destination) -

GPEMMTELTA2604A1(1001SJ1001MS00053993)FROM OAKMOOR TAXI RANK LOAD, TURN LEFT INTO NYARHI STREET, PROCEED STRAIGHT AT THE ROBOTS TURN LEFT INTO BRIAN MAZIBUKO STREET, PROCEED STRAIGHT DROP OFF AND LOAD AT EMMANGWENI BRIDGE NEXT TO BRIANS CHICKEN, PROCEED STRAIGHT AND PASS ISIZIBA PRIMARY SCHOOL, TURN LEFT INTO MAPHETHO DRIVE, PROCEED STRAIGHT DROP OFF AND LOAD, TURN LEFT INTO N.Z. MATHEBULA STREET, DROP OFF AND LOAD, PROCEED STRAIGHT AND TURN RIGHT INTO BENJAMIN NTLHANE DRIVE, DROP OFF AND LOAD, PROCEED STRAIGHT AND PASS T.C.C. SUPERMARKET(ZNIKO)DROP OFF AND LOAD, PROCEED STRAIGHT AND PASS T.C.C. SUPERMARKET(ZNIKO)DROP OFF AND LOAD, PROCEED STRAIGHT INTO THITENG TAXI RANK DROP OFF AND LOAD, TURN RIGHT INTO BENJAMEN NTHLANE DRIVE, PROCEED STRAIGHT INTO ROBOTS NEXT TO ZAB.MOTOR SPARES, TURN LEFT INTO A.MAPHETHU DRIVE, PROCEED STRAIGHT AND DROP OFF AND LOAD, PROCEED STRAIGHT AND PASS ROBOTS NEXT TO SASOL GARAGE, PROCEED STRAIGHT AND DROP OFF AND LOAD, TURN RIGHT INTO FREEDOM ROAD DROP OFF AND LOAD, TURN RIGHT INTO MDAKA STREET, PROCEED STRAIGHT AND PASS FOURWAY STOP TURN LEFT INTO PHOMOLONG TAXI RANK DROP OFF AND LOAD AND RETURN BACK SAME ROUTE TO OAKMOOR TAXI RANK(MAINLINE).

- 7.1.1.2 OAKMOOR TAXI RANK(RABASOTHO) (Origin), PHOMOLONG TAXI RANK (Destination) -GPEMMTELTA2604A2(1001SH1001MS00053994)FROM OAKMOOR TAXI RANK(RABASOTHO) LOAD.TURN LEFT INTO NYARHI STREET PROCEED STRAIGHT AT THE ROBOTS TURN RIGHT INTO BRIAN MAZIBUKO STREET, PROCEED STRAIGHT AND TURN LEFT INTO R.T.J.NAMANI DRIVE, PROCEED STRAIGHT AND PASS MORITING PRIMARY SCHOOL DROF OFF AND LOAD, TURN LEFT INTO ANDREW MAPHETHO DRIVE, DROP OFF AND LOAD, PROCEED STRAIGHT AND PASS Z.C.C. CHURCH DROP OFF AND LOAD, PROCEED STRAIGHT AND PASS ROBOTS, PROCEED STRAIGHT AND PASS TEMBISA HIGH SCHOOL DROP OFF AND LOAD, PROCEED STRAIGHT AND PASS FIRE STATION, PROCEED STRAIGHT INTO ANDREW MAPHETHO DRIVE DROP OFF AND LOAD, PROCEED STRAIGHT AND PASS ROBOTS DROP OFF AND LOAD, TURN LEFT INTO MAKGALAKWENA STREET, TURN RIGHT INTO TLHOOME STREET, PROCEED STRAIGHT INTO THITENG TAXI RANK DROP OFF AND L0AD AND TURN RIGHT INTO BENJAMEN NTHLANE DRIVE PROCEED STRAIGHT INTO ROBOTS NEXT TO ZAB.MOTOR SPARES, TURN LEFT INTO A MAPHETHU DRIVE , PROCEED STRAIGHT AND DROP OFF AND LOAD, PROCEED STRAIGHT AND PASS ROBOTS NEXT TO SASOL GARAGE, PROCEED STRAIGHT AND DROP OFF AND LOAD, TURN RIGHT INTO NYATHI STREET, PROCEED STRAIGHT AND TURN LEFT INTO MADUNA DRIVE DROP OFF AND LOAD PASS FOURWAY STOP. TURN RIGHT INTO MDAKA STREET DROP OFF AND LOAD, TURN RIGHT INTO PHOMOLONG TAXI RANK DROP OFF AND LOAD AND RETURN BACK SAME ROUTE TO OAKMOOR TAXI RANK(RABASOTHO).
- 7.1.1.2 OAKMOOR TAXI RANK (Origin), WINNIE MANDELA TAXI RANK (Destination) -GPEMMTELTA2608(1001SP1001SO00054005)FROM OAKMOOR TAXI RANK LOAD, TURN LEFT INTO NYARHI STREET, PROCEED STRAIGHT AT THE ROBOTS TURN LEFT INTO BRIAN MAZIBUKO STREET, PROCEED STRAIGHT DRROP OFF AND LOAD, TURN LEFT ITNO R.T.J. NAMANI DRIVE, PASS MORITING PRIMARY SCHOOL, PROCEED STRAIGHT AND PASS MAKHULONG ROBOTS DROP OFF AND LOAD, PROCEED STRAIGHT AN DTURN RIGHT INTO JABU MDUNGE STREET, PROCEED STRAIGHT DROP OFF AND LOAD, PASS WINNIE MANDELA CLINIC, TURN LEFT INTO TSELOPELO TEMPORARY ALLOCATED TAXI RANK DROP OFF AND LOAD, TURN LEFT INTO WINNIE MANDELA TAXI RANK DROP OFF AND LOAD AND RETURN BACK SAME ROUTE TO OAKMOOR TAXI RANK.
- 7.1.1.2 SWAZI INN TEMPORARY ALLOCATED TAXI RANK(RABASOTHO) (Origin), HOSPITAL VIEW TANK RANK (Destination) - GPEMMTELTA2607(1001SM1001SL00054003)FROM SWAZI INN TEMPORARY ALLOCATED TAXI RANK LOAD, TURN LEFT INTO GEORGE NYANGA STREET, PROCEED STRAIGHT INTO B.P GARAGE DROP OFF AND LOAD, PROCEED STRAIGHT AND TURN LEFT INTO A. MAPHETHO STREET DROP OFF AND LOAD, PROCEED STRAIGHT AND PASS TEMBISA HIGH SCHOOL.PROCEED STRAIGHT INTO MAKHULONG ROBOTS, TURN RIGHT INTO R.T.J. NAMANI DRIVE DROP OFF AND LOAD,PASS MORITING PRIMARY SCHOOL,PROCEED STRAIGHT AND TURN RIGHT INTO SAMORA MACHEL STREET, DROP OFF AND LOAD,PROCEED STRAIGHT INTO HOSPITAL VIEW TAXI RANK DROP OFF AND LOAD AND RETURN BACK SAM ROUTE TO SWAZI INN TEMPORARY ALLOCATED TAXI RANK.

7.1.1.2 SWAZI INN TEMPORARY ALLOCATED TAXI RANK(STRAIGHTLINE) (Origin), HOSPITAL VIEW TANK RANK (Destination) - GPEMMTELTA2607A1(1001SN1001SL00054004)FROM SWAZI INN TEMPORARY ALLOCATED TAXI RANK LOAD, TURN LEFT INTO GEORGE NYANGA STREET, PROCEED STRAIGHT INTO B.P GARAGE DROP OFF AND LOAD, TURN LEFT INTO R.T.J.NAMANI DRIVE,PROCEED STRAIGHT AND PASS MORITING PRIMARY SCHOOL DROP OFF AND LOAD,PROCEED STRAIGHT AND PASS TOTAL GARAGE,TURN LEFT INTO FLINT MAZIBUKO STREET,PROCEED STRAIGHT INTO HOSPITAL TAXI RANK DRO OFF AND LOAD AND RETURN BACK SAME ROUTE TO SWAZI INN TEMPORARY ALLOCATED TAXI RANK.		
1) AOGPGP0125527 2) SYLVIA PULENG MAPHEELLE 4 6612190252086	3) 328 PADIMA SECTION, KATLEHONG, KATLEHONG, 1431 ZAMOKUHLE LONG DISTANCE TAXI ASSOCIATION	
<ul><li>4) not available New OL</li><li>6)</li></ul>	5) 1 x 15 (Seating) Gazette Number: EKU - New App 31 (10 Sep 2018)	
<ul><li>7.1.) Proposed List of Routes</li><li>7.1.1.) Minibus taxi-type service</li></ul>		
<ul> <li>7.1.1.1) Withibus taxing be schuld</li> <li>7.1.1.1. GERMISTON STATION MAIN TAXI RANK (Origin), Port Shepstone Taxi Rank (Destination) - GPEMM(ZALDTA)2917(1001N320018A10178293)FROM GERMISTON JOIN PLANTION STREET TURN RIGHT TO HIGH ROAD TURN LEFT TO JACK</li> <li>STREET PROCEED STRAIGHT TO RIFINERY ROAD JOIN N2 HIGH WAY AND OFFRAMP TO N3 ,TURN</li> <li>LEFT TO UMLAZI ROAD, PROCEED AND TURN</li> <li>LEFT INTO N2 SOUTH PROCEED PORTSHEPSTON, TURN LEFT INTO BEZLY STREET PROCEED AND ENTER PORTSHEPSTONE MAIN TAXI RANK.</li> <li>RETURN BACK USING THE SAME ROUTE.</li> </ul>		
<ul> <li>7.1.1.2. GERMISTON STATION MAIN TAXI RANK (Origin), Nongoma Taxi Rank (Destination) - GPEMM(ZALDTA)2916(1001N320019H10178295)FROM GERMISTON JOIN PLANTION STREET TURN RIGHT TO HIGH ROAD TURN LEFT TO JACK STREET PROCEED STRAIGHT TO RIFINERY ROAD JOIN N2 HIGH WAY AND OFFRAMP TO N3, OFF RAMP AND TURN LEFT INTO R23 HEIDELBURG ROAD, TURN LEFT INTO PINAAR STREET, TURN RIGHT INTOJOUBERT STREET PROCEED TO LAINGSNEK STREET PROCEED STRAIGHT INTO VOLKRUST ROAD TURN LEFT INTO R34, TURN LEFT INTO R69 TURN RIGHT INTO VOLKRUST ROAD TURN LEFT INTO R34, TURN LEFT INTO R69 TURN RIGHT INTO NONGOMA ROAD PROCEED AND PASS VRYHEID, TURN LEFT INTO R69, TURN RIGHT INTO NONGOMA ROAD PROCEED STRAIGHT AND ENTER NONGOMA MAIN TAXI RANK DROP OFF AND LOAD. RETURN BACK USING THE SAME ROUTE.</li> </ul>		
RIGHT TO HIGH ROAD TURN LEFT TO JACK STRE WAY AND OFFRAMP TO N3 TO DURBAN,PROCEEL	297)FROM GERMÍSTON JOIN PLANTATION STREET TURN ET PROCEED STRAIGHT TO RIFINERY ROAD JOIN N2 HIGH O STRAIGHT INTO DURBAN,TURN LEFT INTO ALICE EED STRAIGHT INTO MNGENI ROAD,ENTER DURBAN	
7.1.1.4. GERMISTON STATION MAIN TAXI RANK (Origin), Vi	Olksrust (Volksrust) (Destination) -	

GPEMM(ZALDTA)2908(1001N38202BV10178300)FROM GERMISTON JOIN PLANTATION STREET TURN RIGHT TO HIGH ROAD TURN LEFT TO JACK STREET PROCEED STRAIGHT TO RIFINERY ROAD JOIN N2 HIGH WAY AND OFFRAMP TO N3,PROCEED AND JOIN R23,TURN INTO PINAAR STREET,PROCEED AND TURN RIGHT INTO JOUBERT STREET, TURN RIGHT INTO LOUISTRICHART STREET,PROCEED AND ENTER VOLKRUST MAIN TAXI RANK,DROP OFF AND LOAD. RETURN BACK USE THE SAME ROUTE.

7.1.1.5. GERMISTON STATION MAIN TAXI RANK (Origin), Pietermaritzburg Taxi Rank (Destination) -GPEMM(ZALDTA)2909(1001N320018310178302)FROM GERMISTON JOIN PLANTATION STREET TURN RIGHT TO HIGH ROAD TURN LEFT TO JACK STREET PROCEED STRAIGHT TO RIFINERY ROAD JOIN N2 HIGH WAY AND OFFRAMP TO N3,TO PIETRMARIZBURG,PROCEED TO PIETERMARITZBURG, OFF-RAMP AND TURN LEFT INTO CHURCH STREET,TURN RIGHT INTO BOOM STREET,TURN LEFT INTO PIETERMARITZBURG

STREET, PROCEED STRAIGHT INTO 48 CHURCH STREET, ENTER PIETERMARMARITZBURG MAIN TAXI RANK.DROP OFF AND LOAD. RETURN BACK USING THE SAME ROUTE TO JOHANNESBURG PARK CITY TAXI RANK.

7.1.1.6. GERMISTON MAIN TAXI RANK (Origin), Newcastle Taxi Rank (Destination) -GPEMM(ZALDTA)2910(1001MM20018Z10178303)FROM GERMISTON JOIN PLANTATION STREET TURN RIGHT TO HIGH ROAD TURN LEFT TO JACK STREET PROCEED STRAIGHT TO RIFINERY ROAD JOIN N2 HIGH WAY AND OFFRAMP TO N3,TURN LEFT INTO R23 IN HEIDLEBURG,PROCEED STRAIGHT AND TURN LEFT INTO DAN MINAAR STREET, TURN RIGHT INTO JOUBERT STREET PROCEED STRAIGHT INTO LANGSNEK STREET,PROCEED STRAIGHT INTO VOLKRUST ROAD,PROCEED INTO NEWCASTLE TOWN,TURN RIGHT INTO MURICHSON STREET,TURN RIGHT INTO VOORTREKKER STREET,PROCEED AND ENTER NEWCASTLE SIZWE MAIN TAXI RANK, DROP OFF AND LOAD. RETURN BACK USING THE SAME ROUTE TO JOHANNESBURG PARK CITY MAIN TAXI RANK

7.1.1.7. GERMISTON MAIN TAXI RANK (Origin), Ladysmith Taxi Rank (Destination) -GPEMM(ZALDTA)2911(1001MM2001A210178306)FROM GERMISTON JOIN PLANTATION STREET TURN RIGHT TO HIGH ROAD STREET, TURN RIHT INTO DEVILLIERS STREET, TURN LEFT INTO HARRISON STREET, TURN LEFT IN BREE STREET, TURN RIGHT LEFT IN TO END STREET, TURN RIGHT INTO ROCKY STREET ,TURN RIGHT INTO SIVEWRITE AVENUE, TURN LEFT INTO M2 EAST, TURN LEFT INTO N3, PROCEED WITH N3, TURN LEFT INTO ILLING ROAD, PROCEED TO LADYSMITH TOWN, PROCEED STRAIGHT INTO LADYSMITH SIZWE MAIN TAXI RANK DROP OFF AND LOAD. RETURN BACK USING THE SAME ROUTE **B. FROM GERMISTON JOIN PLATION STREET** TURN RIGHT TO HIGH ROAD TURN LEFT TO JACK STREET PROCEED STRAIGHT TO REFINERY ROAD JOIN N2 HIGH WAY AND OFFRAMP TO N3, TURN LEFT INTO ILLING ROAD, PROCEED TO LADYSMITH TOWN, PROCEED STRAIGHT INOT LADYSMITH SIZWE MAIN TAXI RANK DROP OFF AND LOAD. RETURN BACK USING THE SAME ROUTE.

- 7.1.1.8. GERMISTON MAIN TAXI RANK (Origin), Vryheid Taxi Rank (Destination) -GPEMM(ZALDTA)2912(1001MM2001A410178308)FROM GERMISTON JOIN PLANTION STREET TURN RIGHT TO HIGH ROAD TURN LEFT TO JACK STREET PROCEED STRAIGHT TO RIFINERY ROAD JOIN N2 HIGH WAY AND OFFRAMP TO N3, OFF-RAMP AND TURN LEFT INTO R23 HEIDELBERG ROAD, TURN LEFT INTO PINAAR STREET,TURN RIGHT INTO JOUBERT STREET,PROCEED TO LAINGSNEK STREET PROCEED ASTRAIGHT INTO VOLKRUST ROAD,TURN LEFT INTO R34,TURN LEFT INTO R33,PROCEED AND ENTER VRYHEID MAIN TAXI RANK. RETURN BACK USING THE SAME ROUTE.
- 7.1.1.9. GERMISTON MAIN TAXI RANK (Origin), Vrede (Vrede) (Destination) -GPEMM(ZALDTA)2915(1001MM7203CH10178310)FROM GERMISTON JOIN PLANTION STREET TURN RIGHT TO HIGH ROAD TURN LEFT TO JACK
  STREET PROCEED STRAIGHT TO RIFINERY ROAD JOIN N2 HIGH WAY AND OFFRAMP TO N3, PROCEED AND TURN LEFT INTO R26 VILLIEARS, TURN INTO R103, PROCEED AND TURN LEFT INTO R543,TURN RIGHT INTO VREDE MAIN TAXI RANK. RETURN BACK USING THE SAME ROUTE.
- 7.1.1.1 GERMISTON MAIN TAXI RANK (Origin), Balfour (Balfour) (Destination) -GPEMM(ZALDTA)3206INP(1001MM8203DA10195401)FROM GERMISTON MIAN TAXI RANK, LOAD, , PROCEED INTO PLANTATION ROAD, TURN RIGHT INTO HIGH ROAD, TURN LEFT INTO PARK STREET, PROCEED AND JOIN JACK STREET, PROCEED AND JOIN M2 WEST, PROCEED AND TURN LEFT INTO N3, PROCEED AND PASS HEIDELBURG, OFFRAMP LEFT INTO R23, PROCEED TO BALFOUR MAIN TAXI RANK. DROP OFF. DROP OFF AND LOAD AND RETURN BACK THE SAME ROUTE

734 No. 41911

- 7.1.1.1 GERMISTON MAIN TAXI RANK (Origin), Durban Taxi Rank (Warwick Avenue) (Destination) -GPEMM(ZALDTA)3205INP(1001MM20019810195403)FROM GERMISTON MAIN TAXI RANK, LOAD, PROCEED INTO PLANTATION ROAD, TURN RIGHT INTO HIGH ROAD, TURN LEFT INTO PARK STREET, PROCEED AND JOIN JACK STREET, PROCEED AND JOIN M2 WEST, PROCEED AND TURN LEFT AND JOIN N3, PASS HEIDELBURG, PASS VILLIERS, PASS WARDEN, PASS HARRYSMITH, OFFRAMP INTO R103, PROCEED STRAIGHT INTO HARYSMITH ROAD, AND TURN LEFT INTO POORT STREET, PROCEED STRAIGHT AND JOIN ALEXANDER STREET, AND TURN RIGHT INTO LYELL STREET, INTO LADYSMITH MAIN TAXI RANK DROP OFF, PROCEED STRAIGHT INTO SHORT STREET AND TURN LEFT INTO N11/R103 PROCEED STRAIGHT AND PASS COLENZO ,PROCEED STRAIGHT INTO R74,AND TURN LEFT INTO R103, PROCEED STRAIGHT INTO HARDING STREET AND TURN RIGHT INTO ALEXANDER STREET INTO ESCOURT MAIN TAXI RANK DROP OFF, JOIN ALEXANDER AND TURN RIGHT TO JOIN HARDING STREET, AND TURN RIGHT INTO RORNES STREET, TURN LEFT AND JOIN N3, AND PASS MOOI RIVER, AND OFF RAMP AND TURN RIGHT INTO CHURCH STREET AND TURN RIGHT INTO EAST STREET PROCEED STRAIGHT INTO BOOM STREET, INTO PIETERMARITZBURG TAXI RANK DROP OFF, TURN LEFT INTO PINE STREET, TURN RIGHT INTO PETER KERKHHOOFF STREET, AND TURN RIGHT INTO BOSHOF STREET, PROCEED STRAIGHT INTO NEW ENGLAND STREET, AND TURN RIGHT AND JOIN N3, OFF RAMP AND JOIN RICHMOND ROAD, PROCEED STRAIGHT INTO OLD MAIN STREET AND TURN RIGHT INTO ANDERSON STREET INTO PINE TOWN TAXI DROP OFF AND LOAD PROCEED STRAIGHT AND TURN LEFT INTO OLD MAIN STREET, TURN LEFT AND JOIN N3, OFF RAMP AT BEREA ROAD, PROCEED STRAIGHT INTO ALICE STREET, INTO DURBAN MARKET TAXI RANK, DROP OFF AND LOAD AND RETURN BACK THE SAME ROUTE.
- 7.1.1.1 GERMISTON MAIN TAXI RANK (Origin), Standerton (Standerton) (Destination) -GPEMM(ZALDTA)3203INP(1001MM8203DN10195404)FROM GERMISTON MAIN TAXI RANK, LOAD, PROCEED INTO PLANTATION ROAD, TURN RIGHT INTO HIGH ROAD, TURN LEFT INTO PARK STREET, PROCEED AND JOIN JACK STREET, PROCEED AND JOIN M2 WEST, PROCEED AND TURN LEFT INTO N3, PROCEED AND PASS HEIDELBURG, OFFRAMP LEFT INTO R23 TO BALFOUR, PROCEED AND PASS GREYLINGSTAD, PROCEED TO STANDERTON AND ENTER THE STANDERTON MAIN TAXI RANK. DROP OFF AND LOAD AND RETURN BACK THE SAME ROUTE
- 7.1.1.1 GERMISTON MAIN TAXI RANK (Origin), Newcastle Taxi Rank (Destination) -GPEMM(ZALDTA)3201INP(1001MM20018Z10195406)FROM GERMISTON TAXI RANK, LOAD, PROCEED INTO PLANTATION ROAD, TURN RIGHT INTO HIGH ROAD, TURN LEFT INTO PARK STREET, PROCEED AND JOIN JACK STREET, PROCEED AND JOIN M2 WEST, PROCEED AND TURN LEFT INTO N3, PROCEED AND PASS HEIDELBURG, OFFRAMP LEFT STANDERTON, PROCEED TO PERDEKOP, OFFLOAD, PROCEED TO VOLKRAST, OFFLOAD, PROCEED TO CHARLESTOWN, OFFLOAD, PROCEED AND OFFRAMP INTO N11, PROCEED AND JOIN ALLEN STREET, TURN RIGHT INTO KERKLAND STREET, PROCEED AND TURN RIGHT INTO VOORTREKKER STREET, PROCEED AND ENTER THE NEWCASTLE MAIN TAXI RANK. DROP OFF AND LOAD, RETURN BACK THE SAME ROUTE.
- 7.1.1.1 GERMISTON MAIN TAXI RANK (Origin), MEMEL ZAMANI MAIN TAXI RANK\* (Destination) GPEMM(ZALDTA) 3207(1001MM1001WP10195407)FROM GERMISTON MAIN TAXI RANK, LOAD, PROCEED INTO PLANTATION ROAD, TURN RIGHT INTO HIGH ROAD, TURN LEFT INTO PARK STREET, PROCEED AND JOIN JACK STREET, PROCEED AND JOIN M2 WEST, PROCEED AND TURN LEFT INTO N3,PROCEED ON N3 AND OFFRAMP LEFT INTO R103, PROCEED AND TURN RIGHT INTO R103, PROCEED AND TURN LEFT INTO R34, TURN RIGHT INTO R34, PROCEED AND TURN LEFT INTO VOORTREKKER STREET, TURN LEFT EUFEES STREET, ENTER INTO VILLIARS TAXI RANK OFF LOAD AND LOAD ON RETURN, PROCEED STRAGHT TO MEMEL ZAMANI TAXI RANK, DROP OFF AND LOAD AND RETURN BACK THE SAME ROUTE.
- 7.1.1.1 GERMISTON MAIN TAXI RANK (Origin), MONDLO MAIN TAXI RANK\* (Destination) -GPEMM(ZALDTA)3202,INP(1001MM1001WK10195409)FROM GERMISTON TAXI RANK, LOAD, PROCEED INTO PLANTATION ROAD, TURN RIGHT INTO HIGH ROAD, TURN LEFT INTO PARK STREET, PROCEED AND JOIN JACK STREET, PROCEED AND JOIN M2 WEST, PROCEED AND TURN LEFT INTO N3, PROCEED AND PASS HEIDELBURG, OFFRAMP LEFT INTO R23 TO BALFOUR, PROCEED AND PASS GREYLINGSTAD, PROCEED AND PASS STANDERTON, PROCEED TO PERDEKOP, OFFLOAD, PROCEED TO VOLKRAST, OFFLOAD, PROCEED PASS CHARLESTOWN, PROCEED AND JOIN N11, PROCEED AND TURN LEFT INTO R34, PROCEED TO UITRECHT, OFFLOAD AND LOAD ON RETURN, PROCEED TO BLOOD RIVER,TURN LEFT INTO R33, PROCCEED STRAIGHT INTO KERK STREET, TURN LEFT INTO LANDROST STREET, TURN RIGHT INTO VRYHEID OK 6TAXI RANK OFFLOAD, TURN RIGHT INTO KERK STREET, AND TURN LEFT INTO OOS STREET, TURN RIGHT INTO R34, INTO MONDLO TAXI RANK OFFLOAD AND LOAD, PROCEED WITH P258 ROAD TO MVUNYANE TAXI RANK, DROP OFF AND LOAD AND RETURN BACK USING THE SAME ROUTE
- 7.1.1.1 GERMISTON MAIN TAXI RANK (Origin), MONDLO MAIN TAXI RANK\* (Destination) -GPEMM(ZALDTA)3202A(1001MM1001WK10195463)FROM GERMISTON TAXI RANK, LOAD, PROCEED INTO PLANTATION ROAD, TURN RIGHT INTO HIGH ROAD, TURN LEFT INTO PARK STREET, PROCEED AND JOIN JACK STREET, PROCEED AND JOIN M2 WEST, PROCEED AND TURN LEFT INTO N3, PROCEED AND PASS HEIDELBURG, OFFRAMP LEFT INTO R23 TO BALFOUR, PROCEED AND PASS GREYLINGSTAD, PROCEED AND PASS STANDERTON, PROCEED TO PERDEKOP, OFFLOAD, PROCEED TO VOLKRAST, OFFLOAD, PROCEED PASS CHARLESTOWN, PROCEED AND JOIN N11, PROCEED AND TURN LEFT INTO R34, PROCEED TO

UITRECHT, OFFLOAD AND LOAD ON RETURN, PROCEED TO BLOOD RIVER.TURN LEFT INTO R33, PROCCEED STRAIGHT INTO KERK STREET, TURN LEFT INTO LANDROST STREET, TURN RIGHT INTO VRYHEID OK 6TAXI RANK OFFLOAD AND LOAD ON RETURN, TURN RIGHT INTO KERK STREET, AND TURN LEFT INTO OOS STREET, TURN RIGHT INTO R34, INTO MONDLO TAXI RANK. DROP OFF AND LOAD, PROCEED AND TURN LEFT INTO P258 ROAD TO MVUNYANE TAXI RANK OFF LOAD AND

PROCEED TO LEZA HOSPITAL LUNDI TAXI RANK OFFLOAD AND LOAD, RETURN TO MONDLO TAXI RANK, LOAD AND RETURN BACK THE SAME ROUTE TO GERMISTON TAXI RANK.

4) not available New OI

6)

3) 226 UMOYA STREET, KINGSWAY, BENONI, 1501 Benoni Taxi Association 5) 1 x 15 (Seating) Gazette Number: EKU - New App 31 (10 Sep 2018)

7

7.1.) Proposed List of Routes

7.1.1.) Minibus taxi-type service

- 7.1.1.1. ETWATWA WEST TAXI RANK (Origin), HOSPITAL ROAD TAXI RANK (NORTHMEAD) (Destination) -GPEMMBTA0106A1(1001JI1000KP00051277)FROM BARCELONA TAXI RANK LOAD, PROCEED STRAIGHT INTO ETWATWA WEST TAXI RANK LOAD PROCEED STRAIGHT INTO KOPIE MOTEBANG AVENUE TURN RIGHT INTO HOLLFONTEIN ROAD, TURN RIGHT INTO N12, OFF RAMP INTO SNAKE ROAD, TURN RIGHT INTO PRETORIA ROAD, TURN LEFT INTO 11TH STREET, TURN RIGHT INTO O'LLERYMEIL STREET DROP- OFF AND LOAD, PROCEED STRAIGHT INTO STOCKROS STREET, DROP OFF AND LOAD, PROCEED STRAIGHT INTO HANNEKOM STREET DROP OFF AND LOAD ALONG THE ROUTE, PROCEED STRAIGHT INTO OAKS STREET DROP OFF AND LOAD ALONG THE ROUTE, PROCEED STRAIGHT INTO GREAT NORTH ROAD DROP OFF ALONG THE ROUTE, PROCEED STRAIGHT INTO HOSPITAL ROAD DROP OFF, PROCEED STRAIGHT INTO WEBB STREET DROP OFF, PROCEED STRAIGHT INTO HOSPITAL ROAD TAXI RANK DROP OFF AND LOAD AND RETURN BACK SAME ROUTE TO ETWATWA WEST TAXI RANK.
- 7.1.1.2. ETWATWA WEST TAXI RANK (Origin), DUNSWART STATION TAXI RANK (Destination) -GPEMMBTA0107A1(1001JI1000J300051279)FROM BARCELONA TAXI RANK LOAD, PROCEED STRAIGHT INTO TWATWA WEST TAXI RANK LOAD PROCEED STRAIGHT INTO KOPIE MOTEBANG AVENUE TURN RIGHT INTO HOLLFONTEIN ROAD, TURN RIGHT INTO N12, OFF RAMP INTO ATLAS ROAD, TURN RIGHT INTO COMMISIONER STREET PROCEED STRAIGHT INTO DUNSWARD STATION TAXI RANK DROP OFF AND LOAD AND RETURN BACK SAME ROUTE TO TWATWA WEST TAXI RANK.
- 7.1.1.3. ETWATWA EAST LASVEGAS TAXI RANK (Origin), DUNSWART STATION TAXI RANK (Destination) -GPEMMBTA0107(1001JI1000J200051278) FROM ETWATWA EAST LASVEGAS TAXI RANK LOAD, PROCEED STRAIGHT INTO EISELEN STREET, TURN RIGHT INTO MADIKIZELA STREET, PROCEED STRAIGHT AND TURN RIGHT INTO HOLLFONTEIN ROAD.TURN RIGHT INTO N12.0FF RAMP INTO ATLAS ROAD.TURN RIGHT INTO COMMISIONER STREET PROCEED STRAIGHT INTO DUNSWARD STATION TAXI RANK DROP OFF AND LOAD AND RETURN BACK SAME ROUTE TO THWATHWA EAST LASVEGAS TAXI RANK.
- 7.1.1.4. DAVEYTON CENTRAL TAXI RANK (Origin), FARAMEYER HOSPITAL ROAD TAXI RANK (Destination) -GPEMMBTA0108(1000P81000KP00051280)FROM DAVEYTON CENTRAL TAXI RANK LOAD, PROCEED STRAIGHT INTO TURTON STREET, PROCEED STRAIGHT AND JOIN LURRIE ROAD, TURN LEFT INTO KERK STREET, PROCEED STRAIGHT INTO KINGSWAY ROAD, TURN RIGHT INTO PUTFONTEIN, PROCEED STRAIGHT INTO N12, TURN LEFT INTO TOM JONES STREET, TURN RIGHT INTO GREAT NORTH ROAD, TURN LEFT INTO MAIN ROAD, TURN RIGHT INTO BAILEY ROAD, PROCEED STRAIGHT AND JOIN MERCURY STREET, TURN RIGHT INTO SOUTHY STREET, PROCEED STRAIGHT INTO KEI STREET, PROCEED STRAIGHT INTO HOSPITAL ROAD TURN LEFT INTO HOSPITAL TAXI RANK DROP OFF AND LOAD AND RETURN BACK SAME ROUTE TO DAVEYTON CENTRAL TAXI RANK.
- 7.1.1.5. LAKESIDE TAXI RANK (Lake Side Mall) (Origin), NORTHMEAD TAXI RANK (Destination) -GPEMMBTA0109(1000P21000J400051281) FROM BENONI LAKESIDE TAXI RANK LOAD, PROCEED STRAIGHT INTO KEMPSTON STREET, TURN RIGHT INTO VOORTREKKER STREET, PROCEED STRAIGHT AND JOIN SEVENTH STREET, TURN RIGHT INTO WEBB STREET, PROCEED STRAIGHT AND JOIN HANNEKOM STREET, TURN LEFT INTO OAK STREET, PROCEED STRAIGHT AND JOIN BENONI ROAD, TURN RIGHT INTO QUEENSBERRY STREET DROP OFF AND LOAD, TURN LEFT AND TURN RIGHT INTO HIGH ROAD , PROCEED STRAIGHT INTO GREAT NORTH ROAD DROP OFF AND LOAD, TURN RIGHT INTO BAILEY STREET DROP OFF AND LOAD, PROCEED STRAIGHT INTO STOCKROSS STREET, PROCEED STRAIGHT INTO SOUTHY STREET DROP OFF AND LOAD PROCEED STRAIGHT INTO MAIN ROAD PROCEED STRAIGHT INTO NORTHMEAD TAXI RANK DROP OFF AND LOAD AND RETURN BACK SAME ROUTE BACK TO BENONI LAKESIDE TAXI RANK.
- 7.1.1.6. LAKESIDE TAXI RANK (Lake Side Mall) (Origin), FOURWAY STOP BP GARAGE TEMPORARY ALLOCATED TAXI RANK (BAPSFONTEIN) (Destination) - GPEMMBTA0110(1000P21000P800051282)FROM BENONI LAKESIDE TAXI RANK LOAD, TURN RIGHT INTO VOORTREKKER STREET, PROCEED AND JOIN SEVENTH STREET, TURN RIGHT INTO FIFTH STREET, TURN LEFT INTO PRETORIA ROAD, PROCEED STRAIGHT INTO BAPSFONTEIN FOURWAY

STOP BP GARAGE TEMPORARY ALLOCATED TAXI RANK DROP OFF AND LOAD AND RETURN BACK SAME ROUTE TO BENONI LAKESIDE TAXI RANK.

- 7.1.1.7. ETWATWA WEST TAXI RANK (Origin), BENONI TRAFFIC CIRCLE CORNER OF LIVERPOOL, BIRNMINGHAM & READING STREET (Destination) GPEMMBTA0116A2(1001JI1000XP00051289)FROM BARCELONA TAXI RANK LOAD,PROCEED STRAIGHT INTO ETWATWA WEST TAXI RANK LOAD,PROCEED STRAIGHT INTO KOPIE MOTEBANG AVENUE,TURN RIGHT INTO HOLLFONTEIN ROAD,TURN RIGHT INTO N12,OFF RAMP INTO SNAKE ROAD,TURN RIGHT INTO NEW MODDER ROAD,PROCEED STRAIGHT AND JOIN AMPHILL ROAD DROP OFF AND LOAD, TURN LEFT INTO KIMBOLTON ROAD DROP OFF AND LOAD,PROCEED STRAIGHT AND JOIN LIVERPOOL ROAD,TURN RIGHT INTO LURTON ROAD DROP OFF AND LOAD,TURN LEFT INTO BIRMINGHAM ROAD DROP OFF AND LOAD,PROCEED STRAIGHT INTO BIRMINGHAM ROAD DROP OFF AND LOAD,PROCEED STRAIGHT INTO TRAFFIC CIRCLE AT BIRMINGHAM,LIVERPOOL AND READING STREET DROP OFF AND LOAD AND RETURN BACK SAME ROUTE TO ETWATWA WEST TAXI RANK.
- 7.1.1.8. ETWATWA WEST TAXI RANK (Origin), BENONI TRAFFIC CIRCLE CORNER OF LIVERPOOL, BIRNMINGHAM & READING STREET (Destination) GPEMMBTA0116A1(1001JI1000XP00051288)FROM BARCELONA TAXI RANK LOAD,PROCEED STRAIGHT INTO ETWATWA WEST TAXI RANK LOAD,PROCEED STRAIGHT INTO KOPIE MOTEBANG AVENUE,TURN RIGHT INTO HOLLFONTEIN ROAD,TURN RIGHT INTO N12,OFF RAMP INTO TOM JONES,TURN RIGHT INTO HARPUR STREET DROP OFF AND LOAD,TURN LEFT INTO LIVERPOOL STREET DROP OFF AND LOAD ,TURN LEFT INTO BIRMINGHAM ROAD DROP OFF AND LOAD,PROCEED STRAIGHT INTO BIRMINGHAM ROAD DROP OFF AND LOAD,PROCEED STRAIGHT INTO AND READING STREET DROP OFF AND LOAD AND RETURN BACK SAME ROUTE TO ETWATWA WEST TAXI RANK.
- 7.1.1.9. DAVEYTON MAIN TAXI RANK (Origin), MAMELODI DENNEBOOM TAXI RANK (Destination) -GPEMMBTA0136(1000P81000PM10051299)FROM DAVEYTON MAIN TAXI RANK LOAD,TURN LEFT INTO EISELEN STREET,TURN LEFT INTO TURTON STREET PROCEED STRAIGHT AND JOIN LURRIE ROAD,TURN RIGHT INTO KERK STREET,TURN LEFT INTO GELDENHUIS ROAD,TURN RIGHT INTO R25 BAPSFONTEIN ROAD,TURN LEFT INTO WAPADRAND LYNWOOD ROAD,PROCEED STRAIGHT INTO SIMON VERMOOD ROAD,TURN RIGHT INTO WATLOO ROAD TURN RIGHT INTO TSAMAYA ROAD,TURN RIGHT INTO MAMELODI DENNEBOOM TAXI RANK DROP 0FF AND LOAD AND RETURN BACK SAME TO DAVEYTON MAIN TAXI RANK.
- 7.1.1.1 LAS VEGAS TAXI RANK (ETWATWA) (Origin), ATLAS TAXI RANK (Destination) -GPEMMBTA0135(1000PE1205LI00051298)FROM LASVEGAS TAXI RANK(ETWATWA) LOAD, TURN LEFT INTO EISELEN STREET, TURN RIGHT INTO MADIKIZELA STREET, TURN RIGHT INTO HOLLFONTEIN ROAD, TURN RIGHT INTO N12, OFF RAMP AND TURN RIGHT INTO ATLAS ROAD DROP OFF AND LOAD, TURN RIGHT INTO FINCH ROAD, TURN LEFT INTO FINCH ROADAT ATLAS TAXI RANK DROP OFF AND LOAD AND RETURN BACK SAME ROUTE TO LASVEGAS TAXI RANK(ETWATWA).
- 7.1.1.1 DUNSWART STATION TAXI RANK (Origin), ATLAS TAXI RANK (Destination) -GPEMMBTA0123(1000P81000J400050998)FROM DUNSWART STATION TAXI RANK LOAD, TURN LEFT INTO COMMISIONER STREET, TURN RIGHT INTO MAIN REEF ROAD, TURN LEFT INTO EDWARD STREET DROP OFF AND LOAD, TURN RIGHT INTO SUNNYSIDE STREET DROP OFF AND LOAD, TURN RIGHT INTO LAKEFIELD ROAD DROP OFF AND LOAD, PROCEED STRAIGHT INTO MAIN REEF ROAD DROP OFF AND LOAD , TURN LEFT INTO FUELED STREET DROP OFF AND LOAD, PROCEED STRAIGHT INTO MAIN REEF ROAD DROP OFF AND LOAD , TURN LEFT INTO FUELED STREET DROP OFF AND LOAD, PROCEED STRAIGHT INTO MERCURY STREET DROP OFF AND LOAD, PROCEED STRAIGHT INTO ATLAS TAXI RANK DROP OFF AND LOAD AND RETURN BACK SAME ROUTE TO DUNSWART STATION TAXI RANK.
- 7.1.1.1 BENONI STATION TAXI RANK (Origin), OAKMOOR A (OAKMOOR STATION) (Destination) -GPEMMBTA0121(1000P11000J00050997)FROM BENONI STATION TAXI RANK LOAD,TURN LEFT INTO LURTON ROAD,TURN LEFT INTO LIVERPOOL ROAD, TURN RIGHT INTO HARPUR AVENUE,TURN LEFT INTO BUNYAN STREET, PROCEED STRAIGHT INTO GREAT NORTH ROAD,TURN RIGHT INTO HIGH ROAD,PROCEED STRAIGHT INTO R23,TURN RIGHT INTO WORTHS STREET,TURN LEFT INTO OAKMORE STATION TAXI RANK DROP OFF AND LOAD AND RETURN BACK SAME ROUTE TO BENONI STATION TAXI RANK.
- 7.1.1.1 DAVEYTON CENTRAL TAXI RANK (Origin), ATLASVILLE TAXI RANK (Destination) -GPEMMBTA0125(1000P81205LI00051002)FROM DAVEYTON CENTRAL TAXI RANK LOAD,PROCEED STRAIGHT INTO TURTON STREET,PROCEED STRAIGHT AND JOIN LURRIE ROAD,TURN LEFT INTO KERK STREET,TURN LEFT INTO R51 PAUL KRUGER ROAD,DROP OFF AND LOAD,TURN RIGHT INTO BEDFONTEIN ROAD DROP OFF AND LOAD,TURN RIGHT INTO N12,OFF RAMP AND TURN RIGHT INTO ATLAS ROAD DROP OFF AND LOAD ALONG THE ROUTE,TURN RIGHT INTO FINCH ROAD,TURN LEFT INTO ATLAS TAXI RANK DROP OFF AND LOAD AND RETURN BACK SAME ROUTE TO DAVEYTON CENTRAL TAXI RANK.
- 7.1.1.1 LAS VEGAS TAXI RANK (ETWATWA) (Origin), SPRINGS STATION MAIN TAXI RANK (Destination) -GPEMMBTA0124(1000PE1000OS00051000)FROM LASVEGAS TAXI RANK (ETHWATHWA) LOAD,TURN LEFT INTO EISELEN STREET,TURN RIGHT INTO R555, PROCEED STRAIGHT INTO PANSY STREET,PROCEED STRAIGHT INTO MAIN WELGEDACHT DROP OFF AND LOAD,TURN LEFT INTO R29 SPRINGS ROAD DROP OFF AND LOAD,TURN RIGHT INTO SECOND STREET DROP OFF AND LOAD,PROCEED STRAIGHT INTO SPRINGS STATION TAXI RANK DROP OFF AND LOAD AND RETURN BACK SAME ROUTE TO LASVEGAS TAXI

RANK(ETHWATHWA).

- 7.1.1.1 BENONI STATION TAXI RANK (Origin), BARCELONA TAXI RANK (Destination) -GPEMMBTA0127(1000P81000PM10051005)FROM BENONI STATION TAXI RANK LOAD, TURN LEFT INTO LURTON ROAD, TURN LEFT INTO LIVERPOOL ROAD, TURN RIGHT INTO HAPUR AVENUE, TURN LEFT INTO BUNYAN STREET, TURN RIGHT INTO N12, OFF-RAMP AND TURN LEFT INTO PUTFONTEIN ROAD DROP OFF AND LOAD, TURN LEFT INTO R51 DROP OFF AND LOAD, PROCEED STRAIGHT INTO DURANT ROAD DROP OFF AND LOAD, PROCEED STRAIGHT INTO MORGAN TEBATABA ROAD DROP OFF AND LOAD, PROCEED STRAIGHT INTO BARCELONA TAXI RANK DROP OFF AND LOAD AND RETURN BACK SAME ROUTE TO BENONI STATION TAXI RANK,
- 7.1.1.1 LAS VEGAS TAXI RANK (ETWATWA) (Origin), ATLASVILLE TAXI RANK (Destination) -GPEMMBTA0126(1000PE1205LI00051004)FROM LASVEGAS TAXI RANK(ETWATWA) LOAD,TURN LEFT INTO EISELEN STREET,TURN RIGHT INTO MADIKIZELA STREET,TURN RIGHT INTO HOLLFONTEIN ROAD,TURN RIGHT INTO N12,OFF RAMP AND TURN RIGHT INTO ATLAS ROAD DROP OFF AND LOAD,TURN RIGHT INTO FINCH ROAD,TURN LEFT INTO FINCH ROAD DROP OFF AND LOAD AND RETURN BACK SAME ROUTE TO ETWATWA TAXI RANK (ETWATWA).
- 7.1.1.1 BENONI STATION TAXI RANK (Origin), KEMPTON PARK STATION TAXI RANK (Destination) -GPEMMBTA0128(1000J41000P800051006)FROM BENONI STATION TAXI RANK LOAD,TURN LEFT INTO LURTON ROAD,TURN LEFT INTO LIVERPOOL ROAD,TURN RIGHT INTO HAPUR AVENUE,TURN LEFT INTO BUNYAN STREET ,PROCEED STRAIGHT INTO GREAT NORTH ROAD, POMONA M32,TURN LEFT INTO ALBERTROSS ROAD,TURN RIGHT INTO LANGHOVEN STREET,TURN LEFT INTO CENTRAL AVENUE, TURN LEFT INTO PRETORIA ROAD,TURN RIGHT INTO KEPMTON PARK STATION TAXI RANK DROP OFF AND LOAD AND RETURN BACK SAME ROUTE TO BENONI STATION TAXI RANK.
- 7.1.1.1 BENONI STATION TAXI RANK (Origin), OAKMORE STATION TAXI RANK (Destination) -GPEMMBTA0129(1000P81000OS00051007)FROM BENONI STATION TAXI RANK LOAD, TURN LEFT INTO LURTON ROAD, TURN LEFT INTO LIVERPOOL ROAD, TURN RIGHT INTO HARPUR AVENUE, TURN LEFT INTO BUNYAN STREET, PROCEED STRAIGHT INTO GREAT NORTH ROAD, TURN RIGHT INTO HIGH ROAD, PROCEED STRAIGHT INTO R23, TURN RIGHT INTO WORTHS STREET, TURN LEFT INTO OAKMORE STATION TAXI RANK DROP OFF AND LOAD AND RETURN BACK SAME ROUTE TO BENONI STATION TAXI RANK.
- 7.1.1.1 LAKESIDE TAXI RANK (Lake Side Mall) (Origin), SEYISO & EISELEN STREET TEMPORARY ALLOCATED TAXI RANK (DAVEYTON) (Destination) - GPEMMBTA0103A1(1000P21000P800051265)FROM TEMPORARY ALLOCATED TAXI RANK NEXT TO LAKESIDE MALL IN BENONI LOAD,TURN LEFT INTO VOORTREKKER STREET,TURN LEFT INTO KEMPSTON STREET,TURN RIGHT INTO WILLSTEAD STREET,TURN LEFT INTO PRINCESS STREET,PROCEED STRAIGHT AND JOIN NEW MODDER ROAD,TURN LEFT INTO DAVEYTON ROAD,PROCEED STRAIGHT INTO HEALD STREET DROP OFF AND LOAD ,PROCEED STRAIGHT INTO MATHEWSON STREET DROP OFF AND LOAD,PROCEED STRAIGHT INTO BRITS STREET DROP OFF AND LOAD,U-TURN AT MATHEWSON STREET,TURN LEFT INTO SEHOKO STREET DROP OFF AND LOAD,PROCEED STRAIGHT INTO THONGA STREET DROP OFF AND LOAD, TURN LEFT INTO DUNGENI STREET DROP OFF AND LOAD,U-TURN AT DUNGENI STREET, INTO EISELEN STREET TEMPORARY ALLOCATED TAXI RANK DROP OFF AND LOAD,U-TURN AT DUNGENI STREET, INTO EISELEN STREET TEMPORARY ALLOCATED TAXI RANK DROP OFF AND LOAD AND RETURN BACK SAME ROUTE TO LAKESIDE TAXI RANK.
- 7.1.1.2 DAVEYTON MAIN TAXI RANK (Origin), APEX-INDUSTRIES TAXI RANK (Destination) -GPEMMBTA0130(1000J11000P500051009)FROM DAVEYTON TAXI RANK LOAD, TURN RIGHT INTO EISELEN STREET, PROCEED STRAIGHT INTO HEALD STREET, PROCEED STRAIGHT INTO DAVEYTON ROAD, TURN LEFT INTO MAIN REEF ROAD, TURN RIGHT INTO APEX ROAD DROP OFF AND LOAD, TURN LEFT INTO DE TROIT ROAD, TURN RIGHT INTO APEX STREET, IN APEX INDUSTRIES DROP OFF AND LOAD AND RETURN BACK SAME ROUTE TO DAVEYTON TAXI RANK.
- 7.1.1.2 LAKESIDE TAXI RANK (Lake Side Mall) (Origin), SEYISO & EISELEN STREET TEMPORARY ALLOCATED TAXI RANK (DAVEYTON) (Destination) - GPEMMBTA0103A2(1000P21000P800051268)FROM TEMPORARY ALLOCATED TAXI RANK NEXT TO LAKESIDE MALL IN BENONI LOAD,TURN LEFT INTO VOORTREKKER STREET,TURN LEFT INTO KEMPSTON STREET,TURN RIGHT INTO WILLSTEAD STREET,TURN LEFT INTO PRINCESS STREET,PROCEED STRAIGHT AND JOIN NEW MODDER ROAD,TURN LEFT INTO DAVEYTON ROAD,PROCEED STRAIGHT INTO HEALD STREET DROP OFF AND LOAD,PROCEED STRAIGHT INTO MATHEWSON STREET DROP OFF AND LOAD,TURN LEFT INTO PHASWANA STREET DROP OFF AND LOAD,PROCEED STRAIGHT AND TURN RIGHT INTO SEHOKO STREET DROP OFF AND LOAD,PROCEED STRAIGHT INTO THONGA STREET,DROP OFF AND LOAD ,PROCEED STRAIGHT INTO RHAMZA STREET DROP OFF AND LOAD,PROCEED STRAIGHT AND TURN RIGHT INTO GUMEDE STREET DROP- OFF AND LOAD,TURN LEFT INTO MOCKE STREET DROP OFF AND LOAD ,PROCEED STRAIGHT INTO RHAMZA STREET DROP OFF AND LOAD,PROCEED STRAIGHT AND TURN RIGHT INTO GUMEDE STREET DROP- OFF AND LOAD,TURN LEFT INTO MOCKE STREET DROP OFF AND LOAD ,TURN LEFT INTO EISELEN STREET DROP-OFF AND LOAD,PROCEED STRAIGHT INTO EISELEN STREET TEMPORARY ALLOCATED TAXI RANK DROP OFF AND LOAD AND RETURN BACK SAME ROUTE TO LAKESIDE MALL TAXI RANK(BENONI).
- 7.1.1.2 LAKESIDE TAXI RANK (Lake Side Mall) (Origin), SEYISO & EISELEN STREET TEMPORARY ALLOCATED TAXI RANK (DAVEYTON) (Destination) - GPEMMBTA0103A3(1000P21000P800051269)FROM TEMPORARY ALLOCATED TAXI RANK NEXT TO LAKESIDE MALL IN BENONI LOAD,TURN LEFT INTO VOORTREKKER STREET,TURN LEFT

INTO KEMPSTON STREET, TURN RIGHT INTO WILLSTEAD STREET, TURN LEFT INTO PRINCESS STREET, PROCEED STRAIGHT AND JOIN NEW MODDER ROAD, TURN LEFT INTO DAVEYTON ROAD, PROCEED STRAIGHT INTO HEALD STREET DROP OFF AND LOAD, TURN LEFT INTO NGOMANI STREET DROP OFF AND LOAD, TUN RIGHT INTO SIGALO STREET DROP OFF AND LOAD, TURN RIGHT INTI GIJA STREET DROP-OFF AND LOAD, PROCEED STRAIGHT INTO HLAKWANE STREET DROP OFF AND LOAD, PROCEED STRAIGHT AND TURN LEFT INTO TUTON STREET DROP-OFF AND LOAD, PROCEED STRAIGHT INTO EISELEN DROP OFF AND LOAD, PROCEED STRAIGHT INTO SEYISO AND EISELEN STREET TEMPORARY ALLCATED TAXI RANK DROP OFF AND LOAD AND RETURN BACK SAME ROUTE TO LAKESIDE MALL TAXI RANK(BENONI).

- 7.1.1.2 LAKESIDE TAXI RANK (Lake Side Mall) (Origin), SEYISO & EISELEN STREET TEMPORARY ALLOCATED TAXI RANK (DAVEYTON) (Destination) - GPEMMBTA0103A4(1000P21000P800051271)FROM TEMPORARY ALLOCATED TAXI RANK NEXT TO LAKESIDE MALL LOAD, TURN LEFT INTO VOORTREKKER STREET, TURN LEFT INTO KEMPSTON STREET, TURN RIGHT INTO WILLSTEAD STREET, TURN LEFT INTO PRINCESS STREET, PROCEED STRAIGHT AND JOIN NEW MODDE ROAD, TURN LEFT INTO DAVEYTON ROAD, PROCEED STRAIGHT INTO HEALD STREET DROP OFF AND LOAD, PROCEED STRAIGHT AND JOIN EISELEN STREET, TURTN LEFT INTO MOCKE STREET DROP OFF AND LOAD, PROCEED STRAIGHT AND TURN LEFT INTO EISELEN STREET, PROCEED STRAIGHT INTO SEYISO AND EISELEN TEMPORARY ALLOCATED TAXI RANK DROP OFF AND LOAD, AND RETURN BACK SAME ROUTE TO LAKESIDE TAXI RANK.
- 7.1.1.2 LAKESIDE TAXI RANK (Lake Side Mall) (Origin), SEYISO & EISELEN STREET TEMPORARY ALLOCATED TAXI RANK (DAVEYTON) (Destination) - GPEMMBTA0103A5(1000P21000P800051272)FROM TEMPORARY ALLOCATED TAXI RANK NEXT TO LAKESIDE MALL IN BENONI LOAD,TURN RIGHT INTO VOORTREKKER STREET,PROCEED STRAIGHT AND JOIN 7TH STREET,TURN RIGHT INTO 5TH STREEET,TURN LEFT INTO 2ND STREET DROP OFF AND LOAD,TURN RIGHT INTO ELEVENTH STREET DROP OFF AND LOAD,TURN LEFT INTO PRETORIA ROAD DROP OFF AND LOAD,TURN RIGHT INTO SPRINGS ROAD R51 DROP OFF AND LOAD,TURN RIGHT INTO CONCOURT STREET/SENTRAST STREET DROP OFF AND LOAD,TURN LEFT INTO TOTIUS STREET DROP OFF AND LOAD,TURN RIGHT AND JOIN SPRINGS ROAD DROP OFF AND LOAD,TURN RIGHT INTO KOROURT STREET/SENTRAST STREET DROP OFF AND LOAD,TURN LEFT INTO KINGSWAY ROAD DROP OFF AND LOAD,TURN LEFT INTO HEALD STREET, DROP OFF AND LOAD AND PROCEED STRAIGHT INTO VARIOUS ALTERNATIVES,DROP OFF AND LOAD AND RETURN BACK TO LAKESIDE TAXI RANK.
- 7.1.1.2 SEYISO & EISELEN STREET TEMPORARY ALLOCATED TAXI RANK (DAVEYTON) (Origin), BENONI TRAFFIC CIRCLE CORNER OF LIVERPOOL, BIRNMINGHAM & READING STREET (Destination) GPEMMBTA0104(1000P81000XP00051273)FROM SEYISO & EISELEN TEMPORARY ALLOCATED TAXI RANK LOAD, TURN RIGHT INTO MOCKE STREET, TURN RIGHT5 INTO EISELEN STREET, PROCEED STRAIGHT INTO HEALD STREET, PROCEED STRAIGHT INTO DAVEYTON ROAD, TURN RIGHT INTO NEW MODDER ROAD, TURN RIGHT INTO AMPHILL AVENUE DROP OFF AND LOAD ALONG THE ROUTE, PROCEED STRAIGHT INTO KIMBOLTON ROAD DROP OFF ANHD LOAD ALONG THE ROUTE, PROCEED STRAIGHT INTO LIVERPOOL ROAD, TURN RIGHT INTO LUTON ROAD DROP OFF AND LOAD ALONG THE ROUTE, PROCEED STRAIGHT AND TURN LEFT INTO BIRMINGHAM ROAD DROP OFF AND LOAD ALONG THE ROUTE, PROCEED STRAIGHT AND TURN LEFT INTO BIRMINGHAM ROAD DROP OFF AND LOAD ALONG THE ROUTE OFF AND LOAD ALONG THE ROUTE OFF AND LOAD AND READING STREET DROP OFF AND LOAD AND RETRUN BACK SAME ROUTE TO SEYISO & EISELEN TEMPORARY ALLOCATED TAXI RANK. ORIGIN & DESTINATION VISA VERSA???????
- 7.1.1.2 ETWATWA EAST LASVEGAS TAXI RANK (Origin), HOSPITAL ROAD TAXI RANK (FARAMEYER) (Destination) -GPEMMBTA0105(1001JI1000KP00051274)FROM ETWATWA EAST LASVEGAS TAXI RANK LOAD,PROCEED STRAIGHT EISELEN STREET,TURN RIGHT INTO MADIKIZELA STREET ,PROCEED STRAIGHT AND TURN RIGHT INTO HOLLFONTEIN ROAD,TURN RIGHT INTO N12,OFF RAMP INTO TOM JONES,TURN RIGHT INTO GREAT NORTH ROAD,TURN LEFT INTO MAIN STREET,TURN RIGHT INTO BAYLEY STREET,PROCEED STRAIGHT INTO SOUTH STREET,PROCEED STRAIGHT INTO KEI ROAD,TURN LEFT INTO HOSPITAL ROAD TAXI RANK DROP OFF AND LOAD AND RETURN BACK SAME ROUTE TO THWATHWA EAST LASVEGAS TAXI RANK.
- 7.1.1.2 ETWATWA EAST LASVEGAS TAXI RANK (Origin), HOSPITAL ROAD TAXI RANK (NORTHMEAD) (Destination) -GPEMMBTA0106(1001JI1000KP00051276)FROM ETWATWA EAST LASVEGAS TAXI RANK LOAD,PROCEED STRAIGHT INTO EISELEN STREET, TURN RIGHT INTO MADIKIZELA STREET,TURN RIGHT INTO HOLLFONTEIN ROAD TURN RIGHT INTO N12,OFF RAMP INTO SNAKE ROAD ,TURN RIGHT INTO PRETORIA ROAD,TURN LEFT INTO 11TH STREET,TURN RIGHT INTO O'LLERYMEIL STREET DROP- OFF AND LOAD,PROCEED STRAIGHT INTO STOCKROS STREET,DROP OFF AND LOAD,PROCEED STRAIGHT INTO HANNEKOM STREET DROP OFF AND LOAD ALONG THE ROUTE,PROCEED STRAIGHT INTO OAKS STREET DROP OFF AND LOAD ALONG THE ROUTE,PROCEED STRAIGHT INTO GREAT NORTH ROAD DROP OFF ALONG THE ROUTE,PROCEED STRAIGHT INTO HOSPITAL ROAD DROP OFF,PROCEED STRAIGHT INTO WEBB STREET DROP OFF,PROCEED STRAIGHT INTO HOSPITAL ROAD TAXI RANK DROP OFF AND LOAD AND RETURN BACK SAME ROUTE TO ETWATWA EAST LASVEGAS TAXI RANK.
- 7.1.1.2 BARCELONA TAXI RANK & ETWATWA WEST TAXI RANK (Origin), HOSPITAL ROAD TAXI RANK (FARAMEYER) (Destination) - GPEMMBTA0105A1(1000PD1000KP00051275)FROM BARCELONA TAXI RANK LOAD,PROCEED STRAIGHT INTO ETWATWA WEST TAXI RANK LOAD,PROCEED STRAIGHT INTO KOPIE MOTEBANG AVENUE,TURN RIGHT INTO HOLLFONTEIN ROAD,TURN RIGHT INTO N12,OFF RAMP INTO TOM JONES,TURN RIGHT INTO GREAT NORTH ROAD,TURN LEFT INTO MAIN STREET,TURN RIGHT INTO BAYLEY STREET,PROCEED STRAIGHT INTO SOUTHY STREET,PROCEED STRAIGHT INTO KEI ROAD,TURN LEFT INTO HOSPITAL ROAD TAXI RANK DROP OFF AND LOAD AND RETURN BACK SAME ROUTE TO THWATHWA EAST

LASVEGAS TAXI RANK.

- 7.1.1.2 DAVEYTON MAIN TAXI RANK (Origin), OAKMORE STATION TAXI RANK (Destination) -GPEMMBTA0118(1000J21000J300050980)FROM DAVEYTON MAIN TAXI RANK LOAD, TURN RIGHT INTO EISELEN STREET, PROCEED STRAIGHT INTO HEALD STREET, TURN RIGHT INTO KINGSWAY ROAD, TURN RIGHT INTO R51, TURN LEFT INTO SPRINGS ROAD, PROCEED STRAIGHT AND TURN RIGHT INTO PRETORIA ROAD, TURN LEFT INTO PUTFONTEIN ROAD, TURN RIGHT INTO R23, TURN RIGHT INTO OLD PRETORIA ROAD, TURN LEFT INTO OAKMOOR STATION TAXI RANK DROP OFF AND LOAD AND RETURN BACK SAME ROUTE TO DAVEYTON MAIN TAXI RANK.
- 7.1.1.3 ETWATWA EAST LASVEGAS TAXI RANK (Origin), BENONI TRAFFIC CIRCLE CORNER OF LIVERPOOL, BIRNMINGHAM & READING STREET (Destination) - GPEMMBTA0116(1000P81000XP00050977)FROM ETWATWA EAST LASVEGAS TAXI RANK LOAD,INTO EISELEN STREET,PROCEED STRAIGHT AND TURN RIGHT INTO MADIKIZELA STREET,TURN RIGHT INTO HOLLFONTEIN PROCEED STRAIGHT AND JOIN N12, OFF RAMP INTO SNAKE ROAD TURN RIGHT INTO NEW MODDER ROAD,PROCEED STRAIGHT AND JOIN AMPHILL ROAD DROP OFF AND LOAD, TURN LEFT INTO TOM JONES STREET DROP OFF AND LOAD,TURN RIGHT INTO HAPUR AVENUE DROP OFF AND LOAD, TURN LEFT INTO BIRMINGHAM ROAD DROP OFF AND LOAD,TURN NIGHT INTO BIRMINGHAM, ROAD DROP OFF AND LOAD, PROCEED STRAIGHT INTO TRAFFIC CIRCLE AT BIRMINGHAM,LIVERPOOL AND READING DROP OFF AND LOAD AND RETURN BACK SAME ROUTE TO ETWATWA EAST LASVEGAS TAXI RANK.
- 7.1.1.3 LAKESIDE TAXI RANK (Lake Side Mall) (Origin), DUNGENI (Daveyton) (Destination) -GPEMMBTA0102(1000P21383T900050992)FROM LAKESIDE MALL TAXI RANK LOAD, TURN LEFT INTO VOORTREKKER STREET, TURN LEFT INTO KEMPSTON STREET, TURN RIGHT INTO WILLSTEAD STREET, TURN LEFT INTO PRINCESS STREET, PROCEED STRAIGHT AND JOIN NEW MODDE ROAD, TURN LEFT INTO DAVEYTON ROAD, PROCEED STRAIGHT INTO HEALD STREET DROP OFF AND LOAD , PROCEED STRAIGHT INTO MATHEWSON STREET DROP OFF AND LOAD, PROCEED STRAIGHT INTO BRITS STREET DROP OFF AND LOAD, U-TURN AT MATHEWSON STREET, TURN LEFT INTO SEHOKO STREET DROP OFF AND LOAD, PROCEED STRAIGHT INTO THONGA STREET DROP OFF AND LOAD, TURN LEFT INTO DUNGENI STREET DROP OFF AND LOAD, U-TURN AT DUNGENI STREET, INTO EISELEN STREET DROP OFF AND LOAD AND RETURN BACK SAME ROUTE TO LAKESIDE TAXI RANK.
- 7.1.1.3 BENONI STATION TAXI RANK (Origin), BARCELONA TAXI RANK (Destination) -GPEMMBTA0119(1000P11000PD00050981)FROM BENONI STATION TAXI RANK LOAD, TURN LEFT INTO LURTON ROAD, TURN LEFT INTO LIVERPOOL ROAD, TURN RIGHT INTO HAPUR AVENUE, TURN LEFT INTO BUNYAN STREET, TURN RIGHT INTO N12, OFF-RAMP AND TURN LEFT INTO PUTFONTEIN ROAD DROP OFF AND LOAD, TURN LEFT INTO R51 DROP OFF AND LOAD, PROCEED STRAIGHT INTO DURANT ROAD DROP OFF AND LOAD, PROCEED STRAIGHT INTO MORGAN TEBATABA ROAD DROP OFF AND LOAD, PROCEED STRAIGHT INTO BARCELONA TAXI RANK DROP OFF AND LOAD AND RETURN BACK SAME ROUTE TO BENONI STATION TAXI RANK,
- 7.1.1.3 LAS VEGAS TAXI RANK (ETWATWA) (Origin), SPRINGS STATION MAIN TAXI RANK (Destination) -GPEMMBTA0132(1000BX1000P500050993)FROM LASVEGAS TAXI RANK (ETWATWA) LOAD, TURN LEFT INTO EISELEN STREET, TURN RIGHT INTO R555, PROCEED STRAIGHT INTO PANSY STREET, PROCEED STRAIGHT INTO MAIN WELGEDACHT DROP OFF AND LOAD, TURN LEFT INTO R29 SPRINGS ROAD DROP OFF AND LOAD, TURN RIGHT INTO SECOND STREET DROP OFF AND LOAD, PROCEED STRAIGHT INTO SPRINGS STATION TAXI RANK DROP OFF AND LOAD AND RETURN BACK SAME ROUTE TO LASVEGAS TAXI RANK(ETWATWA).
- 7.1.1.3 BARCELONA TAXI RANK (Origin), RYNFIELD TEMPORARY ALLOCATED TAXI RANK (Destination) -GPEMMBTA0133(1000PD1203E900050994)FROM BARCELONA TAXI RANK LOAD, PROCEED STRAIGHT INTO MORGAN MTEBATEBA ROAD, PROCEED STRAIGHT INTO DURANT ROAD, PROCEED STRAIGHT INTO SPRINGS ROAD DROP OFF AND LOAD, TURN LEFT INTO PRETORIA ROAD DROP OFF AND LOAD, PROCEED STRAIGHT INTO HASSIE PARK IN RYNFIELD DROP OFF AND LOAD AND RETURN BACK SAME ROUTE TO BARCELONA TAXI RANK.
- 7.1.1.3 LAKESIDE TAXI RANK (Lake Side Mall) (Origin), SEYISO & EISELEN STREET TEMPORARY ALLOCATED TAXI RANK (DAVEYTON) (Destination) - GPEMMBTA0103(1384361A2UYM00050996)FROM TEMPORARY ALLOCATED TAXI RANK NEXT TO LAKESIDE MALL IN BENONI LOAD,TURN LEFT INTO VOORTREKKER STREET,TURN LEFT INTO KEMPSTON STREET,TURN RIGHT INTO WILLSTEAD STREET,TURN LEFT INTO PRINCESS STREET,PROCEED STRAIGHT AND JOIN NEW MODDER ROAD,TURN LEFT INTO DAVEYTON ROAD,PROCEED STRAIGHT INTO HEALD STREET DROP OFF AND LOAD,PROCEED STRAIGHT INTO MATHEWSON STREET DROP OFF AND LOAD,PROCEED STRAIGHT INTO PHASWANA STREET DROP OFF AND LOAD,PROCEED STREET INTO NGOMANE STREET DROP OFF AND LOAD,PROCEED STRAIGHT INTO MPISANE STREET DROP OFF AND LOAD,PROCEED STRAIGHT INTO TRAFFIC CIRCLE DROP OFF AND LOAD,PROCEED STRAIGHT INTO EISELEN STREET DROP OFF AND LOAD,PROCEED STRAIGHT INTO MALL TAXI RANK DROP OFF AND LOAD,PROCEED STRAIGHT INTO EISELEN AND DUNGENI STREET DROP OFF AND LOAD,PROCEED STRAIGHT INTO WESLEY,PROCEED STRAIGHT INTO GUMEDE STREET,PROCEED STRAIGHT INTO THITHA 517

THEATRE DROP OFF AND LOAD, PROCEED STRAIGHT INTO TUTON STREET DROP OFF AND LOAD, PROCEED STRAIGHT INTO CATHOLIC CHURCH DROP OFF AND LOAD, PROCEED STRAIGHT INTO GUMBI STREET DROP OFF AND LOAD, PROCEED STRAIGHT INTO GUMBI STREET DROP OFF AND LOAD, PROCEED STRAIGHT INTO POLONY PASSAGE DROP OFF AND LOAD, PROCEED STRAIGHT INTO NKABINDE STREET DROP OFF AND LOAD, PROCEED STRAIGHT INTO BHEKUZULU AND EISELEN STREET DROP OFF AND LOAD, PROCEED STRAIGHT INTO SEYISO AND EISELEN STRAIGHT INTO SEYISO AND EISELEN TEMPORARY ALLOCATED TAXI RANK DROP- OFF AND LOAD AND RETURN BACK SAME ROUTE TO LAKESIDE TAXI RANK.

- 7.1.1.3 DAVEYTON CENTRAL TAXI RANK (Origin), ATLASVILLE TAXI RANK (Destination) -GPEMMBTA0134(1000P81000P700050995)FROM DAVEYTON CENTRAL TAXI RANK LOAD, PROCEED STRAIGHT INTO TURTON STREET, PROCEED STRAIGHT AND JOIN LURRIE ROAD, TURN LEFT INTO KERK STREET, TURN LEFT INTO R51 PAUL KRUGER ROAD, DROP OFF AND LOAD, TURN RIGHT INTO BEDFONTEIN ROAD DROP OFF AND LOAD, TURN RIGHT INTO N12, OFF RAMP AND TURN RIGHT INTO ATLAS ROAD DROP OFF AND LOAD ALONG THE ROUTE, TURN RIGHT INTO FINCH ROAD, TURN LEFT INTO ATLAS TAXI RANK DROP OFF AND LOAD AND RETURN BACK SAME ROUTE TO DAVEYTON CENTRAL TAXI RANK.
- 7.1.1.3 DAVEYTON MAIN TAXI RANK (Origin), NORTHMEAD TAXI RANK (Destination) -GPEMMBTA0131(1205LB1000P500050976)FROM DAVEYTON TAXI RANK LOAD, PROCEED STRAIGHT INTO TURTON STREET, PROCEED STRAIGHT INTO LURRIE ROAD, TURN LEFT INTO KERK STREET, TURN LEFT INTO R51, TURN RIGHT INTO PUTFONTEIN ROAD, TURN RIGHT INTO N12, OFF RAMP INTO SNAKE ROAD, TURN RIGHT INTO PRETORIA ROAD, TURN LEFT INTO ELEVENTH STREET, TURN RIGHT INTO O'LERRYMEIL STREET, PROCEED STRAIGHT INTO STOCKROSS STREET, PROCEED STRAIGHT AND JOIN HANNEKOM STREET, PROCEED STRAIGHT INTO WEBB STREET DROP OFF AND LOAD, TURN RIGHT INTO GREAT NBORTH ROAD DROP OFF AND LOAD, TURN LEFT INTO HOSPITAL ROAD DROP OFF AND LOAD, TURN LEFT INTO NORTHMEAD TAXI RANK DROP OFF AND LOAD AND RETURN BACK SAME ROUTE TO DAVEYTON TAXI RANK.
- 7.1.1.3 BENONI STATION TAXI RANK (Origin), PRETORIA BOSMAN STATION TAXI RANK (Destination) -GPEMMBTA0114(1000P71000L810050975)FROM BENONI STATION TAXI RANK LOAD,PROCEED STRAIGHT INTO LURTON ROAD, TURN LEFT INTO LIVERPOOL STREET,TURN RIGHT INTO HARPUR AVENUE,TURN LEFT INTO BUNYAN STREET,PROCEED STRAIGHT AND JOIN GREAT NORTH ROAD,TURN RIGHT INTO HIGH ROAD,PROCEED STRAIGHT AND JOIN R25 (OLIFANTS ROAD) TURN RIGHT INTO FREEWAY R21,PROCEED STRAIGHT INTO MANDELA DRIVE ,TURN LEFT INTO BOSMAN STREET, PROCEED STRAIGHT INTO BOSMAN STATION TAXI RANK DROP OFF AND LOAD AND RETURN BACK SAME ROUTE TO BENONI TAXI RANK.
- 7.1.1.3 BENONI STATION TAXI RANK (Origin), DAVEYTON MAIN TAXI RANK (Destination) -GPEMMBTA0113(1000XP1001FJ10050974)FROM BENONI STATION TAXI RANK LOAD, TURN LEFT INTO LIVERPOOL ROAD, TURN RIGHT INTO HARPER AVENUE, TURN RIGHT INTO VOORTREKKER STREET, TURN LEFT INTO SNAKE ROAD, TURN RIGHT INTO MAIN REEF ROAD, TURN LEFT INTO DAVEYTON ROAD, PROCEED STRAIGHT AND JOIN HEALD STREET, PROCEED STRAIGHT INTO PHASWANE STREET DROP OFF AND LOAD, PROCEED STRAIGHT INTO NGOMANE STREET DROP OFF AND LOAD, PROCEED STRAIGHT INTO DUNGENI STREET DROP OFF AND LOAD, PROCEED STRAIGHT INTO SEHOKO STREET DROP OFF AND LOAD, PROCEED STRAIGHT INTO MOCKE STREET DROP OFF AND LOAD, PROCEED STRAIGHT INTO RAMZA STREET DROP OFF AND LOAD, PROCEED STRAIGHT INTO SEHOKO STREET DROP OFF AND LOAD, PROCEED STRAIGHT INTO MOCKE STREET DROP OFF AND LOAD, PROCEED STRAIGHT INTO RAMZA STREET DROP OFF AND LOAD, PROCEED STRAIGHT INTO INTO GUMEDE STREET DROP OFF AND LOAD, PROCEED STRAIGHT INTO TURTON STREET DROP OFF AND LOAD, PROCEED STRAIGHT INTO MOLOKO STREET DROP OFF AND LOAD, PROCEED STRAIGHT INTO GUMEDE STREET DROP OFF AND LOAD, PROCEED STRAIGHT INTO TURTON STREET DROP OFF AND LOAD, PROCEED STRAIGHT INTO MOLOKO STREET DROP OFF AND LOAD, PROCEED STRAIGHT INTO EISELEN STREET DROP OFF AND LOAD, TURN LEFT INTO SEYISO STREET, TURN RIGHT INTO MOLOKO STREET JROP OFF AND LOAD, TURN LEFT INTO SEYISO STREET, PROCEED STRAIGHT INTO DAVEYTON MAIN TAXI RANK DROP OFF AND LOAD AND RETURN BACK SAME ROUTE TO BENONI STATION TAXI RANK.
- 7.1.1.4 BENONI MARKET TAXI RANK (Origin), MAMKELI STREET TEMPORARY ALLOCATED TAXI RANK (WATTVILLE) (Destination) - GPEMMBTA0115(1000XP1000P100050973)FROM BENONI MARKET TAXI RANK LOAD,TURN RIGHT INTO LURTON ROAD,TURN LEFT INTO BIRMINGHAM ROAD, TURN RIGHT INTO READING ROAD,PROCEED STRAIGHT AND JOIN MABUYA STREET DROP OFF AND LOAD,TURN LEFT INTO DUBE STREET DROP OFF AND LOAD,PROCEED STRAIGHT AND TURN RIGHT INTO XABA STREET DROP OFF AND LOAD,PROCEED STRAIGHT INTO MAMKELI STREET DROP OFF AND LOAD AND RETURN BACK SAME ROUTE TO BENONI MARKET TAXI RANK.
- 7.1.1.4 DAVEYTON MAIN TAXI RANK (Origin), DUNSWART STATION TAXI RANK (Destination) -GPEMMBTA0112(1000XP1000P800050972)FROM DAVEYTON MAIN TAXI RANK LOAD,PROCEED STRAIGHT INTO EISELEN STREET,PROCEED STRAIGHT AND JOIN HEALD STREET,PROCEED STRAIGHT INTO DAVEYTON ROAD,TURN RIGHT INTO NEW MODDER ROAD,PROCEED STRAIGHT AND JOIN AMPHILL AVENUE,PROCEED STRAIGHT AND JOIN MAIN REEF ROAD,TURN LEFT INTO COMMISSIONER STREET,TURN RIGHT INTO DUNSWART TAXI RANK DROP OFF AND LOAD AND RETURN BACK SAME ROUTE TO DAVEYTON MAIN TAXI RANK.
- 7.1.1.4 BARCELONA TAXI RANK (Origin), DUNSWART STATION TAXI RANK (Destination) -GPEMMBTA0111(1000P81000J100050971)FROM BARCELONA TAXI RANK LOAD, PROCEED STRAIGHT INTO

ETWATWA WEST TAXI RANK LOAD, PROCEED STRAIGHT INTO KOPIE MOTEBANG AVENUE, TURN RIGHT INTO HOLLFONTEIN ROAD, TURN RIGHT INTO N12, OFF RAMP INTO ATLAS ROAD, TURN RIGHT INTO COMMISIONER STREET, PROCEED STRAIGHT INTO DUNSWARD STATION TAXI RANK DROP OFF AND LOAD AND RETURN BACK SAME ROUTE TO BARCELONA TAXI RANK.

- 7.1.1.4 BENONI STATION TAXI RANK (Origin), Polokwane Indian Centre Taxi rank (Destination) -GPEMM(BTA-LD)0137(1000P150023G10198710)BENONI STATION TAXI RANK TO POLOKWANE TAXI RANK FROM BENONI STATION TAXI RANK LOAD,TURN RIGHT INTO LUTON ROAD,TURN LEFT INTO LIVERPOOL STREET,TURN RIGHT INTO HARPUR STREET,TURN LEFT INTO BUNYAN STREET,PROCEED STRAIGHT AND JOIN GREAT NORTH,TURN RIGHT INTO HIGH ROAD,PROCEED STRAIGHT AND JOIN R23,TURN RIGHT INTO R21,OFF RAMP INTO NI NORTH,TURN LEFT INTO R101,PROCEED STRAIGHT AND PASS NABOOMSPRUIT,POTGIETERRUS,PROCEED STRAIGHT WITH R101, PROCEED STRAIGHT INTO POLOKWANE TOWNLANDS,TURN RIGHT INTO POLOKWANE TAXI RANK DROP OFF AND LOAD AND RETURN BACK SAME ROUTE TO BENONI STATION TAXI RANK.
- 7.1.1.4 Benoni Taxi Rank (Origin), Leporogong(Lebowakgomo) (Lepelle-Nkumpi Rural) (Destination) -GPEMM(BTALD)0138B(1000XP520ALB10198777)FROM BENONI STATION TAXI RANK LOAD,ITURN LEFT INTO LUTON ROAD,TURN LEFT INTO LIVERPOOL ROAD, TURN RIGHT INTO HAPUR AVENUE,TURN LEFT INTO BUNYAN STREET,PROCEED STRAIGHT AND JOIN GREAT NORTH, TURN RIGHT INTO HIGH ROAD,TURN RIGHT INTO R21,OFF-RAMP AND TURN RIGHT INTO N1, OFF-RAMP AND TURN RIGHT INTO SETTLERS, PROCEED STRAIGHT AND PASS ROADTAN, ZEBEDIELA, GROOTHOEK, TURN RIGHT TO LEBOWA-KGOMO, HABAKUK CHIKOANE TAXI RANK DROP OFF AND LOAD AND RETURN BACK SAME ROUTE TO BENONI STATION TAXI RANK.
- 7.1.1.4 DAVEYTON MAIN TAXI RANK (Origin), SPRINGS STATION MAIN TAXI RANK (Destination) -GPEMMBTA0142(1000P81000OS00051301)FROM DAVEYTON STATION TAXI RANK LOAD,TURN RIGHT INTO EISELEN STREET, PROCEED STRAIGHT INTO HEALD ROAD,TURN RIGHT INTO KINGSWAY ROAD,TURN LEFT INTO R51 PAUL KRUGER ROAD,TURN LEFT INTO FOURTH AVENUE DROP OFF AND LOAD,TURN RIGHT INTO FIRST AVENUE DROP OFF AND LOAD,TURN LEFT INTO FIRST STREET DROP OFF AND LOAD,PROCEED STRAIGHT INTO SPRINGS STATION TAXI RANK DROP OFF AND LOAD AND RETURN BACK SAME ROUTE TO DAVEYTON MAIN TAXI RANK.
- 7.1.1.4 NORTHMEAD MALL TAXI RANK (Origin), DAVEYTON MAIN TAXI RANK (Destination) -GPEMMBTA0139(1000J41000P800051300)FROM NORTHMEAD MALL TAXI RANK LOAD, PROCEED STRAIGHT INTO SECOND STREET, TURN LEFT INTO FIFTH STREET, TURN RIGHT INTO SNAKE ROAD, TURN LEFT INTO N12, OFF-RAMP AND TURN LEFT INTO R51 PAUL KRUGER ROAD, TURN RIGHT INTO KINGSWAY ROAD, TURN LEFT INTO HEALD ROAD DROP OFF AND LOAD TURN LEFT INTO PASWANE STREET DROP OFF AND LOAD TURN LEFT INTO NGOMANE STREET DROP OFF AND LOAD, TURN RIGHT INTO SEHOKO STREET DROP OFF AND LOAD, PROCEED STRAIGHT INTO SIGALO STREET DROP OFF AND LOAD ALONG THE ROUTE, PROCEED STRAIGHT INTO TONGA STREET DROP 0FF ALONG THE ROUTE. PROCEED STRAIGHT INTO RAMZA STREET DROP OFF AND LOAD ALONG THE ROUTE, PROCEED STRAIGHT INTO DUNGENI STREET DROP OFF AND LOAD ALONG THE ROUTE, TURN RIGHT INTO GUMEDE STREETDROP OFF AND LOAD ALONG THE ROUTE, PROCEED STRAIGHT INTO TURTON STREET DROP OFF AND LOAD, PROCEED STRAIGHT INTO MOCKE STREET DROP OFF AND LOAD ALONG THE ROUTE, PROCEED STRAIGHT INTO EISELEN STREET DROP OFF AND LOAD, TURN RIGHT INTO SEYISO STREET DROP OFF AND LOAD, TURN RIGHT INTO MOLOKO STREET DROP OFF AND LOAD, TURN RIGHT INTO INAMA STREET DROP OFF AND LOAD, TURN LEFT INTO EISELEN STREET DROP OFF AND LOAD ALONG THE ROUTE, PROCEED STRAIGHT INTO DAVEYTON MAIN TAXI RANK DROP OFF AND LOAD AND RETURN BACK SAME ROUTE TO NORTHMEAD MALL TAXI RANK.
- 7.1.1.4 ACTONVILLE CIRCLE TAXI RANK (Origin), KINGSWAY TAXI RANK (Destination) -GPEMMBTA0153(1000BW1000P500051303)FROM ACTONVILLE CIRCLE TAXI RANK LOAD, PROCEED STRAIGHT INTO READING ROAD, TURN LEFT INTO LANCASTER ROAD, TURN LEFT INTO R23, TURN RTGHT INTO MAIN REEF ROAD, TURN LOEFT INTO R29, TURN LEFT INTO R51, DROP OFF AND LOAD, TURN LEFT INTO KINGSWAY TAXI RANK DROP OFF AND LOAD AND RETURN BACK SAME ROUTE TO ACTONVILLE CIRCLE TAXI RANK.
- 7.1.1.4 DUNSWART STATION TAXI RANK (Origin), KINGSWAY TAXI RANK (Destination) -GPEMMBTA0151(1000J31000P500051302)FROM DUNSWART STATION TAXI RANK LOAD, TURN LEFT INTO LINCOLN STREET, TURN RIGHT INTO BENLEY STREET, TURN LEFT INTO READING ROAD, TURN LEFT INTO LANCASTER STREET, TURN LEFT INTO R23, TURN RIGHT INTO MAIN REEF ROAD, TURN LEFT INTO R29, TURN LEFT INTO R51, DROP OFF AND LOAD, TURN LEFT INTO KINGSWAY TAXI RANK DROP OFF LOAD AND RETURN BACK SAME ROUTE TO DUNSWART STATION TAXI RANK.
- 7.1.1.4 BARCELONA TAXI RANK (Origin), RYNFIELD TEMPORARY ALLOCATED TAXI RANK (Destination) -GPEMMBTA0155(1000PD1203E900051305)FROM BARCELONA TAXI RANK LOAD, PROCEED STRAIGHT INTO MORGAN MTEBATEBA ROAD, PROCEED STRAIGHT INTO DURANT ROAD, PROCEED STRAIGHT INTO SPRINGS ROAD DROP OFF AND LOAD, TURN LEFT INTO PRETORIA ROAD DROP OFF AND LOAD, PROCEED STRAIGHT INTO HASSIE PARK IN RYNFIELD DROP OFF AND LOAD AND RETURN BACK SAME ROUTE TO BARCELONA

TAXI RANK.

- 7.1.1.5 MAHAMBA TAXI RANK (Origin), KINGSWAY TAXI RANK (Destination) -GPEMMBTA0154(1000BX1000P500051304)FROM APEX INDUSTRIAL TEMPORARY ALLOCATED TAXI RANK LOAD, PROCEED STRAIGHT INTO APEX STREET, TURN RIGHT INTO DE TROIT ROAD, PROCEED STRAIGHT INTO APEX ROAD, TURN LEFT INTO MAIN REEF ROAD, TURN RIGHT INTO R29, TURN LEFT INTO R51 DROP OFF AND LOAD, TURN LEFT INTO KINGSWAY TAXI RANK DROP OFF AND LOAD AND RETURN BACK SAME ROUTE TO APEX INDUSTRIAL TEMPORARY ALLOCATED TAXI RANK.,
- 7.1.1.5 DAVEYTON MAIN TAXI RANK (Origin), PRETORIA LONG DISTANCE TAX RANK (Destination) -GPEMMBTA0156(1000P81001FJ10051306)FROM DAVEYTON TAXI RANK LOAD,PROCEED STRAIGHT INTO EISELEN STREET,TURN LEFT INTO TURTON STREET,PROCEED STRAIGHT INTO LURRIE ROAD,TURN RIGHT INTO KERK STREET,TURN LEFT INTO GELDENHUIS STREET R32,PROCEED STRAIGHT INTO BIRCH ROAD,PROCEED STRAIGHT AND JOIN ELMA ROAD,PROCEED STRAIGHT AND JOIN THIRD STREET,TURN RIGHT INTO R23,TURN RIGHT INTO R21,PROCEED STRAIGHT INTO MANDELA DRIVE,TURN LEFT INTO BOSMAN STREET,PROCEED STRAIGHT INTO PRETORIA LONG DISTANCE TAXI RANK DROP OFF AND LOAD,AND RETURN BACK SAME ROUTE TO DAVEYTON TAXI RANK.
- 7.1.1.5 DAVEYTON CENTRAL TAXI RANK (Origin), ETWATWA EAST LASVEGAS TAXI RANK (Destination) -GPEMMBTA0158(1000P61001JI00051307)FROM DAVEYTON MAIN TAXI RANK LOAD, TURN LEFT INTO EISELEN STREET,TURN RIGHT INTO EISELEN STREET,TURN LEFT INTO KOPPIE MOTIBANG STREET DROP OFF AND LOAD,PROCEED STRAIGHT INTO LONDON CITY STREET DROP OFF AND LOAD,TURN LEFT INTO NGUNGUNYANE STREET DROP OFF AND LOD,TURN RIGHT ITO EMPILWENI STREET DROP OFF AND LOAD,PROCEED STRAIGHT INTO STATION STREET DROP OFF AND LOAD,TURN LEFT INTO EISELEN STREET DROP OFF AND LOAD,TURN LEFT INTO CHRIS HANI DRIVE DROP OFF AND LOAD, TURN RIGHT INTO MADIKIZELA ROAD DROP OFF AND LOAD,TURN RIGHT INTO GUINEA FOUL STREET DROP OFF AND LOAD,PROCEED STRAIGHT INTO MAIN STREET DROP OFF AND LOAD,TURN LEFT INTO EISELEN STREET DROP OFF AND LOAD TURN RIGHT INTO MAIN STREET DROP OFF AND LOAD,TURN LEFT INTO EISELEN STREET DROP OFF AND LOAD TURN RIGHT INTO ETWATWA EAST (LASVEGAS) TAXI RANK DROP OFF AND LOAD AND RETURN BACK SAME ROUTE TO DAVEYTON MAIN TAXI RANK.
- 7.1.1.5 DAVEYTON MAIN TAXI RANK (Origin), Graskop (Graskop) (Destination) -GPEMM(BTALD)0159(1001K08200XO10225148)FROM DAVEYTON TAXI RANK TO MATIBIDI TAXI RANK.

## FORWARD JOURNEY:

FROM DAVEYTON MAIN TAXI RANK, DAVEYTON, DISTRICT BENONI IN EKURHULENI METROPOLITAN MUNICIPALITY AT GAUTENG PROVINCE, PROCEED TO HEALD STREET, TURN LEFT INTO KINGSWAY AND CONTINUE WITH KINGSWAY TO THE R22 ON-RAMP. PROCEED ALONG THE R22 TO WITBANK WHERE THE R22 BECOMES THE N4. CONTINUE ON THE N4 VIA MIDDLEBURG TO BELFAST. AT BELFAST TURN ONTO THE R540 TO LYDENBURG AT LYDENBURG TURN ONTO THE R36 AND TRAVEL VIA OHRIGSTAD TO MOGABA WHERETHE VEHILCE WILL TURN ONTO R532 AND TRAVEL TO 96 MATIBIDI LOCATION, SITUATED ON ELANDSFONTEIN 435, DISTRUCT PLIGRIMS REST IN MPUMALANGA PROVINCE.

## **RETURN JOURNEY:**

FROM 96 MATIBIDI LOCATION, SITUATED ON ELANDSFONTEIN 435 DISTRICT PILGRIMS REST, THE VEHICLE WILL TRAVEL ALONG R532 TO MOGABA AND THEN TURN ONTO THE R36 AND TRAVEL VIA OHRIGSTAD TO LYDENBURG AT LYDENBURG THE VEHICLE WILL TURN ONTO THE R540 AND TRAVEL TO BELFAST AT BELFAST CONTINUE ON THE N4 VIA MIDDLEBURG PROCEED ALONG N4 TO WITBANK WHERE THE N4 BECOMES THE R22 TAKE THE R22 OFF-RAMP AND TRAVEL TO KINGSWAY AND CONTINUE WITH KINGSWAY TURNING RIGHT INTO HEALD STREET AND PROCEED TO DAVEYTON MAIN TAXI RANK, DAVEYTON DISTRICT BENONI AT EKURHULENI METROPOLITAN MUNICIPALITY IN GAUTENG PROVINCE.

- 7.1.1.5 DAVEYTON CENTRAL TAXI RANK (Origin), KING WILLIAMSTOWN TAXI RANK (Destination) -GPEMM(BTALD)1121(1001JU10024Q00198871)FROM DAVEYTON CBD TAXI RANK LOAD,TURN RIGHT INTO EISELEN STREET, PROCEED STRAIGHT INTO HEADLD STREET,TURN RIGHT INTO KINGSWAY ROAD,TURN LEFT INTO PAUL KRUGER ROAD R51, TURN LEFT INTO N1, TURN RIGHT INTO 12, PROCEED STRAIGHT AND PASS THE FOLLOWING TOWNS :SASOL, KROONSTAD, VENTERSBURG,WYNBURG,BLOEMFONTEIN, RIEDERSBURG,SMITHFIELD,ROUXVILLE,PROCEED STRAIGHT INTO ALIWAL NORTH, DROP OFF,PROCEED STRAIGHT INTO JAMESTOWN DROP OFF,PROCEED STRAIGHT INTO QUEENSTOWN DROP OFF,PROCEED STRAIGHT INTO CATHCART DROP OFF,PROCEED STRAIGHT INTO STUTTERHEIM DROP OFF,PROCEED STRAIGHT AND TURN RIGHT INTO R46,PROCEED STRAIGHT INTO KING WILLIAM STOWN, INTO KING WILLIAMSTOWN TAXI RANK DROP OFF AND LOAD AND RETURN BACK SAME ROUTE TO DAVEYTON CBD TAXI RANK.
- 7.1.1.5 BENONI STATION TAXI RANK (Origin), Vryheid Taxi Rank (Destination) -GPEMM(BTALD)1133(1000P12001A410198868)BENONI STATION TAXI RANK VRYHEID TAXI RANK FROM BENONI STATION TAXI RANK LOAD,TURN RIGHT INTO LUTON ROAD, TURN RIGHT INTO LIVERPOOL STREET, TURN LEFT INTO LANCASTER ROAD, TURN RIGHT INTO R23 HEIDELBURG ROAD,TURN LEFT INTO N3 ,TURN

LEFT ITNO R23,PROCEED STRAIGHT INTO BALFOUR ROAD,PROCEED STRAIGHT INTO STANDERTON,TURN RIGHT INTO WALTER SISULU DRIVE,TURN LEFT INTO DR. NELSON MANDELA DRIVE,RETURN BACK TO R23,PROCEED STRAIGHT INTO DAN PIENAAR STREET IN VOLKRUST,TURN LEFT INTO JOUBERT STREET, TURN RIGHT INTO LAINGSNEK STREET,PROCEED STRAIGHT INTO N11,PROCEED STRAIGHT AND TURN RIGHT INTO ALLEN STREET IN NEW CASTLE,INTO NEWCASTLE TAXI RANK DROP OFF,TURN LEFT INTO ALLEN STREET, PROCEED STRAIGHT AND JOIN N11, PROCEED STRAIGHT AND TURN LEFT INTO R68,TURN LEFT INTO R621,PROCEED STRAIGHT INTO KARREL LANDMAN STREET,TURN LEFT INTO R68,TURN LEFT INTO R621,PROCEED STRAIGHT INTO KARREL LANDMAN STREET,TURN LEFT INTO VICTORIA STREET,INTO DUNDEE TAXI RANK DROP OFF, PROCEED STRAIGHT INTO R34,PROCEED STRAIGHT AND PASS KNGSLEY,BLOODRIVER,PROCEED STRAIGHT INTO CHURH STREEET,TURNLEFT INTO VRYHEID TAXI RANK DROP OFF AND LOAD AND RETURN BACK SAME ROUTE TO BENONI STATION TAXI RANK.

- 7.1.1.5 DAVEYTON CENTRAL TAXI RANK (Origin), Ermelo (Ermelo) (Destination) -GPEMM(BTALD)0140(1001JU82026010198869)FROM DAVEYTON CBD TAXI RANK LOAD,TURN RIGHT INTO EISELEN STREET,PROCEED STRAIGHT AND JOIN HEALD STREET, TURN RIGHT KINGSWAY ROAD, TURN LEFT INTO PAUL KRUGER ROAD R51,TURN LEFT INTO FOURTH STREET, TURN LEFT INTO ERMELO ROAD R29 ,PROCEED STRAIGHT AND PASS BETHAL N17 ,PROCEED STRAIGHT AND TURN RIGHT INTO ERMELO TAXI RANK DROP OFF AND LOAD AND RETURN BACK SAME ROUTE TO DAVEYTON CBD TAXI RANK.
- 7.1.1.5 Daveyton Central (Daveyton Central) (Origin), Umtata Main Rank (Destination) -GPEMM(BTALD)0120A1(1000P830014B10198780)FROM DAVEYTON CBD TAXI RANK LOAD, TURN RIGHT INTO EISELEN STREET, PROCEED STRAIGHT INTO HEADLD STREET, TURN RIGHT INTO KINGSWAY ROAD, TURN LEFT INTO PAUL KRUGER ROAD R51, TURN RIGHT INTO N12, PROCEED STRAIGHT AND PASS HEIDELBURG, VILLIERS, WARDEN, HARRY SMITH, ESCOURT, MOOI RIVER, HOWICK, OFF RAMP INTO R99, TURN RIGHT INTO PIETERMARITZBURG, PROCEED STRAIGHT AMND PASS THE FOLLWING TOWNS RICHMOND, IXOPO, DROP OFF, PROCEED STRAIGHT AINOT UM, ZIMKHULU TAXI RANK DROP OFF, PROCEED STRAIGHT INTO KOKSTAD, DROP OFF, PROCEED STRAIGHT INTO MOUNT AYLIFF, DROP OFF, PROCEED STRAIGHT INTO MOUNT FRERE, DROP OFF, PROCEED STRAIGHT INTO QUMBU DROP OFF, PROCEED STRAIGHT INTO TSOLO DROP OFF, PROCEED STRAIGHT AND TURN RIGHT INTO MADEIRA STREET INTO EAGLES STREET TEMPORARY ALLOCATED TAXI RANK AND RETUIRN BACK SAME ROUTE TO DAVEYTTON CBD TAXI RANK.
- 7.1.1.5 Daveyton Central (Daveyton Central) (Origin), Bushbuckridge (Bushbuckridge Rural) (Destination) -GPEMM(BTALD)0144(1000P8820AMP10198781)FROM DAVEYTON CBD TAXI RANK LOAD ,TURN RIGHT INTO EISELEN STREET,PROCEED STRAIGHT AND JOIN HEALD STREET, TURN RIGHT INTO KINGSWAY STREET, TURN LEFT INTO PAUL KRUGER ROAD R51, TURN LEFT INTO N12 WITBANK, PROCEED STRAIGHT AND JOIN N4,TURN LEFT INTO R40 WHITE RIVER,DROP OFF ALONG THE ROUTE,PROCEED STRAIGHT WITH R40 TO HAZYVIEW DROP OFF,PROCEED STRAIGHT INTO PAULIAN DRO OFF,PROCEED STRAIGHT WITH R40 TO BUSHBUCKRIDGE TAXI RANK DROP OFF AND LOAD AND RETURN BACK SAME ROUTE TO DAVEYTON CBD TAXI RANK.
- 7.1.1.5 BENONI STATION TAXI RANK (Origin), Kwamhlanga (Kwamahlanga) (Destination) -GPEMM(BTALD)0101(1000P18201D610198778)FROM BENONI STATION TAXI RANK LOAD,PROCEED STRAIGHT INTO LUTON ROAD,TURN LEFT INTO LIVERPOOL ROAD,TURN RIGHT INTO HARPUR AVENUE,TURN RIGHT INTO VOORTREKKER STREET,TURN LEFT INTO RANGEVIEW ROAD,PROCEED STRAIGHT AND JOIN SNAKE ROAD,PROCEED STRAIGHT AND JOIN PRETORIA ROAD,PROCEED STRAIGHT AND JOIN R25,BAPSFONTEIN ROAD,TURN LEFT INTO R568,PROCEED STRAIGHT INTO EKANGALA DROP OFF ALONG THE ROUTE,PROCEED STRAIGHT INTO KWAMHLANGA DROP OFF ALONG THE ROUTE, PROCEED STRAIGHT AND TURN RIGHT INTO KWA MHLANGA TAXI RANK DROP OFF AND LOAD AND RETURN BACK SAME ROUTE TO BENONI STATION TAXI RANK.
- 7.1.1.6 Daveyton Central (Daveyton Central) (Origin), Umtata Main Rank (Destination) -GPEMM(BTALD)0120(1000P830014B10198779)FROM DAVEYTON CBD TAXI RANK LOAD, TURN RIGHT INTO EISELEN STREET, PROCEED STRAIGHT INTO HEALD STREET, TURN RIGHT INTO KINGSWAY ROAD, TURN LEFT INTO PAUL KRUGER ROAD R51, TURN RIGHT INTO N12, TURN LEFT INTO N1, TURN RIGHT INTO 12, PROCEED STRAIGHT AND PASS THE FOLLOWING TOWNS SASOL, KROONSTAD, VENTERSBURG, WYNBURG, BLOEMFONTEIN, RIEDERSBURG, SMITHFIELD, ROUXVILLE, PROCEED STRAIGHT INTO ALIWAL NORTH, DROP OFF, PROCEED STRAIGHT INTO JAMESTOWN DROP OFF, PROCEED STRAIGHT INTO DODRECHT DROP OFF, PROCEED STRAIGHT INTO INDWE DROP OFF, PROCEED STRAIGHT INTO ELLIOT DROP OFF, PROCEED STRAIGHT INTO CALA DROP OFF, PROCEED STRAIGHT INTO ENGCOBO, DROP OFF, PROCEED STRAIGHT INTO UMTATA EAGLES TEMPORARY ALLOCATED TAXI RANK, DROP OFF AND LOD AND RETURN BACK SAME ROUTE TO DAVEYTON CBD TAXI RANK.
- 7.1.1.6 BENONI STATION TAXI RANK (Origin), Jane Furse Taxi rank(Ngwaritsi) (Destination) -GPEMM(BTALD)0143(1000P15000ZM10198782)FROM BENONI STATION RAXI RANK LOAD TURN LEFT INOT LUTON ROAD TURN RIGHT INTO LIVERPOOL ROAD TURN LEFT IOHARPUR STREET TURN RIGHT INO VOORTREEKEER TURN LEFT IO SNAKE ROAD PROCEED STRAIGHT ADNJOIN PRETORIA ROAD PROCEED

STRAIGHT INO BAPSFONTEIN R25 PROCEED STRAIGHT INTO BRONKHORSTSPRUIT PROCEES INO DENNILTON PROCEED STRAIGHT INO GROBLESDAL PROCEED INTO STRAIGHT INO MOTETEMA PROCEED STRAIGHT INO TEFELKOP PROCEED STRAIGHT INTO MOSTERLOOS PROCEED STRAIGHT INO VLEISBOOM (MALAITA) PROCEED STRAIGHT INO NEBO PROCEED STRAIGHT INO GLENCOWIE PROCEED STRAIGHT INTO JANE FURSE TAXI RANK DROP OFF AND LOAD AND RETURN BACK SME ROUTE TO BENONI STATION TAXI RANK. KRUGER ROAD R51 TURN LEFT INTO N12 WITBANK PROCEED STRAIGHT AND JOIN N4 TURN LEFT INTO R40 WHIT RIVER DROP OFF ALONG THE ROUTE PROCEED STRAIGHT WITH R40 TO HAZYVIEW DROP OFF PROCEED STRAIGHT INO PAULIAN DROP OFF PROCEED STRAIGHT WITH R40 TO RETURN BACK SAME ROUTE TO DAVEYTON CBD TAXI RANK.

- 7.1.1.6 Daveyton Central (Daveyton Central) (Origin), Burgersfort Taxi Rank (Destination) -GPEMM(BTALD)0147(1000P85000ZA10198850)FROM DAVEYTON CBD TAXI RANK LOAD ,TURN RIGHT INTO EISELEN STREET,PROCEED STRAIGHT AND JOIN HEALD STREET, TURN RIGHT INTO KINGSWAY STREET, TURN LEFT INTO PAUL KRUGER ROAD R51, TURN LEFT INTO N12 WITBANK, PROCEED STRAIGHT AND JOIN N4,PROCEED STRAIGHT AND PASS TOLL GATE,TURN LEFT INTO VAN DYKSDRIFT,TURN RIGHT INTO HOSPITAL ROAD,PROCEED STRAIGHT INTO CHURCH STREET,TURN RIGHT INTO COWAN NTULI STREET,TURN LEFT INTO MEYER STREET,PROCEED STRAIGHT INTO R555,PROCEED STRAIGHT AND PASS STEELPOORT, TURN RIGHT INTO R555,TURN LEFT INTO BURGESFORT TAXI RANK DROP OFF AND LOAD AND RETURN BACK SAME ROUTE TO DAVEYTON CBD TAXI RANK.
- 7.1.1.6 BENONI STATION TAXI RANK (Origin), Piet Retief (Piet Retief) (Destination) -GPEMM(BTALD)0141(1000P18201I410198861)FROM BENONI STATION TAXI RANK LOAD, TURN LEFT INTO LUTON ROAD, TURN RIGHT INTO LIVERPOOL ROAD, TURN LEFT INTO LANCASTER ROAD,TURN LEFT INTO R23,TURN RIGHT INTO MAIN REEF ROAD, TURN RIGHT INTO R51,TURN LEFT INTO FOURTH STREET,TURN LEFT INTO R29,ERMELO ROAD,PROCEED STRAIGHT AND PASS BETHAL N17,PROCEED STRAIGHT INTO ERMELLO R29,PROCEED STRAIGHT AND TURN RIGHT INTO PIET RETIEF,TURN RIGHT INTO VOORTREKKER STREET INTO PIET RETIEF TAXI RANK DROP OFF AND LOAD AND RETURN BACK SAME ROUTE TO BENONI STATION TAXI RANK.
- 7.1.1.6 DUNSWART STATION TAXI RANK (Origin), Dennilton (Greater Groblersdal Rural) (Destination) -GPEMM(BTALD)0145(1001JS5200UX10198863)FROM DUNSWART STATION TAXI RANK LOAD, TURN LEFT INTO COMMISIONER STREET,TURN RIGHT INTO MAIN REEF,PROCEED STRAIGHT INTO PRINCESS, PROCEED STRAIGHT AND JOIN NEW MODDER ROAD,TURN LEFT INTO SNAKE ROAD,INTO PRETORIA ROAD, PROCEED STRAIGHT INTO R25 (BAPSFONTEIN),PROCEED STRAIGHT AND PASS BRONKHORSTPRUIT,PROCEED STRAIGHT AND PASS VERENA DROP OFF ALONG THE ROUTE,PROCEED STRAIGHT INTO DENNILTON, TURN RIGHT INTO DENNILTON TAXI RANK DROP OFF AND LOAD AND RETURN SAME ROUTE TO DUNSWART STATION AXI RANK.
- 7.1.1.6 DUNSWART STATION TAXI RANK (Origin), SIYABUSWA TAXI RANK (Destination) -GPEMM(BTALD)0166(1001JS10024O10198864)FROM DUNSWART STATION TAXI RANK LOAD, TURN LEFT COMMISSIONER STREET, TURN RIGHT INTO MAIN REEF ROAD PROCEED STRAIGHT AND JOIN PRINCESS AVENUE, PROCEED STRAIGHT AND JOIN NEW MODDER ROAD,TURN LEFT INTO SNAKE ROAD,PROCEED STRAIGHT AND JOIN PRETORIA ROAD, PROCEED STRAIGHT AND JOIN BAPSFONTAIN R25, TURN LEFT INTO EKANDUSTRIA R568,PROCEED STRAIGHT AND PASS KWA-MHLANGA, PROCEED STRAIGHT AND PASS VAALBANK TURN RIGHT INTO MAPHOHLA INTO SIYABUSWA TAXI RANK DROP OFF AND LOAD AND RETURN BACK SAME ROUTE TO DUNSWART STATION TAXI RANK.
- 7.1.1.6 BENONI STATION TAXI RANK (Origin), Groblersdal (Groblersdal) (Destination) -GPEMM(BTALD)0169(1000P15201NM10198865)FROM BENONI STATION TAXI RANK LOAD, TURN LEFT INTO LUTON ROAD, TURN LEFT INTO LIVERPOOL ROAD, TURN RIGHT INTO HARPUR AVENUE, TURN RIGHT INTO VOORTREKKER STREET, TURN LEFT INTO R23, PROCEED STRAIGHT AND JOIN SNAKE ROAD, PROCEED STRAIGHT AND JOIN PRETORIA ROAD R25 (BAPSFONTEIN), PROCEED STRAIGHT AND PASS BRONKHORSPRUIT, PAS VERENA, PROCEED STRAIGHT AND PAASS DENNILTON .TURNRIGHTITNO R25, PROCEED STRAIGHT AND JOIN VAN RIEBEECK STREET, TURN RIGHT INTO VOORTREKKER STREET, TURN LEFT INTO KLIP STREET INTO GROBLERSDAL TAXI RANK DROP OFF AND LOAD AND RETURN BACK SAME ROUTE TO BENONI STATION TAXI RANK.

1) AOGPGP0125536 2) E S SKHOSANA 7008195457086	3) 6353 TSONGA STREET, TSAKANE, BRAKPAN, 1550
1	GREATER BRAKPAN TAXI ASSOCIATION
<ul><li>4) not available New OL</li><li>6)</li></ul>	5) 1 x 15 (Seating) Gazette Number: EKU - New App 31 (10 Sep 2018)

- 7.1.) Proposed List of Routes
- 7.1.1.) Minibus taxi-type service
- 7.1.1.1. GELUKSDAL BLUE TAXI RANK (Origin), BRAKPAN STATION TAXI RANK (Destination) -GPEMM(GBTA)0804(1001ZW1001ZV00056514)FROM GELUKSDAL BLUE TAXI RANK LOAD, PROCEED STRAIGHT INTO UITTOG AVENUE,TURN RIGHT GELUKSDAL ROAD,TURN LEFT INTO 12TH ROAD DROP OFF AND LOAD ALONG THE ROUTE,TURN LEFT INTO ERGO ROAD DROP OFF AND LOAD ALONG THE ROUTE, PROCEED STRAIGHT AND JOIN LEMMER ROAD DROP OFF AND LOAD ALONG THE ROUTE, TURN RIGHT INTO GOODS ROAD DROP OFF AND LOAD ALONG THE ROUTE ,TURN RIGHT INTO STOFFBERG AVENUE DROP OFF AND LOAD ALONG THE ROUTE, PROCEED STRAIGHT AND TURN LEFT INTO CAVENDISH AVENUE ROP OFF AND LOAD ,TURN LEFT INTO VOORTREKKER STREET DROP OFF AND LOAD,PROCEED STRIAGHT AND TURN LEFT INTO STATION ROAD DROP OFF AND LOAD,PROCEED STRAIGHT INTO BRAKPAN STATION TAXI RANK DROP OFF AND LOAD AND RETURN BACK SAME ROUTE TO GELUKSDAL BLUE TAXI RANK.
- 7.1.1.2. GELUKSDAL BLUE TAXI RANK (Origin), BRAKPAN STATION TAXI RANK (Destination) -GPEMM(GBTA)0804A1(1001ZW1001ZV00056515)FROM GELUKSDAL BLUE TAXI RANK TAXI LOAD, PROCEED STRAIGHT INTO UITTOG AVENUE, TURN RIGHT INTO RHEUMANELLA DRIVE,TURN LEFT INTO GELUKSDAL ROAD,TURN RIGHT INTO HEIDELBERG ROAD,TURN RIGHT INTO KOOT STREET DROP OFF AND LOAD,PROCEED STRAIGHT AND JOIN DENNER ROAD,DROP OFF AND LOAD,PROCED STRAIGHT AND JOIN GOODS ROAD, TURN RIGHT INTO STOFFBERG AVENUE DROP OFF AND LOAD ALONG THE ROUTE ,PROCEED STRAIGHT AND TURN LEFT INTO CAVENDISH AVENUE ROP OFF AND LOAD, TURN LEFT INTO VOORTREKKER STREET DROP OFF AND LOAD,PROCEED STRAIGHT AND TURN LEFT INTO STATION ROAD DROP OFF AND LOAD,PROCEED STRAIGHT INTO BRAKPAN STATION TAXI RANK DROP OFF AND LOAD AND RETURN BACK SAME ROUTE TO GELUKSDAL BLUE TAXI RANK.

В

- 7.1.1.3. GELUKSDAL BLUE TAXI RANK (Origin), BRAKPAN STATION TAXI RANK (Destination) -GPEMM(GBTA)0804A2(1001ZW1001ZV00056516)FROM GELUKSDAL BLUE TAXI RANK TAXI LOAD, PROCEED STRAIGHT INTO UITTOG AVENUE, TURN RIGHT INTO RUTH FIRST STREET,TURN RIGHT INTI KENNETH WILLIAMS DRIVE,TUTRN LEFT INTO RHEUMANELLA DRIVE,TURN LEFT INTO GELUKSDAL ROAD,TURN RIGHT INTO HEIDELBERG ROAD,TURN RIGHT INTO KOOT STREET DROP OFF AND LOAD,PROCEED STRAIGHT AND JOIN DENNER ROAD,DROP OFF AND LOAD,PROCED STRAIGHT AND JOIN GOODS ROAD, TURN RIGHT INTO STOFFBERG AVENUE DROP OFF AND LOAD ALONG THE ROUTE, PROCEED STRAIGHT AND TURN LEFT INTO CAVENDISH AVENUE ROP OFF AND LOAD,TURN LEFT INTO VOORTREKKER STREET DROP OFF AND LOAD,PROCEED STRAIGHT AND TURN LEFT INTO STATION ROAD DROP OFF AND LOAD,PROCEED STRAIGHT INTO BRAKPAN STATION TAXI RANK DROP OFF AND LOAD AND RETURN BACK SAME ROUTE TO GELUKSDAL BLUE TAXI RANK.
- 7.1.1.4. GELUKSDAL BLUE TAXI RANK (Origin), CARNIVAL CITY TAXI RANK (Destination) -GPEMM(GBTA)0805(1001ZW1001ZX00056517)FROM GELUKSDAL BLUE TAXI RANK TAXI LOAD,PROCEED STRAIGHT INTO UITTOG AVENUE,TURN LEFT INTO GELUKSDAL ROAD,PROCEED STRAIGHT AND TURN RIGHT INTO HEIDELBURG ROAD,TURN LEFT INTO AIRPORT ROAD DROP OFF,PROCEED STRAIGHT AND TURN LEFT INTO ELSBURG ROAD,TURN RIGHT INTO CARNIVAL CITY TAXI RANK DROP OFF AND LOAD AND RETURN BACK SAME ROUTE TO GELUKSDAL BLUE TAXI RANK.
- 7.1.1.5. GELUKSDAL BLUE TAXI RANK (Origin), DUNSWART STATION TAXI RANK (Destination) -GPEMM(GBTA)0806(1001ZW1001JS00056518)FROM GELUKSDAL BLUE TAXI RANK TAXI LOAD,PROCEED STRAIGHT INTO UITTOG AVENUE,TURN LEFT INTO GELUKSDAL ROAD,TURN RIGHT INTO HEILDELBURG ROAD PROCEED STRAIGHT AND TURN LEFT INTO AIRPORT ROAD DROP OFF AND LOAD,TURN RIGHT INTO VAN DYK ROAD,PROCEED STRAIGHT INTO BARRY MARAIS DRIVE ,TURN RIGHT COMMISSIONER STREET DROP OFF,TURN LEFT INTO MAIN REEF ROAD TURN LEFT INTO DUNSWART STATION TAXI RANK DROP OFF AND LOAD AND RETURN BACK SAME ROUTE TO GELUKSDAL BLUE TAXI RANK.
- 7.1.1.6. TSAKANE MAIN TAXI RANK (Origin), HEIDELBERG TAXI RANK\* (Destination) -GPEMM(GBTA)0808(1001ZZ1001WM10056519)FROM TSAKANE TAXI RANK LOAD,PROCEED STRAIGHT AND JOIN GELUKSDAL ROAD,TURN LEFT INTO R23,TURN LEFT INTO LOUW STREET,TURN RIGHT INTO JACOBS STREET,TURN LEFT INTO VOORTREKKER STREET,PROCEED STRAIGHT INTO HEIDELBERG TAXI RANK DROP OFF AND LOAD AND RETURN BACK SAME ROUTE TO TSAKANE TAXI RANK.
- 7.1.1.7. BRAKPAN STATION TAXI RANK (Origin), BOSMAN STATION MAIN TAXI RANK (Destination) -GPEMM(GBTA)0809(1001ZV1001RS10056520)FROM BRAKPAN STATION TAXI RANK LOAD,TURN LEFT INTO STATION ROAD, PROCEED STRAIGHT INTO MAIN REEF ROAD,TURN RIGHT INTO SNAKE ROAD,TURN LEFT INTO PRETORIA ROAD,TURN RIGHT INTO GREAT NORTH ROAD ,PROCEED STRAIGHT AND TURN RIGHT INTO BRAND WOOD PARK,TURN RIGHT INTO R21,PROCEED STRAIGHT AND JOIN VAN DER WALT STREET,TURN LEFT INTO RAILWAY STREET,TURN RIGHT INTO BOSMAN STREET,PROCEED STRAIGHT INTO PRETORIA

STATION BOSMAN TAXI RANK DROP OFF AND LOAD AND RETURN BACK SAME ROUTE TO BRAKPAN STATION TAXI RANK.

- 7.1.1.8. BRAKPAN STATION TAXI RANK (Origin), PRETORIA PUTLA TAXI RANK (Destination) -GPEMM(GBTA)0810(1001ZV10020410056521)FROM BRAKPAN STATION TAXI RANK LOAD, TURN LEFT STATION ROAD, PROCEED STRAIGHT INTO MAIN REEF ROAD, TURN RIGHT INTO SNAKE ROAD, TURN LEFT INTO PRETORIA ROAD, TURN RIGHT INTO GREAT NORTH ROAD, PROCEED STRAIGHT AND TURN RIGHT INTO BRAND WOOD PARK, TURN RIGHT INTO R21, PROCEED STRAIGHT AND JOIN VAN DER WALT STREET, TURN RIGHT INTO BOOM STREET, TURN LEFT INTO H.F. VERWOERD ROAD, TURN RIGHT INTO PUTLA TAXI RANK DROP OFF AND LOAD AND RETURN BACK SAME ROUTE TO BRAKPAN STATION TAXI RANK
- 7.1.1.9. BRAKPAN STATION TAXI RANK (Origin), PRETORIA PUTLA TAXI RANK (Destination) -GPEMM(GBTA)0810A1(1001ZV10020410056522)FROM BRAKPAN STATION TAXI RANK LOAD,TURN LEFT STATION ROAD,PROCEED STRAIGHT INTO MAIN REEF ROAD,TURN RIGHT INTO SNAKE ROAD,TURN LEFT INTO PRETORIA ROAD,TURN RIGHT INTO GREAT NORTH ROAD,PROCEED STRAIGHT AND TURN RIGHT INTO BRAND WOOD PARK,TURN RIGHT INTO R23,PROCEED STRAIGHT AND TURN RIGHT INTO PRETORIA ROAD,DROP OFF AT OAKMOOR EAST TAXI RANK,PROCEED STRAIGHT AND TURN RIGHT INTO OLIFANTSFONTEIN ROAD,ON RAMP INTO R21,PROCEED STRAIGHT AND JOIN VAN DER WALT STREET, TURN RIGHT INTO BOOM STREET,TURN LEFT INTO H.F. VERWOERD ROAD,TURN RIGHT INTO PUTLA TAXI RANK DROP OFF AND LOAD AND RETURN BACK SAME ROUTE TO BRAKPAN STATION TAXI RANK.
- 7.1.1.1 TSAKANE MAIN TAXI RANK (Origin), MEYERTON TAXI RANK (MEYERTON) (Destination) -GPEMM(GBTA)0811(1001ZZ10002J10056523)FROM TSAKANE MAIN TAXI RANK TURN RIGHT INTO BLACK ROAD,TURN RIGHT INTO NDABA STREET,PROCEED STRAIGHT INTO 12TH ROAD,TURN LEFT INTO GELUKSDAL ROAD,TURN LEFT INTO HEIDELBURG ROAD,PROCEED STRAIGHT AND TURN RIGHT INTO R550,TURN LEFT INTO M6,PROCEED STRAIGHT INTO DALESIDE DROP OFF,PROCEED STRAIGHT INTO MEYERTON TAXI RANK DROP OFF AND LOAD AND RETURN BACK SAME ROUTE TO TSAKANE MAIN TAXI RANK.
- 7.1.1.1 TSAKANE MAIN TAXI RANK (Origin), BRAKPAN STATION TAXI RANK (Destination) -GPEMM(GBTA)0812(1001ZZ1001ZV00056524)FROM TSAKANE TOWNSHIP PROCEED STRAIGHT INTO BLACK ROAD,TURN LEFT INTO VLAKFONTEIN DROP OFF AND LOAD, ,TURN RIGHT INTO 12TH ROAD DROP OFF AND LOAD,TURN LEFT INTO ERGO ROAD DROP OFF AND LOAD ,TURN LEFT INTO LEMMER ROAD DROP OFF AND LOAD,TURN RIGHT INTO GOODS ROAD DROP OFF AND LOAD,TURN RIGHT INTO STOFBERG ROAD,TURN LEFT INTO CAVENDISH ROAD DROP OFF AND LOAD,TURN LEFT INTO VOORTREKKER DROP OFF,TURN LEFT INTOO STATION ROAD DROP OFF,PROCEED STRAIGHT INTO BRAKPAN STATION TAXI RANK DROP OFF AND LOD AND RETURN BACK SAME ROUTE TO TSAKANE TOWNSHIP.
- 7.1.1.1 TSAKANE MAIN TAXI RANK (Origin), BRAKPAN STATION TAXI RANK (Destination) -GPEMM(GBTA)0812A1(1001ZZ1001ZV00056525)FROM TSAKANE TOWNSHIP PROCEED STRAIGHT INTO BLACK ROAD,TURN LEFT INTO VLAKFONTEIN DROP OFF AND LOAD, ,TURN RIGHT INTO 12TH ROAD DROP OFF AND LOAD,TURN RIGHT INTO KWA THEMA ROAD,PROCEED STRAIGHT AND JOIN RIETVILLE ,TURNN LEFT INTO PRINCE GEORGE STREET DROP OFF AND LOAD,TURN LEFT INTO STOFFBERG STREET,TURN RIGHT INTO STATION ROAD,PROCEED STRAIGHT INTO BRAKPAN STATION TAXI RANK DROP OFF AND LOAD AND RETURN BACK SAME ROUTE TO TSAKANE TOWNSHIP..
- 7.1.1.1 BRAKPAN STATION TAXI RANK (Origin), GERMISTON MAIN TAXI RANK (Destination) -GPEMM(GBTA)0815(1001ZV1001MM00056526)FROM GREATER BRAKPAN STATION TAXI RANK LOAD,TURN LEFT INTO STATION ROAD,TURN LEFT INTO VOORTREKKER, TURN LEFT INTO VAN DER WALT STREET,TURN RIGHT INTO HENDRICK POTGIETER,PROCEED STRAIGHT INTO ATHLONE SDTREET,PROCEED STRAIGHT INTO AIRPORT ROAD DROP OFF AND LOAD,PROCEED STRAIGHT INTO JUBILEE STREET, TURN LEFT INTO LEEUWKOP ROAD ,TURN ROIGHT INTO M46 WEST,TURN RIGHT INTO RAILWAY STREET,TURN RIGHT INTO GERMISTON STATION TAXI RANK DROP OFF AND LOAD AND RETURN BACK SAME ROUTE TO GREATER BRAKPAN STATION TAXI RANK.
- 7.1.1.1 CARNIVAL CITY TAXI RANK (Origin), JOHANNERSBURG CNR.WANDERERS STREET & NOORD STREET TEMPORARY ALLOCATED TAXI RANK (Destination) - GPEMM(GBTA)0816(1001ZX10020510056527)FROM CARNIVAL CASINO TAXI RANK LOAD,TURN LEFT INTO R554,TURN LEFT INTO R23,TURN LEFT N17, OFF RAMP,TURN LEFT INTO PRETORIA ROAD,TURN LEFT INTO M2,TURN LEFT JOE SLOVO DRIVE,TURN LEFT INTO ANDERSON STREET,TURN RIGHT INTO TROYE STREET DROP OFF,TURN LEFT INTO COMMISSIONER STREET DROP OFF, TURN RIGHT INTO VON WEILLEIGH STREET DROP OFF, KLEIN STREET DROP OFF,TURN LEFT PLEIN DROP OFF, TURN RIGHT INTO WANDERERS STREET DROP OFF AND LOAD IN CORNER WANDERERS AND NOORD STREET AND RETURN BACK SAME ROUTE TO CARNIVAL CITY CASINO TAXI RANK.
- 7.1.1.1 MALANDELA TAXI RANK (Origin), DUNSWART STATION TAXI RANK (Destination) -GPEMM(GBTA)0817(1002061001JS00056528)FROM MALANDELA TAXI RANK LOAD, TURN LEFT INTO ZULU, PROCEED STRAIGHT INTO 12TH ROAD, TURN LEFT INTO GELUKSDAL ROAD, TURN RIGHT INTO HEIDELBURG

ROAD.TURN LEFT INTO AIRPORT ROAD.TURN RIGHT INTO BARRY MARAIS ROAD.PROCEED STRAIGHT AND JOIN COMMISSIONER DROP OFF AND LOAD, TURN LEFT INTO MAIN REEF ROAD, TURN LEFT INTO DUNSWART TAXI RANK DROP OFF AN DLOAD AND RETURN BACK SAME ROUTE TO MALANDELA TAXI RANK.

- 7.1.1.1 MALANDELA TAXI RANK (Origin), DUNSWART STATION TAXI RANK (Destination) -GPEMM(GBTA)0817A1(1002061001JS00056529)FROM MALANDELA TAXI RANK LOAD, TURN LEFT INTO ZULU, PROCEED STRAIGHT INTO 12TH ROAD, TURN LEFT INTO GELUKSDAL ROAD, TURN RIGHT INTO HEIDELBURG ROAD, TURN LEFT INTO ELSBURG ROAD, PROCEED STRAIGHT INTO CARNIVAL CITY DROP OFF, TURN RIGHT INTO VAN DYK ROAD, TURN LEFT INTO AIRPORT ROAD, TURN RIGHT INTO BARRY MARAIS ROAD, PROCEED STRAIGHT AND JOIN COMMISSIONER DROP OFF AND LOAD, TURN LEFT INTO MAIN REEF ROAD, TURN LEFT INTO DUNSWART TAXI RANK DROP OFF AN DLOAD AND RETURN BACK SAME ROUTE TO MALANDELA TAXI RANK.
- 7.1.1.1 TSAKANE MAIN TAXI RANK (Origin), VOSLOORUS TRANSFER TAXI RANK (Destination) -GPEMM(GBTA)0819(1001ZZ1001OV00056530)FROM TSAKANE MAIN TAXI RANK LOAD, TURN LEFT INTO VLAKFONTEIN ROAD, TURN LEFT INTO 12TH ROAD, TURN RIGHT INTO GELUKSDAL ROAD, TURN LEFT INTO HEIDELBERG ROAD, TURN RIGHT INTO R550, TURN RIGHT INTO DIANA ROAD, TURN RIGHT INTO R103, TUR N LEFT INTO BARRY MARAIS ROAD TURN LET INTO VOSLOORUS TRANSFER TAXI RANLK DROP OFF AND LOAD AND RETURN BACK SAME ROUTE TO TSAKANE MAIN TAXI RANK.
- 7.1.1.1 TSAKANE MAIN TAXI RANK (Origin), VOSLOORUS TRANSFER TAXI RANK (Destination) -GPEMM(GBTA)0819A1(1001ŻZ1001OV00056531)FROM TSAKANE MAIN TAŻI RANK LOAD, TURN LEFT INTO VLAKFONTEIN ROAD TURN RIGHT INTO 12TH ROAD TURN LEFT INTO ERGO ROAD TURN LEFT INTO SPRINGS ROAD, PROCEED STRAIGHT AND JOIN R554, TURN LEFT INTO BARRY MARAIS ROAD, TURN LEFT INTO VOSLOORUS TRANSFER TAXI RANK DROP OFF AND LOAD AND RETURN BACK SAME ROUTE TO TSAKANE MAIN TAXI RANK.
- 7.1.1.1 TSAKANE MAIN TAXI RANK (Origin), DUNSWART STATION TAXI RANK (Destination) -GPEMM(GBTA)0820(1001ZZ1001JS00056532)FROM TAXI TSAKANE MAIN RANK LOAD TURN LEFT INTO VLAKFONTEIN ROAD, TURN RIGHT INTO 12TH ROAD, TURN LEFT INTO ERGO ROAD, TURN LEFT INTO N17, TURN RIGHT INTO HEIDELBURG ROAD, TURN LEFT INTO AIRPORT ROAD, TURN RIGHT INTO BARRY MARAIS ROAD DROP OFF, PROCEED STRAIGHT AND TURN RIGHT INTO COMMISSIONER STREET, TURN LEFT INTO MAIN REEF ROAD, TURN LEFT INTO DUNSWART TAXI RANK DROP OFF AND LOAD AND RETURN BACK SAME ROUTE TO TSAKANE MAIN TAXI RANK.
- 7.1.1.2 BRAKPAN STATION TAXI RANK (Origin), JOHANNESBURG WANDERES MAIN RANK (Destination) -GPEMM(GBTA)0821(1001ZV1001M410056533)FROM BRAKPAN STATION TAXI RANK LOAD, TURN LEFT INTO STATION, TURN LEFT INTO VOORTREKKER ROAD, TURN LEFT INTO VAN DER WALT STREET, TURN RIGHT INTO HENDRICK PORGIETER, PROCEED STRSAIGHT AND JOIN ATHLONE ROAD, PROCEED STRAIGHT AND TURN LEFT INTO HEIDELBURG ROAD, ON RAMP INTO N17, TURN RIGHT INTO WEMMER PAN ROAD, PROCEED STRAIGHT INTO ROSETTEN ROAD DROP OFF ALONG THE ROUTE , PROCED STRAIGHT AND JOIN VON WEILLEIGH DROP OFF, PROCED STRAIGHT AND JOIN KLEIN STREET DROP OFF, PROCEED STRAIGHT INTO WANDERERS STREET TAXI RANK DROP OFF AND LOAD AND RETURN BACK SAME ROUTE TO BRAKPAN STATION TAXI RANK.
- 7.1.1.2 TSAKANE MAIN TAXI RANK (Origin), GERMISTON STATION MAIN TAXI RANK (Destination) -GPEMM(GBTA)0822(1001ZZ1001N300056534)FROM TSAKANE MAIN TAXOI RANK LOAD, TURN LEFT INTO VLAKFONTEIN ROAD, TURN RIGHT INTO 12TH ROAD, TURN LEFT INTO ERGO ROAD, TURN LEFT INTO N17, OFF RAMP AND TURN RIGHT INTO OSBORN ROAD, TURN RIGHT OINTO ELSBURG ROAD, TURN RIGHT INTO DUNKIRK ROAD, TURN LEFT INTO RAILWAY STREET DROP OFF, TURN LEFT INTO PLANTATION ROAD, PROCEED STRAIGHT INTO GERMISTON STATION TAXI RANK AND RETURN BACK SAME ROUTE TO TSAKANE MAIN TAXI RANK.
- 7.1.1.2 TSAKANE MAIN TAXI RANK (Origin), GERMISTON STATION MAIN TAXI RANK (Destination) -GPEMM(GBTA)0822A1(1001ZZ1001N300056535)FROM TSAKANE MAIN TAXI RANK LOAD, TURN LEFT INTO VLAKFONTEIN ROAD, TURN RIGHT INTO 12TH ROAD, TURN LEFT INTO ERGO ROAD, TURN LEFT INTO SPRINGS ROAD TURN RIGHT INTO HEIDELBERG ROAD TURN LEFT INTO AIRPORT ROAD, PROCEED STRAIGHT AND JOIN JUBILEE ROAD, TURN LEFT INTO LEEWPOORT ROAD DROP OFF, PROCEED STRAIGHT AND TURN LEFT INTO M46 WEST, TURN RIGHT INTO RAILWAY STREET DROP OFF, TURN RIGHT INTO PLANTATION STREET PROCEED STRAIGHT INTO GERMISTON STATION TAXI RANK AND RETURN BACK SAME ROUTE TO TSAKANE MAIN TAXI RANK.,
- 7.1.1.2 TSAKANE MAIN TAXI RANK (Origin), EDENVALE TAXI RANK (Destination) -GPEMM(GBTA)0823(1001ZZ1001NK00056536)FROM TSAKANE MAIN TAXI RANK LOAD, TURN LEFT INTO VLAKFONTEIN ROAD, TURN RIGHT INTO 12TH ROAD, TURN LEFT INTO ERGO ROAD, TURN LEFT INTO SPRINGS ROAD, TURN RIGHT INTO R23 HEIDELBERG, TURN LEFT INTO N12, OFF RAMP INTO EDENVALE,

ROAD,TURN RIGHT INTO VAN HENDRICK STREET,TURN RIGHT INTO 2ND AVENUE, TURN LEFT INTO VOORTREKKER ROAD,TURN RIGHT INTO HENDRICK POTGIETER STREET,PROCEED STRAIGHT TO EDENVALE WEST ROAD,TURN RIGHT INTO EDENVALE MAIN TAXI RANK DROP OFF AND LOAD AND RETURN BACK SAME ROUTE TO TSAKANE MAIN TAXI RANK.

- 7.1.1.2 BRAKPAN STATION TAXI RANK (Origin), SPRINGS STATION MAIN TAXI RANK (Destination) -GPEMM(GBTA)0824(1001ZV1001K900056537)FROM BRAKPAN STATION TAXI RANK LOAD TURN LEFT INTO STATION ROAD,TURN LEFT INTO STOFFBERG AVENUE,TURN RIGHT INTO PRINCE GEORGE AVENUE,TURN LEFT INTO MAIN REEF ROAD, TURN LEFT INTO 1ST STREET DROP OFF, TURN LEFT INTO SPRINGS STATION TAXI RANK DROP OFF AN DLOAD AND RETURN BACK SAME ROUTE TO BRAKPAN STATION TAXI RANK.
- 7.1.1.2 CARNIVAL CITY TAXI RANK (Origin), BENONI STATION TAXI RANK (Destination) -GPEMM(GBTA)0826(1001ZX1000P100056538)FROM CARNIVAL CITY TAXI RANK LOAD, TURN LEFT INTO R554, TURN LEFT INTO R23,(RANGE VIEW ROAD), TURN LEFT INTO LANCASTER STREET, TURN RIGHT INTO DAGENHAM STREET, TURN RIGHT INTO LUTON ROAD INTO BENONI STATION TAXI RANK DROP OFF AND LOAD AND RETURN BACK SAME ROUTE TO CARNIVAL CITY TAXI RANK.
- 7.1.1.2 BRAKPAN STATION TAXI RANK (Origin), BENONI STATION TAXI RANK (Destination) -GPEMM(GBTA)0827(1001ZV1000P100056539)FROM BRAKPAN STATION TAXI RANK LOAD,TURN LEFT INTO STATION ROAD,TURN LEFT INTO M56,TURN RIGHT INTO R23,TURN LEFT INTO LANCASTER ROAD,TURN RIGHT INTO DAGENHAM STREET,TURN RIGHT INTO BOLTON, TURN RIGHT INTO LUTON STREET,PROCEED STRAIGHT INTO BENONI STATION TAXI RANK DROP OFF AND LOAD AND RETURN BACK SAME ROUTE TO BRAKPAN STATION TAXI RANK.
- 7.1.1.2 BRAKPAN STATION TAXI RANK (Origin), BENONI STATION TAXI RANK (Destination) -GPEMM(GBTA)0827A1(1001ZV1000P100056540)FROM BRAKPAN STATION TAXI RANK LOAD, TURN LEFT INTO STATION ROAD, TURN RIGHT INTO VOORTREKKER STREET, TURN LEFT INTO PRINCE GEORGE AVENUE, PROCEED STRAIGHT AND JOIN MAIN REEF ROAD, TURN LEFT INTO AMPHILL ROAD DROP OFF, TURN LEFT INTO LIVERPOOL STREET, TURN RIGHT INTO LUTON ROAD, INTO BENONI TAXI RANK DROP OFF AND LOAD AND RETURN BACK SAME ROUTE TO BRAKPAN STATION TAXI RANK.
- 7.1.1.2 TSAKANE MAIN TAXI RANK (Origin), DAVEYTON MAIN TAXI RANK (Destination) -GPEMM(GBTA)0828(1001ZZ1001K000056541)FROM TSAKANE MAIN TAXI RANK LOAD, TURN LEFT INTO VLAKFONTEIN ROAD, TURN RIGHT INTO 12TH ROAD, TURN RIGHT INTO KWATHEMA ROAD, TURN RIGHT INTO SPRINGS WEST ROAD, TURN LEFT INTO PRINCE GEORGE, TURN LEFT INTO PRINCE GEORGE AVENUE, PROCEED STRAIGHT INTO M545, TURN RIGHT INTO HERALD STREET, TURN LEFT INTO ESSELEN STREET, TURN LEFT INTO DAVEYTON CIVIC TAXI RANK DROP OFF AND LOAD AND RETURN BACK SAME ROUTE TO TSAKANE MAIN TAXI RANK.
- 7.1.1.2 TSAKANE MAIN TAXI RANK (Origin), DAVEYTON CENTRAL TAXI RANK (Destination) -GPEMM(GBTA)0829(1001ZZ1001JU00056542)FROM TSAKANE PHOLOSONG TAXI RANK LOAD, TURN RIGHT INTO NDABA STREET, TURN RIGHT INTO 12TH ROAD, TURN LEFT INTO GELUKSDAL ROAD, TURN LETF INTO RHEUMANELLA CRESENT, PROCEED STRAIGHT INTO UITTOG AVENUE, TURN LEFTINTO GELUKSDAL ROAD, TURN RIGHT INTO HEIDELBURG ROAD, TURN RIGHT INTO MODDER ROAD, TURN LEFT INTO MAIN REEF ROAD, PROCEED STRAIGHT INTO EISELLEN STREET, PROCEED STRAIGHT INTO DAVEYTON CIVIC RANK DROP OFF AND LOAD AND RETURN BACK SAME ROUTE TO TSAKANE PHOLOSONG TAXI RANK.
- 7.1.1.3 BRAKPAN STATION TAXI RANK (Origin), Duduza (Duduza) (Destination) -GPEMM(GBTA)0830(1001ZV1000OA00056543)FROM BRAKPAN STATION TAXI RANK LOAD, TURN RIGHT INTO STATION ROAD, TURN RIGHT INTO STOFFBERG ROAD, PROCEED STRAIGHTAND TURTN LEFT INTO GOODS ROAD, TURN LEFT INTO LEMMER ROAD, TURN RIGHT ERGO ROAD, TURN RIGHT INTO 12TH ROAD, TURN LEFT INTO VLAKFONTEIN ROAD, TURN RIGHT INTO SONNERSTRAL ROAD, TURN LEFT INTO NDUDULA STREET DROP OFF, TURN LEFT INTO NALA STREET DROP OFF ,TURN RIGHT INTO LEKOPE STREET DROP OFF, PROCEED STRAIGHT INTO JACOBS STREET DROP OFF AND RETURN BACK SAME ROUTE TO BRAKPAN STATION TAXI RANK.
- 7.1.1.3 BRAKPAN STATION TAXI RANK (Origin), BENONI MARKET TAXI RANK (Destination) -GPEMM(GBTA)0831(1001ZV1001K200056545)FROMB RAKPAN STATION TAXI RANK LOAD, TURN LEFT INTO STATION ROAD, TURN RIGHT INTO VOORTREKKER STREET, PROCEED STRAIGHT AND TURN LEFT PRINCE GEORGE, PROCEED STRAIGHT AND JOIN MAIN REEF ROAD, PROCEED STRAIGHT INOT NEW MODDER ROAD, TURN LEFT INTO AMPTHILL AVENUE, TURN LEFT INTO KIMBLETON AVENUE, PROCEED STRAIGHT AND JOIN LIVERPOOL ROAD, TURN RIGHT INTO LUTON, INTO BENONI MARKET TAXI RANK DROP OFF AND LOAD AND RETURN BACK SAME ROUTE TO BRAKPAN STATION TAXI RANK.
- 7.1.1.3 BRAKPAN STATION TAXI RANK (Origin), DAVEYTON CENTRAL TAXI RANK (Destination) -GPEMM(GBTA)0832(1001ZV1001JU00056546)FROM BRAKPAN STATION TAXI RANK LOAD, TURN LEFT INTO

STATION ROAD, TURN RIGHT INTO VOORTREKKER STREET, TURN RIGHT INTO HOSPITAL STREET, TURN RIGHT INTO MAINREEF ROAD, TURN LEFT INTO KINGSWAY STREET, TURN RIGHT INTO HERALD STREET, PROCEED STRAIGGHT AND TURN LEFT INTO ESSELEN TURN LEFT INTO DAVEYTON CIVIC TAXI RANK DROP OFF AND LOAD AND RETURN BACK SAME ROUTE TO BRAKPAN STATION TAXI RANK.

- 7.1.1.3 TSAKANE MAIN TAXI RANK (Origin), KEMPTON PARK STATION TAXI RANK (Destination) -GPEMM(GBTA)0833(1001ZZ1001K600056547)FROM TSAKANE MAIN TAXI RANK LOAD,TURN LEFT INTO VLAKFONTEIN ROAD,TURN RIGHT INTO 12TH ROAD,TURN LEFT INTO ERGO ROAD,TURN LEFT INTO SPRINGS ROAD, TURN RIGHT INTO M45,TURN RIGHT INTO R23,PROCEED STRAIGHT INTO O.RELLY MERRY STREET,TURN RIGHT INTO GREAT NORTH STREET, PROCEED STRAIGHT INTO NORTH ROAD, PROCEED STRAIGHT AND JOIN PRETORIA ROAD,PROCEED STRAIGHT INTO V.R SWART DROP OFF,PROCEED STRAIGHT AND JOIN ZUURFONTEIN ROAD,PROCEED STRAIGHT INTO KEMPTON PARK STATION TAXI RANK DROP OFF AND LOAD AND RETURN BACK SAME ROUTE TO TSAKANE MAIN TAXI RANK.
- 7.1.1.3 Geluksdal (Geluksdal Rank) (Origin), SPRINGS STATION MAIN TAXI RANK (Destination) -GPEMM(GBTA)0834(10000E1001K900056548)FROM GELUKSDAL TEMPORARY ALLOCATED TAXI RANK LOAD,TURN LEFT INTO GELUKSDAL ROAD, TURN LEFT INTO 12TH ROAD,TURN RIGHT INTO KWA-THEMA ROAD, TURN RIGHT INTO SPRINGS WEST ROAD,TURN LEFT INTO 2ND STREET,TURN LEFT INTO 2ND AVENUE,TURN RIGHT INTO 1ST STREET,TURN LEFT INTO SPRING STATION TAXI RANK DROP OFF AND LOAD AND RETURN BACK SAME ROUTE TO GELUKSDAL TEMPORARY ALLOCATED TAXI RANK.
- 7.1.1.3 TSAKANE MAIN TAXI RANK (Origin), BRAKPAN STATION TAXI RANK (Destination) -GPEMM(GBTA)0835(1001ZZ1001ZV00056549)FROM TSAKANE TOWNSHIP LOAD,PROCEED STRAIGHT AND JOIN GELUKSDAL ROAD DROP OFF AND LOAD,TURN RIGHT INTO HEIDELBURG ROAD DROP OFF AND LOAD,PROCEED STRAIGHT INTO DALPARK EXTENSION 1 DROP OFF AND LOAD,PROCEED STRAIGHT INTO MINNERBRON, PROCEED STRAIGHT INTO DALPARK EXTENSION 6 DROP OFF AND LOAD, PROCEED STRAIGHT INTO LACHVILLE DROP OFF AND LOAD, PROCEED STRAIGHT INTO BRENDHEST DROP OFF AND LOAD, PROCEED STRAIGHT INTO STATE MINES DROP OFF AND LOAD, AND RETURN BACK SAME ROUTE TO TSAKANE TOWNSHIP.
- 7.1.1.3 TSAKANE MAIN TAXI RANK (Origin), ALBERTON PADSTOW TAXI RANK (Destination) -GPEMM(GBTA)0836(1001ZZ1001OP00056550)FROM TSAKANE TOWNSHIP LOAD,TURN LEFT INTO ZULU STREET,PROCEED STRAIGHT AND JOIN 12TH ROAD,TURN LEFT INTO GELUKSDAL ROAD,TURN RIGHT INTO HEIDELBURG ROAD,TURN LEFT INTO ELSBURG ROAD R554,TURN LEFT INTO HEIDELBURG ROAD,TURN RIGHT INTO PADSTON STREET, TURN LEFT INTO PADSTONE TAXI RANK DROP OFF AND LOAD AND RETURN BACK SAME ROUTE TO TSAKANE TOWNSHIP.
- 7.1.1.3 CARNIVAL CITY TAXI RANK (Origin), ALBERTON PADSTOW TAXI RANK (Destination) -GPEMM(GBTA)0837(1001ZX1001OP00056551)FROM CARNIVAL CITY CASINO TAXI RANK,TURN RIGHT INTO R554,TURN LEFT INTO HEIDELBURG ROAD,TURN RIGHT INTO PADSTONE STREET, TU RN LEFT INTO PADSTON TAXI RANK DROP OFF AND LOAD AND RETURN BACK SAME ROUTE TO TSAKANE TOWNSHIP.

1) AOGPGP0125536 2) VP KUBHEKA 5905215358081	<ol> <li>120 MAZIBUKO STREET, THOKOZA, EKURHULENI,</li></ol>
7	1426 Greater Alberton Taxi Association
<ul><li>4) not available New OL</li><li>6)</li></ul>	5) 1 x 15 (Seating) Gazette Number: EKU - New App 31 (10 Sep 2018)

7.1.) Proposed List of Routes

- 7.1.1.) Minibus taxi-type service
- 7.1.1.1. THOKOZA TEMPORARY ALLOCATED TAXI RANK NEXT TO COUNCIL ADMINSTRARTION OFFICES (Origin), ALBERTON PADSTOW TAXI RANK (Destination) - GPEMMGATA0701(1001LN1000AR00051967)FROM THOKOZA TEMPORARY ALLOCATED TAXI RANK NEXT TO COUNCIL ADMNINSTRATION OFFICES LOAD, PROCEED STRAIGHT INTO KHUMULO STREET, PROCEED STRAIGHT INTO BOSWORTH STREET OR TURN LEFT INTO PORTGIETER STREET PROCEED STRAIGHT AND TURN LEFT INTO OLD VEREENIGING ROAD AND TURN LEFT INTO HEIDELBURG ROAD ALONG THE ROAD DROP OFF AND LOAD PROCEED STRAIGHT AND TURN RIGHT INTO VOORTREKKER ROAD DROP OFF AND LOAD, TURN RIGHT INTO PADSTOW STREET,PROCEED STRAIGHT INTO PADSTOW TAXI RANK DROP OFF AND LOAD,AND RETURN BACK SAME ROUTE OR JOIN VOORTREKKER ROAD PROCEED AND JOIN SWARTKOPPIES ROAD,TURN LEFT INTO POTGIETER ROAD AND TURN RIGHT INTO KHUMALO STREET DROP OFF AND LOAD AND TURN LEFT INTO NKAKHI STREET DROP OFF AND LOAD, TURN RIGHT INTO YENDE STREET DROP OFF AND LOAD AND RETURN BACK TO THOKOZA TEMPORARY ALLOCATED TAXI RANK NEXT TO COUNCIL ADMINSTRATION OFFICES DROP OFF AND LOAD.AND RETURN BACK SAME ROUTE TO THOKOZA TEMPORARY ALLOCATED TAXI RANK NEXT TO COUNCIL ADMINISTRATION OFFICES.

- 7.1.1.2. THOKOZA TEMPORARY ALLOCATED TAXI RANK NEXT TO COUNCIL ADMINSTRARTION OFFICES (Origin), ALBERTON DU PLESSIS TAXI RANK (Destination) - GPEMMGATA0701A1(1001LN1000AS00051968)FROM THOKOZA TEMPORARY ALLOCATED TAXI RANK NEXT TO COUNCIL ADMNINSTRATION OFFICES LOAD,PROCEED STRAIGHT INTO KHUMALO STREET, PROCEED STRAIGHT INTO BOSWORTH STREET OR TURN LEFT INTO PORTGIETER STREET PROCEED STRAIGHT AND TURN LEFT INTO OLD VEREENIGING ROAD AND TURN LEFT INTO HEIDELBURG ROAD ALONG THE ROAD DROP OFF AND LOAD PROCEED STRAIGHT AND TURN RIGHT INTO VOORTREKKER ROAD DROP OFF AND LOAD, PROCEED AND TURN LEFT INTO DU PLESSIS STREET DROP OFF AND PROCEED STRAIGHT AND TURN RIGHT INTO DU PLESSIS TAXI RANK DROP OFF AND LOAD,AND RETURN BACK SAME ROUTE TO THOKOZA TEMPORARY ALLOCATED TAXI RANK NEXT TO COUNCIL ADMINSTRATION OFFICES.
- 7.1.1.3. THOKOZA TEMPORARY ALLOCATED TAXI RANK NEXT TO COUNCIL ADMINSTRARTION OFFICES (Origin), ALBERTON NORTH TAXI RANK (Destination) - GPEMMGATA0701A2(1000AG1000AS00051969)FROM THOKOZA TEMPORARY ALLOCATED TAXI RANK NEXT TO COUNCIL ADMINSTRATION OFFICES LOAD, PROCEED STRAIGHT INTO KHUMALO STREET, PROCEED STRAIGHT INTO BOSWORTH STREET OR TURN LEFT INTO PORTGIETER STREET PROCEED STRAIGHT AND TURN LEFT INTO OLD VEREENIGING ROAD AND TURN LEFT INTO HEIDELBURG ROAD ALONG THE ROAD DROP OFF AND LOAD PROCEED STRAIGHT AND TURN RIGHT INTO VOORTREKKER ROAD DROP OFF AND LOAD, PROCEED STRAIGHT AND JOIN HEILSTON STREET, AND TURN RIGHT INTO RING ROAD WEST ROAD TURN RIGHT INTO CLINTON ROAD DROP OFF AND LOAD. TURN RIGHT INTO RED RUTH STREET DROP OFF AND LOAD, PROCEED STRAIGHT AND JOIN SEVENTH AVENUE TURN RIGHT INTO HENDRIK POTGIETER STREET, TURN LEFT INTO PIETER UYS AVENUE, TURN LEFT INTO RADIO ROAD AND TURN RIGHT INTO FIRST AVENUE AND TURN RIGHT INTO ALBERTON STATION ROAD DROP OFF AND LOAD AND RETURN TO ALBERTON NORTH TAXI RANK DROP OFF AND LOAD AND RETURN BACK SAME ROUTE TO THOKOZA TEMPORARY ALLOCATED TAXI RANK NEXT TO COUNCIL ADMINISTRATION OFFICES DROP OFF AND LOAD.PROCEED STRAIGHT INTO KHUMALO STREET DROP OFF AND LOAD AND TURN LEFT INTO NKAKHI STREET DROP OFF AND LOAD, TURN RIGHT INTO YENDE STREET DROP OFF AND LOAD AND RETURN BACK TO THOKOZA TEMPORARY ALLOCATED TAXI RANK NEXT TO COUNCIL ADMINSTRATION OFFICES DROP OFF AND LOAD.
- 7.1.1.4. THOKOZA TEMPORARY ALLOCATED TAXI RANK NEXT TO COUNCIL ADMINSTRARTION OFFICES (Origin). ALBERTON NORTH TAXI RANK (Destination) - GPEMMGATA0701A3(1001LN1000AS00051970)FROM THŎKÔZA TEMPORARY ALLOCATED TAXI RANK NEXT TO COUNCIL ADMINSTRATION OFFICES LOAD, PROCEED STRAIGHT INTO KHUMALO STREET TURN LEFT INTO POTGIETER STREET, PROCEED STRAIGHT AND TURN RIGHT INTO SWARTKOPPIES ROAD ALONG THE ROUTE DROP OFF AND LOAD, PROCEED AND JOIN VOORTREKKER ROAD DROP OFF AND LOAD, PROCEED STRAIGHT AND JOIN HEILSTON STREET, AND TURN RIGHT INTO RING ROAD WEST ROAD, TURN RIGHT INTO CLINTON ROAD DROP OFF AND LOAD, TURN RIGHT INTO RED RUTH STREET DROP OFF AND LOAD, PROCEED STRAIGHT AND JOIN SEVENTH AVENUE TURN RIGHT INTO HENDRIK POTGIETER STREET, TURN LEFT INTO PIETER UYS AVENUE, TURN LEFT INTO RADIO ROAD ANDTURN RIGHT INTO FIRST AVENUE AND TURN RIGHT INTO ALBERTON STATION ROAD DROP OFF AND LOAD AND RETURN TO ALBERTON NORTH TAXI RANK DROP OFF AND LOAD AND RETURN BACK SAME ROUTE TO THOKOZA TEMPORARY ALLOCATED TAXI RANK NEXT TO COUNCIL ADMINISTRATION OFFICES DROP OFF AND LOAD, PROCEED STRAIGHT INTO KHUMALO STREET DROP OFF AND LOAD AND TURN LEFT INTO NKAKHI STREET DROP OFF AND LOAD, TURN RIGHT INTO YENDE STREET DROP OFF AND LOAD AND RETURN BACK TO THOKOZA TEMPORARY ALLOCATED TAXI RANK NEXT TO COUNCIL ADMINISTRATION OFFICES DROP OFF AND LOAD.
- 7.1.1.5. THOKOZA TEMPORARY ALLOCATED TAXI RANK NEXT TO COUNCIL ADMINSTRARTION OFFICES (Origin), ALBERTON DU PLESSIS TAXI RANK (Destination) - GPEMMGATA0701A4(1001LN1000AS00051971)FROM THOKOZA TEMPORARY ALLOCATED TAXI RANK NEXT TO COUNCIL ADMNINISTRATION OFFICES LOAD,PROCEED STRAIGHT INTO KHUMALO STREET, PROCEED STRAIGHT INTO BOSWORTH STREET OR TURN LEFT INTO PORTGIETER STREET PROCEED STRAIGHT AND TURN LEFT INTO OLD VEREENIGING ROAD, TURN LEFT INTO HEIDELBURG ROAD ALONG THE ROAD DROP OFF AND LOAD PROCEED STRAIGHT AND TURN RIGHT INTO VOORTREKKER ROAD DROP OFF AND LOAD, PROCEED AND TURN LEFT INTO DU PLESSIS STREET DROP OFF AND PROCEED STRAIGHT AND TURN RIGHT INTO VOORTREKKER ROAD DROP OFF AND LOAD, PROCEED AND SIN RANK DROP OFF AND LOAD,RETURN BACK SAME ROUTE UNTIL VOORTREKKER ROAD PROCEED AND JOIN SWARTKOPPIES ROAD,TURN LEFT INTO POTGIETER ROAD AND TURN RIGHT INTO KHUMALO STREET DROP OFF AND LOAD AND TURN LEFT INTO NKAKHI STREET DROP OFF AND LOAD, TURN RIGHT INTO YENDE STREET DROP OFF AND LOAD AND RETURN BACK TO THOKOZA TEMPORARY ALLOCATED TAXI RANK NEXT TO COUNCIL ADMINISTRATION OFFICES DROP OFF AND LOAD.
- 7.1.1.6. THOKOZA TEMPORARY ALLOCATED TAXI RANK (Origin), BRAKENHURST TEMPORARY ALLOCATED TAXI RANK (Destination) - GPEMMGATA0723(1001P01001P700051994)FROM THOKOZA TEMPORARY ALLOCATED TAXI RANK LOAD, TURN LEFT INTO KHUMALO STREET, PROCEED STRAIGHT INTO BOSWORTH STREET, TURN LEFT INTO POTGIETER STREET DROP OFF AND LOAD, PROCEED STRAIGHT AND TURN LEFT INTO SWAARTKOPPIES ROAD, TURN LEFT INTO VERMOOTEN ROAD DROP OFF AND LOAD, TURN LEFT INTO ABEL MOLLER STREET DROP OFF AND LOAD, RETURN BACK TO VERMOOTEN STREET, PROCEED STRAIGHT INTO PRINCE ALBERT

STREET DROP OFF AND LOAD, PROCEED STRAIGHT AND JOIN RAE FRANKEL STREET DROP OF AND LOAD, TURN LEFT INTO HENNIE ALBERT STREET DROP OFF AND LOAD, PROCEED STRAIGHT AND TURN RIGHT INTO ANDRIES STREET DROP OFF AND LOAD, TURN RIGHT INTO DE VAAL STREET DROP OFF AND LOAD, PROCEED STRAIGHT AND TURN RIGHT INTO RAE FRANKEL STREET DROP OFF AND LOAD AND RETURN BACK SAME ROUTE TO THOKOZA TEMPORARY ALLOCATED TAXI RANK.

- 7.1.1.7. THOKOZA TEMPORARY ALLOCATED TAXI RANK (Origin), BRAKENHURST TEMPORARY ALLOCATED TAXI RANK (Destination) - GPEMMGATA0723A1(1001P01001P700051995)FROM THOKOZA TEMPORARY ALLOCATED TAXI RANK LOAD, TURN LEFT INTO KHUMALO STREET, TURN RIGHT INTO YENDE STREET, TURN RIGHT INTO K146 TURN LEFT INTO R556, TURN RIGHT INTO J.G.STRYDOM STREET DROP OFF AND LOAD, TURN LEFT INTO HENNIE ALBERT DROP OFF AND LOAD, TURN RIGHT INTO RAE FRANKEL STREET DROP OFF AND LOAD, PROCEED STRAIGHT AND JOIN PRINCE ALBERT DROP OFF AND LOAD, TURN LEFT INTO VERMOOTEN STREET DROP OFF AND LOAD, TURN RIGHT INTO ABEL MOLLER STREET DROP OFF AND LOAD, PROCEED STRAIGHT AND TURN RIGHT INTO DELPHINIUM STREET DROP OFF AND LOAD, PROCEED STRAIGHT AND TURN RIGHT INTO DE VAAL STREET DROP OFF AND LOAD, PROCEED STRAIGHT AND TURN RIGHT INTO RAE FRANKEL STREET DROP OFF AND LOAD AND RETURN BACK SAME ROUTE TO THOKOZA TEMPORARY ALLOCATED TAXI RANK.
- 7.1.1.8. THOKOZA TEMPORARY ALLOCATED TAXI RANK NEXT TO COUNCIL ADMINSTRARTION OFFICES (Origin), VEREENIGING TAXIDO JUCTION TAXI RANK (Destination) - GPEMMGATA0702(1001LN1001I310051972)FROM TEMPORARY ALLOCATED TAXI RANK NEXT TO COUNCIL ADMINSTRATION OFFICES LOAD, PROCEED STRAIGHT INTO KHUMALO STREET, PROCEED AND TURN RIGHT INTO POTGIETER STREET, TURN RIGHT INTO OLD VEREENIGING ROAD, PROCEED STRAIGHT AND TURN RIGHT INTO KLIPRIVEIR ROAD DROP OFF NEXT TO NAMPAK INDUSTRIAL AREA, PROCEED AND TURN LEFT INTO R59 PROCEED STRAIGHT AND OFF RAMP INTO VOORTREKKER STREET DROP OFF, TURN LEFT UNION STREET DROP OFF, TURN LEFT INTO BEACONSFIELD STREET DROP OFF, PROCEED STRAIGHT INTO VEREENIGING TAXIDO JUNCTION TAXI RANK DROP OFF AND LOAD. RETURN ROUTE: PROCEED STRAIGHT INTO SENATOR MARKS STREET, TURN RIGHT INTO VOORTREKKER STREET ON RAMP INTO R59 RETURN BACK THE SAME ROUTE AND DROP OFF ALONG THE ROUTE THOKOZA TEMPORARY ALLOCATED TAXI RANK NEXT TO COUNCIL ADMINSTRATION OFFICES.
- 7.1.1.9. THOKOZA TEMPORARY ALLOCATED TAXI RANK NEXT TO COUNCIL ADMINSTRARTION OFFICES (Origin), RESIDENSIA TEMPORARY ALLOCATED TAXI RANK(SHELL GARAGE) (Destination) -GPEMMGATA0703(1001LN1001JK10051973)FROM THOKOZA TEMPORARY ALLOCATED TAXI RANK NEXT TO COUNCIL ADMINISTRATION OFFICES LOAD, PROCEED STRAIGHT INTO KHUMALO STREET, PROCEED AND TURN RIGHT INTO POTGIETER STREET, TURN RIGHT INTO OLD VEREENIGING ROAD, PROCEED STRAIGHT AND TURN RIGHT INTO KLIPRIVIER ROAD DROP OFF NEXT TO NAMPAK INDUSTRIAL AREA, PROCEED STRAIGHT ON KLIPRIVIER ROAD, PROCEED AND JOIN M61 PROCEED STRAIGHT AND JOIN SPRINGBOK ROAD TURN RIGHT INTO R551 (DE DEUR) DROP OFF PROCEED AND TURN RIGHT INTO R82 JOHANNESBURG ROAD, TURN LEFT INTO R551 PROCEED AND TURN LEFT INTO SEBE STREET PROCEED STRAIGHT INTO RESIDENSIA TEMPORARY ALLOCATED TAXI RANK (SHELL GARAGE) DROP OFF AND LOAD, RETURN
- 7.1.1.1 THOKOZA TEMPORARY ALLOCATED TAXI RANK (Origin), ZONKIZIZWE TAXI RANK (Destination) -GPEMMGATA0704(1001LN1000A200051974)FROM THOKOZA TEMPORARY ALLOCATED TAXI RANK NEXT TO COUNCIL ADMINISTRATION OFFICES LOAD, PROCEED STRAIGHT INTO KHUMALO STREET PROCEED AND JOIN BOSWORTH STREET, TURN RIGHT INTO POTGIETER STREET, TURN RIGHT INTO OLD VEREENIGING ROAD, PROCEED STRAIGHT AND TURN LEFT INTO HEIDELBERG ROAD DROP OFF AND LOAD, TURN LEFT INTO ZONKIZIZWE TAXI RANK DROP OFF AND LOAD AND RETURN BACK SAME ROUTE TO THOKOZA TEMPORARY ALLOCATED TAXI RANK NEXT TO COUNCIL ADMINISTRATION OFFICES.
- 7.1.1.1 ALBERTON TAXI RANK (Origin), VOSLOORUS TRANSFER TAXI RANK (Destination) -GPEMMGATA0705(1000AS1001OA00051975)FROM ALBERTON TAXI RANK LOAD, TURN LEFT INTO PADSTOW STREET, TURN LEFT INTO VOORTREKKER STREET, TURN RIGHT INTO RING ROAD EAST, PROCEED STRAIGHT INTO HEIDELBERG ROAD, TURN LEFT INTO N3, OFF RAMP TO LEONDALE ROAD, TURN RIGHT INTO MOAGI ROAD, TURN LEFT INTO NOMBHELA STREET, TURN RIGHT INTO THEKWANE STREET, TURN LEFT INTO RED SQUARE STREET, TURN RIGHT INTO NOMBHELA STREET, PROCEED STRAIGHT TO GOLD SPOT TAXI RANK DROP OFF AND LOAD, PROCEED STRAIGHT INTO SAM SEKOATI AVENUE, TURN; LEFT INTO SITHOHIMELA STREET, TURN LEFT INTO UMKHOMISO STREET, TURN LEFT INTO MAHOODISA STREET, TURN RIGHT INTO MNGANU ROAD, TURN RIGHT INTO MBANDE STREET, PROCEED STRAIGHT INTO KHOZA ROAD, TURN LEFT INTO ROBOTS, PROCEED STRAIGHT TO JOIN M.C. BOTHA DRIVE, PROCEED STRAIGHT INTO BARRY MARAIS ROAD, TURN LEFT INTO M3, TURN LEFT INTO R554, TURN LEFT INTO M61 SOUTH VEREENIGING ROAD, TURN RIGHT INTO TO DAN JACOBS STREET, TURN RIGHT INTO BOSWORTH STREET, TURN RIGHT INTO POTGIETER STREET, TURN RIGHT IN TO SWARTKPOPPIES ROAD, PROCEED STRAIGHT INTO VOORTTREKKER STREET, TURN INTO RING ROAD WEST, KRITZINGER ROAD TURN TO BLOUTULP ROAD, TURN LEFT INTO JACOBA STREET, TURN RIGHT INTO PRINSLOO STREET, TURN LEFT INTO PIETER UYS, TURN RIGHT INTO HENDRICK POTGIETER STREET, TURN LEFT INTO SEVENTH AVENUE, PROCEED STRAIGHT INTO REDRUTH ROAD, TURN LEFT INTO CLINTON ROAD, TURN LEFT INTO HELSTON ROAD, BACK TO VOORTREKKER STREET.

- 7.1.1.1 THOKOZA TEMPORARY ALLOCATED TAXI RANK NEXT TO COUNCIL ADMINSTRARTION OFFICES (Origin), RANDHART(CORNER JACQUELINE STREET AND FORE STREET) PENZACE STREET (Destination) -GPEMMGATA0706(1001LN1354CD00051976)FROM THOKOZA TEMPORARY ALLOCATED TAXI RANK NEXT TO COUNCIL ADMINISTRATION OFFICES LOAD PROCEED STRAIGHT INTO KHUMALO STREET PROCEED AND JOIN BOSWORTH STREET, TURN LEFT INTO POTGIETER STREET, TURN RIGHT INTO SWARTKOPPPIES ROAD, TURN LEFT INTO JACQUELINE STREET DROP OFF AND LOAD ALONG THE ROUTE, PROCEED STRAIGHT AND TURN RIGHT INTO GENERAL ALBERT STREET DROP OFF AND LOAD ALONG THE ROUTE, TURN RIGHT INTO FORE STREET DROP OFF AND LOAD AND RETURN BACK SAME ROUTE TO THOKOZA TEMPORARY ALLOCATED TAXI RANK NEXT TO CONCIL ADMINISTRATION OFFICES.
- 7.1.1.1 ALBERTON TAXI RANK (Origin), Jane Furse Taxi rank(Ngwaritsi) (Destination) -GPEMMGATA0707(1000AS5000ZM10051977)FROM ALBERTON ROYAL YORK TAXI RANK LOAD TURN LEFT INTO RING ROAD, TURN RIGHT INTO VOORTREKKER STREET, TURN LEFT INTO N12 WITBANK FREEWAY OFF RAMP INTO R21 PASS JOHANNESBURG INTERNATIONAL AIRPORT, OFF RAMP INTO R21, OFF RAMP AND TURN RIGHT INTO R25, PASS BAPSFONTEIN DROP OFF AND LOAD, WELBEKEND DROP OFF AND LOAD, BRONKHORSPRUIT DROP OFF AND LOAD, PROCEED STRAIGHT INTO VERENA DROP OFF AND LOAD, PROCEED STRAIGHT INTO DINELTON DROP OFF AND LOAD, TURN RIGHT INTO VAN RIEBEECK STREET, AT GROBLESDAL DROP OFF AND LOAD, JOIN STOFBURG ROAD TURN LEFT INTO MOTETEMA ROAD ALONG THE ROUTE DROP OFF AND LOAD, AT TAFELKOP DROP OFF AND LOAD, LUKAU DROP OFF AND LOAD, AT MONSTERLOS DROP OFF AND LOAD, TURN LEFT INTO VLEISBOOM ROAD ALONG THE ROUTE DROP OFF AND LOAD, TURN LEFT INTO JANEFURSE TAXI RANK DROP OFF AND LOAD AND RETURN BACK THE SAME ROUTE TO ALBERTON ROYAL YORK TAXI RANK.
- 7.1.1.1 THOKOZA TEMPORARY ALLOCATED TAXI RANK NEXT TO COUNCIL ADMINSTRARTION OFFICES (Origin), BARAGWANATH HOSPITAL MAIN TAXI RANK (Destination) - GPEMMGATA0708(1001LN1001GE10051979)FROM THOKOZA TEMPORARY ALLOCATED TAXI RANK NEXT TO COUNCIL ADMINISTRATION OFFICES LOAD TURN LEFT INTO KHUMALO STREET PROCEED STRAIGHT AND JOIN BOSWORTH STREET LOAD, TURN LEFT INTO POTGIETER STREET LOAD, TURN LEFT INTO SWARTKOPPIES ROAD, PROCEED AND TURN RIGHT INTO R59, PROCEED STRAIGHT AND TURN LEFT INTO N12, PROCEED STRAIGHT INTO KLIPRIVIER ROAD DROP OFF AND LOAD, JOIN XAVIER STREET, TURN RIGHT INTO RIFLE RANGE ROAD(ROBERT SAM ) DROP OFF AND LOAD, PROCEED STRAIGHT INTO MANSONCO DROP OFF AND LOAD TURN LEFT AND RIGHT INTO SABAX ROADT TURN RIGHT DROP OFF AND LOAD TURN LEFT INTO AERODROME ROAD DROP OFF AND LOAD, TURN RIGHT INTO SOUTH GATE MALL DROP OFF AND LOAD, TURN LEFT INTO POTCHEFSTROOM ROAD DROP OFF AND LOAD,PROCEED INTO BARAGWANATH HOSPITAL TAXI RANK
- 7.1.1.1 PHOLA PARK TAXI RANK(THOKOZA) (Origin), FARADAY TAXI RANK (Destination) -GPEMMGATA0711(10009Z1001JV00051982)FROM PHOLA PARK TAXI RANK LOAD, TURN RIGHT INO YENDE3 STREET, TURN RIGHT INTO K146, PROCEED STRAIGHT AND JOIN R59, PROCEED STRAIGHT AND JOIN N3/N12, PROCEED STRAIGHT INTO SOUTH RAND ROAD, TURN LEFT INTO HEIDELBURG ROAD, PROCEED STRAIGHT AND JOIN JOE SLOVO DRIVE, TURN LEFT INTO END STREET, TURN LEFT INTO WEMMER JUBILLE STREET, TURN LEFT INTO ELOFF STREET, PROCEED STRAIGHT AND TURN LEFT INTO FARADAY TAXI RANK DROP OFF AND LOAD AND RETURN BACK SAME ROUTE TO THOKOZA TEMPORARY ALLOCATED TAXI RANK.
- 7.1.1.1 THOKOZA TEMPORARY ALLOCATED TAXI RANK (Origin), ORANGE FARM TAXI RANK (Destination) -GPEMMGATA0712(1001LN1001BP10051984)FROM THOKOZA TEMPORARY ALLOCATED TAXI RANK LOAD, TURN LEFT INTO KHUMALO STREET, PROCEED STRAIGHT INTO BOSWORTH, TURN LEFT INTO POTGIETER STREET DROP OFF AND LOAD, PROCEED STRAIGHT AND TURN LEFT INTO SWARTKOPPIES ROAD DROP OFF AND LOAD, PROCEED STRAIGHT AND TURN RIGHT INTO R550 VEREENIGING ROAD TURN RIGHT INTO R553 VANDERBIJL ROAD, PROCEED STRAIGHT AND TURN LEFT INTO LINK ROAD, TURN LEFT INTO ORANGE FARM TAXI RANK DROP OFF AND LOAD AND RETURN BACK SAME ROUTE TO THOKOZA TEMPORARY ALLOCATED TAXI RANK.
- 7.1.1.1 THOKOZA TEMPORARY ALLOCATED TAXI RANK (Origin), KRITZINGER STREET(VERWOERD PARK) (Destination) -GPEMMGATA0713(1001LN1000AS00051986)FROM THOKOZA TEMPORARY ALLOCATED TAXI RANK LOAD, TURN LEFT INTO KHUMALO STREET, PROCEE3D STRAIGHT INTO BOSWORTH STREET, TURN LEFT INTO VEREENIGING ROAD, PROCEED STRAIGHT AND TURN LEFT INTO HEIDELBURG ROAD, TURN RIGHT INTOI VOORTREKEER STREET, PROCEED STRAIGHT INTO RING ROAD EAST, TURN RIGHT INTO PADSTOW DROP OFF ALONG THE ROAD, TURN RIGHT INTO 2ND AVENUE STREET DROP OFF, PROCEED STRAIGHT INTO KRITZINGER STREET DROP OFF AND LOAD AND RETURN BACK SAME ROUTE TO THOKOZA TEMPORARY ALLOCATED TAXI RANK.

- 7.1.1.1 PALMRIDGE TEMPORARY ALLOCATED TAXI RANK (Origin), VAN RIEBEECK TAXI RANK(ALBERTON) (Destination) - GPEMMGATA0714(10009X1000AR00051987)FROM PALMRIDGE TEMPORARY ALLOCATED TAXI RANK LOAD, TURN RIGHT INTO CELTIS ROAD, TURN RIGHT INTO TEEBOS LANE ROAD, TURN RIGHT INTO K91, TURN LEFT INTO K46, PROCEED STRAIGHT AND TURN RIGHT INTO KLIPRIVIER, TURN LEFT INTO VEREENIGING ROAD, TURN LEFT INTO HEIDELBURG ROAD, TURN RIGHT INTO VOORTREKER ROAD DROP OFF AND LOAD, TURN LEFT INTO PENZANCE STREET, TURN RIGHT INTO CLINTON ROAD, TURN RIGHT INTO REDRUTH STREET, DROP OFF AND LOAD, PROCEED STRAIGHT INTO 7TH AVENUE DROP OFF AND LOAD, TURN RIGHT INTO HENDRICK POTGIETER STREET DROP OF AND LOAD, TURN LEFT INTO VAN RIBHET KANK DROP OFF AND LOAD AND RETURN BACK SAME ROUTE TO PALMRIDGE TEMPORARY ALLOCATED TAXI RANK.
- 7.1.1.1 THOKOZA TEMPORARY ALLOCATED TAXI RANK (Origin), CORNER GARFIELD, POTGIETER STREET & SWARTKOPPIES/ALRODE SNACK BAR TEMPORARY ALLOCATED TAXI RANK(ALROD -GPEMMGATA0715(1001LN1000AE00051988)FROM THOKOZA TEMPORARY ALLOCATED TAXI RANK LOAD, TURN LEFT INTO KHUMALO STREET, PROCEED STRAIGHT INTO BOSWORTH STREERT, TURN LEFT INTO POT GIETER STREET DROP OFF AND LOAD, PROCEED STRAIGHT AND TURN RIGHT INTO DAN JACOBS STREET DROP OFF AND LOAD, TURN LEFT INTO CHRIS STREET OR ARNOLD STREET DROP OFF AND LOAD, TURN LEFT INTO GARFIELD STREET DROP OFF AND LOAD, TURN LEFT INTO SWARTKOPPIES STREET, TURN LEFT INTO POTGIEER STREET DROP OFF AND LOAD AND RETURN BACK SAME ROUTE TO THOKOZA TEMPORARY ALLOCATED TAXI RANK.
- 7.1.1.2 THOKOZA TEMPORARY ALLOCATED TAXI RANK (Origin), J.G. STRYDOM STREET & POTGIETER STREET (MAYBERRY PARK) (Destination) GPEMMGATA0716(1001LN1205BZ00051989)FROM THOKOZA TEMPORARY ALLOCATED TAXI RANK, TURN LEFT INTO KHUMALO STREET, PROCEED STRAIGHT AND JOIN POTGIETER ROAD DROP OFF AND LOAD, TURN LEFT INTO BENTONITE STREET DROP OFF AND LOAD, TURN LEFT INTO FLAMINK STREET DROP OFF AND LOAD, PROCEED STRAIGHT AND TURN RIGHT INTO DELPHINIUM STREET DROP OFF AND, LOAD, TURN RIGHT INTO J.G. STRYDOM STREET DROP OFF AND LOAD AND RETURN BACK SAME ROUTE TO THOKOZA TEMPORARY ALLOCATED TAXI RANK.
- 7.1.1.2 PALMRIDGE TEMPORARY ALLOCATED TAXI RANK (Origin), JOHANNESBURG CORNER JOUBERT STREET & BREE STREET TEMPORARY ALLOCATED TAXI RANK (Destination) -GPEMMGATA0719(10009X1001NX10051991)FROM PALMRIDGE TEMPORARY ALLOCATED TAXI RANK LOAD, PROCEED STRAIGHT INTO CELTIS STREET, TURN RIGHT INTO TEEBOS LYN, PROCEED STRAIGHT AND TURN RIGHT INTO K91, TURN LEFT INTO K146, PROCEED STRAIGHT AND TURN LEFT INTO R556, PROCEED STRAIGHT AND TURN RIGHT INTO BOYSENS ROAD DROP OFF AND LOAD,TURN RIGHT INTO SAUER STREET DROP OFF, TURN RIGHT INTO BREE STREET DROP OFF AND LOAD,

RETURN ROUTE:FROM BREE AND JOUBERT STREET TAXI RANK, TURN RIGHT INTO JEPPE STREET, TURN LEFT INTO SIMMONDS STREET, PROCEED STRAIGHT AND JOIN BOYSENS STREET, TURN LEFT INTO R556, TURN RIGHT INTO K146, TURN RIGHT INTO K91, AND RETURN BACKI SAME ROUTE TO PALMRIDGE TEMPORARY ALLOCATED TAXI RANK.

7.1.1.2 PALMRIDGE TEMPORARY ALLOCATED TAXI RANK (Origin), JOHANNESBURG CORNER JOUBERT STREET & BREE STREET TEMPORARY ALLOCATED TAXI RANK (Destination) -GPEMMGATA0719A1(10009X1001NX10051992)FROM PALMRIDGE TEMPORARY ALLOCATED TAXI RANK LOAD, PROCEED STRAIGHT INTO CELTIS STREET, TURN RIGHT INTO TEEBOS LYN, PROCEED STRAIGHT AND JOIN PIETERSON ROAD, TURN RIGHT INTO ABRAHAM STREET, INTO ADEN PARK TAXI RANK LOAD, RETURN BACK TO ABRAHAM STREET AND JOIN PIETERSON STREET, TURN LEFT INOT K146, PROCED STRAIGHT AND TURN RIGHT INTO R556, PROCEED STRAIGHT INTO BOYSENS STREET DROP OFF AND LOAD, TURN RIGHT INTO SAUER STREET DROP OFF, TURN RIGHT INTO BREE STREET DROP OFF AND LOAD,

RETURN ROUTE: FROM BREE AND JOUBERT STREET TAXI RANK, TURN RIGHT INTO JEPPE STREE, TURN LEFT INTO SIMMONDS STREET, PROCEED STRAIGHT AND JOIN BOYSENS STREET, TURN LEFT INTO R556, TURN RIGHT INTO K146, TURN RIGHT INTO K91, AND RETURN BACK SAME ROUTE TO PALMRIDGE TEMPORARY ALLOCATED TAXI RANK.

7.1.1.2 PHOLA PARK TAXI RANK(THOKOZA) (Origin), JOHANNESBURG NOORD STREET TEMPORARY ALLOCATED TAXI RANK (Destination) - GPEMMGATA0722(10010X1001ND10051993)FROM PHOLA PARK TAXI RANK LOAD, TURN RIGHT INTO YENDE STREET, TURN RIGHT INTO K146, PROCEED STRAIGHT AND JOIN R556, PROCEED STRAIGHT AND JOIN J.G.STRYDOM STREET, TURN LEFT INTO HENNIE ALBERT STREET, TURN RIGHT INTO MICHELLE STREET, TURN LEFT AND JOIN R59, TURN RIGHT INTO SOUTH RAND ROAD, PROCEED STRAIGHT AND TURN LEFT INTO HEIDELBURG ROAD, PROCEED STRAIGHT INTO JOE SLOVO DRIVE, TURN LEFT INTO END STREET, TURN LEFT INTO WEMMER JUBILLE STREET, TURN RIGHT INTO VON WILLIEGH DROP OFF, TURN LEFT INTO JEPPE STREET DROP OFF, TURN RIGHT INTO KRUIS STREET DROP OFF, TURN RIGHT INTO BREE STREET DROP OFF, TURN LEFT INTO PLEIN STREET, TURN RIGHT INTO NOORD TEMPORARY

ALLOCATED TAXI RANK DROP OFF AND LOAD.

RETURN ROUTE: FROM NOORD RANK TURN RIGHT INTO END STREET, TURN LEFT INTO ROCKEY STREET, TURN RIGHT INTO SIVEWRIGHT STREET, PROCEED STRAIGHT AND JOIN M2, POROCEED STRAIGHT AND JOIN HEIDELBURG ROAD BACK TO PHOLA PARK TAXI RANK.

7.1.1.2 THOKOZA TEMPORARY ALLOCATED TAXI RANK (Origin), DIMAPAINT TAXI RANK (Destination) -GPEMM(GATA)0717(1001P01001P600119764)FROM THOKOZA TEMPORARY ALLOCATED TAXI RANK LOAD. PROCEED STRAIGHT INTO BOSWORTH STREET DROP OFF AND LOAD, TURN RIGHT INTO DAN JACOBS STREET DROP OFF AND LOAD, TURN LEFT INTO OLD VEREENIGING ROAD DROP OFF AND LOAD, TURN LEFT INTO COMBRINK STREET DROP OFF AND LOAD, TURN LEFT INTO GARFIELD STREET DROP OFF AND LOAD AND RETURN BACK SAME ROUTE TO THOKOZA TEMPORARY ALLOCATED TAXI RANK.

1) AOGPGP0125536 2) VP KUBHEKA 5905215358081 8	<ol> <li>120 MAZIBUKO STREET, THOKOZA, EKURHULENI, 1426 Greater Alberton Taxi Association</li> </ol>
4) not available New OL	5) 1 x 15 (Seating)
6)	Gazette Number: EKU - New App 31 (10 Sep 2018)

- 7.1.) Proposed List of Routes
- 7.1.1.) Minibus taxi-type service
- 7.1.1.1. PHOLA PARK TAXI RANK(THOKOZA) (Origin), JOHANNESBURG NOORD STREET TEMPORARY ALLOCATED TAXI RANK (Destination) - GPEMMGATA0722(1001OX1001ND10051993)FROM PHOLA PARK TAXI RANK LOAD, TURN RIGHT INTO YENDE STREET, TURN RIGHT INTO K146, PROCEED STRAIGHT AND JOIN R556, PROCEED STRAIGHT AND JOIN J.G.STRYDOM STREET, TURN LEFT INTO HENNIE ALBERT STREET, TURN RIGHT INTO MICHELLE STREET, TURN LEFT AND JOIN R59, TURN RIGHT INTO SOUTH RAND ROAD, PROCEED STRAIGHT AND TURN LEFT INTO HEIDELBURG ROAD, PROCEED STRAIGHT INTO JOE SLOVO DRIVE, TURN LEFT INTO END STREET, TURN LEFT INTO WEMMER JUBILLE STREET, TURN RIGHT INTO VON WILLIEGH DROP OFF TURN LEFT INTO JEPPE STREET DROP OFF, TURN RIGHT INTO KRUIS STREET DROP OFF, TURN RIGHT INTO BREE STREET DROP OFF, TURN LEFT INTO PLEIN STREET, TURN RIGHT INTO NOORD TEMPORARY ALLOCATED TAXI RANK DROP OFF AND LOAD. RETURN ROUTE: FROM NOORD RANK TURN RIGHT INTO END STREET, TURN LEFT INTO ROCKEY STREET,

TURN RIGHT INTO SIVEWRIGHT STREET, PROCEED STRAIGHT AND JOIN M2, POROCEED STRAIGHT AND JOIN HEIDELBURG ROAD BACK TO PHOLA PARK TAXI RANK.

7.1.1.2. THOKOZA TEMPORARY ALLOCATED TAXI RANK (Origin), BRAKENHURST TEMPORARY ALLOCATED TAXI RANK (Destination) - GPEMMGATA0723(1001P01001P700051994)FROM THOKOZA TEMPORARY ALLOCATED TAXI RANK LOAD, TURN LEFT INTO KHUMALO STREET, PROCEED STRAIGHT INTO BOSWORTH STREET, TURN LEFT INTO POTGIETER STREET DROP OFF AND LOAD, PROCEED STRAIGHT AND TURN LEFT INTO SWAARTKOPPIES ROAD, TURN LEFT INTO VERMOOTEN ROAD DROP OFF AND LOAD, TURN LEFT INTO ABEL MOLLER STREET DROP OFF AND LOAD, RETURN BACK TO VERMOOTEN STREET, PROCEED STRAIGHT INTO PRINCE ALBERT STREET DROP OFF AND LOAD, PROCEED STRAIGHT AND JOIN RAE FRANKEL STREET DROP OF AND LOAD, TURN LEFT INTO HENNIE ALBERT STREET DROP OFF AND LOAD, PROCEED STRAIGHT AND TURN RIGHT INTO ANDRIES STREET DROP OFF AND LOAD, TURN RIGHT INTO DE VAAL STREET DROP OFF AND LOAD, PROCEED STRAIGHT AND TURN RIGHT INTO RAE FRANKEL STREET DROP OFF AND LOAD AND RETURN BACK SAME ROUTE TO THOKOZA TEMPORARY ALLOCATED TAXI RANK.

7.1.1.3. PALMRIDGE TEMPORARY ALLOCATED TAXI RANK (Origin), JOHANNESBURG CORNER JOUBERT STREET & BREE STREET TEMPORARY ALLOCATED TAXI RANK (Destination) -GPEMMGATA0719(10009X1001NX10051991)FROM PALMRIDGE TEMPORARY ALLOCATED TAXI RANK LOAD, PROCEED STRAIGHT INTO CELTIS STREET, TURN RIGHT INTO TEEBOS LYN, PROCEED STRAIGHT AND TURN RIGHT INTO K91, TURN LEFT INTO K146, PROCEED STRAIGHT AND TURN LEFT INTO R556, PROCEED STRAIGHT AND TURN RIGHT INTO BOYSENS ROAD DROP OFF AND LOAD TURN RIGHT INTO SAUER STREET DROP OFF, TURN RIGHT INTO BREE STREET DROP OFF AND LOAD,

RETURN ROUTE: FROM BREE AND JOUBERT STREET TAXI RANK, TURN RIGHT INTO JEPPE STREET, TURN LEFT INTO SIMMONDS STREET, PROCEED STRAIGHT AND JOIN BOYSENS STREET, TURN LEFT INTO R556, TURN RIGHT INTO K146, TURN RIGHT INTO K91, AND RETURN BACKI SAME ROUTE TO PALMRIDGE TEMPORARY ALLOCATED TAXI RANK.

7.1.1.4. PALMRIDGE TEMPORARY ALLOCATED TAXI RANK (Origin), JOHANNESBURG CORNER JOUBERT STREET & BREE STREET TEMPORARY ALLOCATED TAXI RANK (Destination) -GPEMMGATA0719A1(10009X1001NX10051992)FROM PALMRIDGE TEMPORARY ALLOCATED TAXI RANK LOAD, PROCEED STRAIGHT INTO CELTIS STREET, TURN RIGHT INTO TEEBOS LYN, PROCEED STRAIGHT AND JOIN PIETERSON ROAD, TURN RIGHT INTO ABRAHAM STREET, INTO ADEN PARK TAXI RANK LOAD, RETURN BACK TO ABRAHAM STREET AND JOIN PIETERSON STREET, TURN LEFT INOT K146, PROCED STRAIGHT AND TURN

RIGHT INTO R556, PROCEED STRAIGHT INTO BOYSENS STREET DROP OFF AND LOAD, TURN RIGHT INTO SAUER STREET DROP OFF, TURN RIGHT INTO BREE STREET DROP OFF AND L0AD,

RETURN ROUTE: FROM BREE AND JOUBERT STREET TAXI RANK, TURN RIGHT INTO JEPPE STREE, TURN LEFT INTO SIMMONDS STREET, PROCEED STRAIGHT AND JOIN BOYSENS STREET, TURN LEFT INTO R556, TURN RIGHT INTO K146, TURN RIGHT INTO K91, AND RETURN BACK SAME ROUTE TO PALMRIDGE TEMPORARY ALLOCATED TAXI RANK.

- 7.1.1.5. THOKOZA TEMPORARY ALLOCATED TAXI RANK (Origin), CORNER GARFIELD, POTGIETER STREET & SWARTKOPPIES/ALRODE SNACK BAR TEMPORARY ALLOCATED TAXI RANK(ALROD -GPEMMGATA0715(1001LN1000AE00051988)FROM THOKOZA TEMPORARY ALLOCATED TAXI RANK LOAD, TURN LEFT INTO KHUMALO STREET, PROCEED STRAIGHT INTO BOSWORTH STREERT, TURN LEFT INTO POT GIETER STREET DROP OFF AND LOAD, PROCEED STRAIGHT AND TURN RIGHT INTO DAN JACOBS STREET DROP OFF AND LOAD, TURN LEFT INTO CHRIS STREET OR ARNOLD STREET DROP OFF AND LOAD, TURN LEFT INTO GARFIELD STREET DROP OFF AND LOAD, TURN LEFT INTO SWARTKOPPIES STREET, TURN LEFT INTO POTGIEER STREET DROP OFF AND LOAD AND RETURN BACK SAME ROUTE TO THOKOZA TEMPORARY ALLOCATED TAXI RANK.
- 7.1.1.6. THOKOZA TEMPORARY ALLOCATED TAXI RANK (Origin), J.G. STRYDOM STREET & POTGIETER STREET (MAYBERRY PARK) (Destination) - GPEMMGATA0716(1001LN1205BZ00051989)FROM THOKOZA TEMPORARY ALLOCATED TAXI RANK, TURN LEFT INTO KHUMALO STREET, PROCEED STRAIGHT AND JOIN POTGIETER ROAD DROP OFF AND LOAD, TURN LEFT INTO BENTONITE STREET DROP OFF AND LOAD, TURN LEFT INTO FLAMINK STREET DROP OFF AND LOAD, PROCEED STRAIGHT AND TURN RIGHT INTO DELPHINIUM STREET DROP OFF AND, LOAD, TURN RIGHT INTO J.G. STRYDOM STREET DROP OFF AND LOAD AND RETURN BACK SAME ROUTE TO THOKOZA TEMPORARY ALLOCATED TAXI RANK.
- 7.1.1.7. THOKOZA TEMPORARY ALLOCATED TAXI RANK (Origin), KRITZINGER STREET(VERWOERD PARK) (Destination) -GPEMMGATA0713(1001LN1000AS00051986)FROM THOKOZA TEMPORARY ALLOCATED TAXI RANK LOAD, TURN LEFT INTO KHUMALO STREET, PROCEE3D STRAIGHT INTO BOSWORTH STREET, TURN LEFT INTO VEREENIGING ROAD, PROCEED STRAIGHT AND TURN LEFT INTO HEIDELBURG ROAD, TURN RIGHT INTOI VOORTREKEER STREET, PROCEED STRAIGHT INTO RING ROAD EAST, TURN RIGHT INTO PADSTOW DROP OFF ALONG THE ROAD, TURN RIGHT INTO 2ND AVENUE STREET DROP OFF, PROCEED STRAIGHT INTO KRITZINGER STREET DROP OFF AND LOAD AND RETURN BACK SAME ROUTE TO THOKOZA TEMPORARY ALLOCATED TAXI RANK.
- 7.1.1.8. PALMRIDGE TEMPORARY ALLOCATED TAXI RANK (Origin), VAN RIEBEECK TAXI RANK(ALBERTON) (Destination) - GPEMMGATA0714(10009X1000AR00051987)FROM PALMRIDGE TEMPORARY ALLOCATED TAXI RANK LOAD, TURN RIGHT INTO CELTIS ROAD, TURN RIGHT INTO TEEBOS LANE ROAD, TURN RIGHT INTO K91, TURN LEFT INTO K46, PROCEED STRAIGHT AND TURN RIGHT INTO KLIPRIVIER, TURN LEFT INTO VEREENIGING ROAD, TURN LEFT INTO HEIDELBURG ROAD, TURN RIGHT INTO VOORTREKER ROAD DROP OFF AND LOAD, TURN LEFT INTO PENZANCE STREET, TURN RIGHT INTO CLINTON ROAD, TURN RIGHT INTO REDRUTH STREET, DROP OFF AND LOAD, PROCEED STRAIGHT INTO 7TH AVENUE DROP OFF AND LOAD, TURN RIGHT INTO HENDRICK POTGIETER STREET DROP OF AND LOAD, TURN LEFT INTO VAN RIBEECK TAXI RANK DROP OFF AND LOAD AND RETURN BACK SAME ROUTE TO PALMRIDGE TEMPORARY ALLOCATED TAXI RANK.
- 7.1.1.9. PHOLA PARK TAXI RANK(THOKOZA) (Origin), FARADAY TAXI RANK (Destination) -GPEMMGATA0711(10009Z1001JV00051982)FROM PHOLA PARK TAXI RANK LOAD, TURN RIGHT INO YENDE3 STREET, TURN RIGHT INTO K146, PROCEED STRAIGHT AND JOIN R59, PROCEED STRAIGHT AND JOIN N3/N12, PROCEED STRAIGHT INTO SOUTH RAND ROAD, TURN LEFT INTO HEIDELBURG ROAD, PROCEED STRAIGHT AND JOIN JOE SLOVO DRIVE, TURN LEFT INTO END STREET, TURN LEFT INTO WEMMER JUBILLE STREET, TURN LEFT INTO ELOFF STREET, PROCEED STRAIGHT AND TURN LEFT INTO FARADAY TAXI RANK DROP OFF AND LOAD AND RETURN BACK SAME ROUTE TO THOKOZA TEMPORARY ALLOCATED TAXI RANK.
- 7.1.1.1 THOKOZA TEMPORARY ALLOCATED TAXI RANK (Origin), ORANGE FARM TAXI RANK (Destination) -GPEMMGATA0712(1001LN1001BP10051984)FROM THOKOZA TEMPORARY ALLOCATED TAXI RANK LOAD, TURN LEFT INTO KHUMALO STREET, PROCEED STRAIGHT INTO BOSWORTH, TURN LEFT INTO POTGIETER STREET DROP OFF AND LOAD, PROCEED STRAIGHT AND TURN LEFT INTO SWARTKOPPIES ROAD DROP OFF AND LOAD, PROCEED STRAIGHT AND TURN RIGHT INTO R550 VEREENIGING ROAD TURN RIGHT INTO R553 VANDERBIJL ROAD, PROCEED STRAIGHT AND TURN LEFT INTO LINK ROAD, TURN LEFT INTO ORANGE FARM TAXI RANK DROP OFF AND LOAD AND RETURN BACK SAME ROUTE TO THOKOZA TEMPORARY ALLOCATED TAXI RANK.

- 7.1.1.1 ALBERTON TAXI RANK (Origin), Jane Furse Taxi rank(Ngwaritsi) (Destination) -
- GPEMMGATA0707(1000AS5000ZM10051977)FROM ALBERTON ROYAL YORK TAXI RANK LOAD TURN LEFT INTO RING ROAD, TURN RIGHT INTO VOORTREKKER STREET, TURN LEFT INTO N12 WITBANK FREEWAY OFF RAMP INTO R21 PASS JOHANNESBURG INTERNATIONAL AIRPORT, OFF RAMP INTO R21, OFF RAMP AND TURN RIGHT INTO R25, PASS BAPSFONTEIN DROP OFF AND LOAD, WELBEKEND DROP OFF AND LOAD, BRONKHORSPRUIT DROP OFF AND LOAD, PROCEED STRAIGHT INTO VERENA DROP OFF AND LOAD, PROCEED STRAIGHT INTO DINELTON DROP OFF AND LOAD, TURN RIGHT INTO VAN RIEBEECK STREET, AT GROBLESDAL DROP OFF AND LOAD, JOIN STOFBURG ROAD TURN LEFT INTO MOTETEMA ROAD ALONG THE ROUTE DROP OFF AND LOAD, AT TAFELKOP DROP OFF AND LOAD, LUKAU DROP OFF AND LOAD, AT MONSTERLOS DROP OFF AND LOAD, TURN LEFT INTO VLEISBOOM ROAD ALONG THE ROUTE DROP OFF AND LOAD, TURN LEFT INTO VLEISBOOM ROAD ALONG THE ROUTE DROP OFF AND LOAD, AT NEBO DROP OFF AND LOAD, GLENCOWIE DROP OFF AND LOAD, TURN RIGHT INTO JANEFURSE TAXI RANK DROP OFF AND LOAD AND RETURN BACK THE SAME ROUTE TO ALBERTON ROYAL YORK TAXI RANK.
- 7.1.1.1 THOKOZA TEMPORARY ALLOCATED TAXI RANK NEXT TO COUNCIL ADMINSTRARTION OFFICES (Origin), BARAGWANATH HOSPITAL MAIN TAXI RANK (Destination) - GPEMMGATA0708(1001LN1001GE10051979)FROM THOKOZA TEMPORARY ALLOCATED TAXI RANK NEXT TO COUNCIL ADMINISTRATION OFFICES LOAD TURN LEFT INTO KHUMALO STREET PROCEED STRAIGHT AND JOIN BOSWORTH STREET LOAD, TURN LEFT INTO POTGIETER STREET LOAD, TURN LEFT INTO SWARTKOPPIES ROAD, PROCEED AND TURN RIGHT INTO R59, PROCEED STRAIGHT AND TURN LEFT INTO N12, PROCEED STRAIGHT INTO KLIPRIVIER ROAD DROP OFF AND LOAD, JOIN XAVIER STREET, TURN RIGHT INTO RIFLE RANGE ROAD(ROBERT SAM ) DROP OFF AND LOAD, PROCEED STRAIGHT INTO MANSONCO DROP OFF AND LOAD TURN LEFT AND RIGHT INTO SABAX ROADT TURN RIGHT DROP OFF AND LOAD TURN LEFT INTO AERODROME ROAD DROP OFF AND LOAD, TURN RIGHT INTO SOUTH GATE MALL DROP OFF AND LOAD, TURN LEFT INTO POTCHEFSTROOM ROAD DROP OFF AND LOAD,PROCEED INTO BARAGWANATH HOSPITAL TAXI RANK
- 7.1.1.1 ALBERTON TAXI RANK (Origin), VOSLOORUS TRANSFER TAXI RANK (Destination) -GPEMMGATA0705(1000AS1001OA00051975)FROM ALBERTON TAXI RANK LOAD, TURN LEFT INTO PADSTOW STREET, TURN LEFT INTO VOORTREKKER STREET, TURN RIGHT INTO RING ROAD EAST, PROCEED STRAIGHT INTO HEIDELBERG ROAD, TURN LEFT INTO N3, OFF RAMP TO LEONDALE ROAD, TURN RIGHT INTO MOAGI ROAD, TURN LEFT INTO NOMBHELA STREET, TURN RIGHT INTO THEKWANE STREET, TURN LEFT INTO RED SQUARE STREET, TURN RIGHT INTO NOMBHELA STREET, PROCEED STRAIGHT TO GOLD SPOT TAXI RANK DROP OFF AND LOAD, PROCEED STRAIGHT INTO SAM SEKOATI AVENUE, TURN; LEFT INTO SITHOHIMELA STREET, TURN LEFT INTO UMKHOMISO STREET, TURN LEFT INTO MAHOODISA STREET, TURN RIGHT INTO MNGANU ROAD, TURN RIGHT INTO MBANDE STREET, PROCEED STRAIGHT INTO KHOZA ROAD, TURN LEFT INTO ROBOTS, PROCEED STRAIGHT TO JOIN M.C. BOTHA DRIVE, PROCEED STRAIGHT INTO BARRY MARAIS ROAD, TURN LEFT INTO M3, TURN LEFT INTO R554, TURN LEFT INTO M61 SOUTH VEREENIGING ROAD, TURN RIGHT INTO TO DAN JACOBS STREET, TURN RIGHT INTO BOSWORTH STREET, TURN RIGHT INTO POTGIETER STREET, TURN RIGHT IN TO SWARTKPOPPIES ROAD, PROCEED STRAIGHT INTO VOORTTREKKER STREET, TURN INTO RING ROAD WEST, KRITZINGER ROAD TURN TO BLOUTULP ROAD, TURN LEFT INTO JACOBA STREET, TURN RIGHT INTO PRINSLOO STREET, TURN LEFT INTO PIETER UYS, TURN RIGHT INTO HENDRICK POTGIETER STREET, TURN LEFT INTO SEVENTH AVENUE, PROCEED STRAIGHT INTO REDRUTH ROAD, TURN LEFT INTO CLINTON ROAD, TURN LEFT INTO HELSTON ROAD, BACK TO VOORTREKKER STREET.
- 7.1.1.1 THOKOZA TEMPORARY ALLOCATED TAXI RANK NEXT TO COUNCIL ADMINSTRARTION OFFICES (Origin), RANDHART(CORNER JACQUELINE STREET AND FORE STREET) PENZACE STREET (Destination) -GPEMMGATA0706(1001LN1354CD00051976)FROM THOKOZA TEMPORARY ALLOCATED TAXI RANK NEXT TO COUNCIL ADMINISTRATION OFFICES LOAD PROCEED STRAIGHT INTO KHUMALO STREET PROCEED AND JOIN BOSWORTH STREET, TURN LEFT INTO POTGIETER STREET, TURN RIGHT INTO SWARTKOPPPIES ROAD, TURN LEFT INTO JACQUELINE STREET DROP OFF AND LOAD ALONG THE ROUTE, PROCEED STRAIGHT AND TURN RIGHT INTO GENERAL ALBERT STREET DROP OFF AND LOAD ALONG THE ROUTE, TURN RIGHT INTO FORE STREET DROP OFF AND LOAD AND RETURN BACK SAME ROUTE TO THOKOZA TEMPORARY ALLOCATED TAXI RANK NEXT TO CONCIL ADMINISTRATION OFFICES.
- 7.1.1.1 THOKOZA TEMPORARY ALLOCATED TAXI RANK NEXT TO COUNCIL ADMINSTRARTION OFFICES (Origin), RESIDENSIA TEMPORARY ALLOCATED TAXI RANK(SHELL GARAGE) (Destination) -GPEMMGATA0703(1001LN1001JK10051973)FROM THOKOZA TEMPORARY ALLOCATED TAXI RANK NEXT TO COUNCIL ADMINISTRATION OFFICES LOAD, PROCEED STRAIGHT INTO KHUMALO STREET, PROCEED AND TURN RIGHT INTO POTGIETER STREET, TURN RIGHT INTO OLD VEREENIGING ROAD, PROCEED STRAIGHT AND TURN RIGHT INTO KLIPRIVIER ROAD DROP OFF NEXT TO NAMPAK INDUSTRIAL AREA, PROCEED STRAIGHT ON KLIPRIVIER ROAD, PROCEED AND JOIN M61 PROCEED STRAIGHT AND JOIN SPRINGBOK ROAD TURN RIGHT INTO R551 (DE DEUR) DROP OFF PROCEED AND TURN RIGHT INTO R82 JOHANNESBURG ROAD, TURN LEFT INTO R551 PROCEED AND TURN LEFT INTO SEBE STREET PROCEED STRAIGHT INTO RESIDENSIA TEMPORARY ALLOCATED TAXI RANK (SHELL GARAGE) DROP OFF AND LOAD, RETURN

- 7.1.1.1 THOKOZA TEMPORARY ALLOCATED TAXI RANK (Origin), ZONKIZIZWE TAXI RANK (Destination) -GPEMMGATA0704(1001LN1000A200051974)FROM THOKOZA TEMPORARY ALLOCATED TAXI RANK NEXT TO COUNCIL ADMINISTRATION OFFICES LOAD, PROCEED STRAIGHT INTO KHUMALO STREET PROCEED AND JOIN BOSWORTH STREET, TURN RIGHT INTO POTGIETER STREET, TURN RIGHT INTO OLD VEREENIGING ROAD, PROCEED STRAIGHT AND TURN LEFT INTO HEIDELBERG ROAD DROP OFF AND LOAD, TURN LEFT INTO ZONKIZIZWE TAXI RANK DROP OFF AND LOAD AND RETURN BACK SAME ROUTE TO THOKOZA TEMPORARY ALLOCATED TAXI RANK NEXT TO COUNCIL ADMINISTRATION OFFICES.
- 7.1.1.1 THOKOZA TEMPORARY ALLOCATED TAXI RANK (Origin), BRAKENHURST TEMPORARY ALLOCATED TAXI RANK (Destination) GPEMMGATA0723A1(1001P01001P700051995)FROM THOKOZA TEMPORARY ALLOCATED TAXI RANK LOAD, TURN LEFT INTO KHUMALO STREET, TURN RIGHT INTO YENDE STREET, TURN RIGHT INTO K146 TURN LEFT INTO R556, TURN RIGHT INTO J.G.STRYDOM STREET DROP OFF AND LOAD, TURN LEFT INTO HENNIE ALBERT DROP OFF AND LOAD, TURN RIGHT INTO RAE FRANKEL STREET DROP OFF AND LOAD, PROCEED STRAIGHT AND JOIN PRINCE ALBERT DROP OFF AND LOAD, TURN LEFT INTO VERMOOTEN STREET DROP OFF AND LOAD, TURN RIGHT INTO ABEL MOLLER STREET DROP OFF AND LOAD, PROCEED STRAIGHT AND TURN RIGHT INTO ABEL MOLLER STREET DROP OFF AND LOAD, PROCEED STRAIGHT AND TURN RIGHT INTO DELPHINIUM STREET DROP OFF AND LOAD, PROCEED STRAIGHT AND TURN RIGHT INTO ABEL MOLLER STREET DROP OFF AND LOAD, ROCEED STRAIGHT AND TURN RIGHT INTO RAE FRANKEL STREET DROP OFF AND LOAD, AND RETURN BACK SAME ROUTE TO THOKOZA TEMPORARY ALLOCATED TAXI RANK.
- 7.1.1.1 THOKOZA TEMPORARY ALLOCATED TAXI RANK NEXT TO COUNCIL ADMINSTRARTION OFFICES (Origin), ALBERTON DU PLESSIS TAXI RANK (Destination) - GPEMMGATA0701A4(1001LN1000AS00051971)FROM THOKOZA TEMPORARY ALLOCATED TAXI RANK NEXT TO COUNCIL ADMNINISTRATION OFFICES LOAD,PROCEED STRAIGHT INTO KHUMALO STREET, PROCEED STRAIGHT INTO BOSWORTH STREET OR TURN LEFT INTO PORTGIETER STREET PROCEED STRAIGHT AND TURN LEFT INTO OLD VEREENIGING ROAD, TURN LEFT INTO HEIDELBURG ROAD ALONG THE ROAD DROP OFF AND LOAD PROCEED STRAIGHT AND TURN RIGHT INTO VOORTREKKER ROAD DROP OFF AND LOAD, PROCEED AND TURN LEFT INTO DU PLESSIS STREET DROP OFF AND PROCEED STRAIGHT AND TURN RIGHT INTO VOORTREKKER ROAD DROP OFF AND LOAD, PROCEED AND SIN RANK DROP OFF AND LOAD,RETURN BACK SAME ROUTE UNTIL VOORTREKKER ROAD PROCEED AND JOIN SWARTKOPPIES ROAD,TURN LEFT INTO POTGIETER ROAD AND TURN RIGHT INTO KHUMALO STREET DROP OFF AND LOAD AND TURN LEFT INTO NKAKHI STREET DROP OFF AND LOAD, TURN RIGHT INTO YENDE STREET DROP OFF AND LOAD AND RETURN BACK TO THOKOZA TEMPORARY ALLOCATED TAXI RANK NEXT TO COUNCIL ADMINISTRATION OFFICES DROP OFF AND LOAD.
- 7.1.1.1 THOKOZA TEMPORARY ALLOCATED TAXI RANK NEXT TO COUNCIL ADMINSTRARTION OFFICES (Origin), VEREENIGING TAXIDO JUCTION TAXI RANK (Destination) - GPEMMGATA0702(1001LN1001I310051972)FROM TEMPORARY ALLOCATED TAXI RANK NEXT TO COUNCIL ADMINSTRATION OFFICES LOAD, PROCEED STRAIGHT INTO KHUMALO STREET, PROCEED AND TURN RIGHT INTO POTGIETER STREET, TURN RIGHT INTO OLD VEREENIGING ROAD, PROCEED AND TURN RIGHT INTO POTGIETER STREET, TURN RIGHT INTO OLD VEREENIGING ROAD, PROCEED AND TURN LEFT INTO R59 PROCEED STRAIGHT AND OFF RAMP INTO VOORTREKKER STREET DROP OFF, TURN LEFT UNION STREET DROP OFF, TURN LEFT INTO BEACONSFIELD STREET DROP OFF, PROCEED STRAIGHT INTO VEREENIGING TAXIDO JUNCTION TAXI RANK DROP OFF AND LOAD. RETURN ROUTE: PROCEED STRAIGHT INTO SENATOR MARKS STREET, TURN RIGHT INTO VOORTREKKER

RETURN ROUTE: PROCEED STRAIGHT INTO SENATOR MARKS STREET, TURN RIGHT INTO VOORTREKKER STREET ON RAMP INTO R59 RETURN BACK THE SAME ROUTE AND DROP OFF ALONG THE ROUTE THOKOZA TEMPORARY ALLOCATED TAXI RANK NEXT TO COUNCIL ADMINSTRATION OFFICES.

- 7.1.1.2 THOKOZA TEMPORARY ALLOCATED TAXI RANK NEXT TO COUNCIL ADMINSTRARTION OFFICES (Origin). ALBERTON NORTH TAXI RANK (Destination) - GPEMMGATA0701A2(1000AG1000AS00051969)FROM THOKOZA TEMPORARY ALLOCATED TAXI RANK NEXT TO COUNCIL ADMINSTRATION OFFICES LOAD, PROCEED STRAIGHT INTO KHUMALO STREET, PROCEED STRAIGHT INTO BOSWORTH STREET OR TURN LEFT INTO PORTGIETER STREET PROCEED STRAIGHT AND TURN LEFT INTO OLD VEREENIGING ROAD AND TURN LEFT INTO HEIDELBURG ROAD ALONG THE ROAD DROP OFF AND LOAD PROCEED STRAIGHT AND TURN RIGHT INTO VOORTREKKER ROAD DROP OFF AND LOAD, PROCEED STRAIGHT AND JOIN HEILSTON STREET, AND TURN RIGHT INTO RING ROAD WEST ROAD TURN RIGHT INTO CLINTON ROAD DROP OFF AND LOAD, TURN RIGHT INTO RED RUTH STREET DROP OFF AND LOAD, PROCEED STRAIGHT AND JOIN SEVENTH AVENUE TURN RIGHT INTO HENDRIK POTGIETER STREET, TURN LEFT INTO PIETER UYS AVENUE, TURN LEFT INTO RADIO ROAD AND TURN RIGHT INTO FIRST AVENUE AND TURN RIGHT INTO ALBERTON STATION ROAD DROP OFF AND LOAD AND RETURN TO ALBERTON NORTH TAXI RANK DROP OFF AND LOAD AND RETURN BACK SAME ROUTE TO THOKOZA TEMPORARY ALLOCATED TAXI RANK NEXT TO COUNCIL ADMINISTRATION OFFICES DROP OFF AND LOAD.PROCEED STRAIGHT INTO KHUMALO STREET DROP OFF AND LOAD AND TURN LEFT INTO NKAKHI STREET DROP OFF AND LOAD, TURN RIGHT INTO YENDE STREET DROP OFF AND LOAD AND RETURN BACK TO THOKOZA TEMPORARY ALLOCATED TAXI RANK NEXT TO COUNCIL ADMINSTRATION OFFICES DROP OFF AND LOAD.
- 7.1.1.2 THOKOZA TEMPORARY ALLOCATED TAXI RANK NEXT TO COUNCIL ADMINSTRARTION OFFICES (Origin), ALBERTON NORTH TAXI RANK (Destination) - GPEMMGATA0701A3(1001LN1000AS00051970)FROM THOKOZA TEMPORARY ALLOCATED TAXI RANK NEXT TO COUNCIL ADMINSTRATION OFFICES LOAD, PROCEED

STRAIGHT INTO KHUMALO STREET TURN LEFT INTO POTGIETER STREET, PROCEED STRAIGHT AND TURN RIGHT INTO SWARTKOPPIES ROAD ALONG THE ROUTE DROP OFF AND LOAD,PROCEED AND JOIN VOORTREKKER ROAD DROP OFF AND LOAD, PROCEED STRAIGHT AND JOIN HEILSTON STREET, AND TURN RIGHT INTO RING ROAD WEST ROAD,TURN RIGHT INTO CLINTON ROAD DROP OFF AND LOAD, TURN RIGHT INTO RED RUTH STREET DROP OFF AND LOAD, PROCEED STRAIGHT AND JOIN SEVENTH AVENUE TURN RIGHT INTO HENDRIK POTGIETER STREET, TURN LEFT INTO PIETER UYS AVENUE,TURN LEFT INTO RADIO ROAD ANDTURN RIGHT INTO FIRST AVENUE AND TURN RIGHT INTO ALBERTON STATION ROAD DROP OFF AND LOAD AND RETURN TO ALBERTON NORTH TAXI RANK NEXT TO COUNCIL ADMINISTRATION OFFICES DROP OFF AND LOAD, PROCEED STRAIGHT INTO YENDE STREET DROP OFF AND LOAD AND TURN LEFT INTO NKAKHI STREET DROP OFF AND LOAD, TURN RIGHT INTO KHUMALO STREET DROP OFF AND LOAD AND TURN LEFT INTO NKAKHI STREET DROP OFF AND LOAD, TURN RIGHT INTO YENDE STREET DROP OFF AND LOAD AND TURN LEFT INTO NKAKHI STREET DROP OFF AND LOAD, TURN RIGHT INTO YENDE STREET DROP OFF AND LOAD AND TURN LEFT INTO NKAKHI STREET DROP OFF AND LOAD, TURN RIGHT INTO YENDE STREET DROP OFF AND LOAD AND TURN LEFT INTO NKAKHI STREET DROP OFF AND LOAD.

- 7.1.1.2 THOKOZA TEMPORARY ALLOCATED TAXI RANK NEXT TO COUNCIL ADMINSTRARTION OFFICES (Origin), ALBERTON PADSTOW TAXI RANK (Destination) - GPEMMGATA0701(1001LN1000AR00051967)FROM THOKOZA TEMPORARY ALLOCATED TAXI RANK NEXT TO COUNCIL ADMNINSTRATION OFFICES LOAD, PROCEED STRAIGHT INTO KHUMULO STREET, PROCEED STRAIGHT INTO BOSWORTH STREET OR TURN LEFT INTO PORTGIETER STREET PROCEED STRAIGHT AND TURN LEFT INTO OLD VEREENIGING ROAD AND TURN LEFT INTO HEIDELBURG ROAD ALONG THE ROAD DROP OFF AND LOAD PROCEED STRAIGHT AND TURN RIGHT INTO VOORTREKKER ROAD DROP OFF AND LOAD, TURN RIGHT INTO PADSTOW STREET,PROCEED STRAIGHT INTO PADSTOW TAXI RANK DROP OFF AND LOAD,AND RETURN BACK SAME ROUTE OR JOIN VOORTREKKER ROAD PROCEED AND JOIN SWARTKOPPIES ROAD,TURN LEFT INTO POTGIETER ROAD AND TURN RIGHT INTO KHUMALO STREET DROP OFF AND LOAD AND TURN LEFT INTO NKAKHI STREET DROP OFF AND LOAD, TURN RIGHT INTO YENDE STREET DROP OFF AND LOAD AND RETURN BACK TO THOKOZA TEMPORARY ALLOCATED TAXI RANK NEXT TO COUNCIL ADMINSTRATION OFFICES DROP OFF AND LOAD.AND RETURN BACK SAME ROUTE TO THOKOZA TEMPORARY ALLOCATED TAXI RANK NEXT TO COUNCIL ADMINISTRATION OFFICES.
- 7.1.1.2 THOKOZA TEMPORARY ALLOCATED TAXI RANK NEXT TO COUNCIL ADMINSTRARTION OFFICES (Origin), ALBERTON DU PLESSIS TAXI RANK (Destination) - GPEMMGATA0701A1(1001LN1000AS00051968)FROM THOKOZA TEMPORARY ALLOCATED TAXI RANK NEXT TO COUNCIL ADMNINSTRATION OFFICES LOAD,PROCEED STRAIGHT INTO KHUMALO STREET, PROCEED STRAIGHT INTO BOSWORTH STREET OR TURN LEFT INTO PORTGIETER STREET PROCEED STRAIGHT AND TURN LEFT INTO OLD VEREENIGING ROAD AND TURN LEFT INTO HEIDELBURG ROAD ALONG THE ROAD DROP OFF AND LOAD PROCEED STRAIGHT AND TURN RIGHT INTO VOORTREKKER ROAD DROP OFF AND LOAD, PROCEED AND TURN LEFT INTO DU PLESSIS STREET DROP OFF AND PROCEED STRAIGHT AND TURN RIGHT INTO DU PLESSIS TAXI RANK DROP OFF AND LOAD,AND RETURN BACK SAME ROUTE TO THOKOZA TEMPORARY ALLOCATED TAXI RANK NEXT TO COUNCIL ADMINSTRATION OFFICES.
- 7.1.1.2 THOKOZA TEMPORARY ALLOCATED TAXI RANK (Origin), DIMAPAINT TAXI RANK (Destination) -GPEMM(GATA)0717(1001P01001P600119764)FROM THOKOZA TEMPORARY ALLOCATED TAXI RANK LOAD, PROCEED STRAIGHT INTO BOSWORTH STREET DROP OFF AND LOAD, TURN RIGHT INTO DAN JACOBS STREET DROP OFF AND LOAD, TURN LEFT INTO OLD VEREENIGING ROAD DROP OFF AND LOAD, TURN LEFT INTO COMBRINK STREET DROP OFF AND LOAD, TURN LEFT INTO GARFIELD STREET DROP OFF AND LOAD AND RETURN BACK SAME ROUTE TO THOKOZA TEMPORARY ALLOCATED TAXI RANK.

1) AOGPGP0125537 2) K SIZANI 7205205923087 0	3) 5185 UMVUMVU STREET, BIRCHACRES EXT 3, KEMPTON PARK, 1628 KEMPTON PARK TAXI ASSOCIATION	
<ol> <li>4) not available New OL</li> <li>6)</li> </ol>	5) 1 x 15 (Seating) Gazette Number: EKU - New App 31 (10 Sep 2018)	

7.1.) Proposed List of Routes

7.1.1.) Minibus taxi-type service

7.1.1.1. KEMPTON PARK HOLDING AREA TEMPORARY ALLOCATED TAXI RANK (Origin), POMONA CORNER HIGH STREET AND THOMAS STREET TEMPORARY ALLOCATED TAXI RANK (Destination) -GPEMMKPTA1410(1001TJ1001TR00054650)FROM KEMPTON PARK HOLDING TEMPORARY ALLOCATED TAXI RANK LOAD TURN RIGHT INTO PRETORIA ROAD TURN LEFT INTO PARK STREET TURN RUGHT LANGENHOVEN STREET TURN LEFT INTO ALBATROS PROCEED STRAIGHT TO POMONA ROAD DROP OFF AND LOAD PROCEED STRAIGHT TO 3RD AVENUE PROCEED STRAIGHT TO ELM ROAD TURN RIGHT INTO GLEN GORIE STREET PROCEED TO BENONI TURN RIGHT INTO QUEENSBERY STREET DROP OFF AND LOAD,

PROCEED AND TURN LEFT AT THOMAS DROP OFF AND LOAD TURN RIGHT OR LEFT INTO HIGH ROAD DROP OFF AND LOAD PROCEED ON LEFT ON HIGH ROAD TURN RIGHT INTO GREAT NORTH TURN LEFT INTO POMONA ROAD TO JOIN ALBATROS TURN RIGHT CIPRESS STREET AND TURN LEFT TO JOIN PARK STREET OR TURN RIGHT INTO GLADIATOR AND TURN LEFT TO JOIN PARK TURN RIGHT AT PRETORUIS STREET AND LEFT INTO KEMPTON PARK HOLDING AREA.

- 7.1.1.2. KEMPTON PARK HOLDING AREA TEMPORARY ALLOCATED TAXI RANK (Origin), DAVEYTON SQUARE TAXI RANK (Destination) - GPEMMKPTA1416(1001TJ1001TP00054651)FROM KEMPTON PARK HOLDING AREA TEMPORARY ALLOCATED TAXI RANK LOAD TURN RIGHT INTO PRETORIA ROAD TURN LEFT INTO PARKS ROAD (3 OPTIONS) GLADIATOR, CYPRESS AND LANGENHOVEN TURN RIGHT INTO ALBATROS PROCEED STRAIGHT INTO POMONA ROAD PROCEED TO 3RD AVENUE PROCEED STRAIGHT INTO ELM ROAD PROCEED STRAIGHT INTO BIRCH ROAD TURN LEFT INTO ZESFONTEIN ROAD TURN RIGHT INTO GELDENHUIS ROAD TURN RIGHT INTO KERK STREET TURN LEFT INTO LURIE STREET PROCEED STRAIGHT TO JOIN TURTON PROCEED STRAIGHT TO ESSELEN TURN RIGHT INTO EMBUSWENI TO JOIN DAVEYTON SQUARE TAXI RANK DROP OFF AND LOAD, AND RETURN BACK SAME ROUTE TO ISANDO/CROWN CORK TAXI RANK AT FOUNDARY ROAD.
- 7.1.1.3. ISANDO CROWN CORK TAXI RANK (Origin), KEMPTON PARK HOLDING AREA TEMPORARY ALLOCATED TAXI RANK (Destination) - GPEMMKPTA1417(1001TM1001TJ00054658)FROM KEMPTON PARK HOLDING AREA TEMPORARY ALLOCATED TAXI RANK LOAD, TURN LEFT INTO PRETORIA ROAD, PROCEED AND TURN RIGHT CENTRAL AVENUE, PROCEED AND JOIN VOORTREKKER ROAD, PROCEED AND TURN RIGHT INTO R21, PROCEED STRAIGHT AND JOIN R24, PROCEED AND JOIN N12, PROCEED AND JOIN BROADWAY ROAD DROP OFF, PROCEED AND JOIN KITCHENER AVENUE DROP OFF, PROCEED AND JOIN BEZEDUINHOUT ROAD DROP OFF, PROCEED AND JOIN COMMISSIONER STREET DROP OFF, AND TURN RIGHT INTO TROYE STREET DROP OFF, PROCEED AND JOIN TWIST STREET DROP OFF, TURN RIGHT INTO NOORD STREET DROP OFF, TURN RIGHT INTO JOHANNESBURG CORNER DE VILLIERS STREET AND CLAIM STREET TEMPORARY ALLOCATED TAXI RANK DROP OFF AND LOAD.

RETURN: FROM JOHANNESBURG CORNER DE VILLIERS STREET AND CLAIM STREET TEMPORARY ALLOCATED TAXI RANK, PROCEED AND INTO CLAIM STREET AND TURN LEFT INTO MARKET STREET,

RETURN BACK THE SAME ROUTE UNTIL R24, TURN LEFT INTO BARBARA ROAD, TURN BARBARA ZONE ROAD DROP OFF AND LOAD, PROCEED AND JOIN ANDRE GREYVENSTEIN STREET DROP OFF AND LOAD, TURN LEFT INTO YORK STREET DROP OFF AND LOAD PROCEED AND JOIN PRETORIA ROAD DROP OFF AND LOAD, TURN LEFT INTO KEMPTON PARK HOLDING AREA TEMPORARY ALLOCATED TAXI RANK.

7.1.1.4. KEMPTON PARK HOLDING AREA TEMPORARY ALLOCATED TAXI RANK (Origin), JOHANNESBURG CORNER DE VILLIERS STREET AND CLAIM STREET TEMPORARY ALLOCATED TAXI RANK (Destination) - GPEMMKPTA1404(1001TJ1001TS10054659)FROM KEMPTON PARK HOLDING AREA TEMPORARY ALLOCATED TAXI RANK LOAD, TURN LEFT INTO PRETORIA ROAD, PROCEED AND TURN RIGHT CENTRAL ROAD, PROCEED AND JOIN VOORTREKKER ROAD, PROCEED AND TURN RIGHT INTO R21, PROCEED AND JOIN N12, PROCEED AND JOIN BROADWAY ROAD DROP OFF, PROCEED AND JOIN KITCHENER AVENUE DROP OFF, PROCEED AND JOIN BEZEDUINHOUT ROAD DROP OFF, PROCEED AND JOIN KITCHENER AVENUE DROP OFF, PROCEED AND TURN RIGHT INTO TROYE STREET DROP OFF, PROCEED AND JOIN TWIST STREET DROP OFF, AND TURN RIGHT INTO NOORD STREET DROP OFF, TURN RIGHT INTO JOHANNESBURG CORNER DE VILLIERS STREET AND CLAIM STREET TEMPORARY ALLOCATED TAXI RANK DROP OFF AND LOAD.

IN RETURN: FROM JOHANNESBURG CORNER DE VILLIERS STREET AND CLAIM STREET TEMPORARY ALLOCATED TAXI RANK, PROCEED AND INTO CLAIM STREET AND TURN LEFT INTO MARKET STREET, RETURN BACK THE SAME ROUTE TO KEMPTON PARK HOLDING AREA TEMPORARY ALLOCATED TAXI RANK.

7.1.1.5. KEMPTON PARK HOLDING AREA TEMPORARY ALLOCATED TAXI RANK (Origin), JOHANNESBURG CORNER DE VILLIERS STREET AND CLAIM STREET TEMPORARY ALLOCATED TAXI RANK (Destination) -GPEMMKPTA1404A1(1001TJ1001TS10054656)FROM KEMPTON PARK HOLDING AREA TEMPORARY ALLOCATED TAXI RANK LOAD, TURN LEFT INTO PRETORIA ROAD, PROCEED AND TURN RIGHT CENTRAL AVENUE, PROCEED AND JOIN VOORTREKKER ROAD, PROCEED AND TURN RIGHT INTO R21, PROCEED STRAIGHT AND JOIN R24, PROCEED AND JOIN N12, PROCEED AND JOIN BROADWAY ROAD DROP OFF, PROCEED AND JOIN KITCHENER AVENUE DROP OFF, PROCEED AND JOIN BEZEDUINHOUT ROAD DROP OFF, PROCEED AND JOIN COMMISSIONER STREET DROP OFF, AND TURN RIGHT INTO TROYE STREET DROP OFF, PROCEED AND JOIN TWIST STREET DROP OFF, TURN RIGHT INTO NOORD STREET DROP OFF, TURN RIGHT INTO JOHANNESBURG CORNER DE VILLIERS STREET AND CLAIM STREET TEMPORARY ALLOCATED TAXI RANK DROP OFF AND LOAD.

RETURN: FROM JOHANNESBURG CORNER DE VILLIERS STREET AND CLAIM STREET TEMPORARY ALLOCATED TAXI RANK, PROCEED AND INTO CLAIM STREET AND TURN LEFT INTO MARKET STREET, RETURN BACK THE SAME ROUTE UNTIL R24, TURN LEFT INTO BARBARA ROAD, TURN BARBARA ZONE ROAD DROP OFF AND LOAD, PROCEED AND JOIN ANDRE GREYVENSTEIN STREET DROP OFF AND LOAD, TURN LEFT INTO YORK STREET DROP OFF AND LOAD PROCEED AND JOIN PRETORIA ROAD DROP OFF AND LOAD, TURN LEFT INTO KEMPTON PARK HOLDING AREA TEMPORARY ALLOCATED TAXI RANK.

- 7.1.1.6. KEMPTON PARK HOLDING AREA TEMPORARY ALLOCATED TAXI RANK (Origin), IMPALA TEMPORARY ALLOCATED TAXI RANK (Destination) - GPEMMKPTA1405(1001TJ1001TK00054657)FROM KEMPTON PARK HOLDING AREA TEMPORARY ALLOCATED TAXI RANK LOAD, TURN LEFT INTO PRETORIA ROAD, PROCEED AND TURN RIGHT CENTRAL AVENUE, PROCEED AND JOIN VOORTREKKER ROAD, PROCEED AND TURN LEFT TO JOIN R21, PROCEED STRAIGHT AND TURN LEFT AND TURN RIGHT INTO ATLAS ROAD DROP OFF AND LOAD,TURN RIGHT AND PROCEED STRAIGHT AND TURN RIGHT INTO BONAERO DRIVE, TURN RIGHT AND MAKE A U- TURN , DROP OFF AND LOAD AT SAFAIR FACTORY TURN RIGHT AT JMB HERTZOG PROCEED STRAIGHT AND JOIN TEMPEL HOF SOUTH AND TURN RIGHT INTO ALTLAS TURN RIGHT INTO DENEL AVIATION ,TURN RIGHT INTO ATLAS ROAD ,TURN LEFT INTO FINCH ROAD DROP OFF AND LOAD ,TURN RIGHT INTO REIER ROAD DROP OFF AND LOAD, PROCEED TO JOIN MERCURY STREET, TURN RIGHT INTO ATLAS ROAD,TURN RIGHT AND LOAD AT IMPALA TEMPORARY ALLOCATED TAXI RANK RETURN BACK TO JOIN PARK STREET OR TURN RIGHT INTO GREAT NORTH PROCEED STRAIGHT AND TURN LEFT TO JOIN PARK STREET OR TURN RIGHT INTO GLADIATOR AND TURN RIGHT CIPRESS STREET AND TURN LEFT TO JOIN PARK STREET OR TURN RIGHT INTO GLADIATOR AND TURN LEFT TO JOIN PARK TURN RIGHT AT PRETORUIS STREET AND LEFT INTO KEMPTON PARK HOLDING AREA TEMPORARY ALLOCATED.
- 7.1.1.7. KEMPTON PARK HOLDING AREA TEMPORARY ALLOCATED TAXI RANK (Origin), BOKSBURG DUNSWART TAXI RANK (Destination) - GPEMMKPTA1412(1001TJ1001TN00054654)FROM KEMPTON PARK HOLDING AREA TEMPORARY ALLOCATED TAXI RANK LOAD TURN LEFT INTO PRETORIA ROAD TURN RIGHT INTO CENTRAL AVENUE TO JOIN VOORTREKKER ROAD, JOIN R21 PROCEED STRAIGHT TO JOIN RIETFONTEIN DROP OFF AND LOAD AT EAST RAND MALL PROCEED STRAIGHT AND DROP OFF ALONG THE ROAD TURN LEFT INTO CARSON STREET TO JOIN MAIN REEF ROAD INTO THE DUNSWART TAXI RANK , RETURN ON R21 TURN LEFT INTO GRIFFITHS STREET DROP OFF TURN RIGHT INTO PRETORIA ROAD DROP OFF PROCEED TO YORK STREET PROCEED STRAIGHT TO PRETORIA ROAD TURN LEFT INTO A HOLDING AREA.
- 7.1.1.8. KEMPTON PARK HOLDING AREA TEMPORARY ALLOCATED TAXI RANK (Origin), BOKSBURG DUNSWART TAXI RANK (Destination) - GPEMMKPTA1412A1(1001TJ1001TN00054655)FROM KEMPTON PARK HOLDING AREA TEMPORARY ALLOCATED TAXI RANK LOAD TURN RIGHT INTO PRETORIA ROAD TURN LEFT INTO PARK STREET, TURN RIGHT INTO GLADIATOR STREET/ CYPRESS/ LANGENHOVEN STREET TURN RIGHT INTO ALBATROS STREET DROP OFF AND LOAD ALONG THE ROUTE PROCEED STRAIGHT AND TURN AND RIGHT INTO GREAT NORTH TURN RIGHT INTO ATLAS ROAD DROP OFF AND LOAD PROCEED STRAIGHT AND TURN LEFT AND RIGHT INTO MAIN REEF ROAD INTO DUNSWART DROP OFF AND LOAD.
- 7.1.1.9. KEMPTON PARK HOLDING AREA TEMPORARY ALLOCATED TAXI RANK (Origin), ALEXANDRA (WYNBERG) CORNER 4TH STREET AND NORTH STREET (Destination) - GPEMMKPTA1414(1001TJ1001TT10054652)FROM KEMPTON PARK HOLDING AREA TEMPORARY ALLOCATED TAXI RANK LOAD TURN RIGHT INTO PRETORIA TURN RIGHT INTO PLEIN ST6REET TURN RIGHT INTO ZUURFONTEIN ROAD LEFT INTO PARKLAND ROAD LEFT INTO MODDERFONTEIN PROCEED STRAIGHTDROP OFF AND LOAD RIGHT INTO WORDS WORTH PROCEED TO MAIN ROAD PROCEED STRAIGHT INTO CUNNING ROAD DROP OFF AND LOAD PROCEDE STRAIGHT TURN LEFT INTO WYNBERG/ LONDON ROAD PROCEED STRAIGHT TO ARKWRIGHT TURN RIGHT INTO 3RD STREET TURN L EFT DROP OFF AND LOAD AND TURN RIGHT INTO 4TH STREET PROCEED TO ALEXANDRA (WYNBERG) CORNER 4TH STREET AND NORTH STREET.

## ALTERNATIVE ROUTE:

FROM CUNNING ROAD PROCEED STRAIGHT TO 13TH AVENUE DROP OFFR AND LOAD TURN LEFT INTO ROOSEVELDT DROP OFF ALONG THE ROUTE, TURN RIGHT INTO 1ST AVENUE TURN LEFT INTO 2ND STREET TURN LEFT AND TURN RIGHT INTO 4TH STREET AT THE TAXI RANK DROP OFF AND LOAD RETURN SAME ROUTE.

- 7.1.1.1 KEMPTON PARK HOLDING AREA TEMPORARY ALLOCATED TAXI RANK (Origin), BRAKPAN TAXI RANK (Destination) GPEMMKPTA1413(1001TJ10010700054653)FROM KEMPTON PARK HOLDING AREA TEMPORARY ALLOCATED TAXI RANK LOAD TURN LEFT INTO PRETORIA ROAD ,TURN RIGHT INTO CENTRAL AVENUE JOIN VOORTREKKER STREET JOIN R21 PROCEED STRAIGHT TO JOIN N2 TURN LEFT INTO N12 PROCEED STRAIGHT TURN RIGHT INTO SNAKE ROAD,TURN LEFT INTO M46 ROAD PROCEED STRAIGHT DROP OFF AND LOAD ALONG THE ROUTE TURN LEFT INTO BRAKPAN ROAD PROCEED STRAIGHT TO STATION ROAD DROP OFF AND LOAD AT BRAKPAN TAXI RANK AND RETURN BACK SAME ROUTE.
- 7.1.1.1 KEMPTON PARK MAIN TAXI RANK (Origin), PHOMOLONG TAXI RANK (Destination) -GPEMMKPTA1406(1001N71001MS00054678)KEMPTON PARK MAIN TAXI RANK LOAD TURN LEFT INTO PRETORIA ROAD PROCEED STRAIGHT AND TURN RIGHT INTO C.R. SWART DRIVE, TO JOIN ZUURFONTEIN ROAD ALONG THE ROUTE DROP OFF AND LOAD PROCEED STRAIGHT TO ANDREW MAPHETO ALONG THE ROUTE DROP OFF AND LOAD ,TURN LEFT INTO S.M. SONGO ROAD DROP OFF AND LOAD ALONG THE ROUTE , TURN LEFT INTO MADUNA DRIVE , TURN RIGHT INTO EDWARD AVENUE TURN LEFT TO PHOMOLONG TAXI RANK RETURN BACK TURN RIGHT INOT EDWARD ROAD TURN RIGHT INTO MADUNA, TURN LEFT INTO S.M.SONGO ,TURN RIGHT INTO ANDREW MAPHETHO TO KEMPTON PARK MAIN TAXI RANK.
- 7.1.1.1 TEMBISA HOSPITAL TAXI RANK(MAIN LINE) (Origin), CROYDON TAXI RANK (Destination) -

GPEMMKPTA1418(1001SE1001TQ00054676)FROM TEMBISA HOSPITAL LOAD TURN RIGHT INTO SAMORA MARCHEL TURN RIGHT INTO REVEREND NAMANI (3 OPTIONS) MAINLINE, STRAIGHT LINE & RABASOTHO LINE TURN LEFT, OR RIGHT OR STRAIGHT INTO ANDREW MAPHETHO DRIVE PROCEED AND JOIN ZUURFONTEIN ROAD TO JOIN ISANDO ROAD TURN RIGHT INTO BRABAZON INTO CROYDON TAXI RANK DDROP OFF AND LOAD AND RETURN SAME ROUTE TO TEMBISA HOSPITAL TAXI RANK.

- 7.1.1.1 KEMPTON PARK HOLDING AREA TEMPORARY ALLOCATED TAXI RANK (Origin), GERMISTON MAIN TAXI RANK (Destination) GPEMMKPTA1407(1001TJ1001MM00054677)kempKEMPTON PARK HOLDING AREA TEMPORARY ALLOCATED TAXI RANK LOAD TURN RIGHT INTO PRETOTRIA ROAD PROCEED STRAIGHT TO JOIN YORK STREET PROCEED STRAIGHT TO JET PARK ROAD DROP OFF AND LOAD ALONG THE ROUTE TURN RIGHT INTO NORTH REEF, TURN LEFT INTO KRAFT STREET PROCEED STRAIGHT TURN LEFT TO ACACIA STREET PROCEED STRAIGHT TO HOMESTEAD STREET TURN RIGHT INTO MAIN REEF ROAD DROP OFF AND LOAD ALONG THE ROUTE TURN LOAD ALONG THE ROUTE TURN LEFT INTO STANLEY STREET DROP OFF AND LOAD ALONG THE ROUTE TURN RIGHT INTO KESWICK ROAD PROCEED STRAIGHT TO JOIN VICTORIA ROAD TURN LEFT INTO JACK STREET PROCEED STRAIGHT TO PARK, TURN RIGHT INTO RAILWAY STREET TURN LEFT INTO PLANTATION ROAD TURN RIGHT INTO THE GERMISTON MAIN TAXI RANK.
- 7.1.1.1 TEMBISA HOSPITAL TAXI RANK(MAIN LINE) (Origin), CROYDON TAXI RANK (Destination) -GPEMMKPTA1418A1(1001SE1001TQ00054674)FROM TEMBISA HOSPITAL LOAD TURN RIGHT INTO SAMORA MARCHEL TURN RIGHT INTO REVEREND NAMANI (3 OPTIONS) MAINLINE, STRAGHT LINE & RABASOTHO LINE TURN LEFT,OR TURN RIGHT OR PROCEED STRAIGHT INTO ANDREW MAPHETHO DRIVE PROCEED AND JOIN ZUURFONTEIN ROAD TO JOIN ISANDO ROAD TURN RIGHT INTO SERENA STREET DROP OFF AND LOAD ALONG THE ROUTE,TURN RIGHT INTO JACOB LOOTS PROCEED STRAIGHT INTO MAJOR MILLER, MAKE A U-TURN RETURN SAME ROUTE TILL TURN RIGHT INTO ISANDO ROAD TURN RIGHT INTO BRABAZON TO JOIN CROYDON TAXI RANK DROP OFF AND LOAD AND RETURN BACK SAME ROUTE TO TEMBISA HOSPITAL TAXI RANK.
- 7.1.1.1 TEMBISA HOSPITAL TAXI RANK(MAIN LINE) (Origin), ISANDO CROWN CORK TAXI RANK (Destination) -GPEMMKPTA1409(1001SE1001TM00054675)FROM TEMBISA HOSPITAL LOAD TURN RIGHT INTO SAMORA MARCHEL TURN RIGHT INTO REVEREND NAMANI (3 OPTIONS) MAINLINE, STRAIGHT LINE & RABASOTHO LINE TURN LEFT, OR RIGHT OR STRAIGHT INTO ANDREW MAPHETHO DRIVE PROCEED AND JOIN ZUURFONTEIN ROAD TO JOIN ISANDO ROAD TURN LEFT INTO BREWERY STREET TURN RIGHT INTO MONTEER STREET DROP OFF AND LOAD TURN RIGHT INTO FONDARY ROAD DROP OFF AND LOAD TO CROWNCORK ISANDO TAXI RANK AND RETURN BACK SAME ROUTE.
- 7.1.1.1 TEMBISA HOSPITAL TAXI RANK(MAIN LINE) (Origin), SPARTAN INDUSTRIAL AREA CORNER FITTER AND GREEN ROAD (Destination) - GPEMMKPTA1408(1001SE1001TL00054672)FROM TEMBISA HOSPITAL LOAD TURN RIGHT INTO SAMORA MARCHEL TURN RIGHT INTO REVEREND NAMANI (3 OPTIONS) MAINLINE, STRAGHT LINE & RABASOTHO LINE TURN LEFT AND RIGHT INTO ANDREW MAPHETHO DRIVE PROCEED AND JOIN ZUURFONTEIN ROAD TURN RIGHT INTO PLEIN STREET DROP OF AND LOAD TURN LEFT INTO LOVATO STREET TURN RIGHT INTO FOREMAN DROP OFF AND LOAD TURN LEFT INTO VUURSLAG STREET DROP OFF AND LOAD BACK INTO FOREMAN PROCEED UNTIL JOIN PLEIN ROAD DROP OFF AND LOAD TURN RIGHT INTO CHESTNUT STREET DROP OFF AND LOAD OR PROCEED TO NEWTON STREET DROP OFF AND LOAD OR TURN INTO KELVIN ROAD DROP OFF AND LOADS TO JOIN CORNER FITTER ROAD AND CHESTNUT DROP OFF AND LOAD.
- 7.1.1.1 TEMBISA HOSPITAL TAXI RANK(MAIN LINE) (Origin), ELANDSFONTEIN TEMPORARY ALLOCATED TAXI RANK (Destination) - GPEMMKPTA1415(1001SE1001TO00054673)FROM TEMBISA HOSPITAL LOAD TURN RIGHT INTO SAMORA MARCHEL TURN RIGHT INTO REVEREND NAMANI (3 OPTIONS) MAINLINE, STRAGHT LINE & RABASOTHO LINE TURN LEFT, OR RIGHT OR STRAIGHT INTO ANDREW MAPHETHO DRIVE PROCEED AND JOIN ZUURFONTEIN ROAD TO JOIN ISANDO ROAD PROCEED STRAIGHT DROP OFF AND LOAD TURN LEFT INTO DIESEL STREET TURN RIGHT INTO HATTINGH STREET PROCEED STRAIGHT INTO PROCEED STRAIGHT INTO CORNER KRAFT AND AMBER STREET ALONG THE ROUTE DROP OFF AND LOAD AND RETURN SAME ROUTE.
- 7.1.1.1 KEMPTON PARK MAIN TAXI RANK (Origin), TEMBISA HOSPITAL TAXI RANK(MAIN LINE) (Destination) -GPEMMKPTA1402(1001N71001SE00054670)FROM KEMPTON PARK MAIN TAXI RANK LOAD, TURN LEFT INTO PRETORIA ROAD PROCEED AND TURN LEFT INTO C.R SWART, PROCEED STRAIGHT AND JOIN ZUURFONTEIN ROAD ALONG THE ROUTE DROP OFF AND LOAD, PROCEED STRAIGHT AND JOIN ANDREW MAPHETHU DRIVE DROP OFF AND LOAD, PROCEED ON ANDREW MAPHETHU ALONG THE ROUTE PASS THE FOLLOWING PLACES: MTHAMBEKA, SANGWENI, THITENG, LEKANENG, MPHO, ISIVANA, ISIZIBA, ENDULWENI ALONG THE ROUTE DROP OFF AND LOAD, PROCEED AND TURN RIGHT INTO HLAHLANDLELA STREET DROP OFF, PROCEED AND TURN RIGHT INTO SAM MOLELE STREET DROP OFF, PROCEED AND TURN RIGHT INTO BRIAN MAZIBUKO DRIVE DROP OFF, PROCEED STRAIGHT UNTIL T-JUNCTION TURN RIGHT INTO REV RTJ NAMANE DRIVE DROP OFF AND LOAD, PROCEED TURN LEFT INTO RUTH FIRST STREET DROP OFF AND LOAD, PROCEED TURN RIGHT INTO ZEPH MOTHOPENG STREET DROP OFF AND LOAD, PROCEED AND JOIN GRIFFITHS MXENGE STREET DROP OFF AND LOAD, PROCEED AND TURN RIGHT INTO FLINT MAZIBUKO STREET DROP OFF AND LOAD, PROCEED INTO TEMBISA HOSPITAL TAXI RANK AT CORNER FLINT MAZIBUKO AND SAMORA MACHEL STREET DROP OFF AND LOAD. IN RETURN: FROM TEMBISA HOSPITAL TAXI RANK AT CORNER FLINT MAZIBUKO AND SAMORA MACHEL

STREET, TURN RIGHT INTO REV RTJ NAMANE AND RETURN BACK THE SAME ROUTE TO KEMPTON PARK MAIN TAXI RANK.

- 7.1.1.1 KEMPTON PARK MAIN TAXI RANK (Origin), MIDRAND MAIN TAXI RANK (Destination) -GPEMMKPTA1411(1001N71001KO10054671)FROM KEMPTON PARK MAIN TAXI RANK LOAWD TURN RIGHT INTO KRAAYENBRINK TURN LEFT INTO PRETORIA OLD TURN LEFT INTO C.R.SWART PROCEED STRAIGHT IN TO ZUURFONTEIN TURN LEFT INTO ALLANDALE ROAD TURN RIGHT INTO R101 TURN LEFT INTO SUTTIE ROAD PROCEED STRAGHT TO JOIN JAMES STREET TURN RIGHT INTO OLD PRETORIA ROAD DROP OFF AND LOAQD PROCEED STRAIGHT AND TURN RIGHT INTO SOUTH STREET AND TURN LEFT INTO MARKET STREET TO MIDRAND TAXI RANK RETURN BACK SAME ROUTE.
- 7.1.1.2 KEMPTON PARK MAIN TAXI RANK (Origin), TEMBISA HOSPITAL TAXI RANK(MAIN LINE) (Destination) -GPEMMKPTA1402A1(1001N71001SE00054660)FROM KEMPTON PARK MAIN TAXI RANK LOAD, INTO KRAAYENBRINK STREET, TURN LEFT INTO PRETORIA ROAD, PROCEED ALONG THE ROUTE DROP OFF AND LOAD, PROCEED STRAIGHT AND TURN LEFT INTO TEMBISA NEW ROAD ALONG THE ROUTE DROP OFF AND LOAD, PROCEED AND JOIN RUTH FIRST DROP OFF AND LOAD, TURN RIGHT INTO ZEPH MOTHOPENG ALONG THE ROUTE DROP OFF AND LOAD, PROCEED AND JOIN GRIFFITHS MXENGE STREET DROP OFF AND LOAD, PROCEED AND JOIN GRIFFITHS MXENGE STREET DROP OFF AND LOAD, PROCEED AND TURN RIGHT INTO FLINT MAZIBUKO STREET DROP OFF AND LOAD, PROCEED INTO TEMBISA HOSPITAL TAXI RANK AT CORNER FLINT MAZIBUKO STREET DROP OFF AND LOAD.

RETURN ROUTE : FROM TEMBISA HOSPITAL TAXI RANK AT CORNER FLINT MAZIBUKO AND SAMORA MACHEL STREET, JOIN SAMORA MACHEL, TURN RIGHT INTO REV RTJ NAMANE STREET ALONG THE ROUTE DROP OFF AND LOAD, RETURN BACK THE SAME ROUTE TO KEMPTON PARK MAIN TAXI RANK.

- 7.1.1.2 KEMPTON PARK MAIN TAXI RANK (Origin), RABIE RIDGE TAXI RANK (Destination) -GPEMMKPTA1401(1001N71001TI00054669)FROM KEMPTON PARK MAIN TAXI RANK LOAD, TURN LEFT INTO PRETORIA ROAD PROCEED AND TURN LEFT INTO C.R SWART, PROCEED STRAIGHT AND JOIN ZUURFONTEIN ROAD ALONG THE ROUTE DROP OFF AND LOAD, PROCEED STRAIGHT AND TURN LEFT INTO MODDERFONTEIN ROAD DROP OFF, PROCEED AND TURN RIGHT INTO RIETDUIKER ROAD DROP OFF, TURN LEFT KRAAI STREET DROP OFF, TURN LEFT INTO RABIE RIDGE TAXI RANK, DROP OFF AND LOAD RETURN BACK THE SAME ROUTE TO KEMPTON PARK MAIN TAXI RANK.
- 7.1.1.2 KEMPTON PARK HOLDING AREA TEMPORARY ALLOCATED TAXI RANK (Origin), Witbank (Witbank) (Destination) -GPEMMKPTA1410INP(1001TJ8203FF10178431)FROM KEMPTON PARK HOLDING AREA TURN RIGHT TO CENTRAL AVENUE TRAIGHT TO JOIN R21 AND PROCEED STRAIGHT TURN RIGHT TO JOIN M87 PROCEED STRAIGHT TO TURN RIGHT TO R50 TURN LEFT TO BAPSFONTEIN R25 PROCEED TO BRONKHORSPRUIT TURN RIGHT TO JOIN N4 HIGHWAY, PROCEED AND JOIN MAIN STREET, PROCEED STRAIGHT TO WITBANK TAXI RANK AND RETURN TO THE SAME ROUTE.
  B.FROM KEMPTON PARK HOLDING AREA TURN RIGHT TO CENTRAL AVENUE STRAIGHT TO JOIN R21 TURN RIGHT TO JOIN ATLAS ROAD TURN LEFT TO JOIN N12 TURN HIGH WAY PROCEED STRAIGHT TO WITBANK TAXI RANK AND RETURN TO THE SAME.
- 7.1.1.2 KEMPTON PARK MAIN TAXI RANK (Origin), Moletlane Village (Lepelle-Nkumpi Rural) (Destination) -GPEMMKPTA1412A(1001N7520AKX10184123)FROM KEMPTON PARK HOLDING AREA TURN RIGHT TO CENTRAL AVENUE

STRAIGHT TO JOIN R21PROCEED STRAIGHT TURN OFF TO JOIN N1 HIGHWAY PROCEED STRAIGHT TURN RIGHT TO SETLERS ROAD TURN LEFT TO CRECY R516 TURN LEFT TO RPEDTAN R516 PROCEED STRAIGHT TO MOLETLANE VILLAGE DISCO RANK AND PROCEED

- 7.1.1.2 KEMPTON PARK HOLDING AREA TEMPORARY ALLOCATED TAXI RANK (Origin), Witbank (Witbank) (Destination) -GPEMMKPTA1410A1INP(1001TJ8203FF10184570) FROM KEMPTON PARK HOLDING AREA TURN RIGHT TO CENTRAL AVENUE STRAIGHT TO JOIN R21 TURN RIGHT TO JOIN ATLAS ROAD TURN LEFT TO JOIN N12, PROCEED AND OFFRAMP INTO R555, TURN RIGHT INTO MAIN STREET AND PROCEED STRAIGHT TO WITBANK TAXI RANK AND RETURN TO THE SAME.
- 7.1.1.2 KEMPTON PARK HOLDING AREA TEMPORARY ALLOCATED TAXI RANK (Origin), Kwamhlanga (Kwamahlanga) (Destination) GPEMMKPTA1419INP(1001TJ8201D610184571)

FROM KEMPTON PARK HOLDING AREA TURN RIGHT TO CENTRAL AVENUE STRAIGHT TO JOIN R21 PROCEED STRAIGHT TURN RIGHT TO M87 PROCEED STRAIGHT TURN RIGHT R50 BAPSFONTEIN TURN LEFT TO R568 TURN RIGHT TO JOIN ATLAS ROAD TURN LEFT TO JOIN N25 PROCEED STRAIGHT TURN LEFT TO R568 EKANDUSTRIA PROCEED STRAIGHT TO KWA-MHLANGA TURN RIGHT TO JOIN MOLOTO ROAD PROCEED STRAIGHT TO SIYABUSWA TAXI RANK RETURN THE SAME ROUTE.

7.1.1.2 KEMPTON PARK MAIN TAXI RANK (Origin), Schoemansdal (Nkomazi Rural) (Destination) -GPEMMKPTA1426-INP(1001N78207AA10186168)FROM KEMPTON PARK MAIN TAXI RANK, PRETORIA ROAD TO SCHOEMANSDAL JUNCTION SHOPPING PLAZA TAXI RANK IN MPUMALANGA PROVINCE.

FROM KEMPTON PARK MAIN TAXI RANK PRETORIA ROAD, TURN RIGHT CENTRAL AVE AND JOIN R21 FREE WAY OFF RAMP INTO ATLAS ROAD, PROCEED STRAIGHT AND TURN LEFT INTO N12 WITBANK FREE WAY, PROCEED STRAIGHT INTO N4 MIDDLEBURG TOLL ROUTE PROCEED STRAIGHT AND PASS MACHADO TOLL GATE INTO N4 ROUTE AND PASS NELSPRUIT CBD, CROSS OVER R40 INTO SAMORA MICHEL DRIVE, PROCEED INTO N4 PASS KANYAMAZANE AND MATSULA OFF RAMP INTO KHOMAZI TOLL PLAZA GATE STRAIGHT WITH N4 PASS MALELANA AIR STREET AND DROP OFF PROCEED AND TURN LEFT INTO JEPPES REEF R570, PROCEED STRAIGHT TO SCHOEMANSDAL JUNCTION SHOPPING PLAZA TAXI RANK, DROP OFF AND LOAD AS PER ARRANGEMENT AND RETURN WITH THE SAME ROUTE TO KEMPTON PARK TAXI RANK.

- 7.1.1.2 KEMPTON PARK MAIN TAXI RANK (Origin), Thohoyandou (Thohayandou) (Destination) -GPEMMKPTA1426-IV(1001N75209HL10186308)VENDA TAXI RANK (MVUSULUDZO) DESCRIPTION: FROM KEMPTON PARK TAXI RANK JOIN PRETORIA ROAD TURN LEFT JOIN R21, TURN RIGHT INTO N1 PROCEED STRAIGHT INTO KRANSKOP TOLL GATE PROCEED STRAIGHT INTO GROBLER STREET TURN LEFT INTO MARKS STREET PROCEED STRAIGHT AND JOIN LANDROS MARE TURN RIGHT INTO N1 PASS BOTLOKWA TAXI RANK DROP OFF AND PROCEED STRAIGHT ON N1 TO MAKHADO TAXI RANK DOP OFF TURN RIGHT AND JOIN R524 TO THOHOYANDOU TURN LEFT INTO MAIN ROAD TURN RIGHT INTO THE DEPARTMENT OF LABOUR TURN LEFT INTO MVUSULUDZO TAXI RANK DROP OFF AND LOAD RETURN BACK THE SAME ROUTE TO OAKMOOR WEST TAXI
- 7.1.1.2 KEMPTON PARK HOLDING AREA TEMPORARY ALLOCATED TAXI RANK (Origin), PIETERSBURG RSA TAXI RANK (Destination) - GPEMMKPTA1424INP(1001TJ50022Y10184576)FROM KEMPTON PARK HOLDING AREA TURN RIGHT TO CENTRAL AVENUE STRAIGHT TO JOIN R21, PROCEED STRAIGHT TO MOKOPANE, PROCEED STRAIGHT TO NABOOM SPRUIT AND PROCEED STRAIGHT TO POTGIETERSRUS PROCEED STRAIGHT TO PIETERSBURG PICK N PAY TAXI RANK AND RETURN THE THE SAME ROUTE.
- 7.1.1.2 KEMPTON PARK MAIN TAXI RANK (Origin), Schoemansdal (Nkomazi Rural) (Destination) -GPEMMKPTA1426INP(1001N78207AA10186167)FROM KEMPTON PARK MAIN TAXI RANK, PRETORIA ROAD TO SCHOEMANSDAL JUNCTION SHOPPING PLAZA TAXI RANK IN MPUMALANGA PROVINCE.

FROM KEMPTON PARK MAIN TAXI RANK PRETORIA ROAD, TURN RIGHT CENTRAL AVE AND JOIN R21 FREE WAY OFF RAMP INTO ATLAS ROAD, PROCEED STRAIGHT AND TURN LEFT INTO N12 WITBANK FREE WAY, PROCEED STRAIGHT INTO N4 MIDDLEBURG TOLL ROUTE PROCEED STRAIGHT AND PASS MACHADO TOLL GATE INTO N4 ROUTE AND PASS NELSPRUIT CBD, CROSS OVER R40 INTO SAMORA MICHEL DRIVE, PROCEED INTO N4 PASS KANYAMAZANE AND MATSULA OFF RAMP INTO KHOMAZI TOLL PLAZA GATE STRAIGHT WITH N4 PASS MALELANA AIR STREET AND DROP OFF PROCEED AND TURN LEFT INTO JEPPES REEF R570, PROCEED STRAIGHT TO SCHOEMANSDAL JUNCTION SHOPPING PLAZA TAXI RANK, DROP OFF AND LOAD AS PER ARRANGEMENT AND RETURN WITH THE SAME ROUTE TO KEMPTON PARK TAXI RANK.

- 7.1.1.3 KEMPTON PARK HOLDING AREA TEMPORARY ALLOCATED TAXI RANK (Origin), Bushbuckridge (Bushbuckridge Rural) (Destination) - GPEMMKPTA1422INP(1001TJ820AMP10184574)FROM KEMPTON PARK HOLDING AREA TURN RIGHT TO CENTRAL AVENUE STRAIGHT TO JOIN R21 PROCEED STRAIGHT TURN RIGHT TO M87 PROCEED STRAIGHT AND TURN RIGHT TO R50 BAPSFONTEIN TURN LEFT R25 PROCEED STRAIGHT AND TURN RIGHT TO R50 BAPSFONTEIN TURN LEFT R25 PROCEED STRAIGHT TO BRONKHORSPRUIT TURN RIGHT TO JOIN N4 HIGH WAY PROCEED STRAIGHT TO WITBANK AND PROCEED STRAIGHT TO BELFAST PROCEED STRAIGHT TO NELSPRUIT AND TURN LEFT TO R40 STRAIGHT TO HAZEYVIEW AND STRAIGHT TO BUSHBUCKRIDGE PROCEED STRAIGHT TO ACORNHOEK TAXI RANK AND RETURN THE SAME ROUTE.
- 7.1.1.3 KEMPTON PARK HOLDING AREA TEMPORARY ALLOCATED TAXI RANK (Origin), Acornhoek (Bushbuckridge Rural) (Destination) - GPEMMKPTA1423INP(1001TJ8209C110184575)FROM KEMPTON PARK HOLDING AREA TURN RIGHT TO CENTRAL AVENUE STRAIGHT TO JOIN R21 TURN RIGHT ATLAS ROAD AND TURN LEFT TO JOIN N12 HIGHWAY STRAIGHT TO WITBANK AND STRAIGHT TO BELFAST AND TURN LEFT TO R33 AND TURN RIGHT TO R540 DULLSTROOM AND TURN LEFT TO MASHISHI VOORTREKKER STREET TURN RIGHT TO DECLERO STREET AND PROCEED STRAIGHT TO LYDENBURG AND PROCEED STRAIGHT TO R36 OHRIGSTAD TURN RIGHT TO R53 STRAIGHT TO ACORNHOEK TAXI RANK AND RETURN THE SAME ROUTE.
- 7.1.1.3 KEMPTON PARK HOLDING AREA TEMPORARY ALLOCATED TAXI RANK (Origin), Kwamhlanga NU (Kwamahlanga)

(Destination) - GPEMMNKPTA1420INP(1001TJ8201D510184572)FROM KEMPTON PARK HOLDING AREA TURN RIGHT TO CENTRAL AVENUE STRAIGHT TO JOIN R21 PROCEED STRAIGHT TURN RIGHT TO JOIN N1 HIGHWAY PROCEED STRAIGHT TURN RIGHT TO ZAMBESI DRIVE AND TURN LEFT TO JOIN MOLOTO ROAD AND PROCEED STRAIGHT TO KWA-MHLANGA TAXI RANK AND RETURN THE SAME ROUTE.

7.1.1.3 KEMPTON PARK HOLDING AREA TEMPORARY ALLOCATED TAXI RANK (Origin), Lebowakgomo (Lepelle-Nkumpi Rural) (Destination) - GPEMMKPTA1421INP(1001TJ52097V10184573)FROM KEMPTON PARK HOLDING AREA TURN RIGHT TO CENTRAL AVENUE STRAIGHT TO JOIN R21 PROCEED STRAIGHT TURN RIGHT TO M87 PROCEED STRAIGHT AND TURN RIGHT TO R50 BAPSFONTEIN TURN LEFT R25 PROCEED STRAIGHT TURN LEFT TO R568 ENKANDUSTRIA PROCEED STRAIGHT TO KWA-MHLANGA TURN RIGHT TO JOIN MOLOTO ROAD PROCEED STRAIGHT TO KWA-MHLANGA TURN RIGHT TO JOIN MOLOTO ROAD PROCEED STRAIGHT TO MARBLE HULL TURN LEFT YO R518 PROCEED STRAIGHT TO MOLETLANE VILLAGE DISCO RANK, PROCEED STRAIGHT TURN RIGHT TO LEBOWAKGOMO AND STRAIGHT TO PODINGWANE 1&2 AND RETURN TO THE SAME ROUTE.

1) AOGPGP0125537 2) K SIZANI 7205205923087 2	3) 5185 UMVUMVU STREET, BIRCHACRES EXT 3, KEMPTON PARK, 1628 KEMPTON PARK TAXI ASSOCIATION
<ul><li>4) not available New OL</li><li>6)</li></ul>	5) 1 x 15 (Seating) Gazette Number: EKU - New App 31 (10 Sep 2018)

7.1.) Proposed List of Routes

7.1.1.) Minibus taxi-type service

7.1.1.1. KEMPTON PARK HOLDING AREA TEMPORARY ALLOCATED TAXI RANK (Origin), Kwamhlanga NU (Kwamahlanga) (Destination) - GPEMMNKPTA1420INP(1001TJ8201D510184572)FROM KEMPTON PARK HOLDING AREA TURN RIGHT TO CENTRAL AVENUE STRAIGHT TO JOIN R21 PROCEED STRAIGHT TURN RIGHT TO JOIN N1 HIGHWAY PROCEED STRAIGHT TURN RIGHT TO ZAMBESI DRIVE AND TURN LEFT TO JOIN MOLOTO ROAD AND PROCEED STRAIGHT TO KWA-MHLANGA TAXI RANK AND RETURN THE SAME ROUTE.

7.1.1.2. KEMPTON PARK HOLDING AREA TEMPORARY ALLOCATED TAXI RANK (Origin), Kwamhlanga (Kwamahlanga) (Destination) - GPEMMKPTA1419INP(1001TJ8201D610184571)

FROM KEMPTON PARK HOLDING AREA TURN RIGHT TO CENTRAL AVENUE STRAIGHT TO JOIN R21 PROCEED STRAIGHT TURN RIGHT TO M87 PROCEED STRAIGHT TURN RIGHT R50 BAPSFONTEIN TURN LEFT TO R568 TURN RIGHT TO JOIN ATLAS ROAD TURN LEFT TO JOIN N25 PROCEED STRAIGHT TURN LEFT TO R568 EKANDUSTRIA PROCEED STRAIGHT TO KWA-MHLANGA TURN RIGHT TO JOIN MOLOTO ROAD PROCEED STRAIGHT TO SIYABUSWA TAXI RANK RETURN THE SAME ROUTE.

7.1.1.3. KEMPTON PARK HOLDING AREA TEMPORARY ALLOCATED TAXI RANK (Origin), Bushbuckridge (Bushbuckridge Rural) (Destination) - GPEMMKPTA1422INP(1001TJ820AMP10184574)FROM KEMPTON PARK HOLDING AREA TURN RIGHT TO CENTRAL AVENUE STRAIGHT TO JOIN R21 PROCEED STRAIGHT TURN RIGHT TO M87 PROCEED STRAIGHT AND TURN RIGHT TO R50 BAPSFONTEIN TURN LEFT R25 PROCEED STRAIGHT TO WITBANK AND PROCEED STRAIGHT TO BRONKHORSPRUIT TURN RIGHT TO JOIN N4 HIGH WAY PROCEED STRAIGHT TO WITBANK AND PROCEED STRAIGHT TO BELFAST PROCEED STRAIGHT TO NELSPRUIT AND TURN LEFT TO R40 STRAIGHT TO HAZEYVIEW AND STRAIGHT TO BUSHBUCKRIDGE PROCEED STRAIGHT TO ACORNHOEK TAXI RANK AND RETURN THE SAME ROUTE.

- 7.1.1.4. KEMPTON PARK HOLDING AREA TEMPORARY ALLOCATED TAXI RANK (Origin), Lebowakgomo (Lepelle-Nkumpi Rural) (Destination) - GPEMMKPTA1421INP(1001TJ52097V10184573)FROM KEMPTON PARK HOLDING AREA TURN RIGHT TO CENTRAL AVENUE STRAIGHT TO JOIN R21 PROCEED STRAIGHT TURN RIGHT TO M87 PROCEED STRAIGHT AND TURN RIGHT TO R50 BAPSFONTEIN TURN LEFT R25 PROCEED STRAIGHT TURN LEFT TO R568 ENKANDUSTRIA PROCEED STRAIGHT TO KWA-MHLANGA TURN RIGHT TO JOIN MOLOTO ROAD PROCEED STRAIGHT TO KWA-MHLANGA TURN RIGHT TO JOIN MOLOTO ROAD PROCEED STRAIGHT TO MARBLE HULL TURN LEFT YO R518 PROCEED STRAIGHT TO MOLETLANE VILLAGE DISCO RANK, PROCEED STRAIGHT TURN RIGHT TO LEBOWAKGOMO AND STRAIGHT TO PODINGWANE 1&2 AND RETURN TO THE SAME ROUTE.
- 7.1.1.5. KEMPTON PARK HOLDING AREA TEMPORARY ALLOCATED TAXI RANK (Origin), PIETERSBURG RSA TAXI RANK

(Destination) - GPEMMKPTA1424INP(1001TJ50022Y10184576)FROM KEMPTON PARK HOLDING AREA TURN RIGHT TO CENTRAL AVENUE STRAIGHT TO JOIN R21, PROCEED STRAIGHT TO MOKOPANE, PROCEED STRAIGHT TO NABOOM SPRUIT AND PROCEED STRAIGHT TO POTGIETERSRUS PROCEED STRAIGHT TO PIETERSBURG PICK N PAY TAXI RANK AND RETURN THE THE SAME ROUTE.

- 7.1.1.6. KEMPTON PARK HOLDING AREA TEMPORARY ALLOCATED TAXI RANK (Origin), Acornhoek (Bushbuckridge Rural) (Destination) - GPEMMKPTA1423INP(1001TJ8209C110184575)FROM KEMPTON PARK HOLDING AREA TURN RIGHT TO CENTRAL AVENUE STRAIGHT TO JOIN R21 TURN RIGHT ATLAS ROAD AND TURN LEFT TO JOIN N12 HIGHWAY STRAIGHT TO WITBANK AND STRAIGHT TO BELFAST AND TURN LEFT TO R33 AND TURN RIGHT TO R540 DULLSTROOM AND TURN LEFT TO MASHISHI VOORTREKKER STREET TURN RIGHT TO DECLERO STREET AND PROCEED STRAIGHT TO LYDENBURG AND PROCEED STRAIGHT TO R36 OHRIGSTAD TURN RIGHT TO R53 STRAIGHT TO ACORNHOEK TAXI RANK AND RETURN THE SAME ROUTE.
- 7.1.1.7. KEMPTON PARK MAIN TAXI RANK (Origin), Schoemansdal (Nkomazi Rural) (Destination) -GPEMMKPTA1426-INP(1001N78207AA10186168)FROM KEMPTON PARK MAIN TAXI RANK, PRETORIA ROAD TO SCHOEMANSDAL JUNCTION SHOPPING PLAZA TAXI RANK IN MPUMALANGA PROVINCE.

FROM KEMPTON PARK MAIN TAXI RANK PRETORIA ROAD, TURN RIGHT CENTRAL AVE AND JOIN R21 FREE WAY OFF RAMP INTO ATLAS ROAD, PROCEED STRAIGHT AND TURN LEFT INTO N12 WITBANK FREE WAY, PROCEED STRAIGHT INTO N4 MIDDLEBURG TOLL ROUTE PROCEED STRAIGHT AND PASS MACHADO TOLL GATE INTO N4 ROUTE AND PASS NELSPRUIT CBD, CROSS OVER R40 INTO SAMORA MICHEL DRIVE, PROCEED INTO N4 PASS KANYAMAZANE AND MATSULA OFF RAMP INTO KHOMAZI TOLL PLAZA GATE STRAIGHT WITH N4 PASS MALELANA AIR STREET AND DROP OFF PROCEED AND TURN LEFT INTO JEPPES REEF R570, PROCEED STRAIGHT TO SCHOEMANSDAL JUNCTION SHOPPING PLAZA TAXI RANK, DROP OFF AND LOAD AS PER ARRANGEMENT AND RETURN WITH THE SAME ROUTE TO KEMPTON PARK TAXI RANK.

7.1.1.8. KEMPTON PARK MAIN TAXI RANK (Origin), Schoemansdal (Nkomazi Rural) (Destination) -GPEMMKPTA1426INP(1001N78207AA10186167)FROM KEMPTON PARK MAIN TAXI RANK, PRETORIA ROAD TO SCHOEMANSDAL JUNCTION SHOPPING PLAZA TAXI RANK IN MPUMALANGA PROVINCE.

FROM KEMPTON PARK MAIN TAXI RANK PRETORIA ROAD, TURN RIGHT CENTRAL AVE AND JOIN R21 FREE WAY OFF RAMP INTO ATLAS ROAD, PROCEED STRAIGHT AND TURN LEFT INTO N12 WITBANK FREE WAY, PROCEED STRAIGHT INTO N4 MIDDLEBURG TOLL ROUTE PROCEED STRAIGHT AND PASS MACHADO TOLL GATE INTO N4 ROUTE AND PASS NELSPRUIT CBD, CROSS OVER R40 INTO SAMORA MICHEL DRIVE, PROCEED INTO N4 PASS KANYAMAZANE AND MATSULA OFF RAMP INTO KHOMAZI TOLL PLAZA GATE STRAIGHT WITH N4 PASS MALELANA AIR STREET AND DROP OFF PROCEED AND TURN LEFT INTO JEPPES REEF R570, PROCEED STRAIGHT TO SCHOEMANSDAL JUNCTION SHOPPING PLAZA TAXI RANK, DROP OFF AND LOAD AS PER ARRANGEMENT AND RETURN WITH THE SAME ROUTE TO KEMPTON PARK TAXI RANK.

- 7.1.1.9. KEMPTON PARK HOLDING AREA TEMPORARY ALLOCATED TAXI RANK (Origin), Witbank (Witbank) (Destination) -GPEMMKPTA1410A1INP(1001TJ8203FF10184570) FROM KEMPTON PARK HOLDING AREA TURN RIGHT TO CENTRAL AVENUE STRAIGHT TO JOIN R21 TURN RIGHT TO JOIN ATLAS ROAD TURN LEFT TO JOIN N12, PROCEED AND OFFRAMP INTO R555, TURN RIGHT INTO MAIN STREET AND PROCEED STRAIGHT TO WITBANK TAXI RANK AND RETURN TO THE SAME.
- 7.1.1.1 KEMPTON PARK MAIN TAXI RANK (Origin), Moletlane Village (Lepelle-Nkumpi Rural) (Destination) -GPEMMKPTA1412A(1001N7520AKX10184123)FROM KEMPTON PARK HOLDING AREA TURN RIGHT TO CENTRAL AVENUE

STRAIGHT TO JOIN R21PROCEED STRAIGHT TURN OFF TO JOIN N1 HIGHWAY PROCEED STRAIGHT TURN RIGHT TO SETLERS ROAD TURN LEFT TO CRECY R516 TURN LEFT TO RPEDTAN R516 PROCEED STRAIGHT TO MOLETLANE VILLAGE DISCO RANK AND PROCEED

7.1.1.1 KEMPTON PARK HOLDING AREA TEMPORARY ALLOCATED TAXI RANK (Origin), Witbank (Witbank) (Destination) -GPEMMKPTA1410INP(1001TJ8203FF10178431)FROM KEMPTON PARK HOLDING AREA TURN RIGHT TO CENTRAL AVENUE TRAIGHT TO JOIN R21 AND PROCEED STRAIGHT TURN RIGHT TO JOIN M87 PROCEED STRAIGHT TO TURN RIGHT TO R50 TURN LEFT TO BAPSFONTEIN R25 PROCEED TO BRONKHORSPRUIT TURN RIGHT TO JOIN N4 HIGHWAY, PROCEED AND JOIN MAIN STREET, PROCEED STRAIGHT TO WITBANK TAXI RANK AND RETURN TO THE SAME ROUTE.

B.FROM KEMPTON PARK HOLDING AREA TURN RIGHT TO CENTRAL AVENUE STRAIGHT TO JOIN R21 TURN RIGHT TO JOIN ATLAS ROAD TURN LEFT TO JOIN N12 TURN HIGH WAY PROCEED STRAIGHT TO WITBANK TAXI RANK AND

RETURN TO THE SAME.

- 7.1.1.1 KEMPTON PARK MAIN TAXI RANK (Origin), RABIE RIDGE TAXI RANK (Destination) -GPEMMKPTA1401(1001N71001TI00054669)FROM KEMPTON PARK MAIN TAXI RANK LOAD, TURN LEFT INTO PRETORIA ROAD PROCEED AND TURN LEFT INTO C.R SWART, PROCEED STRAIGHT AND JOIN ZUURFONTEIN ROAD ALONG THE ROUTE DROP OFF AND LOAD, PROCEED STRAIGHT AND TURN LEFT INTO MODDERFONTEIN ROAD DROP OFF, PROCEED AND TURN RIGHT INTO RIETDUIKER ROAD DROP OFF, TURN LEFT KRAAI STREET DROP OFF, TURN LEFT INTO RABIE RIDGE TAXI RANK, DROP OFF AND LOAD RETURN BACK THE SAME ROUTE TO KEMPTON PARK MAIN TAXI RANK.
- 7.1.1.1 KEMPTON PARK MAIN TAXI RANK (Origin), TEMBISA HOSPITAL TAXI RANK(MAIN LINE) (Destination) -GPEMMKPTA1402(1001N71001SE00054670)FROM KEMPTON PARK MAIN TAXI RANK LOAD, TURN LEFT INTO PRETORIA ROAD PROCEED AND TURN LEFT INTO C.R SWART, PROCEED STRAIGHT AND JOIN ZUURFONTEIN ROAD ALONG THE ROUTE DROP OFF AND LOAD, PROCEED STRAIGHT AND JOIN ANDREW MAPHETHU DRIVE DROP OFF AND LOAD, PROCEED ON ANDREW MAPHETHU ALONG THE ROUTE PASS THE FOLLOWING PLACES: MTHAMBEKA, SANGWENI, THITENG, LEKANENG, MPHO, ISIVANA, ISIZIBA, ENDULWENI ALONG THE ROUTE DROP OFF AND LOAD, PROCEED AND TURN RIGHT INTO HLAHLANDLELA STREET DROP OFF. PROCEED AND TURN RIGHT INTO SAM MOLELE STREET DROP OFF, PROCEED AND TURN RIGHT INTO BRIAN MAZIBUKO DRIVE DROP OFF, PROCEED STRAIGHT UNTIL T-JUNCTION TURN RIGHT INTO REV RTJ NAMANE DRIVE DROP OFF AND LOAD, PROCEED TURN LEFT INTO RUTH FIRST STREET DROP OFF AND LOAD, PROCEED TURN RIGHT INTO ZEPH MOTHOPENG STREET DROP OFF AND LOAD, PROCEED AND JOIN GRIFFITHS MXENGE STREET DROP OFF AND LOAD, PROCEED AND TURN RIGHT INTO FLINT MAZIBUKO STREET DROP OFF AND LOAD, PROCEED INTO TEMBISA HOSPITAL TAXI RANK AT CORNER FLINT MAZIBUKO STREET AND SAMORA MACHEL STREET DROP OFF AND LOAD. IN RETURN: FROM TEMBISA HOSPITAL TAXI RANK AT CORNER FLINT MAZIBUKO AND SAMORA MACHEL STREET, TURN RIGHT INTO REV RTJ NAMANE AND RETURN BACK THE SAME ROUTE TO KEMPTON PARK. MAIN TAXI RANK.
- 7.1.1.1 KEMPTON PARK MAIN TAXI RANK (Origin), MIDRAND MAIN TAXI RANK (Destination) -GPEMMKPTA1411(1001N71001KO10054671)FROM KEMPTON PARK MAIN TAXI RANK LOAWD TURN RIGHT INTO KRAAYENBRINK TURN LEFT INTO PRETORIA OLD TURN LEFT INTO C.R.SWART PROCEED STRAIGHT IN TO ZUURFONTEIN TURN LEFT INTO ALLANDALE ROAD TURN RIGHT INTO R101 TURN LEFT INTO SUTTIE ROAD PROCEED STRAGHT TO JOIN JAMES STREET TURN RIGHT INTO OLD PRETORIA ROAD DROP OFF AND LOAQD PROCEED STRAIGHT AND TURN RIGHT INTO SOUTH STREET AND TURN LEFT INTO MARKET STREET TO MIDRAND TAXI RANK RETURN BACK SAME ROUTE.
- 7.1.1.1 TEMBISA HOSPITAL TAXI RANK(MAIN LINE) (Origin), SPARTAN INDUSTRIAL AREA CORNER FITTER AND GREEN ROAD (Destination) - GPEMMKPTA1408(1001SE1001TL00054672)FROM TEMBISA HOSPITAL LOAD TURN RIGHT INTO SAMORA MARCHEL TURN RIGHT INTO REVEREND NAMANI (3 OPTIONS) MAINLINE, STRAGHT LINE & RABASOTHO LINE TURN LEFT AND RIGHT INTO ANDREW MAPHETHO DRIVE PROCEED AND JOIN ZUURFONTEIN ROAD TURN RIGHT INTO PLEIN STREET DROP OF AND LOAD TURN LEFT INTO LOVATO STREET TURN RIGHT INTO FOREMAN DROP OFF AND LOAD TURN LEFT INTO VUURSLAG STREET DROP OFF AND LOAD BACK INTO FOREMAN PROCEED UNTIL JOIN PLEIN ROAD DROP OFF AND LOAD TURN RIGHT INTO CHESTNUT STREET DROP OFF AND LOAD OR PROCEED TO NEWTON STREET DROP OFF AND LOAD OR TURN INTO KELVIN ROAD DROP OFF AND LOADS TO JOIN CORNER FITTER ROAD AND CHESTNUT DROP OFF AND LOAD.
- 7.1.1.1 TEMBISA HOSPITAL TAXI RANK(MAIN LINE) (Origin), ELANDSFONTEIN TEMPORARY ALLOCATED TAXI RANK (Destination) - GPEMMKPTA1415(1001SE1001TO00054673)FROM TEMBISA HOSPITAL LOAD TURN RIGHT INTO SAMORA MARCHEL TURN RIGHT INTO REVEREND NAMANI (3 OPTIONS) MAINLINE, STRAGHT LINE & RABASOTHO LINE TURN LEFT, OR RIGHT OR STRAIGHT INTO ANDREW MAPHETHO DRIVE PROCEED AND JOIN ZUURFONTEIN ROAD TO JOIN ISANDO ROAD PROCEED STRAIGHT DROP OFF AND LOAD TURN LEFT INTO DIESEL STREET TURN RIGHT INTO HATTINGH STREET PROCEED STRAIGHT INTO PROCEED STRAIGHT INTO CORNER KRAFT AND AMBER STREET ALONG THE ROUTE DROP OFF AND LOAD AND RETURN SAME ROUTE.
- 7.1.1.1 TEMBISA HOSPITAL TAXI RANK(MAIN LINE) (Origin), CROYDON TAXI RANK (Destination) -GPEMMKPTA1418A1(1001SE1001TQ00054674)FROM TEMBISA HOSPITAL LOAD TURN RIGHT INTO SAMORA MARCHEL TURN RIGHT INTO REVEREND NAMANI (3 OPTIONS) MAINLINE, STRAGHT LINE & RABASOTHO LINE TURN LEFT,OR TURN RIGHT OR PROCEED STRAIGHT INTO ANDREW MAPHETHO DRIVE PROCEED AND JOIN ZUURFONTEIN ROAD TO JOIN ISANDO ROAD TURN RIGHT INTO SERENA STREET DROP OFF AND LOAD ALONG THE ROUTE,TURN RIGHT INTO JACOB LOOTS PROCEED STRAIGHT INTO MAJOR MILLER, MAKE A U-TURN RETURN SAME ROUTE TILL TURN RIGHT INTO ISANDO ROAD TURN RIGHT INTO BRABAZON TO JOIN CROYDON TAXI RANK DROP OFF AND LOAD AND RETURN BACK SAME ROUTE TO TEMBISA HOSPITAL TAXI RANK.
- 7.1.1.1 TEMBISA HOSPITAL TAXI RANK(MAIN LINE) (Origin), ISANDO CROWN CORK TAXI RANK (Destination) -GPEMMKPTA1409(1001SE1001TM00054675)FROM TEMBISA HOSPITAL LOAD TURN RIGHT INTO SAMORA MARCHEL TURN RIGHT INTO REVEREND NAMANI (3 OPTIONS) MAINLINE, STRAIGHT LINE & RABASOTHO LINE TURN LEFT, OR RIGHT OR STRAIGHT INTO ANDREW MAPHETHO DRIVE PROCEED AND JOIN ZUURFONTEIN 544


This gazette is also available free online at www.gpwonline.co.za

ROAD TO JOIN ISANDO ROAD TURN LEFT INTO BREWERY STREET TURN RIGHT INTO MONTEER STREET DROP OFF AND LOAD TURN RIGHT INTO FONDARY ROAD DROP OFF AND LOAD TO CROWNCORK ISANDO TAXI RANK AND RETURN BACK SAME ROUTE.

- 7.1.1.1 TEMBISA HOSPITAL TAXI RANK(MAIN LINE) (Origin), CROYDON TAXI RANK (Destination) -GPEMMKPTA1418(1001SE1001TQ00054676)FROM TEMBISA HOSPITAL LOAD TURN RIGHT INTO SAMORA MARCHEL TURN RIGHT INTO REVEREND NAMANI (3 OPTIONS) MAINLINE, STRAIGHT LINE & RABASOTHO LINE TURN LEFT, OR RIGHT OR STRAIGHT INTO ANDREW MAPHETHO DRIVE PROCEED AND JOIN ZUURFONTEIN ROAD TO JOIN ISANDO ROAD TURN RIGHT INTO BRABAZON INTO CROYDON TAXI RANK DDROP OFF AND LOAD AND RETURN SAME ROUTE TO TEMBISA HOSPITAL TAXI RANK.
- 7.1.1.2 KEMPTON PARK HOLDING AREA TEMPORARY ALLOCATED TAXI RANK (Origin), GERMISTON MAIN TAXI RANK (Destination) GPEMMKPTA1407(1001TJ1001MM00054677)kempKEMPTON PARK HOLDING AREA TEMPORARY ALLOCATED TAXI RANK LOAD TURN RIGHT INTO PRETOTRIA ROAD PROCEED STRAIGHT TO JOIN YORK STREET PROCEED STRAIGHT TO JET PARK ROAD DROP OFF AND LOAD ALONG THE ROUTE TURN RIGHT INTO NORTH REEF, TURN LEFT INTO KRAFT STREET PROCEED STRAIGHT TO ACACIA STREET PROCEED STRAIGHT TO HOMESTEAD STREET TURN RIGHT INTO MAIN REEF ROAD DROP OFF AND LOAD ALONG THE ROUTE TURN LEFT INTO STANLEY STREET DROP OFF AND LOAD ALONG THE ROUTE TURN LEFT INTO STANLEY STREET DROP OFF AND LOAD ALONG THE ROUTE TURN RIGHT INTO KESWICK ROAD PROCEED STRAIGHT TO JOIN VICTORIA ROAD TURN LEFT INTO JACK STREET PROCEED STRAIGHT TO PARK, TURN RIGHT INTO RAILWAY STREET TURN LEFT INTO PLANTATION ROAD TURN RIGHT INTO THE GERMISTON MAIN TAXI RANK.
- 7.1.1.2 KEMPTON PARK MAIN TAXI RANK (Origin), PHOMOLONG TAXI RANK (Destination) -GPEMMKPTA1406(1001N71001MS00054678)KEMPTON PARK MAIN TAXI RANK LOAD TURN LEFT INTO PRETORIA ROAD PROCEED STRAIGHT AND TURN RIGHT INTO C.R. SWART DRIVE, TO JOIN ZUURFONTEIN ROAD ALONG THE ROUTE DROP OFF AND LOAD PROCEED STRAIGHT TO ANDREW MAPHETO ALONG THE ROUTE DROP OFF AND LOAD ,TURN LEFT INTO S.M. SONGO ROAD DROP OFF AND LOAD ALONG THE ROUTE , TURN LEFT INTO MADUNA DRIVE , TURN RIGHT INTO EDWARD AVENUE TURN LEFT TO PHOMOLONG TAXI RANK RETURN BACK TURN RIGHT INOT EDWARD ROAD TURN RIGHT INTO MADUNA, TURN LEFT INTO S.M.SONGO ,TURN RIGHT INTO ANDREW MAPHETHO TO KEMPTON PARK MAIN TAXI RANK.
- 7.1.1.2 KEMPTON PARK HOLDING AREA TEMPORARY ALLOCATED TAXI RANK (Origin), BRAKPAN TAXI RANK (Destination) GPEMMKPTA1413(1001TJ10010700054653)FROM KEMPTON PARK HOLDING AREA TEMPORARY ALLOCATED TAXI RANK LOAD TURN LEFT INTO PRETORIA ROAD, TURN RIGHT INTO CENTRAL AVENUE JOIN VOORTREKKER STREET JOIN R21 PROCEED STRAIGHT TO JOIN N2 TURN LEFT INTO N12 PROCEED STRAIGHT TURN RIGHT INTO SNAKE ROAD,TURN LEFT INTO M46 ROAD PROCEED STRAIGHT DROP OFF AND LOAD ALONG THE ROUTE TURN LEFT INTO BRAKPAN ROAD PROCEED STRAIGHT TO STATION ROAD DROP OFF AND LOAD AT BRAKPAN TAXI RANK AND RETURN BACK SAME ROUTE.
- 7.1.1.2 KEMPTON PARK HOLDING AREA TEMPORARY ALLOCATED TAXI RANK (Origin), BOKSBURG DUNSWART TAXI RANK (Destination) - GPEMMKPTA1412(1001TJ1001TN00054654)FROM KEMPTON PARK HOLDING AREA TEMPORARY ALLOCATED TAXI RANK LOAD TURN LEFT INTO PRETORIA ROAD TURN RIGHT INTO CENTRAL AVENUE TO JOIN VOORTREKKER ROAD, JOIN R21 PROCEED STRAIGHT TO JOIN RIETFONTEIN DROP OFF AND LOAD AT EAST RAND MALL PROCEED STRAIGHT AND DROP OFF ALONG THE ROAD TURN LEFT INTO CARSON STREET TO JOIN MAIN REEF ROAD INTO THE DUNSWART TAXI RANK , RETURN ON R21 TURN LEFT INTO GRIFFITHS STREET DROP OFF TURN RIGHT INTO PRETORIA ROAD DROP OFF PROCEED TO YORK STREET PROCEED STRAIGHT TO PRETORIA ROAD TURN LEFT INTO A HOLDING AREA.
- 7.1.1.2 KEMPTON PARK HOLDING AREA TEMPORARY ALLOCATED TAXI RANK (Origin), BOKSBURG DUNSWART TAXI RANK (Destination) - GPEMMKPTA1412A1(1001TJ1001TN00054655)FROM KEMPTON PARK HOLDING AREA TEMPORARY ALLOCATED TAXI RANK LOAD TURN RIGHT INTO PRETORIA ROAD TURN LEFT INTO PARK STREET, TURN RIGHT INTO GLADIATOR STREET/ CYPRESS/ LANGENHOVEN STREET TURN RIGHT INTO ALBATROS STREET DROP OFF AND LOAD ALONG THE ROUTE PROCEED STRAIGHT AND TURN AND RIGHT INTO GREAT NORTH TURN RIGHT INTO ATLAS ROAD DROP OFF AND LOAD PROCEED STRAIGHT AND TURN LEFT AND RIGHT INTO MAIN REEF ROAD INTO DUNSWART DROP OFF AND LOAD.
- 7.1.1.2 KEMPTON PARK HOLDING AREA TEMPORARY ALLOCATED TAXI RANK (Origin), JOHANNESBURG CORNER DE VILLIERS STREET AND CLAIM STREET TEMPORARY ALLOCATED TAXI RANK (Destination) GPEMMKPTA1404A1(1001TJ1001TS10054656)FROM KEMPTON PARK HOLDING AREA TEMPORARY ALLOCATED TAXI RANK LOAD, TURN LEFT INTO PRETORIA ROAD, PROCEED AND TURN RIGHT CENTRAL AVENUE, PROCEED AND JOIN VOORTREKKER ROAD, PROCEED AND TURN RIGHT INTO R21, PROCEED STRAIGHT AND JOIN R24, PROCEED AND JOIN N12, PROCEED AND JOIN BROADWAY ROAD DROP OFF, PROCEED AND JOIN KITCHENER AVENUE DROP OFF, PROCEED AND JOIN BEZEDUINHOUT ROAD DROP OFF, PROCEED AND JOIN COMMISSIONER STREET DROP OFF, AND TURN RIGHT INTO TROYE STREET DROP OFF, PROCEED AND JOIN TWIST STREET DROP OFF, TURN RIGHT INTO NOORD STREET DROP OFF, TURN RIGHT INTO JOHANNESBURG CORNER DE VILLIERS STREET AND CLAIM STREET TEMPORARY ALLOCATED TAXI RANK DROP OFF AND LOAD.

# **CONTINUES ON PAGE 770 - PART 7**

This gazette is also available free online at www.gpwonline.co.za



RETURN: FROM JOHANNESBURG CORNER DE VILLIERS STREET AND CLAIM STREET TEMPORARY ALLOCATED TAXI RANK, PROCEED AND INTO CLAIM STREET AND TURN LEFT INTO MARKET STREET, RETURN BACK THE SAME ROUTE UNTIL R24, TURN LEFT INTO BARBARA ROAD, TURN BARBARA ZONE ROAD DROP OFF AND LOAD, PROCEED AND JOIN ANDRE GREYVENSTEIN STREET DROP OFF AND LOAD, TURN LEFT INTO YORK STREET DROP OFF AND LOAD PROCEED AND JOIN PRETORIA ROAD DROP OFF AND LOAD, TURN LEFT INTO KEMPTON PARK HOLDING AREA TEMPORARY ALLOCATED TAXI RANK.

- 7.1.1.2 KEMPTON PARK HOLDING AREA TEMPORARY ALLOCATED TAXI RANK (Origin), IMPALA TEMPORARY ALLOCATED TAXI RANK (Destination) - GPEMMKPTA1405(1001TJ1001TK00054657)FROM KEMPTON PARK HOLDING AREA TEMPORARY ALLOCATED TAXI RANK LOAD, TURN LEFT INTO PRETORIA ROAD, PROCEED AND TURN RIGHT CENTRAL AVENUE, PROCEED AND JOIN VOORTREKKER ROAD, PROCEED AND TURN LEFT TO JOIN R21, PROCEED STRAIGHT AND TURN LEFT AND TURN RIGHT INTO ATLAS ROAD DROP OFF AND LOAD,TURN RIGHT AND PROCEED STRAIGHT AND TURN RIGHT INTO BONAERO DRIVE, TURN RIGHT AND MAKE A U- TURN , DROP OFF AND LOAD AT SAFAIR FACTORY TURN RIGHT AT JMB HERTZOG PROCEED STRAIGHT AND JOIN TEMPEL HOF SOUTH AND TURN RIGHT INTO ALTLAS TURN RIGHT INTO DENEL AVIATION ,TURN RIGHT INTO ATLAS ROAD ,TURN LEFT INTO FINCH ROAD DROP OFF AND LOAD, TURN RIGHT INTO REIER ROAD DROP OFF AND LOAD, PROCEED TO JOIN MERCURY STREET, TURN RIGHT INTO ATLAS DROP OFF AND LOAD AT IMPALA TEMPORARY ALLOCATED TAXI RANK RETURN BACK TO JOIN ATLAS ROAD,TURN RIGHT AND TURN LEFT INTO GREAT NORTH PROCEED STRAIGHT AND TURN LEFT TO JOIN PARK STREET OR TURN RIGHT INTO GLADIATOR AND TURN RIGHT CIPRESS STREET AND TURN LEFT TO JOIN PARK STREET OR TURN RIGHT INTO GLADIATOR AND TURN LEFT TO JOIN PARK TURN RIGHT AT PRETORUIS STREET AND LEFT INTO KEMPTON PARK HOLDING AREA TEMPORARY ALLOCATED.
- 7.1.1.2 ISANDO CROWN CORK TAXI RANK (Origin), KEMPTON PARK HOLDING AREA TEMPORARY ALLOCATED TAXI RANK (Destination) - GPEMMKPTA1417(1001TM1001TJ00054658)FROM KEMPTON PARK HOLDING AREA TEMPORARY ALLOCATED TAXI RANK LOAD, TURN LEFT INTO PRETORIA ROAD, PROCEED AND TURN RIGHT CENTRAL AVENUE, PROCEED AND JOIN VOORTREKKER ROAD, PROCEED AND TURN RIGHT INTO R21, PROCEED STRAIGHT AND JOIN R24, PROCEED AND JOIN N12, PROCEED AND JOIN BROADWAY ROAD DROP OFF, PROCEED AND JOIN KITCHENER AVENUE DROP OFF, PROCEED AND JOIN BEZEDUINHOUT ROAD DROP OFF, PROCEED AND JOIN COMMISSIONER STREET DROP OFF, AND TURN RIGHT INTO TROYE STREET DROP OFF, PROCEED AND JOIN TWIST STREET DROP OFF, TURN RIGHT INTO NOORD STREET DROP OFF, TURN RIGHT INTO JOHANNESBURG CORNER DE VILLIERS STREET AND CLAIM STREET TEMPORARY ALLOCATED TAXI RANK DROP OFF AND LOAD.

RETURN: FROM JOHANNESBURG CORNER DE VILLIERS STREET AND CLAIM STREET TEMPORARY ALLOCATED TAXI RANK, PROCEED AND INTO CLAIM STREET AND TURN LEFT INTO MARKET STREET,

RETURN BACK THE SAME ROUTE UNTIL R24, TURN LEFT INTO BARBARA ROAD, TURN BARBARA ZONE ROAD DROP OFF AND LOAD, PROCEED AND JOIN ANDRE GREYVENSTEIN STREET DROP OFF AND LOAD, TURN LEFT INTO YORK STREET DROP OFF AND LOAD PROCEED AND JOIN PRETORIA ROAD DROP OFF AND LOAD, TURN LEFT INTO KEMPTON PARK HOLDING AREA TEMPORARY ALLOCATED TAXI RANK.

7.1.1.2 KEMPTON PARK HOLDING AREA TEMPORARY ALLOCATED TAXI RANK (Origin), JOHANNESBURG CORNER DE VILLIERS STREET AND CLAIM STREET TEMPORARY ALLOCATED TAXI RANK (Destination) - GPEMMKPTA1404(1001TJ1001TS10054659)FROM KEMPTON PARK HOLDING AREA TEMPORARY ALLOCATED TAXI RANK LOAD, TURN LEFT INTO PRETORIA ROAD, PROCEED AND TURN RIGHT CENTRAL ROAD, PROCEED AND JOIN VOORTREKKER ROAD, PROCEED AND TURN RIGHT INTO R21, PROCEED AND JOIN N12, PROCEED AND JOIN BROADWAY ROAD DROP OFF, PROCEED AND JOIN KITCHENER AVENUE DROP OFF, PROCEED AND JOIN BEZEDUINHOUT ROAD DROP OFF, PROCEED AND JOIN KITCHENER AVENUE DROP OFF, PROCEED AND TURN RIGHT INTO TROYE STREET DROP OFF, PROCEED AND JOIN TWIST STREET DROP OFF, AND TURN RIGHT INTO TROYE STREET DROP OFF, PROCEED AND JOIN TWIST STREET DROP OFF, TURN RIGHT INTO NOORD STREET DROP OFF, TURN RIGHT INTO JOHANNESBURG CORNER DE VILLIERS STREET AND CLAIM STREET TEMPORARY ALLOCATED TAXI RANK DROP OFF AND LOAD.

ALLOCATED TAXI RANK, PROCEED AND INTO CLAIM STREET AND TURN LEFT INTO MARKET STREET, RETURN BACK THE SAME ROUTE TO KEMPTON PARK HOLDING AREA TEMPORARY ALLOCATED TAXI RANK.

7.1.1.2 KEMPTON PARK MAIN TAXI RANK (Origin), TEMBISA HOSPITAL TAXI RANK(MAIN LINE) (Destination) -GPEMMKPTA1402A1(1001N71001SE00054660)FROM KEMPTON PARK MAIN TAXI RANK LOAD, INTO KRAAYENBRINK STREET, TURN LEFT INTO PRETORIA ROAD, PROCEED ALONG THE ROUTE DROP OFF AND LOAD, PROCEED STRAIGHT AND TURN LEFT INTO TEMBISA NEW ROAD ALONG THE ROUTE DROP OFF AND LOAD, PROCEED AND JOIN RUTH FIRST DROP OFF AND LOAD, TURN RIGHT INTO ZEPH MOTHOPENG ALONG THE ROUTE DROP OFF AND LOAD, PROCEED AND JOIN GRIFFITHS MXENGE STREET DROP OFF AND LOAD, PROCEED AND JOIN GRIFFITHS MXENGE STREET DROP OFF AND LOAD, PROCEED AND TURN RIGHT INTO FLINT MAZIBUKO STREET DROP OFF AND LOAD, PROCEED INTO TEMBISA HOSPITAL TAXI RANK AT CORNER FLINT MAZIBUKO STREET DROP OFF AND LOAD.

RETURN ROUTE : FROM TEMBISA HOSPITAL TAXI RANK AT CORNER FLINT MAZIBUKO AND SAMORA MACHEL STREET, JOIN SAMORA MACHEL, TURN RIGHT INTO REV RTJ NAMANE STREET ALONG THE ROUTE DROP OFF AND LOAD, RETURN BACK THE SAME ROUTE TO KEMPTON PARK MAIN TAXI RANK.

- 7.1.1.3 KEMPTON PARK HOLDING AREA TEMPORARY ALLOCATED TAXI RANK (Origin), DAVEYTON SQUARE TAXI RANK (Destination) - GPEMMKPTA1416(1001TJ1001TP00054651)FROM KEMPTON PARK HOLDING AREA TEMPORARY ALLOCATED TAXI RANK LOAD TURN RIGHT INTO PRETORIA ROAD TURN LEFT INTO PARKS ROAD (3 OPTIONS) GLADIATOR, CYPRESS AND LANGENHOVEN TURN RIGHT INTO ALBATROS PROCEED STRAIGHT INTO POMONA ROAD PROCEED TO 3RD AVENUE PROCEED STRAIGHT INTO ELM ROAD PROCEED STRAIGHT INTO BIRCH ROAD TURN LEFT INTO ZESFONTEIN ROAD TURN RIGHT INTO GELDENHUIS ROAD TURN RIGHT INTO KERK STREET TURN LEFT INTO LURIE STREET PROCEED STRAIGHT TO JOIN TURTON PROCEED STRAIGHT TO ESSELEN TURN RIGHT INTO EMBUSWENI TO JOIN DAVEYTON SQUARE TAXI RANK DROP OFF AND LOAD, AND RETURN BACK SAME ROUTE TO ISANDO/CROWN CORK TAXI RANK AT FOUNDARY ROAD.
- 7.1.1.3 KEMPTON PARK HOLDING AREA TEMPORARY ALLOCATED TAXI RANK (Origin), ALEXANDRA (WYNBERG) CORNER 4TH STREET AND NORTH STREET (Destination) - GPEMMKPTA1414(1001TJ1001TT10054652)FROM KEMPTON PARK HOLDING AREA TEMPORARY ALLOCATED TAXI RANK LOAD TURN RIGHT INTO PRETORIA TURN RIGHT INTO PLEIN ST6REET TURN RIGHT INTO ZUURFONTEIN ROAD LEFT INTO PARKLAND ROAD LEFT INTO MODDERFONTEIN PROCEED STRAIGHTDROP OFF AND LOAD RIGHT INTO WORDS WORTH PROCEED TO MAIN ROAD PROCEED STRAIGHT INTO CUNNING ROAD DROP OFF AND LOAD PROCEDE STRAIGHT TURN LEFT INTO WYNBERG/ LONDON ROAD PROCEED STRAIGHT TO ARKWRIGHT TURN RIGHT INTO 3RD STREET TURN L EFT DROP OFF AND LOAD AND TURN RIGHT INTO 4TH STREET PROCEED TO ALEXANDRA (WYNBERG) CORNER 4TH STREET AND NORTH STREET.

## ALTERNATIVE ROUTE:

FROM CUNNING ROAD PROCEED STRAIGHT TO 13TH AVENUE DROP OFFR AND LOAD TURN LEFT INTO ROOSEVELDT DROP OFF ALONG THE ROUTE, TURN RIGHT INTO 1ST AVENUE TURN LEFT INTO 2ND STREET TURN LEFT AND TURN RIGHT INTO 4TH STREET AT THE TAXI RANK DROP OFF AND LOAD RETURN SAME ROUTE.

- 7.1.1.3 KEMPTON PARK HOLDING AREA TEMPORARY ALLOCATED TAXI RANK (Origin), POMONA CORNER HIGH STREET AND THOMAS STREET TEMPORARY ALLOCATED TAXI RANK (Destination) -GPEMMKPTA1410(1001TJ1001TR00054650)FROM KEMPTON PARK HOLDING TEMPORARY ALLOCATED TAXI RANK LOAD TURN RIGHT INTO PRETORIA ROAD TURN LEFT INTO PARK STREET TURN RUGHT LANGENHOVEN STREET TURN LEFT INTO ALBATROS PROCEED STRAIGHT TO POMONA ROAD DROP OFF AND LOAD PROCEED STRAIGHT TO 3RD AVENUE PROCEED STRAIGHT TO ELM ROAD TURN RIGHT INTO GLEN GORIE STREET PROCEED TO BENONI TURN RIGHT INTO QUEENSBERY STREET DROP OFF AND LOAD, PROCEED AND TURN LEFT AT THOMAS DROP OFF AND LOAD TURN RIGHT OR LEFT INTO HIGH ROAD DROP OFF AND LOAD PROCEED ON LEFT ON HIGH ROAD TURN RIGHT INTO GREAT NORTH TURN LEFT INTO POMONA ROAD TO JOIN ALBATROS TURN RIGHT CIPRESS STREET AND TURN LEFT TO JOIN PARK STREET OR TURN RIGHT INTO GLADIATOR AND TURN LEFT TO JOIN PARK TURN RIGHT AT PRETORUIS STREET AND LEFT INTO KEMPTON PARK HOLDING AREA.
- 7.1.1.3 KEMPTON PARK MAIN TAXI RANK (Origin), Thohoyandou (Thohayandou) (Destination) -GPEMMKPTA1426-IV(1001N75209HL10186308)/VENDA TAXI RANK (MVUSULUDZO) DESCRIPTION: FROM KEMPTON PARK TAXI RANK JOIN PRETORIA ROAD TURN LEFT JOIN R21, TURN RIGHT INTO N1 PROCEED STRAIGHT INTO KRANSKOP TOLL GATE PROCEED STRAIGHT INTO GROBLER STREET TURN LEFT INTO MARKS STREET PROCEED STRAIGHT AND JOIN LANDROS MARE TURN RIGHT INTO N1 PASS BOTLOKWA TAXI RANK DROP OFF AND PROCEED STRAIGHT ON N1 TO MAKHADO TAXI RANK DOP OFF TURN RIGHT AND JOIN R524 TO THOHOYANDOU TURN LEFT INTO MAIN ROAD TURN RIGHT INTO THE DEPARTMENT OF LABOUR TURN LEFT INTO MVUSULUDZO TAXI RANK DROP OFF AND LOAD RETURN BACK THE SAME ROUTE TO OAKMOOR WEST TAXI

1) AOGPGP0125537 2) M MTOFELA 7401046341080		3) BLOCK 23C, SETHOGA SECTION, TEMBISA, 1632	
<ul><li>3</li><li>4) not available</li></ul>	New OL	5) 1 x 15 (Seatin	ARK TAXI ASSOCIATION
,	New OL	, ,	07
6)		Gazelle Number	EKU - New App 31 (10 Sep 2018)

7.1.) Proposed List of Routes

7.1.1.) Minibus taxi-type service

7.1.1.1. KEMPTON PARK HOLDING AREA TEMPORARY ALLOCATED TAXI RANK (Origin), DAVEYTON SQUARE TAXI RANK (Destination) - GPEMMKPTA1416(1001TJ1001TP00054651)FROM KEMPTON PARK HOLDING AREA TEMPORARY ALLOCATED TAXI RANK LOAD TURN RIGHT INTO PRETORIA ROAD TURN LEFT INTO PARKS ROAD (3 OPTIONS) GLADIATOR, CYPRESS AND LANGENHOVEN TURN RIGHT INTO ALBATROS PROCEED STRAIGHT INTO POMONA ROAD PROCEED TO 3RD AVENUE PROCEED STRAIGHT INTO ELM ROAD PROCEED STRAIGHT INTO BIRCH ROAD TURN LEFT INTO ZESFONTEIN ROAD TURN RIGHT INTO

GELDENHUIS ROAD TURN RIGHT INTO KERK STREET TURN LEFT INTO LURIE STREET PROCEED STRAIGHT TO JOIN TURTON PROCEED STRAIGHT TO ESSELEN TURN RIGHT INTO EMBUSWENI TO JOIN DAVEYTON SQUARE TAXI RANK DROP OFF AND LOAD, AND RETURN BACK SAME ROUTE TO ISANDO/CROWN CORK TAXI RANK AT FOUNDARY ROAD.

- 7.1.1.2. KEMPTON PARK HOLDING AREA TEMPORARY ALLOCATED TAXI RANK (Origin), POMONA CORNER HIGH STREET AND THOMAS STREET TEMPORARY ALLOCATED TAXI RANK (Destination) -GPEMMKPTA1410(1001TJ1001TR00054650)FROM KEMPTON PARK HOLDING TEMPORARY ALLOCATED TAXI RANK LOAD TURN RIGHT INTO PRETORIA ROAD TURN LEFT INTO PARK STREET TURN RUGHT LANGENHOVEN STREET TURN LEFT INTO ALBATROS PROCEED STRAIGHT TO POMONA ROAD DROP OFF AND LOAD PROCEED STRAIGHT TO 3RD AVENUE PROCEED STRAIGHT TO ELM ROAD TURN RIGHT INTO GLEN GORIE STREET PROCEED TO BENONI TURN RIGHT INTO QUEENSBERY STREET DROP OFF AND LOAD, PROCEED AND TURN LEFT AT THOMAS DROP OFF AND LOAD TURN RIGHT OR LEFT INTO HIGH ROAD DROP OFF AND LOAD PROCEED ON LEFT ON HIGH ROAD TURN RIGHT INTO GREAT NORTH TURN LEFT INTO POMONA ROAD TO JOIN ALBATROS TURN RIGHT CIPRESS STREET AND TURN LEFT TO JOIN PARK STREET OR TURN RIGHT INTO GLADIATOR AND TURN LEFT TO JOIN PARK TURN RIGHT AT PRETORUIS STREET AND LEFT INTO KEMPTON PARK HOLDING AREA.
- 7.1.1.3. KEMPTON PARK HOLDING AREA TEMPORARY ALLOCATED TAXI RANK (Origin), JOHANNESBURG CORNER DE VILLIERS STREET AND CLAIM STREET TEMPORARY ALLOCATED TAXI RANK (Destination) GPEMMKPTA1404(1001TJ1001TS10054659)FROM KEMPTON PARK HOLDING AREA TEMPORARY ALLOCATED TAXI RANK LOAD, TURN LEFT INTO PRETORIA ROAD, PROCEED AND TURN RIGHT CENTRAL ROAD, PROCEED AND JOIN VOORTREKKER ROAD, PROCEED AND TURN RIGHT INTO R21, PROCEED STRAIGHT AND JOIN R24, PROCEED AND JOIN N12, PROCEED AND JOIN BROADWAY ROAD DROP OFF, PROCEED AND JOIN KITCHENER AVENUE DROP OFF, PROCEED AND JOIN BEZEDUINHOUT ROAD DROP OFF, PROCEED AND JOIN KITCHENER AVENUE DROP OFF, PROCEED AND JOIN BEZEDUINHOUT ROAD DROP OFF, PROCEED AND JOIN TWIST STREET DROP OFF, TURN RIGHT INTO NOORD STREET DROP OFF, TURN RIGHT INTO JOHANNESBURG CORNER DE VILLIERS STREET AND CLAIM STREET TEMPORARY ALLOCATED TAXI RANK DROP OFF AND LOAD.

ALLOCATED TAXI RANK, PROCEED AND INTO CLAIM STREET AND TURN LEFT INTO MARKET STREET, RETURN BACK THE SAME ROUTE TO KEMPTON PARK HOLDING AREA TEMPORARY ALLOCATED TAXI RANK.

7.1.1.4. ISANDO CROWN CORK TAXI RANK (Origin), KEMPTON PARK HOLDING AREA TEMPORARY ALLOCATED TAXI RANK (Destination) - GPEMMKPTA1417(1001TM1001TJ00054658)FROM KEMPTON PARK HOLDING AREA TEMPORARY ALLOCATED TAXI RANK LOAD, TURN LEFT INTO PRETORIA ROAD, PROCEED AND TURN RIGHT CENTRAL AVENUE, PROCEED AND JOIN VOORTREKKER ROAD, PROCEED AND TURN RIGHT INTO R21, PROCEED STRAIGHT AND JOIN R24, PROCEED AND JOIN N12, PROCEED AND JOIN BROADWAY ROAD DROP OFF, PROCEED AND JOIN KITCHENER AVENUE DROP OFF, PROCEED AND JOIN BEZEDUINHOUT ROAD DROP OFF, PROCEED AND JOIN COMMISSIONER STREET DROP OFF, AND TURN RIGHT INTO TROYE STREET DROP OFF, PROCEED AND JOIN TWIST STREET DROP OFF, TURN RIGHT INTO NOORD STREET DROP OFF, TURN RIGHT INTO JOHANNESBURG CORNER DE VILLIERS STREET AND CLAIM STREET TEMPORARY ALLOCATED TAXI RANK DROP OFF AND LOAD.

RETURN: FROM JOHANNESBURG CORNER DE VILLIERS STREET AND CLAIM STREET TEMPORARY ALLOCATED TAXI RANK, PROCEED AND INTO CLAIM STREET AND TURN LEFT INTO MARKET STREET,

RETURN BACK THE SAME ROUTE UNTIL R24, TURN LEFT INTO BARBARA ROAD, TURN BARBARA ZONE ROAD DROP OFF AND LOAD, PROCEED AND JOIN ANDRE GREYVENSTEIN STREET DROP OFF AND LOAD, TURN LEFT INTO YORK STREET DROP OFF AND LOAD PROCEED AND JOIN PRETORIA ROAD DROP OFF AND LOAD, TURN LEFT INTO KEMPTON PARK HOLDING AREA TEMPORARY ALLOCATED TAXI RANK.

7.1.1.5. KEMPTON PARK HOLDING AREA TEMPORARY ALLOCATED TAXI RANK (Origin), IMPALA TEMPORARY ALLOCATED TAXI RANK (Destination) - GPEMMKPTA1405(1001TJ1001TK00054657)FROM KEMPTON PARK HOLDING AREA TEMPORARY ALLOCATED TAXI RANK LOAD, TURN LEFT INTO PRETORIA ROAD, PROCEED AND TURN RIGHT CENTRAL AVENUE, PROCEED AND JOIN VOORTREKKER ROAD, PROCEED AND TURN LEFT TO JOIN R21, PROCEED STRAIGHT AND TURN LEFT AND TURN RIGHT INTO ATLAS ROAD DROP OFF AND LOAD,TURN RIGHT AND PROCEED STRAIGHT AND TURN RIGHT INTO BONAERO DRIVE, TURN RIGHT AND MAKE A U- TURN , DROP OFF AND LOAD AT SAFAIR FACTORY TURN RIGHT AT JMB HERTZOG PROCEED STRAIGHT AND JOIN TEMPEL HOF SOUTH AND TURN RIGHT INTO ALTLAS TURN RIGHT INTO DENEL AVIATION ,TURN RIGHT INTO ATLAS ROAD ,TURN LEFT INTO FINCH ROAD DROP OFF AND LOAD ,TURN RIGHT INTO REIER ROAD DROP OFF AND LOAD, PROCEED TO JOIN MERCURY STREET, TURN RIGHT INTO ATLAS DROP OFF AND LOAD AT IMPALA TEMPORARY ALLOCATED TAXI RANK RETURN BACK TO JOIN ATLAS ROAD,TURN RIGHT AND TURN LEFT INTO GREAT NORTH PROCEED STRAIGHT AND TURN LEFT TO JOIN POMONA ROAD PROCEED AND JOIN ALBATROS TURN RIGHT CIPRESS STREET AND TURN LEFT TO JOIN PARK STREET OR TURN RIGHT INTO GLADIATOR AND TURN LEFT TO JOIN PARK STREET OR TURN RIGHT INTO GLADIATOR AND TURN LEFT TO JOIN PARK STREET OR TURN RIGHT INTO GLADIATOR AND TURN LEFT TO JOIN PARK STREET OR TURN RIGHT INTO GLADIATOR AND TURN LEFT TO JOIN PARK STREET OR TURN RIGHT INTO GLADIATOR AND TURN LEFT TO JOIN PARK STREET OR

7.1.1.6. KEMPTON PARK HOLDING AREA TEMPORARY ALLOCATED TAXI RANK (Origin), JOHANNESBURG CORNER DE 548

VILLIERS STREET AND CLAIM STREET TEMPORARY ALLOCATED TAXI RANK (Destination) -GPEMMKPTA1404A1(1001TJ1001TS10054656)FROM KEMPTON PARK HOLDING AREA TEMPORARY ALLOCATED TAXI RANK LOAD, TURN LEFT INTO PRETORIA ROAD, PROCEED AND TURN RIGHT CENTRAL AVENUE, PROCEED AND JOIN VOORTREKKER ROAD, PROCEED AND TURN RIGHT INTO R21, PROCEED STRAIGHT AND JOIN R24, PROCEED AND JOIN N12, PROCEED AND JOIN BROADWAY ROAD DROP OFF, PROCEED AND JOIN KITCHENER AVENUE DROP OFF, PROCEED AND JOIN BEZEDUINHOUT ROAD DROP OFF, PROCEED AND JOIN COMMISSIONER STREET DROP OFF, AND TURN RIGHT INTO TROYE STREET DROP OFF, PROCEED AND JOIN TWIST STREET DROP OFF, TURN RIGHT INTO NOORD STREET DROP OFF, TURN RIGHT INTO JOHANNESBURG CORNER DE VILLIERS STREET AND CLAIM STREET TEMPORARY ALLOCATED TAXI RANK DROP OFF AND LOAD.

RETURN: FROM JOHANNESBURG CORNER DE VILLIERS STREET AND CLAIM STREET TEMPORARY ALLOCATED TAXI RANK, PROCEED AND INTO CLAIM STREET AND TURN LEFT INTO MARKET STREET, RETURN BACK THE SAME ROUTE UNTIL R24, TURN LEFT INTO BARBARA ROAD, TURN BARBARA ZONE ROAD DROP OFF AND LOAD, PROCEED AND JOIN ANDRE GREYVENSTEIN STREET DROP OFF AND LOAD, TURN LEFT INTO YORK STREET DROP OFF AND LOAD PROCEED AND JOIN PRETORIA ROAD DROP OFF AND LOAD, TURN LEFT INTO KEMPTON PARK HOLDING AREA TEMPORARY ALLOCATED TAXI RANK.

- 7.1.1.7. KEMPTON PARK HOLDING AREA TEMPORARY ALLOCATED TAXI RANK (Origin), BOKSBURG DUNSWART TAXI RANK (Destination) - GPEMMKPTA1412A1(1001TJ1001TN00054655)FROM KEMPTON PARK HOLDING AREA TEMPORARY ALLOCATED TAXI RANK LOAD TURN RIGHT INTO PRETORIA ROAD TURN LEFT INTO PARK STREET, TURN RIGHT INTO GLADIATOR STREET/ CYPRESS/ LANGENHOVEN STREET TURN RIGHT INTO ALBATROS STREET DROP OFF AND LOAD ALONG THE ROUTE PROCEED STRAIGHT AND TURN AND RIGHT INTO GREAT NORTH TURN RIGHT INTO ATLAS ROAD DROP OFF AND LOAD PROCEED STRAIGHT AND TURN LEFT AND RIGHT INTO MAIN REEF ROAD INTO DUNSWART DROP OFF AND LOAD.
- 7.1.1.8. KEMPTON PARK HOLDING AREA TEMPORARY ALLOCATED TAXI RANK (Origin), BOKSBURG DUNSWART TAXI RANK (Destination) - GPEMMKPTA1412(1001TJ1001TN00054654)FROM KEMPTON PARK HOLDING AREA TEMPORARY ALLOCATED TAXI RANK LOAD TURN LEFT INTO PRETORIA ROAD TURN RIGHT INTO CENTRAL AVENUE TO JOIN VOORTREKKER ROAD, JOIN R21 PROCEED STRAIGHT TO JOIN RIETFONTEIN DROP OFF AND LOAD AT EAST RAND MALL PROCEED STRAIGHT AND DROP OFF ALONG THE ROAD TURN LEFT INTO CARSON STREET TO JOIN MAIN REEF ROAD INTO THE DUNSWART TAXI RANK, RETURN ON R21 TURN LEFT INTO GRIFFITHS STREET DROP OFF TURN RIGHT INTO PRETORIA ROAD DROP OFF PROCEED TO YORK STREET PROCEED STRAIGHT TO PRETORIA ROAD TURN LEFT INTO A HOLDING AREA.
- 7.1.1.9. KEMPTON PARK HOLDING AREA TEMPORARY ALLOCATED TAXI RANK (Origin), BRAKPAN TAXI RANK (Destination) GPEMMKPTA1413(1001TJ10010700054653)FROM KEMPTON PARK HOLDING AREA TEMPORARY ALLOCATED TAXI RANK LOAD TURN LEFT INTO PRETORIA ROAD ,TURN RIGHT INTO CENTRAL AVENUE JOIN VOORTREKKER STREET JOIN R21 PROCEED STRAIGHT TO JOIN N2 TURN LEFT INTO N12 PROCEED STRAIGHT TURN RIGHT INTO SNAKE ROAD,TURN LEFT INTO M46 ROAD PROCEED STRAIGHT DROP OFF AND LOAD ALONG THE ROUTE TURN LEFT INTO BRAKPAN ROAD PROCEED STRAIGHT TO STATION ROAD DROP OFF AND LOAD AT BRAKPAN TAXI RANK AND RETURN BACK SAME ROUTE.
- 7.1.1.1 KEMPTON PARK HOLDING AREA TEMPORARY ALLOCATED TAXI RANK (Origin), ALEXANDRA (WYNBERG) CORNER 4TH STREET AND NORTH STREET (Destination) - GPEMMKPTA1414(1001TJ1001TT10054652)FROM KEMPTON PARK HOLDING AREA TEMPORARY ALLOCATED TAXI RANK LOAD TURN RIGHT INTO PRETORIA TURN RIGHT INTO PLEIN ST6REET TURN RIGHT INTO ZUURFONTEIN ROAD LEFT INTO PARKLAND ROAD LEFT INTO MODDERFONTEIN PROCEED STRAIGHTDROP OFF AND LOAD RIGHT INTO WORDS WORTH PROCEED TO MAIN ROAD PROCEED STRAIGHT INTO CUNNING ROAD DROP OFF AND LOAD PROCEDE STRAIGHT TURN LEFT INTO WYNBERG/ LONDON ROAD PROCEED STRAIGHT TO ARKWRIGHT TURN RIGHT INTO 3RD STREET TURN L EFT DROP OFF AND LOAD AND TURN RIGHT INTO 4TH STREET PROCEED TO ALEXANDRA (WYNBERG) CORNER 4TH STREET AND NORTH STREET.

## ALTERNATIVE ROUTE:

FROM CUNNING ROAD PROCEED STRAIGHT TO 13TH AVENUE DROP OFFR AND LOAD TURN LEFT INTO ROOSEVELDT DROP OFF ALONG THE ROUTE, TURN RIGHT INTO 1ST AVENUE TURN LEFT INTO 2ND STREET TURN LEFT AND TURN RIGHT INTO 4TH STREET AT THE TAXI RANK DROP OFF AND LOAD RETURN SAME ROUTE.

7.1.1.1 KEMPTON PARK HOLDING AREA TEMPORARY ALLOCATED TAXI RANK (Origin), GERMISTON MAIN TAXI RANK (Destination) - GPEMMKPTA1407(1001TJ1001MM00054677)kempKEMPTON PARK HOLDING AREA TEMPORARY ALLOCATED TAXI RANK LOAD TURN RIGHT INTO PRETOTRIA ROAD PROCEED STRAIGHT TO JOIN YORK STREET PROCEED STRAIGHT TO JET PARK ROAD DROP OFF AND LOAD ALONG THE ROUTE TURN RIGHT INTO NORTH REEF, TURN LEFT INTO KRAFT STREET PROCEED STRAIGHT TU ACACIA STREET PROCEED STRAIGHT TO HOMESTEAD STREET TURN RIGHT INTO MAIN REEF ROAD DROP OFF AND LOAD ALONG THE ROUTE TURN LEFT INTO STANLEY STREET DROP OFF AND LOAD ALONG THE ROUTE TURN LEFT INTO STANLEY STREET DROP OFF AND LOAD ALONG THE ROUTE TURN RIGHT INTO KESWICK ROAD PROCEED STRAIGHT TO JOIN VICTORIA ROAD TURN LEFT INTO JACK STREET PROCEED STRAIGHT TO PARK, TURN RIGHT INTO RAILWAY STREET TURN LEFT INTO PLANTATION ROAD TURN RIGHT INTO THE GERMISTON MAIN TAXI RANK.

- 7.1.1.1 TEMBISA HOSPITAL TAXI RANK(MAIN LINE) (Origin), CROYDON TAXI RANK (Destination) -GPEMMKPTA1418(1001SE1001TQ00054676)FROM TEMBISA HOSPITAL LOAD TURN RIGHT INTO SAMORA MARCHEL TURN RIGHT INTO REVEREND NAMANI (3 OPTIONS) MAINLINE, STRAIGHT LINE & RABASOTHO LINE TURN LEFT, OR RIGHT OR STRAIGHT INTO ANDREW MAPHETHO DRIVE PROCEED AND JOIN ZUURFONTEIN ROAD TO JOIN ISANDO ROAD TURN RIGHT INTO BRABAZON INTO CROYDON TAXI RANK DDROP OFF AND LOAD AND RETURN SAME ROUTE TO TEMBISA HOSPITAL TAXI RANK.
- 7.1.1.1 KEMPTON PARK MAIN TAXI RANK (Origin), PHOMOLONG TAXI RANK (Destination) -GPEMMKPTA1406(1001N71001MS00054678)KEMPTON PARK MAIN TAXI RANK LOAD TURN LEFT INTO PRETORIA ROAD PROCEED STRAIGHT AND TURN RIGHT INTO C.R. SWART DRIVE, TO JOIN ZUURFONTEIN ROAD ALONG THE ROUTE DROP OFF AND LOAD PROCEED STRAIGHT TO ANDREW MAPHETO ALONG THE ROUTE DROP OFF AND LOAD ,TURN LEFT INTO S.M. SONGO ROAD DROP OFF AND LOAD ALONG THE ROUTE , TURN LEFT INTO MADUNA DRIVE , TURN RIGHT INTO EDWARD AVENUE TURN LEFT TO PHOMOLONG TAXI RANK RETURN BACK TURN RIGHT INOT EDWARD ROAD TURN RIGHT INTO MADUNA, TURN LEFT INTO S.M.SONGO ,TURN RIGHT INTO ANDREW MAPHETHO TO KEMPTON PARK MAIN TAXI RANK.
- 7.1.1.1 TEMBISA HOSPITAL TAXI RANK(MAIN LINE) (Origin), ISANDO CROWN CORK TAXI RANK (Destination) -GPEMMKPTA1409(1001SE1001TM00054675)FROM TEMBISA HOSPITAL LOAD TURN RIGHT INTO SAMORA MARCHEL TURN RIGHT INTO REVEREND NAMANI (3 OPTIONS) MAINLINE, STRAIGHT LINE & RABASOTHO LINE TURN LEFT, OR RIGHT OR STRAIGHT INTO ANDREW MAPHETHO DRIVE PROCEED AND JOIN ZUURFONTEIN ROAD TO JOIN ISANDO ROAD TURN LEFT INTO BREWERY STREET TURN RIGHT INTO MONTEER STREET DROP OFF AND LOAD TURN RIGHT INTO FONDARY ROAD DROP OFF AND LOAD TO CROWNCORK ISANDO TAXI RANK AND RETURN BACK SAME ROUTE.
- 7.1.1.1 TEMBISA HOSPITAL TAXI RANK(MAIN LINE) (Origin), CROYDON TAXI RANK (Destination) -GPEMMKPTA1418A1(1001SE1001TQ00054674)FROM TEMBISA HOSPITAL LOAD TURN RIGHT INTO SAMORA MARCHEL TURN RIGHT INTO REVEREND NAMANI (3 OPTIONS) MAINLINE, STRAGHT LINE & RABASOTHO LINE TURN LEFT,OR TURN RIGHT OR PROCEED STRAIGHT INTO ANDREW MAPHETHO DRIVE PROCEED AND JOIN ZUURFONTEIN ROAD TO JOIN ISANDO ROAD TURN RIGHT INTO SERENA STREET DROP OFF AND LOAD ALONG THE ROUTE,TURN RIGHT INTO JACOB LOOTS PROCEED STRAIGHT INTO MAJOR MILLER, MAKE A U-TURN RETURN SAME ROUTE TILL TURN RIGHT INTO ISANDO ROAD TURN RIGHT INTO BRABAZON TO JOIN CROYDON TAXI RANK DROP OFF AND LOAD AND RETURN BACK SAME ROUTE TO TEMBISA HOSPITAL TAXI RANK.
- 7.1.1.1 TEMBISA HOSPITAL TAXI RANK(MAIN LINE) (Origin), ELANDSFONTEIN TEMPORARY ALLOCATED TAXI RANK (Destination) - GPEMMKPTA1415(1001SE1001TO00054673)FROM TEMBISA HOSPITAL LOAD TURN RIGHT INTO SAMORA MARCHEL TURN RIGHT INTO REVEREND NAMANI (3 OPTIONS) MAINLINE, STRAGHT LINE & RABASOTHO LINE TURN LEFT, OR RIGHT OR STRAIGHT INTO ANDREW MAPHETHO DRIVE PROCEED AND JOIN ZUURFONTEIN ROAD TO JOIN ISANDO ROAD PROCEED STRAIGHT DROP OFF AND LOAD TURN LEFT INTO DIESEL STREET TURN RIGHT INTO HATTINGH STREET PROCEED STRAIGHT INTO PROCEED STRAIGHT INTO CORNER KRAFT AND AMBER STREET ALONG THE ROUTE DROP OFF AND LOAD AND RETURN SAME ROUTE.
- 7.1.1.1 TEMBISA HOSPITAL TAXI RANK(MAIN LINE) (Origin), SPARTAN INDUSTRIAL AREA CORNER FITTER AND GREEN ROAD (Destination) - GPEMMKPTA1408(1001SE1001TL00054672)FROM TEMBISA HOSPITAL LOAD TURN RIGHT INTO SAMORA MARCHEL TURN RIGHT INTO REVEREND NAMANI (3 OPTIONS) MAINLINE, STRAGHT LINE & RABASOTHO LINE TURN LEFT AND RIGHT INTO ANDREW MAPHETHO DRIVE PROCEED AND JOIN ZUURFONTEIN ROAD TURN RIGHT INTO PLEIN STREET DROP OF AND LOAD TURN LEFT INTO LOVATO STREET TURN RIGHT INTO FOREMAN DROP OFF AND LOAD TURN LEFT INTO VUURSLAG STREET DROP OFF AND LOAD BACK INTO FOREMAN PROCEED UNTIL JOIN PLEIN ROAD DROP OFF AND LOAD TURN RIGHT INTO CHESTNUT STREET DROP OFF AND LOAD OR PROCEED TO NEWTON STREET DROP OFF AND LOAD OR TURN INTO KELVIN ROAD DROP OFF AND LOADS TO JOIN CORNER FITTER ROAD AND CHESTNUT DROP OFF AND LOAD.
- 7.1.1.1 KEMPTON PARK MAIN TAXI RANK (Origin), MIDRAND MAIN TAXI RANK (Destination) -GPEMMKPTA1411(1001N71001KO10054671)FROM KEMPTON PARK MAIN TAXI RANK LOAWD TURN RIGHT INTO KRAAYENBRINK TURN LEFT INTO PRETORIA OLD TURN LEFT INTO C.R.SWART PROCEED STRAIGHT IN TO ZUURFONTEIN TURN LEFT INTO ALLANDALE ROAD TURN RIGHT INTO R101 TURN LEFT INTO SUTTIE ROAD PROCEED STRAGHT TO JOIN JAMES STREET TURN RIGHT INTO OLD PRETORIA ROAD DROP OFF AND LOAQD PROCEED STRAIGHT AND TURN RIGHT INTO SOUTH STREET AND TURN LEFT INTO MARKET STREET TO MIDRAND TAXI RANK RETURN BACK SAME ROUTE.
- 7.1.1.1 KEMPTON PARK MAIN TAXI RANK (Origin), TEMBISA HOSPITAL TAXI RANK(MAIN LINE) (Destination) -GPEMMKPTA1402(1001N71001SE00054670)FROM KEMPTON PARK MAIN TAXI RANK LOAD, TURN LEFT INTO PRETORIA ROAD PROCEED AND TURN LEFT INTO C.R SWART, PROCEED STRAIGHT AND JOIN ZUURFONTEIN ROAD ALONG THE ROUTE DROP OFF AND LOAD, PROCEED STRAIGHT AND JOIN ANDREW MAPHETHU DRIVE DROP OFF AND LOAD, PROCEED ON ANDREW MAPHETHU ALONG THE ROUTE PASS THE FOLLOWING PLACES: MTHAMBEKA, SANGWENI, THITENG, LEKANENG, MPHO, ISIVANA, ISIZIBA, ENDULWENI ALONG THE 550

This gazette is also available free online at www.gpwonline.co.za

ROUTE DROP OFF AND LOAD, PROCEED AND TURN RIGHT INTO HLAHLANDLELA STREET DROP OFF, PROCEED AND TURN RIGHT INTO SAM MOLELE STREET DROP OFF, PROCEED AND TURN RIGHT INTO BRIAN MAZIBUKO DRIVE DROP OFF, PROCEED STRAIGHT UNTIL T-JUNCTION TURN RIGHT INTO REV RTJ NAMANE DRIVE DROP OFF AND LOAD, PROCEED TURN LEFT INTO RUTH FIRST STREET DROP OFF AND LOAD, PROCEED TURN RIGHT INTO ZEPH MOTHOPENG STREET DROP OFF AND LOAD, PROCEED AND JOIN GRIFFITHS MXENGE STREET DROP OFF AND LOAD, PROCEED AND TURN RIGHT INTO FLINT MAZIBUKO STREET DROP OFF AND LOAD, PROCEED INTO TEMBISA HOSPITAL TAXI RANK AT CORNER FLINT MAZIBUKO STREET AND SAMORA MACHEL STREET DROP OFF AND LOAD. IN RETURN: FROM TEMBISA HOSPITAL TAXI RANK AT CORNER FLINT MAZIBUKO AND SAMORA MACHEL STREET, TURN RIGHT INTO REV RTJ NAMANE AND RETURN BACK THE SAME ROUTE TO KEMPTON PARK MAIN TAXI RANK.

- 7.1.1.2 KEMPTON PARK MAIN TAXI RANK (Origin), RABIE RIDGE TAXI RANK (Destination) -GPEMMKPTA1401(1001N71001TI00054669)FROM KEMPTON PARK MAIN TAXI RANK LOAD, TURN LEFT INTO PRETORIA ROAD PROCEED AND TURN LEFT INTO C.R SWART, PROCEED STRAIGHT AND JOIN ZUURFONTEIN ROAD ALONG THE ROUTE DROP OFF AND LOAD, PROCEED STRAIGHT AND TURN LEFT INTO MODDERFONTEIN ROAD DROP OFF, PROCEED AND TURN RIGHT INTO RIETDUIKER ROAD DROP OFF, TURN LEFT KRAAI STREET DROP OFF, TURN LEFT INTO RABIE RIDGE TAXI RANK, DROP OFF AND LOAD RETURN BACK THE SAME ROUTE TO KEMPTON PARK MAIN TAXI RANK.
- 7.1.1.2 KEMPTON PARK MAIN TAXI RANK (Origin), TEMBISA HOSPITAL TAXI RANK(MAIN LINE) (Destination) -GPEMMKPTA1402A1(1001N71001SE00054660)FROM KEMPTON PARK MAIN TAXI RANK LOAD, INTO KRAAYENBRINK STREET, TURN LEFT INTO PRETORIA ROAD, PROCEED ALONG THE ROUTE DROP OFF AND LOAD, PROCEED STRAIGHT AND TURN LEFT INTO TEMBISA NEW ROAD ALONG THE ROUTE DROP OFF AND LOAD, PROCEED AND JOIN RUTH FIRST DROP OFF AND LOAD, TURN RIGHT INTO ZEPH MOTHOPENG ALONG THE ROUTE DROP OFF AND LOAD, PROCEED AND JOIN GRIFFITHS MXENGE STREET DROP OFF AND LOAD, PROCEED AND JOIN GRIFFITHS MXENGE STREET DROP OFF AND LOAD, PROCEED AND TURN RIGHT INTO FLINT MAZIBUKO STREET DROP OFF AND LOAD, PROCEED INTO TEMBISA HOSPITAL TAXI RANK AT CORNER FLINT MAZIBUKO STREET DROP OFF AND LOAD.

RETURN ROUTE : FROM TEMBISA HOSPITAL TAXI RANK AT CORNER FLINT MAZIBUKO AND SAMORA MACHEL STREET, JOIN SAMORA MACHEL, TURN RIGHT INTO REV RTJ NAMANE STREET ALONG THE ROUTE DROP OFF AND LOAD, RETURN BACK THE SAME ROUTE TO KEMPTON PARK MAIN TAXI RANK.

- 7.1.1.2 KEMPTON PARK HOLDING AREA TEMPORARY ALLOCATED TAXI RANK (Origin), Witbank (Witbank) (Destination) -GPEMMKPTA1410INP(1001TJ8203FF10178431)FROM KEMPTON PARK HOLDING AREA TURN RIGHT TO CENTRAL AVENUE TRAIGHT TO JOIN R21 AND PROCEED STRAIGHT TURN RIGHT TO JOIN M87 PROCEED STRAIGHT TO TURN RIGHT TO R50 TURN LEFT TO BAPSFONTEIN R25 PROCEED TO BRONKHORSPRUIT TURN RIGHT TO JOIN N4 HIGHWAY, PROCEED AND JOIN MAIN STREET, PROCEED STRAIGHT TO WITBANK TAXI RANK AND RETURN TO THE SAME ROUTE.
  B.FROM KEMPTON PARK HOLDING AREA TURN RIGHT TO CENTRAL AVENUE STRAIGHT TO JOIN R21 TURN RIGHT TO JOIN ATLAS ROAD TURN LEFT TO JOIN N12 TURN HIGH WAY PROCEED STRAIGHT TO WITBANK TAXI RANK AND RETURN TO THE SAME.
- 7.1.1.2 KEMPTON PARK MAIN TAXI RANK (Origin), Moletlane Village (Lepelle-Nkumpi Rural) (Destination) -GPEMMKPTA1412A(1001N7520AKX10184123)FROM KEMPTON PARK HOLDING AREA TURN RIGHT TO CENTRAL AVENUE

STRAIGHT TO JOIN R21PROCEED STRAIGHT TURN OFF TO JOIN N1 HIGHWAY PROCEED STRAIGHT TURN RIGHT TO SETLERS ROAD TURN LEFT TO CRECY R516 TURN LEFT TO RPEDTAN R516 PROCEED STRAIGHT TO MOLETLANE VILLAGE DISCO RANK AND PROCEED

- 7.1.1.2 KEMPTON PARK HOLDING AREA TEMPORARY ALLOCATED TAXI RANK (Origin), Witbank (Witbank) (Destination) -GPEMMKPTA1410A1INP(1001TJ8203FF10184570) FROM KEMPTON PARK HOLDING AREA TURN RIGHT TO CENTRAL AVENUE STRAIGHT TO JOIN R21 TURN RIGHT TO JOIN ATLAS ROAD TURN LEFT TO JOIN N12, PROCEED AND OFFRAMP INTO R555, TURN RIGHT INTO MAIN STREET AND PROCEED STRAIGHT TO WITBANK TAXI RANK AND RETURN TO THE SAME.
- 7.1.1.2 KEMPTON PARK HOLDING AREA TEMPORARY ALLOCATED TAXI RANK (Origin), Kwamhlanga (Kwamahlanga) (Destination) GPEMMKPTA1419INP(1001TJ8201D610184571)

FROM KEMPTON PARK HOLDING AREA TURN RIGHT TO CENTRAL AVENUE STRAIGHT TO JOIN R21 PROCEED STRAIGHT TURN RIGHT TO M87 PROCEED STRAIGHT TURN RIGHT R50 BAPSFONTEIN TURN LEFT TO R568 TURN RIGHT TO JOIN ATLAS ROAD TURN LEFT TO JOIN N25 PROCEED STRAIGHT TURN LEFT TO R568 EKANDUSTRIA PROCEED STRAIGHT TO KWA-MHLANGA TURN RIGHT TO JOIN MOLOTO ROAD PROCEED STRAIGHT TO SIYABUSWA TAXI RANK RETURN THE SAME ROUTE.

7.1.1.2 KEMPTON PARK MAIN TAXI RANK (Origin), Schoemansdal (Nkomazi Rural) (Destination) -GPEMMKPTA1426-INP(1001N78207AA10186168)FROM KEMPTON PARK MAIN TAXI RANK, PRETORIA ROAD TO SCHOEMANSDAL JUNCTION SHOPPING PLAZA TAXI RANK IN MPUMALANGA PROVINCE.

FROM KEMPTON PARK MAIN TAXI RANK PRETORIA ROAD, TURN RIGHT CENTRAL AVE AND JOIN R21 FREE WAY OFF RAMP INTO ATLAS ROAD, PROCEED STRAIGHT AND TURN LEFT INTO N12 WITBANK FREE WAY, PROCEED STRAIGHT INTO N4 MIDDLEBURG TOLL ROUTE PROCEED STRAIGHT AND PASS MACHADO TOLL GATE INTO N4 ROUTE AND PASS NELSPRUIT CBD, CROSS OVER R40 INTO SAMORA MICHEL DRIVE, PROCEED INTO N4 PASS KANYAMAZANE AND MATSULA OFF RAMP INTO KHOMAZI TOLL PLAZA GATE STRAIGHT WITH N4 PASS MALELANA AIR STREET AND DROP OFF PROCEED AND TURN LEFT INTO JEPPES REEF R570, PROCEED STRAIGHT TO SCHOEMANSDAL JUNCTION SHOPPING PLAZA TAXI RANK, DROP OFF AND LOAD AS PER ARRANGEMENT AND RETURN WITH THE SAME ROUTE TO KEMPTON PARK TAXI RANK.

- 7.1.1.2 KEMPTON PARK MAIN TAXI RANK (Origin), Thohoyandou (Thohayandou) (Destination) -GPEMMKPTA1426-IV(1001N75209HL10186308)VENDA TAXI RANK (MVUSULUDZO) DESCRIPTION: FROM KEMPTON PARK TAXI RANK JOIN PRETORIA ROAD TURN LEFT JOIN R21, TURN RIGHT INTO N1 PROCEED STRAIGHT INTO KRANSKOP TOLL GATE PROCEED STRAIGHT INTO GROBLER STREET TURN LEFT INTO MARKS STREET PROCEED STRAIGHT AND JOIN LANDROS MARE TURN RIGHT INTO N1 PASS BOTLOKWA TAXI RANK DROP OFF AND PROCEED STRAIGHT ON N1 TO MAKHADO TAXI RANK DOP OFF TURN RIGHT AND JOIN R524 TO THOHOYANDOU TURN LEFT INTO MAIN ROAD TURN RIGHT INTO THE DEPARTMENT OF LABOUR TURN LEFT INTO MVUSULUDZO TAXI RANK DROP OFF AND LOAD RETURN BACK THE SAME ROUTE TO OAKMOOR WEST TAXI
- 7.1.1.2 KEMPTON PARK HOLDING AREA TEMPORARY ALLOCATED TAXI RANK (Origin), PIETERSBURG RSA TAXI RANK (Destination) - GPEMMKPTA1424INP(1001TJ50022Y10184576)FROM KEMPTON PARK HOLDING AREA TURN RIGHT TO CENTRAL AVENUE STRAIGHT TO JOIN R21, PROCEED STRAIGHT TO MOKOPANE, PROCEED STRAIGHT TO NABOOM SPRUIT AND PROCEED STRAIGHT TO POTGIETERSRUS PROCEED STRAIGHT TO PIETERSBURG PICK N PAY TAXI RANK AND RETURN THE THE SAME ROUTE.
- 7.1.1.2 KEMPTON PARK MAIN TAXI RANK (Origin), Schoemansdal (Nkomazi Rural) (Destination) -GPEMMKPTA1426INP(1001N78207AA10186167)FROM KEMPTON PARK MAIN TAXI RANK, PRETORIA ROAD TO SCHOEMANSDAL JUNCTION SHOPPING PLAZA TAXI RANK IN MPUMALANGA PROVINCE.

FROM KEMPTON PARK MAIN TAXI RANK PRETORIA ROAD, TURN RIGHT CENTRAL AVE AND JOIN R21 FREE WAY OFF RAMP INTO ATLAS ROAD, PROCEED STRAIGHT AND TURN LEFT INTO N12 WITBANK FREE WAY, PROCEED STRAIGHT INTO N4 MIDDLEBURG TOLL ROUTE PROCEED STRAIGHT AND PASS MACHADO TOLL GATE INTO N4 ROUTE AND PASS NELSPRUIT CBD, CROSS OVER R40 INTO SAMORA MICHEL DRIVE, PROCEED INTO N4 PASS KANYAMAZANE AND MATSULA OFF RAMP INTO KHOMAZI TOLL PLAZA GATE STRAIGHT WITH N4 PASS MALELANA AIR STREET AND DROP OFF PROCEED AND TURN LEFT INTO JEPPES REEF R570, PROCEED STRAIGHT TO SCHOEMANSDAL JUNCTION SHOPPING PLAZA TAXI RANK, DROP OFF AND LOAD AS PER ARRANGEMENT AND RETURN WITH THE SAME ROUTE TO KEMPTON PARK TAXI RANK.

- 7.1.1.3 KEMPTON PARK HOLDING AREA TEMPORARY ALLOCATED TAXI RANK (Origin), Bushbuckridge (Bushbuckridge Rural) (Destination) GPEMMKPTA1422INP(1001TJ820AMP10184574)FROM KEMPTON PARK HOLDING AREA TURN RIGHT TO CENTRAL AVENUE STRAIGHT TO JOIN R21 PROCEED STRAIGHT TURN RIGHT TO M87 PROCEED STRAIGHT AND TURN RIGHT TO R50 BAPSFONTEIN TURN LEFT R25 PROCEED STRAIGHT TO WITBANK AND PROCEED STRAIGHT TO BRONKHORSPRUIT TURN RIGHT TO JOIN N4 HIGH WAY PROCEED STRAIGHT TO WITBANK AND PROCEED STRAIGHT TO BELFAST PROCEED STRAIGHT TO NELSPRUIT AND TURN LEFT TO R40 STRAIGHT TO HAZEYVIEW AND STRAIGHT TO BUSHBUCKRIDGE PROCEED STRAIGHT TO ACORNHOEK TAXI RANK AND RETURN THE SAME ROUTE.
- 7.1.1.3 KEMPTON PARK HOLDING AREA TEMPORARY ALLOCATED TAXI RANK (Origin), Acomhoek (Bushbuckridge Rural) (Destination) - GPEMMKPTA1423INP(1001TJ8209C110184575)FROM KEMPTON PARK HOLDING AREA TURN RIGHT TO CENTRAL AVENUE STRAIGHT TO JOIN R21 TURN RIGHT ATLAS ROAD AND TURN LEFT TO JOIN N12 HIGHWAY STRAIGHT TO WITBANK AND STRAIGHT TO BELFAST AND TURN LEFT TO R33 AND TURN RIGHT TO R540 DULLSTROOM AND TURN LEFT TO MASHISHI VOORTREKKER STREET TURN RIGHT TO DECLERO STREET AND PROCEED STRAIGHT TO LYDENBURG AND PROCEED STRAIGHT TO R36 OHRIGSTAD TURN RIGHT TO R53 STRAIGHT TO ACORNHOEK TAXI RANK AND RETURN THE SAME ROUTE.

7.1.1.3 KEMPTON PARK HOLDING AREA TEMPORARY ALLOCATED TAXI RANK (Origin), Kwamhlanga NU (Kwamahlanga) (Destination) - GPEMMNKPTA1420INP(1001TJ8201D510184572)FROM KEMPTON PARK HOLDING AREA TURN RIGHT TO CENTRAL AVENUE STRAIGHT TO JOIN R21 PROCEED STRAIGHT TURN RIGHT TO JOIN N1 HIGHWAY PROCEED STRAIGHT TURN RIGHT TO ZAMBESI DRIVE AND TURN LEFT TO JOIN MOLOTO ROAD AND PROCEED STRAIGHT TO KWA-MHLANGA TAXI RANK AND RETURN THE SAME ROUTE.

7.1.1.3 KEMPTON PARK HOLDING AREA TEMPORARY ALLOCATED TAXI RANK (Origin), Lebowakgomo (Lepelle-Nkumpi Rural) (Destination) - GPEMMKPTA1421INP(1001TJ52097V10184573)FROM KEMPTON PARK HOLDING AREA TURN RIGHT TO CENTRAL AVENUE STRAIGHT TO JOIN R21 PROCEED STRAIGHT TURN RIGHT TO M87 PROCEED STRAIGHT AND TURN RIGHT TO R50 BAPSFONTEIN TURN LEFT R25 PROCEED STRAIGHT TURN LEFT TO R568 ENKANDUSTRIA PROCEED STRAIGHT TO KWA-MHLANGA TURN RIGHT TO JOIN MOLOTO ROAD PROCEED STRAIGHT TO MARBLE HULL TURN LEFT YO R518 PROCEED STRAIGHT TO MOLETLANE VILLAGE DISCO RANK, PROCEED STRAIGHT TURN RIGHT TO LEBOWAKGOMO AND STRAIGHT TO PODINGWANE 1&2 AND RETURN TO THE SAME ROUTE.

- 1) AOGPGP0125537 2) M MTOFELA 7401046341080<br/>53) BLOCK 23C, SETHOGA SECTION, TEMBISA, 1632<br/>KEMPTON PARK TAXI ASSOCIATION4) not availableNew OL5) 1 x 15 (Seating)6)Gazette Number:EKU New App 31 (10 Sep 2018)
- 7.1.) Proposed List of Routes
- 7.1.1.) Minibus taxi-type service
- 7.1.1.1. KEMPTON PARK HOLDING AREA TEMPORARY ALLOCATED TAXI RANK (Origin), Kwamhlanga (Kwamahlanga) (Destination) GPEMMKPTA1419INP(1001TJ8201D610184571)

FROM KEMPTON PARK HOLDING AREA TURN RIGHT TO CENTRAL AVENUE STRAIGHT TO JOIN R21 PROCEED STRAIGHT TURN RIGHT TO M87 PROCEED STRAIGHT TURN RIGHT R50 BAPSFONTEIN TURN LEFT TO R568 TURN RIGHT TO JOIN ATLAS ROAD TURN LEFT TO JOIN N25 PROCEED STRAIGHT TURN LEFT TO R568 EKANDUSTRIA PROCEED STRAIGHT TO KWA-MHLANGA TURN RIGHT TO JOIN MOLOTO ROAD PROCEED STRAIGHT TO SIYABUSWA TAXI RANK RETURN THE SAME ROUTE.

7.1.1.2. KEMPTON PARK HOLDING AREA TEMPORARY ALLOCATED TAXI RANK (Origin), Kwamhlanga NU (Kwamahlanga) (Destination) - GPEMMNKPTA1420INP(1001TJ8201D510184572)FROM KEMPTON PARK HOLDING AREA TURN RIGHT TO CENTRAL AVENUE STRAIGHT TO JOIN R21 PROCEED STRAIGHT TURN RIGHT TO JOIN N1 HIGHWAY PROCEED STRAIGHT TURN RIGHT TO ZAMBESI DRIVE AND TURN LEFT TO JOIN MOLOTO ROAD AND PROCEED STRAIGHT TO KWA-MHLANGA TAXI RANK AND RETURN THE SAME ROUTE.

7.1.1.3. KEMPTON PARK HOLDING AREA TEMPORARY ALLOCATED TAXI RANK (Origin), Lebowakgomo (Lepelle-Nkumpi Rural) (Destination) - GPEMMKPTA1421INP(1001TJ52097V10184573)FROM KEMPTON PARK HOLDING AREA TURN RIGHT TO CENTRAL AVENUE STRAIGHT TO JOIN R21 PROCEED STRAIGHT TURN RIGHT TO M87 PROCEED STRAIGHT AND TURN RIGHT TO R50 BAPSFONTEIN TURN LEFT R25 PROCEED STRAIGHT TURN LEFT TO R568 ENKANDUSTRIA PROCEED STRAIGHT TO KWA-MHLANGA TURN RIGHT TO JOIN MOLOTO ROAD PROCEED STRAIGHT TO MARBLE HULL TURN LEFT YO R518 PROCEED STRAIGHT TO MOLETLANE VILLAGE DISCO RANK, PROCEED STRAIGHT TURN RIGHT TO LEBOWAKGOMO AND STRAIGHT TO PODINGWANE 1&2 AND RETURN TO THE SAME ROUTE.

- 7.1.1.4. KEMPTON PARK HOLDING AREA TEMPORARY ALLOCATED TAXI RANK (Origin), Bushbuckridge (Bushbuckridge Rural) (Destination) - GPEMMKPTA1422INP(1001TJ820AMP10184574)FROM KEMPTON PARK HOLDING AREA TURN RIGHT TO CENTRAL AVENUE STRAIGHT TO JOIN R21 PROCEED STRAIGHT TURN RIGHT TO M87 PROCEED STRAIGHT AND TURN RIGHT TO R50 BAPSFONTEIN TURN LEFT R25 PROCEED STRAIGHT TO BRONKHORSPRUIT TURN RIGHT TO JOIN N4 HIGH WAY PROCEED STRAIGHT TO WITBANK AND PROCEED STRAIGHT TO BELFAST PROCEED STRAIGHT TO NELSPRUIT AND TURN LEFT TO R40 STRAIGHT TO HAZEYVIEW AND STRAIGHT TO BUSHBUCKRIDGE PROCEED STRAIGHT TO ACORNHOEK TAXI RANK AND RETURN THE SAME ROUTE.
- 7.1.1.5. KEMPTON PARK HOLDING AREA TEMPORARY ALLOCATED TAXI RANK (Origin), Acornhoek (Bushbuckridge Rural)

(Destination) - GPEMMKPTA1423INP(1001TJ8209C110184575)FROM KEMPTON PARK HOLDING AREA TURN RIGHT TO CENTRAL AVENUE

STRAIGHT TO JOIN R21 TURN RIGHT ATLAS ROAD AND TURN LEFT TO JOIN N12 HIGHWAY STRAIGHT TO WITBANK AND STRAIGHT TO BELFAST AND TURN LEFT TO R33 AND TURN RIGHT TO R540 DULLSTROOM AND TURN LEFT TO MASHISHI VOORTREKKER STREET TURN RIGHT TO DECLERO STREET AND PROCEED STRAIGHT TO LYDENBURG AND PROCEED STRAIGHT TO R36 OHRIGSTAD TURN RIGHT TO R53 STRAIGHT TO ACORNHOEK TAXI RANK AND RETURN THE SAME ROUTE.

- 7.1.1.6. KEMPTON PARK HOLDING AREA TEMPORARY ALLOCATED TAXI RANK (Origin), PIETERSBURG RSA TAXI RANK (Destination) - GPEMMKPTA1424INP(1001TJ50022Y10184576)FROM KEMPTON PARK HOLDING AREA TURN RIGHT TO CENTRAL AVENUE STRAIGHT TO JOIN R21, PROCEED STRAIGHT TO MOKOPANE, PROCEED STRAIGHT TO NABOOM SPRUIT AND PROCEED STRAIGHT TO POTGIETERSRUS PROCEED STRAIGHT TO PIETERSBURG PICK N PAY TAXI RANK AND RETURN THE THE SAME ROUTE.
- 7.1.1.7. KEMPTON PARK MAIN TAXI RANK (Origin), Schoemansdal (Nkomazi Rural) (Destination) -GPEMMKPTA1426INP(1001N78207AA10186167)FROM KEMPTON PARK MAIN TAXI RANK, PRETORIA ROAD TO SCHOEMANSDAL JUNCTION SHOPPING PLAZA TAXI RANK IN MPUMALANGA PROVINCE.

FROM KEMPTON PARK MAIN TAXI RANK PRETORIA ROAD, TURN RIGHT CENTRAL AVE AND JOIN R21 FREE WAY OFF RAMP INTO ATLAS ROAD, PROCEED STRAIGHT AND TURN LEFT INTO N12 WITBANK FREE WAY, PROCEED STRAIGHT INTO N4 MIDDLEBURG TOLL ROUTE PROCEED STRAIGHT AND PASS MACHADO TOLL GATE INTO N4 ROUTE AND PASS NELSPRUIT CBD, CROSS OVER R40 INTO SAMORA MICHEL DRIVE, PROCEED INTO N4 PASS KANYAMAZANE AND MATSULA OFF RAMP INTO KHOMAZI TOLL PLAZA GATE STRAIGHT WITH N4 PASS MALELANA AIR STREET AND DROP OFF PROCEED AND TURN LEFT INTO JEPPES REEF R570, PROCEED STRAIGHT TO SCHOEMANSDAL JUNCTION SHOPPING PLAZA TAXI RANK, DROP OFF AND LOAD AS PER ARRANGEMENT AND RETURN WITH THE SAME ROUTE TO KEMPTON PARK TAXI RANK.

7.1.1.8. KEMPTON PARK MAIN TAXI RANK (Origin), Schoemansdal (Nkomazi Rural) (Destination) -GPEMMKPTA1426-INP(1001N78207AA10186168)FROM KEMPTON PARK MAIN TAXI RANK, PRETORIA ROAD TO SCHOEMANSDAL JUNCTION SHOPPING PLAZA TAXI RANK IN MPUMALANGA PROVINCE.

FROM KEMPTON PARK MAIN TAXI RANK PRETORIA ROAD, TURN RIGHT CENTRAL AVE AND JOIN R21 FREE WAY OFF RAMP INTO ATLAS ROAD, PROCEED STRAIGHT AND TURN LEFT INTO N12 WITBANK FREE WAY, PROCEED STRAIGHT INTO N4 MIDDLEBURG TOLL ROUTE PROCEED STRAIGHT AND PASS MACHADO TOLL GATE INTO N4 ROUTE AND PASS NELSPRUIT CBD, CROSS OVER R40 INTO SAMORA MICHEL DRIVE, PROCEED INTO N4 PASS KANYAMAZANE AND MATSULA OFF RAMP INTO KHOMAZI TOLL PLAZA GATE STRAIGHT WITH N4 PASS MALELANA AIR STREET AND DROP OFF PROCEED AND TURN LEFT INTO JEPPES REEF R570, PROCEED STRAIGHT TO SCHOEMANSDAL JUNCTION SHOPPING PLAZA TAXI RANK, DROP OFF AND LOAD AS PER ARRANGEMENT AND RETURN WITH THE SAME ROUTE TO KEMPTON PARK TAXI RANK.

7.1.1.9. KEMPTON PARK MAIN TAXI RANK (Origin), Moletlane Village (Lepelle-Nkumpi Rural) (Destination) -GPEMMKPTA1412A(1001N7520AKX10184123)FROM KEMPTON PARK HOLDING AREA TURN RIGHT TO CENTRAL AVENUE

STRAIGHT TO JOIN R21PROCEED STRAIGHT TURN OFF TO JOIN N1 HIGHWAY PROCEED STRAIGHT TURN RIGHT TO SETLERS ROAD TURN LEFT TO CRECY R516 TURN LEFT TO RPEDTAN R516 PROCEED STRAIGHT TO MOLETLANE VILLAGE DISCO RANK AND PROCEED

- 7.1.1.1 KEMPTON PARK HOLDING AREA TEMPORARY ALLOCATED TAXI RANK (Origin), Witbank (Witbank) (Destination) -GPEMMKPTA1410A1INP(1001TJ8203FF10184570) FROM KEMPTON PARK HOLDING AREA TURN RIGHT TO CENTRAL AVENUE STRAIGHT TO JOIN R21 TURN RIGHT TO JOIN ATLAS ROAD TURN LEFT TO JOIN N12, PROCEED AND OFFRAMP INTO R555, TURN RIGHT INTO MAIN STREET AND PROCEED STRAIGHT TO WITBANK TAXI RANK AND RETURN TO THE SAME.
- 7.1.1.1 KEMPTON PARK HOLDING AREA TEMPORARY ALLOCATED TAXI RANK (Origin), Witbank (Witbank) (Destination) -GPEMMKPTA1410INP(1001TJ8203FF10178431)FROM KEMPTON PARK HOLDING AREA TURN RIGHT TO CENTRAL AVENUE TRAIGHT TO JOIN R21 AND PROCEED STRAIGHT TURN RIGHT TO JOIN M87 PROCEED STRAIGHT TO TURN RIGHT TO R50 TURN LEFT TO BAPSFONTEIN R25 PROCEED TO BRONKHORSPRUIT TURN RIGHT TO JOIN N4 HIGHWAY, PROCEED AND JOIN MAIN STREET, PROCEED STRAIGHT TO WITBANK TAXI RANK AND RETURN TO THE SAME ROUTE.
  B.FROM KEMPTON PARK HOLDING AREA TURN RIGHT TO CENTRAL AVENUE STRAIGHT TO JOIN R21 TURN RIGHT TO JOIN ATLAS ROAD TURN LEFT TO JOIN N12 TURN HIGH WAY PROCEED STRAIGHT TO WITBANK

TAXI RANK AND RETURN TO THE SAME.

- 7.1.1.1 KEMPTON PARK MAIN TAXI RANK (Origin), TEMBISA HOSPITAL TAXI RANK(MAIN LINE) (Destination) -GPEMMKPTA1402(1001N71001SE00054670)FROM KEMPTON PARK MAIN TAXI RANK LOAD, TURN LEFT INTO PRETORIA ROAD PROCEED AND TURN LEFT INTO C.R SWART, PROCEED STRAIGHT AND JOIN ZUURFONTEIN ROAD ALONG THE ROUTE DROP OFF AND LOAD, PROCEED STRAIGHT AND JOIN ANDREW MAPHETHU DRIVE DROP OFF AND LOAD, PROCEED ON ANDREW MAPHETHU ALONG THE ROUTE PASS THE FOLLOWING PLACES: MTHAMBEKA, SANGWENI, THITENG, LEKANENG, MPHO, ISIVANA, ISIZIBA, ENDULWENI ALONG THE ROUTE DROP OFF AND LOAD, PROCEED AND TURN RIGHT INTO HLAHLANDLELA STREET DROP OFF PROCEED AND TURN RIGHT INTO SAM MOLELE STREET DROP OFF, PROCEED AND TURN RIGHT INTO BRIAN MAZIBUKO DRIVE DROP OFF, PROCEED STRAIGHT UNTIL T-JUNCTION TURN RIGHT INTO REV RTJ NAMANE DRIVE DROP OFF AND LOAD, PROCEED TURN LEFT INTO RUTH FIRST STREET DROP OFF AND LOAD, PROCEED TURN RIGHT INTO ZEPH MOTHOPENG STREET DROP OFF AND LOAD, PROCEED AND JOIN GRIFFITHS MXENGE STREET DROP OFF AND LOAD, PROCEED AND TURN RIGHT INTO FLINT MAZIBUKO STREET DROP OFF AND LOAD, PROCEED INTO TEMBISA HOSPITAL TAXI RANK AT CORNER FLINT MAZIBUKO STREET AND SAMORA MACHEL STREET DROP OFF AND LOAD. IN RETURN: FROM TEMBISA HOSPITAL TAXI RANK AT CORNER FLINT MAZIBUKO AND SAMORA MACHEL STREET, TURN RIGHT INTO REV RTJ NAMANE AND RETURN BACK THE SAME ROUTE TO KEMPTON PARK. MAIN TAXI RANK.
- 7.1.1.1 KEMPTON PARK MAIN TAXI RANK (Origin), RABIE RIDGE TAXI RANK (Destination) -GPEMMKPTA1401(1001N71001TI00054669)FROM KEMPTON PARK MAIN TAXI RANK LOAD, TURN LEFT INTO PRETORIA ROAD PROCEED AND TURN LEFT INTO C.R SWART, PROCEED STRAIGHT AND JOIN ZUURFONTEIN ROAD ALONG THE ROUTE DROP OFF AND LOAD, PROCEED STRAIGHT AND TURN LEFT INTO MODDERFONTEIN ROAD DROP OFF, PROCEED AND TURN RIGHT INTO RIETDUIKER ROAD DROP OFF, TURN LEFT KRAAI STREET DROP OFF, TURN LEFT INTO RABIE RIDGE TAXI RANK, DROP OFF AND LOAD RETURN BACK THE SAME ROUTE TO KEMPTON PARK MAIN TAXI RANK.
- 7.1.1.1 TEMBISA HOSPITAL TAXI RANK(MAIN LINE) (Origin), SPARTAN INDUSTRIAL AREA CORNER FITTER AND GREEN ROAD (Destination) - GPEMMKPTA1408(1001SE1001TL00054672)FROM TEMBISA HOSPITAL LOAD TURN RIGHT INTO SAMORA MARCHEL TURN RIGHT INTO REVEREND NAMANI (3 OPTIONS) MAINLINE, STRAGHT LINE & RABASOTHO LINE TURN LEFT AND RIGHT INTO ANDREW MAPHETHO DRIVE PROCEED AND JOIN ZUURFONTEIN ROAD TURN RIGHT INTO PLEIN STREET DROP OF AND LOAD TURN LEFT INTO LOVATO STREET TURN RIGHT INTO FOREMAN DROP OFF AND LOAD TURN LEFT INTO VUURSLAG STREET DROP OFF AND LOAD BACK INTO FOREMAN PROCEED UNTIL JOIN PLEIN ROAD DROP OFF AND LOAD TURN RIGHT INTO CHESTNUT STREET DROP OFF AND LOAD OR PROCEED TO NEWTON STREET DROP OFF AND LOAD OR TURN INTO KELVIN ROAD DROP OFF AND LOADS TO JOIN CORNER FITTER ROAD AND CHESTNUT DROP OFF AND LOAD.
- 7.1.1.1 KEMPTON PARK MAIN TAXI RANK (Origin), MIDRAND MAIN TAXI RANK (Destination) -GPEMMKPTA1411(1001N71001KO10054671)FROM KEMPTON PARK MAIN TAXI RANK LOAWD TURN RIGHT INTO KRAAYENBRINK TURN LEFT INTO PRETORIA OLD TURN LEFT INTO C.R.SWART PROCEED STRAIGHT IN TO ZUURFONTEIN TURN LEFT INTO ALLANDALE ROAD TURN RIGHT INTO R101 TURN LEFT INTO SUTTIE ROAD PROCEED STRAGHT TO JOIN JAMES STREET TURN RIGHT INTO OLD PRETORIA ROAD DROP OFF AND LOAQD PROCEED STRAIGHT AND TURN RIGHT INTO SOUTH STREET AND TURN LEFT INTO MARKET STREET TO MIDRAND TAXI RANK RETURN BACK SAME ROUTE.
- 7.1.1.1 TEMBISA HOSPITAL TAXI RANK(MAIN LINE) (Origin), CROYDON TAXI RANK (Destination) -GPEMMKPTA1418A1(1001SE1001TQ00054674)FROM TEMBISA HOSPITAL LOAD TURN RIGHT INTO SAMORA MARCHEL TURN RIGHT INTO REVEREND NAMANI (3 OPTIONS) MAINLINE, STRAGHT LINE & RABASOTHO LINE TURN LEFT,OR TURN RIGHT OR PROCEED STRAIGHT INTO ANDREW MAPHETHO DRIVE PROCEED AND JOIN ZUURFONTEIN ROAD TO JOIN ISANDO ROAD TURN RIGHT INTO SERENA STREET DROP OFF AND LOAD ALONG THE ROUTE,TURN RIGHT INTO JACOB LOOTS PROCEED STRAIGHT INTO MAJOR MILLER, MAKE A U-TURN RETURN SAME ROUTE TILL TURN RIGHT INTO ISANDO ROAD TURN RIGHT INTO BRABAZON TO JOIN CROYDON TAXI RANK DROP OFF AND LOAD AND RETURN BACK SAME ROUTE TO TEMBISA HOSPITAL TAXI RANK.
- 7.1.1.1 TEMBISA HOSPITAL TAXI RANK(MAIN LINE) (Origin), ELANDSFONTEIN TEMPORARY ALLOCATED TAXI RANK (Destination) - GPEMMKPTA1415(1001SE1001TO00054673)FROM TEMBISA HOSPITAL LOAD TURN RIGHT INTO SAMORA MARCHEL TURN RIGHT INTO REVEREND NAMANI (3 OPTIONS) MAINLINE, STRAGHT LINE & RABASOTHO LINE TURN LEFT, OR RIGHT OR STRAIGHT INTO ANDREW MAPHETHO DRIVE PROCEED AND JOIN ZUURFONTEIN ROAD TO JOIN ISANDO ROAD PROCEED STRAIGHT DROP OFF AND LOAD TURN LEFT INTO DIESEL STREET TURN RIGHT INTO HATTINGH STREET PROCEED STRAIGHT INTO PROCEED STRAIGHT INTO CORNER KRAFT AND AMBER STREET ALONG THE ROUTE DROP OFF AND LOAD AND RETURN SAME ROUTE.
- 7.1.1.1 TEMBISA HOSPITAL TAXI RANK(MAIN LINE) (Origin), CROYDON TAXI RANK (Destination) -GPEMMKPTA1418(1001SE1001TQ00054676)FROM TEMBISA HOSPITAL LOAD TURN RIGHT INTO SAMORA MARCHEL TURN RIGHT INTO REVEREND NAMANI (3 OPTIONS) MAINLINE, STRAIGHT LINE & RABASOTHO LINE TURN LEFT, OR RIGHT OR STRAIGHT INTO ANDREW MAPHETHO DRIVE PROCEED AND JOIN ZUURFONTEIN

ROAD TO JOIN ISANDO ROAD TURN RIGHT INTO BRABAZON INTO CROYDON TAXI RANK DDROP OFF AND LOAD AND RETURN SAME ROUTE TO TEMBISA HOSPITAL TAXI RANK.

- 7.1.1.1 TEMBISA HOSPITAL TAXI RANK(MAIN LINE) (Origin), ISANDO CROWN CORK TAXI RANK (Destination) -GPEMMKPTA1409(1001SE1001TM00054675)FROM TEMBISA HOSPITAL LOAD TURN RIGHT INTO SAMORA MARCHEL TURN RIGHT INTO REVEREND NAMANI (3 OPTIONS) MAINLINE, STRAIGHT LINE & RABASOTHO LINE TURN LEFT, OR RIGHT OR STRAIGHT INTO ANDREW MAPHETHO DRIVE PROCEED AND JOIN ZUURFONTEIN ROAD TO JOIN ISANDO ROAD TURN LEFT INTO BREWERY STREET TURN RIGHT INTO MONTEER STREET DROP OFF AND LOAD TURN RIGHT INTO FONDARY ROAD DROP OFF AND LOAD TO CROWNCORK ISANDO TAXI RANK AND RETURN BACK SAME ROUTE.
- 7.1.1.2 KEMPTON PARK MAIN TAXI RANK (Origin), PHOMOLONG TAXI RANK (Destination) -GPEMMKPTA1406(1001N71001MS00054678)KEMPTON PARK MAIN TAXI RANK LOAD TURN LEFT INTO PRETORIA ROAD PROCEED STRAIGHT AND TURN RIGHT INTO C.R. SWART DRIVE, TO JOIN ZUURFONTEIN ROAD ALONG THE ROUTE DROP OFF AND LOAD PROCEED STRAIGHT TO ANDREW MAPHETO ALONG THE ROUTE DROP OFF AND LOAD ,TURN LEFT INTO S.M. SONGO ROAD DROP OFF AND LOAD ALONG THE ROUTE , TURN LEFT INTO MADUNA DRIVE , TURN RIGHT INTO EDWARD AVENUE TURN LEFT TO PHOMOLONG TAXI RANK RETURN BACK TURN RIGHT INOT EDWARD ROAD TURN RIGHT INTO MADUNA, TURN LEFT INTO S.M.SONGO ,TURN RIGHT INTO ANDREW MAPHETHO TO KEMPTON PARK MAIN TAXI RANK.
- 7.1.1.2 KEMPTON PARK HOLDING AREA TEMPORARY ALLOCATED TAXI RANK (Origin), GERMISTON MAIN TAXI RANK (Destination) GPEMMKPTA1407(1001TJ1001MM00054677)kempKEMPTON PARK HOLDING AREA TEMPORARY ALLOCATED TAXI RANK LOAD TURN RIGHT INTO PRETOTRIA ROAD PROCEED STRAIGHT TO JOIN YORK STREET PROCEED STRAIGHT TO JET PARK ROAD DROP OFF AND LOAD ALONG THE ROUTE TURN RIGHT INTO NORTH REEF, TURN LEFT INTO KRAFT STREET PROCEED STRAIGHT TUR LEFT TO ACACIA STREET PROCEED STRAIGHT TO HOMESTEAD STREET TURN RIGHT INTO MAIN REEF ROAD DROP OFF AND LOAD ALONG THE ROUTE TURN LEFT INTO STANLEY STREET DROP OFF AND LOAD ALONG THE ROUTE TURN LEFT INTO STANLEY STREET DROP OFF AND LOAD ALONG THE ROUTE TURN RIGHT INTO STANLEY STREET DROP OFF AND LOAD ALONG THE ROUTE TURN RIGHT INTO STANLEY STREET DROP OFF AND LOAD ALONG THE ROUTE TURN RIGHT INTO STANLEY STREET DROP OFF AND LOAD ALONG THE ROUTE TURN RIGHT INTO KESWICK ROAD PROCEED STRAIGHT TO JOIN VICTORIA ROAD TURN LEFT INTO JACK STREET PROCEED STRAIGHT TO PARK, TURN RIGHT INTO RAILWAY STREET TURN LEFT INTO PLANTATION ROAD TURN RIGHT INTO THE GERMISTON MAIN TAXI RANK.
- 7.1.1.2 KEMPTON PARK HOLDING AREA TEMPORARY ALLOCATED TAXI RANK (Origin), BOKSBURG DUNSWART TAXI RANK (Destination) - GPEMMKPTA1412(1001TJ1001TN00054654)FROM KEMPTON PARK HOLDING AREA TEMPORARY ALLOCATED TAXI RANK LOAD TURN LEFT INTO PRETORIA ROAD TURN RIGHT INTO CENTRAL AVENUE TO JOIN VOORTREKKER ROAD, JOIN R21 PROCEED STRAIGHT TO JOIN RIETFONTEIN DROP OFF AND LOAD AT EAST RAND MALL PROCEED STRAIGHT AND DROP OFF ALONG THE ROAD TURN LEFT INTO CARSON STREET TO JOIN MAIN REEF ROAD INTO THE DUNSWART TAXI RANK , RETURN ON R21 TURN LEFT INTO GRIFFITHS STREET DROP OFF TURN RIGHT INTO PRETORIA ROAD DROP OFF PROCEED TO YORK STREET PROCEED STRAIGHT TO PRETORIA ROAD TURN LEFT INTO A HOLDING AREA.
- 7.1.1.2 KEMPTON PARK HOLDING AREA TEMPORARY ALLOCATED TAXI RANK (Origin), BRAKPAN TAXI RANK (Destination) GPEMMKPTA1413(1001TJ10010700054653)FROM KEMPTON PARK HOLDING AREA TEMPORARY ALLOCATED TAXI RANK LOAD TURN LEFT INTO PRETORIA ROAD ,TURN RIGHT INTO CENTRAL AVENUE JOIN VOORTREKKER STREET JOIN R21 PROCEED STRAIGHT TO JOIN N2 TURN LEFT INTO N12 PROCEED STRAIGHT TURN RIGHT INTO SNAKE ROAD,TURN LEFT INTO M46 ROAD PROCEED STRAIGHT DROP OFF AND LOAD ALONG THE ROUTE TURN LEFT INTO BRAKPAN ROAD PROCEED STRAIGHT TO STATION ROAD DROP OFF AND LOAD AT BRAKPAN TAXI RANK AND RETURN BACK SAME ROUTE.
- 7.1.1.2 KEMPTON PARK HOLDING AREA TEMPORARY ALLOCATED TAXI RANK (Origin), JOHANNESBURG CORNER DE VILLIERS STREET AND CLAIM STREET TEMPORARY ALLOCATED TAXI RANK (Destination) GPEMMKPTA1404A1(1001TJ1001TS10054656)FROM KEMPTON PARK HOLDING AREA TEMPORARY ALLOCATED TAXI RANK LOAD, TURN LEFT INTO PRETORIA ROAD, PROCEED AND TURN RIGHT CENTRAL AVENUE, PROCEED AND JOIN VOORTREKKER ROAD, PROCEED AND TURN RIGHT INTO R21, PROCEED STRAIGHT AND JOIN R24, PROCEED AND JOIN N12, PROCEED AND JOIN BROADWAY ROAD DROP OFF, PROCEED AND JOIN KITCHENER AVENUE DROP OFF, PROCEED AND JOIN BEZEDUINHOUT ROAD DROP OFF, PROCEED AND JOIN COMMISSIONER STREET DROP OFF, AND TURN RIGHT INTO TROYE STREET DROP OFF, PROCEED AND JOIN TWIST STREET DROP OFF, TURN RIGHT INTO NOORD STREET DROP OFF, TURN RIGHT INTO JOHANNESBURG CORNER DE VILLIERS STREET AND CLAIM STREET TEMPORARY ALLOCATED TAXI RANK DROP OFF AND LOAD.

RETURN: FROM JOHANNESBURG CORNER DE VILLIERS STREET AND CLAIM STREET TEMPORARY ALLOCATED TAXI RANK, PROCEED AND INTO CLAIM STREET AND TURN LEFT INTO MARKET STREET, RETURN BACK THE SAME ROUTE UNTIL R24, TURN LEFT INTO BARBARA ROAD, TURN BARBARA ZONE ROAD DROP OFF AND LOAD, PROCEED AND JOIN ANDRE GREYVENSTEIN STREET DROP OFF AND LOAD, TURN LEFT INTO YORK STREET DROP OFF AND LOAD PROCEED AND JOIN PRETORIA ROAD DROP OFF AND LOAD, TURN LEFT INTO KEMPTON PARK HOLDING AREA TEMPORARY ALLOCATED TAXI RANK.

7.1.1.2 KEMPTON PARK HOLDING AREA TEMPORARY ALLOCATED TAXI RANK (Origin), BOKSBURG DUNSWART TAXI 556

RANK (Destination) - GPEMMKPTA1412A1(1001TJ1001TN00054655)FROM KEMPTON PARK HOLDING AREA TEMPORARY ALLOCATED TAXI RANK LOAD TURN RIGHT INTO PRETORIA ROAD TURN LEFT INTO PARK STREET, TURN RIGHT INTO GLADIATOR STREET/ CYPRESS/ LANGENHOVEN STREET TURN RIGHT INTO ALBATROS STREET DROP OFF AND LOAD ALONG THE ROUTE PROCEED STRAIGHT AND TURN AND RIGHT INTO GREAT NORTH TURN RIGHT INTO ATLAS ROAD DROP OFF AND LOAD PROCEED STRAIGHT AND TURN LEFT AND RIGHT INTO MAIN REEF ROAD INTO DUNSWART DROP OFF AND LOAD.

7.1.1.2 ISANDO CROWN CORK TAXI RANK (Origin), KEMPTON PARK HOLDING AREA TEMPORARY ALLOCATED TAXI RANK (Destination) - GPEMMKPTA1417(1001TM1001TJ00054658)FROM KEMPTON PARK HOLDING AREA TEMPORARY ALLOCATED TAXI RANK LOAD, TURN LEFT INTO PRETORIA ROAD, PROCEED AND TURN RIGHT CENTRAL AVENUE, PROCEED AND JOIN VOORTREKKER ROAD, PROCEED AND TURN RIGHT INTO R21, PROCEED STRAIGHT AND JOIN R24, PROCEED AND JOIN N12, PROCEED AND JOIN BROADWAY ROAD DROP OFF, PROCEED AND JOIN KITCHENER AVENUE DROP OFF, PROCEED AND JOIN BEZEDUINHOUT ROAD DROP OFF, PROCEED AND JOIN COMMISSIONER STREET DROP OFF, AND TURN RIGHT INTO TROYE STREET DROP OFF, PROCEED AND JOIN TWIST STREET DROP OFF, TURN RIGHT INTO NOORD STREET DROP OFF, TURN RIGHT INTO JOHANNESBURG CORNER DE VILLIERS STREET AND CLAIM STREET TEMPORARY ALLOCATED TAXI RANK DROP OFF AND LOAD.

RETURN: FROM JOHANNESBURG CORNER DE VILLIERS STREET AND CLAIM STREET TEMPORARY ALLOCATED TAXI RANK, PROCEED AND INTO CLAIM STREET AND TURN LEFT INTO MARKET STREET,

RETURN BACK THE SAME ROUTE UNTIL R24, TURN LEFT INTO BARBARA ROAD, TURN BARBARA ZONE ROAD DROP OFF AND LOAD, PROCEED AND JOIN ANDRE GREYVENSTEIN STREET DROP OFF AND LOAD, TURN LEFT INTO YORK STREET DROP OFF AND LOAD PROCEED AND JOIN PRETORIA ROAD DROP OFF AND LOAD, TURN LEFT INTO KEMPTON PARK HOLDING AREA TEMPORARY ALLOCATED TAXI RANK.

- 7.1.1.2 KEMPTON PARK HOLDING AREA TEMPORARY ALLOCATED TAXI RANK (Origin), IMPALA TEMPORARY ALLOCATED TAXI RANK (Destination) - GPEMMKPTA1405(1001TJ1001TK00054657)FROM KEMPTON PARK HOLDING AREA TEMPORARY ALLOCATED TAXI RANK LOAD, TURN LEFT INTO PRETORIA ROAD, PROCEED AND TURN RIGHT CENTRAL AVENUE, PROCEED AND JOIN VOORTREKKER ROAD, PROCEED AND TURN LEFT TO JOIN R21, PROCEED STRAIGHT AND TURN LEFT AND TURN RIGHT INTO ATLAS ROAD DROP OFF AND LOAD, TURN RIGHT AND PROCEED STRAIGHT AND TURN RIGHT INTO BONAERO DRIVE, TURN RIGHT AND MAKE A U- TURN , DROP OFF AND LOAD AT SAFAIR FACTORY TURN RIGHT AT JMB HERTZOG PROCEED STRAIGHT AND JOIN TEMPEL HOF SOUTH AND TURN RIGHT INTO ALTLAS TURN RIGHT INTO DENEL AVIATION ,TURN RIGHT INTO ATLAS ROAD ,TURN LEFT INTO FINCH ROAD DROP OFF AND LOAD ,TURN RIGHT INTO REIER ROAD DROP OFF AND LOAD, PROCEED TO JOIN MERCURY STREET, TURN RIGHT INTO ATLAS ROAD,TURN RIGHT AND TURN LEFT INTO FINCH ROAD DROP OFF AND LOAD ATLAS ROAD,TURN RIGHT AND LOAD AT IMPALA TEMPORARY ALLOCATED TAXI RANK RETURN BACK TO JOIN ATLAS ROAD,TURN RIGHT AND TURN LEFT INTO GREAT NORTH PROCEED STRAIGHT AND TURN LEFT TO JOIN POMONA ROAD PROCEED AND JOIN ALBATROS TURN RIGHT CIPRESS STREET AND TURN LEFT TO JOIN PARK STREET OR TURN RIGHT INTO GLADIATOR AND TURN LEFT TO JOIN PARK TURN RIGHT AT PRETORUIS STREET AND LEFT INTO KEMPTON PARK HOLDING AREA TEMPORARY ALLOCATED.
- 7.1.1.2 KEMPTON PARK MAIN TAXI RANK (Origin), TEMBISA HOSPITAL TAXI RANK(MAIN LINE) (Destination) -GPEMMKPTA1402A1(1001N71001SE00054660)FROM KEMPTON PARK MAIN TAXI RANK LOAD, INTO KRAAYENBRINK STREET, TURN LEFT INTO PRETORIA ROAD, PROCEED ALONG THE ROUTE DROP OFF AND LOAD, PROCEED STRAIGHT AND TURN LEFT INTO TEMBISA NEW ROAD ALONG THE ROUTE DROP OFF AND LOAD, PROCEED AND JOIN RUTH FIRST DROP OFF AND LOAD, TURN RIGHT INTO ZEPH MOTHOPENG ALONG THE ROUTE DROP OFF AND LOAD, PROCEED AND JOIN GRIFFITHS MXENGE STREET DROP OFF AND LOAD, PROCEED AND JOIN GRIFFITHS MXENGE STREET DROP OFF AND LOAD, PROCEED AND TURN RIGHT INTO FLINT MAZIBUKO STREET DROP OFF AND LOAD, PROCEED INTO TEMBISA HOSPITAL TAXI RANK AT CORNER FLINT MAZIBUKO STREET DROP OFF AND LOAD.

RETURN ROUTE : FROM TEMBISA HOSPITAL TAXI RANK AT CORNER FLINT MAZIBUKO AND SAMORA MACHEL STREET, JOIN SAMORA MACHEL, TURN RIGHT INTO REV RTJ NAMANE STREET ALONG THE ROUTE DROP OFF AND LOAD, RETURN BACK THE SAME ROUTE TO KEMPTON PARK MAIN TAXI RANK.

7.1.1.2 KEMPTON PARK HOLDING AREA TEMPORARY ALLOCATED TAXI RANK (Origin), JOHANNESBURG CORNER DE VILLIERS STREET AND CLAIM STREET TEMPORARY ALLOCATED TAXI RANK (Destination) - GPEMMKPTA1404(1001TJ1001TS10054659)FROM KEMPTON PARK HOLDING AREA TEMPORARY ALLOCATED TAXI RANK LOAD, TURN LEFT INTO PRETORIA ROAD, PROCEED AND TURN RIGHT CENTRAL ROAD, PROCEED AND JOIN VOORTREKKER ROAD, PROCEED AND TURN RIGHT INTO R21, PROCEED AND JOIN N12, PROCEED AND JOIN BROADWAY ROAD DROP OFF, PROCEED AND JOIN KITCHENER AVENUE DROP OFF, PROCEED AND JOIN BEZEDUINHOUT ROAD DROP OFF, PROCEED AND JOIN COMMISSIONER STREET DROP OFF, AND TURN RIGHT INTO TROYE STREET DROP OFF, PROCEED AND JOIN TURN RIGHT INTO TROYE STREET DROP OFF, TURN RIGHT INTO NOORD STREET DROP OFF, TURN RIGHT INTO JOHANNESBURG CORNER DE VILLIERS STREET AND CLAIM STREET TEMPORARY ALLOCATED TAXI RANK DROP OFF AND LOAD.

IN RETURN: FROM JOHANNESBURG CORNER DE VILLIERS STREET AND CLAIM STREET TEMPORARY ALLOCATED TAXI RANK, PROCEED AND INTO CLAIM STREET AND TURN LEFT INTO MARKET STREET, RETURN BACK THE SAME ROUTE TO KEMPTON PARK HOLDING AREA TEMPORARY ALLOCATED TAXI RANK. 7.1.1.3 KEMPTON PARK HOLDING AREA TEMPORARY ALLOCATED TAXI RANK (Origin), ALEXANDRA (WYNBERG) CORNER 4TH STREET AND NORTH STREET (Destination) - GPEMMKPTA1414(1001TJ1001TT10054652)FROM KEMPTON PARK HOLDING AREA TEMPORARY ALLOCATED TAXI RANK LOAD TURN RIGHT INTO PRETORIA TURN RIGHT INTO PLEIN ST6REET TURN RIGHT INTO ZUURFONTEIN ROAD LEFT INTO PARKLAND ROAD LEFT INTO MODDERFONTEIN PROCEED STRAIGHTDROP OFF AND LOAD RIGHT INTO WORDS WORTH PROCEED TO MAIN ROAD PROCEED STRAIGHT INTO CUNNING ROAD DROP OFF AND LOAD PROCEDE STRAIGHT TURN LEFT INTO WYNBERG/ LONDON ROAD PROCEED STRAIGHT TO ARKWRIGHT TURN RIGHT INTO 3RD STREET TURN L EFT DROP OFF AND LOAD AND TURN RIGHT INTO 4TH STREET PROCEED TO ALEXANDRA (WYNBERG) CORNER 4TH STREET AND NORTH STREET.

## ALTERNATIVE ROUTE:

FROM CUNNING ROAD PROCEED STRAIGHT TO 13TH AVENUE DROP OFFR AND LOAD TURN LEFT INTO ROOSEVELDT DROP OFF ALONG THE ROUTE, TURN RIGHT INTO 1ST AVENUE TURN LEFT INTO 2ND STREET TURN LEFT AND TURN RIGHT INTO 4TH STREET AT THE TAXI RANK DROP OFF AND LOAD RETURN SAME ROUTE.

- 7.1.1.3 KEMPTON PARK HOLDING AREA TEMPORARY ALLOCATED TAXI RANK (Origin), DAVEYTON SQUARE TAXI RANK (Destination) - GPEMMKPTA1416(1001TJ1001TP00054651)FROM KEMPTON PARK HOLDING AREA TEMPORARY ALLOCATED TAXI RANK LOAD TURN RIGHT INTO PRETORIA ROAD TURN LEFT INTO PARKS ROAD (3 OPTIONS) GLADIATOR, CYPRESS AND LANGENHOVEN TURN RIGHT INTO ALBATROS PROCEED STRAIGHT INTO POMONA ROAD PROCEED TO 3RD AVENUE PROCEED STRAIGHT INTO ELM ROAD PROCEED STRAIGHT INTO BIRCH ROAD TURN LEFT INTO ZESFONTEIN ROAD TURN RIGHT INTO GELDENHUIS ROAD TURN RIGHT INTO KERK STREET TURN LEFT INTO LURIE STREET PROCEED STRAIGHT TO JOIN TURTON PROCEED STRAIGHT TO ESSELEN TURN RIGHT INTO EMBUSWENI TO JOIN DAVEYTON SQUARE TAXI RANK DROP OFF AND LOAD, AND RETURN BACK SAME ROUTE TO ISANDO/CROWN CORK TAXI RANK AT FOUNDARY ROAD.
- 7.1.1.3 KEMPTON PARK HOLDING AREA TEMPORARY ALLOCATED TAXI RANK (Origin), POMONA CORNER HIGH STREET AND THOMAS STREET TEMPORARY ALLOCATED TAXI RANK (Destination) -GPEMMKPTA1410(1001TJ1001TR00054650)FROM KEMPTON PARK HOLDING TEMPORARY ALLOCATED TAXI RANK LOAD TURN RIGHT INTO PRETORIA ROAD TURN LEFT INTO PARK STREET TURN RUGHT LANGENHOVEN STREET TURN LEFT INTO ALBATROS PROCEED STRAIGHT TO POMONA ROAD DROP OFF AND LOAD PROCEED STRAIGHT TO 3RD AVENUE PROCEED STRAIGHT TO ELM ROAD TURN RIGHT INTO GLEN GORIE STREET PROCEED TO BENONI TURN RIGHT INTO QUEENSBERY STREET DROP OFF AND LOAD, PROCEED AND TURN LEFT AT THOMAS DROP OFF AND LOAD TURN RIGHT OR LEFT INTO HIGH ROAD DROP OFF AND LOAD PROCEED ON LEFT ON HIGH ROAD TURN RIGHT INTO GREAT NORTH TURN LEFT INTO POMONA ROAD TO JOIN ALBATROS TURN RIGHT CIPRESS STREET AND TURN LEFT TO JOIN PARK STREET OR TURN RIGHT INTO GLADIATOR AND TURN LEFT TO JOIN PARK TURN RIGHT AT PRETORUIS STREET AND LEFT INTO KEMPTON PARK HOLDING AREA.

7.1.1.3 KEMPTON PARK MAIN TAXI RANK (Origin), Thohoyandou (Thohayandou) (Destination) -GPEMMKPTA1426-IV(1001N75209HL10186308)VENDA TAXI RANK (MVUSULUDZO) DESCRIPTION: FROM KEMPTON PARK TAXI RANK JOIN PRETORIA ROAD TURN LEFT JOIN R21, TURN RIGHT INTO N1 PROCEED STRAIGHT INTO KRANSKOP TOLL GATE PROCEED STRAIGHT INTO GROBLER STREET TURN LEFT INTO MARKS STREET PROCEED STRAIGHT AND JOIN LANDROS MARE TURN RIGHT INTO N1 PASS BOTLOKWA TAXI RANK DROP OFF AND PROCEED STRAIGHT ON N1 TO MAKHADO TAXI RANK DOP OFF TURN RIGHT AND JOIN R524 TO THOHOYANDOU TURN LEFT INTO MAIN ROAD TURN RIGHT INTO THE DEPARTMENT OF LABOUR TURN LEFT INTO MVUSULUDZO TAXI RANK DROP OFF AND LOAD RETURN BACK THE SAME ROUTE TO OAKMOOR WEST TAXI

3) OAKMORE STATION, TAXI RANK, TEMBISA, 1632		
TEMBISA LONG DISTANCE TAXI ASSOCIATION		
5) 1 x 22 (Seating)		
Gazette Number: EKU - New App 31 (10 Sep 2018)		

7.1.) Proposed List of Routes

7.1.1.) Minibus taxi-type service

7.1.1.1. OAKMOOR WEST TAXI RANK (Origin), KWANDEBELE (MATSHIDING VILLAGE )TAXI RANK \* (Destination) -GPEMM(TELDTA)2603(1001XD1001XG00056268)FROM OAKMOOR WEST TAXI RANK LOAD JOIN MBIZA STREET, TURN RIGHT INTO NAMANI STREET, TURN RIGHT INTO M57,TURN LEFT INTO R25,TURN RIGHT INTO R50,TURN LEFT TO JOIN R25,TURN LEFT TO JOIN R568, PROCEED AND TO JOIN R513,TURN RIGHT INTO ENKANGALA TAXI RANK DROP OFF,PROCEED STRAIGHT INTO R513, PROCEED STRAIGHT AND JOIN R568, TURN RIGHT INTO KWAMHLANGA TAXI RANK DROP OFF,TURN RIGHT INTO R573 PROCEED STRAIGHT TO

KWAGGAFONTEIN TAXI RANK DROP OFF, PROCEED STRAIGHT TO JOIN R573, TURN RIGHT TO MOTETI TAXI RANK DROP OFF, PROCEED STRAIGHT AND TURN LEFT TO JOIN R573 TURN LEFT INTO MATSHIDING VILLAGE TAXI RANK DROP OFF AND LOAD AND RETURN WITH MOLOTO ROAD TURN RIGHT INTO R513 AND JOIN ZAMBEZI ROAD, TURN LEFT INTO N1, PROCEED STRAIGHT AND TURN LEFT INTO R21, TURN RIGHT INTO R562, TURN LEFT INTO M57, DROP OFF ALONG THE ROUTE AT OAKMOOR STATION PROCEED STRAIGHT TO JOIN PRETORIA ROAD, TO KEMPTON PARK TAXI RANK DROP OFF, PROCEED STRAIGHT WITH PRETORIA ROAD TURN RIGHT INTO JET PARK ROAD TURN LEFT INTO GRAFT ROAD TO JOIN PRETORIA ROAD TURN LEFT INTO SHARON ROAD AND TURN RIGHT INTO MAIN REEF ROAD PASS PRIMROSE TURN LEFT INTO VICTORIA STREET AND JOIN M37, TURN LEFT INTO SHORT STREET JOIN WATSON STREET, TURN LEFT INTO HIGH STREET, TURN LEFT INTO PLANTATION ROAD, TURN LEFT INTO GERMISTON TAXI RANK DROP OFF RETURN BACK SAME ROUTE TO JOIN M57, TURN LEFT INTO NAMANI STREET AND TURN LEFT INTO MBIZA STREET TO JOIN OAKMOOR WEST TAXI RANK.

- 7.1.1.2. OAKMOOR WEST TAXI RANK (Origin), ELLISRUS TAXI RANK\* (Destination) -GPEMM(TELDTA)2601(1001XD1001XE00056266)FROM OAKMOOR WEST TAXI RANK LOAD, JOIN MBIZA STREET TURN RIGHT INTO NAMANI STREET, TURN RIGHT INTO M57,TURN LEFT AND PROCEED STRAIGHT TO JOIN M57 TURN RIGHT INTO R562,TURN LEFT INTO R21,TURN LEFT INTO N1, PROCEED STRAIGHT TO KRANSKOP TOLLGATE,TURN LEFT INTO R33, PROCEED STRAIGHT AND JOIN ELLISRUS R33,PROCEED STRAIGHT TO R517,PROCEED STRAIGHT AND JOIN ELLISRUS R33 TURN RIGHT INTO R510, TURN RIGHT AND TURN LEFT INTO TO FOX ODENDAAR STREET,TURN LEFT INTO HENDRICK STREET TO ELLISRUS TAXI RANK DROP OFF AND LOAD AND RETURN BACK SAME ROUTE TO OAKMOOR WEST TAXI RANK.
- 7.1.1.3. OAKMOOR WEST TAXI RANK (Origin), HAMMANSKRAAL MAIN TAXI RANK (Destination) -GPEMM(TELDTA)2612(1001XD1001N110057153)FROM OAKMOOR WEST TAXI RANK LOAD JOIN MBIZA STREET TURN RIGHT INTO NAMANI STREET, TURN RIGHT INTO M57, TURN LEFT AND PROCEED STRAIGHT TO JOIN M57 TURN RIGHT INTO R562, TURN LEFT INTO R21, TURN LEFT INTO N1, TURN LEFT INTO HAAM STREET TURN RIGHT INTO R101, TURN LEFT INTO HAMMANSKRAAL TAXI RANK DROP OFF AND LOAD, RETURN BACK THE SAME ROUTE TO OAKMOOR WEST TAXI RANK.
- 7.1.1.4. OAKMOOR WEST TAXI RANK (Origin), BURGERSFORTH TAXI RANK\* (Destination) -GPEMM(TELDTA)2610(1001XD1001XN00056275)FROM OAKMOOR WEST TAXI RANK LOAD, JOIN MBIZA STREET, TURN RIGHT INTO REV. RTJ NAMANE STREET, TURN RIGHT INTO M57,TURN LEFT INTO R25,TURN RIGHT INTO R50,TURN LEFT INTO JOIN R25, TURN RIGHT INTO N4, TURN LEFT INTO MIDDLEBURG R555, PROCEED STRAIGHT INTO BURGERSFORTH, TURN RIGHT INTO BURGERSFORTH TAXI RANK DROP OFF AND LOAD AND RETURN BACK SAME ROUTE TO OAKMOOR WEST RAXI RANK.
- 7.1.1.5. OAKMOOR WEST TAXI RANK (Origin), BOCHUM TAXI RANK\* (Destination) -GPEMM(TELDTA)2611(1001XD1001XO00056276)FROM OAKMOOR WEST TAXI RANK LOAD JOIN MBIZA STREET TURN RIGHT INTO RTJ NAMANI ROAD TURN RIGHT INTO TEMBISA NEW ROUTE TURN LEFT INTO OLD PRETORIA ROAD M57, TURN RIGHT INTO R562, TURN LEFT INTO R21, TURN RIGHT INTO N1 PROCEED STRAIGHT INTO GRANSKOP TOLL GATE PROCEED STRAIGHT INTO NABOOMSPRUIT PASS MOKOPANE PROCEED STRAIGHT INTO GROBLER STREET TURN LEFT INTO MARKS STREET,PROCEED STRAIGHT AND JOIN WITKLIP STREET, PROCEED STRAIGHT TO JOIN R521,PROCEED STRAIGHT TO DENDRON AND TURN LEFT INTO MAIN ROAD INTO BOCHUM TAXI RANK DROP OFF AND LOAD, RETURN BACK THE SAME ROUTE TO OAKMOOR WEST TAXI RANK.
- 7.1.1.6. OAKMOOR WEST TAXI RANK (Origin), VENDA TAXI RANK(MVUSULUDZO)\* (Destination) -GPEMM(TELDTA)2609(1001XD1001XM00056274)FROM OAKMOOR WEST TAXI RANK LOAD, JOIN MBIZA STREET TURN RIGHT INTO REV. RTJ NAMANE ROAD TURN RIGHT INTO TEMBISA NEW ROUTE TURN LEFT INTO OLD PRETORIA ROAD M57, TURN RIGHT INTO R562, TURN LEFT INTO R21, TURN RIGHT INTO N1 PROCEED STRAIGHT INTO GRANSKOP TOLL GATE PROCEED STRAIGHT INTO NABOOMSPRUIT PASS MOKOPANE PROCEED STRAIGHT INTO GROBLER STREET TURN LEFT INTO MARKS STREET,PROCEED STRAIGHT AND JOIN LANDROS MARE TURN RIGHT INTO N1, PASS BOTLOKWA TAXI RANK DROP OFF AND PROCEED STRAIGHT ON N1, TO MAKHADO TAXI RANK DROP OFF TURN RIGHT AND JOIN R524 TO THOHOYANDOU TURN LEFT INTO MAIN ROAD TURN RIGHT INTO THE DEPARTMENT OF LABOUR TURN LEFT INTO MVUSULUDZO TAXI RANK DROP OFF AND LOAD, RETURN BACK THE SAME ROUTE TO OAKMOOR WEST TAXI RANK.
- 7.1.1.7. OAKMOOR WEST TAXI RANK (Origin), LEPOROGONG TAXI RANK\* (Destination) -GPEMM(TELDTA)2602(1001XD1001XF00056267)FROM OAKMOOR WEST TAXI RANK LOAD, JOIN MBIZA STREET, TURN RIGHT INTO NAMANI STREET TURN RIGHT INTO M57, TURN LEFT INTO R21, TURN LEFT TO JOIN N1, TURN LEFT INTO R519, TURN RIGHT INTO R579, TURN RIGHT INTO R37, DROP OFF AT SEROBANENG VILLAGE, PROCEED STRAIGHT TO R37, TURN RIGHT INTO LEROPORONG TAXI RANK DROP OFF AND LOAD AND RETURN BACK THE SAME ROUTE TO OAKMOOR WEST TAXI RANK.

- 7.1.1.8. OAKMOOR WEST TAXI RANK (Origin), OHRISTARD TAXI RANK\* (Destination) -GPEMM(TELDTA)2604(1001XD1001XH00056269)FROM WEST TAXI RANK LOAD JOIN MBIZA STREET, TURN RIGHT INTO NAMANI STREET, TURN RIGHT INTO M57,TURN LEFT INTO R25,TURN RIGHT INTO R50,TURN LEFT TO JOIN R25, TURN RIGHT INTO N4 PASS WITBANK,PASS MIDDLEBURG TURN LEFT INTO R36 IN BALFAST,PROCEED STRAIGHT AND PASS LICHTENBURG TO OHRISTARD TAXI RANK DROP OFF,PROCEED STRAIGHT TO LEBOYENG VILLAGE DROP OFF, RETURN BACK TO OHRISTARD TAXI RANK LOAD AND RETURN BACK THE SAME ROUTE TO OAKMOOR WEST TAXI RANK.
- 7.1.1.9. OAKMOOR WEST TAXI RANK (Origin), JANE FURSE TAXI RANK\* (Destination) -GPEMM(TELDTA)2605(1001XD1001XI00056270)FROM OAKMOOR WEST TAXI RANK LOAD JOIN MBIZA STREET, TURN RIGHT INTO REV RTJ NAMANE STREET, TURN RIGHT INTO M57,TURN LEFT INTO R25,TURN RIGHT INTO R50,TURN LEFT TO JOIN R25, PROCEED STRAIGHT AND PASS BRONKHORSTSPRUIT,PASS VERINA,TURN RIGHT AND JOIN R33 ,PASS GROBLERSDAAL DROP OFF ALONG THE ROUTE ,TURN LEFT INTO D1547 MOTETEMA ROAD DROP OFF TURN LEFT INTO D4397 ROAD DROP OFF ALONG THE ROUTE AND PROCEED STRAIGHT TO JANE FURSE TAXI RANK DROP OFF AND LOAD, RETURN BACK THE SAME ROUTE TO OAKMOOR WEST TAXI RANK.
- 7.1.1.1 OAKMOOR WEST TAXI RANK (Origin), PIETERSBURG TAXI RANK\* (Destination) -GPEMM(TELDTA)2606(1001XD1001XJ00056271)FROM OAKMOOR WEST TAXI RANK LOAD JOIN MBIZA STREET TURN RÌGHT INTO REV. RTJ NAMANE ROAD TURN RIGHT INTO TEMBISA NEW ROUTE TURN LEFT INTO OLD PRETORIA ROAD M57, TURN RIGHT INTO R562, TURN LEFT INTO R21, TURN RIGHT INTO N1 PROCEED STRAIGHT INTO GRANSKOP TOLL GATE PROCEED STRAIGHT INTO NABOOMSPRUIT PASS MOKOPANE PROCEED STRAIGHT INTO GROBLER STREET AND TURN LEFT INTO CHURCH STREET DROP OFF PROCEED STRAIGHT TO PICK 'N PAY DROP OFF AND TURN LEFT INTO EXCLECIA STREET AND TURN RIGHT INTO INDIAN CENTRE DROP OFF AND PROCEED STRAIGHT INTO PAUL KRUGER STREET PROCEED STRAIGHT TO PIETERSBURG TAXI RANK DROP OFF AND LOAD AND RETURN BACK TO R21 TURN LEFT AND TURN RIGHT TO R562, TURN LEFT TO MADIBA DRIVE DROP OFF AND PROCEED STRAIGHT TO WINNIE MANDELA TAXI RANK DROP OFF RETURN BACK TO MADIBA DRIVE AND JOIN R562, TURN LEFT INTO SOUTH WARD DRIVE, TURN RIGHT INTO RIVERSIDE STREET DROP OFF PROCEED STRAIGHT INTO SCORE SHOPPING CENTRE DROP OFF TURN LEFT INTO AUGUST DRIVE PROCEED AND DROP OFF AT EMTHONJENI TAXI RANK DROP OFF AND PROCEED STRAIGHT AND TURN LEFT INTO BOSCH STREET AND JOIN TUINFUINTER CRESCENT, TURN LEFT INTO FALCON ROAD DROP OFF AND TURN RIGHT INTO MODDERFONTEIN ROAD PROCEED STRAIGHT TO MAYIBUYE SHOPPING CENTRE DROP OFF AND TURN LEFT INTO FREEDOM ROAD AT PHOMOLONG TAXI RANK DROP OFF PROCEED STRAIGHT ON FREEDOM ROAD AND TURN LEFT INTO ANDREW MAPHETO DRIVE, PROCEED STRAIGHT AND JOIN BRIAN MAZIBUKO STREET TURN NRIGHT INTO NYATHI STREET INTO OAKMOOR WEST TAXI RANK.
- 7.1.1.1 OAKMOOR WEST TAXI RANK (Origin), GIYANE TAXI RANK\* (Destination) -GPEMM(TELDTA)2608(1001XD1001XL00056273)FROM OAKMOOR WEST TAXI RANK LOAD, JOIN MBIZA STREET TURN RIGHT INTO RTJ NAMANI ROAD TURN RIGHT INTO TEMBISA NEW ROAD TURN LEFT INTO OLD PRETORIA ROAD M57, TURN RIGHT INTO R562, TURN LEFT INTO R21, TURN RIGHT INTO N1 PROCEED STRAIGHT INTO GRANSKOP TOLL GATE PROCEED STRAIGHT INTO NABOOMSPRUIT PASS MOKOPANE PROCEED STRAIGHT INTO GROBLER STREET TURN LEFT INTO MUNNIK STREET,JOIN R526,PROCEED STRAIGHT TO GIYANE MOEKETSI DROP OFF AT MAPHALLE VILLAGE AND PROCEED STRAIGHT TO GIYANE TAXI RANK DROP OFF AND LOAD, RETURN BACK THE SAME ROUTE TO OAKMOOR WEST TAXI RANK.
- 7.1.1.1 OAKMOOR WEST TAXI RANK (Origin), ZEBEDIELA TAXI RANK\* (Destination) -GPEMM(TELDTA)2607(1001XD1001XK00056272)FROM OAKMOOR WEST TAXI RANK LOAD, JOIN MBIZA STREET, TURN RIGHT INTO REV. RTJ NAMANE STREET TURN RIGHT INTO M57, TURN LEFT INTO R21, TURN LEFT TO JOIN N1, TURN LEFT INTO R519, TURN RIGHT INTO ZEBEDIELA TAXI RANK DROP OFF PROCEED STRAIGHT TO JOIN R519,TURN RIGHT INTO R579, PROCEED STRAIGHT AND TURN RIGHT INTO LEBOWAKGOMO TAXI RANK DROP OFF PROCEED STRAIGHT AND JOIN R579, TURN RIGHT INTO R37, PROCEED STRAIGHT AND TURN LEFT INTO SEROBANENG VILLAGE DROP OFF AND RETURN BACK TO JOIN LEBOWAKGOMO TAXI RANK LOAD AND RETURN BACK TO ZEBEDIELA TAXI RANK LOAD, TURN LEFT INTO R519, TURN LEFT INTO N1 PROCEED STRAIGHT AND TURN LEFT INTO R21, TURN RIGHT INTO M57, TURN RIGHT INTO REV. RTJ NAMANE STREET AND TURN LEFT INTO MBIZA STREET AND PROCEED STRAIGHT INTO OAKMOOR TAXI RANK.

1)	AOGPGP0125539	2) TEMPOL TRANSPORT PTY LTD	3) OAKMORE ST	ATION, TAXI RANK, TEMBISA, 163	2
	7	2012/223528/07	TEMBISA LON	G DISTANCE TAXI ASSOCIATION	
4)	not available	New OL	5) 1 x 22 (Seating)	)	
6)			Gazette Number:	EKU - New App 31 (10 Sep 2018)	1
					560

Culous Humbon. Lite Hom App 01 (10 Cop 2010)

~,

7.1.) Proposed List of Routes

7.1.1.) Minibus taxi-type service

- 7.1.1.1. OAKMOOR WEST TAXI RANK (Origin), ZEBEDIELA TAXI RANK\* (Destination) -GPEMM(TELDTA)2607(1001XD1001XK00056272)FROM OAKMOOR WEST TAXI RANK LOAD, JOIN MBIZA STREET, TURN RIGHT INTO REV. RTJ NAMANE STREET TURN RIGHT INTO M57, TURN LEFT INTO R21, TURN LEFT TO JOIN N1, TURN LEFT INTO R519, TURN RIGHT INTO ZEBEDIELA TAXI RANK DROP OFF PROCEED STRAIGHT TO JOIN R519,TURN RIGHT INTO R579, PROCEED STRAIGHT AND TURN RIGHT INTO LEBOWAKGOMO TAXI RANK DROP OFF PROCEED STRAIGHT AND JOIN R579, TURN RIGHT INTO R37, PROCEED STRAIGHT AND TURN LEFT INTO SEROBANENG VILLAGE DROP OFF AND RETURN BACK TO JOIN LEBOWAKGOMO TAXI RANK LOAD AND RETURN BACK TO ZEBEDIELA TAXI RANK LOAD, TURN LEFT INTO R519, TURN LEFT INTO N1 PROCEED STRAIGHT AND TURN LEFT INTO R21, TURN RIGHT INTO M57, TURN RIGHT INTO REV. RTJ NAMANE STREET AND TURN LEFT INTO MBIZA STREET AND PROCEED STRAIGHT INTO OAKMOOR TAXI RANK.
- 7.1.1.2. OAKMOOR WEST TAXI RANK (Origin), GIYANE TAXI RANK\* (Destination) -GPEMM(TELDTA)2608(1001XD1001XL00056273)FROM OAKMOOR WEST TAXI RANK LOAD, JOIN MBIZA STREET TURN RIGHT INTO RTJ NAMANI ROAD TURN RIGHT INTO TEMBISA NEW ROAD TURN LEFT INTO OLD PRETORIA ROAD M57, TURN RIGHT INTO R562, TURN LEFT INTO R21, TURN RIGHT INTO N1 PROCEED STRAIGHT INTO GRANSKOP TOLL GATE PROCEED STRAIGHT INTO NABOOMSPRUIT PASS MOKOPANE PROCEED STRAIGHT INTO GROBLER STREET TURN LEFT INTO MUNNIK STREET,JOIN R526,PROCEED STRAIGHT TO GIYANE MOEKETSI DROP OFF AT MAPHALLE VILLAGE AND PROCEED STRAIGHT TO GIYANE TAXI RANK DROP OFF AND LOAD, RETURN BACK THE SAME ROUTE TO OAKMOOR WEST TAXI RANK.
- 7.1.1.3. OAKMOOR WEST TAXI RANK (Origin), JANE FURSE TAXI RANK\* (Destination) -GPEMM(TELDTA)2605(1001XD1001XI00056270)FROM OAKMOOR WEST TAXI RANK LOAD JOIN MBIZA STREET, TURN RIGHT INTO REV RTJ NAMANE STREET, TURN RIGHT INTO M57,TURN LEFT INTO R25,TURN RIGHT INTO R50,TURN LEFT TO JOIN R25, PROCEED STRAIGHT AND PASS BRONKHORSTSPRUIT,PASS VERINA,TURN RIGHT AND JOIN R33 ,PASS GROBLERSDAAL DROP OFF ALONG THE ROUTE ,TURN LEFT INTO D1547 MOTETEMA ROAD DROP OFF TURN LEFT INTO D4397 ROAD DROP OFF ALONG THE ROUTE AND PROCEED STRAIGHT TO JANE FURSE TAXI RANK DROP OFF AND LOAD, RETURN BACK THE SAME ROUTE TO OAKMOOR WEST TAXI RANK.
- 7.1.1.4. OAKMOOR WEST TAXI RANK (Origin), PIETERSBURG TAXI RANK\* (Destination) -GPEMM(TELDTA)2606(1001XD1001XJ00056271)FROM OAKMOOR WEST TAXI RANK LOAD JOIN MBIZA STREET TURN RIGHT INTO REV. RTJ NAMANE ROAD TURN RIGHT INTO TEMBISA NEW ROUTE TURN LEFT INTO OLD PRETORIA ROAD M57, TURN RIGHT INTO R562, TURN LEFT INTO R21, TURN RIGHT INTO N1 PROCEED STRAIGHT INTO GRANSKOP TOLL GATE PROCEED STRAIGHT INTO NABOOMSPRUIT PASS MOKOPANE PROCEED STRAIGHT INTO GROBLER STREET AND TURN LEFT INTO CHURCH STREET DROP OFF PROCEED STRAIGHT TO PICK 'N PAY DROP OFF AND TURN LEFT INTO EXCLECIA STREET AND TURN RIGHT INTO INDIAN CENTRE DROP OFF AND PROCEED STRAIGHT INTO PAUL KRUGER STREET PROCEED STRAIGHT TO PIETERSBURG TAXI RANK DROP OFF AND LOAD AND RETURN BACK TO R21 TURN LEFT AND TURN RIGHT TO R562, TURN LEFT TO MADIBA DRIVE DROP OFF AND PROCEED STRAIGHT TO WINNIE MANDELA TAXI RANK DROP OFF RETURN BACK TO MADIBA DRIVE AND JOIN R562, TURN LEFT INTO SOUTH WARD DRIVE, TURN RIGHT INTO RIVERSIDE STREET DROP OFF PROCEED STRAIGHT INTO SCORE SHOPPING CENTRE DROP OFF TURN LEFT INTO AUGUST DRIVE PROCEED AND DROP OFF AT EMTHONJENI TAXI RANK DROP OFF AND PROCEED STRAIGHT AND TURN LEFT INTO BOSCH STREET AND JOIN TUINFUINTER CRESCENT, TURN LEFT INTO FALCON ROAD DROP OFF AND TURN RIGHT INTO MODDERFONTEIN ROAD PROCEED STRAIGHT TO MAYIBUYE SHOPPING CENTRE DROP OFF AND TURN LEFT INTO FREEDOM ROAD AT PHOMOLONG TAXI RANK DROP OFF PROCEED STRAIGHT ON FREEDOM ROAD AND TURN LEFT INTO ANDREW MAPHETO DRIVE, PROCEED STRAIGHT AND JOIN BRIAN MAZIBUKO STREET TURN NRIGHT INTO NYATHI STREET INTO OAKMOOR WEST TAXI RANK.
- 7.1.1.5. OAKMOOR WEST TAXI RANK (Origin), VENDA TAXI RANK(MVUSULUDZO)\* (Destination) -GPEMM(TELDTA)2609(1001XD1001XM00056274)FROM OAKMOOR WEST TAXI RANK LOAD, JOIN MBIZA STREET TURN RIGHT INTO REV. RTJ NAMANE ROAD TURN RIGHT INTO TEMBISA NEW ROUTE TURN LEFT INTO OLD PRETORIA ROAD M57, TURN RIGHT INTO R562, TURN LEFT INTO R21, TURN RIGHT INTO N1 PROCEED STRAIGHT INTO GRANSKOP TOLL GATE PROCEED STRAIGHT INTO NABOOMSPRUIT PASS MOKOPANE PROCEED STRAIGHT INTO GROBLER STREET TURN LEFT INTO MARKS STREET,PROCEED STRAIGHT AND JOIN LANDROS MARE TURN RIGHT INTO N1, PASS BOTLOKWA TAXI RANK DROP OFF AND PROCEED STRAIGHT ON N1, TO MAKHADO TAXI RANK DROP OFF TURN RIGHT AND JOIN R524 TO THOHOYANDOU TURN LEFT INTO MAIN ROAD TURN RIGHT INTO THE DEPARTMENT OF LABOUR TURN LEFT INTO MVUSULUDZO TAXI RANK DROP OFF AND LOAD, RETURN BACK THE SAME ROUTE TO OAKMOOR WEST TAXI RANK.

- 7.1.1.6. OAKMOOR WEST TAXI RANK (Origin), BURGERSFORTH TAXI RANK\* (Destination) -GPEMM(TELDTA)2610(1001XD1001XN00056275)FROM OAKMOOR WEST TAXI RANK LOAD, JOIN MBIZA STREET, TURN RIGHT INTO REV. RTJ NAMANE STREET, TURN RIGHT INTO M57,TURN LEFT INTO R25,TURN RIGHT INTO R50,TURN LEFT INTO JOIN R25, TURN RIGHT INTO N4, TURN LEFT INTO MIDDLEBURG R555, PROCEED STRAIGHT INTO BURGERSFORTH, TURN RIGHT INTO BURGERSFORTH TAXI RANK DROP OFF AND LOAD AND RETURN BACK SAME ROUTE TO OAKMOOR WEST RAXI RANK.
- 7.1.1.7. OAKMOOR WEST TAXI RANK (Origin), BOCHUM TAXI RANK\* (Destination) -GPEMM(TELDTA)2611(1001XD1001XO00056276)FROM OAKMOOR WEST TAXI RANK LOAD JOIN MBIZA STREET TURN RIGHT INTO RTJ NAMANI ROAD TURN RIGHT INTO TEMBISA NEW ROUTE TURN LEFT INTO OLD PRETORIA ROAD M57, TURN RIGHT INTO R562, TURN LEFT INTO R21, TURN RIGHT INTO N1 PROCEED STRAIGHT INTO GRANSKOP TOLL GATE PROCEED STRAIGHT INTO NABOOMSPRUIT PASS MOKOPANE PROCEED STRAIGHT INTO GROBLER STREET TURN LEFT INTO MARKS STREET,PROCEED STRAIGHT AND JOIN WITKLIP STREET, PROCEED STRAIGHT TO JOIN R521,PROCEED STRAIGHT TO DENDRON AND TURN LEFT INTO MAIN ROAD INTO BOCHUM TAXI RANK DROP OFF AND LOAD, RETURN BACK THE SAME ROUTE TO OAKMOOR WEST TAXI RANK.
- 7.1.1.8. OAKMOOR WEST TAXI RANK (Origin), HAMMANSKRAAL MAIN TAXI RANK (Destination) -GPEMM(TELDTA)2612(1001XD1001N110057153)FROM OAKMOOR WEST TAXI RANK LOAD JOIN MBIZA STREET TURN RIGHT INTO NAMANI STREET, TURN RIGHT INTO M57, TURN LEFT AND PROCEED STRAIGHT TO JOIN M57 TURN RIGHT INTO R562, TURN LEFT INTO R21, TURN LEFT INTO N1, TURN LEFT INTO HAAM STREET TURN RIGHT INTO R101, TURN LEFT INTO HAMMANSKRAAL TAXI RANK DROP OFF AND LOAD, RETURN BACK THE SAME ROUTE TO OAKMOOR WEST TAXI RANK.
- 7.1.1.9. OAKMOOR WEST TAXI RANK (Origin), ELLISRUS TAXI RANK\* (Destination) -GPEMM(TELDTA)2601(1001XD1001XE00056266)FROM OAKMOOR WEST TAXI RANK LOAD, JOIN MBIZA STREET TURN RIGHT INTO NAMANI STREET, TURN RIGHT INTO M57,TURN LEFT AND PROCEED STRAIGHT TO JOIN M57 TURN RIGHT INTO R562,TURN LEFT INTO R21,TURN LEFT INTO N1, PROCEED STRAIGHT TO KRANSKOP TOLLGATE,TURN LEFT INTO R33, PROCEED STRAIGHT AND JOIN ELLISRUS R33,PROCEED STRAIGHT TO R517,PROCEED STRAIGHT AND JOIN ELLISRUS R33 TURN RIGHT INTO R510, TURN RIGHT AND TURN LEFT INTO TO FOX ODENDAAR STREET,TURN LEFT INTO HENDRICK STREET TO ELLISRUS TAXI RANK DROP OFF AND LOAD AND RETURN BACK SAME ROUTE TO OAKMOOR WEST TAXI RANK.
- 7.1.1.1 OAKMOOR WEST TAXI RANK (Origin), LEPOROGONG TAXI RANK\* (Destination) -GPEMM(TELDTA)2602(1001XD1001XF00056267)FROM OAKMOOR WEST TAXI RANK LOAD, JOIN MBIZA STREET, TURN RIGHT INTO NAMANI STREET TURN RIGHT INTO M57, TURN LEFT INTO R21, TURN LEFT TO JOIN N1, TURN LEFT INTO R519, TURN RIGHT INTO R579, TURN RIGHT INTO R37, DROP OFF AT SEROBANENG VILLAGE, PROCEED STRAIGHT TO R37, TURN RIGHT INTO LEROPORONG TAXI RANK DROP OFF AND LOAD AND RETURN BACK THE SAME ROUTE TO OAKMOOR WEST TAXI RANK.
- 7.1.1.1 OAKMOOR WEST TAXI RANK (Origin), KWANDEBELE (MATSHIDING VILLAGE )TAXI RANK \* (Destination) -GPEMM(TELDTA)2603(1001XD1001XG00056268)FROM OAKMOOR WEST TAXI RANK LOAD JOIN MBIZA STREET, TURN RIGHT INTO NAMANI STREET, TURN RIGHT INTO M57, TURN LEFT INTO R25, TURN RIGHT INTO R50, TURN LEFT TO JOIN R25, TURN LEFT TO JOIN R568, PROCEED AND TO JOIN R513, TURN RIGHT INTO ENKANGALA TAXI RANK DROP OFF, PROCEED STRAIGHT INTO R513, PROCEED STRAIGHT AND JOIN R568, TURN RIGHT INTO KWAMHLANGA TAXI RANK DROP OFF, TURN RIGHT INTO R573 PROCEED STRAIGHT TO KWAGGAFONTEIN TAXI RANK DROP OFF, PROCEED STRAIGHT TO JOIN R573, TURN RIGHT TO MOTETI TAXI RANK DROP OFF, PROCEED STRAIGHT AND TURN LEFT TO JOIN R573 TURN LEFT INTO MATSHIDING VILLAGE TAXI RANK DROP OFF AND LOAD AND RETURN WITH MOLOTO ROAD TURN RIGHT INTO R513 AND JOIN ZAMBEZI ROAD, TURN LEFT INTO N1, PROCEED STRAIGHT AND TURN LEFT INTO R21, TURN RIGHT INTO R562, TURN LEFT INTO M57, DROP OFF ALONG THE ROUTE AT OAKMOOR STATION PROCEED STRAIGHT TO JOIN PRETORIA ROAD, TO KEMPTON PARK TAXI RANK DROP OFF, PROCEED STRAIGHT WITH PRETORIA ROAD TURN RIGHT INTO JET PARK ROAD TURN LEFT INTO GRAFT ROAD TO JOIN PRETORIA ROAD TURN LEFT INTO SHARON ROAD AND TURN RIGHT INTO MAIN REEF ROAD PASS PRIMROSE TURN LEFT INTO VICTORIA STREET AND JOIN M37, TURN LEFT INTO SHORT STREET JOIN WATSON STREET, TURN LEFT INTO HIGH STREET, TURN LEFT INTO PLANTATION ROAD, TURN LEFT INTO GERMISTON TAXI RANK DROP OFF RETURN BACK SAME ROUTE TO JOIN M57, TURN LEFT INTO NAMANI STREET AND TURN LEFT INTO MBIZA STREET TO JOIN OAKMOOR WEST TAXI RANK.
- 7.1.1.1 OAKMOOR WEST TAXI RANK (Origin), OHRISTARD TAXI RANK\* (Destination) -GPEMM(TELDTA)2604(1001XD1001XH00056269)FROM WEST TAXI RANK LOAD JOIN MBIZA STREET, TURN RIGHT INTO NAMANI STREET, TURN RIGHT INTO M57,TURN LEFT INTO R25,TURN RIGHT INTO R50,TURN LEFT TO JOIN R25, TURN RIGHT INTO N4 PASS WITBANK,PASS MIDDLEBURG TURN LEFT INTO R36 IN BALFAST,PROCEED STRAIGHT AND PASS LICHTENBURG TO OHRISTARD TAXI RANK DROP OFF,PROCEED

STRAIGHT TO LEBOYENG VILLAGE DROP OFF, RETURN BACK TO OHRISTARD TAXI RANK LOAD AND RETURN BACK THE SAME ROUTE TO OAKMOOR WEST TAXI RANK.

1) AOGPGP0125539 2) ZS MAVUSO 7803115725087 8

4) not available New OL

6)

3) 6539 GASELA STREET, DAVETON, BENONI, 1520 Benoni Taxi Association
5) 1 x 15 (Seating) Gazette Number: EKU - New App 31 (10 Sep 2018)

- 7.1.) Proposed List of Routes
- 7.1.1.) Minibus taxi-type service
- 7.1.1.1. BARCELONA TAXI RANK (Origin), DUNSWART STATION TAXI RANK (Destination) -GPEMMBTA0111(1000P81000J100050971)FROM BARCELONA TAXI RANK LOAD, PROCEED STRAIGHT INTO ETWATWA WEST TAXI RANK LOAD,PROCEED STRAIGHT INTO KOPIE MOTEBANG AVENUE,TURN RIGHT INTO HOLLFONTEIN ROAD,TURN RIGHT INTO N12,OFF RAMP INTO ATLAS ROAD, TURN RIGHT INTO COMMISIONER STREET,PROCEED STRAIGHT INTO DUNSWARD STATION TAXI RANK DROP OFF AND LOAD AND RETURN BACK SAME ROUTE TO BARCELONA TAXI RANK.
- 7.1.1.2. DAVEYTON MAIN TAXI RANK (Origin), DUNSWART STATION TAXI RANK (Destination) -GPEMMBTA0112(1000XP1000P800050972)FROM DAVEYTON MAIN TAXI RANK LOAD,PROCEED STRAIGHT INTO EISELEN STREET,PROCEED STRAIGHT AND JOIN HEALD STREET,PROCEED STRAIGHT INTO DAVEYTON ROAD,TURN RIGHT INTO NEW MODDER ROAD,PROCEED STRAIGHT AND JOIN AMPHILL AVENUE,PROCEED STRAIGHT AND JOIN MAIN REEF ROAD,TURN LEFT INTO COMMISSIONER STREET,TURN RIGHT INTO DUNSWART TAXI RANK DROP OFF AND LOAD AND RETURN BACK SAME ROUTE TO DAVEYTON MAIN TAXI RANK.
- 7.1.1.3. BENONI MARKET TAXI RANK (Origin), MAMKELI STREET TEMPORARY ALLOCATED TAXI RANK (WATTVILLE) (Destination) - GPEMMBTA0115(1000XP1000P100050973)FROM BENONI MARKET TAXI RANK LOAD, TURN RIGHT INTO LURTON ROAD, TURN LEFT INTO BIRMINGHAM ROAD, TURN RIGHT INTO READING ROAD, PROCEED STRAIGHT AND JOIN MABUYA STREET DROP OFF AND LOAD, TURN LEFT INTO DUBE STREET DROP OFF AND LOAD, PROCEED STRAIGHT AND TURN RIGHT INTO XABA STREET DROP OFF AND LOAD, PROCEED STRAIGHT INTO MAMKELI STREET DROP OFF AND LOAD AND RETURN BACK SAME ROUTE TO BENONI MARKET TAXI RANK.
- 7.1.1.4. BENONI STATION TAXI RANK (Origin), DAVEYTON MAIN TAXI RANK (Destination) -GPEMMBTA0113(1000XP1001FJ10050974)FROM BENONI STATION TAXI RANK LOAD, TURN LEFT INTO LIVERPOOL ROAD, TURN RIGHT INTO HARPER AVENUE, TURN RIGHT INTO VOORTREKKER STREET, TURN LEFT INTO SNAKE ROAD, TURN RIGHT INTO MAIN REEF ROAD, TURN LEFT INTO DAVEYTON ROAD, PROCEED STRAIGHT AND JOIN HEALD STREET, PROCEED STRAIGHT INTO PHASWANE STREET DROP OFF AND LOAD, PROCEED STRAIGHT INTO NGOMANE STREET DROP OFF AND LOAD, PROCEED STRAIGHT INTO DUNGENI STREET DROP OFF AND LOAD, PROCEED STRAIGHT INTO SEHOKO STREET DROP OFF AND LOAD, PROCEED STRAIGHT INTO MOCKE STREET DROP OFF AND LOAD, PROCEED STRAIGHT INTO RAMZA STREET DROP OFF AND LOAD, PROCEED STRAIGHT INTO SEHOKO STREET DROP OFF AND LOAD, PROCEED STRAIGHT INTO MOCKE STREET DROP OFF AND LOAD, PROCEED STRAIGHT INTO RAMZA STREET DROP OFF AND LOAD, PROCEED STRAIGHT INTO ITHONGA STREET DROP OFF AND LOAD, PROCEED STRAIGHT INTO ISIGALO STREET DROP OFF AND LOAD, PROCEED STRAIGHT INTO GUMEDE STREET DROP OFF AND LOAD, PROCEED STRAIGHT INTO TURTON STREET DROP OFF AND LOAD, PROCEED STRAIGHT INTO MOLOKO STREET DROP OFF AND LOAD, PROCEED STRAIGHT INTO GUMEDE STREET DROP OFF AND LOAD, PROCEED STRAIGHT INTO TURTON STREET DROP OFF AND LOAD, PROCEED STRAIGHT INTO MOLOKO STREET DROP OFF AND LOAD, PROCEED STRAIGHT INTO ISIGALO STREET, TURN RIGHT INTO MOLOKO STREET, TURN RIGHT INTO SEYISO STREET, TURN RIGHT INTO MOLOKO STREET DROP OFF AND LOAD, TURN LEFT INTO SEYISO STREET, PROCEED STRAIGHT INTO DAVEYTON MAIN TAXI RANK DROP OFF AND LOAD AND RETURN BACK SAME ROUTE TO BENONI STATION TAXI RANK.
- 7.1.1.5. BENONI STATION TAXI RANK (Origin), PRETORIA BOSMAN STATION TAXI RANK (Destination) -GPEMMBTA0114(1000P71000L810050975)FROM BENONI STATION TAXI RANK LOAD,PROCEED STRAIGHT INTO LURTON ROAD, TURN LEFT INTO LIVERPOOL STREET,TURN RIGHT INTO HARPUR AVENUE,TURN LEFT INTO BUNYAN STREET,PROCEED STRAIGHT AND JOIN GREAT NORTH ROAD,TURN RIGHT INTO HIGH ROAD,PROCEED STRAIGHT AND JOIN R25 (OLIFANTS ROAD) TURN RIGHT INTO FREEWAY R21,PROCEED STRAIGHT INTO MANDELA DRIVE ,TURN LEFT INTO BOSMAN STREET, PROCEED STRAIGHT INTO BOSMAN STATION TAXI RANK DROP OFF AND LOAD AND RETURN BACK SAME ROUTE TO BENONI TAXI RANK.
- 7.1.1.6. DAVEYTON MAIN TAXI RANK (Origin), NORTHMEAD TAXI RANK (Destination) -GPEMMBTA0131(1205LB1000P500050976)FROM DAVEYTON TAXI RANK LOAD,PROCEED STRAIGHT INTO TURTON STREET, PROCEED STRAIGHT INTO LURRIE ROAD,TURN LEFT INTO KERK STREET,TURN LEFT INTO R51,TURN RIGHT INTO PUTFONTEIN ROAD,TURN RIGHT INTO N12, OFF RAMP INTO SNAKE ROAD,TURN RIGHT INTO PRETORIA ROAD,TURN LEFT INTO ELEVENTH STREET,TURN RIGHT INTO O'LERRYMEIL STREET,PROCEED STRAIGHT INTO STOCKROSS STREET,PROCEED STRAIGHT AND JOIN HANNEKOM STREET,PROCEED STRAIGHT INTO WEBB STREET DROP OFF AND LOAD,TURN RIGHT INTO GREAT NBORTH ROAD DROP OFF AND LOAD,TURN LEFT INTO HOSPITAL ROAD DROP OFF AND LOAD,TURN LEFT INTO

NORTHMEAD TAXI RANK DROP OFF AND LOAD AND RETURN BACK SAME ROUTE TO DAVEYTON TAXI RANK .

- 7.1.1.7. DAVEYTON CENTRAL TAXI RANK (Origin), ATLASVILLE TAXI RANK (Destination) -GPEMMBTA0134(1000P81000P700050995)FROM DAVEYTON CENTRAL TAXI RANK LOAD, PROCEED STRAIGHT INTO TURTON STREET, PROCEED STRAIGHT AND JOIN LURRIE ROAD, TURN LEFT INTO KERK STREET, TURN LEFT INTO R51 PAUL KRUGER ROAD, DROP OFF AND LOAD, TURN RIGHT INTO BEDFONTEIN ROAD DROP OFF AND LOAD, TURN RIGHT INTO N12, OFF RAMP AND TURN RIGHT INTO ATLAS ROAD DROP OFF AND LOAD ALONG THE ROUTE, TURN RIGHT INTO FINCH ROAD, TURN LEFT INTO ATLAS TAXI RANK DROP OFF AND LOAD AND RETURN BACK SAME ROUTE TO DAVEYTON CENTRAL TAXI RANK.
- 7.1.1.8. LAKESIDE TAXI RANK (Lake Side Mall) (Origin), SEYISO & EISELEN STREET TEMPORARY ALLOCATED TAXI RANK (DAVEYTON) (Destination) - GPEMMBTA0103(1384361A2UYM00050996)FROM TEMPORARY ALLOCATED TAXI RANK NEXT TO LAKESIDE MALL IN BENONI LOAD TURN LEFT INTO VOORTREKKER STREET TURN LEFT INTO KEMPSTON STREET, TURN RIGHT INTO WILLSTEAD STREET, TURN LEFT INTO PRINCESS STREET, PROCEED STRAIGHT AND JOIN NEW MODDER ROAD, TURN LEFT INTO DAVEYTON ROAD, PROCEED STRAIGHT INTO HEALD STREET DROP OFF AND LOAD, PROCEED STRAIGHT INTO MATHEWSON STREET DROP OFF AND LOAD, PROCEED STRAIGHT INTO PHASWANA STREET DROP OFF AND LOAD, PROCEED STREET INTO NGOMANE STREET DROP OFF AND LOAD, PROCEED STRAIGHT INTO MPISANE STREET DROP OFF AND LOAD.PROCEED STRAIGHT INTO TRAFFIC CIRCLE DROP OFF AND LOAD.PROCEED STRAIGHT INTO EISELEN STREEET DROP OFF AND LOAD, PROCEED STRAIGHT INTO DAVEYTON MALL TAXI RANK DROP OFF AND LOAD, PROCEED STRAIGHT INTO EISELEN AND DUNGENI STREET DROP OFF AND LOAD, PROCEED STRAIGHT INTO WESLEY PROCEED STRAIGHT INTO GUMEDE STREET PROCEED STRAIGHT INTO THITHA THEATRE DROP OFF AND LOAD, PROCEED STRAIGHT INTO TUTON STREET DROP OFF AND LOAD, PROCEED STRAIGHT INTO CATHOLIC CHURCH DROP OFF AND LOAD, PROCEED STRAIGHT INTO GUMBI STREET DROP OFF AND LOAD, PROCEEED STRAIGHT INTO KWA KHUMALO SHOP DROP OFF AND LOAD, PROCEED STRAIGHT INTO POLONY PASSAGE DROP OFF AND LOAD , PROCEED STRAIGHT INTO NKABINDE STREET DROP OFF AND LOAD, PROCEED STRAIGHT INTO BHEKUZULU AND EISELEN STREET DROP OFF AND LOAD, PROCEED STRAIGHT INTO INAMA STREET DROP OFF AND LOAD PROCEED STRAIGHT INTO SEYISO AND EISELEN TEMPORARY ALLOCATED TAXI RANK DROP- OFF AND LOAD AND RETURN BACK SAME ROUTE TO LAKESIDE TAXI RANK.
- 7.1.1.9. BARCELONA TAXI RANK (Origin), RYNFIELD TEMPORARY ALLOCATED TAXI RANK (Destination) -GPEMMBTA0133(1000PD1203E900050994)FROM BARCELONA TAXI RANK LOAD, PROCEED STRAIGHT INTO MORGAN MTEBATEBA ROAD, PROCEED STRAIGHT INTO DURANT ROAD, PROCEED STRAIGHT INTO SPRINGS ROAD DROP OFF AND LOAD, TURN LEFT INTO PRETORIA ROAD DROP OFF AND LOAD, PROCEED STRAIGHT INTO HASSIE PARK IN RYNFIELD DROP OFF AND LOAD AND RETURN BACK SAME ROUTE TO BARCELONA TAXI RANK.
- 7.1.1.1 LAS VEGAS TAXI RANK (ETWATWA) (Origin), SPRINGS STATION MAIN TAXI RANK (Destination) -GPEMMBTA0132(1000BX1000P500050993)FROM LASVEGAS TAXI RANK (ETWATWA) LOAD,TURN LEFT INTO EISELEN STREET,TURN RIGHT INTO R555, PROCEED STRAIGHT INTO PANSY STREET,PROCEED STRAIGHT INTO MAIN WELGEDACHT DROP OFF AND LOAD,TURN LEFT INTO R29 SPRINGS ROAD DROP OFF AND LOAD,TURN RIGHT INTO SECOND STREET DROP OFF AND LOAD,PROCEED STRAIGHT INTO SPRINGS STATION TAXI RANK DROP OFF AND LOAD AND RETURN BACK SAME ROUTE TO LASVEGAS TAXI RANK(ETWATWA).
- 7.1.1.1 BENONI STATION TAXI RANK (Origin), BARCELONA TAXI RANK (Destination) -GPEMMBTA0119(1000P11000PD00050981)FROM BENONI STATION TAXI RANK LOAD, TURN LEFT INTO LURTON ROAD, TURN LEFT INTO LIVERPOOL ROAD, TURN RIGHT INTO HAPUR AVENUE, TURN LEFT INTO BUNYAN STREET, TURN RIGHT INTO N12, OFF-RAMP AND TURN LEFT INTO PUTFONTEIN ROAD DROP OFF AND LOAD, TURN LEFT INTO R51 DROP OFF AND LOAD, PROCEED STRAIGHT INTO DURANT ROAD DROP OFF AND LOAD, PROCEED STRAIGHT INTO MORGAN TEBATABA ROAD DROP OFF AND LOAD, PROCEED STRAIGHT INTO BARCELONA TAXI RANK DROP OFF AND LOAD AND RETURN BACK SAME ROUTE TO BENONI STATION TAXI RANK,
- 7.1.1.1 LAKESIDE TAXI RANK (Lake Side Mall) (Origin), DUNGENI (Daveyton) (Destination) -GPEMMBTA0102(1000P21383T900050992)FROM LAKESIDE MALL TAXI RANK LOAD, TURN LEFT INTO VOORTREKKER STREET, TURN LEFT INTO KEMPSTON STREET, TURN RIGHT INTO WILLSTEAD STREET, TURN LEFT INTO PRINCESS STREET, PROCEED STRAIGHT AND JOIN NEW MODDE ROAD, TURN LEFT INTO DAVEYTON ROAD, PROCEED STRAIGHT INTO HEALD STREET DROP OFF AND LOAD, PROCEED STRAIGHT INTO MATHEWSON STREET DROP OFF AND LOAD, PROCEED STRAIGHT INTO BRITS STREET DROP OFF AND LOAD, U-TURN AT MATHEWSON STREET, TURN LEFT INTO SEHOKO STREET DROP OFF AND LOAD, PROCEED STRAIGHT INTO THONGA STREET DROP OFF AND LOAD, TURN LEFT INTO DUNGENI STREET DROP OFF AND LOAD, U-TURN AT DUNGENI STREET, INTO EISELEN STREET DROP OFF AND LOAD AND RETURN BACK SAME ROUTE TO LAKESIDE TAXI RANK.
- 7.1.1.1 ETWATWA EAST LASVEGAS TAXI RANK (Origin), BENONI TRAFFIC CIRCLE CORNER OF LIVERPOOL, BIRNMINGHAM & READING STREET (Destination) - GPEMMBTA0116(1000P81000XP00050977)FROM ETWATWA EAST LASVEGAS TAXI RANK LOAD,INTO EISELEN STREET,PROCEED STRAIGHT AND TURN RIGHT INTO

MADIKIZELA STREET, TURN RIGHT INTO HOLLFONTEIN PROCEED STRAIGHT AND JOIN N12, OFF RAMP INTO SNAKE ROAD TURN RIGHT INTO NEW MODDER ROAD, PROCEED STRAIGHT AND JOIN AMPHILL ROAD DROP OFF AND LOAD, TURN LEFT INTO TOM JONES STREET DROP OFF AND LOAD, TURN RIGHT INTO HAPUR AVENUE DROP OFF AND LOAD, TURN LEFT INTO LIVERPOOL ROAD, TURN RIGHT INTO LURTON ROAD DROP OFF AND LOAD, TURN LEFT INTO BIRMINGHAM ROAD DROP OFF AND LOAD, PROCEED STRAIGHT INTO TRAFFIC CIRCLE AT BIRMINGHAM, LIVERPOOL AND READING DROP OFF AND LOAD AND RETURN BACK SAME ROUTE TO ETWATWA EAST LASVEGAS TAXI RANK.

- 7.1.1.1 DAVEYTON MAIN TAXI RANK (Origin), OAKMORE STATION TAXI RANK (Destination) -GPEMMBTA0118(1000J21000J300050980)FROM DAVEYTON MAIN TAXI RANK LOAD, TURN RIGHT INTO EISELEN STREET, PROCEED STRAIGHT INTO HEALD STREET, TURN RIGHT INTO KINGSWAY ROAD, TURN RIGHT INTO R51, TURN LEFT INTO SPRINGS ROAD, PROCEED STRAIGHT AND TURN RIGHT INTO PRETORIA ROAD, TURN LEFT INTO PUTFONTEIN ROAD, TURN RIGHT INTO R23, TURN RIGHT INTO OLD PRETORIA ROAD, TURN LEFT INTO OAKMOOR STATION TAXI RANK DROP OFF AND LOAD AND RETURN BACK SAME ROUTE TO DAVEYTON MAIN TAXI RANK.
- 7.1.1.1 BARCELONA TAXI RANK & ETWATWA WEST TAXI RANK (Origin), HOSPITAL ROAD TAXI RANK (FARAMEYER) (Destination) - GPEMMBTA0105A1(1000PD1000KP00051275)FROM BARCELONA TAXI RANK LOAD,PROCEED STRAIGHT INTO ETWATWA WEST TAXI RANK LOAD,PROCEED STRAIGHT INTO KOPIE MOTEBANG AVENUE,TURN RIGHT INTO HOLLFONTEIN ROAD,TURN RIGHT INTO N12,OFF RAMP INTO TOM JONES,TURN RIGHT INTO GREAT NORTH ROAD,TURN LEFT INTO MAIN STREET,TURN RIGHT INTO BAYLEY STREET,PROCEED STRAIGHT INTO SOUTHY STREET,PROCEED STRAIGHT INTO KEI ROAD,TURN LEFT INTO HOSPITAL ROAD TAXI RANK DROP OFF AND LOAD AND RETURN BACK SAME ROUTE TO THWATHWA EAST LASVEGAS TAXI RANK.
- 7.1.1.1 ETWATWA EAST LASVEGAS TAXI RANK (Origin), HOSPITAL ROAD TAXI RANK (FARAMEYER) (Destination) -GPEMMBTA0105(1001JI1000KP00051274)FROM ETWATWA EAST LASVEGAS TAXI RANK LOAD,PROCEED STRAIGHT EISELEN STREET,TURN RIGHT INTO MADIKIZELA STREET ,PROCEED STRAIGHT AND TURN RIGHT INTO HOLLFONTEIN ROAD,TURN RIGHT INTO N12,OFF RAMP INTO TOM JONES,TURN RIGHT INTO GREAT NORTH ROAD,TURN LEFT INTO MAIN STREET,TURN RIGHT INTO BAYLEY STREET,PROCEED STRAIGHT INTO SOUTH STREET,PROCEED STRAIGHT INTO KEI ROAD,TURN LEFT INTO HOSPITAL ROAD TAXI RANK DROP OFF AND LOAD AND RETURN BACK SAME ROUTE TO THWATHWA EAST LASVEGAS TAXI RANK.
- 7.1.1.1 SEYISO & EISELEN STREET TEMPORARY ALLOCATED TAXI RANK (DAVEYTON) (Origin), BENONI TRAFFIC CIRCLE CORNER OF LIVERPOOL, BIRNMINGHAM & READING STREET (Destination) GPEMMBTA0104(1000P81000XP00051273)FROM SEYISO & EISELEN TEMPORARY ALLOCATED TAXI RANK LOAD, TURN RIGHT INTO MOCKE STREET, TURN RIGHT5 INTO EISELEN STREET, PROCEED STRAIGHT INTO HEALD STREET, PROCEED STRAIGHT INTO DAVEYTON ROAD, TURN RIGHT INTO NEW MODDER ROAD, TURN RIGHT INTO AMPHILL AVENUE DROP OFF AND LOAD ALONG THE ROUTE, PROCEED STRAIGHT INTO KIMBOLTON ROAD DROP OFF ANHD LOAD ALONG THE ROUTE, PROCEED STRAIGHT INTO KIMBOLTON ROAD DROP OFF AND LOAD ALONG THE ROUTE, PROCEED STRAIGHT INTO LIVERPOOL ROAD, TURN RIGHT INTO LUTON ROAD DROP OFF AND LOAD ALONG THE ROUTE, PROCEED STRAIGHT AND TURN LEFT INTO BIRMINGHAM ROAD DROP OFF AND LOAD ALONG THE ROUTE, PROCEED STRAIGHT INTO TURN LEFT INTO BIRMINGHAM AND READING STREET DROP OFF AND LOAD AND RETRUN BACK SAME ROUTE TO SEYISO & EISELEN TEMPORARY ALLOCATED TAXI RANK. ORIGIN & DESTINATION VISA VERSA???????
- 7.1.1.1 LAKESIDE TAXI RANK (Lake Side Mall) (Origin), SEYISO & EISELEN STREET TEMPORARY ALLOCATED TAXI RANK (DAVEYTON) (Destination) - GPEMMBTA0103A5(1000P21000P800051272)FROM TEMPORARY ALLOCATED TAXI RANK NEXT TO LAKESIDE MALL IN BENONI LOAD,TURN RIGHT INTO VOORTREKKER STREET,PROCEED STRAIGHT AND JOIN 7TH STREET,TURN RIGHT INTO 5TH STREEET,TURN LEFT INTO 2ND STREET DROP OFF AND LOAD,TURN RIGHT INTO ELEVENTH STREET DROP OFF AND LOAD,TURN LEFT INTO PRETORIA ROAD DROP OFF AND LOAD,TURN RIGHT INTO SPRINGS ROAD R51 DROP OFF AND LOAD,TURN RIGHT INTO CONCOURT STREET/SENTRAST STREET DROP OFF AND LOAD,TURN LEFT INTO TOTIUS STREET DROP OFF AND LOAD,TURN RIGHT AND JOIN SPRINGS ROAD DROP OFFAND LOAD,TURN RIGHT INTO CONCOURT STREET/SENTRAST STREET DROP OFF AND LOAD,TURN RIGHT INTO KINGSWAY ROAD DROP OFF AND LOAD,TURN LEFT INTO HEALD STREET, DROP OFF AND LOAD AND PROCEED STRAIGHT INTO VARIOUS ALTERNATIVES,DROP OFF AND LOAD AND RETURN BACK TO LAKESIDE TAXI RANK.
- 7.1.1.1 LAKESIDE TAXI RANK (Lake Side Mall) (Origin), SEYISO & EISELEN STREET TEMPORARY ALLOCATED TAXI RANK (DAVEYTON) (Destination) - GPEMMBTA0103A4(1000P21000P800051271)FROM TEMPORARY ALLOCATED TAXI RANK NEXT TO LAKESIDE MALL LOAD, TURN LEFT INTO VOORTREKKER STREET, TURN LEFT INTO KEMPSTON STREET, TURN RIGHT INTO WILLSTEAD STREET, TURN LEFT INTO PRINCESS STREET, PROCEED STRAIGHT AND JOIN NEW MODDE ROAD, TURN LEFT INTO DAVEYTON ROAD, PROCEED STRAIGHT INTO HEALD STREET DROP OFF AND LOAD, PROCEED STRAIGHT AND JOIN EISELEN STREET, TURN LEFT INTO MOCKE STREET DROP OFF AND LOAD, PROCEED STRAIGHT AND TURN LEFT INTO EISELEN STREET, PROCEED STRAIGHT INTO SEYISO AND EISELEN TEMPORARY ALLOCATED TAXI RANK DROP OFF AND LOAD, AND RETURN BACK SAME ROUTE TO LAKESIDE TAXI RANK.
- 7.1.1.2 LAKESIDE TAXI RANK (Lake Side Mall) (Origin), SEYISO & EISELEN STREET TEMPORARY ALLOCATED TAXI RANK (DAVEYTON) (Destination) - GPEMMBTA0103A3(1000P21000P800051269)FROM TEMPORARY ALLOCATED 565

TAXI RANK NEXT TO LAKESIDE MALL IN BENONI LOAD, TURN LEFT INTO VOORTREKKER STREET, TURN LEFT INTO KEMPSTON STREET, TURN RIGHT INTO WILLSTEAD STREET, TURN LEFT INTO PRINCESS STREET, PROCEED STRAIGHT AND JOIN NEW MODDER ROAD, TURN LEFT INTO DAVEYTON ROAD, PROCEED STRAIGHT INTO HEALD STREET DROP OFF AND LOAD, TURN LEFT INTO NGOMANI STREET DROP OFF AND LOAD, TURN RIGHT INTO SIGALO STREET DROP OFF AND LOAD, TURN RIGHT INTI GIJA STREET DROP-OFF AND LOAD, PROCEED STRAIGHT INTO HLAKWANE STREET DROP OFF AND LOAD, PROCEED STRAIGHT AND TURN LEFT INTO TUTON STREET DROP-OFF AND LOAD, PROCEED STRAIGHT INTO EISELEN DROP OFF AND LOAD, PROCEED STRAIGHT INTO SEYISO AND EISELEN STREET TEMPORARY ALLCATED TAXI RANK DROP OFF AND LOAD AND RETURN BACK SAME ROUTE TO LAKESIDE MALL TAXI RANK(BENONI).

- 7.1.1.2 LAKESIDE TAXI RANK (Lake Side Mall) (Origin), SEYISO & EISELEN STREET TEMPORARY ALLOCATED TAXI RANK (DAVEYTON) (Destination) - GPEMMBTA0103A2(1000P21000P800051268)FROM TEMPORARY ALLOCATED TAXI RANK NEXT TO LAKESIDE MALL IN BENONI LOAD,TURN LEFT INTO VOORTREKKER STREET,TURN LEFT INTO KEMPSTON STREET,TURN RIGHT INTO WILLSTEAD STREET,TURN LEFT INTO PRINCESS STREET,PROCEED STRAIGHT AND JOIN NEW MODDER ROAD,TURN LEFT INTO DAVEYTON ROAD,PROCEED STRAIGHT INTO HEALD STREET DROP OFF AND LOAD,PROCEED STRAIGHT INTO MATHEWSON STREET DROP OFF AND LOAD,TURN LEFT INTO PHASWANA STREET DROP OFF AND LOAD,PROCEED STRAIGHT AND TURN RIGHT INTO SEHOKO STREET DROP OFF AND LOAD,PROCEED STRAIGHT INTO THONGA STREET,DROP OFF AND LOAD, PROCEED STRAIGHT INTO RHAMZA STREET DROP OFF AND LOAD,PROCEED STRAIGHT AND TURN RIGHT INTO GUMEDE STREET DROP- OFF AND LOAD,TURN LEFT INTO MOCKE STREET DROP OFF AND LOAD,PROCEED STRAIGHT INTO RHAMZA STREET DROP OFF AND LOAD,PROCEED STRAIGHT AND TURN RIGHT INTO GUMEDE STREET DROP- OFF AND LOAD,TURN LEFT INTO MOCKE STREET DROP OFF AND LOAD,TURN LEFT INTO EISELEN STREET DROP-OFF AND LOAD,PROCEED STRAIGHT INTO EISELEN STREET TEMPORARY ALLOCATED TAXI RANK DROP OFF AND LOAD,PROCEED STRAIGHT INTO EISELEN STREET MALL TAXI RANK(BENONI).
- 7.1.1.2 DAVEYTON MAIN TAXI RANK (Origin), APEX-INDUSTRIES TAXI RANK (Destination) -GPEMMBTA0130(1000J11000P500051009)FROM DAVEYTON TAXI RANK LOAD, TURN RIGHT INTO EISELEN STREET, PROCEED STRAIGHT INTO HEALD STREET, PROCEED STRAIGHT INTO DAVEYTON ROAD, TURN LEFT INTO MAIN REEF ROAD, TURN RIGHT INTO APEX ROAD DROP OFF AND LOAD, TURN LEFT INTO DE TROIT ROAD, TURN RIGHT INTO APEX STREET, IN APEX INDUSTRIES DROP OFF AND LOAD AND RETURN BACK SAME ROUTE TO DAVEYTON TAXI RANK.
- 7.1.1.2 LAKESIDE TAXI RANK (Lake Side Mall) (Origin), SEYISO & EISELEN STREET TEMPORARY ALLOCATED TAXI RANK (DAVEYTON) (Destination) - GPEMMBTA0103A1(1000P21000P800051265)FROM TEMPORARY ALLOCATED TAXI RANK NEXT TO LAKESIDE MALL IN BENONI LOAD,TURN LEFT INTO VOORTREKKER STREET,TURN LEFT INTO KEMPSTON STREET,TURN RIGHT INTO WILLSTEAD STREET,TURN LEFT INTO PRINCESS STREET,PROCEED STRAIGHT AND JOIN NEW MODDER ROAD,TURN LEFT INTO DAVEYTON ROAD,PROCEED STRAIGHT INTO HEALD STREET DROP OFF AND LOAD ,PROCEED STRAIGHT INTO MATHEWSON STREET DROP OFF AND LOAD,PROCEED STRAIGHT INTO BRITS STREET DROP OFF AND LOAD,U-TURN AT MATHEWSON STREET,TURN LEFT INTO SEHOKO STREET DROP OFF AND LOAD,PROCEED STRAIGHT INTO THONGA STREET DROP OFF AND LOAD, TURN LEFT INTO DUNGENI STREET DROP OFF AND LOAD,U-TURN AT DUNGENI STREET, INTO EISELEN STREET TEMPORARY ALLOCATED TAXI RANK DROP OFF AND LOAD AND RETURN BACK SAME ROUTE TO LAKESIDE TAXI RANK.
- 7.1.1.2 BENONI STATION TAXI RANK (Origin), OAKMORE STATION TAXI RANK (Destination) -GPEMMBTA0129(1000P81000OS00051007)FROM BENONI STATION TAXI RANK LOAD, TURN LEFT INTO LURTON ROAD, TURN LEFT INTO LIVERPOOL ROAD, TURN RIGHT INTO HARPUR AVENUE, TURN LEFT INTO BUNYAN STREET, PROCEED STRAIGHT INTO GREAT NORTH ROAD, TURN RIGHT INTO HIGH ROAD, PROCEED STRAIGHT INTO R23, TURN RIGHT INTO WORTHS STREET, TURN LEFT INTO OAKMORE STATION TAXI RANK DROP OFF AND LOAD AND RETURN BACK SAME ROUTE TO BENONI STATION TAXI RANK.
- 7.1.1.2 BENONI STATION TAXI RANK (Origin), KEMPTON PARK STATION TAXI RANK (Destination) -GPEMMBTA0128(1000J41000P800051006)FROM BENONI STATION TAXI RANK LOAD,TURN LEFT INTO LURTON ROAD,TURN LEFT INTO LIVERPOOL ROAD,TURN RIGHT INTO HAPUR AVENUE,TURN LEFT INTO BUNYAN STREET ,PROCEED STRAIGHT INTO GREAT NORTH ROAD, POMONA M32,TURN LEFT INTO ALBERTROSS ROAD,TURN RIGHT INTO LANGHOVEN STREET,TURN LEFT INTO CENTRAL AVENUE, TURN LEFT INTO PRETORIA ROAD,TURN RIGHT INTO KEPMTON PARK STATION TAXI RANK DROP OFF AND LOAD AND RETURN BACK SAME ROUTE TO BENONI STATION TAXI RANK.
- 7.1.1.2 LAS VEGAS TAXI RANK (ETWATWA) (Origin), ATLASVILLE TAXI RANK (Destination) -GPEMMBTA0126(1000PE1205LI00051004)FROM LASVEGAS TAXI RANK(ETWATWA) LOAD,TURN LEFT INTO EISELEN STREET,TURN RIGHT INTO MADIKIZELA STREET,TURN RIGHT INTO HOLLFONTEIN ROAD,TURN RIGHT INTO N12,OFF RAMP AND TURN RIGHT INTO ATLAS ROAD DROP OFF AND LOAD,TURN RIGHT INTO FINCH ROAD,TURN LEFT INTO FINCH ROAD DROP OFF AND LOAD AND RETURN BACK SAME ROUTE TO ETWATWA TAXI RANK (ETWATWA).
- 7.1.1.2 BENONI STATION TAXI RANK (Origin), BARCELONA TAXI RANK (Destination) -GPEMMBTA0127(1000P81000PM10051005)FROM BENONI STATION TAXI RANK LOAD, TURN LEFT INTO LURTON ROAD, TURN LEFT INTO LIVERPOOL ROAD, TURN RIGHT INTO HAPUR AVENUE, TURN LEFT INTO BUNYAN STREET, TURN RIGHT INTO N12, OFF-RAMP AND TURN LEFT INTO PUTFONTEIN ROAD DROP OFF AND LOAD, TURN LEFT INTO R51 DROP OFF AND LOAD, PROCEED STRAIGHT INTO DURANT ROAD DROP OFF AND 566

This gazette is also available free online at www.gpwonline.co.za

LOAD, PROCEED STRAIGHT INTO MORGAN TEBATABA ROAD DROP OFF AND LOAD, PROCEED STRAIGHT INTO BARCELONA TAXI RANK DROP OFF AND LOAD AND RETURN BACK SAME ROUTE TO BENONI STATION TAXI RANK,

- 7.1.1.2 LAS VEGAS TAXI RANK (ETWATWA) (Origin), SPRINGS STATION MAIN TAXI RANK (Destination) -GPEMMBTA0124(1000PE1000OS00051000)FROM LASVEGAS TAXI RANK (ETHWATHWA) LOAD,TURN LEFT INTO EISELEN STREET,TURN RIGHT INTO R555, PROCEED STRAIGHT INTO PANSY STREET,PROCEED STRAIGHT INTO MAIN WELGEDACHT DROP OFF AND LOAD,TURN LEFT INTO R29 SPRINGS ROAD DROP OFF AND LOAD,TURN RIGHT INTO SECOND STREET DROP OFF AND LOAD,PROCEED STRAIGHT INTO SPRINGS STATION TAXI RANK DROP OFF AND LOAD AND RETURN BACK SAME ROUTE TO LASVEGAS TAXI RANK(ETHWATHWA).
- 7.1.1.2 DAVEYTON CENTRAL TAXI RANK (Origin), ATLASVILLE TAXI RANK (Destination) -GPEMMBTA0125(1000P81205LI00051002)FROM DAVEYTON CENTRAL TAXI RANK LOAD, PROCEED STRAIGHT INTO TURTON STREET, PROCEED STRAIGHT AND JOIN LURRIE ROAD, TURN LEFT INTO KERK STREET, TURN LEFT INTO R51 PAUL KRUGER ROAD, DROP OFF AND LOAD, TURN RIGHT INTO BEDFONTEIN ROAD DROP OFF AND LOAD, TURN RIGHT INTO N12, OFF RAMP AND TURN RIGHT INTO ATLAS ROAD DROP OFF AND LOAD ALONG THE ROUTE, TURN RIGHT INTO FINCH ROAD, TURN LEFT INTO ATLAS TAXI RANK DROP OFF AND LOAD AND RETURN BACK SAME ROUTE TO DAVEYTON CENTRAL TAXI RANK.
- 7.1.1.3 BENONI STATION TAXI RANK (Origin), OAKMOOR A (OAKMOOR STATION) (Destination) -GPEMMBTA0121(1000P11000J000050997)FROM BENONI STATION TAXI RANK LOAD, TURN LEFT INTO LURTON ROAD, TURN LEFT INTO LIVERPOOL ROAD, TURN RIGHT INTO HARPUR AVENUE, TURN LEFT INTO BUNYAN STREET, PROCEED STRAIGHT INTO GREAT NORTH ROAD, TURN RIGHT INTO HIGH ROAD, PROCEED STRAIGHT INTO R23, TURN RIGHT INTO WORTHS STREET, TURN LEFT INTO OAKMORE STATION TAXI RANK DROP OFF AND LOAD AND RETURN BACK SAME ROUTE TO BENONI STATION TAXI RANK.
- 7.1.1.3 DUNSWART STATION TAXI RANK (Origin), ATLAS TAXI RANK (Destination) -GPEMMBTA0123(1000P81000J400050998)FROM DUNSWART STATION TAXI RANK LOAD, TURN LEFT INTO COMMISIONER STREET, TURN RIGHT INTO MAIN REEF ROAD, TURN LEFT INTO EDWARD STREET DROP OFF AND LOAD, TURN RIGHT INTO SUNNYSIDE STREET DROP OFF AND LOAD, TURN RIGHT INTO LAKEFIELD ROAD DROP OFF AND LOAD, PROCEED STRAIGHT INTO MAIN REEF ROAD DROP OFF AND LOAD , TURN LEFT INTO FUELED STREET DROP OFF AND LOAD, PROCEED STRAIGHT INTO MERCURY STREET DROP OFF AND LOAD, PROCEED STRAIGHT INTO ATLAS TAXI RANK DROP OFF AND LOAD AND RETURN BACK SAME ROUTE TO DUNSWART STATION TAXI RANK.
- 7.1.1.3 LAS VEGAS TAXI RANK (ETWATWA) (Origin), ATLAS TAXI RANK (Destination) -GPEMMBTA0135(1000PE1205LI00051298)FROM LASVEGAS TAXI RANK(ETWATWA) LOAD, TURN LEFT INTO EISELEN STREET, TURN RIGHT INTO MADIKIZELA STREET, TURN RIGHT INTO HOLLFONTEIN ROAD, TURN RIGHT INTO N12, OFF RAMP AND TURN RIGHT INTO ATLAS ROAD DROP OFF AND LOAD, TURN RIGHT INTO FINCH ROAD, TURN LEFT INTO FINCH ROADAT ATLAS TAXI RANK DROP OFF AND LOAD AND RETURN BACK SAME ROUTE TO LASVEGAS TAXI RANK(ETWATWA).
- 7.1.1.3 DAVEYTON MAIN TAXI RANK (Origin), MAMELODI DENNEBOOM TAXI RANK (Destination) -GPEMMBTA0136(1000P81000PM10051299)FROM DAVEYTON MAIN TAXI RANK LOAD,TURN LEFT INTO EISELEN STREET,TURN LEFT INTO TURTON STREET PROCEED STRAIGHT AND JOIN LURRIE ROAD,TURN RIGHT INTO KERK STREET,TURN LEFT INTO GELDENHUIS ROAD,TURN RIGHT INTO R25 BAPSFONTEIN ROAD,TURN LEFT INTO WAPADRAND LYNWOOD ROAD,PROCEED STRAIGHT INTO SIMON VERMOOD ROAD,TURN RIGHT INTO WATLOO ROAD TURN RIGHT INTO TSAMAYA ROAD,TURN RIGHT INTO MAMELODI DENNEBOOM TAXI RANK DROP 0FF AND LOAD AND RETURN BACK SAME TO DAVEYTON MAIN TAXI RANK.
- 7.1.1.3 ETWATWA WEST TAXI RANK (Origin), BENONI TRAFFIC CIRCLE CORNER OF LIVERPOOL, BIRNMINGHAM & READING STREET (Destination) GPEMMBTA0116A2(1001JI1000XP00051289)FROM BARCELONA TAXI RANK LOAD,PROCEED STRAIGHT INTO ETWATWA WEST TAXI RANK LOAD,PROCEED STRAIGHT INTO KOPIE MOTEBANG AVENUE,TURN RIGHT INTO HOLLFONTEIN ROAD,TURN RIGHT INTO N12,OFF RAMP INTO SNAKE ROAD,TURN RIGHT INTO NEW MODDER ROAD,PROCEED STRAIGHT AND JOIN AMPHILL ROAD DROP OFF AND LOAD, TURN LEFT INTO KIMBOLTON ROAD DROP OFF AND LOAD,PROCEED STRAIGHT AND JOIN LIVERPOOL ROAD,TURN RIGHT INTO LURTON ROAD DROP OFF AND LOAD,TURN LEFT INTO BIRMINGHAM ROAD DROP OFF AND LOAD,PROCEED STRAIGHT INTO BIRMINGHAM ROAD DROP OFF AND LOAD,PROCEED STRAIGHT INTO TRAFFIC CIRCLE AT BIRMINGHAM,LIVERPOOL AND READING STREET DROP OFF AND LOAD AND RETURN BACK SAME ROUTE TO ETWATWA WEST TAXI RANK.
- 7.1.1.3 ETWATWA WEST TAXI RANK (Origin), BENONI TRAFFIC CIRCLE CORNER OF LIVERPOOL, BIRNMINGHAM & READING STREET (Destination) GPEMMBTA0116A1(1001JI1000XP00051288)FROM BARCELONA TAXI RANK LOAD,PROCEED STRAIGHT INTO ETWATWA WEST TAXI RANK LOAD,PROCEED STRAIGHT INTO KOPIE MOTEBANG AVENUE,TURN RIGHT INTO HOLLFONTEIN ROAD,TURN RIGHT INTO N12,OFF RAMP INTO TOM JONES,TURN RIGHT INTO HARPUR STREET DROP OFF AND LOAD,TURN LEFT INTO LIVERPOOL STREET DROP OFF AND LOAD ,TURN LEFT INTO BIRMINGHAM 567

ROAD DROP OFF AND LOAD, PROCEED STRAIGHT INTO TRAFFIC CIRCLE AT BIRMINGHAM, LIVERPOOL AND READING STREET DROP OFF AND LOAD AND RETURN BACK SAME ROUTE TO ETWATWA WEST TAXI RANK.

- 7.1.1.3 LAKESIDE TAXI RANK (Lake Side Mall) (Origin), FOURWAY STOP BP GARAGE TEMPORARY ALLOCATED TAXI RANK (BAPSFONTEIN) (Destination) - GPEMMBTA0110(1000P21000P800051282)FROM BENONI LAKESIDE TAXI RANK LOAD, TURN RIGHT INTO VOORTREKKER STREET, PROCEED AND JOIN SEVENTH STREET, TURN RIGHT INTO FIFTH STREET, TURN LEFT INTO PRETORIA ROAD, PROCEED STRAIGHT INTO BAPSFONTEIN FOURWAY STOP BP GARAGE TEMPORARY ALLOCATED TAXI RANK DROP OFF AND LOAD AND RETURN BACK SAME ROUTE TO BENONI LAKESIDE TAXI RANK.
- 7.1.1.3 LAKESIDE TAXI RANK (Lake Side Mall) (Origin), NORTHMEAD TAXI RANK (Destination) -GPEMMBTA0109(1000P21000J400051281)FROM BENONI LAKESIDE TAXI RANK LOAD, PROCEED STRAIGHT INTO KEMPSTON STREET, TURN RIGHT INTO VOORTREKKER STREET, PROCEED STRAIGHT AND JOIN SEVENTH STREET, TURN RIGHT INTO WEBB STREET, PROCEED STRAIGHT AND JOIN HANNEKOM STREET, TURN LEFT INTO OAK STREET, PROCEED STRAIGHT AND JOIN BENONI ROAD, TURN RIGHT INTO QUEENSBERRY STREET DROP OFF AND LOAD, TURN LEFT AND TURN RIGHT INTO HIGH ROAD, PROCEED STRAIGHT INTO GREAT NORTH ROAD DROP OFF AND LOAD, TURN RIGHT INTO BAILEY STREET DROP OFF AND LOAD, PROCEED STRAIGHT INTO STOCKROSS STREET, PROCEED STRAIGHT INTO SOUTHY STREET DROP OFF AND LOAD, PROCEED STRAIGHT INTO MAIN ROAD, PROCEED STRAIGHT INTO NORTHMEAD TAXI RANK DROP OFF AND LOAD AND RETURN BACK SAME ROUTE BACK TO BENONI LAKESIDE TAXI RANK.
- 7.1.1.3 DAVEYTON CENTRAL TAXI RANK (Origin), FARAMEYER HOSPITAL ROAD TAXI RANK (Destination) -GPEMMBTA0108(1000P81000KP00051280)FROM DAVEYTON CENTRAL TAXI RANK LOAD,PROCEED STRAIGHT INTO TURTON STREET,PROCEED STRAIGHT AND JOIN LURRIE ROAD,TURN LEFT INTO KERK STREET,PROCEED STRAIGHT INTO KINGSWAY ROAD, TURN RIGHT INTO PUTFONTEIN, PROCEED STRAIGHT INTO N12,TURN LEFT INTO TOM JONES STREET,TURN RIGHT INTO GREAT NORTH ROAD,TURN LEFT INTO MAIN ROAD,TURN RIGHT INTO BAILEY ROAD,PROCEED STRAIGHT AND JOIN MERCURY STREET,TURN RIGHT INTO SOUTHY STREET,PROCEED STRAIGHT INTO KEI STREET,PROCEED STRAIGHT INTO HOSPITAL ROAD TURN LEFT INTO HOSPITAL TAXI RANK DROP OFF AND LOAD AND RETURN BACK SAME ROUTE TO DAVEYTON CENTRAL TAXI RANK.
- 7.1.1.3 ETWATWA EAST LASVEGAS TAXI RANK (Origin), DUNSWART STATION TAXI RANK (Destination) -GPEMMBTA0107(1001JI1000J200051278)FROM ETWATWA EAST LASVEGAS TAXI RANK LOAD,PROCEED STRAIGHT INTO EISELEN STREET,TURN RIGHT INTO MADIKIZELA STREET ,PROCEED STRAIGHT AND TURN RIGHT INTO HOLLFONTEIN ROAD,TURN RIGHT INTO N12,OFF RAMP INTO ATLAS ROAD,TURN RIGHT INTO COMMISIONER STREET,PROCEED STRAIGHT INTO DUNSWARD STATION TAXI RANK DROP OFF AND LOAD AND RETURN BACK SAME ROUTE TO THWATHWA EAST LASVEGAS TAXI RANK.
- 7.1.1.4 ETWATWA WEST TAXI RANK (Origin), DUNSWART STATION TAXI RANK (Destination) -GPEMMBTA0107A1(1001JI1000J300051279)FROM BARCELONA TAXI RANK LOAD,PROCEED STRAIGHT INTO TWATWA WEST TAXI RANK LOAD,PROCEED STRAIGHT INTO KOPIE MOTEBANG AVENUE,TURN RIGHT INTO HOLLFONTEIN ROAD,TURN RIGHT INTO N12,OFF RAMP INTO ATLAS ROAD, TURN RIGHT INTO COMMISIONER STREET,PROCEED STRAIGHT INTO DUNSWARD STATION TAXI RANK DROP OFF AND LOAD AND RETURN BACK SAME ROUTE TO TWATWA WEST TAXI RANK.
- 7.1.1.4 ETWATWA WEST TAXI RANK (Origin), HOSPITAL ROAD TAXI RANK (NORTHMEAD) (Destination) -GPEMMBTA0106A1(1001JI1000KP00051277)FROM BARCELONA TAXI RANK LOAD,PROCEED STRAIGHT INTO ETWATWA WEST TAXI RANK LOAD,PROCEED STRAIGHT INTO KOPIE MOTEBANG AVENUE,TURN RIGHT INTO HOLLFONTEIN ROAD,TURN RIGHT INTO N12,OFF RAMP INTO SNAKE ROAD,TURN RIGHT INTO PRETORIA ROAD,TURN LEFT INTO 11TH STREET,TURN RIGHT INTO O'LLERYMEIL STREET DROP- OFF AND LOAD,PROCEED STRAIGHT INTO STOCKROS STREET,DROP OFF AND LOAD,PROCEED STRAIGHT INTO HANNEKOM STREET DROP OFF AND LOAD ALONG THE ROUTE,PROCEED STRAIGHT INTO OAKS STREET DROP OFF AND LOAD ALONG THE ROUTE,PROCEED STRAIGHT INTO OAKS STREET ALONG THE ROUTE,PROCEED STRAIGHT INTO HOSPITAL ROAD DROP OFF,PROCEED STRAIGHT INTO WEBB STREET DROP OFF,PROCEED STRAIGHT INTO HOSPITAL ROAD TAXI RANK DROP OFF AND LOAD AND RETURN BACK SAME ROUTE TO ETWATWA WEST TAXI RANK.
- 7.1.1.4 ETWATWA EAST LASVEGAS TAXI RANK (Origin), HOSPITAL ROAD TAXI RANK (NORTHMEAD) (Destination) -GPEMMBTA0106(1001JI1000KP00051276)FROM ETWATWA EAST LASVEGAS TAXI RANK LOAD,PROCEED STRAIGHT INTO EISELEN STREET, TURN RIGHT INTO MADIKIZELA STREET,TURN RIGHT INTO HOLLFONTEIN ROAD TURN RIGHT INTO N12,OFF RAMP INTO SNAKE ROAD ,TURN RIGHT INTO PRETORIA ROAD,TURN LEFT INTO 11TH STREET,TURN RIGHT INTO O'LLERYMEIL STREET DROP- OFF AND LOAD,PROCEED STRAIGHT INTO STOCKROS STREET,DROP OFF AND LOAD,PROCEED STRAIGHT INTO HANNEKOM STREET DROP OFF AND LOAD ALONG THE ROUTE,PROCEED STRAIGHT INTO OAKS STREET DROP OFF AND LOAD ALONG THE ROUTE,PROCEED STRAIGHT INTO GREAT NORTH ROAD DROP OFF ALONG THE ROUTE,PROCEED STRAIGHT INTO HOSPITAL ROAD DROP OFF,PROCEED STRAIGHT INTO WEBB STREET DROP OFF,PROCEED STRAIGHT INTO HOSPITAL ROAD TAXI RANK DROP OFF AND LOAD AND RETURN BACK SAME ROUTE TO ETWATWA EAST LASVEGAS TAXI RANK.

- 7.1.1.4 DAVEYTON CENTRAL TAXI RANK (Origin), ETWATWA EAST LASVEGAS TAXI RANK (Destination) -GPEMMBTA0158(1000P61001JI00051307)FROM DAVEYTON MAIN TAXI RANK LOAD, TURN LEFT INTO EISELEN STREET,TURN RIGHT INTO EISELEN STREET,TURN LEFT INTO KOPPIE MOTIBANG STREET DROP OFF AND LOAD,PROCEED STRAIGHT INTO LONDON CITY STREET DROP OFF AND LOAD,TURN LEFT INTO NGUNGUNYANE STREET DROP OFF AND LOD,TURN RIGHT ITO EMPILWENI STREET DROP OFF AND LOAD,PROCEED STRAIGHT INTO STATION STREET DROP OFF AND LOAD,TURN LEFT INTO EISELEN STREET DROP OFF AND LOAD,TURN LEFT INTO CHRIS HANI DRIVE DROP OFF AND LOAD, TURN RIGHT INTO MADIKIZELA ROAD DROP OFF AND LOAD,TURN RIGHT INTO GUINEA FOUL STREET DROP OFF AND LOAD,PROCEED STRAIGHT INTO MAIN STREET DROP OFF AND LOAD,TURN LEFT INTO EISELEN STREET DROP OFF AND LOAD TURN RIGHT INTO MAIN STREET DROP OFF AND LOAD,TURN LEFT INTO EISELEN STREET DROP OFF AND LOAD TURN RIGHT INTO ETWATWA EAST (LASVEGAS) TAXI RANK DROP OFF AND LOAD AND RETURN BACK SAME ROUTE TO DAVEYTON MAIN TAXI RANK.
- 7.1.1.4 DAVEYTON MAIN TAXI RANK (Origin), PRETORIA LONG DISTANCE TAX RANK (Destination) -GPEMMBTA0156(1000P81001FJ10051306)FROM DAVEYTON TAXI RANK LOAD,PROCEED STRAIGHT INTO EISELEN STREET,TURN LEFT INTO TURTON STREET,PROCEED STRAIGHT INTO LURRIE ROAD,TURN RIGHT INTO KERK STREET,TURN LEFT INTO GELDENHUIS STREET R32,PROCEED STRAIGHT INTO BIRCH ROAD,PROCEED STRAIGHT AND JOIN ELMA ROAD,PROCEED STRAIGHT AND JOIN THIRD STREET,TURN RIGHT INTO R23,TURN RIGHT INTO R21,PROCEED STRAIGHT INTO MANDELA DRIVE,TURN LEFT INTO BOSMAN STREET,PROCEED STRAIGHT INTO PRETORIA LONG DISTANCE TAXI RANK DROP OFF AND LOAD,AND RETURN BACK SAME ROUTE TO DAVEYTON TAXI RANK.
- 7.1.1.4 MAHAMBA TAXI RANK (Origin), KINGSWAY TAXI RANK (Destination) -GPEMMBTA0154(1000BX1000P500051304)FROM APEX INDUSTRIAL TEMPORARY ALLOCATED TAXI RANK LOAD, PROCEED STRAIGHT INTO APEX STREET, TURN RIGHT INTO DE TROIT ROAD, PROCEED STRAIGHT INTO APEX ROAD, TURN LEFT INTO MAIN REEF ROAD, TURN RIGHT INTO R29, TURN LEFT INTO R51 DROP OFF AND LOAD, TURN LEFT INTO KINGSWAY TAXI RANK DROP OFF AND LOAD AND RETURN BACK SAME ROUTE TO APEX INDUSTRIAL TEMPORARY ALLOCATED TAXI RANK.,
- 7.1.1.4 BARCELONA TAXI RANK (Origin), RYNFIELD TEMPORARY ALLOCATED TAXI RANK (Destination) -GPEMMBTA0155(1000PD1203E900051305)FROM BARCELONA TAXI RANK LOAD,PROCEED STRAIGHT INTO MORGAN MTEBATEBA ROAD,PROCEED STRAIGHT INTO DURANT ROAD, PROCEED STRAIGHT INTO SPRINGS ROAD DROP OFF AND LOAD,TURN LEFT INTO PRETORIA ROAD DROP OFF AND LOAD,PROCEED STRAIGHT INTO HASSIE PARK IN RYNFIELD DROP OFF AND LOAD AND RETURN BACK SAME ROUTE TO BARCELONA TAXI RANK.
- 7.1.1.4 DUNSWART STATION TAXI RANK (Origin), KINGSWAY TAXI RANK (Destination) -GPEMMBTA0151(1000J31000P500051302)FROM DUNSWART STATION TAXI RANK LOAD, TURN LEFT INTO LINCOLN STREET, TURN RIGHT INTO BENLEY STREET, TURN LEFT INTO READING ROAD, TURN LEFT INTO LANCASTER STREET, TURN LEFT INTO R23, TURN RIGHT INTO MAIN REEF ROAD, TURN LEFT INTO R29, TURN LEFT INTO R51, DROP OFF AND LOAD, TURN LEFT INTO KINGSWAY TAXI RANK DROP OFF LOAD AND RETURN BACK SAME ROUTE TO DUNSWART STATION TAXI RANK.
- 7.1.1.4 ACTONVILLE CIRCLE TAXI RANK (Origin), KINGSWAY TAXI RANK (Destination) -GPEMMBTA0153(1000BW1000P500051303)FROM ACTONVILLE CIRCLE TAXI RANK LOAD, PROCEED STRAIGHT INTO READING ROAD, TURN LEFT INTO LANCASTER ROAD, TURN LEFT INTO R23, TURN RTGHT INTO MAIN REEF ROAD, TURN LOEFT INTO R29, TURN LEFT INTO R51, DROP OFF AND LOAD, TURN LEFT INTO KINGSWAY TAXI RANK DROP OFF AND LOAD AND RETURN BACK SAME ROUTE TO ACTONVILLE CIRCLE TAXI RANK.
- 7.1.1.4 NORTHMEAD MALL TAXI RANK (Origin), DAVEYTON MAIN TAXI RANK (Destination) -GPEMMBTA0139(1000J41000P800051300)FROM NORTHMEAD MALL TAXI RANK LOAD, PROCEED STRAIGHT INTO SECOND STREET, TURN LEFT INTO FIFTH STREET, TURN RIGHT INTO SNAKE ROAD, TURN LEFT INTO N12, OFF-RAMP AND TURN LEFT INTO R51 PAUL KRUGER ROAD, TURN RIGHT INTO KINGSWAY ROAD, TURN LEFT INTO HEALD ROAD DROP OFF AND LOAD, TURN LEFT INTO PASWANE STREET DROP OFF AND LOAD, TURN LEFT INTO NGOMANE STREET DROP OFF AND LOAD, TURN RIGHT INTO SEHOKO STREET DROP OFF AND LOAD, PROCEED STRAIGHT INTO SIGALO STREET DROP OFF AND LOAD ALONG THE ROUTE, PROCEED STRAIGHT INTO TONGA STREET DROP 0FF ALONG THE ROUTE , PROCEED STRAIGHT INTO RAMZA STREET DROP OFF AND LOAD ALONG THE ROUTE, PROCEED STRAIGHT INTO DUNGENI STREET DROP OFF AND LOAD ALONG THE ROUTE, TURN RIGHT INTO GUMEDE STREETDROP OFF AND LOAD ALONG THE ROUTE, PROCEED STRAIGHT INTO TURTON STREET DROP OFF AND LOAD, PROCEED STRAIGHT INTO MOCKE STREET DROP OFF AND LOAD ALONG THE ROUTE, PROCEED STRAIGHT INTO EISELEN STREET DROP OFF AND LOAD, TURN RIGHT INTO SEYISO STREET DROP OFF AND LOAD, TURN RIGHT INTO MOLOKO STREET DROP OFF AND LOAD, TURN RIGHT INTO INAMA STREET DROP OFF AND LOAD, TURN LEFT INTO EISELEN STREET DROP OFF AND LOAD ALONG THE ROUTE, PROCEED STRAIGHT INTO DAVEYTON MAIN TAXI RANK DROP OFF AND LOAD AND RETURN BACK SAME ROUTE TO NORTHMEAD MALL TAXI RANK.
- 7.1.1.5 DAVEYTON MAIN TAXI RANK (Origin), SPRINGS STATION MAIN TAXI RANK (Destination) -GPEMMBTA0142(1000P81000OS00051301)FROM DAVEYTON STATION TAXI RANK LOAD, TURN RIGHT INTO EISELEN STREET, PROCEED STRAIGHT INTO HEALD ROAD, TURN RIGHT INTO KINGSWAY ROAD, TURN LEFT

INTO R51 PAUL KRUGER ROAD, TURN LEFT INTO FOURTH AVENUE DROP OFF AND LOAD, TURN RIGHT INTO FIRST AVENUE DROP OFF AND LOAD, TURN LEFT INTO FIRST STREET DROP OFF AND LOAD, PROCEED STRAIGHT INTO SPRINGS STATION TAXI RANK DROP OFF AND LOAD AND RETURN BACK SAME ROUTE TO DAVEYTON MAIN TAXI RANK.

- 7.1.1.5 BENONI STATION TAXI RANK (Origin), Polokwane Indian Centre Taxi rank (Destination) -GPEMM(BTA-LD)0137(1000P150023G10198710)BENONI STATION TAXI RANK TO POLOKWANE TAXI RANK FROM BENONI STATION TAXI RANK LOAD,TURN RIGHT INTO LUTON ROAD,TURN LEFT INTO LIVERPOOL STREET,TURN RIGHT INTO HARPUR STREET,TURN LEFT INTO BUNYAN STREET,PROCEED STRAIGHT AND JOIN GREAT NORTH,TURN RIGHT INTO HIGH ROAD,PROCEED STRAIGHT AND JOIN R23,TURN RIGHT INTO R21,OFF RAMP INTO NI NORTH,TURN LEFT INTO R101,PROCEED STRAIGHT AND PASS NABOOMSPRUIT,POTGIETERRUS,PROCEED STRAIGHT WITH R101, PROCEED STRAIGHT INTO POLOKWANE TOWNLANDS,TURN RIGHT INTO POLOKWANE TAXI RANK DROP OFF AND LOAD AND RETURN BACK SAME ROUTE TO BENONI STATION TAXI RANK.
- 7.1.1.5 Benoni Taxi Rank (Origin), Leporogong(Lebowakgomo) (Lepelle-Nkumpi Rural) (Destination) -GPEMM(BTALD)0138B(1000XP520ALB10198777)FROM BENONI STATION TAXI RANK LOAD,ITURN LEFT INTO LUTON ROAD,TURN LEFT INTO LIVERPOOL ROAD, TURN RIGHT INTO HAPUR AVENUE,TURN LEFT INTO BUNYAN STREET,PROCEED STRAIGHT AND JOIN GREAT NORTH, TURN RIGHT INTO HIGH ROAD,TURN RIGHT INTO R21,OFF-RAMP AND TURN RIGHT INTO N1, OFF-RAMP AND TURN RIGHT INTO SETTLERS, PROCEED STRAIGHT AND PASS ROADTAN, ZEBEDIELA, GROOTHOEK, TURN RIGHT TO LEBOWA-KGOMO, HABAKUK CHIKOANE TAXI RANK DROP OFF AND LOAD AND RETURN BACK SAME ROUTE TO BENONI STATION TAXI RANK.
- 7.1.1.5 DUNSWART STATION TAXI RANK (Origin), SIYABUSWA TAXI RANK (Destination) -GPEMM(BTALD)0166(1001JS10024O10198864)FROM DUNSWART STATION TAXI RANK LOAD, TURN LEFT COMMISSIONER STREET, TURN RIGHT INTO MAIN REEF ROAD PROCEED STRAIGHT AND JOIN PRINCESS AVENUE, PROCEED STRAIGHT AND JOIN NEW MODDER ROAD,TURN LEFT INTO SNAKE ROAD,PROCEED STRAIGHT AND JOIN PRETORIA ROAD, PROCEED STRAIGHT AND JOIN BAPSFONTAIN R25, TURN LEFT INTO EKANDUSTRIA R568,PROCEED STRAIGHT AND PASS KWA-MHLANGA, PROCEED STRAIGHT AND PASS VAALBANK TURN RIGHT INTO MAPHOHLA INTO SIYABUSWA TAXI RANK DROP OFF AND LOAD AND RETURN BACK SAME ROUTE TO DUNSWART STATION TAXI RANK.
- 7.1.1.5 BENONI STATION TAXI RANK (Origin), Groblersdal (Groblersdal) (Destination) -GPEMM(BTALD)0169(1000P15201NM10198865)FROM BENONI STATION TAXI RANK LOAD, TURN LEFT INTO LUTON ROAD, TURN LEFT INTO LIVERPOOL ROAD, TURN RIGHT INTO HARPUR AVENUE, TURN RIGHT INTO VOORTREKKER STREET, TURN LEFT INTO R23, PROCEED STRAIGHT AND JOIN SNAKE ROAD, PROCEED STRAIGHT AND JOIN PRETORIA ROAD R25 (BAPSFONTEIN), PROCEED STRAIGHT AND PASS BRONKHORSPRUIT, PAS VERENA, PROCEED STRAIGHT AND PASS DENNILTON .TURNRIGHTITNO R25, PROCEED STRAIGHT AND JOIN VAN RIEBEECK STREET, TURN RIGHT INTO VOORTREKKER STREET, TURN LEFT INTO KLIP STREET INTO GROBLERSDAL TAXI RANK DROP OFF AND LOAD AND RETURN BACK SAME ROUTE TO BENONI STATION TAXI RANK.
- 7.1.1.5 BENONI STATION TAXI RANK (Origin), Piet Retief (Piet Retief) (Destination) -GPEMM(BTALD)0141(1000P18201I410198861)FROM BENONI STATION TAXI RANK LOAD, TURN LEFT INTO LUTON ROAD, TURN RIGHT INTO LIVERPOOL ROAD, TURN LEFT INTO LANCASTER ROAD,TURN LEFT INTO R23,TURN RIGHT INTO MAIN REEF ROAD, TURN RIGHT INTO R51,TURN LEFT INTO FOURTH STREET,TURN LEFT INTO R29,ERMELO ROAD,PROCEED STRAIGHT AND PASS BETHAL N17,PROCEED STRAIGHT INTO ERMELLO R29,PROCEED STRAIGHT AND TURN RIGHT INTO PIET RETIEF,TURN RIGHT INTO VOORTREKKER STREET INTO PIET RETIEF TAXI RANK DROP OFF AND LOAD AND RETURN BACK SAME ROUTE TO BENONI STATION TAXI RANK.
- 7.1.1.5 DUNSWART STATION TAXI RANK (Origin), Dennilton (Greater Groblersdal Rural) (Destination) -GPEMM(BTALD)0145(1001JS5200UX10198863)FROM DUNSWART STATION TAXI RANK LOAD, TURN LEFT INTO COMMISIONER STREET,TURN RIGHT INTO MAIN REEF,PROCEED STRAIGHT INTO PRINCESS, PROCEED STRAIGHT AND JOIN NEW MODDER ROAD,TURN LEFT INTO SNAKE ROAD,INTO PRETORIA ROAD, PROCEED STRAIGHT INTO R25 (BAPSFONTEIN),PROCEED STRAIGHT AND PASS BRONKHORSTPRUIT,PROCEED STRAIGHT AND PASS VERENA DROP OFF ALONG THE ROUTE,PROCEED STRAIGHT INTO DENNILTON, TURN RIGHT INTO DENNILTON TAXI RANK DROP OFF AND LOAD AND RETURN SAME ROUTE TO DUNSWART STATION AXI RANK.
- 7.1.1.5 BENONI STATION TAXI RANK (Origin), Jane Furse Taxi rank(Ngwaritsi) (Destination) -

GPEMM(BTALD)0143(1000P15000ZM10198782)FROM BENONI STATION RAXI RANK LOAD TURN LEFT INOT LUTON ROAD TURN RIGHT INTO LIVERPOOL ROAD TURN LEFT IOHARPUR STREET TURN RIGHT INO VOORTREEKEER TURN LEFT IO SNAKE ROAD PROCEED STRAIGHT ADNJOIN PRETORIA ROAD PROCEED STRAIGHT INO BAPSFONTEIN R25 PROCEED STRAIGHT INTO BRONKHORSTSPRUIT PROCEES INO DENNILTON PROCEED STRAIGHT INO GROBLESDAL PROCEED INTO STRAIGHT INO MOTETEMA PROCEED STRAIGHT INO TEFELKOP PROCEED STRAIGHT INTO MOSTERLOOS PROCEED STRAIGHT INO VLEISBOOM (MALAITA) PROCEED STRAIGHT INO NEBO PROCEED STRAIGHT INO GLENCOWIE PROCEED STRAIGHT INTO JANE FURSE TAXI RANK DROP OFF AND LOAD AND RETURN BACK SME ROUTE TO BENONI STATION TAXI RANK. KRUGER ROAD R51 TURN LEFT INTO N12 WITBANK PROCEED STRAIGHT AND JOIN N4 TURN LEFT INTO R40 WHIT RIVER DROP OFF ALONG THE ROUTE PROCEED STRAIGHT WITH R40 TO HAZYVIEW DROP OFF PROCEED STRAIGHT INO PAULIAN DROP OFF PROCEED STRAIGHT WITH R40 TO RETURN BACK SAME ROUTE TO DAVEYTON CBD TAXI RANK.

- 7.1.1.5 Daveyton Central (Daveyton Central) (Origin), Burgersfort Taxi Rank (Destination) -GPEMM(BTALD)0147(1000P85000ZA10198850)FROM DAVEYTON CBD TAXI RANK LOAD ,TURN RIGHT INTO EISELEN STREET,PROCEED STRAIGHT AND JOIN HEALD STREET, TURN RIGHT INTO KINGSWAY STREET, TURN LEFT INTO PAUL KRUGER ROAD R51, TURN LEFT INTO N12 WITBANK, PROCEED STRAIGHT AND JOIN N4,PROCEED STRAIGHT AND PASS TOLL GATE,TURN LEFT INTO VAN DYKSDRIFT,TURN RIGHT INTO HOSPITAL ROAD,PROCEED STRAIGHT INTO CHURCH STREET,TURN RIGHT INTO COWAN NTULI STREET,TURN LEFT INTO MEYER STREET,PROCEED STRAIGHT INTO R555,PROCEED STRAIGHT AND PASS STEELPOORT, TURN RIGHT INTO R555,TURN LEFT INTO BURGESFORT TAXI RANK DROP OFF AND LOAD AND RETURN BACK SAME ROUTE TO DAVEYTON CBD TAXI RANK.
- 7.1.1.5 BENONI STATION TAXI RANK (Origin), Kwamhlanga (Kwamahlanga) (Destination) -GPEMM(BTALD)0101(1000P18201D610198778)FROM BENONI STATION TAXI RANK LOAD,PROCEED STRAIGHT INTO LUTON ROAD,TURN LEFT INTO LIVERPOOL ROAD,TURN RIGHT INTO HARPUR AVENUE,TURN RIGHT INTO VOORTREKKER STREET,TURN LEFT INTO RANGEVIEW ROAD,PROCEED STRAIGHT AND JOIN SNAKE ROAD,PROCEED STRAIGHT AND JOIN PRETORIA ROAD,PROCEED STRAIGHT AND JOIN R25,BAPSFONTEIN ROAD,TURN LEFT INTO R568,PROCEED STRAIGHT INTO EKANGALA DROP OFF ALONG THE ROUTE,PROCEED STRAIGHT INTO KWAMHLANGA DROP OFF ALONG THE ROUTE, PROCEED STRAIGHT AND TURN RIGHT INTO KWA MHLANGA TAXI RANK DROP OFF AND LOAD AND RETURN BACK SAME ROUTE TO BENONI STATION TAXI RANK.
- 7.1.1.6 Daveyton Central (Daveyton Central) (Origin), Umtata Main Rank (Destination) -GPEMM(BTALD)0120(1000P830014B10198779)FROM DAVEYTON CBD TAXI RANK LOAD,TURN RIGHT INTO EISELEN STREET, PROCEED STRAIGHT INTO HEALD STREET,TURN RIGHT INTO KINGSWAY ROAD,TURN LEFT INTO PAUL KRUGER ROAD R51,TURN RIGHT INTO N12,TURN LEFT INTO N1,TURN RIGHT INTO 12, PROCEED STRAIGHT AND PASS THE FOLLOWING TOWNS SASOL, KROONSTAD, VENTERSBURG,WYNBURG,BLOEMFONTEIN, RIEDERSBURG,SMITHFIELD,ROUXVILLE,PROCEED STRAIGHT INTO ALIWAL NORTH, DROP OFF,PROCEED STRAIGHT INTO JAMESTOWN DROP OFF,PROCEED STRAIGHT INTO DODRECHT DROP OFF,PROCEED STRAIGHT INTO INDWE DROP OFF,PROCEED STRAIGHT INTO ELLIOT DROP OFF, PROCEED STRAIGHT INTO CALA DROP OFF,PROCEED STRAIGHT INTO ENGCOBO, DROP OFF,PROCEED STRAIGHT INTO UMTATA EAGLES TEMPORARY ALLOCATED TAXI RANK, DROP OFF AND LOD AND RETURN BACK SAME ROUTE TO DAVEYTON CBD TAXI RANK.
- 7.1.1.6 Daveyton Central (Daveyton Central) (Origin), Umtata Main Rank (Destination) -GPEMM(BTALD)0120A1(1000P830014B10198780)FROM DAVEYTON CBD TAXI RANK LOAD, TURN RIGHT INTO EISELEN STREET, PROCEED STRAIGHT INTO HEADLD STREET, TURN RIGHT INTO KINGSWAY ROAD, TURN LEFT INTO PAUL KRUGER ROAD R51, TURN RIGHT INTO N12, PROCEED STRAIGHT AND PASS HEIDELBURG, VILLIERS, WARDEN, HARRY SMITH, ESCOURT, MOOI RIVER, HOWICK, OFF RAMP INTO R99, TURN RIGHT INTO PIETERMARITZBURG, PROCEED STRAIGHT AMND PASS THE FOLLWING TOWNS RICHMOND, IXOPO, DROP OFF, PROCEED STRAIGHT AINOT UM, ZIMKHULU TAXI RANK DROP OFF, PROCEED STRAIGHT INTO KOKSTAD, DROP OFF, PROCEED STRAIGHT INTO MOUNT AYLIFF, DROP OFF, PROCEED STRAIGHT INTO MOUNT FRERE, DROP OFF, PROCEED STRAIGHT INTO QUMBU DROP OFF, PROCEED STRAIGHT INTO TSOLO DROP OFF, PROCEED STRAIGHT AND TURN RIGHT INTO MADEIRA STREET INTO EAGLES STREET TEMPORARY ALLOCATED TAXI RANK AND RETUIRN BACK SAME ROUTE TO DAVEYTTON CBD TAXI RANK.
- 7.1.1.6 Daveyton Central (Daveyton Central) (Origin), Bushbuckridge (Bushbuckridge Rural) (Destination) -GPEMM(BTALD)0144(1000P8820AMP10198781)FROM DAVEYTON CBD TAXI RANK LOAD ,TURN RIGHT INTO EISELEN STREET,PROCEED STRAIGHT AND JOIN HEALD STREET, TURN RIGHT INTO KINGSWAY STREET, TURN LEFT INTO PAUL KRUGER ROAD R51, TURN LEFT INTO N12 WITBANK, PROCEED STRAIGHT AND JOIN N4,TURN LEFT INTO R40 WHITE RIVER,DROP OFF ALONG THE ROUTE,PROCEED STRAIGHT WITH R40 TO HAZYVIEW DROP OFF,PROCEED STRAIGHT INTO PAULIAN DRO OFF,PROCEED STRAIGHT WITH R40 TO BUSHBUCKRIDGE TAXI RANK DROP OFF AND LOAD AND RETURN BACK SAME ROUTE TO DAVEYTON CBD TAXI RANK.

## 7.1.1.6 BENONI STATION TAXI RANK (Origin), Vryheid Taxi Rank (Destination) -

GPEMM(BTALD)1133(1000P12001Å410198868)BENONI STATION TAXI RANK VRYHEID TAXI RANK FROM BENONI STATION TAXI RANK LOAD,TURN RIGHT INTO LUTON ROAD, TURN RIGHT INTO LIVERPOOL STREET, TURN LEFT INTO LANCASTER ROAD, TURN RIGHT INTO R23 HEIDELBURG ROAD,TURN LEFT INTO N3,TURN LEFT ITNO R23,PROCEED STRAIGHT INTO BALFOUR ROAD,PROCEED STRAIGHT INTO STANDERTON,TURN RIGHT INTO WALTER SISULU DRIVE,TURN LEFT INTO DR. NELSON MANDELA DRIVE,RETURN BACK TO R23,PROCEED STRAIGHT INTO DAN PIENAAR STREET IN VOLKRUST,TURN LEFT INTO JOUBERT STREET, TURN RIGHT INTO LAINGSNEK STREET,PROCEED STRAIGHT INTO N11,PROCEED STRAIGHT AND TURN RIGHT INTO LAINGSNEK STREET,PROCEED STRAIGHT INTO N11,PROCEED STRAIGHT AND TURN RIGHT INTO ALLEN STREET IN NEW CASTLE,INTO NEWCASTLE TAXI RANK DROP OFF,TURN LEFT INTO ALLEN STREET, PROCEED STRAIGHT AND JOIN N11, PROCEED STRAIGHT AND TURN LEFT INTO R68,TURN LEFT INTO R621,PROCEED STRAIGHT INTO KARREL LANDMAN STREET,TURN LEFT INTO VICTORIA STREET,INTO DUNDEE TAXI RANK DROP OFF, PROCEED STRAIGHT INTO R34,PROCEED STRAIGHT AND PASS KNGSLEY,BLOODRIVER,PROCEED STRAIGHT INTO CHURH STREET,TURNLEFT INTO VRYHEID TAXI RANK DROP OFF AND LOAD AND RETURN BACK SAME ROUTE TO BENONI STATION TAXI RANK.

- 7.1.1.6 DAVEYTON CENTRAL TAXI RANK (Origin), Ermelo (Ermelo) (Destination) -GPEMM(BTALD)0140(1001JU82026010198869)FROM DAVEYTON CBD TAXI RANK LOAD,TURN RIGHT INTO EISELEN STREET,PROCEED STRAIGHT AND JOIN HEALD STREET, TURN RIGHT KINGSWAY ROAD, TURN LEFT INTO PAUL KRUGER ROAD R51,TURN LEFT INTO FOURTH STREET, TURN LEFT INTO ERMELO ROAD R29 ,PROCEED STRAIGHT AND PASS BETHAL N17 ,PROCEED STRAIGHT AND TURN RIGHT INTO ERMELO TAXI RANK DROP OFF AND LOAD AND RETURN BACK SAME ROUTE TO DAVEYTON CBD TAXI RANK.
- 7.1.1.6 DAVEYTON CENTRAL TAXI RANK (Origin), KING WILLIAMSTOWN TAXI RANK (Destination) -GPEMM(BTALD)1121(1001JU10024Q00198871)FROM DAVEYTON CBD TAXI RANK LOAD,TURN RIGHT INTO EISELEN STREET, PROCEED STRAIGHT INTO HEADLD STREET,TURN RIGHT INTO KINGSWAY ROAD,TURN LEFT INTO PAUL KRUGER ROAD R51, TURN LEFT INTO N1, TURN RIGHT INTO 12, PROCEED STRAIGHT AND PASS THE FOLLOWING TOWNS :SASOL, KROONSTAD, VENTERSBURG,WYNBURG,BLOEMFONTEIN, RIEDERSBURG,SMITHFIELD,ROUXVILLE,PROCEED STRAIGHT INTO ALIWAL NORTH, DROP OFF,PROCEED STRAIGHT INTO JAMESTOWN DROP OFF,PROCEED STRAIGHT INTO ALIWAL NORTH, DROP OFF,PROCEED STRAIGHT INTO CATHCART DROP OFF,PROCEED STRAIGHT INTO STUTTERHEIM DROP OFF,PROCEED STRAIGHT AND TURN RIGHT INTO R46,PROCEED STRAIGHT INTO KING WILLIAM STOWN, INTO KING WILLIAMSTOWN TAXI RANK DROP OFF AND LOAD AND RETURN BACK SAME ROUTE TO DAVEYTON CBD TAXI RANK .
- 7.1.1.6 DAVEYTON MAIN TAXI RANK (Origin), Graskop (Graskop) (Destination) -GPEMM(BTALD)0159(1001K08200XO10225148)FROM DAVEYTON TAXI RANK TO MATIBIDI TAXI RANK.

#### FORWARD JOURNEY:

FROM DAVEYTON MAIN TAXI RANK, DAVEYTON, DISTRICT BENONI IN EKURHULENI METROPOLITAN MUNICIPALITY AT GAUTENG PROVINCE, PROCEED TO HEALD STREET, TURN LEFT INTO KINGSWAY AND CONTINUE WITH KINGSWAY TO THE R22 ON-RAMP. PROCEED ALONG THE R22 TO WITBANK WHERE THE R22 BECOMES THE N4. CONTINUE ON THE N4 VIA MIDDLEBURG TO BELFAST. AT BELFAST TURN ONTO THE R540 TO LYDENBURG AT LYDENBURG TURN ONTO THE R36 AND TRAVEL VIA OHRIGSTAD TO MOGABA WHERETHE VEHILCE WILL TURN ONTO R532 AND TRAVEL TO 96 MATIBIDI LOCATION, SITUATED ON ELANDSFONTEIN 435, DISTRUCT PLIGRIMS REST IN MPUMALANGA PROVINCE.

# **RETURN JOURNEY:**

FROM 96 MATIBIDI LOCATION, SITUATED ON ELANDSFONTEIN 435 DISTRICT PILGRIMS REST, THE VEHICLE WILL TRAVEL ALONG R532 TO MOGABA AND THEN TURN ONTO THE R36 AND TRAVEL VIA OHRIGSTAD TO LYDENBURG AT LYDENBURG THE VEHICLE WILL TURN ONTO THE R540 AND TRAVEL TO BELFAST AT BELFAST CONTINUE ON THE N4 VIA MIDDLEBURG PROCEED ALONG N4 TO WITBANK WHERE THE N4 BECOMES THE R22 TAKE THE R22 OFF-RAMP AND TRAVEL TO KINGSWAY AND CONTINUE WITH KINGSWAY TURNING RIGHT INTO HEALD STREET AND PROCEED TO DAVEYTON MAIN TAXI RANK, DAVEYTON DISTRICT BENONI AT EKURHULENI METROPOLITAN MUNICIPALITY IN GAUTENG PROVINCE.

3) 6539 GASELA STREET, DAVETON, BENONI, 1520

Gazette Number: EKU - New App 31 (10 Sep 2018)

Benoni Taxi Association

5) 1 x 15 (Seating)

1) A(	COPGP02	125539 2)	ZS MA	VUSO	780311	5725087	

9

4) not available New OL

6)

7.1.) Proposed List of Routes

7.1.1.) Minibus taxi-type service

7.1.1.1. ETWATWA EAST LASVEGAS TAXI RANK (Origin), HOSPITAL ROAD TAXI RANK (NORTHMEAD) (Destination) -

GPEMMBTA0106(1001JI1000KP00051276)FROM ETWATWA EAST LASVEGAS TAXI RANK LOAD,PROCEED STRAIGHT INTO EISELEN STREET, TURN RIGHT INTO MADIKIZELA STREET,TURN RIGHT INTO HOLLFONTEIN ROAD TURN RIGHT INTO N12,OFF RAMP INTO SNAKE ROAD,TURN RIGHT INTO PRETORIA ROAD,TURN LEFT INTO 11TH STREET,TURN RIGHT INTO O'LLERYMEIL STREET DROP- OFF AND LOAD,PROCEED STRAIGHT INTO STOCKROS STREET,DROP OFF AND LOAD,PROCEED STRAIGHT INTO HANNEKOM STREET DROP OFF AND LOAD ALONG THE ROUTE,PROCEED STRAIGHT INTO OAKS STREET DROP OFF AND LOAD ALONG THE ROUTE,PROCEED STRAIGHT INTO GREAT NORTH ROAD DROP OFF ALONG THE ROUTE,PROCEED STRAIGHT INTO HOSPITAL ROAD DROP OFF,PROCEED STRAIGHT INTO WEBB STREET DROP OFF,PROCEED STRAIGHT INTO HOSPITAL ROAD TAXI RANK DROP OFF AND LOAD AND RETURN BACK SAME ROUTE TO ETWATWA EAST LASVEGAS TAXI RANK.

- 7.1.1.2. ETWATWA WEST TAXI RANK (Origin), HOSPITAL ROAD TAXI RANK (NORTHMEAD) (Destination) -GPEMMBTA0106A1(1001JI1000KP00051277)FROM BARCELONA TAXI RANK LOAD,PROCEED STRAIGHT INTO ETWATWA WEST TAXI RANK LOAD,PROCEED STRAIGHT INTO KOPIE MOTEBANG AVENUE,TURN RIGHT INTO HOLLFONTEIN ROAD,TURN RIGHT INTO N12,OFF RAMP INTO SNAKE ROAD,TURN RIGHT INTO PRETORIA ROAD,TURN LEFT INTO 11TH STREET,TURN RIGHT INTO O'LLERYMEIL STREET DROP- OFF AND LOAD,PROCEED STRAIGHT INTO STOCKROS STREET,DROP OFF AND LOAD,PROCEED STRAIGHT INTO HANNEKOM STREET DROP OFF AND LOAD ALONG THE ROUTE,PROCEED STRAIGHT INTO OAKS STREET DROP OFF AND LOAD ALONG THE ROUTE,PROCEED STRAIGHT INTO OAKS STREET ALONG THE ROUTE,PROCEED STRAIGHT INTO HOSPITAL ROAD DROP OFF,PROCEED STRAIGHT INTO WEBB STREET DROP OFF,PROCEED STRAIGHT INTO HOSPITAL ROAD TAXI RANK DROP OFF AND LOAD AND RETURN BACK SAME ROUTE TO ETWATWA WEST TAXI RANK.
- 7.1.1.3. ETWATWA WEST TAXI RANK (Origin), DUNSWART STATION TAXI RANK (Destination) -GPEMMBTA0107A1(1001JI1000J300051279)FROM BARCELONA TAXI RANK LOAD,PROCEED STRAIGHT INTO TWATWA WEST TAXI RANK LOAD,PROCEED STRAIGHT INTO KOPIE MOTEBANG AVENUE,TURN RIGHT INTO HOLLFONTEIN ROAD,TURN RIGHT INTO N12,OFF RAMP INTO ATLAS ROAD, TURN RIGHT INTO COMMISIONER STREET,PROCEED STRAIGHT INTO DUNSWARD STATION TAXI RANK DROP OFF AND LOAD AND RETURN BACK SAME ROUTE TO TWATWA WEST TAXI RANK.
- 7.1.1.4. ETWATWA EAST LASVEGAS TAXI RANK (Origin), DUNSWART STATION TAXI RANK (Destination) -GPEMMBTA0107(1001JI1000J200051278)FROM ETWATWA EAST LASVEGAS TAXI RANK LOAD,PROCEED STRAIGHT INTO EISELEN STREET,TURN RIGHT INTO MADIKIZELA STREET ,PROCEED STRAIGHT AND TURN RIGHT INTO HOLLFONTEIN ROAD,TURN RIGHT INTO N12,OFF RAMP INTO ATLAS ROAD,TURN RIGHT INTO COMMISIONER STREET,PROCEED STRAIGHT INTO DUNSWARD STATION TAXI RANK DROP OFF AND LOAD AND RETURN BACK SAME ROUTE TO THWATHWA EAST LASVEGAS TAXI RANK.
- 7.1.1.5. DAVEYTON CENTRAL TAXI RANK (Origin), FARAMEYER HOSPITAL ROAD TAXI RANK (Destination) -GPEMMBTA0108(1000P81000KP00051280)FROM DAVEYTON CENTRAL TAXI RANK LOAD,PROCEED STRAIGHT INTO TURTON STREET,PROCEED STRAIGHT AND JOIN LURRIE ROAD,TURN LEFT INTO KERK STREET,PROCEED STRAIGHT INTO KINGSWAY ROAD, TURN RIGHT INTO PUTFONTEIN, PROCEED STRAIGHT INTO N12,TURN LEFT INTO TOM JONES STREET,TURN RIGHT INTO GREAT NORTH ROAD,TURN LEFT INTO MAIN ROAD,TURN RIGHT INTO BAILEY ROAD,PROCEED STRAIGHT AND JOIN MERCURY STREET,TURN RIGHT INTO SOUTHY STREET,PROCEED STRAIGHT INTO KEI STREET,PROCEED STRAIGHT INTO HOSPITAL ROAD TURN LEFT INTO HOSPITAL TAXI RANK DROP OFF AND LOAD AND RETURN BACK SAME ROUTE TO DAVEYTON CENTRAL TAXI RANK.
- 7.1.1.6. LAKESIDE TAXI RANK (Lake Side Mall) (Origin), NORTHMEAD TAXI RANK (Destination) -GPEMMBTA0109(1000P21000J400051281)FROM BENONI LAKESIDE TAXI RANK LOAD, PROCEED STRAIGHT INTO KEMPSTON STREET, TURN RIGHT INTO VOORTREKKER STREET, PROCEED STRAIGHT AND JOIN SEVENTH STREET, TURN RIGHT INTO WEBB STREET, PROCEED STRAIGHT AND JOIN HANNEKOM STREET, TURN LEFT INTO OAK STREET, PROCEED STRAIGHT AND JOIN BENONI ROAD, TURN RIGHT INTO QUEENSBERRY STREET DROP OFF AND LOAD, TURN LEFT AND TURN RIGHT INTO HIGH ROAD ,PROCEED STRAIGHT INTO GREAT NORTH ROAD DROP OFF AND LOAD, TURN RIGHT INTO BAILEY STREET DROP OFF AND LOAD, PROCEED STRAIGHT INTO STOCKROSS STREET, PROCEED STRAIGHT INTO NORTHMEAD TAXI RANK DROP OFF AND LOAD AND RETURN BACK SAME ROUTE BACK TO BENONI LAKESIDE TAXI RANK.
- 7.1.1.7. LAKESIDE TAXI RANK (Lake Side Mall) (Origin), FOURWAY STOP BP GARAGE TEMPORARY ALLOCATED TAXI RANK (BAPSFONTEIN) (Destination) - GPEMMBTA0110(1000P21000P800051282)FROM BENONI LAKESIDE TAXI RANK LOAD,TURN RIGHT INTO VOORTREKKER STREET,PROCEED AND JOIN SEVENTH STREET,TURN RIGHT INTO FIFTH STREET,TURN LEFT INTO PRETORIA ROAD,PROCEED STRAIGHT INTO BAPSFONTEIN FOURWAY STOP BP GARAGE TEMPORARY ALLOCATED TAXI RANK DROP OFF AND LOAD AND RETURN BACK SAME ROUTE TO BENONI LAKESIDE TAXI RANK.
- 7.1.1.8. ETWATWA WEST TAXI RANK (Origin), BENONI TRAFFIC CIRCLE CORNER OF LIVERPOOL, BIRNMINGHAM & READING STREET (Destination) - GPEMMBTA0116A1(1001JI1000XP00051288)FROM BARCELONA TAXI RANK LOAD,PROCEED STRAIGHT INTO ETWATWA WEST TAXI RANK LOAD,PROCEED STRAIGHT INTO KOPIE MOTEBANG AVENUE,TURN RIGHT INTO HOLLFONTEIN ROAD,TURN RIGHT INTO N12,OFF RAMP INTO TOM 573

JONES, TURN RIGHT INTO HARPUR STREET DROP OFF AND LOAD, TURN LEFT INTO LIVERPOOL STREET DROP OFF AND LOAD, TURN LEFT INTO LURTON ROAD DROP OFF AND LOAD, TURN LEFT INTO BIRMINGHAM ROAD DROP OFF AND LOAD, PROCEED STRAIGHT INTO TRAFFIC CIRCLE AT BIRMINGHAM, LIVERPOOL AND READING STREET DROP OFF AND LOAD AND RETURN BACK SAME ROUTE TO ETWATWA WEST TAXI RANK.

- 7.1.1.9. ETWATWA WEST TAXI RANK (Origin), BENONI TRAFFIC CIRCLE CORNER OF LIVERPOOL, BIRNMINGHAM & READING STREET (Destination) GPEMMBTA0116A2(1001JI1000XP00051289)FROM BARCELONA TAXI RANK LOAD,PROCEED STRAIGHT INTO ETWATWA WEST TAXI RANK LOAD,PROCEED STRAIGHT INTO KOPIE MOTEBANG AVENUE,TURN RIGHT INTO HOLLFONTEIN ROAD,TURN RIGHT INTO N12,OFF RAMP INTO SNAKE ROAD,TURN RIGHT INTO NEW MODDER ROAD,PROCEED STRAIGHT AND JOIN AMPHILL ROAD DROP OFF AND LOAD, TURN LEFT INTO KIMBOLTON ROAD DROP OFF AND LOAD,PROCEED STRAIGHT AND JOIN LIVERPOOL ROAD,TURN RIGHT INTO LURTON ROAD DROP OFF AND LOAD,TURN LEFT INTO BIRMINGHAM ROAD DROP OFF AND LOAD,PROCEED STRAIGHT INTO BIRMINGHAM ROAD DROP OFF AND LOAD,PROCEED STRAIGHT INTO TRAFFIC CIRCLE AT BIRMINGHAM,LIVERPOOL AND READING STREET DROP OFF AND LOAD AND RETURN BACK SAME ROUTE TO ETWATWA WEST TAXI RANK.
- 7.1.1.1 DAVEYTON MAIN TAXI RANK (Origin), MAMELODI DENNEBOOM TAXI RANK (Destination) -GPEMMBTA0136(1000P81000PM10051299)FROM DAVEYTON MAIN TAXI RANK LOAD,TURN LEFT INTO EISELEN STREET,TURN LEFT INTO TURTON STREET PROCEED STRAIGHT AND JOIN LURRIE ROAD,TURN RIGHT INTO KERK STREET,TURN LEFT INTO GELDENHUIS ROAD,TURN RIGHT INTO R25 BAPSFONTEIN ROAD,TURN LEFT INTO WAPADRAND LYNWOOD ROAD,PROCEED STRAIGHT INTO SIMON VERMOOD ROAD,TURN RIGHT INTO WATLOO ROAD TURN RIGHT INTO TSAMAYA ROAD,TURN RIGHT INTO MAMELODI DENNEBOOM TAXI RANK DROP 0FF AND LOAD AND RETURN BACK SAME TO DAVEYTON MAIN TAXI RANK.
- 7.1.1.1 LAS VEGAS TAXI RANK (ETWATWA) (Origin), ATLAS TAXI RANK (Destination) -GPEMMBTA0135(1000PE1205LI00051298)FROM LASVEGAS TAXI RANK(ETWATWA) LOAD, TURN LEFT INTO EISELEN STREET, TURN RIGHT INTO MADIKIZELA STREET, TURN RIGHT INTO HOLLFONTEIN ROAD, TURN RIGHT INTO N12, OFF RAMP AND TURN RIGHT INTO ATLAS ROAD DROP OFF AND LOAD, TURN RIGHT INTO FINCH ROAD, TURN LEFT INTO FINCH ROADAT ATLAS TAXI RANK DROP OFF AND LOAD AND RETURN BACK SAME ROUTE TO LASVEGAS TAXI RANK(ETWATWA).
- 7.1.1.1 DUNSWART STATION TAXI RANK (Origin), ATLAS TAXI RANK (Destination) -GPEMMBTA0123(1000P81000J400050998)FROM DUNSWART STATION TAXI RANK LOAD, TURN LEFT INTO COMMISIONER STREET, TURN RIGHT INTO MAIN REEF ROAD, TURN LEFT INTO EDWARD STREET DROP OFF AND LOAD, TURN RIGHT INTO SUNNYSIDE STREET DROP OFF AND LOAD, TURN RIGHT INTO LAKEFIELD ROAD DROP OFF AND LOAD, PROCEED STRAIGHT INTO MAIN REEF ROAD DROP OFF AND LOAD , TURN LEFT INTO FUELED STREET DROP OFF AND LOAD, PROCEED STRAIGHT INTO MAIN REEF ROAD DROP OFF AND LOAD , TURN LEFT INTO FUELED STREET DROP OFF AND LOAD, PROCEED STRAIGHT INTO MERCURY STREET DROP OFF AND LOAD, PROCEED STRAIGHT INTO ATLAS TAXI RANK DROP OFF AND LOAD AND RETURN BACK SAME ROUTE TO DUNSWART STATION TAXI RANK.
- 7.1.1.1 BENONI STATION TAXI RANK (Origin), OAKMOOR A (OAKMOOR STATION) (Destination) -GPEMMBTA0121(1000P11000J000050997)FROM BENONI STATION TAXI RANK LOAD,TURN LEFT INTO LURTON ROAD,TURN LEFT INTO LIVERPOOL ROAD, TURN RIGHT INTO HARPUR AVENUE,TURN LEFT INTO BUNYAN STREET, PROCEED STRAIGHT INTO GREAT NORTH ROAD,TURN RIGHT INTO HIGH ROAD,PROCEED STRAIGHT INTO R23,TURN RIGHT INTO WORTHS STREET,TURN LEFT INTO OAKMORE STATION TAXI RANK DROP OFF AND LOAD AND RETURN BACK SAME ROUTE TO BENONI STATION TAXI RANK.
- 7.1.1.1 DAVEYTON CENTRAL TAXI RANK (Origin), ATLASVILLE TAXI RANK (Destination) -GPEMMBTA0125(1000P81205LI00051002)FROM DAVEYTON CENTRAL TAXI RANK LOAD, PROCEED STRAIGHT INTO TURTON STREET, PROCEED STRAIGHT AND JOIN LURRIE ROAD, TURN LEFT INTO KERK STREET, TURN LEFT INTO R51 PAUL KRUGER ROAD, DROP OFF AND LOAD, TURN RIGHT INTO BEDFONTEIN ROAD DROP OFF AND LOAD, TURN RIGHT INTO N12, OFF RAMP AND TURN RIGHT INTO ATLAS ROAD DROP OFF AND LOAD ALONG THE ROUTE, TURN RIGHT INTO FINCH ROAD, TURN LEFT INTO ATLAS TAXI RANK DROP OFF AND LOAD AND RETURN BACK SAME ROUTE TO DAVEYTON CENTRAL TAXI RANK.
- 7.1.1.1 LAS VEGAS TAXI RANK (ETWATWA) (Origin), SPRINGS STATION MAIN TAXI RANK (Destination) -GPEMMBTA0124(1000PE1000OS00051000)FROM LASVEGAS TAXI RANK (ETHWATHWA) LOAD, TURN LEFT INTO EISELEN STREET, TURN RIGHT INTO R555, PROCEED STRAIGHT INTO PANSY STREET, PROCEED STRAIGHT INTO MAIN WELGEDACHT DROP OFF AND LOAD, TURN LEFT INTO R29 SPRINGS ROAD DROP OFF AND LOAD, TURN RIGHT INTO SECOND STREET DROP OFF AND LOAD, PROCEED STRAIGHT INTO SPRINGS STATION TAXI RANK DROP OFF AND LOAD AND RETURN BACK SAME ROUTE TO LASVEGAS TAXI RANK(ETHWATHWA).
- 7.1.1.1 BENONI STATION TAXI RANK (Origin), BARCELONA TAXI RANK (Destination) -GPEMMBTA0127(1000P81000PM10051005)FROM BENONI STATION TAXI RANK LOAD, TURN LEFT INTO LURTON ROAD, TURN LEFT INTO LIVERPOOL ROAD, TURN RIGHT INTO HAPUR AVENUE, TURN LEFT INTO BUNYAN STREET, TURN RIGHT INTO N12, OFF-RAMP AND TURN LEFT INTO PUTFONTEIN ROAD DROP OFF AND LOAD, TURN LEFT INTO R51 DROP OFF AND LOAD, PROCEED STRAIGHT INTO DURANT ROAD DROP OFF AND

LOAD, PROCEED STRAIGHT INTO MORGAN TEBATABA ROAD DROP OFF AND LOAD, PROCEED STRAIGHT INTO BARCELONA TAXI RANK DROP OFF AND LOAD AND RETURN BACK SAME ROUTE TO BENONI STATION TAXI RANK,

- 7.1.1.1 LAS VEGAS TAXI RANK (ETWATWA) (Origin), ATLASVILLE TAXI RANK (Destination) -GPEMMBTA0126(1000PE1205LI00051004)FROM LASVEGAS TAXI RANK(ETWATWA) LOAD,TURN LEFT INTO EISELEN STREET,TURN RIGHT INTO MADIKIZELA STREET,TURN RIGHT INTO HOLLFONTEIN ROAD,TURN RIGHT INTO N12,OFF RAMP AND TURN RIGHT INTO ATLAS ROAD DROP OFF AND LOAD,TURN RIGHT INTO FINCH ROAD,TURN LEFT INTO FINCH ROAD DROP OFF AND LOAD AND RETURN BACK SAME ROUTE TO ETWATWA TAXI RANK (ETWATWA).
- 7.1.1.1 BENONI STATION TAXI RANK (Origin), KEMPTON PARK STATION TAXI RANK (Destination) -GPEMMBTA0128(1000J41000P800051006)FROM BENONI STATION TAXI RANK LOAD, TURN LEFT INTO LURTON ROAD, TURN LEFT INTO LIVERPOOL ROAD, TURN RIGHT INTO HAPUR AVENUE, TURN LEFT INTO BUNYAN STREET , PROCEED STRAIGHT INTO GREAT NORTH ROAD, POMONA M32, TURN LEFT INTO ALBERTROSS ROAD, TURN RIGHT INTO LANGHOVEN STREET, TURN LEFT INTO CENTRAL AVENUE, TURN LEFT INTO PRETORIA ROAD, TURN RIGHT INTO KEPMTON PARK STATION TAXI RANK DROP OFF AND LOAD AND RETURN BACK SAME ROUTE TO BENONI STATION TAXI RANK.
- 7.1.1.1 BENONI STATION TAXI RANK (Origin), OAKMORE STATION TAXI RANK (Destination) -GPEMMBTA0129(1000P81000OS00051007)FROM BENONI STATION TAXI RANK LOAD,TURN LEFT INTO LURTON ROAD,TURN LEFT INTO LIVERPOOL ROAD, TURN RIGHT INTO HARPUR AVENUE,TURN LEFT INTO BUNYAN STREET, PROCEED STRAIGHT INTO GREAT NORTH ROAD,TURN RIGHT INTO HIGH ROAD,PROCEED STRAIGHT INTO R23,TURN RIGHT INTO WORTHS STREET,TURN LEFT INTO OAKMORE STATION TAXI RANK DROP OFF AND LOAD AND RETURN BACK SAME ROUTE TO BENONI STATION TAXI RANK.
- 7.1.1.2 DAVEYTON MAIN TAXI RANK (Origin), APEX-INDUSTRIES TAXI RANK (Destination) -GPEMMBTA0130(1000J11000P500051009)FROM DAVEYTON TAXI RANK LOAD, TURN RIGHT INTO EISELEN STREET, PROCEED STRAIGHT INTO HEALD STREET, PROCEED STRAIGHT INTO DAVEYTON ROAD, TURN LEFT INTO MAIN REEF ROAD, TURN RIGHT INTO APEX ROAD DROP OFF AND LOAD, TURN LEFT INTO DE TROIT ROAD, TURN RIGHT INTO APEX STREET, IN APEX INDUSTRIES DROP OFF AND LOAD AND RETURN BACK SAME ROUTE TO DAVEYTON TAXI RANK.
- 7.1.1.2 LAKESIDE TAXI RANK (Lake Side Mall) (Origin), SEYISO & EISELEN STREET TEMPORARY ALLOCATED TAXI RANK (DAVEYTON) (Destination) - GPEMMBTA0103A1(1000P21000P800051265)FROM TEMPORARY ALLOCATED TAXI RANK NEXT TO LAKESIDE MALL IN BENONI LOAD,TURN LEFT INTO VOORTREKKER STREET,TURN LEFT INTO KEMPSTON STREET,TURN RIGHT INTO WILLSTEAD STREET,TURN LEFT INTO PRINCESS STREET,PROCEED STRAIGHT AND JOIN NEW MODDER ROAD,TURN LEFT INTO DAVEYTON ROAD,PROCEED STRAIGHT INTO HEALD STREET DROP OFF AND LOAD ,PROCEED STRAIGHT INTO MATHEWSON STREET DROP OFF AND LOAD,PROCEED STRAIGHT INTO BRITS STREET DROP OFF AND LOAD,U-TURN AT MATHEWSON STREET,TURN LEFT INTO SEHOKO STREET DROP OFF AND LOAD,PROCEED STRAIGHT INTO THONGA STREET DROP OFF AND LOAD, TURN LEFT INTO DUNGENI STREET DROP OFF AND LOAD,U-TURN AT DUNGENI STREET, INTO EISELEN STREET TEMPORARY ALLOCATED TAXI RANK DROP OFF AND LOAD,U-TURN AT DUNGENI STREET, INTO EISELEN STREET TEMPORARY ALLOCATED TAXI RANK DROP OFF AND LOAD AND RETURN BACK SAME ROUTE TO LAKESIDE TAXI RANK.
- 7.1.1.2 LAKESIDE TAXI RANK (Lake Side Mall) (Origin), SEYISO & EISELEN STREET TEMPORARY ALLOCATED TAXI RANK (DAVEYTON) (Destination) - GPEMMBTA0103A2(1000P21000P800051268)FROM TEMPORARY ALLOCATED TAXI RANK NEXT TO LAKESIDE MALL IN BENONI LOAD, TURN LEFT INTO VOORTREKKER STREET, TURN LEFT INTO KEMPSTON STREET, TURN RIGHT INTO WILLSTEAD STREET, TURN LEFT INTO PRINCESS STREET, PROCEED STRAIGHT AND JOIN NEW MODDER ROAD, TURN LEFT INTO DAVEYTON ROAD, PROCEED STRAIGHT INTO HEALD STREET DROP OFF AND LOAD, PROCEED STRAIGHT INTO MATHEWSON STREET DROP OFF AND LOAD, TURN LEFT INTO PHASWANA STREET DROP OFF AND LOAD, PROCEED STRAIGHT AND TURN RIGHT INTO SEHOKO STREET DROP OFF AND LOAD, PROCEED STRAIGHT INTO THONGA STREET, DROP OFF AND LOAD, PROCEED STRAIGHT INTO RHAMZA STREET DROP OFF AND LOAD, PROCEED STRAIGHT AND TURN RIGHT INTO GUMEDE STREET DROP- OFF AND LOAD, TURN LEFT INTO MOCKE STREET DROP OFF AND LOAD, PROCEED STRAIGHT INTO RHAMZA STREET DROP OFF AND LOAD, PROCEED STRAIGHT AND TURN RIGHT INTO GUMEDE STREET DROP- OFF AND LOAD, TURN LEFT INTO MOCKE STREET DROP OFF AND LOAD, TURN LEFT INTO EISELEN STREET DROP-OFF AND LOAD, PROCEED STRAIGHT INTO EISELEN STREET TEMPORARY ALLOCATED TAXI RANK DROP OFF AND LOAD AND RETURN BACK SAME ROUTE TO LAKESIDE MALL TAXI RANK(BENONI).
- 7.1.1.2 LAKESIDE TAXI RANK (Lake Side Mall) (Origin), SEYISO & EISELEN STREET TEMPORARY ALLOCATED TAXI RANK (DAVEYTON) (Destination) - GPEMMBTA0103A3(1000P21000P800051269)FROM TEMPORARY ALLOCATED TAXI RANK NEXT TO LAKESIDE MALL IN BENONI LOAD,TURN LEFT INTO VOORTREKKER STREET,TURN LEFT INTO KEMPSTON STREET,TURN RIGHT INTO WILLSTEAD STREET,TURN LEFT INTO PRINCESS STREET,PROCEED STRAIGHT AND JOIN NEW MODDER ROAD,TURN LEFT INTO DAVEYTON ROAD,PROCEED STRAIGHT INTO HEALD STREET DROP OFF AND LOAD,TURN LEFT INTO NGOMANI STREET DROP OFF AND LOAD,TUN RIGHT INTO SIGALO STREET DROP OFF AND LOAD,TURN RIGHT INTI GIJA STREET DROP-OFF AND LOAD,PROCEED STRAIGHT INTO HLAKWANE STREET DROP OFF AND LOAD,PROCEED STRAIGHT AND TURN LEFT INTO TUTON STREET DROP-OFF AND LOAD,PROCEED STRAIGHT AND TURN COFF AND LOAD,PROCEED STRAIGHT INTO SEVISO AND EISELEN STREET TEMPORARY ALLCATED TAXI RANK

DROP OFF AND LOAD AND RETURN BACK SAME ROUTE TO LAKESIDE MALL TAXI RANK(BENONI).

- 7.1.1.2 LAKESIDE TAXI RANK (Lake Side Mall) (Origin), SEYISO & EISELEN STREET TEMPORARY ALLOCATED TAXI RANK (DAVEYTON) (Destination) - GPEMMBTA0103A4(1000P21000P800051271)FROM TEMPORARY ALLOCATED TAXI RANK NEXT TO LAKESIDE MALL LOAD, TURN LEFT INTO VOORTREKKER STREET, TURN LEFT INTO KEMPSTON STREET, TURN RIGHT INTO WILLSTEAD STREET, TURN LEFT INTO PRINCESS STREET, PROCEED STRAIGHT AND JOIN NEW MODDE ROAD, TURN LEFT INTO DAVEYTON ROAD, PROCEED STRAIGHT INTO HEALD STREET DROP OFF AND LOAD, PROCEED STRAIGHT AND JOIN EISELEN STREET, TURTN LEFT INTO MOCKE STREET DROP OFF AND LOAD, PROCEED STRAIGHT AND TURN LEFT INTO EISELEN STREET, PROCEED STRAIGHT INTO SEYISO AND EISELEN TEMPORARY ALLOCATED TAXI RANK DROP OFF AND LOAD, AND RETURN BACK SAME ROUTE TO LAKESIDE TAXI RANK.
- 7.1.1.2 LAKESIDE TAXI RANK (Lake Side Mall) (Origin), SEYISO & EISELEN STREET TEMPORARY ALLOCATED TAXI RANK (DAVEYTON) (Destination) - GPEMMBTA0103A5(1000P21000P800051272)FROM TEMPORARY ALLOCATED TAXI RANK NEXT TO LAKESIDE MALL IN BENONI LOAD,TURN RIGHT INTO VOORTREKKER STREET,PROCEED STRAIGHT AND JOIN 7TH STREET,TURN RIGHT INTO 5TH STREEET,TURN LEFT INTO 2ND STREET DROP OFF AND LOAD,TURN RIGHT INTO ELEVENTH STREET DROP OFF AND LOAD,TURN LEFT INTO PRETORIA ROAD DROP OFF AND LOAD,TURN RIGHT INTO SPRINGS ROAD R51 DROP OFF AND LOAD,TURN RIGHT INTO CONCOURT STREET/SENTRAST STREET DROP OFF AND LOAD,TURN LEFT INTO TOTIUS STREET DROP OFF AND LOAD,TURN RIGHT AND JOIN SPRINGS ROAD DROP OFFAND LOAD,TURN RIGHT INTO KONCOURT STREET/SENTRAST STREET DROP OFF AND LOAD,TURN LEFT INTO TOTIUS STREET DROP OFF AND LOAD,TURN RIGHT AND JOIN SPRINGS ROAD DROP OFFAND LOAD,TURN RIGHT INTO KINGSWAY ROAD DROP OFF AND LOAD,TURN LEFT INTO HEALD STREET, DROP OFF AND LOAD AND PROCEED STRAIGHT INTO VARIOUS ALTERNATIVES,DROP OFF AND LOAD AND RETURN BACK TO LAKESIDE TAXI RANK.
- 7.1.1.2 SEYISO & EISELEN STREET TEMPORARY ALLOCATED TAXI RANK (DAVEYTON) (Origin), BENONI TRAFFIC CIRCLE CORNER OF LIVERPOOL, BIRNMINGHAM & READING STREET (Destination) GPEMMBTA0104(1000P81000XP00051273)FROM SEYISO & EISELEN TEMPORARY ALLOCATED TAXI RANK LOAD, TURN RIGHT INTO MOCKE STREET, TURN RIGHT5 INTO EISELEN STREET, PROCEED STRAIGHT INTO HEALD STREET, PROCEED STRAIGHT INTO DAVEYTON ROAD, TURN RIGHT INTO NEW MODDER ROAD, TURN RIGHT INTO AMPHILL AVENUE DROP OFF AND LOAD ALONG THE ROUTE, PROCEED STRAIGHT INTO KIMBOLTON ROAD DROP OFF ANHD LOAD ALONG THE ROUTE, PROCEED STRAIGHT INTO LUVERPOOL ROAD, TURN RIGHT INTO LUTON ROAD DROP OFF AND LOAD ALONG THE ROUTE, PROCEED STRAIGHT AND TURN LEFT INTO BIRMINGHAM ROAD DROP OFF AND LOAD ALONG THE ROUTE, PROCEED STRAIGHT AND TURN LEFT INTO BIRMINGHAM ROAD DROP OFF AND LOAD ALONG THE ROUTE OFF AND LOAD AND RETRUN BACK SAME ROUTE TO SEYISO & EISELEN TEMPORARY ALLOCATED TAXI RANK. ORIGIN & DESTINATION VISA VERSA???????
- 7.1.1.2 ETWATWA EAST LASVEGAS TAXI RANK (Origin), HOSPITAL ROAD TAXI RANK (FARAMEYER) (Destination) -GPEMMBTA0105(1001JI1000KP00051274)FROM ETWATWA EAST LASVEGAS TAXI RANK LOAD, PROCEED STRAIGHT EISELEN STREET, TURN RIGHT INTO MADIKIZELA STREET , PROCEED STRAIGHT AND TURN RIGHT INTO HOLLFONTEIN ROAD, TURN RIGHT INTO N12, OFF RAMP INTO TOM JONES, TURN RIGHT INTO GREAT NORTH ROAD, TURN LEFT INTO MAIN STREET, TURN RIGHT INTO BAYLEY STREET, PROCEED STRAIGHT INTO SOUTH STREET, PROCEED STRAIGHT INTO KEI ROAD, TURN LEFT INTO HOSPITAL ROAD TAXI RANK DROP OFF AND LOAD AND RETURN BACK SAME ROUTE TO THWATHWA EAST LASVEGAS TAXI RANK.
- 7.1.1.2 BARCELONA TAXI RANK & ETWATWA WEST TAXI RANK (Origin), HOSPITAL ROAD TAXI RANK (FARAMEYER) (Destination) - GPEMMBTA0105A1(1000PD1000KP00051275)FROM BARCELONA TAXI RANK LOAD,PROCEED STRAIGHT INTO ETWATWA WEST TAXI RANK LOAD,PROCEED STRAIGHT INTO KOPIE MOTEBANG AVENUE,TURN RIGHT INTO HOLLFONTEIN ROAD,TURN RIGHT INTO N12,OFF RAMP INTO TOM JONES,TURN RIGHT INTO GREAT NORTH ROAD,TURN LEFT INTO MAIN STREET,TURN RIGHT INTO BAYLEY STREET,PROCEED STRAIGHT INTO SOUTHY STREET,PROCEED STRAIGHT INTO KEI ROAD,TURN LEFT INTO HOSPITAL ROAD TAXI RANK DROP OFF AND LOAD AND RETURN BACK SAME ROUTE TO THWATHWA EAST LASVEGAS TAXI RANK.
- 7.1.1.2 DAVEYTON MAIN TAXI RANK (Origin), OAKMORE STATION TAXI RANK (Destination) -GPEMMBTA0118(1000J21000J300050980)FROM DAVEYTON MAIN TAXI RANK LOAD, TURN RIGHT INTO EISELEN STREET, PROCEED STRAIGHT INTO HEALD STREET, TURN RIGHT INTO KINGSWAY ROAD, TURN RIGHT INTO R51, TURN LEFT INTO SPRINGS ROAD, PROCEED STRAIGHT AND TURN RIGHT INTO PRETORIA ROAD, TURN LEFT INTO PUTFONTEIN ROAD, TURN RIGHT INTO R23, TURN RIGHT INTO OLD PRETORIA ROAD, TURN LEFT INTO OAKMOOR STATION TAXI RANK DROP OFF AND LOAD AND RETURN BACK SAME ROUTE TO DAVEYTON MAIN TAXI RANK.
- 7.1.1.3 ETWATWA EAST LASVEGAS TAXI RANK (Origin), BENONI TRAFFIC CIRCLE CORNER OF LIVERPOOL, BIRNMINGHAM & READING STREET (Destination) - GPEMMBTA0116(1000P81000XP00050977)FROM ETWATWA EAST LASVEGAS TAXI RANK LOAD,INTO EISELEN STREET,PROCEED STRAIGHT AND TURN RIGHT INTO MADIKIZELA STREET,TURN RIGHT INTO HOLLFONTEIN PROCEED STRAIGHT AND JOIN N12, OFF RAMP INTO SNAKE ROAD TURN RIGHT INTO NEW MODDER ROAD,PROCEED STRAIGHT AND JOIN AMPHILL ROAD DROP OFF AND LOAD, TURN LEFT INTO TOM JONES STREET DROP OFF AND LOAD,TURN RIGHT INTO HAPUR AVENUE DROP OFF AND LOAD, TURN LEFT INTO LIVERPOOL ROAD,TURN RIGHT INTO LURTON ROAD DROP OFF AND LOAD,TURN LEFT INTO BIRMINGHAM ROAD DROP OFF AND LOAD,PROCEED STRAIGHT INTO TRAFFIC CIRCLE AT BIRMINGHAM,LIVERPOOL AND READING DROP OFF AND LOAD AND RETURN BACK SAME

## ROUTE TO ETWATWA EAST LASVEGAS TAXI RANK.

- 7.1.1.3 LAKESIDE TAXI RANK (Lake Side Mall) (Origin), DUNGENI (Daveyton) (Destination) -GPEMMBTA0102(1000P21383T900050992)FROM LAKESIDE MALL TAXI RANK LOAD, TURN LEFT INTO VOORTREKKER STREET, TURN LEFT INTO KEMPSTON STREET, TURN RIGHT INTO WILLSTEAD STREET, TURN LEFT INTO PRINCESS STREET, PROCEED STRAIGHT AND JOIN NEW MODDE ROAD, TURN LEFT INTO DAVEYTON ROAD, PROCEED STRAIGHT INTO HEALD STREET DROP OFF AND LOAD, PROCEED STRAIGHT INTO MATHEWSON STREET DROP OFF AND LOAD, PROCEED STRAIGHT INTO BRITS STREET DROP OFF AND LOAD, U-TURN AT MATHEWSON STREET, TURN LEFT INTO SEHOKO STREET DROP OFF AND LOAD, PROCEED STRAIGHT INTO THONGA STREET DROP OFF AND LOAD, TURN LEFT INTO DUNGENI STREET DROP OFF AND LOAD, U-TURN AT DUNGENI STREET, INTO EISELEN STREET DROP OFF AND LOAD AND RETURN BACK SAME ROUTE TO LAKESIDE TAXI RANK.
- 7.1.1.3 BENONI STATION TAXI RANK (Origin), BARCELONA TAXI RANK (Destination) -GPEMMBTA0119(1000P11000PD00050981)FROM BENONI STATION TAXI RANK LOAD, TURN LEFT INTO LURTON ROAD, TURN LEFT INTO LIVERPOOL ROAD, TURN RIGHT INTO HAPUR AVENUE, TURN LEFT INTO BUNYAN STREET, TURN RIGHT INTO N12, OFF-RAMP AND TURN LEFT INTO PUTFONTEIN ROAD DROP OFF AND LOAD, TURN LEFT INTO R51 DROP OFF AND LOAD, PROCEED STRAIGHT INTO DURANT ROAD DROP OFF AND LOAD, PROCEED STRAIGHT INTO MORGAN TEBATABA ROAD DROP OFF AND LOAD, PROCEED STRAIGHT INTO BARCELONA TAXI RANK DROP OFF AND LOAD AND RETURN BACK SAME ROUTE TO BENONI STATION TAXI RANK,
- 7.1.1.3 LAS VEGAS TAXI RANK (ETWATWA) (Origin), SPRINGS STATION MAIN TAXI RANK (Destination) -GPEMMBTA0132(1000BX1000P500050993)FROM LASVEGAS TAXI RANK (ETWATWA) LOAD,TURN LEFT INTO EISELEN STREET,TURN RIGHT INTO R555, PROCEED STRAIGHT INTO PANSY STREET,PROCEED STRAIGHT INTO MAIN WELGEDACHT DROP OFF AND LOAD,TURN LEFT INTO R29 SPRINGS ROAD DROP OFF AND LOAD,TURN RIGHT INTO SECOND STREET DROP OFF AND LOAD,PROCEED STRAIGHT INTO SPRINGS STATION TAXI RANK DROP OFF AND LOAD AND RETURN BACK SAME ROUTE TO LASVEGAS TAXI RANK(ETWATWA).
- 7.1.1.3 BARCELONA TAXI RANK (Origin), RYNFIELD TEMPORARY ALLOCATED TAXI RANK (Destination) -GPEMMBTA0133(1000PD1203E900050994)FROM BARCELONA TAXI RANK LOAD,PROCEED STRAIGHT INTO MORGAN MTEBATEBA ROAD,PROCEED STRAIGHT INTO DURANT ROAD, PROCEED STRAIGHT INTO SPRINGS ROAD DROP OFF AND LOAD,TURN LEFT INTO PRETORIA ROAD DROP OFF AND LOAD,PROCEED STRAIGHT INTO HASSIE PARK IN RYNFIELD DROP OFF AND LOAD AND RETURN BACK SAME ROUTE TO BARCELONA TAXI RANK.
- 7.1.1.3 LAKESIDE TAXI RANK (Lake Side Mall) (Origin), SEYISO & EISELEN STREET TEMPORARY ALLOCATED TAXI RANK (DAVEYTON) (Destination) - GPEMMBTA0103(1384361A2UYM00050996)FROM TEMPORARY ALLOCATED TAXI RANK NEXT TO LAKESIDE MALL IN BENONI LOAD TURN LEFT INTO VOORTREKKER STREET TURN LEFT INTO KEMPSTON STREET TURN RIGHT INTO WILLSTEAD STREET TURN LEFT. INTO PRINCESS STREET, PROCEED STRAIGHT AND JOIN NEW MODDER ROAD, TURN LEFT INTO DAVEYTON ROAD, PROCEED STRAIGHT INTO HEALD STREET DROP OFF AND LOAD, PROCEED STRAIGHT INTO MATHEWSON STREET DROP OFF AND LOAD.PROCEED STRAIGHT INTO PHASWANA STREET DROP OFF AND LOAD.PROCEED STREET INTO NGOMANE STREET DROP OFF AND LOAD, PROCEED STRAIGHT INTO MPISANE STREET DROP OFF AND LOAD, PROCEED STRAIGHT INTO TRAFFIC CIRCLE DROP OFF AND LOAD, PROCEED STRAIGHT INTO EISELEN STREEET DROP OFF AND LOAD PROCEED STRAIGHT INTO DAVEYTON MALL TAXI RANK DROP OFF AND LOAD, PROCEED STRAIGHT INTO EISELEN AND DUNGENI STREET DROP OFF AND LOAD, PROCEED STRAIGHT INTO WESLEY, PROCEED STRAIGHT INTO GUMEDE STREET, PROCEED STRAIGHT INTO THITHA THEATRE DROP OFF AND LOAD, PROCEED STRAIGHT INTO TUTON STREET DROP OFF AND LOAD, PROCEED STRAIGHT INTO CATHOLIC CHURCH DROP OFF AND LOAD, PROCEED STRAIGHT INTO GUMBI STREET DROP OFF AND LOAD, PROCEEED STRAIGHT INTO KWA KHUMALO SHOP DROP OFF AND LOAD, PROCEED STRAIGHT INTO POLONY PASSAGE DROP OFF AND LOAD. PROCEED STRAIGHT INTO NKABINDE STREET DROP OFF AND LOAD PROCEED STRAIGHT INTO BHEKUZULU AND EISELEN STREET DROP OFF AND LOAD PROCEED STRAIGHT INTO INAMA STREET DROP OFF AND LOAD, PROCEED STRAIGHT INTO SEVISO AND EISELEN TEMPORARY ALLOCATED TAXI RANK DROP- OFF AND LOAD AND RETURN BACK SAME ROUTE TO LAKESIDE TAXI RANK
- 7.1.1.3 DAVEYTON CENTRAL TAXI RANK (Origin), ATLASVILLE TAXI RANK (Destination) -GPEMMBTA0134(1000P81000P700050995)FROM DAVEYTON CENTRAL TAXI RANK LOAD, PROCEED STRAIGHT INTO TURTON STREET, PROCEED STRAIGHT AND JOIN LURRIE ROAD, TURN LEFT INTO KERK STREET, TURN LEFT INTO R51 PAUL KRUGER ROAD, DROP OFF AND LOAD, TURN RIGHT INTO BEDFONTEIN ROAD DROP OFF AND LOAD, TURN RIGHT INTO N12, OFF RAMP AND TURN RIGHT INTO ATLAS ROAD DROP OFF AND LOAD ALONG THE ROUTE, TURN RIGHT INTO FINCH ROAD, TURN LEFT INTO ATLAS TAXI RANK DROP OFF AND LOAD AND RETURN BACK SAME ROUTE TO DAVEYTON CENTRAL TAXI RANK.
- 7.1.1.3 DAVEYTON MAIN TAXI RANK (Origin), NORTHMEAD TAXI RANK (Destination) -GPEMMBTA0131(1205LB1000P500050976)FROM DAVEYTON TAXI RANK LOAD, PROCEED STRAIGHT INTO

TURTON STREET, PROCEED STRAIGHT INTO LURRIE ROAD, TURN LEFT INTO KERK STREET, TURN LEFT INTO R51, TURN RIGHT INTO PUTFONTEIN ROAD, TURN RIGHT INTO N12, OFF RAMP INTO SNAKE ROAD, TURN RIGHT INTO PRETORIA ROAD, TURN LEFT INTO ELEVENTH STREET, TURN RIGHT INTO O'LERRYMEIL STREET, PROCEED STRAIGHT INTO STOCKROSS STREET, PROCEED STRAIGHT AND JOIN HANNEKOM STREET, PROCEED STRAIGHT INTO WEBB STREET DROP OFF AND LOAD, TURN RIGHT INTO GREAT NBORTH ROAD DROP OFF AND LOAD, TURN LEFT INTO HOSPITAL ROAD DROP OFF AND LOAD, TURN LEFT INTO NORTHMEAD TAXI RANK DROP OFF AND LOAD AND RETURN BACK SAME ROUTE TO DAVEYTON TAXI RANK.

- 7.1.1.3 BENONI STATION TAXI RANK (Origin), PRETORIA BOSMAN STATION TAXI RANK (Destination) -GPEMMBTA0114(1000P71000L810050975)FROM BENONI STATION TAXI RANK LOAD, PROCEED STRAIGHT INTO LURTON ROAD, TURN LEFT INTO LIVERPOOL STREET, TURN RIGHT INTO HARPUR AVENUE, TURN LEFT INTO BUNYAN STREET, PROCEED STRAIGHT AND JOIN GREAT NORTH ROAD, TURN RIGHT INTO HIGH ROAD, PROCEED STRAIGHT AND JOIN R25 (OLIFANTS ROAD) TURN RIGHT INTO FREEWAY R21, PROCEED STRAIGHT INTO MANDELA DRIVE, TURN LEFT INTO BOSMAN STREET, PROCEED STRAIGHT INTO BOSMAN STATION TAXI RANK DROP OFF AND LOAD AND RETURN BACK SAME ROUTE TO BENONI TAXI RANK.
- 7.1.1.3 BENONI STATION TAXI RANK (Origin), DAVEYTON MAIN TAXI RANK (Destination) -GPEMMBTA0113(1000XP1001FJ10050974)FROM BENONI STATION TAXI RANK LOAD, TURN LEFT INTO LIVERPOOL ROAD, TURN RIGHT INTO HARPER AVENUE, TURN RIGHT INTO VOORTREKKER STREET, TURN LEFT INTO SNAKE ROAD, TURN RIGHT INTO MAIN REEF ROAD, TURN LEFT INTO DAVEYTON ROAD, PROCEED STRAIGHT AND JOIN HEALD STREET, PROCEED STRAIGHT INTO PHASWANE STREET DROP OFF AND LOAD, PROCEED STRAIGHT INTO NGOMANE STREET DROP OFF AND LOAD, PROCEED STRAIGHT INTO DUNGENI STREET DROP OFF AND LOAD, PROCEED STRAIGHT INTO SEHOKO STREET DROP OFF AND LOAD, PROCEED STRAIGHT INTO MOCKE STREET DROP OFF AND LOAD, PROCEED STRAIGHT INTO RAMZA STREET DROP OFF AND LOAD, PROCEED STRAIGHT INTO SEHOKO STREET DROP OFF AND LOAD, PROCEED STRAIGHT INTO ISIGALO STREET DROP OFF AND LOAD, PROCEED STRAIGHT INTO RAMZA STREET DROP OFF AND LOAD, PROCEED STRAIGHT INTO ITHONGA STREET DROP OFF AND LOAD, PROCEED STRAIGHT INTO ISIGALO STREET DROP OFF AND LOAD, PROCEED STRAIGHT INTO GUMEDE STREET DROP OFF AND LOAD, PROCEED STRAIGHT INTO TURTON STREET DROP OFF AND LOAD, PROCEED STRAIGHT INTO MOLOKO STREET DROP OFF AND LOAD, PROCEED STRAIGHT INTO EISELEN STREET DROP OFF AND LOAD, TURN LEFT INTO SEYISO STREET, TURN RIGHT INTO MOLOKO STREET, TURN RIGHT INTO INAMA STREET, TURN LEFT INTO EISELEN STREET, PROCEED STRAIGHT INTO DAVEYTON MAIN TAXI RANK DROP OFF AND LOAD AND RETURN BACK SAME ROUTE TO BENONI STATION TAXI RANK.
- 7.1.1.4 BENONI MARKET TAXI RANK (Origin), MAMKELI STREET TEMPORARY ALLOCATED TAXI RANK (WATTVILLE) (Destination) - GPEMMBTA0115(1000XP1000P100050973)FROM BENONI MARKET TAXI RANK LOAD,TURN RIGHT INTO LURTON ROAD,TURN LEFT INTO BIRMINGHAM ROAD, TURN RIGHT INTO READING ROAD,PROCEED STRAIGHT AND JOIN MABUYA STREET DROP OFF AND LOAD,TURN LEFT INTO DUBE STREET DROP OFF AND LOAD,PROCEED STRAIGHT AND TURN RIGHT INTO XABA STREET DROP OFF AND LOAD,PROCEED STRAIGHT INTO MAMKELI STREET DROP OFF AND LOAD AND RETURN BACK SAME ROUTE TO BENONI MARKET TAXI RANK.
- 7.1.1.4 DAVEYTON MAIN TAXI RANK (Origin), DUNSWART STATION TAXI RANK (Destination) -GPEMMBTA0112(1000XP1000P800050972)FROM DAVEYTON MAIN TAXI RANK LOAD,PROCEED STRAIGHT INTO EISELEN STREET,PROCEED STRAIGHT AND JOIN HEALD STREET,PROCEED STRAIGHT INTO DAVEYTON ROAD,TURN RIGHT INTO NEW MODDER ROAD,PROCEED STRAIGHT AND JOIN AMPHILL AVENUE,PROCEED STRAIGHT AND JOIN MAIN REEF ROAD,TURN LEFT INTO COMMISSIONER STREET,TURN RIGHT INTO DUNSWART TAXI RANK DROP OFF AND LOAD AND RETURN BACK SAME ROUTE TO DAVEYTON MAIN TAXI RANK.
- 7.1.1.4 BARCELONA TAXI RANK (Origin), DUNSWART STATION TAXI RANK (Destination) -GPEMMBTA0111(1000P81000J100050971)FROM BARCELONA TAXI RANK LOAD, PROCEED STRAIGHT INTO ETWATWA WEST TAXI RANK LOAD,PROCEED STRAIGHT INTO KOPIE MOTEBANG AVENUE,TURN RIGHT INTO HOLLFONTEIN ROAD,TURN RIGHT INTO N12,OFF RAMP INTO ATLAS ROAD, TURN RIGHT INTO COMMISIONER STREET,PROCEED STRAIGHT INTO DUNSWARD STATION TAXI RANK DROP OFF AND LOAD AND RETURN BACK SAME ROUTE TO BARCELONA TAXI RANK.
- 7.1.1.4 BENONI STATION TAXI RANK (Origin), Polokwane Indian Centre Taxi rank (Destination) -GPEMM(BTA-LD)0137(1000P150023G10198710)BENONI STATION TAXI RANK TO POLOKWANE TAXI RANK FROM BENONI STATION TAXI RANK LOAD,TURN RIGHT INTO LUTON ROAD,TURN LEFT INTO LIVERPOOL STREET,TURN RIGHT INTO HARPUR STREET,TURN LEFT INTO BUNYAN STREET,PROCEED STRAIGHT AND JOIN GREAT NORTH,TURN RIGHT INTO HIGH ROAD,PROCEED STRAIGHT AND JOIN R23,TURN RIGHT INTO R21,OFF RAMP INTO NI NORTH,TURN LEFT INTO R101,PROCEED STRAIGHT AND PASS NABOOMSPRUIT,POTGIETERRUS,PROCEED STRAIGHT WITH R101, PROCEED STRAIGHT INTO POLOKWANE TOWNLANDS,TURN RIGHT INTO POLOKWANE TAXI RANK DROP OFF AND LOAD AND RETURN BACK SAME ROUTE TO BENONI STATION TAXI RANK.
- 7.1.1.4 BENONI STATION TAXI RANK (Origin), Kwamhlanga (Kwamahlanga) (Destination) -GPEMM(BTALD)0101(1000P18201D610198778)FROM BENONI STATION TAXI RANK LOAD, PROCEED STRAIGHT INTO LUTON ROAD, TURN LEFT INTO LIVERPOOL ROAD, TURN RIGHT INTO HARPUR AVENUE, TURN RIGHT

INTO VOORTREKKER STREET, TURN LEFT INTO RANGEVIEW ROAD, PROCEED STRAIGHT AND JOIN SNAKE ROAD, PROCEED STRAIGHT AND JOIN PRETORIA ROAD, PROCEED STRAIGHT AND JOIN R25, BAPSFONTEIN ROAD, TURN LEFT INTO R568, PROCEED STRAIGHT INTO EKANGALA DROP OFF ALONG THE ROUTE, PROCEED STRAIGHT INTO KWAMHLANGA DROP OFF ALONG THE ROUTE, PROCEED STRAIGHT AND TURN RIGHT INTO KWA MHLANGA TAXI RANK DROP OFF AND LOAD AND RETURN BACK SAME ROUTE TO BENONI STATION TAXI RANK.

- 7.1.1.4 Benoni Taxi Rank (Origin), Leporogong(Lebowakgomo) (Lepelle-Nkumpi Rural) (Destination) -GPEMM(BTALD)0138B(1000XP520ALB10198777)FROM BENONI STATION TAXI RANK LOAD,ITURN LEFT INTO LUTON ROAD,TURN LEFT INTO LIVERPOOL ROAD, TURN RIGHT INTO HAPUR AVENUE,TURN LEFT INTO BUNYAN STREET,PROCEED STRAIGHT AND JOIN GREAT NORTH, TURN RIGHT INTO HIGH ROAD,TURN RIGHT INTO R21,OFF-RAMP AND TURN RIGHT INTO N1, OFF-RAMP AND TURN RIGHT INTO SETTLERS, PROCEED STRAIGHT AND PASS ROADTAN, ZEBEDIELA, GROOTHOEK, TURN RIGHT TO LEBOWA-KGOMO, HABAKUK CHIKOANE TAXI RANK DROP OFF AND LOAD AND RETURN BACK SAME ROUTE TO BENONI STATION TAXI RANK.
- 7.1.1.4 DAVEYTON MAIN TAXI RANK (Origin), SPRINGS STATION MAIN TAXI RANK (Destination) -GPEMMBTA0142(1000P81000OS00051301)FROM DAVEYTON STATION TAXI RANK LOAD,TURN RIGHT INTO EISELEN STREET, PROCEED STRAIGHT INTO HEALD ROAD,TURN RIGHT INTO KINGSWAY ROAD,TURN LEFT INTO R51 PAUL KRUGER ROAD,TURN LEFT INTO FOURTH AVENUE DROP OFF AND LOAD,TURN RIGHT INTO FIRST AVENUE DROP OFF AND LOAD,TURN LEFT INTO FIRST STREET DROP OFF AND LOAD,PROCEED STRAIGHT INTO SPRINGS STATION TAXI RANK DROP OFF AND LOAD AND RETURN BACK SAME ROUTE TO DAVEYTON MAIN TAXI RANK.
- 7.1.1.4 NORTHMEAD MALL TAXI RANK (Origin), DAVEYTON MAIN TAXI RANK (Destination) -GPEMMBTA0139(1000J41000P800051300)FROM NORTHMEAD MALL TAXI RANK LOAD. PROCEED STRAIGHT INTO SECOND STREET, TURN LEFT INTO FIFTH STREET, TURN RIGHT INTO SNAKE ROAD, TURN LEFT INTO N12, OFF-RAMP AND TURN LEFT INTO R51 PAUL KRUGER ROAD, TURN RIGHT INTO KINGSWAY ROAD, TURN LEFT INTO HEALD ROAD DROP OFF AND LOAD, TURN LEFT INTO PASWANE STREET DROP OFF AND LOAD, TURN LEFT INTO NGOMANE STREET DROP OFF AND LOAD, TURN RIGHT INTO SEHOKO STREET DROP OFF AND LOAD, PROCEED STRAIGHT INTO SIGALO STREET DROP OFF AND LOAD ALONG THE ROUTE, PROCEED STRAIGHT INTO TONGA STREET DROP OFF ALONG THE ROUTE. PROCEED STRAIGHT INTO RAMZA STREET DROP OFF AND LOAD ALONG THE ROUTE, PROCEED STRAIGHT INTO DUNGENI STREET DROP OFF AND LOAD ALONG THE ROUTE, TURN RIGHT INTO GUMEDE STREETDROP OFF AND LOAD ALONG THE ROUTE, PROCEED STRAIGHT INTO TURTON STREET DROP OFF AND LOAD, PROCEED STRAIGHT INTO MOCKE STREET DROP OFF AND LOAD ALONG THE ROUTE, PROCEED STRAIGHT INTO EISELEN STREET DROP OFF AND LOAD, TURN RIGHT INTO SEVISO STREET DROP OFF AND LOAD, TURN RIGHT INTO MOLOKO STREET DROP OFF AND LOAD, TURN RIGHT INTO INAMA STREET DROP OFF AND LOAD, TURN LEFT INTO EISELEN STREET DROP OFF AND LOAD ALONG THE ROUTE, PROCEED STRAIGHT INTO DAVEYTON MAIN TAXI RANK DROP OFF AND LOAD AND RETURN BACK SAME ROUTE TO NORTHMEAD MALL TAXI RANK.
- 7.1.1.4 ACTONVILLE CIRCLE TAXI RANK (Origin), KINGSWAY TAXI RANK (Destination) -GPEMMBTA0153(1000BW1000P500051303)FROM ACTONVILLE CIRCLE TAXI RANK LOAD,PROCEED STRAIGHT INTO READING ROAD,TURN LEFT INTO LANCASTER ROAD,TURN LEFT INTO R23,TURN RTGHT INTO MAIN REEF ROAD,TURN LOEFT INTO R29,TURN LEFT INTO R51, DROP OFF AND LOAD,TURN LEFT INTO KINGSWAY TAXI RANK DROP OFF AND LOAD AND RETURN BACK SAME ROUTE TO ACTONVILLE CIRCLE TAXI RANK.
- 7.1.1.4 DUNSWART STATION TAXI RANK (Origin), KINGSWAY TAXI RANK (Destination) -GPEMMBTA0151(1000J31000P500051302)FROM DUNSWART STATION TAXI RANK LOAD, TURN LEFT INTO LINCOLN STREET, TURN RIGHT INTO BENLEY STREET, TURN LEFT INTO READING ROAD, TURN LEFT INTO LANCASTER STREET, TURN LEFT INTO R23, TURN RIGHT INTO MAIN REEF ROAD, TURN LEFT INTO R29, TURN LEFT INTO R51, DROP OFF AND LOAD, TURN LEFT INTO KINGSWAY TAXI RANK DROP OFF LOAD AND RETURN BACK SAME ROUTE TO DUNSWART STATION TAXI RANK.
- 7.1.1.5 BARCELONA TAXI RANK (Origin), RYNFIELD TEMPORARY ALLOCATED TAXI RANK (Destination) -GPEMMBTA0155(1000PD1203E900051305)FROM BARCELONA TAXI RANK LOAD, PROCEED STRAIGHT INTO MORGAN MTEBATEBA ROAD, PROCEED STRAIGHT INTO DURANT ROAD, PROCEED STRAIGHT INTO SPRINGS ROAD DROP OFF AND LOAD, TURN LEFT INTO PRETORIA ROAD DROP OFF AND LOAD, PROCEED STRAIGHT INTO HASSIE PARK IN RYNFIELD DROP OFF AND LOAD AND RETURN BACK SAME ROUTE TO BARCELONA TAXI RANK.
- 7.1.1.5 MAHAMBA TAXI RANK (Origin), KINGSWAY TAXI RANK (Destination) -GPEMMBTA0154(1000BX1000P500051304)FROM APEX INDUSTRIAL TEMPORARY ALLOCATED TAXI RANK LOAD, PROCEED STRAIGHT INTO APEX STREET, TURN RIGHT INTO DE TROIT ROAD, PROCEED STRAIGHT INTO APEX ROAD, TURN LEFT INTO MAIN REEF ROAD, TURN RIGHT INTO R29, TURN LEFT INTO R51 DROP OFF AND LOAD, TURN LEFT INTO KINGSWAY TAXI RANK DROP OFF AND LOAD AND RETURN BACK SAME ROUTE TO APEX INDUSTRIAL TEMPORARY ALLOCATED TAXI RANK.,

- 7.1.1.5 DAVEYTON MAIN TAXI RANK (Origin), PRETORIA LONG DISTANCE TAX RANK (Destination) -GPEMMBTA0156(1000P81001FJ10051306)FROM DAVEYTON TAXI RANK LOAD,PROCEED STRAIGHT INTO EISELEN STREET,TURN LEFT INTO TURTON STREET,PROCEED STRAIGHT INTO LURRIE ROAD,TURN RIGHT INTO KERK STREET,TURN LEFT INTO GELDENHUIS STREET R32,PROCEED STRAIGHT INTO BIRCH ROAD,PROCEED STRAIGHT AND JOIN ELMA ROAD,PROCEED STRAIGHT AND JOIN THIRD STREET,TURN RIGHT INTO R23,TURN RIGHT INTO R21,PROCEED STRAIGHT INTO MANDELA DRIVE,TURN LEFT INTO BOSMAN STREET,PROCEED STRAIGHT INTO PRETORIA LONG DISTANCE TAXI RANK DROP OFF AND LOAD,AND RETURN BACK SAME ROUTE TO DAVEYTON TAXI RANK.
- 7.1.1.5 DAVEYTON CENTRAL TAXI RANK (Origin), ETWATWA EAST LASVEGAS TAXI RANK (Destination) -GPEMMBTA0158(1000P61001JI00051307)FROM DAVEYTON MAIN TAXI RANK LOAD, TURN LEFT INTO EISELEN STREET, TURN RIGHT INTO EISELEN STREET, TURN LEFT INTO KOPPIE MOTIBANG STREET DROP OFF AND LOAD,PROCEED STRAIGHT INTO LONDON CITY STREET DROP OFF AND LOAD,TURN LEFT INTO NGUNGUNYANE STREET DROP OFF AND LOD,TURN RIGHT ITO EMPILWENI STREET DROP OFF AND LOAD,PROCEED STRAIGHT INTO STATION STREET DROP OFF AND LOAD,TURN LEFT INTO EISELEN STREET DROP OFF AND LOAD,TURN LEFT INTO CHRIS HANI DRIVE DROP OFF AND LOAD, TURN RIGHT INTO MADIKIZELA ROAD DROP OFF AND LOAD,TURN RIGHT INTO GUINEA FOUL STREET DROP OFF AND LOAD,PROCEED STRAIGHT INTO MAIN STREET DROP OFF AND LOAD,TURN LEFT INTO EISELEN STREET DROP OFF AND LOAD TURN RIGHT INTO MAIN STREET DROP OFF AND LOAD,TURN LEFT INTO EISELEN STREET DROP OFF AND LOAD TURN RIGHT INTO MAIN STREET DROP OFF AND LOAD,TURN LEFT INTO EISELEN STREET DROP OFF AND LOAD TURN RIGHT INTO MAIN STREET DROP OFF AND LOAD,TURN LEFT INTO EISELEN STREET DROP OFF AND LOAD TURN RIGHT INTO MAIN STREET DROP OFF AND LOAD,TURN LEFT INTO EISELEN STREET DROP OFF AND LOAD TURN RIGHT INTO ETWATWA EAST (LASVEGAS) TAXI RANK DROP OFF AND LOAD AND RETURN BACK SAME ROUTE TO DAVEYTON MAIN TAXI RANK.
- 7.1.1.5 DAVEYTON MAIN TAXI RANK (Origin), Graskop (Graskop) (Destination) -GPEMM(BTALD)0159(1001K08200XO10225148)FROM DAVEYTON TAXI RANK TO MATIBIDI TAXI RANK.

#### FORWARD JOURNEY:

FROM DAVEYTON MAIN TAXI RANK, DAVEYTON, DISTRICT BENONI IN EKURHULENI METROPOLITAN MUNICIPALITY AT GAUTENG PROVINCE, PROCEED TO HEALD STREET, TURN LEFT INTO KINGSWAY AND CONTINUE WITH KINGSWAY TO THE R22 ON-RAMP. PROCEED ALONG THE R22 TO WITBANK WHERE THE R22 BECOMES THE N4. CONTINUE ON THE N4 VIA MIDDLEBURG TO BELFAST. AT BELFAST TURN ONTO THE R540 TO LYDENBURG AT LYDENBURG TURN ONTO THE R36 AND TRAVEL VIA OHRIGSTAD TO MOGABA WHERETHE VEHILCE WILL TURN ONTO R532 AND TRAVEL TO 96 MATIBIDI LOCATION, SITUATED ON ELANDSFONTEIN 435, DISTRUCT PLIGRIMS REST IN MPUMALANGA PROVINCE.

## **RETURN JOURNEY:**

FROM 96 MATIBIDI LOCATION, SITUATED ON ELANDSFONTEIN 435 DISTRICT PILGRIMS REST, THE VEHICLE WILL TRAVEL ALONG R532 TO MOGABA AND THEN TURN ONTO THE R36 AND TRAVEL VIA OHRIGSTAD TO LYDENBURG AT LYDENBURG THE VEHICLE WILL TURN ONTO THE R540 AND TRAVEL TO BELFAST AT BELFAST CONTINUE ON THE N4 VIA MIDDLEBURG PROCEED ALONG N4 TO WITBANK WHERE THE N4 BECOMES THE R22 TAKE THE R22 OFF-RAMP AND TRAVEL TO KINGSWAY AND CONTINUE WITH KINGSWAY TURNING RIGHT INTO HEALD STREET AND PROCEED TO DAVEYTON MAIN TAXI RANK, DAVEYTON DISTRICT BENONI AT EKURHULENI METROPOLITAN MUNICIPALITY IN GAUTENG PROVINCE.

- 7.1.1.5 DAVEYTON CENTRAL TAXI RANK (Origin), KING WILLIAMSTOWN TAXI RANK (Destination) -GPEMM(BTALD)1121(1001JU10024Q00198871)FROM DAVEYTON CBD TAXI RANK LOAD,TURN RIGHT INTO EISELEN STREET, PROCEED STRAIGHT INTO HEADLD STREET,TURN RIGHT INTO KINGSWAY ROAD,TURN LEFT INTO PAUL KRUGER ROAD R51, TURN LEFT INTO N1, TURN RIGHT INTO 12, PROCEED STRAIGHT AND PASS THE FOLLOWING TOWNS :SASOL, KROONSTAD, VENTERSBURG,WYNBURG,BLOEMFONTEIN, RIEDERSBURG,SMITHFIELD,ROUXVILLE,PROCEED STRAIGHT INTO ALIWAL NORTH, DROP OFF,PROCEED STRAIGHT INTO JAMESTOWN DROP OFF,PROCEED STRAIGHT INTO ALIWAL NORTH, DROP OFF,PROCEED STRAIGHT INTO CATHCART DROP OFF,PROCEED STRAIGHT INTO STUTTERHEIM DROP OFF,PROCEED STRAIGHT AND TURN RIGHT INTO R46,PROCEED STRAIGHT INTO KING WILLIAM STOWN, INTO KING WILLIAMSTOWN TAXI RANK DROP OFF AND LOAD AND RETURN BACK SAME ROUTE TO DAVEYTON CBD TAXI RANK .
- 7.1.1.5 DAVEYTON CENTRAL TAXI RANK (Origin), Ermelo (Ermelo) (Destination) -GPEMM(BTALD)0140(1001JU82026010198869)FROM DAVEYTON CBD TAXI RANK LOAD,TURN RIGHT INTO EISELEN STREET,PROCEED STRAIGHT AND JOIN HEALD STREET, TURN RIGHT KINGSWAY ROAD, TURN LEFT INTO PAUL KRUGER ROAD R51,TURN LEFT INTO FOURTH STREET, TURN LEFT INTO ERMELO ROAD R29 ,PROCEED STRAIGHT AND PASS BETHAL N17 ,PROCEED STRAIGHT AND TURN RIGHT INTO ERMELO TAXI RANK DROP OFF AND LOAD AND RETURN BACK SAME ROUTE TO DAVEYTON CBD TAXI RANK.
- 7.1.1.5 Daveyton Central (Daveyton Central) (Origin), Umtata Main Rank (Destination) -GPEMM(BTALD)0120A1(1000P830014B10198780)FROM DAVEYTON CBD TAXI RANK LOAD,TURN RIGHT INTO EISELEN STREET, PROCEED STRAIGHT INTO HEADLD STREET,TURN RIGHT INTO KINGSWAY ROAD,TURN LEFT INTO PAUL KRUGER ROAD R51,TURN RIGHT INTO N12, PROCEED STRAIGHT AND PASS HEIDELBURG,VILLIERS,WARDEN,HARRY SMITH,ESCOURT,MOOI RIVER,HOWICK,OFF RAMP INTO R99, TURN

RIGHT INTO PIETERMARITZBURG, PROCEED STRAIGHT AMND PASS THE FOLLWING TOWNS RICHMOND, IXOPO, DROP OFF, PROCEED STRAIGHT AINOT UM, ZIMKHULU TAXI RANK DROP OFF, PROCEED STRAIGHT INTO KOKSTAD, DROP OFF, PROCEED STRAIGHT INTO MOUNT AYLIFF, DROP OFF, PROCEED STRAIGHT INTO MOUNT FRERE, DROP OFF, PROCEED STRAIGHT INTO QUMBU DROP OFF, PROCEED STRAIGHT INTO TSOLO DROP OFF, PROCEED STRAIGHT AND TURN RIGHT INTO MADEIRA STREET INTO EAGLES STREET TEMPORARY ALLOCATED TAXI RANK AND RETUIRN BACK SAME ROUTE TO DAVEYTTON CBD TAXI RANK.

- 7.1.1.5 Daveyton Central (Daveyton Central) (Origin), Umtata Main Rank (Destination) -GPEMM(BTALD)0120(1000P830014B10198779)FROM DAVEYTON CBD TAXI RANK LOAD, TURN RIGHT INTO EISELEN STREET, PROCEED STRAIGHT INTO HEALD STREET, TURN RIGHT INTO KINGSWAY ROAD, TURN LEFT INTO PAUL KRUGER ROAD R51, TURN RIGHT INTO N12, TURN LEFT INTO N1, TURN RIGHT INTO 12, PROCEED STRAIGHT AND PASS THE FOLLOWING TOWNS SASOL, KROONSTAD, VENTERSBURG, WYNBURG, BLOEMFONTEIN, RIEDERSBURG, SMITHFIELD, ROUXVILLE, PROCEED STRAIGHT INTO ALIWAL NORTH, DROP OFF, PROCEED STRAIGHT INTO JAMESTOWN DROP OFF, PROCEED STRAIGHT INTO DODRECHT DROP OFF, PROCEED STRAIGHT INTO INDWE DROP OFF, PROCEED STRAIGHT INTO ELLIOT DROP OFF, PROCEED STRAIGHT INTO CALA DROP OFF, PROCEED STRAIGHT INTO ENGCOBO, DROP OFF, PROCEED STRAIGHT INTO UMTATA EAGLES TEMPORARY ALLOCATED TAXI RANK, DROP OFF AND LOD AND RETURN BACK SAME ROUTE TO DAVEYTON CBD TAXI RANK.
- 7.1.1.5 Daveyton Central (Daveyton Central) (Origin), Burgersfort Taxi Rank (Destination) -GPEMM(BTALD)0147(1000P85000ZA10198850)FROM DAVEYTON CBD TAXI RANK LOAD ,TURN RIGHT INTO EISELEN STREET,PROCEED STRAIGHT AND JOIN HEALD STREET, TURN RIGHT INTO KINGSWAY STREET, TURN LEFT INTO PAUL KRUGER ROAD R51, TURN LEFT INTO N12 WITBANK, PROCEED STRAIGHT AND JOIN N4,PROCEED STRAIGHT AND PASS TOLL GATE,TURN LEFT INTO VAN DYKSDRIFT,TURN RIGHT INTO HOSPITAL ROAD,PROCEED STRAIGHT INTO CHURCH STREET,TURN RIGHT INTO COWAN NTULI STREET,TURN LEFT INTO MEYER STREET,PROCEED STRAIGHT INTO R555,PROCEED STRAIGHT AND PASS STEELPOORT, TURN RIGHT INTO R555,TURN LEFT INTO BURGESFORT TAXI RANK DROP OFF AND LOAD AND RETURN BACK SAME ROUTE TO DAVEYTON CBD TAXI RANK.
- 7.1.1.6 BENONI STATION TAXI RANK (Origin), Jane Furse Taxi rank(Ngwaritsi) (Destination) -GPEMM(BTALD)0143(1000P15000ZM10198782)FROM BENONI STATION RAXI RANK LOAD TURN LEFT INOT LUTON ROAD TURN RIGHT INTO LIVERPOOL ROAD TURN LEFT IOHARPUR STREET TURN RIGHT INO VOORTREEKEER TURN LEFT IO SNAKE ROAD PROCEED STRAIGHT ADNJOIN PRETORIA ROAD PROCEED STRAIGHT INO BAPSFONTEIN R25 PROCEED STRAIGHT INTO BRONKHORSTSPRUIT PROCEES INO DENNILTON PROCEED STRAIGHT INO GROBLESDAL PROCEED INTO STRAIGHT INO MOTETEMA PROCEED STRAIGHT INO TEFELKOP PROCEED STRAIGHT INTO MOSTERLOOS PROCEED STRAIGHT INO VLEISBOOM (MALAITA) PROCEED STRAIGHT INO NEBO PROCEED STRAIGHT INO GLENCOWIE PROCEED STRAIGHT INTO JANE FURSE TAXI RANK DROP OFF AND LOAD AND RETURN BACK SME ROUTE TO BENONI STATION TAXI RANK. KRUGER ROAD R51 TURN LEFT INTO N12 WITBANK PROCEED STRAIGHT AND JOIN N4 TURN LEFT INTO R40 WHIT RIVER DROP OFF ALONG THE ROUTE PROCEED STRAIGHT WITH R40 TO RETURN BACK SAME ROUTE TO DAVEYTON CBD TAXI RANK.
- 7.1.1.6 Daveyton Central (Daveyton Central) (Origin), Bushbuckridge (Bushbuckridge Rural) (Destination) -GPEMM(BTALD)0144(1000P8820AMP10198781)FROM DAVEYTON CBD TAXI RANK LOAD ,TURN RIGHT INTO EISELEN STREET,PROCEED STRAIGHT AND JOIN HEALD STREET, TURN RIGHT INTO KINGSWAY STREET, TURN LEFT INTO PAUL KRUGER ROAD R51, TURN LEFT INTO N12 WITBANK, PROCEED STRAIGHT AND JOIN N4,TURN LEFT INTO R40 WHITE RIVER,DROP OFF ALONG THE ROUTE,PROCEED STRAIGHT WITH R40 TO HAZYVIEW DROP OFF,PROCEED STRAIGHT INTO PAULIAN DRO OFF,PROCEED STRAIGHT WITH R40 TO BUSHBUCKRIDGE TAXI RANK DROP OFF AND LOAD AND RETURN BACK SAME ROUTE TO DAVEYTON CBD TAXI RANK.
- 7.1.1.6 DUNSWART STATION TAXI RANK (Origin), Dennilton (Greater Groblersdal Rural) (Destination) -GPEMM(BTALD)0145(1001JS5200UX10198863)FROM DUNSWART STATION TAXI RANK LOAD, TURN LEFT INTO COMMISIONER STREET,TURN RIGHT INTO MAIN REEF,PROCEED STRAIGHT INTO PRINCESS, PROCEED STRAIGHT AND JOIN NEW MODDER ROAD,TURN LEFT INTO SNAKE ROAD,INTO PRETORIA ROAD, PROCEED STRAIGHT INTO R25 (BAPSFONTEIN),PROCEED STRAIGHT AND PASS BRONKHORSTPRUIT,PROCEED STRAIGHT AND PASS VERENA DROP OFF ALONG THE ROUTE,PROCEED STRAIGHT INTO DENNILTON, TURN RIGHT INTO DENNILTON TAXI RANK DROP OFF AND LOAD AND RETURN SAME ROUTE TO DUNSWART STATION AXI RANK.
- 7.1.1.6 BENONI STATION TAXI RANK (Origin), Piet Retief (Piet Retief) (Destination) -GPEMM(BTALD)0141(1000P18201I410198861)FROM BENONI STATION TAXI RANK LOAD, TURN LEFT INTO LUTON ROAD, TURN RIGHT INTO LIVERPOOL ROAD, TURN LEFT INTO LANCASTER ROAD, TURN LEFT INTO

R23,TURN RIGHT INTO MAIN REEF ROAD, TURN RIGHT INTO R51,TURN LEFT INTO FOURTH STREET,TURN LEFT INTO R29,ERMELO ROAD,PROCEED STRAIGHT AND PASS BETHAL N17,PROCEED STRAIGHT INTO ERMELLO R29,PROCEED STRAIGHT AND TURN RIGHT INTO PIET RETIEF ,TURN RIGHT INTO VOORTREKKER STREET INTO PIET RETIEF TAXI RANK DROP OFF AND LOAD AND RETURN BACK SAME ROUTE TO BENONI STATION TAXI RANK.

7.1.1.6 DUNSWART STATION TAXI RANK (Origin), SIYABUSWA TAXI RANK (Destination) -GPEMM(BTALD)0166(1001JS10024O10198864)FROM DUNSWART STATION TAXI RANK LOAD, TURN LEFT COMMISSIONER STREET, TURN RIGHT INTO MAIN REEF ROAD PROCEED STRAIGHT AND JOIN PRINCESS AVENUE, PROCEED STRAIGHT AND JOIN NEW MODDER ROAD,TURN LEFT INTO SNAKE ROAD,PROCEED STRAIGHT AND JOIN PRETORIA ROAD, PROCEED STRAIGHT AND JOIN BAPSFONTAIN R25, TURN LEFT INTO EKANDUSTRIA R568,PROCEED STRAIGHT AND PASS KWA-MHLANGA, PROCEED STRAIGHT AND PASS VAALBANK TURN RIGHT INTO MAPHOHLA INTO SIYABUSWA TAXI RANK DROP OFF AND LOAD AND RETURN BACK SAME ROUTE TO DUNSWART STATION TAXI RANK.

7.1.1.6 BENONI STATION TAXI RANK (Origin), Groblersdal (Groblersdal) (Destination) -GPEMM(BTALD)0169(1000P15201NM10198865)FROM BENONI STATION TAXI RANK LOAD, TURN LEFT INTO LUTON ROAD, TURN LEFT INTO LIVERPOOL ROAD, TURN RIGHT INTO HARPUR AVENUE, TURN RIGHT INTO VOORTREKKER STREET, TURN LEFT INTO R23, PROCEED STRAIGHT AND JOIN SNAKE ROAD, PROCEED STRAIGHT AND JOIN PRETORIA ROAD R25 (BAPSFONTEIN), PROCEED STRAIGHT AND PASS BRONKHORSPRUIT, PAS VERENA, PROCEED STRAIGHT AND PASS DENNILTON. TURNRIGHTITNO R25, PROCEED STRAIGHT AND JOIN VAN RIEBEECK STREET, TURN RIGHT INTO VOORTREKKER STREET, TURN LEFT INTO KLIP STREET INTO GROBLERSDAL TAXI RANK DROP OFF AND LOAD AND RETURN BACK SAME ROUTE TO BENONI STATION TAXI RANK.

7.1.1.6 BENONI STATION TAXI RANK (Origin), Vryheid Taxi Rank (Destination) -GPEMM(BTALD)1133(1000P12001A410198868)BENONI STATION TAXI RANK VRYHEID TAXI RANK FROM BENONI STATION TAXI RANK LOAD, TURN RIGHT INTO LUTON ROAD, TURN RIGHT INTO LIVERPOOL STREET, TURN LEFT INTO LANCASTER ROAD, TURN RIGHT INTO R23 HEIDELBURG ROAD, TURN LEFT INTO N3, TURN LEFT ITNO R23, PROCEED STRAIGHT INTO BALFOUR ROAD, PROCEED STRAIGHT INTO STANDERTON, TURN RIGHT INTO WALTER SISULU DRIVE, TURN LEFT INTO DR. NELSON MANDELA DRIVE, RETURN BACK TO R23, PROCEED STRAIGHT INTO DAN PIENAAR STREET IN VOLKRUST, TURN LEFT INTO JOUBERT STREET, TURN RIGHT INTO LAINGSNEK STREET, PROCEED STRAIGHT INTO N11, PROCEED STRAIGHT AND TURN RIGHT INTO ALLEN STREET IN NEW CASTLE, INTO NEWCASTLE TAXI RANK DROP OFF, TURN LEFT INTO ALLEN STREET, PROCEED STRAIGHT INTO KARREL LANDMAN STREET, TURN LEFT INTO R68, TURN LEFT INTO R621, PROCEED STRAIGHT INTO KARREL LANDMAN STREET, TURN LEFT INTO VICTORIA STREET, INTO DUNDEE TAXI RANK DROP OFF, PROCEED STRAIGHT INTO R34, PROCEED STRAIGHT AND PASS KNGSLEY, BLOODRIVER, PROCEED STRAIGHT INTO CHURH STREEET, TURNLEFT INTO VRYHEID TAXI RANK DROP OFF AND LOAD AND RETURN BACK SAME ROUTE TO BENONI STATION TAXI RANK.

1) AOGPGP0125540 2) ZS MAVUSO 7803115725087	<ol> <li>6539 GASELA STREET, DAVETON, BENONI, 1520</li></ol>			
0	Benoni Taxi Association			
<ul><li>4) not available New OL</li><li>6)</li></ul>	5) 1 x 15 (Seating) Gazette Number: EKU - New App 31 (10 Sep 2018)			

7.1.) Proposed List of Routes

7.1.1.) Minibus taxi-type service

- 7.1.1.1. BARCELONA TAXI RANK (Origin), DUNSWART STATION TAXI RANK (Destination) -GPEMMBTA0111(1000P81000J100050971)FROM BARCELONA TAXI RANK LOAD, PROCEED STRAIGHT INTO ETWATWA WEST TAXI RANK LOAD,PROCEED STRAIGHT INTO KOPIE MOTEBANG AVENUE,TURN RIGHT INTO HOLLFONTEIN ROAD,TURN RIGHT INTO N12,OFF RAMP INTO ATLAS ROAD, TURN RIGHT INTO COMMISIONER STREET,PROCEED STRAIGHT INTO DUNSWARD STATION TAXI RANK DROP OFF AND LOAD AND RETURN BACK SAME ROUTE TO BARCELONA TAXI RANK.
- 7.1.1.2. DAVEYTON MAIN TAXI RANK (Origin), DUNSWART STATION TAXI RANK (Destination) -GPEMMBTA0112(1000XP1000P800050972)FROM DAVEYTON MAIN TAXI RANK LOAD,PROCEED STRAIGHT INTO EISELEN STREET,PROCEED STRAIGHT AND JOIN HEALD STREET,PROCEED STRAIGHT INTO DAVEYTON ROAD,TURN RIGHT INTO NEW MODDER ROAD,PROCEED STRAIGHT AND JOIN AMPHILL AVENUE,PROCEED STRAIGHT AND JOIN MAIN REEF ROAD,TURN LEFT INTO COMMISSIONER STREET,TURN RIGHT INTO DUNSWART TAXI RANK DROP OFF AND LOAD AND RETURN BACK SAME ROUTE TO DAVEYTON MAIN TAXI RANK.

- 7.1.1.3. BENONI MARKET TAXI RANK (Origin), MAMKELI STREET TEMPORARY ALLOCATED TAXI RANK (WATTVILLE) (Destination) - GPEMMBTA0115(1000XP1000P100050973)FROM BENONI MARKET TAXI RANK LOAD, TURN RIGHT INTO LURTON ROAD, TURN LEFT INTO BIRMINGHAM ROAD, TURN RIGHT INTO READING ROAD, PROCEED STRAIGHT AND JOIN MABUYA STREET DROP OFF AND LOAD, TURN LEFT INTO DUBE STREET DROP OFF AND LOAD, PROCEED STRAIGHT AND TURN RIGHT INTO XABA STREET DROP OFF AND LOAD, PROCEED STRAIGHT INTO MAMKELI STREET DROP OFF AND LOAD AND RETURN BACK SAME ROUTE TO BENONI MARKET TAXI RANK.
- 7.1.1.4. BENONI STATION TAXI RANK (Origin), DAVEYTON MAIN TAXI RANK (Destination) -GPEMMBTA0113(1000XP1001FJ10050974)FROM BENONI STATION TAXI RANK LOAD, TURN LEFT INTO LIVERPOOL ROAD, TURN RIGHT INTO HARPER AVENUE, TURN RIGHT INTO VOORTREKKER STREET, TURN LEFT INTO SNAKE ROAD, TURN RIGHT INTO MAIN REEF ROAD, TURN LEFT INTO DAVEYTON ROAD, PROCEED STRAIGHT AND JOIN HEALD STREET, PROCEED STRAIGHT INTO PHASWANE STREET DROP OFF AND LOAD, PROCEED STRAIGHT INTO NGOMANE STREET DROP OFF AND LOAD, PROCEED STRAIGHT INTO DUNGENI STREET DROP OFF AND LOAD, PROCEED STRAIGHT INTO SEHOKO STREET DROP OFF AND LOAD, PROCEED STRAIGHT INTO MOCKE STREET DROP OFF AND LOAD, PROCEED STRAIGHT INTO RAMZA STREET DROP OFF AND LOAD, PROCEED STRAIGHT INTO SEHOKO STREET DROP OFF AND LOAD, PROCEED STRAIGHT INTO MOCKE STREET DROP OFF AND LOAD, PROCEED STRAIGHT INTO RAMZA STREET DROP OFF AND LOAD, PROCEED STRAIGHT INTO ITHONGA STREET DROP OFF AND LOAD, PROCEED STRAIGHT INTO ISIGALO STREET DROP OFF AND LOAD, PROCEED STRAIGHT INTO GUMEDE STREET DROP OFF AND LOAD ,PROCEED STRAIGHT INTO TURTON STREET DROP OFF AND LOAD, PROCEED STRAIGHT INTO MOLOKO STREET DROP OFF AND LOAD,PROCEED STRAIGHT INTO EISELEN STREET DROP OFF AND LOAD,TURN LEFT INTO SEYISO STREET,TURN RIGHT INTO MOLOKO STREET DROP OFF AND LOAD,TURN LEFT INTO EISELEN STREET,PROCEED STRAIGHT INTO DAVEYTON MAIN TAXI RANK DROP OFF AND LOAD AND RETURN BACK SAME ROUTE TO BENONI STATION TAXI RANK.
- 7.1.1.5. BENONI STATION TAXI RANK (Origin), PRETORIA BOSMAN STATION TAXI RANK (Destination) -GPEMMBTA0114(1000P71000L810050975)FROM BENONI STATION TAXI RANK LOAD,PROCEED STRAIGHT INTO LURTON ROAD, TURN LEFT INTO LIVERPOOL STREET,TURN RIGHT INTO HARPUR AVENUE,TURN LEFT INTO BUNYAN STREET,PROCEED STRAIGHT AND JOIN GREAT NORTH ROAD,TURN RIGHT INTO HIGH ROAD,PROCEED STRAIGHT AND JOIN R25 (OLIFANTS ROAD) TURN RIGHT INTO FREEWAY R21,PROCEED STRAIGHT INTO MANDELA DRIVE ,TURN LEFT INTO BOSMAN STREET, PROCEED STRAIGHT INTO BOSMAN STATION TAXI RANK DROP OFF AND LOAD AND RETURN BACK SAME ROUTE TO BENONI TAXI RANK.
- 7.1.1.6. DAVEYTON MAIN TAXI RANK (Origin), NORTHMEAD TAXI RANK (Destination) -GPEMMBTA0131(1205LB1000P500050976)FROM DAVEYTON TAXI RANK LOAD, PROCEED STRAIGHT INTO TURTON STREET, PROCEED STRAIGHT INTO LURRIE ROAD, TURN LEFT INTO KERK STREET, TURN LEFT INTO R51, TURN RIGHT INTO PUTFONTEIN ROAD, TURN RIGHT INTO N12, OFF RAMP INTO SNAKE ROAD, TURN RIGHT INTO PRETORIA ROAD, TURN LEFT INTO ELEVENTH STREET, TURN RIGHT INTO O'LERRYMEIL STREET, PROCEED STRAIGHT INTO STOCKROSS STREET, PROCEED STRAIGHT AND JOIN HANNEKOM STREET, PROCEED STRAIGHT INTO WEBB STREET DROP OFF AND LOAD, TURN RIGHT INTO GREAT NBORTH ROAD DROP OFF AND LOAD, TURN LEFT INTO HOSPITAL ROAD DROP OFF AND LOAD, TURN LEFT INTO NORTHMEAD TAXI RANK DROP OFF AND LOAD AND RETURN BACK SAME ROUTE TO DAVEYTON TAXI RANK.
- 7.1.1.7. DAVEYTON CENTRAL TAXI RANK (Origin), ATLASVILLE TAXI RANK (Destination) -GPEMMBTA0134(1000P81000P700050995)FROM DAVEYTON CENTRAL TAXI RANK LOAD, PROCEED STRAIGHT INTO TURTON STREET, PROCEED STRAIGHT AND JOIN LURRIE ROAD, TURN LEFT INTO KERK STREET, TURN LEFT INTO R51 PAUL KRUGER ROAD, DROP OFF AND LOAD, TURN RIGHT INTO BEDFONTEIN ROAD DROP OFF AND LOAD, TURN RIGHT INTO N12, OFF RAMP AND TURN RIGHT INTO ATLAS ROAD DROP OFF AND LOAD ALONG THE ROUTE, TURN RIGHT INTO FINCH ROAD, TURN LEFT INTO ATLAS TAXI RANK DROP OFF AND LOAD AND RETURN BACK SAME ROUTE TO DAVEYTON CENTRAL TAXI RANK.
- 7.1.1.8. LAKESIDE TAXI RANK (Lake Side Mall) (Origin), SEYISO & EISELEN STREET TEMPORARY ALLOCATED TAXI RANK (DAVEYTON) (Destination) - GPEMMBTA0103(1384361A2UYM00050996)FROM TEMPORARY ALLOCATED TAXI RANK NEXT TO LAKESIDE MALL IN BENONI LOAD, TURN LEFT INTO VOORTREKKER STREET, TURN LEFT INTO KEMPSTON STREET, TURN RIGHT INTO WILLSTEAD STREET, TURN LEFT INTO PRINCESS STREET, PROCEED STRAIGHT AND JOIN NEW MODDER ROAD, TURN LEFT INTO DAVEYTON ROAD, PROCEED STRAIGHT INTO HEALD STREET DROP OFF AND LOAD, PROCEED STRAIGHT INTO MATHEWSON STREET DROP OFF AND LOAD, PROCEED STRAIGHT INTO PHASWANA STREET DROP OFF AND LOAD, PROCEED STREET INTO NGOMANE STREET DROP OFF AND LOAD, PROCEED STRAIGHT INTO MPISANE STREET DROP OFF AND LOAD, PROCEED STRAIGHT INTO TRAFFIC CIRCLE DROP OFF AND LOAD, PROCEED STRAIGHT INTO EISELEN STREEET DROP OFF AND LOAD, PROCEED STRAIGHT INTO DAVEYTON MALL TAXI RANK DROP OFF AND LOAD, PROCEED STRAIGHT INTO EISELEN AND DUNGENI STREET DROP OFF AND LOAD, PROCEED STRAIGHT INTO WESLEY, PROCEED STRAIGHT INTO GUMEDE STREET, PROCEED STRAIGHT INTO THITHA THEATRE DROP OFF AND LOAD, PROCEED STRAIGHT INTO TUTON STREET DROP OFF AND LOAD, PROCEED STRAIGHT INTO CATHOLIC CHURCH DROP OFF AND LOAD, PROCEED STRAIGHT INTO GUMBI STREET DROP OFF AND LOAD PROCEEED STRAIGHT INTO KWA KHUMALO SHOP DROP OFF AND LOAD PROCEED STRAIGHT INTO POLONY PASSAGE DROP OFF AND LOAD , PROCEED STRAIGHT INTO NKABINDE STREET DROP OFF AND LOAD, PROCEED STRAIGHT INTO BHEKUZULU AND EISELEN STREET DROP OFF AND LOAD, PROCEED STRAIGHT INTO INAMA STREET DROP OFF AND LOAD PROCEED STRAIGHT INTO SEVISO AND EISELEN TEMPORARY ALLOCATED TAXI RANK DROP- OFF AND LOAD AND RETURN BACK SAME ROUTE TO LAKESIDE TAXI RANK.

- 7.1.1.9. BARCELONA TAXI RANK (Origin), RYNFIELD TEMPORARY ALLOCATED TAXI RANK (Destination) -GPEMMBTA0133(1000PD1203E900050994)FROM BARCELONA TAXI RANK LOAD, PROCEED STRAIGHT INTO MORGAN MTEBATEBA ROAD, PROCEED STRAIGHT INTO DURANT ROAD, PROCEED STRAIGHT INTO SPRINGS ROAD DROP OFF AND LOAD, TURN LEFT INTO PRETORIA ROAD DROP OFF AND LOAD, PROCEED STRAIGHT INTO HASSIE PARK IN RYNFIELD DROP OFF AND LOAD AND RETURN BACK SAME ROUTE TO BARCELONA TAXI RANK.
- 7.1.1.1 LAS VEGAS TAXI RANK (ETWATWA) (Origin), SPRINGS STATION MAIN TAXI RANK (Destination) -GPEMMBTA0132(1000BX1000P500050993)FROM LASVEGAS TAXI RANK (ETWATWA) LOAD, TURN LEFT INTO EISELEN STREET, TURN RIGHT INTO R555, PROCEED STRAIGHT INTO PANSY STREET, PROCEED STRAIGHT INTO MAIN WELGEDACHT DROP OFF AND LOAD, TURN LEFT INTO R29 SPRINGS ROAD DROP OFF AND LOAD, TURN RIGHT INTO SECOND STREET DROP OFF AND LOAD, PROCEED STRAIGHT INTO SPRINGS STATION TAXI RANK DROP OFF AND LOAD AND RETURN BACK SAME ROUTE TO LASVEGAS TAXI RANK(ETWATWA).
- 7.1.1.1 BENONI STATION TAXI RANK (Origin), BARCELONA TAXI RANK (Destination) -GPEMMBTA0119(1000P11000PD00050981)FROM BENONI STATION TAXI RANK LOAD, TURN LEFT INTO LURTON ROAD, TURN LEFT INTO LIVERPOOL ROAD, TURN RIGHT INTO HAPUR AVENUE, TURN LEFT INTO BUNYAN STREET, TURN RIGHT INTO N12, OFF-RAMP AND TURN LEFT INTO PUTFONTEIN ROAD DROP OFF AND LOAD, TURN LEFT INTO R51 DROP OFF AND LOAD, PROCEED STRAIGHT INTO DURANT ROAD DROP OFF AND LOAD, PROCEED STRAIGHT INTO MORGAN TEBATABA ROAD DROP OFF AND LOAD, PROCEED STRAIGHT INTO BARCELONA TAXI RANK DROP OFF AND LOAD AND RETURN BACK SAME ROUTE TO BENONI STATION TAXI RANK,
- 7.1.1.1 LAKESIDE TAXI RANK (Lake Side Mall) (Origin), DUNGENI (Daveyton) (Destination) -GPEMMBTA0102(1000P21383T900050992)FROM LAKESIDE MALL TAXI RANK LOAD, TURN LEFT INTO VOORTREKKER STREET, TURN LEFT INTO KEMPSTON STREET, TURN RIGHT INTO WILLSTEAD STREET, TURN LEFT INTO PRINCESS STREET, PROCEED STRAIGHT AND JOIN NEW MODDE ROAD, TURN LEFT INTO DAVEYTON ROAD, PROCEED STRAIGHT INTO HEALD STREET DROP OFF AND LOAD , PROCEED STRAIGHT INTO MATHEWSON STREET DROP OFF AND LOAD, PROCEED STRAIGHT INTO BRITS STREET DROP OFF AND LOAD, U-TURN AT MATHEWSON STREET, TURN LEFT INTO SEHOKO STREET DROP OFF AND LOAD, PROCEED STRAIGHT INTO THONGA STREET DROP OFF AND LOAD, TURN LEFT INTO DUNGENI STREET DROP OFF AND LOAD, U-TURN AT DUNGENI STREET, INTO EISELEN STREET DROP OFF AND LOAD AND RETURN BACK SAME ROUTE TO LAKESIDE TAXI RANK.
- 7.1.1.1 ETWATWA EAST LASVEGAS TAXI RANK (Origin), BENONI TRAFFIC CIRCLE CORNER OF LIVERPOOL, BIRNMINGHAM & READING STREET (Destination) - GPEMMBTA0116(1000P81000XP00050977)FROM ETWATWA EAST LASVEGAS TAXI RANK LOAD,INTO EISELEN STREET,PROCEED STRAIGHT AND TURN RIGHT INTO MADIKIZELA STREET,TURN RIGHT INTO HOLLFONTEIN PROCEED STRAIGHT AND JOIN N12, OFF RAMP INTO SNAKE ROAD TURN RIGHT INTO NEW MODDER ROAD,PROCEED STRAIGHT AND JOIN AMPHILL ROAD DROP OFF AND LOAD, TURN LEFT INTO TOM JONES STREET DROP OFF AND LOAD,TURN RIGHT INTO HAPUR AVENUE DROP OFF AND LOAD, TURN LEFT INTO LIVERPOOL ROAD,TURN RIGHT INTO LURTON ROAD DROP OFF AND LOAD,TURN LEFT INTO BIRMINGHAM ROAD DROP OFF AND LOAD,PROCEED STRAIGHT INTO TRAFFIC CIRCLE AT BIRMINGHAM,LIVERPOOL AND READING DROP OFF AND LOAD AND RETURN BACK SAME ROUTE TO ETWATWA EAST LASVEGAS TAXI RANK.
- 7.1.1.1 DAVEYTON MAIN TAXI RANK (Origin), OAKMORE STATION TAXI RANK (Destination) -GPEMMBTA0118(1000J21000J300050980)FROM DAVEYTON MAIN TAXI RANK LOAD, TURN RIGHT INTO EISELEN STREET, PROCEED STRAIGHT INTO HEALD STREET, TURN RIGHT INTO KINGSWAY ROAD, TURN RIGHT INTO R51, TURN LEFT INTO SPRINGS ROAD, PROCEED STRAIGHT AND TURN RIGHT INTO PRETORIA ROAD, TURN LEFT INTO PUTFONTEIN ROAD, TURN RIGHT INTO R23, TURN RIGHT INTO OLD PRETORIA ROAD, TURN LEFT INTO OAKMOOR STATION TAXI RANK DROP OFF AND LOAD AND RETURN BACK SAME ROUTE TO DAVEYTON MAIN TAXI RANK.
- 7.1.1.1 BARCELONA TAXI RANK & ETWATWA WEST TAXI RANK (Origin), HOSPITAL ROAD TAXI RANK (FARAMEYER) (Destination) - GPEMMBTA0105A1(1000PD1000KP00051275)FROM BARCELONA TAXI RANK LOAD,PROCEED STRAIGHT INTO ETWATWA WEST TAXI RANK LOAD,PROCEED STRAIGHT INTO KOPIE MOTEBANG AVENUE,TURN RIGHT INTO HOLLFONTEIN ROAD,TURN RIGHT INTO N12,OFF RAMP INTO TOM JONES,TURN RIGHT INTO GREAT NORTH ROAD,TURN LEFT INTO MAIN STREET,TURN RIGHT INTO BAYLEY STREET,PROCEED STRAIGHT INTO SOUTHY STREET,PROCEED STRAIGHT INTO KEI ROAD,TURN LEFT INTO HOSPITAL ROAD TAXI RANK DROP OFF AND LOAD AND RETURN BACK SAME ROUTE TO THWATHWA EAST LASVEGAS TAXI RANK.
- 7.1.1.1 ETWATWA EAST LASVEGAS TAXI RANK (Origin), HOSPITAL ROAD TAXI RANK (NORTHMEAD) (Destination) -GPEMMBTA0106(1001JI1000KP00051276)FROM ETWATWA EAST LASVEGAS TAXI RANK LOAD,PROCEED STRAIGHT INTO EISELEN STREET, TURN RIGHT INTO MADIKIZELA STREET,TURN RIGHT INTO HOLLFONTEIN ROAD TURN RIGHT INTO N12,OFF RAMP INTO SNAKE ROAD ,TURN RIGHT INTO PRETORIA ROAD,TURN LEFT

INTO 11TH STREET, TURN RIGHT INTO O'LLERYMEIL STREET DROP- OFF AND LOAD, PROCEED STRAIGHT INTO STOCKROS STREET, DROP OFF AND LOAD, PROCEED STRAIGHT INTO HANNEKOM STREET DROP OFF AND LOAD ALONG THE ROUTE, PROCEED STRAIGHT INTO OAKS STREET DROP OFF AND LOAD ALONG THE ROUTE, PROCEED STRAIGHT INTO GREAT NORTH ROAD DROP OFF ALONG THE ROUTE, PROCEED STRAIGHT INTO HOSPITAL ROAD DROP OFF, PROCEED STRAIGHT INTO WEBB STREET DROP OFF, PROCEED STRAIGHT INTO HOSPITAL ROAD TAXI RANK DROP OFF AND LOAD AND RETURN BACK SAME ROUTE TO ETWATWA EAST LASVEGAS TAXI RANK.

- 7.1.1.1 ETWATWA EAST LASVEGAS TAXI RANK (Origin), HOSPITAL ROAD TAXI RANK (FARAMEYER) (Destination) -GPEMMBTA0105(1001JI1000KP00051274)FROM ETWATWA EAST LASVEGAS TAXI RANK LOAD,PROCEED STRAIGHT EISELEN STREET,TURN RIGHT INTO MADIKIZELA STREET ,PROCEED STRAIGHT AND TURN RIGHT INTO HOLLFONTEIN ROAD,TURN RIGHT INTO N12,OFF RAMP INTO TOM JONES,TURN RIGHT INTO GREAT NORTH ROAD,TURN LEFT INTO MAIN STREET,TURN RIGHT INTO BAYLEY STREET,PROCEED STRAIGHT INTO SOUTH STREET,PROCEED STRAIGHT INTO KEI ROAD,TURN LEFT INTO HOSPITAL ROAD TAXI RANK DROP OFF AND LOAD AND RETURN BACK SAME ROUTE TO THWATHWA EAST LASVEGAS TAXI RANK.
- 7.1.1.1 SEYISO & EISELEN STREET TEMPORARY ALLOCATED TAXI RANK (DAVEYTON) (Origin), BENONI TRAFFIC CIRCLE CORNER OF LIVERPOOL, BIRNMINGHAM & READING STREET (Destination) GPEMMBTA0104(1000P81000XP00051273)FROM SEYISO & EISELEN TEMPORARY ALLOCATED TAXI RANK LOAD, TURN RIGHT INTO MOCKE STREET, TURN RIGHT5 INTO EISELEN STREET, PROCEED STRAIGHT INTO HEALD STREET, PROCEED STRAIGHT INTO DAVEYTON ROAD, TURN RIGHT INTO NEW MODDER ROAD, TURN RIGHT INTO AMPHILL AVENUE DROP OFF AND LOAD ALONG THE ROUTE, PROCEED STRAIGHT INTO KIMBOLTON ROAD DROP OFF ANHD LOAD ALONG THE ROUTE, PROCEED STRAIGHT INTO LUTON ROAD DROP OFF AND LOAD ALONG THE ROUTE, PROCEED STRAIGHT INTO LIVERPOOL ROAD, TURN RIGHT INTO LUTON ROAD DROP OFF AND LOAD ALONG THE ROUTE, PROCEED STRAIGHT AND TURN LEFT INTO BIRMINGHAM ROAD DROP OFF AND LOAD ALONG THE ROUTE, PROCEED STRAIGHT INTO TRAFRIC CIRCLE CORNER OF LIVERPOOL, BIRMINGHSAM AND READING STREET DROP OFF AND LOAD AND RETRUN BACK SAME ROUTE TO SEYISO & EISELEN TEMPORARY ALLOCATED TAXI RANK. ORIGIN & DESTINATION VISA VERSA???????
- 7.1.1.1 LAKESIDE TAXI RANK (Lake Side Mall) (Origin), SEYISO & EISELEN STREET TEMPORARY ALLOCATED TAXI RANK (DAVEYTON) (Destination) - GPEMMBTA0103A5(1000P21000P800051272)FROM TEMPORARY ALLOCATED TAXI RANK NEXT TO LAKESIDE MALL IN BENONI LOAD,TURN RIGHT INTO VOORTREKKER STREET,PROCEED STRAIGHT AND JOIN 7TH STREET,TURN RIGHT INTO 5TH STREET,TURN LEFT INTO 2ND STREET DROP OFF AND LOAD,TURN RIGHT INTO ELEVENTH STREET DROP OFF AND LOAD,TURN LEFT INTO PRETORIA ROAD DROP OFF AND LOAD,TURN RIGHT INTO SPRINGS ROAD R51 DROP OFF AND LOAD,TURN RIGHT INTO CONCOURT STREET/SENTRAST STREET DROP OFF AND LOAD,TURN LEFT INTO TOTIUS STREET DROP OFF AND LOAD,TURN RIGHT AND JOIN SPRINGS ROAD DROP OFFAND LOAD,TURN RIGHT INTO KINGS WAY ROAD DROP OFF AND LOAD,TURN LEFT INTO HEALD STREET, DROP OFF AND LOAD AND PROCEED STRAIGHT INTO VARIOUS ALTERNATIVES,DROP OFF AND LOAD AND RETURN BACK TO LAKESIDE TAXI RANK.
- 7.1.1.2 LAKESIDE TAXI RANK (Lake Side Mall) (Origin), SEYISO & EISELEN STREET TEMPORARY ALLOCATED TAXI RANK (DAVEYTON) (Destination) - GPEMMBTA0103A4(1000P21000P800051271)FROM TEMPORARY ALLOCATED TAXI RANK NEXT TO LAKESIDE MALL LOAD,TURN LEFT INTO VOORTREKKER STREET,TURN LEFT INTO KEMPSTON STREET,TURN RIGHT INTO WILLSTEAD STREET,TURN LEFT INTO PRINCESS STREET,PROCEED STRAIGHT AND JOIN NEW MODDE ROAD,TURN LEFT INTO DAVEYTON ROAD,PROCEED STRAIGHT INTO HEALD STREET DROP OFF AND LOAD,PROCEED STRAIGHT AND JOIN EISELEN STREET,TURN LEFT INTO MOCKE STREET DROP OFF AND LOAD,PROCEED STRAIGHT AND TURN LEFT INTO EISELEN STREET,PROCEED STRAIGHT INTO SEYISO AND EISELEN TEMPORARY ALLOCATED TAXI RANK DROP OFF AND LOAD,AND RETURN BACK SAME ROUTE TO LAKESIDE TAXI RANK.
- 7.1.1.2 LAKESIDE TAXI RANK (Lake Side Mall) (Origin), SEYISO & EISELEN STREET TEMPORARY ALLOCATED TAXI RANK (DAVEYTON) (Destination) - GPEMMBTA0103A3(1000P21000P800051269)FROM TEMPORARY ALLOCATED TAXI RANK NEXT TO LAKESIDE MALL IN BENONI LOAD,TURN LEFT INTO VOORTREKKER STREET,TURN LEFT INTO KEMPSTON STREET,TURN RIGHT INTO WILLSTEAD STREET,TURN LEFT INTO PRINCESS STREET,PROCEED STRAIGHT AND JOIN NEW MODDER ROAD,TURN LEFT INTO DAVEYTON ROAD,PROCEED STRAIGHT INTO HEALD STREET DROP OFF AND LOAD,TURN LEFT INTO NGOMANI STREET DROP OFF AND LOAD,TUN RIGHT INTO SIGALO STREET DROP OFF AND LOAD,TURN RIGHT INTI GJA STREET DROP-OFF AND LOAD,PROCEED STRAIGHT INTO HLAKWANE STREET DROP OFF AND LOAD,PROCEED STRAIGHT INTO HID TURN LEFT INTO TUTON STREET DROP-OFF AND LOAD,PROCEED STRAIGHT INTO EISELEN DROP OFF AND LOAD,PROCEED STRAIGHT INTO SEYISO AND EISELEN STREET TEMPORARY ALLCATED TAXI RANK DROP OFF AND LOAD AND RETURN BACK SAME ROUTE TO LAKESIDE MALL TAXI RANK(BENONI).
- 7.1.1.2 LAKESIDE TAXI RANK (Lake Side Mall) (Origin), SEYISO & EISELEN STREET TEMPORARY ALLOCATED TAXI RANK (DAVEYTON) (Destination) - GPEMMBTA0103A2(1000P21000P800051268)FROM TEMPORARY ALLOCATED TAXI RANK NEXT TO LAKESIDE MALL IN BENONI LOAD,TURN LEFT INTO VOORTREKKER STREET,TURN LEFT INTO KEMPSTON STREET,TURN RIGHT INTO WILLSTEAD STREET,TURN LEFT INTO PRINCESS STREET,PROCEED STRAIGHT AND JOIN NEW MODDER ROAD,TURN LEFT INTO DAVEYTON ROAD,PROCEED STRAIGHT INTO HEALD STREET DROP OFF AND LOAD,PROCEED STRAIGHT INTO MATHEWSON STREET DROP OFF AND LOAD,TURN LEFT INTO PHASWANA STREET DROP OFF AND LOAD,PROCEED STRAIGHT AND TURN RIGHT INTO SEHOKO STREET DROP OFF AND LOAD,PROCEED STRAIGHT INTO THONGA STREET,DROP 585

OFF AND LOAD .PROCEED STRAIGHT INTO RHAMZA STREET DROP OFF AND LOAD.PROCEED STRAIGHT AND TURN RIGHT INTO GUMEDE STREET DROP- OFF AND LOAD, TURN LEFT INTO MOCKE STREET DROP OFF AND LOAD ,TURN LEFT INTO EISELEN STREET DROP-OFF AND LOAD,PROCEED STRAIGHT INTO EISELEN STREET TEMPORARY ALLOCATED TAXI RANK DROP OFF AND LOAD AND RETURN BACK SAME ROUTE TO LAKESIDE MALL TAXI RANK(BENONI).

- 7.1.1.2 LAKESIDE TAXI RANK (Lake Side Mall) (Origin), SEYISO & EISELEN STREET TEMPORARY ALLOCATED TAXI RANK (DAVEYTON) (Destination) - GPEMMBTA0103A1(1000P21000P800051265)FROM TEMPORARY ALLOCATED TAXI RANK NEXT TO LAKESIDE MALL IN BENONI LOAD TURN LEFT INTO VOORTREKKER STREET TURN LEFT INTO KEMPSTON STREET, TURN RIGHT INTO WILLSTEAD STREET, TURN LEFT INTO PRINCESS STREET, PROCEED STRAIGHT AND JOIN NEW MODDER ROAD, TURN LEFT INTO DAVEYTON ROAD, PROCEED STRAIGHT INTO HEALD STREET DROP OFF AND LOAD ,PROCEED STRAIGHT INTO MATHEWSON STREET DROP OFF AND LOAD PROCEED STRAIGHT INTO BRITS STREET DROP OFF AND LOAD U-TURN AT MATHEWSON STREET, TURN LEFT INTO SEHOKO STREET DROP OFF AND LOAD, PROCEED STRAIGHT INTO THONGA STREET DROP OFF AND LOAD, TURN LEFT INTO DUNGENI STREET DROP OFF AND LOAD, U-TURN AT DUNGENI STREET, INTO EISELEN STREET TEMPORARY ALLOCATED TAXI RANK DROP OFF AND LOAD AND RETURN BACK SAME ROUTE TO LAKESIDE TAXI RANK.
- 7.1.1.2 DAVEYTON MAIN TAXI RANK (Origin), APEX-INDUSTRIES TAXI RANK (Destination) -GPEMMBTA0130(1000J11000P500051009)FROM DAVEYTON TAXI RANK LOAD, TURN RIGHT INTO EISELEN STREET, PROCEED STRAIGHT INTO HEALD STREET, PROCEED STRAIGHT INTO DAVEYTON ROAD, TURN LEFT INTO MAIN REEF ROAD TURN RIGHT INTO APEX ROAD DROP OFF AND LOAD TURN LEFT INTO DE TROIT ROAD, TURN RIGHT INTO APEX STREET, IN APEX INDUSTRIES DROP OFF AND LOAD AND RETURN BACK SAME ROUTE TO DAVEYTON TAXI RANK.
- 7.1.1.2 BENONI STATION TAXI RANK (Origin), OAKMORE STATION TAXI RANK (Destination) -GPEMMBTA0129(1000P81000OS00051007)FROM BENONI STATION TAXI RANK LOAD, TURN LEFT INTO LURTON ROAD TURN LEFT INTO LIVERPOOL ROAD. TURN RIGHT INTO HARPUR AVENUE TURN LEFT INTO BUNYAN STREET, PROCEED STRAIGHT INTO GREAT NORTH ROAD, TURN RIGHT INTO HIGH ROAD, PROCEED STRAIGHT INTO R23, TURN RIGHT INTO WORTHS STREET, TURN LEFT INTO OAKMORE STATION TAXI RANK DROP OFF AND LOAD AND RETURN BACK SAME ROUTE TO BENONI STATION TAXI RANK.
- 7.1.1.2 BENONI STATION TAXI RANK (Origin), KEMPTON PARK STATION TAXI RANK (Destination) -GPEMMBTA0128(1000J41000P800051006)FROM BENONI STATION TAXI RANK LOAD, TURN LEFT INTO LURTON ROAD, TURN LEFT INTO LIVERPOOL ROAD, TURN RIGHT INTO HAPUR AVENUE, TURN LEFT INTO BUNYAN STREET ,PROCEED STRAIGHT INTO GREAT NORTH ROAD, POMONA M32, TURN LEFT INTO ALBERTROSS ROAD, TURN RIGHT INTO LANGHOVEN STREET, TURN LEFT INTO CENTRAL AVENUE, TURN LEFT INTO PRETORIA ROAD, TURN RIGHT INTO KEPMTON PARK STATION TAXI RANK DROP OFF AND LOAD AND RETURN BACK SAME ROUTE TO BENONI STATION TAXI RANK.
- 7.1.1.2 LAS VEGAS TAXI RANK (ETWATWA) (Origin), ATLASVILLE TAXI RANK (Destination) -GPEMMBTA0126(1000PE1205LI00051004)FROM LASVEGAS TAXI RANK(ETWATWA) LOAD, TURN LEFT INTO EISELEN STREET, TURN RIGHT INTO MADIKIZELA STREET, TURN RIGHT INTO HOLLFONTEIN ROAD, TURN RIGHT INTO N12, OFF RAMP AND TURN RIGHT INTO ATLAS ROAD DROP OFF AND LOAD, TURN RIGHT INTO FINCH ROAD, TURN LEFT INTO FINCH ROAD DROP OFF AND LOAD AND RETURN BACK SAME ROUTE TO ETWATWA TAXI RANK (ETWATWA).
- 7.1.1.2 BENONI STATION TAXI RANK (Origin), BARCELONA TAXI RANK (Destination) -GPEMMBTA0127(1000P81000PM10051005)FROM BENONI STATION TAXI RANK LOAD TURN LEFT INTO LURTON ROAD, TURN LEFT INTO LIVERPOOL ROAD, TURN RIGHT INTO HAPUR AVENUE, TURN LEFT INTO BUNYAN STREET, TURN RIGHT INTO N12, OFF-RAMP AND TURN LEFT INTO PUTFONTEIN ROAD DROP OFF AND LOAD, TURN LEFT INTO R51 DROP OFF AND LOAD, PROCEED STRAIGHT INTO DURANT ROAD DROP OFF AND LOAD, PROCEED STRAIGHT INTO MORGAN TEBATABA ROAD DROP OFF AND LOAD, PROCEED STRAIGHT INTO BARCELONA TAXI RANK DROP OFF AND LOAD AND RETURN BACK SAME ROUTE TO BENONI STATION TAXI RANK,
- 7.1.1.2 LAS VEGAS TAXI RANK (ETWATWA) (Origin), SPRINGS STATION MAIN TAXI RANK (Destination) -GPEMMBTA0124(1000PE1000OS00051000)FROM LASVEGAS TAXI RANK (ETHWATHWA) LOAD, TURN LEFT INTO EISELEN STREET, TURN RIGHT INTO R555, PROCEED STRAIGHT INTO PANSY STREET, PROCEED STRAIGHT INTO MAIN WELGEDACHT DROP OFF AND LOAD TURN LEFT INTO R29 SPRINGS ROAD DROP OFF AND LOAD, TURN RIGHT INTO SECOND STREET DROP OFF AND LOAD, PROCEED STRAIGHT INTO SPRINGS STATION TAXI RANK DROP OFF AND LOAD AND RETURN BACK SAME ROUTE TO LASVEGAS TAXI RANK(ETHWATHWA) .
- 7.1.1.3 DAVEYTON CENTRAL TAXI RANK (Origin), ATLASVILLE TAXI RANK (Destination) -GPEMMBTA0125(1000P81205LI00051002)FROM DAVEYTON CENTRAL TAXI RANK LOAD PROCEED STRAIGHT INTO TURTON STREET, PROCEED STRAIGHT AND JOIN LURRIE ROAD, TURN LEFT INTO KERK STREET, TURN LEFT INTO R51 PAUL KRUGER ROAD, DROP OFF AND LOAD, TURN RIGHT INTO BEDFONTEIN ROAD DROP OFF AND LOAD TURN RIGHT INTO N12 OFF RAMP AND TURN RIGHT INTO ATLAS ROAD DROP OFF AND LOAD

ALONG THE ROUTE, TURN RIGHT INTO FINCH ROAD, TURN LEFT INTO ATLAS TAXI RANK DROP OFF AND LOAD AND RETURN BACK SAME ROUTE TO DAVEYTON CENTRAL TAXI RANK.

- 7.1.1.3 BENONI STATION TAXI RANK (Origin), OAKMOOR A (OAKMOOR STATION) (Destination) -GPEMMBTA0121(1000P11000J000050997)FROM BENONI STATION TAXI RANK LOAD, TURN LEFT INTO LURTON ROAD, TURN LEFT INTO LIVERPOOL ROAD, TURN RIGHT INTO HARPUR AVENUE, TURN LEFT INTO BUNYAN STREET, PROCEED STRAIGHT INTO GREAT NORTH ROAD, TURN RIGHT INTO HIGH ROAD, PROCEED STRAIGHT INTO R23, TURN RIGHT INTO WORTHS STREET, TURN LEFT INTO OAKMORE STATION TAXI RANK DROP OFF AND LOAD AND RETURN BACK SAME ROUTE TO BENONI STATION TAXI RANK.
- 7.1.1.3 DUNSWART STATION TAXI RANK (Origin), ATLAS TAXI RANK (Destination) -GPEMMBTA0123(1000P81000J400050998)FROM DUNSWART STATION TAXI RANK LOAD, TURN LEFT INTO COMMISIONER STREET, TURN RIGHT INTO MAIN REEF ROAD, TURN LEFT INTO EDWARD STREET DROP OFF AND LOAD, TURN RIGHT INTO SUNNYSIDE STREET DROP OFF AND LOAD, TURN RIGHT INTO LAKEFIELD ROAD DROP OFF AND LOAD, PROCEED STRAIGHT INTO MAIN REEF ROAD DROP OFF AND LOAD , TURN LEFT INTO FUELED STREET DROP OFF AND LOAD, PROCEED STRAIGHT INTO MERCURY STREET DROP OFF AND LOAD, PROCEED STRAIGHT INTO ATLAS TAXI RANK DROP OFF AND LOAD AND RETURN BACK SAME ROUTE TO DUNSWART STATION TAXI RANK.
- 7.1.1.3 LAS VEGAS TAXI RANK (ETWATWA) (Origin), ATLAS TAXI RANK (Destination) -GPEMMBTA0135(1000PE1205LI00051298)FROM LASVEGAS TAXI RANK(ETWATWA) LOAD, TURN LEFT INTO EISELEN STREET, TURN RIGHT INTO MADIKIZELA STREET, TURN RIGHT INTO HOLLFONTEIN ROAD, TURN RIGHT INTO N12, OFF RAMP AND TURN RIGHT INTO ATLAS ROAD DROP OFF AND LOAD, TURN RIGHT INTO FINCH ROAD, TURN LEFT INTO FINCH ROADAT ATLAS TAXI RANK DROP OFF AND LOAD AND RETURN BACK SAME ROUTE TO LASVEGAS TAXI RANK(ETWATWA).
- 7.1.1.3 DAVEYTON MAIN TAXI RANK (Origin), MAMELODI DENNEBOOM TAXI RANK (Destination) -GPEMMBTA0136(1000P81000PM10051299)FROM DAVEYTON MAIN TAXI RANK LOAD, TURN LEFT INTO EISELEN STREET, TURN LEFT INTO TURTON STREET PROCEED STRAIGHT AND JOIN LURRIE ROAD, TURN RIGHT INTO KERK STREET, TURN LEFT INTO GELDENHUIS ROAD, TURN RIGHT INTO R25 BAPSFONTEIN ROAD, TURN LEFT INTO WAPADRAND LYNWOOD ROAD, PROCEED STRAIGHT INTO SIMON VERMOOD ROAD, TURN RIGHT INTO WATLOO ROAD TURN RIGHT INTO TSAMAYA ROAD, TURN RIGHT INTO MAMELODI DENNEBOOM TAXI RANK DROP 0FF AND LOAD AND RETURN BACK SAME TO DAVEYTON MAIN TAXI RANK.
- 7.1.1.3 ETWATWA WEST TAXI RANK (Origin), BENONI TRAFFIC CIRCLE CORNER OF LIVERPOOL, BIRNMINGHAM & READING STREET (Destination) GPEMMBTA0116A1(1001JI1000XP00051288)FROM BARCELONA TAXI RANK LOAD,PROCEED STRAIGHT INTO ETWATWA WEST TAXI RANK LOAD,PROCEED STRAIGHT INTO KOPIE MOTEBANG AVENUE,TURN RIGHT INTO HOLLFONTEIN ROAD,TURN RIGHT INTO N12,OFF RAMP INTO TOM JONES,TURN RIGHT INTO HARPUR STREET DROP OFF AND LOAD,TURN LEFT INTO LIVERPOOL STREET DROP OFF AND LOAD ,TURN LEFT INTO BIRMINGHAM ROAD DROP OFF AND LOAD,PROCEED STRAIGHT INTO BIRMINGHAM ROAD DROP OFF AND LOAD,PROCEED STRAIGHT INTO TRAFFIC CIRCLE AT BIRMINGHAM,LIVERPOOL AND READING STREET DROP OFF AND LOAD AND RETURN BACK SAME ROUTE TO ETWATWA WEST TAXI RANK.
- 7.1.1.3 ETWATWA WEST TAXI RANK (Origin), BENONI TRAFFIC CIRCLE CORNER OF LIVERPOOL, BIRNMINGHAM & READING STREET (Destination) GPEMMBTA0116A2(1001JI1000XP00051289)FROM BARCELONA TAXI RANK LOAD,PROCEED STRAIGHT INTO ETWATWA WEST TAXI RANK LOAD,PROCEED STRAIGHT INTO KOPIE MOTEBANG AVENUE,TURN RIGHT INTO HOLLFONTEIN ROAD,TURN RIGHT INTO N12,OFF RAMP INTO SNAKE ROAD,TURN RIGHT INTO NEW MODDER ROAD,PROCEED STRAIGHT AND JOIN AMPHILL ROAD DROP OFF AND LOAD, TURN LEFT INTO KIMBOLTON ROAD DROP OFF AND LOAD,PROCEED STRAIGHT AND JOIN LIVERPOOL ROAD,TURN RIGHT INTO LURTON ROAD DROP OFF AND LOAD,TURN LEFT INTO BIRMINGHAM ROAD DROP OFF AND LOAD,PROCEED STRAIGHT INTO BIRMINGHAM ROAD DROP OFF AND LOAD,ROCEED STRAIGHT INTO TRAFFIC CIRCLE AT BIRMINGHAM,LIVERPOOL AND READING STREET DROP OFF AND LOAD AND RETURN BACK SAME ROUTE TO ETWATWA WEST TAXI RANK.
- 7.1.1.3 LAKESIDE TAXI RANK (Lake Side Mall) (Origin), FOURWAY STOP BP GARAGE TEMPORARY ALLOCATED TAXI RANK (BAPSFONTEIN) (Destination) - GPEMMBTA0110(1000P21000P800051282)FROM BENONI LAKESIDE TAXI RANK LOAD, TURN RIGHT INTO VOORTREKKER STREET, PROCEED AND JOIN SEVENTH STREET, TURN RIGHT INTO FIFTH STREET, TURN LEFT INTO PRETORIA ROAD, PROCEED STRAIGHT INTO BAPSFONTEIN FOURWAY STOP BP GARAGE TEMPORARY ALLOCATED TAXI RANK DROP OFF AND LOAD AND RETURN BACK SAME ROUTE TO BENONI LAKESIDE TAXI RANK.
- 7.1.1.3 LAKESIDE TAXI RANK (Lake Side Mall) (Origin), NORTHMEAD TAXI RANK (Destination) -GPEMMBTA0109(1000P21000J400051281)FROM BENONI LAKESIDE TAXI RANK LOAD, PROCEED STRAIGHT INTO KEMPSTON STREET,TURN RIGHT INTO VOORTREKKER STREET, PROCEED STRAIGHT AND JOIN SEVENTH STREET,TURN RIGHT INTO WEBB STREET,PROCEED STRAIGHT AND JOIN HANNEKOM STREET,TURN LEFT INTO OAK STREET,PROCEED STRAIGHT AND JOIN BENONI ROAD,TURN RIGHT INTO QUEENSBERRY STREET DROP OFF AND LOAD,TURN LEFT AND TURN RIGHT INTO HIGH ROAD ,PROCEED STRAIGHT INTO GREAT NORTH ROAD DROP OFF AND LOAD,TURN RIGHT INTO BAILEY STREET DROP OFF 587

AND LOAD, PROCEED STRAIGHT INTO STOCKROSS STREET, PROCEED STRAIGHT INTO SOUTHY STREET DROP OFF AND LOAD, PROCEED STRAIGHT INTO MAIN ROAD, PROCEED STRAIGHT INTO NORTHMEAD TAXI RANK DROP OFF AND LOAD AND RETURN BACK SAME ROUTE BACK TO BENONI LAKESIDE TAXI RANK.

- 7.1.1.3 DAVEYTON CENTRAL TAXI RANK (Origin), FARAMEYER HOSPITAL ROAD TAXI RANK (Destination) -GPEMMBTA0108(1000P81000KP00051280)FROM DAVEYTON CENTRAL TAXI RANK LOAD, PROCEED STRAIGHT INTO TURTON STREET, PROCEED STRAIGHT AND JOIN LURRIE ROAD, TURN LEFT INTO KERK STREET, PROCEED STRAIGHT INTO KINGSWAY ROAD, TURN RIGHT INTO PUTFONTEIN, PROCEED STRAIGHT INTO N12, TURN LEFT INTO TOM JONES STREET, TURN RIGHT INTO GREAT NORTH ROAD, TURN LEFT INTO MAIN ROAD, TURN RIGHT INTO BAILEY ROAD, PROCEED STRAIGHT AND JOIN MERCURY STREET, TURN RIGHT INTO SOUTHY STREET, PROCEED STRAIGHT INTO KEI STREET, PROCEED STRAIGHT INTO HOSPITAL ROAD TURN LEFT INTO HOSPITAL TAXI RANK DROP OFF AND LOAD AND RETURN BACK SAME ROUTE TO DAVEYTON CENTRAL TAXI RANK.
- 7.1.1.4 ETWATWA EAST LASVEGAS TAXI RANK (Origin), DUNSWART STATION TAXI RANK (Destination) -GPEMMBTA0107(1001JI1000J200051278)FROM ETWATWA EAST LASVEGAS TAXI RANK LOAD,PROCEED STRAIGHT INTO EISELEN STREET,TURN RIGHT INTO MADIKIZELA STREET,PROCEED STRAIGHT AND TURN RIGHT INTO HOLLFONTEIN ROAD,TURN RIGHT INTO N12,OFF RAMP INTO ATLAS ROAD,TURN RIGHT INTO COMMISIONER STREET,PROCEED STRAIGHT INTO DUNSWARD STATION TAXI RANK DROP OFF AND LOAD AND RETURN BACK SAME ROUTE TO THWATHWA EAST LASVEGAS TAXI RANK.
- 7.1.1.4 ETWATWA WEST TAXI RANK (Origin), DUNSWART STATION TAXI RANK (Destination) -GPEMMBTA0107A1(1001JI1000J300051279)FROM BARCELONA TAXI RANK LOAD,PROCEED STRAIGHT INTO TWATWA WEST TAXI RANK LOAD,PROCEED STRAIGHT INTO KOPIE MOTEBANG AVENUE,TURN RIGHT INTO HOLLFONTEIN ROAD,TURN RIGHT INTO N12,OFF RAMP INTO ATLAS ROAD, TURN RIGHT INTO COMMISIONER STREET,PROCEED STRAIGHT INTO DUNSWARD STATION TAXI RANK DROP OFF AND LOAD AND RETURN BACK SAME ROUTE TO TWATWA WEST TAXI RANK.
- 7.1.1.4 ETWATWA WEST TAXI RANK (Origin), HOSPITAL ROAD TAXI RANK (NORTHMEAD) (Destination) -GPEMMBTA0106A1(1001JI1000KP00051277)FROM BARCELONA TAXI RANK LOAD,PROCEED STRAIGHT INTO ETWATWA WEST TAXI RANK LOAD,PROCEED STRAIGHT INTO KOPIE MOTEBANG AVENUE,TURN RIGHT INTO HOLLFONTEIN ROAD,TURN RIGHT INTO N12,OFF RAMP INTO SNAKE ROAD,TURN RIGHT INTO PRETORIA ROAD,TURN LEFT INTO 11TH STREET,TURN RIGHT INTO O'LLERYMEIL STREET DROP- OFF AND LOAD,PROCEED STRAIGHT INTO STOCKROS STREET,DROP OFF AND LOAD,PROCEED STRAIGHT INTO HANNEKOM STREET DROP OFF AND LOAD ALONG THE ROUTE,PROCEED STRAIGHT INTO OAKS STREET DROP OFF AND LOAD ALONG THE ROUTE,PROCEED STRAIGHT INTO OAKS STREET ALONG THE ROUTE,PROCEED STRAIGHT INTO HOSPITAL ROAD DROP OFF,PROCEED STRAIGHT INTO WEBB STREET DROP OFF,PROCEED STRAIGHT INTO HOSPITAL ROAD TAXI RANK DROP OFF AND LOAD AND RETURN BACK SAME ROUTE TO ETWATWA WEST TAXI RANK.
- 7.1.1.4 DAVEYTON CENTRAL TAXI RANK (Origin), ETWATWA EAST LASVEGAS TAXI RANK (Destination) -GPEMMBTA0158(1000P61001JI00051307)FROM DAVEYTON MAIN TAXI RANK LOAD, TURN LEFT INTO EISELEN STREET,TURN RIGHT INTO EISELEN STREET,TURN LEFT INTO KOPPIE MOTIBANG STREET DROP OFF AND LOAD,PROCEED STRAIGHT INTO LONDON CITY STREET DROP OFF AND LOAD,TURN LEFT INTO NGUNGUNYANE STREET DROP OFF AND LOD,TURN RIGHT ITO EMPILWENI STREET DROP OFF AND LOAD,PROCEED STRAIGHT INTO STATION STREET DROP OFF AND LOAD,TURN LEFT INTO BROP OFF AND LOAD,TURN LEFT INTO CHRIS HANI DRIVE DROP OFF AND LOAD, TURN RIGHT INTO MADIKIZELA ROAD DROP OFF AND LOAD,TURN RIGHT INTO GUINEA FOUL STREET DROP OFF AND LOAD,PROCEED STRAIGHT INTO MAIN STREET DROP OFF AND LOAD,TURN LEFT INTO EISELEN STREET DROP OFF AND LOAD TURN RIGHT INTO MAIN STREET DROP OFF AND LOAD,TURN LEFT INTO EISELEN STREET DROP OFF AND LOAD TURN RIGHT INTO ETWATWA EAST (LASVEGAS) TAXI RANK DROP OFF AND LOAD AND RETURN BACK SAME ROUTE TO DAVEYTON MAIN TAXI RANK.
- 7.1.1.4 DAVEYTON MAIN TAXI RANK (Origin), PRETORIA LONG DISTANCE TAX RANK (Destination) -GPEMMBTA0156(1000P81001FJ10051306)FROM DAVEYTON TAXI RANK LOAD,PROCEED STRAIGHT INTO EISELEN STREET,TURN LEFT INTO TURTON STREET,PROCEED STRAIGHT INTO LURRIE ROAD,TURN RIGHT INTO KERK STREET,TURN LEFT INTO GELDENHUIS STREET R32,PROCEED STRAIGHT INTO BIRCH ROAD,PROCEED STRAIGHT AND JOIN ELMA ROAD,PROCEED STRAIGHT AND JOIN THIRD STREET,TURN RIGHT INTO R23,TURN RIGHT INTO R21,PROCEED STRAIGHT INTO MANDELA DRIVE,TURN LEFT INTO BOSMAN STREET,PROCEED STRAIGHT INTO PRETORIA LONG DISTANCE TAXI RANK DROP OFF AND LOAD,AND RETURN BACK SAME ROUTE TO DAVEYTON TAXI RANK.
- 7.1.1.4 MAHAMBA TAXI RANK (Origin), KINGSWAY TAXI RANK (Destination) -GPEMMBTA0154(1000BX1000P500051304)FROM APEX INDUSTRIAL TEMPORARY ALLOCATED TAXI RANK LOAD, PROCEED STRAIGHT INTO APEX STREET, TURN RIGHT INTO DE TROIT ROAD, PROCEED STRAIGHT INTO APEX ROAD, TURN LEFT INTO MAIN REEF ROAD, TURN RIGHT INTO R29, TURN LEFT INTO R51 DROP OFF AND LOAD, TURN LEFT INTO KINGSWAY TAXI RANK DROP OFF AND LOAD AND RETURN BACK SAME ROUTE TO APEX INDUSTRIAL TEMPORARY ALLOCATED TAXI RANK.,

- 7.1.1.4 BARCELONA TAXI RANK (Origin), RYNFIELD TEMPORARY ALLOCATED TAXI RANK (Destination) -GPEMMBTA0155(1000PD1203E900051305)FROM BARCELONA TAXI RANK LOAD, PROCEED STRAIGHT INTO MORGAN MTEBATEBA ROAD, PROCEED STRAIGHT INTO DURANT ROAD, PROCEED STRAIGHT INTO SPRINGS ROAD DROP OFF AND LOAD, TURN LEFT INTO PRETORIA ROAD DROP OFF AND LOAD, PROCEED STRAIGHT INTO HASSIE PARK IN RYNFIELD DROP OFF AND LOAD AND RETURN BACK SAME ROUTE TO BARCELONA TAXI RANK.
- 7.1.1.4 DUNSWART STATION TAXI RANK (Origin), KINGSWAY TAXI RANK (Destination) -GPEMMBTA0151(1000J31000P500051302)FROM DUNSWART STATION TAXI RANK LOAD, TURN LEFT INTO LINCOLN STREET TURN RIGHT INTO BENLEY STREET TURN LEFT INTO READING ROAD TURN LEFT INTO LANCASTER STREET, TURN LEFT INTO R23, TURN RIGHT INTO MAIN REEF ROAD, TURN LEFT INTO R29, TURN LEFT INTO R51, DROP OFF AND LOAD, TURN LEFT INTO KINGSWAY TAXI RANK DROP OFF LOAD AND RETURN BACK SAME ROUTE TO DUNSWART STATION TAXI RANK.
- 7.1.1.4 ACTONVILLE CIRCLE TAXI RANK (Origin), KINGSWAY TAXI RANK (Destination) -GPEMMBTA0153(1000BW1000P500051303)FROM ACTONVILLE CIRCLE TAXI RANK LOAD.PROCEED STRAIGHT INTO READING ROAD, TURN LEFT INTO LANCASTER ROAD, TURN LEFT INTO R23, TURN RTGHT INTO MAIN REEF ROAD, TURN LOEFT INTO R29, TURN LEFT INTO R51, DROP OFF AND LOAD, TURN LEFT INTO KINGSWAY TAXI RANK DROP OFF AND LOAD AND RETURN BACK SAME ROUTE TO ACTONVILLE CIRCLE TAXI RANK.
- 7.1.1.4 NORTHMEAD MALL TAXI RANK (Origin), DAVEYTON MAIN TAXI RANK (Destination) -GPEMMBTA0139(1000J41000P800051300)FROM NORTHMEAD MALL TAXI RANK LOAD, PROCEED STRAIGHT INTO SECOND STREET, TURN LEFT INTO FIFTH STREET, TURN RIGHT INTO SNAKE ROAD, TURN LEFT INTO N12, OFF-RAMP AND TURN LEFT INTO R51 PAUL KRUGER ROAD, TURN RIGHT INTO KINGSWAY ROAD, TURN LEFT INTO HEALD ROAD DROP OFF AND LOAD, TURN LEFT INTO PASWANE STREET DROP OFF AND LOAD, TURN LEFT INTO NGOMANE STREET DROP OFF AND LOAD, TURN RIGHT INTO SEHOKO STREET DROP OFF AND LOAD, PROCEED STRAIGHT INTO SIGALO STREET DROP OFF AND LOAD ALONG THE ROUTE, PROCEED STRAIGHT INTO TONGA STREET DROP OFF ALONG THE ROUTE , PROCEED STRAIGHT INTO RAMZA STREET DROP OFF AND LOAD ALONG THE ROUTE, PROCEED STRAIGHT INTO DUNGENI STREET DROP OFF AND LOAD ALONG THE ROUTE, TURN RIGHT INTO GUMEDE STREETDROP OFF AND LOAD ALONG THE ROUTE, PROCEED STRAIGHT INTO TURTON STREET DROP OFF AND LOAD, PROCEED STRAIGHT INTO MOCKE STREET DROP OFF AND LOAD ALONG THE ROUTE, PROCEED STRAIGHT INTO EISELEN STREET DROP OFF AND LOAD, TURN RIGHT INTO SEYISO STREET DROP OFF AND LOAD, TURN RIGHT INTO MOLOKO STREET DROP OFF AND LOAD, TURN RIGHT INTO INAMA STREET DROP OFF AND LOAD, TURN LEFT INTO EISELEN STREET DROP OFF AND LOAD ALONG THE ROUTE. PROCEED STRAIGHT INTO DAVEYTON MAIN TAXI RANK DROP OFF AND LOAD AND RETURN BACK SAME ROUTE TO NORTHMEAD MALL TAXI RANK.
- 7.1.1.5 DAVEYTON MAIN TAXI RANK (Origin), SPRINGS STATION MAIN TAXI RANK (Destination) -GPEMMBTA0142(1000P81000OS00051301)FROM DAVEYTON STATION TAXI RANK LOAD, TURN RIGHT INTO EISELEN STREET, PROCEED STRAIGHT INTO HEALD ROAD, TURN RIGHT INTO KINGSWAY ROAD, TURN LEFT INTO R51 PAUL KRUGER ROAD, TURN LEFT INTO FOURTH AVENUE DROP OFF AND LOAD, TURN RIGHT INTO FIRST AVENUE DROP OFF AND LOAD, TURN LEFT INTO FIRST STREET DROP OFF AND LOAD, PROCEED STRAIGHT INTO SPRINGS STATION TAXI RANK DROP OFF AND LOAD AND RETURN BACK SAME ROUTE TO DAVEYTON MAIN TAXI RANK.
- 7.1.1.5 Benoni Taxi Rank (Origin), Leporogong(Lebowakgomo) (Lepelle-Nkumpi Rural) (Destination) -GPEMM(BTALD)0138B(1000XP520ALB10198777)FROM BENONI STATION TAXI RANK LOAD, ITURN LEFT INTO LUTON ROAD TURN LEFT INTO LIVERPOOL ROAD, TURN RIGHT INTO HAPUR AVENUE, TURN LEFT INTO BUNYAN STREET, PROCEED STRAIGHT AND JOIN GREAT NORTH, TURN RIGHT INTO HIGH ROAD, TURN RIGHT INTO R21, OFF-RAMP AND TURN RIGHT INTO N1, OFF-RAMP AND TURN RIGHT INTO SETTLERS, PROCEED STRAIGHT AND PASS ROADTAN, ZEBEDIELA, GROOTHOEK, TURN RIGHT TO LEBOWA-KGOMO, HABAKUK CHIKOANE TAXI RANK DROP OFF AND LOAD AND RETURN BACK SAME ROUTE TO BENONI STATION TAXI RANK.
- 7.1.1.5 BENONI STATION TAXI RANK (Origin), Polokwane Indian Centre Taxi rank (Destination) -GPEMM(BTA-LD)0137(1000P150023G10198710)BENONI STATION TAXI RANK TO PÓLOKWANE TAXI RANK FROM BENONI STATION TAXI RANK LOAD, TURN RIGHT INTO LUTON ROAD, TURN LEFT INTO LIVERPOOL STREET, TURN RIGHT INTO HARPUR STREET, TURN LEFT INTO BUNYAN STREET, PROCEED STRAIGHT AND JOIN GREAT NORTH TURN RIGHT INTO HIGH ROAD PROCEED STRAIGHT AND JOIN R23 TURN RIGHT INTO R21, OFF RAMP INTO NI NORTH, TURN LEFT INTO R101, PROCEED STRAIGHT AND PASS NABOOMSPRUIT, POTGIETERRUS, PROCEED STRAIGHT WITH R101, PROCEED STRAIGHT INTO POLOKWANE TOWNLANDS, TURN RIGHT INTO POLOKWANE TAXI RANK DROP OFF AND LOAD AND RETURN BACK SAME ROUTE TO BENONI STATION TAXI RANK.
- 7.1.1.5 BENONI STATION TAXI RANK (Origin), Groblersdal (Groblersdal) (Destination) -GPEMM(BTALD)0169(1000P15201NM10198865)FROM BENONI STATION TAXI RANK LOAD, TURN LEFT INTO LUTON ROAD, TURN LEFT INTO LIVERPOOL ROAD, TURN RIGHT INTO HARPUR AVENUE, TURN RIGHT INTO

VOORTREKKER STREET, TURN LEFT INTO R23, PROCEED STRAIGHT AND JOIN SNAKE ROAD, PROCEED STRAIGHT AND JOIN PRETORIA ROAD R25 (BAPSFONTEIN), PROCEED STRAIGHT AND PASS BRONKHORSPRUIT, PAS VERENA, PROCEED STRAIGHT AND PAASS DENNILTON . TURNRIGHTITNO R25, PROCEED STRAIGHT AND JOIN VAN RIEBEECK STREET, TURN RIGHT INTO VOORTREKKER STREET, TURN LEFT INTO KLIP STREET INTO GROBLERSDAL TAXI RANK DROP OFF AND LOAD AND RETURN BACK SAME ROUTE TO BENONI STATION TAXI RANK.

- 7.1.1.5 DUNSWART STATION TAXI RANK (Origin), SIYABUSWA TAXI RANK (Destination) -GPEMM(BTALD)0166(1001JS10024O10198864)FROM DUNSWART STATION TAXI RANK LOAD, TURN LEFT COMMISSIONER STREET, TURN RIGHT INTO MAIN REEF ROAD PROCEED STRAIGHT AND JOIN PRINCESS AVENUE, PROCEED STRAIGHT AND JOIN NEW MODDER ROAD,TURN LEFT INTO SNAKE ROAD,PROCEED STRAIGHT AND JOIN PRETORIA ROAD, PROCEED STRAIGHT AND JOIN BAPSFONTAIN R25, TURN LEFT INTO EKANDUSTRIA R568,PROCEED STRAIGHT AND PASS KWA-MHLANGA, PROCEED STRAIGHT AND PASS VAALBANK TURN RIGHT INTO MAPHOHLA INTO SIYABUSWA TAXI RANK DROP OFF AND LOAD AND RETURN BACK SAME ROUTE TO DUNSWART STATION TAXI RANK.
- 7.1.1.5 BENONI STATION TAXI RANK (Origin), Piet Retief (Piet Retief) (Destination) -GPEMM(BTALD)0141(1000P18201I410198861)FROM BENONI STATION TAXI RANK LOAD, TURN LEFT INTO LUTON ROAD, TURN RIGHT INTO LIVERPOOL ROAD, TURN LEFT INTO LANCASTER ROAD,TURN LEFT INTO R23,TURN RIGHT INTO MAIN REEF ROAD, TURN RIGHT INTO R51,TURN LEFT INTO FOURTH STREET,TURN LEFT INTO R29,ERMELO ROAD,PROCEED STRAIGHT AND PASS BETHAL N17,PROCEED STRAIGHT INTO ERMELLO R29,PROCEED STRAIGHT AND TURN RIGHT INTO PIET RETIEF, TURN RIGHT INTO VOORTREKKER STREET INTO PIET RETIEF TAXI RANK DROP OFF AND LOAD AND RETURN BACK SAME ROUTE TO BENONI STATION TAXI RANK.
- 7.1.1.5 DUNSWART STATION TAXI RANK (Origin), Dennilton (Greater Groblersdal Rural) (Destination) -GPEMM(BTALD)0145(1001JS5200UX10198863)FROM DUNSWART STATION TAXI RANK LOAD, TURN LEFT INTO COMMISIONER STREET,TURN RIGHT INTO MAIN REEF,PROCEED STRAIGHT INTO PRINCESS, PROCEED STRAIGHT AND JOIN NEW MODDER ROAD,TURN LEFT INTO SNAKE ROAD,INTO PRETORIA ROAD, PROCEED STRAIGHT INTO R25 (BAPSFONTEIN),PROCEED STRAIGHT AND PASS BRONKHORSTPRUIT,PROCEED STRAIGHT AND PASS VERENA DROP OFF ALONG THE ROUTE,PROCEED STRAIGHT INTO DENNILTON, TURN RIGHT INTO DENNILTON TAXI RANK DROP OFF AND LOAD AND RETURN SAME ROUTE TO DUNSWART STATION AXI RANK.
- 7.1.1.5 BENONI STATION TAXI RANK (Origin), Jane Furse Taxi rank(Ngwaritsi) (Destination) -GPEMM(BTALD)0143(1000P15000ZM10198782)FROM BENONI STATION RAXI RANK LOAD TURN LEFT INOT LUTON ROAD TURN RIGHT INTO LIVERPOOL ROAD TURN LEFT IOHARPUR STREET TURN RIGHT INO VOORTREEKEER TURN LEFT IO SNAKE ROAD PROCEED STRAIGHT ADNJOIN PRETORIA ROAD PROCEED STRAIGHT INO BAPSFONTEIN R25 PROCEED STRAIGHT INTO BRONKHORSTSPRUIT PROCEES INO DENNILTON PROCEED STRAIGHT INO GROBLESDAL PROCEED INTO STRAIGHT INO MOTETEMA PROCEED STRAIGHT INO TEFELKOP PROCEED STRAIGHT INTO MOSTERLOOS PROCEED STRAIGHT INO VLEISBOOM (MALAITA) PROCEED STRAIGHT INO NEBO PROCEED STRAIGHT INO GLENCOWIE PROCEED STRAIGHT INTO JANE FURSE TAXI RANK DROP OFF AND LOAD AND RETURN BACK SME ROUTE TO BENONI STATION TAXI RANK. KRUGER ROAD R51 TURN LEFT INTO N12 WITBANK PROCEED STRAIGHT AND JOIN N4 TURN LEFT INTO R40 WHIT RIVER DROP OFF ALONG THE ROUTE PROCEED STRAIGHT WITH R40 TO HAZYVIEW DROP OFF PROCEED STRAIGHT INO PAULIAN DROP OFF PROCEED STRAIGHT WITH R40 TO RETURN BACK SAME ROUTE TO DAVEYTON CBD TAXI RANK.
- 7.1.1.5 Daveyton Central (Daveyton Central) (Origin), Burgersfort Taxi Rank (Destination) -GPEMM(BTALD)0147(1000P85000ZA10198850)FROM DAVEYTON CBD TAXI RANK LOAD ,TURN RIGHT INTO EISELEN STREET,PROCEED STRAIGHT AND JOIN HEALD STREET, TURN RIGHT INTO KINGSWAY STREET, TURN LEFT INTO PAUL KRUGER ROAD R51, TURN LEFT INTO N12 WITBANK, PROCEED STRAIGHT AND JOIN N4,PROCEED STRAIGHT AND PASS TOLL GATE,TURN LEFT INTO VAN DYKSDRIFT,TURN RIGHT INTO HOSPITAL ROAD,PROCEED STRAIGHT INTO CHURCH STREET,TURN RIGHT INTO COWAN NTULI STREET,TURN LEFT INTO MEYER STREET,PROCEED STRAIGHT INTO R555,PROCEED STRAIGHT AND PASS STEELPOORT, TURN RIGHT INTO R555,TURN LEFT INTO BURGESFORT TAXI RANK DROP OFF AND LOAD AND RETURN BACK SAME ROUTE TO DAVEYTON CBD TAXI RANK.
- 7.1.1.5 Daveyton Central (Daveyton Central) (Origin), Umtata Main Rank (Destination) -GPEMM(BTALD)0120(1000P830014B10198779)FROM DAVEYTON CBD TAXI RANK LOAD, TURN RIGHT INTO EISELEN STREET, PROCEED STRAIGHT INTO HEALD STREET, TURN RIGHT INTO KINGSWAY ROAD, TURN LEFT INTO PAUL KRUGER ROAD R51, TURN RIGHT INTO N12, TURN LEFT INTO N1, TURN RIGHT INTO 12, PROCEED STRAIGHT AND PASS THE FOLLOWING TOWNS SASOL, KROONSTAD, VENTERSBURG, WYNBURG, BLOEMFONTEIN, RIEDERSBURG, SMITHFIELD, ROUXVILLE, PROCEED STRAIGHT

INTO ALIWAL NORTH, DROP OFF, PROCEED STRAIGHT INTO JAMESTOWN DROP OFF, PROCEED STRAIGHT INTO DODRECHT DROP OFF, PROCEED STRAIGHT INTO INDWE DROP OFF, PROCEED STRAIGHT INTO ELLIOT DROP OFF, PROCEED STRAIGHT INTO CALA DROP OFF, PROCEED STRAIGHT INTO ENGCOBO, DROP OFF, PROCEED STRAIGHT INTO UMTATA EAGLES TEMPORARY ALLOCATED TAXI RANK, DROP OFF AND LOD AND RETURN BACK SAME ROUTE TO DAVEYTON CBD TAXI RANK.

- 7.1.1.6 BENONI STATION TAXI RANK (Origin), Kwamhlanga (Kwamahlanga) (Destination) -GPEMM(BTALD)0101(1000P18201D610198778)FROM BENONI STATION TAXI RANK LOAD,PROCEED STRAIGHT INTO LUTON ROAD,TURN LEFT INTO LIVERPOOL ROAD,TURN RIGHT INTO HARPUR AVENUE,TURN RIGHT INTO VOORTREKKER STREET,TURN LEFT INTO RANGEVIEW ROAD,PROCEED STRAIGHT AND JOIN SNAKE ROAD,PROCEED STRAIGHT AND JOIN PRETORIA ROAD,PROCEED STRAIGHT AND JOIN R25,BAPSFONTEIN ROAD,TURN LEFT INTO R568,PROCEED STRAIGHT INTO EKANGALA DROP OFF ALONG THE ROUTE,PROCEED STRAIGHT INTO KWAMHLANGA DROP OFF ALONG THE ROUTE, PROCEED STRAIGHT AND TURN RIGHT INTO KWA MHLANGA TAXI RANK DROP OFF AND LOAD AND RETURN BACK SAME ROUTE TO BENONI STATION TAXI RANK.
- 7.1.1.6 Daveyton Central (Daveyton Central) (Origin), Bushbuckridge (Bushbuckridge Rural) (Destination) -GPEMM(BTALD)0144(1000P8820AMP10198781)FROM DAVEYTON CBD TAXI RANK LOAD ,TURN RIGHT INTO EISELEN STREET,PROCEED STRAIGHT AND JOIN HEALD STREET, TURN RIGHT INTO KINGSWAY STREET, TURN LEFT INTO PAUL KRUGER ROAD R51, TURN LEFT INTO N12 WITBANK, PROCEED STRAIGHT AND JOIN N4,TURN LEFT INTO R40 WHITE RIVER,DROP OFF ALONG THE ROUTE,PROCEED STRAIGHT WITH R40 TO HAZYVIEW DROP OFF,PROCEED STRAIGHT INTO PAULIAN DRO OFF,PROCEED STRAIGHT WITH R40 TO BUSHBUCKRIDGE TAXI RANK DROP OFF AND LOAD AND RETURN BACK SAME ROUTE TO DAVEYTON CBD TAXI RANK.
- 7.1.1.6 Daveyton Central (Daveyton Central) (Origin), Umtata Main Rank (Destination) -GPEMM(BTALD)0120A1(1000P830014B10198780)FROM DAVEYTON CBD TAXI RANK LOAD, TURN RIGHT INTO EISELEN STREET, PROCEED STRAIGHT INTO HEADLD STREET, TURN RIGHT INTO KINGSWAY ROAD, TURN LEFT INTO PAUL KRUGER ROAD R51, TURN RIGHT INTO N12, PROCEED STRAIGHT AND PASS HEIDELBURG, VILLIERS, WARDEN , HARRY SMITH, ESCOURT, MOOI RIVER , HOWICK, OFF RAMP INTO R99, TURN RIGHT INTO PIETERMARITZBURG, PROCEED STRAIGHT AMND PASS THE FOLLWING TOWNS RICHMOND, IXOPO, DROP OFF, PROCEED STRAIGHT AINOT UM, ZIMKHULU TAXI RANK DROP OFF, PROCEED STRAIGHT INTO KOKSTAD, DROP OFF, PROCEED STRAIGHT INTO MOUNT AYLIFF, DROP OFF, PROCEED STRAIGHT INTO MOUNT FRERE, DROP OFF, PROCEED STRAIGHT INTO QUMBU DROP OFF, PROCEED STRAIGHT INTO TSOLO DROP OFF, PROCEED STRAIGHT AND TURN RIGHT INTO MADEIRA STREET INTO EAGLES STREET TEMPORARY ALLOCATED TAXI RANK AND RETUIRN BACK SAME ROUTE TO DAVEYTTON CBD TAXI RANK.
- 7.1.1.6 DAVEYTON CENTRAL TAXI RANK (Origin), Ermelo (Ermelo) (Destination) -GPEMM(BTALD)0140(1001JU82026010198869)FROM DAVEYTON CBD TAXI RANK LOAD,TURN RIGHT INTO EISELEN STREET,PROCEED STRAIGHT AND JOIN HEALD STREET, TURN RIGHT KINGSWAY ROAD, TURN LEFT INTO PAUL KRUGER ROAD R51,TURN LEFT INTO FOURTH STREET, TURN LEFT INTO ERMELO ROAD R29 ,PROCEED STRAIGHT AND PASS BETHAL N17 ,PROCEED STRAIGHT AND TURN RIGHT INTO ERMELO TAXI RANK DROP OFF AND LOAD AND RETURN BACK SAME ROUTE TO DAVEYTON CBD TAXI RANK.
- 7.1.1.6 BENONI STATION TAXI RANK (Origin), Vryheid Taxi Rank (Destination) -GPEMM(BTALD)1133(1000P12001A410198868)BENONI STATION TAXI RANK VRYHEID TAXI RANK FROM BENONI STATION TAXI RANK LOAD, TURN RIGHT INTO LUTON ROAD, TURN RIGHT INTO LIVERPOOL STREET, TURN LEFT INTO LANCASTER ROAD, TURN RIGHT INTO R23 HEIDELBURG ROAD, TURN LEFT INTO N3, TURN LEFT ITNO R23.PROCEED STRAIGHT INTO BALFOUR ROAD, PROCEED STRAIGHT INTO STANDERTON, TURN RIGHT INTO WALTER SISULU DRIVE, TURN LEFT INTO DR. NELSON MANDELA DRIVE, RETURN BACK TO R23.PROCEED STRAIGHT INTO DAN PIENAAR STREET IN VOLKRUST TURN LEFT INTO JOUBERT STREET. TURN RIGHT INTO LAINGSNEK STREET, PROCEED STRAIGHT INTO N11, PROCEED STRAIGHT AND TURN RIGHT INTO ALLEN STREET IN NEW CASTLE, INTO NEWCASTLE TAXI RANK DROP OFF, TURN LEFT INTO ALLEN STREET, PROCEED STRAIGHT AND JOIN N11, PROCEED STRAIGHT AND TURN LEFT INTO R68, TURN LEFT INTO R621, PROCEED STRAIGHT INTO KARREL LANDMAN STREET, TURN LEFT INTO VICTORIA STREET, INTO DUNDEE TAXI RANK DROP OFF, PROCEED STRAIGHT INTO R34, PROCEED STRAIGHT AND PASS KNGSLEY, BLOODRIVER, PROCEED STRAIGHT INTO CHURH STREEET, TURNLEFT INTO VRYHEID TAXI RANK DROP OFF AND LOAD AND RETURN BACK SAME ROUTE TO BENONI STATION TAXI RANK.
- 7.1.1.6 DAVEYTON CENTRAL TAXI RANK (Origin), KING WILLIAMSTOWN TAXI RANK (Destination) -GPEMM(BTALD)1121(1001JU10024Q00198871)FROM DAVEYTON CBD TAXI RANK LOAD,TURN RIGHT INTO EISELEN STREET, PROCEED STRAIGHT INTO HEADLD STREET,TURN RIGHT INTO KINGSWAY ROAD,TURN LEFT INTO PAUL KRUGER ROAD R51, TURN LEFT INTO N1, TURN RIGHT INTO 12, PROCEED STRAIGHT AND PASS THE FOLLOWING TOWNS :SASOL, KROONSTAD, VENTERSBURG,WYNBURG,BLOEMFONTEIN, RIEDERSBURG,SMITHFIELD,ROUXVILLE,PROCEED STRAIGHT INTO ALIWAL NORTH, DROP OFF,PROCEED

STRAIGHT INTO JAMESTOWN DROP OFF,PROCEED STRAIGHT INTO QUEENSTOWN DROP OFF,PROCEED STRAIGHT INTO CATHCART DROP OFF,PROCEED STRAIGHT INTO STUTTERHEIM DROP OFF,PROCEED STRAIGHT AND TURN RIGHT INTO R46,PROCEED STRAIGHT INTO KING WILLIAM STOWN ,INTO KING WILLIAMSTOWN TAXI RANK DROP OFF AND LOAD AND RETURN BACK SAME ROUTE TO DAVEYTON CBD TAXI RANK .

7.1.1.6 DAVEYTON MAIN TAXI RANK (Origin), Graskop (Graskop) (Destination) -GPEMM(BTALD)0159(1001K08200XO10225148)FROM DAVEYTON TAXI RANK TO MATIBIDI TAXI RANK.

FORWARD JOURNEY:

FROM DAVEYTON MAIN TAXI RANK, DAVEYTON, DISTRICT BENONI IN EKURHULENI METROPOLITAN MUNICIPALITY AT GAUTENG PROVINCE, PROCEED TO HEALD STREET, TURN LEFT INTO KINGSWAY AND CONTINUE WITH KINGSWAY TO THE R22 ON-RAMP. PROCEED ALONG THE R22 TO WITBANK WHERE THE R22 BECOMES THE N4. CONTINUE ON THE N4 VIA MIDDLEBURG TO BELFAST. AT BELFAST TURN ONTO THE R540 TO LYDENBURG AT LYDENBURG TURN ONTO THE R36 AND TRAVEL VIA OHRIGSTAD TO MOGABA WHERETHE VEHILCE WILL TURN ONTO R532 AND TRAVEL TO 96 MATIBIDI LOCATION, SITUATED ON ELANDSFONTEIN 435, DISTRUCT PLIGRIMS REST IN MPUMALANGA PROVINCE.

**RETURN JOURNEY:** 

FROM 96 MATIBIDI LOCATION, SITUATED ON ELANDSFONTEIN 435 DISTRICT PILGRIMS REST, THE VEHICLE WILL TRAVEL ALONG R532 TO MOGABA AND THEN TURN ONTO THE R36 AND TRAVEL VIA OHRIGSTAD TO LYDENBURG AT LYDENBURG THE VEHICLE WILL TURN ONTO THE R540 AND TRAVEL TO BELFAST AT BELFAST CONTINUE ON THE N4 VIA MIDDLEBURG PROCEED ALONG N4 TO WITBANK WHERE THE N4 BECOMES THE R22 TAKE THE R22 OFF-RAMP AND TRAVEL TO KINGSWAY AND CONTINUE WITH KINGSWAY TURNING RIGHT INTO HEALD STREET AND PROCEED TO DAVEYTON MAIN TAXI RANK, DAVEYTON DISTRICT BENONI AT EKURHULENI METROPOLITAN MUNICIPALITY IN GAUTENG PROVINCE.

1) AOGPGP0125546 2) B MTHEMBU 9204255266081	<ol> <li>13186 PHETHU STREET, EMAPHUPHENI,</li></ol>		
7	DAVEYTON, 1520 Benoni Taxi Association		
<ul><li>4) not available New OL</li><li>6)</li></ul>	5) 1 x 15 (Seating) Gazette Number: EKU - New App 31 (10 Sep 2018)		

- 7.1.) Proposed List of Routes
- 7.1.1.) Minibus taxi-type service
- 7.1.1.1. ETWATWA WEST TAXI RANK (Origin), HOSPITAL ROAD TAXI RANK (NORTHMEAD) (Destination) -GPEMMBTA0106A1(1001JI1000KP00051277)FROM BARCELONA TAXI RANK LOAD,PROCEED STRAIGHT INTO ETWATWA WEST TAXI RANK LOAD,PROCEED STRAIGHT INTO KOPIE MOTEBANG AVENUE,TURN RIGHT INTO HOLLFONTEIN ROAD,TURN RIGHT INTO N12,OFF RAMP INTO SNAKE ROAD,TURN RIGHT INTO PRETORIA ROAD,TURN LEFT INTO 11TH STREET,TURN RIGHT INTO O'LLERYMEIL STREET DROP- OFF AND LOAD,PROCEED STRAIGHT INTO STOCKROS STREET,DROP OFF AND LOAD,PROCEED STRAIGHT INTO HANNEKOM STREET DROP OFF AND LOAD ALONG THE ROUTE,PROCEED STRAIGHT INTO OAKS STREET DROP OFF AND LOAD ALONG THE ROUTE,PROCEED STRAIGHT INTO OAKS STREET ALONG THE ROUTE,PROCEED STRAIGHT INTO HOSPITAL ROAD DROP OFF,PROCEED STRAIGHT INTO WEBB STREET DROP OFF,PROCEED STRAIGHT INTO HOSPITAL ROAD TAXI RANK DROP OFF AND LOAD AND RETURN BACK SAME ROUTE TO ETWATWA WEST TAXI RANK.
- 7.1.1.2. ETWATWA EAST LASVEGAS TAXI RANK (Origin), DUNSWART STATION TAXI RANK (Destination) -GPEMMBTA0107(1001JI1000J200051278)FROM ETWATWA EAST LASVEGAS TAXI RANK LOAD,PROCEED STRAIGHT INTO EISELEN STREET,TURN RIGHT INTO MADIKIZELA STREET ,PROCEED STRAIGHT AND TURN RIGHT INTO HOLLFONTEIN ROAD,TURN RIGHT INTO N12,OFF RAMP INTO ATLAS ROAD,TURN RIGHT INTO COMMISIONER STREET,PROCEED STRAIGHT INTO DUNSWARD STATION TAXI RANK DROP OFF AND LOAD AND RETURN BACK SAME ROUTE TO THWATHWA EAST LASVEGAS TAXI RANK.
- 7.1.1.3. ETWATWA WEST TAXI RANK (Origin), DUNSWART STATION TAXI RANK (Destination) -GPEMMBTA0107A1(1001JI1000J300051279)FROM BARCELONA TAXI RANK LOAD,PROCEED STRAIGHT INTO TWATWA WEST TAXI RANK LOAD,PROCEED STRAIGHT INTO KOPIE MOTEBANG AVENUE,TURN RIGHT INTO HOLLFONTEIN ROAD,TURN RIGHT INTO N12,OFF RAMP INTO ATLAS ROAD, TURN RIGHT INTO COMMISIONER STREET,PROCEED STRAIGHT INTO DUNSWARD STATION TAXI RANK DROP OFF AND LOAD AND RETURN BACK SAME ROUTE TO TWATWA WEST TAXI RANK.
- 7.1.1.4. DAVEYTON CENTRAL TAXI RANK (Origin), FARAMEYER HOSPITAL ROAD TAXI RANK (Destination) -GPEMMBTA0108(1000P81000KP00051280)FROM DAVEYTON CENTRAL TAXI RANK LOAD,PROCEED STRAIGHT INTO TURTON STREET,PROCEED STRAIGHT AND JOIN LURRIE ROAD,TURN LEFT INTO KERK STREET,PROCEED STRAIGHT INTO KINGSWAY ROAD, TURN RIGHT INTO PUTFONTEIN, PROCEED STRAIGHT INTO N12,TURN LEFT INTO TOM JONES STREET,TURN RIGHT INTO GREAT NORTH ROAD,TURN LEFT INTO

MAIN ROAD, TURN RIGHT INTO BAILEY ROAD, PROCEED STRAIGHT AND JOIN MERCURY STREET, TURN RIGHT INTO SOUTHY STREET, PROCEED STRAIGHT INTO KEI STREET, PROCEED STRAIGHT INTO HOSPITAL ROAD TURN LEFT INTO HOSPITAL TAXI RANK DROP OFF AND LOAD AND RETURN BACK SAME ROUTE TO DAVEYTON CENTRAL TAXI RANK.

- 7.1.1.5. LAKESIDE TAXI RANK (Lake Side Mall) (Origin), NORTHMEAD TAXI RANK (Destination) -GPEMMBTA0109(1000P21000J400051281)FROM BENONI LAKESIDE TAXI RANK LOAD, PROCEED STRAIGHT INTO KEMPSTON STREET, TURN RIGHT INTO VOORTREKKER STREET, PROCEED STRAIGHT AND JOIN SEVENTH STREET, TURN RIGHT INTO WEBB STREET, PROCEED STRAIGHT AND JOIN HANNEKOM STREET, TURN LEFT INTO OAK STREET, PROCEED STRAIGHT AND JOIN BENONI ROAD, TURN RIGHT INTO QUEENSBERRY STREET DROP OFF AND LOAD, TURN LEFT AND TURN RIGHT INTO HIGH ROAD , PROCEED STRAIGHT INTO GREAT NORTH ROAD DROP OFF AND LOAD, TURN RIGHT INTO BAILEY STREET DROP OFF AND LOAD, PROCEED STRAIGHT INTO STOCKROSS STREET, PROCEED STRAIGHT INTO SOUTHY STREET DROP OFF AND LOAD, PROCEED STRAIGHT INTO MAIN ROAD , PROCEED STRAIGHT INTO NORTHMEAD TAXI RANK DROP OFF AND LOAD AND RETURN BACK SAME ROUTE BACK TO BENONI LAKESIDE TAXI RANK.
- 7.1.1.6. LAKESIDE TAXI RANK (Lake Side Mall) (Origin), FOURWAY STOP BP GARAGE TEMPORARY ALLOCATED TAXI RANK (BAPSFONTEIN) (Destination) - GPEMMBTA0110(1000P21000P800051282)FROM BENONI LAKESIDE TAXI RANK LOAD, TURN RIGHT INTO VOORTREKKER STREET, PROCEED AND JOIN SEVENTH STREET, TURN RIGHT INTO FIFTH STREET, TURN LEFT INTO PRETORIA ROAD, PROCEED STRAIGHT INTO BAPSFONTEIN FOURWAY STOP BP GARAGE TEMPORARY ALLOCATED TAXI RANK DROP OFF AND LOAD AND RETURN BACK SAME ROUTE TO BENONI LAKESIDE TAXI RANK.
- 7.1.1.7. ETWATWA WEST TAXI RANK (Origin), BENONI TRAFFIC CIRCLE CORNER OF LIVERPOOL, BIRNMINGHAM & READING STREET (Destination) GPEMMBTA0116A2(1001JI1000XP00051289)FROM BARCELONA TAXI RANK LOAD,PROCEED STRAIGHT INTO ETWATWA WEST TAXI RANK LOAD,PROCEED STRAIGHT INTO KOPIE MOTEBANG AVENUE,TURN RIGHT INTO HOLLFONTEIN ROAD,TURN RIGHT INTO N12,OFF RAMP INTO SNAKE ROAD,TURN RIGHT INTO NEW MODDER ROAD,PROCEED STRAIGHT AND JOIN AMPHILL ROAD DROP OFF AND LOAD, TURN LEFT INTO KIMBOLTON ROAD DROP OFF AND LOAD,PROCEED STRAIGHT AND JOIN LIVERPOOL ROAD,TURN RIGHT INTO LURTON ROAD DROP OFF AND LOAD,TURN LEFT INTO BIRMINGHAM ROAD DROP OFF AND LOAD,PROCEED STRAIGHT INTO BIRMINGHAM ROAD DROP OFF AND LOAD,ROCEED STRAIGHT INTO TRAFFIC CIRCLE AT BIRMINGHAM,LIVERPOOL AND READING STREET DROP OFF AND LOAD AND RETURN BACK SAME ROUTE TO ETWATWA WEST TAXI RANK.
- 7.1.1.8. ETWATWA WEST TAXI RANK (Origin), BENONI TRAFFIC CIRCLE CORNER OF LIVERPOOL, BIRNMINGHAM & READING STREET (Destination) GPEMMBTA0116A1(1001JI1000XP00051288)FROM BARCELONA TAXI RANK LOAD,PROCEED STRAIGHT INTO ETWATWA WEST TAXI RANK LOAD,PROCEED STRAIGHT INTO KOPIE MOTEBANG AVENUE,TURN RIGHT INTO HOLLFONTEIN ROAD,TURN RIGHT INTO N12,OFF RAMP INTO TOM JONES,TURN RIGHT INTO HARPUR STREET DROP OFF AND LOAD,TURN LEFT INTO LIVERPOOL STREET DROP OFF AND LOAD ,TURN LEFT INTO BIRMINGHAM ROAD DROP OFF AND LOAD,PROCEED STRAIGHT INTO BIRMINGHAM ROAD DROP OFF AND LOAD,PROCEED STRAIGHT INTO TRAFFIC CIRCLE AT BIRMINGHAM,LIVERPOOL AND READING STREET DROP OFF AND LOAD AND RETURN BACK SAME ROUTE TO ETWATWA WEST TAXI RANK.
- 7.1.1.9. DAVEYTON MAIN TAXI RANK (Origin), MAMELODI DENNEBOOM TAXI RANK (Destination) -GPEMMBTA0136(1000P81000PM10051299)FROM DAVEYTON MAIN TAXI RANK LOAD, TURN LEFT INTO EISELEN STREET, TURN LEFT INTO TURTON STREET PROCEED STRAIGHT AND JOIN LURRIE ROAD, TURN RIGHT INTO KERK STREET, TURN LEFT INTO GELDENHUIS ROAD, TURN RIGHT INTO R25 BAPSFONTEIN ROAD, TURN LEFT INTO WAPADRAND LYNWOOD ROAD, PROCEED STRAIGHT INTO SIMON VERMOOD ROAD, TURN RIGHT INTO WATLOO ROAD TURN RIGHT INTO TSAMAYA ROAD, TURN RIGHT INTO MAMELODI DENNEBOOM TAXI RANK DROP 0FF AND LOAD AND RETURN BACK SAME TO DAVEYTON MAIN TAXI RANK.
- 7.1.1.1 LAS VEGAS TAXI RANK (ETWATWA) (Origin), ATLAS TAXI RANK (Destination) -GPEMMBTA0135(1000PE1205LI00051298)FROM LASVEGAS TAXI RANK(ETWATWA) LOAD, TURN LEFT INTO EISELEN STREET, TURN RIGHT INTO MADIKIZELA STREET, TURN RIGHT INTO HOLLFONTEIN ROAD, TURN RIGHT INTO N12, OFF RAMP AND TURN RIGHT INTO ATLAS ROAD DROP OFF AND LOAD, TURN RIGHT INTO FINCH ROAD, TURN LEFT INTO FINCH ROADAT ATLAS TAXI RANK DROP OFF AND LOAD AND RETURN BACK SAME ROUTE TO LASVEGAS TAXI RANK(ETWATWA).
- 7.1.1.1 DUNSWART STATION TAXI RANK (Origin), ATLAS TAXI RANK (Destination) -GPEMMBTA0123(1000P81000J400050998)FROM DUNSWART STATION TAXI RANK LOAD, TURN LEFT INTO COMMISIONER STREET, TURN RIGHT INTO MAIN REEF ROAD, TURN LEFT INTO EDWARD STREET DROP OFF AND LOAD, TURN RIGHT INTO SUNNYSIDE STREET DROP OFF AND LOAD, TURN RIGHT INTO LAKEFIELD ROAD DROP OFF AND LOAD, PROCEED STRAIGHT INTO MAIN REEF ROAD DROP OFF AND LOAD , TURN LEFT INTO FUELED STREET DROP OFF AND LOAD, PROCEED STRAIGHT INTO MERCURY STREET DROP OFF AND LOAD, PROCEED STRAIGHT INTO ATLAS TAXI RANK DROP OFF AND LOAD AND RETURN BACK SAME ROUTE TO DUNSWART STATION TAXI RANK.
- 7.1.1.1 BENONI STATION TAXI RANK (Origin), OAKMOOR A (OAKMOOR STATION) (Destination) -

GPEMMBTA0121(1000P11000J000050997)FROM BENONI STATION TAXI RANK LOAD, TURN LEFT INTO LURTON ROAD, TURN LEFT INTO LIVERPOOL ROAD, TURN RIGHT INTO HARPUR AVENUE, TURN LEFT INTO BUNYAN STREET, PROCEED STRAIGHT INTO GREAT NORTH ROAD, TURN RIGHT INTO HIGH ROAD, PROCEED STRAIGHT INTO R23, TURN RIGHT INTO WORTHS STREET, TURN LEFT INTO OAKMORE STATION TAXI RANK DROP OFF AND LOAD AND RETURN BACK SAME ROUTE TO BENONI STATION TAXI RANK.

- 7.1.1.1 DAVEYTON CENTRAL TAXI RANK (Origin), ATLASVILLE TAXI RANK (Destination) -GPEMMBTA0125(1000P81205LI00051002)FROM DAVEYTON CENTRAL TAXI RANK LOAD, PROCEED STRAIGHT INTO TURTON STREET, PROCEED STRAIGHT AND JOIN LURRIE ROAD, TURN LEFT INTO KERK STREET, TURN LEFT INTO R51 PAUL KRUGER ROAD, DROP OFF AND LOAD, TURN RIGHT INTO BEDFONTEIN ROAD DROP OFF AND LOAD, TURN RIGHT INTO N12, OFF RAMP AND TURN RIGHT INTO ATLAS ROAD DROP OFF AND LOAD ALONG THE ROUTE, TURN RIGHT INTO FINCH ROAD, TURN LEFT INTO ATLAS TAXI RANK DROP OFF AND LOAD AND RETURN BACK SAME ROUTE TO DAVEYTON CENTRAL TAXI RANK.
- 7.1.1.1 LAS VEGAS TAXI RANK (ETWATWA) (Origin), SPRINGS STATION MAIN TAXI RANK (Destination) -GPEMMBTA0124(1000PE1000OS00051000)FROM LASVEGAS TAXI RANK (ETHWATHWA) LOAD, TURN LEFT INTO EISELEN STREET, TURN RIGHT INTO R555, PROCEED STRAIGHT INTO PANSY STREET, PROCEED STRAIGHT INTO MAIN WELGEDACHT DROP OFF AND LOAD, TURN LEFT INTO R29 SPRINGS ROAD DROP OFF AND LOAD, TURN RIGHT INTO SECOND STREET DROP OFF AND LOAD, PROCEED STRAIGHT INTO SPRINGS STATION TAXI RANK DROP OFF AND LOAD AND RETURN BACK SAME ROUTE TO LASVEGAS TAXI RANK(ETHWATHWA).
- 7.1.1.1 BENONI STATION TAXI RANK (Origin), BARCELONA TAXI RANK (Destination) -GPEMMBTA0127(1000P81000PM10051005)FROM BENONI STATION TAXI RANK LOAD, TURN LEFT INTO LURTON ROAD, TURN LEFT INTO LIVERPOOL ROAD, TURN RIGHT INTO HAPUR AVENUE, TURN LEFT INTO BUNYAN STREET, TURN RIGHT INTO N12, OFF-RAMP AND TURN LEFT INTO PUTFONTEIN ROAD DROP OFF AND LOAD, TURN LEFT INTO R51 DROP OFF AND LOAD, PROCEED STRAIGHT INTO DURANT ROAD DROP OFF AND LOAD, PROCEED STRAIGHT INTO MORGAN TEBATABA ROAD DROP OFF AND LOAD, PROCEED STRAIGHT INTO BARCELONA TAXI RANK DROP OFF AND LOAD AND RETURN BACK SAME ROUTE TO BENONI STATION TAXI RANK,
- 7.1.1.1 LAS VEGAS TAXI RANK (ETWATWA) (Origin), ATLASVILLE TAXI RANK (Destination) -GPEMMBTA0126(1000PE1205LI00051004)FROM LASVEGAS TAXI RANK(ETWATWA) LOAD,TURN LEFT INTO EISELEN STREET,TURN RIGHT INTO MADIKIZELA STREET,TURN RIGHT INTO HOLLFONTEIN ROAD,TURN RIGHT INTO N12,OFF RAMP AND TURN RIGHT INTO ATLAS ROAD DROP OFF AND LOAD,TURN RIGHT INTO FINCH ROAD,TURN LEFT INTO FINCH ROAD DROP OFF AND LOAD AND RETURN BACK SAME ROUTE TO ETWATWA TAXI RANK (ETWATWA).
- 7.1.1.1 BENONI STATION TAXI RANK (Origin), KEMPTON PARK STATION TAXI RANK (Destination) -GPEMMBTA0128(1000J41000P800051006)FROM BENONI STATION TAXI RANK LOAD,TURN LEFT INTO LURTON ROAD,TURN LEFT INTO LIVERPOOL ROAD,TURN RIGHT INTO HAPUR AVENUE,TURN LEFT INTO BUNYAN STREET ,PROCEED STRAIGHT INTO GREAT NORTH ROAD, POMONA M32,TURN LEFT INTO ALBERTROSS ROAD,TURN RIGHT INTO LANGHOVEN STREET,TURN LEFT INTO CENTRAL AVENUE, TURN LEFT INTO PRETORIA ROAD,TURN RIGHT INTO KEPMTON PARK STATION TAXI RANK DROP OFF AND LOAD AND RETURN BACK SAME ROUTE TO BENONI STATION TAXI RANK.
- 7.1.1.1 BENONI STATION TAXI RANK (Origin), OAKMORE STATION TAXI RANK (Destination) -GPEMMBTA0129(1000P81000OS00051007)FROM BENONI STATION TAXI RANK LOAD,TURN LEFT INTO LURTON ROAD,TURN LEFT INTO LIVERPOOL ROAD, TURN RIGHT INTO HARPUR AVENUE,TURN LEFT INTO BUNYAN STREET, PROCEED STRAIGHT INTO GREAT NORTH ROAD,TURN RIGHT INTO HIGH ROAD,PROCEED STRAIGHT INTO R23,TURN RIGHT INTO WORTHS STREET,TURN LEFT INTO OAKMORE STATION TAXI RANK DROP OFF AND LOAD AND RETURN BACK SAME ROUTE TO BENONI STATION TAXI RANK.
- 7.1.1.1 LAKESIDE TAXI RANK (Lake Side Mall) (Origin), SEYISO & EISELEN STREET TEMPORARY ALLOCATED TAXI RANK (DAVEYTON) (Destination) - GPEMMBTA0103A1(1000P21000P800051265)FROM TEMPORARY ALLOCATED TAXI RANK NEXT TO LAKESIDE MALL IN BENONI LOAD,TURN LEFT INTO VOORTREKKER STREET,TURN LEFT INTO KEMPSTON STREET,TURN RIGHT INTO WILLSTEAD STREET,TURN LEFT INTO PRINCESS STREET,PROCEED STRAIGHT AND JOIN NEW MODDER ROAD,TURN LEFT INTO DAVEYTON ROAD,PROCEED STRAIGHT INTO HEALD STREET DROP OFF AND LOAD ,PROCEED STRAIGHT INTO MATHEWSON STREET DROP OFF AND LOAD,PROCEED STRAIGHT INTO BRITS STREET DROP OFF AND LOAD,U-TURN AT MATHEWSON STREET,TURN LEFT INTO SEHOKO STREET DROP OFF AND LOAD,PROCEED STRAIGHT INTO THONGA STREET DROP OFF AND LOAD, TURN LEFT INTO DUNGENI STREET DROP OFF AND LOAD,U-TURN AT DUNGENI STREET, INTO EISELEN STREET TEMPORARY ALLOCATED TAXI RANK DROP OFF AND LOAD,U-TURN AT DUNGENI STREET, INTO EISELEN STREET TEMPORARY ALLOCATED TAXI RANK DROP OFF AND LOAD AND RETURN BACK SAME ROUTE TO LAKESIDE TAXI RANK.
- 7.1.1.2 DAVEYTON MAIN TAXI RANK (Origin), APEX-INDUSTRIES TAXI RANK (Destination) -GPEMMBTA0130(1000J11000P500051009)FROM DAVEYTON TAXI RANK LOAD, TURN RIGHT INTO EISELEN STREET, PROCEED STRAIGHT INTO HEALD STREET, PROCEED STRAIGHT INTO DAVEYTON ROAD, TURN LEFT

INTO MAIN REEF ROAD, TURN RIGHT INTO APEX ROAD DROP OFF AND LOAD, TURN LEFT INTO DE TROIT ROAD, TURN RIGHT INTO APEX STREET, IN APEX INDUSTRIES DROP OFF AND LOAD AND RETURN BACK SAME ROUTE TO DAVEYTON TAXI RANK.

- 7.1.1.2 LAKESIDE TAXI RANK (Lake Side Mall) (Origin), SEYISO & EISELEN STREET TEMPORARY ALLOCATED TAXI RANK (DAVEYTON) (Destination) - GPEMMBTA0103A2(1000P21000P800051268)FROM TEMPORARY ALLOCATED TAXI RANK NEXT TO LAKESIDE MALL IN BENONI LOAD,TURN LEFT INTO VOORTREKKER STREET,TURN LEFT INTO KEMPSTON STREET,TURN RIGHT INTO WILLSTEAD STREET,TURN LEFT INTO PRINCESS STREET,PROCEED STRAIGHT AND JOIN NEW MODDER ROAD,TURN LEFT INTO DAVEYTON ROAD,PROCEED STRAIGHT INTO HEALD STREET DROP OFF AND LOAD,PROCEED STRAIGHT INTO MATHEWSON STREET DROP OFF AND LOAD,TURN LEFT INTO PHASWANA STREET DROP OFF AND LOAD,PROCEED STRAIGHT AND TURN RIGHT INTO SEHOKO STREET DROP OFF AND LOAD,PROCEED STRAIGHT INTO THONGA STREET,DROP OFF AND LOAD, PROCEED STRAIGHT INTO RHAMZA STREET DROP OFF AND LOAD,PROCEED STRAIGHT AND TURN RIGHT INTO GUMEDE STREET DROP- OFF AND LOAD,TURN LEFT INTO MOCKE STREET DROP OFF AND LOAD, PROCEED STRAIGHT INTO RHAMZA STREET DROP OFF AND LOAD,PROCEED STRAIGHT AND TURN RIGHT INTO GUMEDE STREET DROP- OFF AND LOAD,TURN LEFT INTO MOCKE STREET DROP OFF AND LOAD,TURN LEFT INTO EISELEN STREET DROP-OFF AND LOAD,PROCEED STRAIGHT INTO EISELEN STREET TEMPORARY ALLOCATED TAXI RANK DROP OFF AND LOAD AND RETURN BACK SAME ROUTE TO LAKESIDE MALL TAXI RANK(BENONI).
- 7.1.1.2 LAKESIDE TAXI RANK (Lake Side Mall) (Origin), SEYISO & EISELEN STREET TEMPORARY ALLOCATED TAXI RANK (DAVEYTON) (Destination) - GPEMMBTA0103A3(1000P21000P800051269)FROM TEMPORARY ALLOCATED TAXI RANK NEXT TO LAKESIDE MALL IN BENONI LOAD,TURN LEFT INTO VOORTREKKER STREET,TURN LEFT INTO KEMPSTON STREET,TURN RIGHT INTO WILLSTEAD STREET,TURN LEFT INTO PRINCESS STREET,PROCEED STRAIGHT AND JOIN NEW MODDER ROAD,TURN LEFT INTO DAVEYTON ROAD,PROCEED STRAIGHT INTO HEALD STREET DROP OFF AND LOAD,TURN LEFT INTO NGOMANI STREET DROP OFF AND LOAD,TUN RIGHT INTO SIGALO STREET DROP OFF AND LOAD,TURN RIGHT INTI GJA STREET DROP-OFF AND LOAD,PROCEED STRAIGHT INTO HLAKWANE STREET DROP OFF AND LOAD,PROCEED STRAIGHT AND TURN LEFT INTO TUTON STREET DROP-OFF AND LOAD,PROCEED STRAIGHT AND TURN LEFT INTO TUTON STREET DROP-OFF AND LOAD,PROCEED STRAIGHT INTO EISELEN DROP OFF AND LOAD,PROCEED STRAIGHT INTO SEYISO AND EISELEN STREET TEMPORARY ALLCATED TAXI RANK DROP OFF AND LOAD AND RETURN BACK SAME ROUTE TO LAKESIDE MALL TAXI RANK(BENONI).
- 7.1.1.2 LAKESIDE TAXI RANK (Lake Side Mall) (Origin), SEYISO & EISELEN STREET TEMPORARY ALLOCATED TAXI RANK (DAVEYTON) (Destination) - GPEMMBTA0103A4(1000P21000P800051271)FROM TEMPORARY ALLOCATED TAXI RANK NEXT TO LAKESIDE MALL LOAD, TURN LEFT INTO VOORTREKKER STREET, TURN LEFT INTO KEMPSTON STREET, TURN RIGHT INTO WILLSTEAD STREET, TURN LEFT INTO PRINCESS STREET, PROCEED STRAIGHT AND JOIN NEW MODDE ROAD, TURN LEFT INTO DAVEYTON ROAD, PROCEED STRAIGHT INTO HEALD STREET DROP OFF AND LOAD, PROCEED STRAIGHT AND JOIN EISELEN STREET, TURN LEFT INTO MOCKE STREET DROP OFF AND LOAD, PROCEED STRAIGHT AND TURN LEFT INTO EISELEN STREET, PROCEED STRAIGHT INTO SEYISO AND EISELEN TEMPORARY ALLOCATED TAXI RANK DROP OFF AND LOAD, AND RETURN BACK SAME ROUTE TO LAKESIDE TAXI RANK.
- 7.1.1.2 LAKESIDE TAXI RANK (Lake Side Mall) (Origin), SEYISO & EISELEN STREET TEMPORARY ALLOCATED TAXI RANK (DAVEYTON) (Destination) - GPEMMBTA0103A5(1000P21000P800051272)FROM TEMPORARY ALLOCATED TAXI RANK NEXT TO LAKESIDE MALL IN BENONI LOAD,TURN RIGHT INTO VOORTREKKER STREET,PROCEED STRAIGHT AND JOIN 7TH STREET,TURN RIGHT INTO 5TH STREEET,TURN LEFT INTO 2ND STREET DROP OFF AND LOAD,TURN RIGHT INTO ELEVENTH STREET DROP OFF AND LOAD,TURN LEFT INTO PRETORIA ROAD DROP OFF AND LOAD,TURN RIGHT INTO SPRINGS ROAD R51 DROP OFF AND LOAD,TURN RIGHT INTO CONCOURT STREET/SENTRAST STREET DROP OFF AND LOAD,TURN LEFT INTO TOTIUS STREET DROP OFF AND LOAD,TURN RIGHT AND JOIN SPRINGS ROAD DROP OFFAND LOAD,TURN RIGHT INTO KINGSWAY ROAD DROP OFF AND LOAD,TURN LEFT INTO HEALD STREET, DROP OFF AND LOAD AND PROCEED STRAIGHT INTO VARIOUS ALTERNATIVES,DROP OFF AND LOAD AND RETURN BACK TO LAKESIDE TAXI RANK.
- 7.1.1.2 SEYISO & EISELEN STREET TEMPORARY ALLOCATED TAXI RANK (DAVEYTON) (Origin), BENONI TRAFFIC CIRCLE CORNER OF LIVERPOOL, BIRNMINGHAM & READING STREET (Destination) GPEMMBTA0104(1000P81000XP00051273)FROM SEYISO & EISELEN TEMPORARY ALLOCATED TAXI RANK LOAD, TURN RIGHT INTO MOCKE STREET, TURN RIGHT5 INTO EISELEN STREET, PROCEED STRAIGHT INTO HEALD STREET, PROCEED STRAIGHT INTO DAVEYTON ROAD, TURN RIGHT INTO NEW MODDER ROAD, TURN RIGHT INTO AMPHILL AVENUE DROP OFF AND LOAD ALONG THE ROUTE, PROCEED STRAIGHT INTO KIMBOLTON ROAD DROP OFF ANHD LOAD ALONG THE ROUTE, PROCEED STRAIGHT INTO LUVERPOOL ROAD, TURN RIGHT INTO LUTON ROAD DROP OFF AND LOAD ALONG THE ROUTE , PROCEED STRAIGHT AND TURN LEFT INTO BIRMINGHAM ROAD DROP OFF AND LOAD ALONG THE ROUTE , PROCEED STRAIGHT AND TURN LEFT INTO BIRMINGHAM ROAD DROP OFF AND LOAD ALONG THE ROUTE , PROCEED STRAIGHT INTO KIMBOLTON ROAD, DROP OFF AND LOAD ALONG THE ROUTE , PROCEED STRAIGHT INTO LUVERPOOL ROAD, TURN RIGHT INTO LUTON ROAD DROP OFF AND LOAD ALONG THE ROUTE , PROCEED STRAIGHT AND TURN LEFT INTO BIRMINGHAM ROAD DROP OFF AND LOAD ALONG THE ROUTE , PROCEED STRAIGHT INTO TRAFRIC CIRCLE CORNER OF LIVERPOOL, BIRMINGHSAM AND READING STREET DROP OFF AND LOAD AND RETRUN BACK SAME ROUTE TO SEYISO & EISELEN TEMPORARY ALLOCATED TAXI RANK. ORIGIN & DESTINATION VISA VERSA???????
- 7.1.1.2 ETWATWA EAST LASVEGAS TAXI RANK (Origin), HOSPITAL ROAD TAXI RANK (FARAMEYER) (Destination) -GPEMMBTA0105(1001JI1000KP00051274)FROM ETWATWA EAST LASVEGAS TAXI RANK LOAD,PROCEED STRAIGHT EISELEN STREET,TURN RIGHT INTO MADIKIZELA STREET ,PROCEED STRAIGHT AND TURN RIGHT INTO HOLLFONTEIN ROAD,TURN RIGHT INTO N12,OFF RAMP INTO TOM JONES,TURN RIGHT INTO GREAT NORTH ROAD,TURN LEFT INTO MAIN STREET,TURN RIGHT INTO BAYLEY STREET,PROCEED STRAIGHT INTO SOUTH STREET,PROCEED STRAIGHT INTO KEI ROAD,TURN LEFT INTO HOSPITAL ROAD TAXI RANK DROP 595

OFF AND LOAD AND RETURN BACK SAME ROUTE TO THWATHWA EAST LASVEGAS TAXI RANK.

- 7.1.1.2 ETWATWA EAST LASVEGAS TAXI RANK (Origin), HOSPITAL ROAD TAXI RANK (NORTHMEAD) (Destination) -GPEMMBTA0106(1001JI1000KP00051276)FROM ETWATWA EAST LASVEGAS TAXI RANK LOAD,PROCEED STRAIGHT INTO EISELEN STREET, TURN RIGHT INTO MADIKIZELA STREET,TURN RIGHT INTO HOLLFONTEIN ROAD TURN RIGHT INTO N12,OFF RAMP INTO SNAKE ROAD ,TURN RIGHT INTO PRETORIA ROAD,TURN LEFT INTO 11TH STREET,TURN RIGHT INTO O'LLERYMEIL STREET DROP- OFF AND LOAD,PROCEED STRAIGHT INTO STOCKROS STREET,DROP OFF AND LOAD,PROCEED STRAIGHT INTO HANNEKOM STREET DROP OFF AND LOAD ALONG THE ROUTE,PROCEED STRAIGHT INTO OAKS STREET DROP OFF AND LOAD ALONG THE ROUTE,PROCEED STRAIGHT INTO GREAT NORTH ROAD DROP OFF ALONG THE ROUTE,PROCEED STRAIGHT INTO HOSPITAL ROAD DROP OFF,PROCEED STRAIGHT INTO WEBB STREET DROP OFF,PROCEED STRAIGHT INTO HOSPITAL ROAD TAXI RANK DROP OFF AND LOAD AND RETURN BACK SAME ROUTE TO ETWATWA EAST LASVEGAS TAXI RANK.
- 7.1.1.2 BARCELONA TAXI RANK & ETWATWA WEST TAXI RANK (Origin), HOSPITAL ROAD TAXI RANK (FARAMEYER) (Destination) - GPEMMBTA0105A1(1000PD1000KP00051275)FROM BARCELONA TAXI RANK LOAD,PROCEED STRAIGHT INTO ETWATWA WEST TAXI RANK LOAD,PROCEED STRAIGHT INTO KOPIE MOTEBANG AVENUE,TURN RIGHT INTO HOLLFONTEIN ROAD,TURN RIGHT INTO N12,OFF RAMP INTO TOM JONES,TURN RIGHT INTO GREAT NORTH ROAD,TURN LEFT INTO MAIN STREET,TURN RIGHT INTO BAYLEY STREET,PROCEED STRAIGHT INTO SOUTHY STREET,PROCEED STRAIGHT INTO KEI ROAD,TURN LEFT INTO HOSPITAL ROAD TAXI RANK DROP OFF AND LOAD AND RETURN BACK SAME ROUTE TO THWATHWA EAST LASVEGAS TAXI RANK.
- 7.1.1.2 DAVEYTON MAIN TAXI RANK (Origin), OAKMORE STATION TAXI RANK (Destination) -GPEMMBTA0118(1000J21000J300050980)FROM DAVEYTON MAIN TAXI RANK LOAD, TURN RIGHT INTO EISELEN STREET, PROCEED STRAIGHT INTO HEALD STREET, TURN RIGHT INTO KINGSWAY ROAD, TURN RIGHT INTO R51, TURN LEFT INTO SPRINGS ROAD, PROCEED STRAIGHT AND TURN RIGHT INTO PRETORIA ROAD, TURN LEFT INTO PUTFONTEIN ROAD, TURN RIGHT INTO R23, TURN RIGHT INTO OLD PRETORIA ROAD, TURN LEFT INTO OAKMOOR STATION TAXI RANK DROP OFF AND LOAD AND RETURN BACK SAME ROUTE TO DAVEYTON MAIN TAXI RANK.
- 7.1.1.3 ETWATWA EAST LASVEGAS TAXI RANK (Origin), BENONI TRAFFIC CIRCLE CORNER OF LIVERPOOL, BIRNMINGHAM & READING STREET (Destination) - GPEMMBTA0116(1000P81000XP00050977)FROM ETWATWA EAST LASVEGAS TAXI RANK LOAD,INTO EISELEN STREET,PROCEED STRAIGHT AND TURN RIGHT INTO MADIKIZELA STREET,TURN RIGHT INTO HOLLFONTEIN PROCEED STRAIGHT AND JOIN N12, OFF RAMP INTO SNAKE ROAD TURN RIGHT INTO NEW MODDER ROAD,PROCEED STRAIGHT AND JOIN AMPHILL ROAD DROP OFF AND LOAD, TURN LEFT INTO TOM JONES STREET DROP OFF AND LOAD,TURN RIGHT INTO HAPUR AVENUE DROP OFF AND LOAD, TURN LEFT INTO LIVERPOOL ROAD,TURN RIGHT INTO LURTON ROAD DROP OFF AND LOAD,TURN LEFT INTO BIRMINGHAM ROAD DROP OFF AND LOAD,PROCEED STRAIGHT INTO TRAFFIC CIRCLE AT BIRMINGHAM,LIVERPOOL AND READING DROP OFF AND LOAD AND RETURN BACK SAME ROUTE TO ETWATWA EAST LASVEGAS TAXI RANK.
- 7.1.1.3 LAKESIDE TAXI RANK (Lake Side Mall) (Origin), DUNGENI (Daveyton) (Destination) -GPEMMBTA0102(1000P21383T900050992)FROM LAKESIDE MALL TAXI RANK LOAD, TURN LEFT INTO VOORTREKKER STREET, TURN LEFT INTO KEMPSTON STREET, TURN RIGHT INTO WILLSTEAD STREET, TURN LEFT INTO PRINCESS STREET, PROCEED STRAIGHT AND JOIN NEW MODDE ROAD, TURN LEFT INTO DAVEYTON ROAD, PROCEED STRAIGHT INTO HEALD STREET DROP OFF AND LOAD, PROCEED STRAIGHT INTO MATHEWSON STREET DROP OFF AND LOAD, PROCEED STRAIGHT INTO BRITS STREET DROP OFF AND LOAD, U-TURN AT MATHEWSON STREET, TURN LEFT INTO SEHOKO STREET DROP OFF AND LOAD, PROCEED STRAIGHT INTO THONGA STREET DROP OFF AND LOAD, TURN LEFT INTO DUNGENI STREET DROP OFF AND LOAD, U-TURN AT DUNGENI STREET, INTO EISELEN STREET DROP OFF AND LOAD AND RETURN BACK SAME ROUTE TO LAKESIDE TAXI RANK.
- 7.1.1.3 BENONI STATION TAXI RANK (Origin), BARCELONA TAXI RANK (Destination) -GPEMMBTA0119(1000P11000PD00050981)FROM BENONI STATION TAXI RANK LOAD, TURN LEFT INTO LURTON ROAD, TURN LEFT INTO LIVERPOOL ROAD, TURN RIGHT INTO HAPUR AVENUE, TURN LEFT INTO BUNYAN STREET, TURN RIGHT INTO N12, OFF-RAMP AND TURN LEFT INTO PUTFONTEIN ROAD DROP OFF AND LOAD, TURN LEFT INTO R51 DROP OFF AND LOAD, PROCEED STRAIGHT INTO DURANT ROAD DROP OFF AND LOAD, PROCEED STRAIGHT INTO MORGAN TEBATABA ROAD DROP OFF AND LOAD, PROCEED STRAIGHT INTO BARCELONA TAXI RANK DROP OFF AND LOAD AND RETURN BACK SAME ROUTE TO BENONI STATION TAXI RANK,
- 7.1.1.3 LAS VEGAS TAXI RANK (ETWATWA) (Origin), SPRINGS STATION MAIN TAXI RANK (Destination) -GPEMMBTA0132(1000BX1000P500050993)FROM LASVEGAS TAXI RANK (ETWATWA) LOAD, TURN LEFT INTO EISELEN STREET, TURN RIGHT INTO R555, PROCEED STRAIGHT INTO PANSY STREET, PROCEED STRAIGHT INTO MAIN WELGEDACHT DROP OFF AND LOAD, TURN LEFT INTO R29 SPRINGS ROAD DROP OFF AND LOAD, TURN RIGHT INTO SECOND STREET DROP OFF AND LOAD, PROCEED STRAIGHT INTO SPRINGS STATION TAXI RANK DROP OFF AND LOAD AND RETURN BACK SAME ROUTE TO LASVEGAS TAXI

RANK(ETWATWA).

- 7.1.1.3 BARCELONA TAXI RANK (Origin), RYNFIELD TEMPORARY ALLOCATED TAXI RANK (Destination) -GPEMMBTA0133(1000PD1203E900050994)FROM BARCELONA TAXI RANK LOAD, PROCEED STRAIGHT INTO MORGAN MTEBATEBA ROAD, PROCEED STRAIGHT INTO DURANT ROAD, PROCEED STRAIGHT INTO SPRINGS ROAD DROP OFF AND LOAD, TURN LEFT INTO PRETORIA ROAD DROP OFF AND LOAD, PROCEED STRAIGHT INTO HASSIE PARK IN RYNFIELD DROP OFF AND LOAD AND RETURN BACK SAME ROUTE TO BARCELONA TAXI RANK.
- 7.1.1.3 DAVEYTON CENTRAL TAXI RANK (Origin), ATLASVILLE TAXI RANK (Destination) -GPEMMBTA0134(1000P81000P700050995)FROM DAVEYTON CENTRAL TAXI RANK LOAD, PROCEED STRAIGHT INTO TURTON STREET, PROCEED STRAIGHT AND JOIN LURRIE ROAD, TURN LEFT INTO KERK STREET, TURN LEFT INTO R51 PAUL KRUGER ROAD, DROP OFF AND LOAD, TURN RIGHT INTO BEDFONTEIN ROAD DROP OFF AND LOAD, TURN RIGHT INTO N12, OFF RAMP AND TURN RIGHT INTO ATLAS ROAD DROP OFF AND LOAD ALONG THE ROUTE, TURN RIGHT INTO FINCH ROAD, TURN LEFT INTO ATLAS TAXI RANK DROP OFF AND LOAD AND RETURN BACK SAME ROUTE TO DAVEYTON CENTRAL TAXI RANK.
- 7.1.1.3 LAKESIDE TAXI RANK (Lake Side Mall) (Origin), SEYISO & EISELEN STREET TEMPORARY ALLOCATED TAXI RANK (DAVEYTON) (Destination) - GPEMMBTA0103(1384361A2UYM00050996)FROM TEMPORARY ALLOCATED TAXI RANK NEXT TO LAKESIDE MALL IN BENONI LOAD, TURN LEFT INTO VOORTREKKER STREET, TURN LEFT INTO KEMPSTON STREET, TURN RIGHT INTO WILLSTEAD STREET, TURN LEFT INTO PRINCESS STREET, PROCEED STRAIGHT AND JOIN NEW MODDER ROAD, TURN LEFT INTO DAVEYTON ROAD, PROCEED STRAIGHT INTO HEALD STREET DROP OFF AND LOAD, PROCEED STRAIGHT INTO MATHEWSON STREET DROP OFF AND LOAD, PROCEED STRAIGHT INTO PHASWANA STREET DROP OFF AND LOAD, PROCEED STREET INTO NGOMANE STREET DROP OFF AND LOAD.PROCEED STRAIGHT INTO MPISANE STREET DROP OFF AND LOAD, PROCEED STRAIGHT INTO TRAFFIC CIRCLE DROP OFF AND LOAD, PROCEED STRAIGHT INTO EISELEN STREEET DROP OFF AND LOAD, PROCEED STRAIGHT INTO DAVEYTON MALL TAXI RANK DROP OFF AND LOAD.PROCEED STRAIGHT INTO EISELEN AND DUNGENI STREET DROP OFF AND LOAD.PROCEED STRAIGHT INTO WESLEY, PROCEED STRAIGHT INTO GUMEDE STREET, PROCEED STRAIGHT INTO THITHA THEATRE DROP OFF AND LOAD, PROCEED STRAIGHT INTO TUTON STREET DROP OFF AND LOAD, PROCEED STRAIGHT INTO CATHOLIC CHURCH DROP OFF AND LOAD, PROCEED STRAIGHT INTO GUMBI STREET DROP OFF AND LOAD, PROCEEED STRAIGHT INTO KWA KHUMALO SHOP DROP OFF AND LOAD, PROCEED STRAIGHT INTO POLONY PASSAGE DROP OFF AND LOAD , PROCEED STRAIGHT INTO NKABINDE STREET DROP OFF AND LOAD.PROCEED STRAIGHT INTO BHEKUZULU AND EISELEN STREET DROP OFF AND LOAD.PROCEED STRAIGHT INTO INAMA STREET DROP OFF AND LOAD.PROCEED STRAIGHT INTO SEYISO AND EISELEN TEMPORARY ALLOCATED TAXI RANK DROP- OFF AND LOAD AND RETURN BACK SAME ROUTE TO LAKESIDE TAXI RANK.
- 7.1.1.3 DAVEYTON MAIN TAXI RANK (Origin), NORTHMEAD TAXI RANK (Destination) -GPEMMBTA0131(1205LB1000P500050976)FROM DAVEYTON TAXI RANK LOAD, PROCEED STRAIGHT INTO TURTON STREET, PROCEED STRAIGHT INTO LURRIE ROAD, TURN LEFT INTO KERK STREET, TURN LEFT INTO R51, TURN RIGHT INTO PUTFONTEIN ROAD, TURN RIGHT INTO N12, OFF RAMP INTO SNAKE ROAD, TURN RIGHT INTO PRETORIA ROAD, TURN LEFT INTO ELEVENTH STREET, TURN RIGHT INTO O'LERRYMEIL STREET, PROCEED STRAIGHT INTO STOCKROSS STREET, PROCEED STRAIGHT AND JOIN HANNEKOM STREET, PROCEED STRAIGHT INTO WEBB STREET DROP OFF AND LOAD, TURN RIGHT INTO GREAT NBORTH ROAD DROP OFF AND LOAD, TURN LEFT INTO HOSPITAL ROAD DROP OFF AND LOAD, TURN LEFT INTO NORTHMEAD TAXI RANK DROP OFF AND LOAD AND RETURN BACK SAME ROUTE TO DAVEYTON TAXI RANK.
- 7.1.1.3 BENONI STATION TAXI RANK (Origin), PRETORIA BOSMAN STATION TAXI RANK (Destination) -GPEMMBTA0114(1000P71000L810050975)FROM BENONI STATION TAXI RANK LOAD,PROCEED STRAIGHT INTO LURTON ROAD, TURN LEFT INTO LIVERPOOL STREET,TURN RIGHT INTO HARPUR AVENUE,TURN LEFT INTO BUNYAN STREET,PROCEED STRAIGHT AND JOIN GREAT NORTH ROAD,TURN RIGHT INTO HIGH ROAD,PROCEED STRAIGHT AND JOIN R25 (OLIFANTS ROAD) TURN RIGHT INTO FREEWAY R21,PROCEED STRAIGHT INTO MANDELA DRIVE ,TURN LEFT INTO BOSMAN STREET, PROCEED STRAIGHT INTO BOSMAN STATION TAXI RANK DROP OFF AND LOAD AND RETURN BACK SAME ROUTE TO BENONI TAXI RANK.
- 7.1.1.3 BENONI STATION TAXI RANK (Origin), DAVEYTON MAIN TAXI RANK (Destination) -GPEMMBTA0113(1000XP1001FJ10050974)FROM BENONI STATION TAXI RANK LOAD, TURN LEFT INTO LIVERPOOL ROAD, TURN RIGHT INTO HARPER AVENUE, TURN RIGHT INTO VOORTREKKER STREET, TURN LEFT INTO SNAKE ROAD, TURN RIGHT INTO MAIN REEF ROAD, TURN LEFT INTO DAVEYTON ROAD, PROCEED STRAIGHT AND JOIN HEALD STREET, PROCEED STRAIGHT INTO PHASWANE STREET DROP OFF AND LOAD, PROCEED STRAIGHT INTO NGOMANE STREET DROP OFF AND LOAD, PROCEED STRAIGHT INTO DUNGENI STREET DROP OFF AND LOAD, PROCEED STRAIGHT INTO SEHOKO STREET DROP OFF AND LOAD, PROCEED STRAIGHT INTO MOCKE STREET DROP OFF AND LOAD, PROCEED STRAIGHT INTO RAMZA STREET DROP OFF AND LOAD, PROCEED STRAIGHT INTO ITHONGA STREET DROP OFF AND LOAD, PROCEED STRAIGHT INTO ISIGALO STREET DROP OFF AND LOAD, PROCEED STRAIGHT INTO GUMEDE STREET DROP OFF AND LOAD, PROCEED STRAIGHT INTO TURTON STREET DROP OFF AND LOAD, PROCEED STRAIGHT INTO MOLOKO STREET DROP OFF AND LOAD,PROCEED STRAIGHT INTO EISELEN STREET DROP OFF AND LOAD,TURN LEFT INTO SEYISO STREET,TURN RIGHT INTO MOLOKO STREET DROP OFF AND LOAD,TURN LEFT INTO EISELEN STREET,PROCEED STRAIGHT INTO DAVEYTON MAIN TAXI RANK DROP 597

OFF AND LOAD AND RETURN BACK SAME ROUTE TO BENONI STATION TAXI RANK.

- 7.1.1.4 BENONI MARKET TAXI RANK (Origin), MAMKELI STREET TEMPORARY ALLOCATED TAXI RANK (WATTVILLE) (Destination) - GPEMMBTA0115(1000XP1000P100050973)FROM BENONI MARKET TAXI RANK LOAD,TURN RIGHT INTO LURTON ROAD,TURN LEFT INTO BIRMINGHAM ROAD, TURN RIGHT INTO READING ROAD,PROCEED STRAIGHT AND JOIN MABUYA STREET DROP OFF AND LOAD,TURN LEFT INTO DUBE STREET DROP OFF AND LOAD,PROCEED STRAIGHT AND TURN RIGHT INTO XABA STREET DROP OFF AND LOAD,PROCEED STRAIGHT INTO MAMKELI STREET DROP OFF AND LOAD AND RETURN BACK SAME ROUTE TO BENONI MARKET TAXI RANK.
- 7.1.1.4 DAVEYTON MAIN TAXI RANK (Origin), DUNSWART STATION TAXI RANK (Destination) -GPEMMBTA0112(1000XP1000P800050972)FROM DAVEYTON MAIN TAXI RANK LOAD,PROCEED STRAIGHT INTO EISELEN STREET,PROCEED STRAIGHT AND JOIN HEALD STREET,PROCEED STRAIGHT INTO DAVEYTON ROAD,TURN RIGHT INTO NEW MODDER ROAD,PROCEED STRAIGHT AND JOIN AMPHILL AVENUE,PROCEED STRAIGHT AND JOIN MAIN REEF ROAD,TURN LEFT INTO COMMISSIONER STREET,TURN RIGHT INTO DUNSWART TAXI RANK DROP OFF AND LOAD AND RETURN BACK SAME ROUTE TO DAVEYTON MAIN TAXI RANK.
- 7.1.1.4 BARCELONA TAXI RANK (Origin), DUNSWART STATION TAXI RANK (Destination) -GPEMMBTA0111(1000P81000J100050971)FROM BARCELONA TAXI RANK LOAD, PROCEED STRAIGHT INTO ETWATWA WEST TAXI RANK LOAD,PROCEED STRAIGHT INTO KOPIE MOTEBANG AVENUE,TURN RIGHT INTO HOLLFONTEIN ROAD,TURN RIGHT INTO N12,OFF RAMP INTO ATLAS ROAD, TURN RIGHT INTO COMMISIONER STREET,PROCEED STRAIGHT INTO DUNSWARD STATION TAXI RANK DROP OFF AND LOAD AND RETURN BACK SAME ROUTE TO BARCELONA TAXI RANK.
- 7.1.1.4 BENONI STATION TAXI RANK (Origin), Polokwane Indian Centre Taxi rank (Destination) -GPEMM(BTA-LD)0137(1000P150023G10198710)BENONI STATION TAXI RANK TO POLOKWANE TAXI RANK FROM BENONI STATION TAXI RANK LOAD, TURN RIGHT INTO LUTON ROAD, TURN LEFT INTO LIVERPOOL STREET, TURN RIGHT INTO HARPUR STREET, TURN LEFT INTO BUNYAN STREET, PROCEED STRAIGHT AND JOIN GREAT NORTH, TURN RIGHT INTO HIGH ROAD, PROCEED STRAIGHT AND JOIN R23, TURN RIGHT INTO R21, OFF RAMP INTO NI NORTH, TURN LEFT INTO R101, PROCEED STRAIGHT AND PASS NABOOMSPRUIT, POTGIETERRUS, PROCEED STRAIGHT WITH R101, PROCEED STRAIGHT INTO POLOKWANE TOWNLANDS, TURN RIGHT INTO POLOKWANE TAXI RANK DROP OFF AND LOAD AND RETURN BACK SAME ROUTE TO BENONI STATION TAXI RANK.
- 7.1.1.4 Benoni Taxi Rank (Origin), Leporogong(Lebowakgomo) (Lepelle-Nkumpi Rural) (Destination) -GPEMM(BTALD)0138B(1000XP520ALB10198777)FROM BENONI STATION TAXI RANK LOAD,ITURN LEFT INTO LUTON ROAD,TURN LEFT INTO LIVERPOOL ROAD, TURN RIGHT INTO HAPUR AVENUE,TURN LEFT INTO BUNYAN STREET,PROCEED STRAIGHT AND JOIN GREAT NORTH, TURN RIGHT INTO HIGH ROAD,TURN RIGHT INTO R21,OFF-RAMP AND TURN RIGHT INTO N1, OFF-RAMP AND TURN RIGHT INTO SETTLERS, PROCEED STRAIGHT AND PASS ROADTAN, ZEBEDIELA, GROOTHOEK, TURN RIGHT TO LEBOWA-KGOMO, HABAKUK CHIKOANE TAXI RANK DROP OFF AND LOAD AND RETURN BACK SAME ROUTE TO BENONI STATION TAXI RANK.
- 7.1.1.4 DAVEYTON MAIN TAXI RANK (Origin), SPRINGS STATION MAIN TAXI RANK (Destination) -GPEMMBTA0142(1000P81000OS00051301)FROM DAVEYTON STATION TAXI RANK LOAD,TURN RIGHT INTO EISELEN STREET, PROCEED STRAIGHT INTO HEALD ROAD,TURN RIGHT INTO KINGSWAY ROAD,TURN LEFT INTO R51 PAUL KRUGER ROAD,TURN LEFT INTO FOURTH AVENUE DROP OFF AND LOAD,TURN RIGHT INTO FIRST AVENUE DROP OFF AND LOAD,TURN LEFT INTO FIRST STREET DROP OFF AND LOAD,PROCEED STRAIGHT INTO SPRINGS STATION TAXI RANK DROP OFF AND LOAD AND RETURN BACK SAME ROUTE TO DAVEYTON MAIN TAXI RANK.
- 7.1.1.4 NORTHMEAD MALL TAXI RANK (Origin), DAVEYTON MAIN TAXI RANK (Destination) -GPEMMBTA0139(1000J41000P800051300)FROM NORTHMEAD MALL TAXI RANK LOAD, PROCEED STRAIGHT INTO SECOND STREET, TURN LEFT INTO FIFTH STREET, TURN RIGHT INTO SNAKE ROAD, TURN LEFT INTO N12, OFF-RAMP AND TURN LEFT INTO R51 PAUL KRUGER ROAD, TURN RIGHT INTO KINGSWAY ROAD, TURN LEFT INTO HEALD ROAD DROP OFF AND LOAD, TURN LEFT INTO PASWANE STREET DROP OFF AND LOAD, TURN LEFT INTO NGOMANE STREET DROP OFF AND LOAD, TURN RIGHT INTO SEHOKO STREET DROP OFF AND LOAD, PROCEED STRAIGHT INTO SIGALO STREET DROP OFF AND LOAD ALONG THE ROUTE, PROCEED STRAIGHT INTO TONGA STREET DROP OFF ALONG THE ROUTE ,PROCEED STRAIGHT INTO RAMZA STREET DROP OFF AND LOAD ALONG THE ROUTE, PROCEED STRAIGHT INTO RAMZA STREET DROP OFF AND LOAD ALONG THE ROUTE, PROCEED STRAIGHT INTO MAZA STREET DROP OFF AND LOAD ALONG THE ROUTE, PROCEED STRAIGHT INTO MOKE STREET DROP OFF AND LOAD ALONG THE ROUTE, TURN RIGHT INTO GUMEDE STREETDROP OFF AND LOAD ALONG THE ROUTE, PROCEED STRAIGHT INTO TURTON STREET DROP OFF AND LOAD, PROCEED STRAIGHT INTO MOCKE STREET DROP OFF AND LOAD ALONG THE ROUTE, PROCEED STRAIGHT INTO MOCKE STREET DROP OFF AND LOAD ALONG STREET DROP OFF AND LOAD, PROCEED STRAIGHT INTO MOCKE STREET DROP OFF AND LOAD ALONG STREET DROP OFF AND LOAD, PROCEED STRAIGHT INTO MOCKE STREET DROP OFF AND LOAD ALONG STREET DROP OFF AND LOAD, PROCEED STRAIGHT INTO MOCKE STREET DROP OFF AND LOAD ALONG STREET DROP OFF AND LOAD, TURN RIGHT INTO MOCKE STREET DROP OFF AND LOAD, TURN RIGHT INTO INAMA STREET DROP OFF AND LOAD, TURN LEFT INTO EISELEN STREET DROP OFF AND LOAD, TURN RIGHT INTO INAMA STREET DROP OFF AND LOAD, TURN LEFT INTO EISELEN STREET DROP OFF 598

AND LOAD ALONG THE ROUTE, PROCEED STRAIGHT INTO DAVEYTON MAIN TAXI RANK DROP OFF AND LOAD AND RETURN BACK SAME ROUTE TO NORTHMEAD MALL TAXI RANK.

- 7.1.1.4 ACTONVILLE CIRCLE TAXI RANK (Origin), KINGSWAY TAXI RANK (Destination) -GPEMMBTA0153(1000BW1000P500051303)FROM ACTONVILLE CIRCLE TAXI RANK LOAD,PROCEED STRAIGHT INTO READING ROAD,TURN LEFT INTO LANCASTER ROAD,TURN LEFT INTO R23,TURN RTGHT INTO MAIN REEF ROAD,TURN LOEFT INTO R29,TURN LEFT INTO R51, DROP OFF AND LOAD,TURN LEFT INTO KINGSWAY TAXI RANK DROP OFF AND LOAD AND RETURN BACK SAME ROUTE TO ACTONVILLE CIRCLE TAXI RANK.
- 7.1.1.4 DUNSWART STATION TAXI RANK (Origin), KINGSWAY TAXI RANK (Destination) -GPEMMBTA0151(1000J31000P500051302)FROM DUNSWART STATION TAXI RANK LOAD, TURN LEFT INTO LINCOLN STREET, TURN RIGHT INTO BENLEY STREET, TURN LEFT INTO READING ROAD, TURN LEFT INTO LANCASTER STREET, TURN LEFT INTO R23, TURN RIGHT INTO MAIN REEF ROAD, TURN LEFT INTO R29, TURN LEFT INTO R51, DROP OFF AND LOAD, TURN LEFT INTO KINGSWAY TAXI RANK DROP OFF LOAD AND RETURN BACK SAME ROUTE TO DUNSWART STATION TAXI RANK.
- 7.1.1.4 BARCELONA TAXI RANK (Origin), RYNFIELD TEMPORARY ALLOCATED TAXI RANK (Destination) -GPEMMBTA0155(1000PD1203E900051305)FROM BARCELONA TAXI RANK LOAD,PROCEED STRAIGHT INTO MORGAN MTEBATEBA ROAD,PROCEED STRAIGHT INTO DURANT ROAD, PROCEED STRAIGHT INTO SPRINGS ROAD DROP OFF AND LOAD,TURN LEFT INTO PRETORIA ROAD DROP OFF AND LOAD,PROCEED STRAIGHT INTO HASSIE PARK IN RYNFIELD DROP OFF AND LOAD AND RETURN BACK SAME ROUTE TO BARCELONA TAXI RANK.
- 7.1.1.5 MAHAMBA TAXI RANK (Origin), KINGSWAY TAXI RANK (Destination) -GPEMMBTA0154(1000BX1000P500051304)FROM APEX INDUSTRIAL TEMPORARY ALLOCATED TAXI RANK LOAD, PROCEED STRAIGHT INTO APEX STREET, TURN RIGHT INTO DE TROIT ROAD, PROCEED STRAIGHT INTO APEX ROAD, TURN LEFT INTO MAIN REEF ROAD, TURN RIGHT INTO R29, TURN LEFT INTO R51 DROP OFF AND LOAD, TURN LEFT INTO KINGSWAY TAXI RANK DROP OFF AND LOAD AND RETURN BACK SAME ROUTE TO APEX INDUSTRIAL TEMPORARY ALLOCATED TAXI RANK.,
- 7.1.1.5 DAVEYTON MAIN TAXI RANK (Origin), PRETORIA LONG DISTANCE TAX RANK (Destination) -GPEMMBTA0156(1000P81001FJ10051306)FROM DAVEYTON TAXI RANK LOAD,PROCEED STRAIGHT INTO EISELEN STREET,TURN LEFT INTO TURTON STREET,PROCEED STRAIGHT INTO LURRIE ROAD,TURN RIGHT INTO KERK STREET,TURN LEFT INTO GELDENHUIS STREET R32,PROCEED STRAIGHT INTO BIRCH ROAD,PROCEED STRAIGHT AND JOIN ELMA ROAD,PROCEED STRAIGHT AND JOIN THIRD STREET,TURN RIGHT INTO R23,TURN RIGHT INTO R21,PROCEED STRAIGHT INTO MANDELA DRIVE,TURN LEFT INTO BOSMAN STREET,PROCEED STRAIGHT INTO PRETORIA LONG DISTANCE TAXI RANK DROP OFF AND LOAD,AND RETURN BACK SAME ROUTE TO DAVEYTON TAXI RANK.
- 7.1.1.5 DAVEYTON CENTRAL TAXI RANK (Origin), ETWATWA EAST LASVEGAS TAXI RANK (Destination) -GPEMMBTA0158(1000P61001JI00051307)FROM DAVEYTON MAIN TAXI RANK LOAD, TURN LEFT INTO EISELEN STREET,TURN RIGHT INTO EISELEN STREET,TURN LEFT INTO KOPPIE MOTIBANG STREET DROP OFF AND LOAD,PROCEED STRAIGHT INTO LONDON CITY STREET DROP OFF AND LOAD,TURN LEFT INTO NGUNGUNYANE STREET DROP OFF AND LOD,TURN RIGHT ITO EMPILWENI STREET DROP OFF AND LOAD,PROCEED STRAIGHT INTO STATION STREET DROP OFF AND LOAD,TURN LEFT INTO EISELEN STREET DROP OFF AND LOAD,TURN LEFT INTO CHRIS HANI DRIVE DROP OFF AND LOAD, TURN RIGHT INTO MADIKIZELA ROAD DROP OFF AND LOAD,TURN RIGHT INTO GUINEA FOUL STREET DROP OFF AND LOAD,PROCEED STRAIGHT INTO MAIN STREET DROP OFF AND LOAD,TURN LEFT INTO EISELEN STREET DROP OFF AND LOAD TURN RIGHT INTO MAIN STREET DROP OFF AND LOAD,TURN LEFT INTO EISELEN STREET DROP OFF AND LOAD TURN RIGHT INTO ETWATWA EAST (LASVEGAS) TAXI RANK DROP OFF AND LOAD AND RETURN BACK SAME ROUTE TO DAVEYTON MAIN TAXI RANK.
- 7.1.1.5 DAVEYTON MAIN TAXI RANK (Origin), Graskop (Graskop) (Destination) -GPEMM(BTALD)0159(1001K08200XO10225148)FROM DAVEYTON TAXI RANK TO MATIBIDI TAXI RANK.

### FORWARD JOURNEY:

FROM DAVEYTON MAIN TAXI RANK, DAVEYTON, DISTRICT BENONI IN EKURHULENI METROPOLITAN MUNICIPALITY AT GAUTENG PROVINCE, PROCEED TO HEALD STREET, TURN LEFT INTO KINGSWAY AND CONTINUE WITH KINGSWAY TO THE R22 ON-RAMP. PROCEED ALONG THE R22 TO WITBANK WHERE THE R22 BECOMES THE N4. CONTINUE ON THE N4 VIA MIDDLEBURG TO BELFAST. AT BELFAST TURN ONTO THE R540 TO LYDENBURG AT LYDENBURG TURN ONTO THE R36 AND TRAVEL VIA OHRIGSTAD TO MOGABA WHERETHE VEHILCE WILL TURN ONTO R532 AND TRAVEL TO 96 MATIBIDI LOCATION, SITUATED ON ELANDSFONTEIN 435, DISTRUCT PLIGRIMS REST IN MPUMALANGA PROVINCE.

# **RETURN JOURNEY:**

FROM 96 MATIBIDI LOCATION, SITUATED ON ELANDSFONTEIN 435 DISTRICT PILGRIMS REST, THE VEHICLE WILL TRAVEL ALONG R532 TO MOGABA AND THEN TURN ONTO THE R36 AND TRAVEL VIA OHRIGSTAD TO LYDENBURG AT LYDENBURG THE VEHICLE WILL TURN ONTO THE R540 AND TRAVEL TO BELFAST AT

BELFAST CONTINUE ON THE N4 VIA MIDDLEBURG PROCEED ALONG N4 TO WITBANK WHERE THE N4 BECOMES THE R22 TAKE THE R22 OFF-RAMP AND TRAVEL TO KINGSWAY AND CONTINUE WITH KINGSWAY TURNING RIGHT INTO HEALD STREET AND PROCEED TO DAVEYTON MAIN TAXI RANK, DAVEYTON DISTRICT BENONI AT EKURHULENI METROPOLITAN MUNICIPALITY IN GAUTENG PROVINCE.

## 7.1.1.5 BENONI STATION TAXI RANK (Origin), Vryheid Taxi Rank (Destination) -

GPEMM(BTALD)1133(1000P12001Å410198868)BENONI STATION TAXI RANK VRYHEID TAXI RANK FROM BENONI STATION TAXI RANK LOAD,TURN RIGHT INTO LUTON ROAD, TURN RIGHT INTO LIVERPOOL STREET, TURN LEFT INTO LANCASTER ROAD, TURN RIGHT INTO R23 HEIDELBURG ROAD,TURN LEFT INTO N3,TURN LEFT INTO R23,PROCEED STRAIGHT INTO BALFOUR ROAD,PROCEED STRAIGHT INTO STANDERTON,TURN RIGHT INTO WALTER SISULU DRIVE,TURN LEFT INTO DR. NELSON MANDELA DRIVE,RETURN BACK TO R23,PROCEED STRAIGHT INTO DAN PIENAAR STREET IN VOLKRUST,TURN LEFT INTO JOUBERT STREET, TURN RIGHT INTO LAINGSNEK STREET,PROCEED STRAIGHT INTO N11,PROCEED STRAIGHT AND TURN RIGHT INTO ALLEN STREET IN NEW CASTLE,INTO NEWCASTLE TAXI RANK DROP OFF,TURN LEFT INTO ALLEN STREET, PROCEED STRAIGHT AND JOIN N11, PROCEED STRAIGHT AND TURN LEFT INTO R68,TURN LEFT INTO R621,PROCEED STRAIGHT INTO KARREL LANDMAN STREET,TURN LEFT INTO VICTORIA STREET,INTO DUNDEE TAXI RANK DROP OFF, PROCEED STRAIGHT INTO R34,PROCEED STRAIGHT AND PASS KNGSLEY,BLOODRIVER,PROCEED STRAIGHT INTO CHURH STREEET,TURNLEFT INTO VRYHEID TAXI RANK DROP OFF AND LOAD AND RETURN BACK SAME ROUTE TO BENONI STATION TAXI RANK.

- 7.1.1.5 DAVEYTON CENTRAL TAXI RANK (Origin), Ermelo (Ermelo) (Destination) -GPEMM(BTALD)0140(1001JU82026010198869)FROM DAVEYTON CBD TAXI RANK LOAD,TURN RIGHT INTO EISELEN STREET,PROCEED STRAIGHT AND JOIN HEALD STREET, TURN RIGHT KINGSWAY ROAD, TURN LEFT INTO PAUL KRUGER ROAD R51,TURN LEFT INTO FOURTH STREET, TURN LEFT INTO ERMELO ROAD R29 ,PROCEED STRAIGHT AND PASS BETHAL N17 ,PROCEED STRAIGHT AND TURN RIGHT INTO ERMELO TAXI RANK DROP OFF AND LOAD AND RETURN BACK SAME ROUTE TO DAVEYTON CBD TAXI RANK.
- 7.1.1.5 DAVEYTON CENTRAL TAXI RANK (Origin), KING WILLIAMSTOWN TAXI RANK (Destination) -GPEMM(BTALD)1121(1001JU10024Q00198871)FROM DAVEYTON CBD TAXI RANK LOAD,TURN RIGHT INTO EISELEN STREET, PROCEED STRAIGHT INTO HEADLD STREET,TURN RIGHT INTO KINGSWAY ROAD,TURN LEFT INTO PAUL KRUGER ROAD R51, TURN LEFT INTO N1, TURN RIGHT INTO 12, PROCEED STRAIGHT AND PASS THE FOLLOWING TOWNS :SASOL, KROONSTAD, VENTERSBURG,WYNBURG,BLOEMFONTEIN, RIEDERSBURG,SMITHFIELD,ROUXVILLE,PROCEED STRAIGHT INTO ALIWAL NORTH, DROP OFF,PROCEED STRAIGHT INTO JAMESTOWN DROP OFF,PROCEED STRAIGHT INTO QUEENSTOWN DROP OFF,PROCEED STRAIGHT INTO CATHCART DROP OFF,PROCEED STRAIGHT INTO STUTTERHEIM DROP OFF,PROCEED STRAIGHT AND TURN RIGHT INTO R46,PROCEED STRAIGHT INTO KING WILLIAM STOWN ,INTO KING WILLIAMSTOWN TAXI RANK DROP OFF AND LOAD AND RETURN BACK SAME ROUTE TO DAVEYTON CBD TAXI RANK.
- 7.1.1.5 Daveyton Central (Daveyton Central) (Origin), Bushbuckridge (Bushbuckridge Rural) (Destination) -GPEMM(BTALD)0144(1000P8820AMP10198781)FROM DAVEYTON CBD TAXI RANK LOAD ,TURN RIGHT INTO EISELEN STREET,PROCEED STRAIGHT AND JOIN HEALD STREET, TURN RIGHT INTO KINGSWAY STREET, TURN LEFT INTO PAUL KRUGER ROAD R51, TURN LEFT INTO N12 WITBANK, PROCEED STRAIGHT AND JOIN N4,TURN LEFT INTO R40 WHITE RIVER,DROP OFF ALONG THE ROUTE,PROCEED STRAIGHT WITH R40 TO HAZYVIEW DROP OFF,PROCEED STRAIGHT INTO PAULIAN DRO OFF,PROCEED STRAIGHT WITH R40 TO BUSHBUCKRIDGE TAXI RANK DROP OFF AND LOAD AND RETURN BACK SAME ROUTE TO DAVEYTON CBD TAXI RANK.
- 7.1.1.5 Daveyton Central (Daveyton Central) (Origin), Umtata Main Rank (Destination) -GPEMM(BTALD)0120A1(1000P830014B10198780)FROM DAVEYTON CBD TAXI RANK LOAD, TURN RIGHT INTO EISELEN STREET, PROCEED STRAIGHT INTO HEADLD STREET, TURN RIGHT INTO KINGSWAY ROAD, TURN LEFT INTO PAUL KRUGER ROAD R51, TURN RIGHT INTO N12, PROCEED STRAIGHT AND PASS HEIDELBURG, VILLIERS, WARDEN, HARRY SMITH, ESCOURT, MOOI RIVER, HOWICK, OFF RAMP INTO R99, TURN RIGHT INTO PIETERMARITZBURG, PROCEED STRAIGHT AMND PASS THE FOLLWING TOWNS RICHMOND, IXOPO, DROP OFF, PROCEED STRAIGHT AINOT UM, ZIMKHULU TAXI RANK DROP OFF, PROCEED STRAIGHT INTO KOKSTAD, DROP OFF, PROCEED STRAIGHT INTO MOUNT AYLIFF, DROP OFF, PROCEED STRAIGHT INTO MOUNT FRERE, DROP OFF, PROCEED STRAIGHT INTO QUMBU DROP OFF, PROCEED STRAIGHT INTO TSOLO DROP OFF, PROCEED STRAIGHT AND TURN RIGHT INTO MADEIRA STREET INTO EAGLES STREET TEMPORARY ALLOCATED TAXI RANK AND RETUIRN BACK SAME ROUTE TO DAVEYTTON CBD TAXI RANK.

7.1.1.5 Daveyton Central (Daveyton Central) (Origin), Umtata Main Rank (Destination) -GPEMM(BTALD)0120(1000P830014B10198779)FROM DAVEYTON CBD TAXI RANK LOAD, TURN RIGHT INTO EISELEN STREET, PROCEED STRAIGHT INTO HEALD STREET, TURN RIGHT INTO KINGSWAY ROAD, TURN LEFT INTO PAUL KRUGER ROAD R51, TURN RIGHT INTO N12, TURN LEFT INTO N1, TURN RIGHT INTO 12, PROCEED STRAIGHT AND PASS THE FOLLOWING TOWNS SASOL, KROONSTAD, VENTERSBURG, WYNBURG, BLOEMFONTEIN, RIEDERSBURG, SMITHFIELD, ROUXVILLE, PROCEED STRAIGHT

INTO ALIWAL NORTH, DROP OFF, PROCEED STRAIGHT INTO JAMESTOWN DROP OFF, PROCEED STRAIGHT INTO DODRECHT DROP OFF, PROCEED STRAIGHT INTO INDWE DROP OFF, PROCEED STRAIGHT INTO ELLIOT DROP OFF, PROCEED STRAIGHT INTO CALA DROP OFF, PROCEED STRAIGHT INTO ENGCOBO, DROP OFF, PROCEED STRAIGHT INTO UMTATA EAGLES TEMPORARY ALLOCATED TAXI RANK, DROP OFF AND LOD AND RETURN BACK SAME ROUTE TO DAVEYTON CBD TAXI RANK.

7.1.1.6 BENONI STATION TAXI RANK (Origin), Kwamhlanga (Kwamahlanga) (Destination) -

- GPEMM(BTALD)0101(1000P18201D610198778)FROM BENONI STATION TAXI RANK LOAD, PROCEED STRAIGHT INTO LUTON ROAD, TURN LEFT INTO LIVERPOOL ROAD, TURN RIGHT INTO HARPUR AVENUE, TURN RIGHT INTO VOORTREKKER STREET, TURN LEFT INTO RANGEVIEW ROAD, PROCEED STRAIGHT AND JOIN SNAKE ROAD, PROCEED STRAIGHT AND JOIN PRETORIA ROAD, PROCEED STRAIGHT AND JOIN R25, BAPSFONTEIN ROAD, TURN LEFT INTO R568, PROCEED STRAIGHT INTO EKANGALA DROP OFF ALONG THE ROUTE, PROCEED STRAIGHT INTO KWAMHLANGA DROP OFF ALONG THE ROUTE, PROCEED STRAIGHT AND TURN RIGHT INTO KWA MHLANGA TAXI RANK DROP OFF AND LOAD AND RETURN BACK SAME ROUTE TO BENONI STATION TAXI RANK.
- 7.1.1.6 BENONI STATION TAXI RANK (Origin), Jane Furse Taxi rank(Ngwaritsi) (Destination) -GPEMM(BTALD)0143(1000P15000ZM10198782)FROM BENONI STATION RAXI RANK LOAD TURN LEFT INOT LUTON ROAD TURN RIGHT INTO LIVERPOOL ROAD TURN LEFT IOHARPUR STREET TURN RIGHT INO VOORTREEKEER TURN LEFT IO SNAKE ROAD PROCEED STRAIGHT ADNJOIN PRETORIA ROAD PROCEED STRAIGHT INO BAPSFONTEIN R25 PROCEED STRAIGHT INTO BRONKHORSTSPRUIT PROCEES INO DENNILTON PROCEED STRAIGHT INO GROBLESDAL PROCEED INTO STRAIGHT INO MOTETEMA PROCEED STRAIGHT INO TEFELKOP PROCEED STRAIGHT INTO MOSTERLOOS PROCEED STRAIGHT INO VLEISBOOM (MALAITA) PROCEED STRAIGHT INO NEBO PROCEED STRAIGHT INO GLENCOWIE PROCEED STRAIGHT INTO JANE FURSE TAXI RANK DROP OFF AND LOAD AND RETURN BACK SME ROUTE TO BENONI STATION TAXI RANK. KRUGER ROAD R51 TURN LEFT INTO N12 WITBANK PROCEED STRAIGHT AND JOIN N4 TURN LEFT INTO R40 WHIT RIVER DROP OFF ALONG THE ROUTE PROCEED STRAIGHT WITH R40 TO HAZYVIEW DROP OFF PROCEED STRAIGHT INO PAULIAN DROP OFF PROCEED STRAIGHT WITH R40 TO RETURN BACK SAME ROUTE TO DAVEYTON CBD TAXI RANK.
- 7.1.1.6 Daveyton Central (Daveyton Central) (Origin), Burgersfort Taxi Rank (Destination) -GPEMM(BTALD)0147(1000P85000ZA10198850)FROM DAVEYTON CBD TAXI RANK LOAD ,TURN RIGHT INTO EISELEN STREET,PROCEED STRAIGHT AND JOIN HEALD STREET, TURN RIGHT INTO KINGSWAY STREET, TURN LEFT INTO PAUL KRUGER ROAD R51, TURN LEFT INTO N12 WITBANK, PROCEED STRAIGHT AND JOIN N4,PROCEED STRAIGHT AND PASS TOLL GATE,TURN LEFT INTO VAN DYKSDRIFT,TURN RIGHT INTO HOSPITAL ROAD,PROCEED STRAIGHT INTO CHURCH STREET,TURN RIGHT INTO COWAN NTULI STREET,TURN LEFT INTO MEYER STREET,PROCEED STRAIGHT INTO R555,PROCEED STRAIGHT AND PASS STEELPOORT, TURN RIGHT INTO R555,TURN LEFT INTO BURGESFORT TAXI RANK DROP OFF AND LOAD AND RETURN BACK SAME ROUTE TO DAVEYTON CBD TAXI RANK.
- 7.1.1.6 DUNSWART STATION TAXI RANK (Origin), Dennilton (Greater Groblersdal Rural) (Destination) -GPEMM(BTALD)0145(1001JS5200UX10198863)FROM DUNSWART STATION TAXI RANK LOAD, TURN LEFT INTO COMMISIONER STREET,TURN RIGHT INTO MAIN REEF,PROCEED STRAIGHT INTO PRINCESS, PROCEED STRAIGHT AND JOIN NEW MODDER ROAD,TURN LEFT INTO SNAKE ROAD,INTO PRETORIA ROAD, PROCEED STRAIGHT INTO R25 (BAPSFONTEIN),PROCEED STRAIGHT AND PASS BRONKHORSTPRUIT,PROCEED STRAIGHT AND PASS VERENA DROP OFF ALONG THE ROUTE,PROCEED STRAIGHT INTO DENNILTON, TURN RIGHT INTO DENNILTON TAXI RANK DROP OFF AND LOAD AND RETURN SAME ROUTE TO DUNSWART STATION AXI RANK.
- 7.1.1.6 BENONI STATION TAXI RANK (Origin), Piet Retief (Piet Retief) (Destination) -GPEMM(BTALD)0141(1000P18201I410198861)FROM BENONI STATION TAXI RANK LOAD, TURN LEFT INTO LUTON ROAD, TURN RIGHT INTO LIVERPOOL ROAD, TURN LEFT INTO LANCASTER ROAD,TURN LEFT INTO R23,TURN RIGHT INTO MAIN REEF ROAD, TURN RIGHT INTO R51,TURN LEFT INTO FOURTH STREET,TURN LEFT INTO R29,ERMELO ROAD,PROCEED STRAIGHT AND PASS BETHAL N17,PROCEED STRAIGHT INTO ERMELLO R29,PROCEED STRAIGHT AND TURN RIGHT INTO PIET RETIEF ,TURN RIGHT INTO VOORTREKKER STREET INTO PIET RETIEF TAXI RANK DROP OFF AND LOAD AND RETURN BACK SAME ROUTE TO BENONI STATION TAXI RANK.
- 7.1.1.6 DUNSWART STATION TAXI RANK (Origin), SIYABUSWA TAXI RANK (Destination) -GPEMM(BTALD)0166(1001JS10024O10198864)FROM DUNSWART STATION TAXI RANK LOAD, TURN LEFT COMMISSIONER STREET, TURN RIGHT INTO MAIN REEF ROAD PROCEED STRAIGHT AND JOIN PRINCESS AVENUE, PROCEED STRAIGHT AND JOIN NEW MODDER ROAD,TURN LEFT INTO SNAKE ROAD,PROCEED STRAIGHT AND JOIN PRETORIA ROAD, PROCEED STRAIGHT AND JOIN BAPSFONTAIN R25, TURN LEFT INTO EKANDUSTRIA R568,PROCEED STRAIGHT AND PASS KWA-MHLANGA, PROCEED STRAIGHT AND PASS VAALBANK TURN RIGHT INTO MAPHOHLA INTO SIYABUSWA TAXI RANK DROP OFF AND LOAD AND RETURN

BACK SAME ROUTE TO DUNSWART STATION TAXI RANK.

7.1.1.6 BENONI STATION TAXI RANK (Origin), Groblersdal (Groblersdal) (Destination) -

GPEMM(BTALD)0169(1000P15201NM10198865)FROM BENONI STATION TAXI RANK LOAD, TURN LEFT INTO LUTON ROAD, TURN LEFT INTO LIVERPOOL ROAD, TURN RIGHT INTO HARPUR AVENUE, TURN RIGHT INTO VOORTREKKER STREET, TURN LEFT INTO R23, PROCEED STRAIGHT AND JOIN SNAKE ROAD, PROCEED STRAIGHT AND JOIN PRETORIA ROAD R25 (BAPSFONTEIN), PROCEED STRAIGHT AND PASS BRONKHORSPRUIT, PAS VERENA, PROCEED STRAIGHT AND PAASS DENNILTON .TURNRIGHTITNO R25, PROCEED STRAIGHT AND JOIN VAN RIEBEECK STREET, TURN RIGHT INTO VOORTREKKER STREET, TURN LEFT INTO KLIP STREET INTO GROBLERSDAL TAXI RANK DROP OFF AND LOAD AND RETURN BACK SAME ROUTE TO BENONI STATION TAXI RANK.

1) AOGPGP0125548 2	3 2) SE Dubazane 6101120725080	<ol> <li>7186 SIMELANE STREET, DAVEYTON, BENONI, 1520 Benoni Taxi Association</li> </ol>			
<ol> <li>4) not available</li> <li>6)</li> </ol>	New OL	5) 1 x 15 (Seating) Gazette Number: EKU - New Ap	op 31 (10 Sep 2018)		

7.1.) Proposed List of Routes

7.1.1.) Minibus taxi-type service

- 7.1.1.1. BARCELONA TAXI RANK (Origin), DUNSWART STATION TAXI RANK (Destination) -GPEMMBTA0111(1000P81000J100050971)FROM BARCELONA TAXI RANK LOAD, PROCEED STRAIGHT INTO ETWATWA WEST TAXI RANK LOAD,PROCEED STRAIGHT INTO KOPIE MOTEBANG AVENUE,TURN RIGHT INTO HOLLFONTEIN ROAD,TURN RIGHT INTO N12,OFF RAMP INTO ATLAS ROAD, TURN RIGHT INTO COMMISIONER STREET,PROCEED STRAIGHT INTO DUNSWARD STATION TAXI RANK DROP OFF AND LOAD AND RETURN BACK SAME ROUTE TO BARCELONA TAXI RANK.
- 7.1.1.2. DAVEYTON MAIN TAXI RANK (Origin), DUNSWART STATION TAXI RANK (Destination) -GPEMMBTA0112(1000XP1000P800050972)FROM DAVEYTON MAIN TAXI RANK LOAD,PROCEED STRAIGHT INTO EISELEN STREET,PROCEED STRAIGHT AND JOIN HEALD STREET,PROCEED STRAIGHT INTO DAVEYTON ROAD,TURN RIGHT INTO NEW MODDER ROAD,PROCEED STRAIGHT AND JOIN AMPHILL AVENUE,PROCEED STRAIGHT AND JOIN MAIN REEF ROAD,TURN LEFT INTO COMMISSIONER STREET,TURN RIGHT INTO DUNSWART TAXI RANK DROP OFF AND LOAD AND RETURN BACK SAME ROUTE TO DAVEYTON MAIN TAXI RANK.
- 7.1.1.3. BENONI MARKET TAXI RANK (Origin), MAMKELI STREET TEMPORARY ALLOCATED TAXI RANK (WATTVILLE) (Destination) - GPEMMBTA0115(1000XP1000P100050973)FROM BENONI MARKET TAXI RANK LOAD,TURN RIGHT INTO LURTON ROAD,TURN LEFT INTO BIRMINGHAM ROAD, TURN RIGHT INTO READING ROAD,PROCEED STRAIGHT AND JOIN MABUYA STREET DROP OFF AND LOAD,TURN LEFT INTO DUBE STREET DROP OFF AND LOAD,PROCEED STRAIGHT AND TURN RIGHT INTO XABA STREET DROP OFF AND LOAD,PROCEED STRAIGHT INTO MAMKELI STREET DROP OFF AND LOAD AND RETURN BACK SAME ROUTE TO BENONI MARKET TAXI RANK.
- 7.1.1.4. BENONI STATION TAXI RANK (Origin), DAVEYTON MAIN TAXI RANK (Destination) -GPEMMBTA0113(1000XP1001FJ10050974)FROM BENONI STATION TAXI RANK LOAD, TURN LEFT INTO LIVERPOOL ROAD, TURN RIGHT INTO HARPER AVENUE, TURN RIGHT INTO VOORTREKKER STREET, TURN LEFT INTO SNAKE ROAD, TURN RIGHT INTO MAIN REEF ROAD, TURN LEFT INTO DAVEYTON ROAD, PROCEED STRAIGHT AND JOIN HEALD STREET, PROCEED STRAIGHT INTO PHASWANE STREET DROP OFF AND LOAD, PROCEED STRAIGHT INTO NGOMANE STREET DROP OFF AND LOAD, PROCEED STRAIGHT INTO NGOMANE STREET DROP OFF AND LOAD, PROCEED STRAIGHT INTO MOLOAD, PROCEED STRAIGHT INTO SHOKO STREET DROP OFF AND LOAD, PROCEED STRAIGHT INTO MOCKE STREET DROP OFF AND LOAD, PROCEED STRAIGHT INTO RAMZA STREET DROP OFF AND LOAD, PROCEED STRAIGHT INTO SEHOKO STREET DROP OFF AND LOAD, PROCEED STRAIGHT INTO MOCKE STREET DROP OFF AND LOAD, PROCEED STRAIGHT INTO RAMZA STREET DROP OFF AND LOAD, PROCEED STRAIGHT INTO GUMEDE STREET DROP OFF AND LOAD, PROCEED STRAIGHT INTO TURTON STREET DROP OFF AND LOAD, PROCEED STRAIGHT INTO MOLOKO STREET DROP OFF AND LOAD, PROCEED STRAIGHT INTO GUMEDE STREET DROP OFF AND LOAD, PROCEED STRAIGHT INTO TURTON STREET DROP OFF AND LOAD, PROCEED STRAIGHT INTO MOLOKO STREET DROP OFF AND LOAD, PROCEED STRAIGHT INTO GUMEDE STREET DROP OFF AND LOAD, PROCEED STRAIGHT INTO TURTON STREET DROP OFF AND LOAD, PROCEED STRAIGHT INTO MOLOKO STREET DROP OFF AND LOAD, PROCEED STRAIGHT INTO BUD OFF AND LOAD, TURN LEFT INTO SEYISO STREET, TURN RIGHT INTO MOLOKO STREET TROP OFF AND LOAD, TURN LEFT INTO SEYISO STREET, TURN RIGHT INTO MOLOKO STREET, TURN RIGHT INTO FISELEN STREET, TURN RIGHT INTO FISELEN STREET, TURN RIGHT INTO FISELEN STREET, PROCEED STRAIGHT INTO DAVEYTON MAIN TAXI RANK DROP OFF AND LOAD AND RETURN BACK SAME ROUTE TO BENONI STATION TAXI RANK.
- 7.1.1.5. BENONI STATION TAXI RANK (Origin), PRETORIA BOSMAN STATION TAXI RANK (Destination) -GPEMMBTA0114(1000P71000L810050975)FROM BENONI STATION TAXI RANK LOAD,PROCEED STRAIGHT INTO LURTON ROAD, TURN LEFT INTO LIVERPOOL STREET,TURN RIGHT INTO HARPUR AVENUE,TURN LEFT INTO BUNYAN STREET,PROCEED STRAIGHT AND JOIN GREAT NORTH ROAD,TURN RIGHT INTO HIGH ROAD,PROCEED STRAIGHT AND JOIN R25 (OLIFANTS ROAD) TURN RIGHT INTO FREEWAY R21,PROCEED STRAIGHT INTO MANDELA DRIVE ,TURN LEFT INTO BOSMAN STREET, PROCEED STRAIGHT INTO BOSMAN

STATION TAXI RANK DROP OFF AND LOAD AND RETURN BACK SAME ROUTE TO BENONI TAXI RANK.

- 7.1.1.6. DAVEYTON MAIN TAXI RANK (Origin), NORTHMEAD TAXI RANK (Destination) -GPEMMBTA0131(1205LB1000P500050976)FROM DAVEYTON TAXI RANK LOAD, PROCEED STRAIGHT INTO TURTON STREET, PROCEED STRAIGHT INTO LURRIE ROAD, TURN LEFT INTO KERK STREET, TURN LEFT INTO R51, TURN RIGHT INTO PUTFONTEIN ROAD, TURN RIGHT INTO N12, OFF RAMP INTO SNAKE ROAD, TURN RIGHT INTO PRETORIA ROAD, TURN LEFT INTO ELEVENTH STREET, TURN RIGHT INTO O'LERRYMEIL STREET, PROCEED STRAIGHT INTO STOCKROSS STREET, PROCEED STRAIGHT AND JOIN HANNEKOM STREET, PROCEED STRAIGHT INTO WEBB STREET DROP OFF AND LOAD, TURN RIGHT INTO GREAT NBORTH ROAD DROP OFF AND LOAD, TURN LEFT INTO HOSPITAL ROAD DROP OFF AND LOAD, TURN LEFT INTO NORTHMEAD TAXI RANK DROP OFF AND LOAD AND RETURN BACK SAME ROUTE TO DAVEYTON TAXI RANK.
- 7.1.1.7. DAVEYTON CENTRAL TAXI RANK (Origin), ATLASVILLE TAXI RANK (Destination) -GPEMMBTA0134(1000P81000P700050995)FROM DAVEYTON CENTRAL TAXI RANK LOAD, PROCEED STRAIGHT INTO TURTON STREET, PROCEED STRAIGHT AND JOIN LURRIE ROAD, TURN LEFT INTO KERK STREET, TURN LEFT INTO R51 PAUL KRUGER ROAD, DROP OFF AND LOAD, TURN RIGHT INTO BEDFONTEIN ROAD DROP OFF AND LOAD, TURN RIGHT INTO N12, OFF RAMP AND TURN RIGHT INTO ATLAS ROAD DROP OFF AND LOAD ALONG THE ROUTE, TURN RIGHT INTO FINCH ROAD, TURN LEFT INTO ATLAS TAXI RANK DROP OFF AND LOAD AND RETURN BACK SAME ROUTE TO DAVEYTON CENTRAL TAXI RANK.
- 7.1.1.8. LAKESIDE TAXI RANK (Lake Side Mall) (Origin), SEYISO & EISELEN STREET TEMPORARY ALLOCATED TAXI RANK (DAVEYTON) (Destination) - GPEMMBTA0103(1384361A2UYM00050996)FROM TEMPORARY ALLOCATED TAXI RANK NEXT TO LAKESIDE MALL IN BENONI LOAD, TURN LEFT INTO VOORTREKKER STREET, TURN LEFT INTO KEMPSTON STREET, TURN RIGHT INTO WILLSTEAD STREET, TURN LEFT INTO PRINCESS STREET, PROCEED STRAIGHT AND JOIN NEW MODDER ROAD, TURN LEFT INTO DAVEYTON ROAD, PROCEED STRAIGHT INTO HEALD STREET DROP OFF AND LOAD, PROCEED STRAIGHT INTO MATHEWSON STREET DROP OFF AND LOAD, PROCEED STRAIGHT INTO PHASWANA STREET DROP OFF AND LOAD, PROCEED STREET INTO NGOMANE STREET DROP OFF AND LOAD.PROCEED STRAIGHT INTO MPISANE STREET DROP OFF AND LOAD, PROCEED STRAIGHT INTO TRAFFIC CIRCLE DROP OFF AND LOAD, PROCEED STRAIGHT INTO EISELEN STREEET DROP OFF AND LOAD, PROCEED STRAIGHT INTO DAVEYTON MALL TAXI RANK DROP OFF AND LOAD, PROCEED STRAIGHT INTO EISELEN AND DUNGENI STREET DROP OFF AND LOAD, PROCEED STRAIGHT INTO WESLEY, PROCEED STRAIGHT INTO GUMEDE STREET, PROCEED STRAIGHT INTO THITHA THEATRE DROP OFF AND LOAD, PROCEED STRAIGHT INTO TUTON STREET DROP OFF AND LOAD, PROCEED STRAIGHT INTO CATHOLIC CHURCH DROP OFF AND LOAD PROCEED STRAIGHT INTO GUMBI STREET DROP OFF AND LOAD, PROCEEED STRAIGHT INTO KWA KHUMALO SHOP DROP OFF AND LOAD, PROCEED STRAIGHT INTO POLONY PASSAGE DROP OFF AND LOAD .PROCEED STRAIGHT INTO NKABINDE STREET DROP OFF AND LOAD, PROCEED STRAIGHT INTO BHEKUZULU AND EISELEN STREET DROP OFF AND LOAD, PROCEED STRAIGHT INTO INAMA STREET DROP OFF AND LOAD PROCEED STRAIGHT INTO SEVISO AND EISELEN TEMPORARY ALLOCATED TAXI RANK DROP- OFF AND LOAD AND RETURN BACK SAME ROUTE TO LAKESIDE TAXI RANK.
- 7.1.1.9. LAS VEGAS TAXI RANK (ETWATWA) (Origin), SPRINGS STATION MAIN TAXI RANK (Destination) -GPEMMBTA0132(1000BX1000P500050993)FROM LASVEGAS TAXI RANK (ETWATWA) LOAD,TURN LEFT INTO EISELEN STREET,TURN RIGHT INTO R555, PROCEED STRAIGHT INTO PANSY STREET,PROCEED STRAIGHT INTO MAIN WELGEDACHT DROP OFF AND LOAD,TURN LEFT INTO R29 SPRINGS ROAD DROP OFF AND LOAD,TURN RIGHT INTO SECOND STREET DROP OFF AND LOAD,PROCEED STRAIGHT INTO SPRINGS STATION TAXI RANK DROP OFF AND LOAD AND RETURN BACK SAME ROUTE TO LASVEGAS TAXI RANK(ETWATWA).
- 7.1.1.1 BARCELONA TAXI RANK (Origin), RYNFIELD TEMPORARY ALLOCATED TAXI RANK (Destination) -GPEMMBTA0133(1000PD1203E900050994)FROM BARCELONA TAXI RANK LOAD, PROCEED STRAIGHT INTO MORGAN MTEBATEBA ROAD, PROCEED STRAIGHT INTO DURANT ROAD, PROCEED STRAIGHT INTO SPRINGS ROAD DROP OFF AND LOAD, TURN LEFT INTO PRETORIA ROAD DROP OFF AND LOAD, PROCEED STRAIGHT INTO HASSIE PARK IN RYNFIELD DROP OFF AND LOAD AND RETURN BACK SAME ROUTE TO BARCELONA TAXI RANK.
- 7.1.1.1 BENONI STATION TAXI RANK (Origin), BARCELONA TAXI RANK (Destination) -GPEMMBTA0119(1000P11000PD00050981)FROM BENONI STATION TAXI RANK LOAD, TURN LEFT INTO LURTON ROAD, TURN LEFT INTO LIVERPOOL ROAD, TURN RIGHT INTO HAPUR AVENUE, TURN LEFT INTO BUNYAN STREET, TURN RIGHT INTO N12, OFF-RAMP AND TURN LEFT INTO PUTFONTEIN ROAD DROP OFF AND LOAD, TURN LEFT INTO R51 DROP OFF AND LOAD, PROCEED STRAIGHT INTO DURANT ROAD DROP OFF AND LOAD, PROCEED STRAIGHT INTO MORGAN TEBATABA ROAD DROP OFF AND LOAD, PROCEED STRAIGHT INTO BARCELONA TAXI RANK DROP OFF AND LOAD AND RETURN BACK SAME ROUTE TO BENONI STATION TAXI RANK,
- 7.1.1.1 LAKESIDE TAXI RANK (Lake Side Mall) (Origin), DUNGENI (Daveyton) (Destination) -GPEMMBTA0102(1000P21383T900050992)FROM LAKESIDE MALL TAXI RANK LOAD,TURN LEFT INTO VOORTREKKER STREET,TURN LEFT INTO KEMPSTON STREET,TURN RIGHT INTO WILLSTEAD STREET,TURN LEFT INTO PRINCESS STREET,PROCEED STRAIGHT AND JOIN NEW MODDE ROAD,TURN LEFT INTO

DAVEYTON ROAD, PROCEED STRAIGHT INTO HEALD STREET DROP OFF AND LOAD, PROCEED STRAIGHT INTO MATHEWSON STREET DROP OFF AND LOAD, PROCEED STRAIGHT INTO BRITS STREET DROP OFF AND LOAD, U-TURN AT MATHEWSON STREET, TURN LEFT INTO SEHOKO STREET DROP OFF AND LOAD, PROCEED STRAIGHT INTO THONGA STREET DROP OFF AND LOAD, TURN LEFT INTO DUNGENI STREET DROP OFF AND LOAD, U-TURN AT DUNGENI STREET, INTO EISELEN STREET DROP OFF AND LOAD AND RETURN BACK SAME ROUTE TO LAKESIDE TAXI RANK.

- 7.1.1.1 ETWATWA EAST LASVEGAS TAXI RANK (Origin), BENONI TRAFFIC CIRCLE CORNER OF LIVERPOOL, BIRNMINGHAM & READING STREET (Destination) - GPEMMBTA0116(1000P81000XP00050977)FROM ETWATWA EAST LASVEGAS TAXI RANK LOAD,INTO EISELEN STREET,PROCEED STRAIGHT AND TURN RIGHT INTO MADIKIZELA STREET,TURN RIGHT INTO HOLLFONTEIN PROCEED STRAIGHT AND JOIN N12, OFF RAMP INTO SNAKE ROAD TURN RIGHT INTO NEW MODDER ROAD,PROCEED STRAIGHT AND JOIN AMPHILL ROAD DROP OFF AND LOAD, TURN LEFT INTO TOM JONES STREET DROP OFF AND LOAD,TURN RIGHT INTO HAPUR AVENUE DROP OFF AND LOAD, TURN LEFT INTO LIVERPOOL ROAD,TURN RIGHT INTO LURTON ROAD DROP OFF AND LOAD,TURN LEFT INTO BIRMINGHAM ROAD DROP OFF AND LOAD,PROCEED STRAIGHT INTO TRAFFIC CIRCLE AT BIRMINGHAM,LIVERPOOL AND READING DROP OFF AND LOAD AND RETURN BACK SAME ROUTE TO ETWATWA EAST LASVEGAS TAXI RANK.
- 7.1.1.1 DAVEYTON MAIN TAXI RANK (Origin), OAKMORE STATION TAXI RANK (Destination) -GPEMMBTA0118(1000J21000J300050980)FROM DAVEYTON MAIN TAXI RANK LOAD, TURN RIGHT INTO EISELEN STREET, PROCEED STRAIGHT INTO HEALD STREET, TURN RIGHT INTO KINGSWAY ROAD, TURN RIGHT INTO R51, TURN LEFT INTO SPRINGS ROAD, PROCEED STRAIGHT AND TURN RIGHT INTO PRETORIA ROAD, TURN LEFT INTO PUTFONTEIN ROAD, TURN RIGHT INTO R23, TURN RIGHT INTO OLD PRETORIA ROAD, TURN LEFT INTO OAKMOOR STATION TAXI RANK DROP OFF AND LOAD AND RETURN BACK SAME ROUTE TO DAVEYTON MAIN TAXI RANK.
- 7.1.1.1 BARCELONA TAXI RANK & ETWATWA WEST TAXI RANK (Origin), HOSPITAL ROAD TAXI RANK (FARAMEYER) (Destination) - GPEMMBTA0105A1(1000PD1000KP00051275)FROM BARCELONA TAXI RANK LOAD,PROCEED STRAIGHT INTO ETWATWA WEST TAXI RANK LOAD,PROCEED STRAIGHT INTO KOPIE MOTEBANG AVENUE,TURN RIGHT INTO HOLLFONTEIN ROAD,TURN RIGHT INTO N12,OFF RAMP INTO TOM JONES,TURN RIGHT INTO GREAT NORTH ROAD,TURN LEFT INTO MAIN STREET,TURN RIGHT INTO BAYLEY STREET,PROCEED STRAIGHT INTO SOUTHY STREET,PROCEED STRAIGHT INTO KEI ROAD,TURN LEFT INTO HOSPITAL ROAD TAXI RANK DROP OFF AND LOAD AND RETURN BACK SAME ROUTE TO THWATHWA EAST LASVEGAS TAXI RANK.
- 7.1.1.1 ETWATWA EAST LASVEGAS TAXI RANK (Origin), HOSPITAL ROAD TAXI RANK (NORTHMEAD) (Destination) -GPEMMBTA0106(1001JI1000KP00051276)FROM ETWATWA EAST LASVEGAS TAXI RANK LOAD,PROCEED STRAIGHT INTO EISELEN STREET, TURN RIGHT INTO MADIKIZELA STREET,TURN RIGHT INTO HOLLFONTEIN ROAD TURN RIGHT INTO N12,OFF RAMP INTO SNAKE ROAD ,TURN RIGHT INTO PRETORIA ROAD,TURN LEFT INTO 11TH STREET,TURN RIGHT INTO O'LLERYMEIL STREET DROP- OFF AND LOAD,PROCEED STRAIGHT INTO STOCKROS STREET,DROP OFF AND LOAD,PROCEED STRAIGHT INTO HANNEKOM STREET DROP OFF AND LOAD ALONG THE ROUTE,PROCEED STRAIGHT INTO OAKS STREET DROP OFF AND LOAD ALONG THE ROUTE,PROCEED STRAIGHT INTO GREAT NORTH ROAD DROP OFF ALONG THE ROUTE,PROCEED STRAIGHT INTO HOSPITAL ROAD DROP OFF,PROCEED STRAIGHT INTO WEBB STREET DROP OFF,PROCEED STRAIGHT INTO HOSPITAL ROAD TAXI RANK DROP OFF AND LOAD AND RETURN BACK SAME ROUTE TO ETWATWA EAST LASVEGAS TAXI RANK.
- 7.1.1.1 SEYISO & EISELEN STREET TEMPORARY ALLOCATED TAXI RANK (DAVEYTON) (Origin), BENONI TRAFFIC CIRCLE CORNER OF LIVERPOOL, BIRNMINGHAM & READING STREET (Destination) GPEMMBTA0104(1000P81000XP00051273)FROM SEYISO & EISELEN TEMPORARY ALLOCATED TAXI RANK LOAD, TURN RIGHT INTO MOCKE STREET, TURN RIGHT5 INTO EISELEN STREET, PROCEED STRAIGHT INTO HEALD STREET, PROCEED STRAIGHT INTO DAVEYTON ROAD, TURN RIGHT INTO NEW MODDER ROAD, TURN RIGHT INTO AMPHILL AVENUE DROP OFF AND LOAD ALONG THE ROUTE, PROCEED STRAIGHT INTO KIMBOLTON ROAD DROP OFF ANHD LOAD ALONG THE ROUTE, PROCEED STRAIGHT INTO LUVERPOOL ROAD, TURN RIGHT INTO LUTON ROAD DROP OFF AND LOAD ALONG THE ROUTE, PROCEED STRAIGHT AND TURN LEFT INTO BIRMINGHAM ROAD DROP OFF AND LOAD ALONG THE ROUTE, PROCEED STRAIGHT AND TURN LEFT INTO BIRMINGHAM ROAD DROP OFF AND LOAD ALONG THE ROUTE ORDUTE, PROCEED STRAIGHT INTO LUVERPOOL ROAD, TURN RIGHT INTO LUTON ROAD DROP OFF AND LOAD ALONG THE ROUTE, PROCEED STRAIGHT INTO LIVERPOOL ROAD, TURN RIGHT INTO LUTON ROAD DROP OFF AND LOAD ALONG THE ROUTE, PROCEED STRAIGHT INTO TURN LEFT INTO BIRMINGHAM ROAD DROP OFF AND LOAD ALONG THE ROUTE, PROCEED STRAIGHT INTO TRAFRIC CIRCLE CORNER OF LIVERPOOL, BIRMINGHSAM AND READING STREET DROP OFF AND LOAD AND RETRUN BACK SAME ROUTE TO SEYISO & EISELEN TEMPORARY ALLOCATED TAXI RANK. ORIGIN & DESTINATION VISA VERSA???????
- 7.1.1.1 ETWATWA EAST LASVEGAS TAXI RANK (Origin), HOSPITAL ROAD TAXI RANK (FARAMEYER) (Destination) -GPEMMBTA0105(1001JI1000KP00051274)FROM ETWATWA EAST LASVEGAS TAXI RANK LOAD,PROCEED STRAIGHT EISELEN STREET,TURN RIGHT INTO MADIKIZELA STREET ,PROCEED STRAIGHT AND TURN RIGHT INTO HOLLFONTEIN ROAD,TURN RIGHT INTO N12,OFF RAMP INTO TOM JONES,TURN RIGHT INTO GREAT NORTH ROAD,TURN LEFT INTO MAIN STREET,TURN RIGHT INTO BAYLEY STREET,PROCEED STRAIGHT INTO SOUTH STREET,PROCEED STRAIGHT INTO KEI ROAD,TURN LEFT INTO HOSPITAL ROAD TAXI RANK DROP OFF AND LOAD AND RETURN BACK SAME ROUTE TO THWATHWA EAST LASVEGAS TAXI RANK.
- 7.1.1.1 LAKESIDE TAXI RANK (Lake Side Mall) (Origin), SEYISO & EISELEN STREET TEMPORARY ALLOCATED TAXI 604

RANK (DAVEYTON) (Destination) - GPEMMBTA0103A4(1000P21000P800051271)FROM TEMPORARY ALLOCATED TAXI RANK NEXT TO LAKESIDE MALL LOAD, TURN LEFT INTO VOORTREKKER STREET, TURN LEFT INTO KEMPSTON STREET, TURN RIGHT INTO WILLSTEAD STREET, TURN LEFT INTO PRINCESS STREET, PROCEED STRAIGHT AND JOIN NEW MODDE ROAD, TURN LEFT INTO DAVEYTON ROAD, PROCEED STRAIGHT INTO HEALD STREET DROP OFF AND LOAD, PROCEED STRAIGHT AND JOIN EISELEN STREET, TURN LEFT INTO MOCKE STREET DROP OFF AND LOAD, PROCEED STRAIGHT AND TURN LEFT INTO EISELEN STREET, TURTN LEFT INTO SEYISO AND EISELEN TEMPORARY ALLOCATED TAXI RANK DROP OFF AND LOAD, AND RETURN BACK SAME ROUTE TO LAKESIDE TAXI RANK.

- 7.1.1.2 LAKESIDE TAXI RANK (Lake Side Mall) (Origin), SEYISO & EISELEN STREET TEMPORARY ALLOCATED TAXI RANK (DAVEYTON) (Destination) - GPEMMBTA0103A5(1000P21000P800051272)FROM TEMPORARY ALLOCATED TAXI RANK NEXT TO LAKESIDE MALL IN BENONI LOAD,TURN RIGHT INTO VOORTREKKER STREET,PROCEED STRAIGHT AND JOIN 7TH STREET,TURN RIGHT INTO 5TH STREET,TURN LEFT INTO 2ND STREET DROP OFF AND LOAD,TURN RIGHT INTO ELEVENTH STREET DROP OFF AND LOAD,TURN LEFT INTO PRETORIA ROAD DROP OFF AND LOAD,TURN RIGHT INTO SPRINGS ROAD R51 DROP OFF AND LOAD,TURN RIGHT INTO CONCOURT STREET/SENTRAST STREET DROP OFF AND LOAD,TURN LEFT INTO TOTIUS STREET DROP OFF AND LOAD,TURN RIGHT AND JOIN SPRINGS ROAD DROP OFFAND LOAD,TURN RIGHT INTO KINGS ROAD DROP OFF AND LOAD,TURN RIGHT INTO KINGSWAY ROAD DROP OFF AND LOAD,TURN LEFT INTO HEALD STREET, DROP OFF AND LOAD AND PROCEED STRAIGHT INTO VARIOUS ALTERNATIVES,DROP OFF AND LOAD AND RETURN BACK TO LAKESIDE TAXI RANK.
- 7.1.1.2 LAKESIDE TAXI RANK (Lake Side Mall) (Origin), SEYISO & EISELEN STREET TEMPORARY ALLOCATED TAXI RANK (DAVEYTON) (Destination) - GPEMMBTA0103A2(1000P21000P800051268)FROM TEMPORARY ALLOCATED TAXI RANK NEXT TO LAKESIDE MALL IN BENONI LOAD,TURN LEFT INTO VOORTREKKER STREET,TURN LEFT INTO KEMPSTON STREET,TURN RIGHT INTO WILLSTEAD STREET,TURN LEFT INTO PRINCESS STREET,PROCEED STRAIGHT AND JOIN NEW MODDER ROAD,TURN LEFT INTO DAVEYTON ROAD,PROCEED STRAIGHT INTO HEALD STREET DROP OFF AND LOAD,PROCEED STRAIGHT INTO MATHEWSON STREET DROP OFF AND LOAD,TURN LEFT INTO PHASWANA STREET DROP OFF AND LOAD,PROCEED STRAIGHT AND TURN RIGHT INTO SEHOKO STREET DROP OFF AND LOAD,PROCEED STRAIGHT INTO THONGA STREET,DROP OFF AND LOAD, PROCEED STRAIGHT INTO RHAMZA STREET DROP OFF AND LOAD,PROCEED STRAIGHT AND TURN RIGHT INTO GUMEDE STREET DROP- OFF AND LOAD,TURN LEFT INTO MOCKE STREET DROP OFF AND LOAD, PROCEED STRAIGHT INTO RHAMZA STREET DROP OFF AND LOAD,PROCEED STRAIGHT AND TURN RIGHT INTO GUMEDE STREET DROP- OFF AND LOAD,TURN LEFT INTO MOCKE STREET DROP OFF AND LOAD,TURN LEFT INTO EISELEN STREET DROP-OFF AND LOAD,PROCEED STRAIGHT INTO EISELEN STREET TEMPORARY ALLOCATED TAXI RANK DROP OFF AND LOAD AND RETURN BACK SAME ROUTE TO LAKESIDE MALL TAXI RANK(BENONI).
- 7.1.1.2 LAKESIDE TAXI RANK (Lake Side Mall) (Origin), SEYISO & EISELEN STREET TEMPORARY ALLOCATED TAXI RANK (DAVEYTON) (Destination) - GPEMMBTA0103A3(1000P21000P800051269)FROM TEMPORARY ALLOCATED TAXI RANK NEXT TO LAKESIDE MALL IN BENONI LOAD,TURN LEFT INTO VOORTREKKER STREET,TURN LEFT INTO KEMPSTON STREET,TURN RIGHT INTO WILLSTEAD STREET,TURN LEFT INTO PRINCESS STREET,PROCEED STRAIGHT AND JOIN NEW MODDER ROAD,TURN LEFT INTO DAVEYTON ROAD,PROCEED STRAIGHT INTO HEALD STREET DROP OFF AND LOAD,TURN LEFT INTO NGOMANI STREET DROP OFF AND LOAD,TUN RIGHT INTO SIGALO STREET DROP OFF AND LOAD,TURN RIGHT INTI GJA STREET DROP-OFF AND LOAD,PROCEED STRAIGHT INTO HLAKWANE STREET DROP OFF AND LOAD,PROCEED STRAIGHT AND TURN LEFT INTO TUTON STREET DROP-OFF AND LOAD,PROCEED STRAIGHT INTO EISELEN DROP OFF AND LOAD,PROCEED STRAIGHT INTO SEYISO AND EISELEN STREET TEMPORARY ALLCATED TAXI RANK DROP OFF AND LOAD AND RETURN BACK SAME ROUTE TO LAKESIDE MALL TAXI RANK(BENONI).
- 7.1.1.2 DAVEYTON MAIN TAXI RANK (Origin), APEX-INDUSTRIES TAXI RANK (Destination) -GPEMMBTA0130(1000J11000P500051009)FROM DAVEYTON TAXI RANK LOAD, TURN RIGHT INTO EISELEN STREET, PROCEED STRAIGHT INTO HEALD STREET, PROCEED STRAIGHT INTO DAVEYTON ROAD, TURN LEFT INTO MAIN REEF ROAD, TURN RIGHT INTO APEX ROAD DROP OFF AND LOAD, TURN LEFT INTO DE TROIT ROAD, TURN RIGHT INTO APEX STREET, IN APEX INDUSTRIES DROP OFF AND LOAD AND RETURN BACK SAME ROUTE TO DAVEYTON TAXI RANK.
- 7.1.1.2 LAKESIDE TAXI RANK (Lake Side Mall) (Origin), SEYISO & EISELEN STREET TEMPORARY ALLOCATED TAXI RANK (DAVEYTON) (Destination) - GPEMMBTA0103A1(1000P21000P800051265)FROM TEMPORARY ALLOCATED TAXI RANK NEXT TO LAKESIDE MALL IN BENONI LOAD,TURN LEFT INTO VOORTREKKER STREET,TURN LEFT INTO KEMPSTON STREET,TURN RIGHT INTO WILLSTEAD STREET,TURN LEFT INTO PRINCESS STREET,PROCEED STRAIGHT AND JOIN NEW MODDER ROAD,TURN LEFT INTO DAVEYTON ROAD,PROCEED STRAIGHT INTO HEALD STREET DROP OFF AND LOAD ,PROCEED STRAIGHT INTO MATHEWSON STREET DROP OFF AND LOAD,PROCEED STRAIGHT INTO BRITS STREET DROP OFF AND LOAD,U-TURN AT MATHEWSON STREET,TURN LEFT INTO SEHOKO STREET DROP OFF AND LOAD,PROCEED STRAIGHT INTO THONGA STREET DROP OFF AND LOAD, TURN LEFT INTO DUNGENI STREET DROP OFF AND LOAD,U-TURN AT DUNGENI STREET, INTO EISELEN STREET TEMPORARY ALLOCATED TAXI RANK DROP OFF AND LOAD,U-TURN AT DUNGENI STREET, INTO EISELEN STREET TEMPORARY ALLOCATED TAXI RANK DROP OFF AND LOAD AND RETURN BACK SAME ROUTE TO LAKESIDE TAXI RANK.
- 7.1.1.2 BENONI STATION TAXI RANK (Origin), KEMPTON PARK STATION TAXI RANK (Destination) -GPEMMBTA0128(1000J41000P800051006)FROM BENONI STATION TAXI RANK LOAD,TURN LEFT INTO LURTON ROAD,TURN LEFT INTO LIVERPOOL ROAD,TURN RIGHT INTO HAPUR AVENUE,TURN LEFT INTO BUNYAN STREET ,PROCEED STRAIGHT INTO GREAT NORTH ROAD, POMONA M32,TURN LEFT INTO ALBERTROSS ROAD,TURN RIGHT INTO LANGHOVEN STREET,TURN LEFT INTO CENTRAL AVENUE, TURN LEFT INTO

PRETORIA ROAD, TURN RIGHT INTO KEPMTON PARK STATION TAXI RANK DROP OFF AND LOAD AND RETURN BACK SAME ROUTE TO BENONI STATION TAXI RANK.

- 7.1.1.2 BENONI STATION TAXI RANK (Origin), OAKMORE STATION TAXI RANK (Destination) -GPEMMBTA0129(1000P81000OS00051007)FROM BENONI STATION TAXI RANK LOAD, TURN LEFT INTO LURTON ROAD, TURN LEFT INTO LIVERPOOL ROAD, TURN RIGHT INTO HARPUR AVENUE, TURN LEFT INTO BUNYAN STREET, PROCEED STRAIGHT INTO GREAT NORTH ROAD, TURN RIGHT INTO HIGH ROAD, PROCEED STRAIGHT INTO R23, TURN RIGHT INTO WORTHS STREET, TURN LEFT INTO OAKMORE STATION TAXI RANK DROP OFF AND LOAD AND RETURN BACK SAME ROUTE TO BENONI STATION TAXI RANK.
- 7.1.1.2 LAS VEGAS TAXI RANK (ETWATWA) (Origin), ATLASVILLE TAXI RANK (Destination) -GPEMMBTA0126(1000PE1205LI00051004)FROM LASVEGAS TAXI RANK(ETWATWA) LOAD,TURN LEFT INTO EISELEN STREET,TURN RIGHT INTO MADIKIZELA STREET,TURN RIGHT INTO HOLLFONTEIN ROAD,TURN RIGHT INTO N12,OFF RAMP AND TURN RIGHT INTO ATLAS ROAD DROP OFF AND LOAD,TURN RIGHT INTO FINCH ROAD,TURN LEFT INTO FINCH ROAD DROP OFF AND LOAD AND RETURN BACK SAME ROUTE TO ETWATWA TAXI RANK (ETWATWA).
- 7.1.1.2 BENONI STATION TAXI RANK (Origin), BARCELONA TAXI RANK (Destination) -GPEMMBTA0127(1000P81000PM10051005)FROM BENONI STATION TAXI RANK LOAD, TURN LEFT INTO LURTON ROAD, TURN LEFT INTO LIVERPOOL ROAD, TURN RIGHT INTO HAPUR AVENUE, TURN LEFT INTO BUNYAN STREET, TURN RIGHT INTO N12, OFF-RAMP AND TURN LEFT INTO PUTFONTEIN ROAD DROP OFF AND LOAD, TURN LEFT INTO R51 DROP OFF AND LOAD, PROCEED STRAIGHT INTO DURANT ROAD DROP OFF AND LOAD, PROCEED STRAIGHT INTO MORGAN TEBATABA ROAD DROP OFF AND LOAD, PROCEED STRAIGHT INTO BARCELONA TAXI RANK DROP OFF AND LOAD AND RETURN BACK SAME ROUTE TO BENONI STATION TAXI RANK,
- 7.1.1.2 LAS VEGAS TAXI RANK (ETWATWA) (Origin), SPRINGS STATION MAIN TAXI RANK (Destination) -GPEMMBTA0124(1000PE1000OS00051000)FROM LASVEGAS TAXI RANK (ETHWATHWA) LOAD, TURN LEFT INTO EISELEN STREET, TURN RIGHT INTO R555, PROCEED STRAIGHT INTO PANSY STREET, PROCEED STRAIGHT INTO MAIN WELGEDACHT DROP OFF AND LOAD, TURN LEFT INTO R29 SPRINGS ROAD DROP OFF AND LOAD, TURN RIGHT INTO SECOND STREET DROP OFF AND LOAD, PROCEED STRAIGHT INTO SPRINGS STATION TAXI RANK DROP OFF AND LOAD AND RETURN BACK SAME ROUTE TO LASVEGAS TAXI RANK(ETHWATHWA).
- 7.1.1.3 DAVEYTON CENTRAL TAXI RANK (Origin), ATLASVILLE TAXI RANK (Destination) -GPEMMBTA0125(1000P81205LI00051002)FROM DAVEYTON CENTRAL TAXI RANK LOAD, PROCEED STRAIGHT INTO TURTON STREET, PROCEED STRAIGHT AND JOIN LURRIE ROAD, TURN LEFT INTO KERK STREET, TURN LEFT INTO R51 PAUL KRUGER ROAD, DROP OFF AND LOAD, TURN RIGHT INTO BEDFONTEIN ROAD DROP OFF AND LOAD, TURN RIGHT INTO N12, OFF RAMP AND TURN RIGHT INTO ATLAS ROAD DROP OFF AND LOAD ALONG THE ROUTE, TURN RIGHT INTO FINCH ROAD, TURN LEFT INTO ATLAS TAXI RANK DROP OFF AND LOAD AND RETURN BACK SAME ROUTE TO DAVEYTON CENTRAL TAXI RANK.
- 7.1.1.3 BENONI STATION TAXI RANK (Origin), OAKMOOR A (OAKMOOR STATION) (Destination) -GPEMMBTA0121(1000P11000J00050997)FROM BENONI STATION TAXI RANK LOAD, TURN LEFT INTO LURTON ROAD, TURN LEFT INTO LIVERPOOL ROAD, TURN RIGHT INTO HARPUR AVENUE, TURN LEFT INTO BUNYAN STREET, PROCEED STRAIGHT INTO GREAT NORTH ROAD, TURN RIGHT INTO HIGH ROAD, PROCEED STRAIGHT INTO R23, TURN RIGHT INTO WORTHS STREET, TURN LEFT INTO OAKMORE STATION TAXI RANK DROP OFF AND LOAD AND RETURN BACK SAME ROUTE TO BENONI STATION TAXI RANK.
- 7.1.1.3 DUNSWART STATION TAXI RANK (Origin), ATLAS TAXI RANK (Destination) -GPEMMBTA0123(1000P81000J400050998)FROM DUNSWART STATION TAXI RANK LOAD, TURN LEFT INTO COMMISIONER STREET, TURN RIGHT INTO MAIN REEF ROAD, TURN LEFT INTO EDWARD STREET DROP OFF AND LOAD, TURN RIGHT INTO SUNNYSIDE STREET DROP OFF AND LOAD, TURN RIGHT INTO LAKEFIELD ROAD DROP OFF AND LOAD, PROCEED STRAIGHT INTO MAIN REEF ROAD DROP OFF AND LOAD, TURN LEFT INTO FUELED STREET DROP OFF AND LOAD, PROCEED STRAIGHT INTO MAIN REEF ROAD DROP OFF AND LOAD TURN LEFT INTO FUELED STREET DROP OFF AND LOAD, PROCEED STRAIGHT INTO MERCURY STREET DROP OFF AND LOAD, PROCEED STRAIGHT INTO ATLAS TAXI RANK DROP OFF AND LOAD AND RETURN BACK SAME ROUTE TO DUNSWART STATION TAXI RANK.
- 7.1.1.3 LAS VEGAS TAXI RANK (ETWATWA) (Origin), ATLAS TAXI RANK (Destination) -GPEMMBTA0135(1000PE1205LI00051298)FROM LASVEGAS TAXI RANK(ETWATWA) LOAD, TURN LEFT INTO EISELEN STREET, TURN RIGHT INTO MADIKIZELA STREET, TURN RIGHT INTO HOLLFONTEIN ROAD, TURN RIGHT INTO N12, OFF RAMP AND TURN RIGHT INTO ATLAS ROAD DROP OFF AND LOAD, TURN RIGHT INTO FINCH ROAD, TURN LEFT INTO FINCH ROADAT ATLAS TAXI RANK DROP OFF AND LOAD AND RETURN BACK SAME ROUTE TO LASVEGAS TAXI RANK(ETWATWA).
- 7.1.1.3 DAVEYTON MAIN TAXI RANK (Origin), MAMELODI DENNEBOOM TAXI RANK (Destination) -GPEMMBTA0136(1000P81000PM10051299)FROM DAVEYTON MAIN TAXI RANK LOAD, TURN LEFT INTO EISELEN STREET, TURN LEFT INTO TURTON STREET PROCEED STRAIGHT AND JOIN LURRIE ROAD, TURN RIGHT INTO

No. 41911 831

KERK STREET, TURN LEFT INTO GELDENHUIS ROAD, TURN RIGHT INTO R25 BAPSFONTEIN ROAD, TURN LEFT INTO WAPADRAND LYNWOOD ROAD, PROCEED STRAIGHT INTO SIMON VERMOOD ROAD, TURN RIGHT INTO WATLOO ROAD TURN RIGHT INTO TSAMAYA ROAD, TURN RIGHT INTO MAMELODI DENNEBOOM TAXI RANK DROP 0FF AND LOAD AND RETURN BACK SAME TO DAVEYTON MAIN TAXI RANK.

- 7.1.1.3 ETWATWA WEST TAXI RANK (Origin), BENONI TRAFFIC CIRCLE CORNER OF LIVERPOOL, BIRNMINGHAM & READING STREET (Destination) GPEMMBTA0116A1(1001JI1000XP00051288)FROM BARCELONA TAXI RANK LOAD,PROCEED STRAIGHT INTO ETWATWA WEST TAXI RANK LOAD,PROCEED STRAIGHT INTO KOPIE MOTEBANG AVENUE,TURN RIGHT INTO HOLLFONTEIN ROAD,TURN RIGHT INTO N12,OFF RAMP INTO TOM JONES,TURN RIGHT INTO HARPUR STREET DROP OFF AND LOAD,TURN LEFT INTO LIVERPOOL STREET DROP OFF AND LOAD ,TURN LEFT INTO BIRMINGHAM ROAD DROP OFF AND LOAD,PROCEED STRAIGHT INTO BIRMINGHAM ROAD DROP OFF AND LOAD,PROCEED STRAIGHT INTO TRAFFIC CIRCLE AT BIRMINGHAM,LIVERPOOL AND READING STREET DROP OFF AND LOAD AND RETURN BACK SAME ROUTE TO ETWATWA WEST TAXI RANK.
- 7.1.1.3 ETWATWA WEST TAXI RANK (Origin), BENONI TRAFFIC CIRCLE CORNER OF LIVERPOOL, BIRNMINGHAM & READING STREET (Destination) GPEMMBTA0116A2(1001JI1000XP00051289)FROM BARCELONA TAXI RANK LOAD,PROCEED STRAIGHT INTO ETWATWA WEST TAXI RANK LOAD,PROCEED STRAIGHT INTO KOPIE MOTEBANG AVENUE,TURN RIGHT INTO HOLLFONTEIN ROAD,TURN RIGHT INTO N12,OFF RAMP INTO SNAKE ROAD,TURN RIGHT INTO NEW MODDER ROAD,PROCEED STRAIGHT AND JOIN AMPHILL ROAD DROP OFF AND LOAD, TURN LEFT INTO KIMBOLTON ROAD DROP OFF AND LOAD,PROCEED STRAIGHT AND JOIN LIVERPOOL ROAD,TURN RIGHT INTO LURTON ROAD DROP OFF AND LOAD,TURN LEFT INTO BIRMINGHAM ROAD DROP OFF AND LOAD,PROCEED STRAIGHT INTO BIRMINGHAM ROAD DROP OFF AND LOAD,PROCEED STRAIGHT INTO TRAFFIC CIRCLE AT BIRMINGHAM,LIVERPOOL AND READING STREET DROP OFF AND LOAD AND RETURN BACK SAME ROUTE TO ETWATWA WEST TAXI RANK.
- 7.1.1.3 LAKESIDE TAXI RANK (Lake Side Mall) (Origin), NORTHMEAD TAXI RANK (Destination) -GPEMMBTA0109(1000P21000J400051281)FROM BENONI LAKESIDE TAXI RANK LOAD, PROCEED STRAIGHT INTO KEMPSTON STREET, TURN RIGHT INTO VOORTREKKER STREET, PROCEED STRAIGHT AND JOIN SEVENTH STREET, TURN RIGHT INTO WEBB STREET, PROCEED STRAIGHT AND JOIN HANNEKOM STREET, TURN LEFT INTO OAK STREET, PROCEED STRAIGHT AND JOIN BENONI ROAD, TURN RIGHT INTO QUEENSBERRY STREET DROP OFF AND LOAD, TURN LEFT AND TURN RIGHT INTO HIGH ROAD, PROCEED STRAIGHT INTO GREAT NORTH ROAD DROP OFF AND LOAD, TURN RIGHT INTO BAILEY STREET DROP OFF AND LOAD, PROCEED STRAIGHT INTO STOCKROSS STREET, PROCEED STRAIGHT INTO SOUTHY STREET DROP OFF AND LOAD, PROCEED STRAIGHT INTO MAIN ROAD, PROCEED STRAIGHT INTO NORTHMEAD TAXI RANK DROP OFF AND LOAD AND RETURN BACK SAME ROUTE BACK TO BENONI LAKESIDE TAXI RANK.
- 7.1.1.3 LAKESIDE TAXI RANK (Lake Side Mall) (Origin), FOURWAY STOP BP GARAGE TEMPORARY ALLOCATED TAXI RANK (BAPSFONTEIN) (Destination) - GPEMMBTA0110(1000P21000P800051282)FROM BENONI LAKESIDE TAXI RANK LOAD, TURN RIGHT INTO VOORTREKKER STREET, PROCEED AND JOIN SEVENTH STREET, TURN RIGHT INTO FIFTH STREET, TURN LEFT INTO PRETORIA ROAD, PROCEED STRAIGHT INTO BAPSFONTEIN FOURWAY STOP BP GARAGE TEMPORARY ALLOCATED TAXI RANK DROP OFF AND LOAD AND RETURN BACK SAME ROUTE TO BENONI LAKESIDE TAXI RANK.
- 7.1.1.3 ETWATWA WEST TAXI RANK (Origin), DUNSWART STATION TAXI RANK (Destination) -GPEMMBTA0107A1(1001JI1000J300051279)FROM BARCELONA TAXI RANK LOAD,PROCEED STRAIGHT INTO TWATWA WEST TAXI RANK LOAD,PROCEED STRAIGHT INTO KOPIE MOTEBANG AVENUE,TURN RIGHT INTO HOLLFONTEIN ROAD,TURN RIGHT INTO N12,OFF RAMP INTO ATLAS ROAD, TURN RIGHT INTO COMMISIONER STREET,PROCEED STRAIGHT INTO DUNSWARD STATION TAXI RANK DROP OFF AND LOAD AND RETURN BACK SAME ROUTE TO TWATWA WEST TAXI RANK.
- 7.1.1.4 DAVEYTON CENTRAL TAXI RANK (Origin), FARAMEYER HOSPITAL ROAD TAXI RANK (Destination) -GPEMMBTA0108(1000P81000KP00051280)FROM DAVEYTON CENTRAL TAXI RANK LOAD, PROCEED STRAIGHT INTO TURTON STREET, PROCEED STRAIGHT AND JOIN LURRIE ROAD, TURN LEFT INTO KERK STREET, PROCEED STRAIGHT INTO KINGSWAY ROAD, TURN RIGHT INTO PUTFONTEIN, PROCEED STRAIGHT INTO N12, TURN LEFT INTO TOM JONES STREET, TURN RIGHT INTO GREAT NORTH ROAD, TURN LEFT INTO MAIN ROAD, TURN RIGHT INTO BAILEY ROAD, PROCEED STRAIGHT AND JOIN MERCURY STREET, TURN RIGHT INTO SOUTHY STREET, PROCEED STRAIGHT INTO KEI STREET, PROCEED STRAIGHT INTO HOSPITAL ROAD TURN LEFT INTO HOSPITAL TAXI RANK DROP OFF AND LOAD AND RETURN BACK SAME ROUTE TO DAVEYTON CENTRAL TAXI RANK.
- 7.1.1.4 ETWATWA WEST TAXI RANK (Origin), HOSPITAL ROAD TAXI RANK (NORTHMEAD) (Destination) -GPEMMBTA0106A1(1001JI1000KP00051277)FROM BARCELONA TAXI RANK LOAD,PROCEED STRAIGHT INTO ETWATWA WEST TAXI RANK LOAD,PROCEED STRAIGHT INTO KOPIE MOTEBANG AVENUE,TURN RIGHT INTO HOLLFONTEIN ROAD,TURN RIGHT INTO N12,OFF RAMP INTO SNAKE ROAD,TURN RIGHT INTO PRETORIA ROAD,TURN LEFT INTO 11TH STREET,TURN RIGHT INTO O'LLERYMEIL STREET DROP- OFF AND LOAD,PROCEED STRAIGHT INTO STOCKROS STREET,DROP OFF AND LOAD,PROCEED STRAIGHT INTO HANNEKOM STREET DROP OFF AND LOAD ALONG THE ROUTE,PROCEED STRAIGHT INTO OAKS STREET DROP OFF AND LOAD ALONG THE ROUTE,PROCEED STRAIGHT INTO GREAT NORTH ROAD DROP OFF

ALONG THE ROUTE, PROCEED STRAIGHT INTO HOSPITAL ROAD DROP OFF, PROCEED STRAIGHT INTO WEBB STREET DROP OFF, PROCEED STRAIGHT INTO HOSPITAL ROAD TAXI RANK DROP OFF AND LOAD AND RETURN BACK SAME ROUTE TO ETWATWA WEST TAXI RANK.

- 7.1.1.4 ETWATWA EAST LASVEGAS TAXI RANK (Origin), DUNSWART STATION TAXI RANK (Destination) -GPEMMBTA0107(1001JI1000J200051278)FROM ETWATWA EAST LASVEGAS TAXI RANK LOAD,PROCEED STRAIGHT INTO EISELEN STREET,TURN RIGHT INTO MADIKIZELA STREET ,PROCEED STRAIGHT AND TURN RIGHT INTO HOLLFONTEIN ROAD,TURN RIGHT INTO N12,OFF RAMP INTO ATLAS ROAD,TURN RIGHT INTO COMMISIONER STREET,PROCEED STRAIGHT INTO DUNSWARD STATION TAXI RANK DROP OFF AND LOAD AND RETURN BACK SAME ROUTE TO THWATHWA EAST LASVEGAS TAXI RANK.
- 7.1.1.4 DAVEYTON MAIN TAXI RANK (Origin), PRETORIA LONG DISTANCE TAX RANK (Destination) -GPEMMBTA0156(1000P81001FJ10051306)FROM DAVEYTON TAXI RANK LOAD,PROCEED STRAIGHT INTO EISELEN STREET,TURN LEFT INTO TURTON STREET,PROCEED STRAIGHT INTO LURRIE ROAD,TURN RIGHT INTO KERK STREET,TURN LEFT INTO GELDENHUIS STREET R32,PROCEED STRAIGHT INTO BIRCH ROAD,PROCEED STRAIGHT AND JOIN ELMA ROAD,PROCEED STRAIGHT AND JOIN THIRD STREET,TURN RIGHT INTO R23,TURN RIGHT INTO R21,PROCEED STRAIGHT INTO MANDELA DRIVE,TURN LEFT INTO BOSMAN STREET,PROCEED STRAIGHT INTO PRETORIA LONG DISTANCE TAXI RANK DROP OFF AND LOAD,AND RETURN BACK SAME ROUTE TO DAVEYTON TAXI RANK.
- 7.1.1.4 DAVEYTON CENTRAL TAXI RANK (Origin), ETWATWA EAST LASVEGAS TAXI RANK (Destination) -GPEMMBTA0158(1000P61001JI00051307)FROM DAVEYTON MAIN TAXI RANK LOAD, TURN LEFT INTO EISELEN STREET,TURN RIGHT INTO EISELEN STREET,TURN LEFT INTO KOPPIE MOTIBANG STREET DROP OFF AND LOAD,PROCEED STRAIGHT INTO LONDON CITY STREET DROP OFF AND LOAD,TURN LEFT INTO NGUNGUNYANE STREET DROP OFF AND LOD,TURN RIGHT ITO EMPILWENI STREET DROP OFF AND LOAD,PROCEED STRAIGHT INTO STATION STREET DROP OFF AND LOAD,TURN LEFT INTO EISELEN STREET DROP OFF AND LOAD,TURN LEFT INTO CHRIS HANI DRIVE DROP OFF AND LOAD, TURN RIGHT INTO MADIKIZELA ROAD DROP OFF AND LOAD,TURN RIGHT INTO GUINEA FOUL STREET DROP OFF AND LOAD,PROCEED STRAIGHT INTO MAIN STREET DROP OFF AND LOAD,TURN LEFT INTO EISELEN STREET DROP OFF AND LOAD TURN RIGHT INTO GUINEA FOUL STREET DROP OFF AND LOAD,PROCEED STRAIGHT INTO MAIN STREET DROP OFF AND LOAD,TURN LEFT INTO EISELEN STREET DROP OFF AND LOAD TURN RIGHT INTO ETWATWA EAST (LASVEGAS) TAXI RANK DROP OFF AND LOAD AND RETURN BACK SAME ROUTE TO DAVEYTON MAIN TAXI RANK.
- 7.1.1.4 MAHAMBA TAXI RANK (Origin), KINGSWAY TAXI RANK (Destination) -GPEMMBTA0154(1000BX1000P500051304)FROM APEX INDUSTRIAL TEMPORARY ALLOCATED TAXI RANK LOAD, PROCEED STRAIGHT INTO APEX STREET, TURN RIGHT INTO DE TROIT ROAD, PROCEED STRAIGHT INTO APEX ROAD, TURN LEFT INTO MAIN REEF ROAD, TURN RIGHT INTO R29, TURN LEFT INTO R51 DROP OFF AND LOAD, TURN LEFT INTO KINGSWAY TAXI RANK DROP OFF AND LOAD AND RETURN BACK SAME ROUTE TO APEX INDUSTRIAL TEMPORARY ALLOCATED TAXI RANK.,
- 7.1.1.4 BARCELONA TAXI RANK (Origin), RYNFIELD TEMPORARY ALLOCATED TAXI RANK (Destination) -GPEMMBTA0155(1000PD1203E900051305)FROM BARCELONA TAXI RANK LOAD, PROCEED STRAIGHT INTO MORGAN MTEBATEBA ROAD, PROCEED STRAIGHT INTO DURANT ROAD, PROCEED STRAIGHT INTO SPRINGS ROAD DROP OFF AND LOAD, TURN LEFT INTO PRETORIA ROAD DROP OFF AND LOAD, PROCEED STRAIGHT INTO HASSIE PARK IN RYNFIELD DROP OFF AND LOAD AND RETURN BACK SAME ROUTE TO BARCELONA TAXI RANK.
- 7.1.1.4 DUNSWART STATION TAXI RANK (Origin), KINGSWAY TAXI RANK (Destination) -GPEMMBTA0151(1000J31000P500051302)FROM DUNSWART STATION TAXI RANK LOAD, TURN LEFT INTO LINCOLN STREET, TURN RIGHT INTO BENLEY STREET, TURN LEFT INTO READING ROAD, TURN LEFT INTO LANCASTER STREET, TURN LEFT INTO R23, TURN RIGHT INTO MAIN REEF ROAD, TURN LEFT INTO R29, TURN LEFT INTO R51, DROP OFF AND LOAD, TURN LEFT INTO KINGSWAY TAXI RANK DROP OFF LOAD AND RETURN BACK SAME ROUTE TO DUNSWART STATION TAXI RANK.
- 7.1.1.4 ACTONVILLE CIRCLE TAXI RANK (Origin), KINGSWAY TAXI RANK (Destination) -GPEMMBTA0153(1000BW1000P500051303)FROM ACTONVILLE CIRCLE TAXI RANK LOAD,PROCEED STRAIGHT INTO READING ROAD,TURN LEFT INTO LANCASTER ROAD,TURN LEFT INTO R23,TURN RTGHT INTO MAIN REEF ROAD,TURN LOEFT INTO R29,TURN LEFT INTO R51, DROP OFF AND LOAD,TURN LEFT INTO KINGSWAY TAXI RANK DROP OFF AND LOAD AND RETURN BACK SAME ROUTE TO ACTONVILLE CIRCLE TAXI RANK.
- 7.1.1.4 NORTHMEAD MALL TAXI RANK (Origin), DAVEYTON MAIN TAXI RANK (Destination) -GPEMMBTA0139(1000J41000P800051300)FROM NORTHMEAD MALL TAXI RANK LOAD, PROCEED STRAIGHT INTO SECOND STREET, TURN LEFT INTO FIFTH STREET, TURN RIGHT INTO SNAKE ROAD, TURN LEFT INTO N12, OFF-RAMP AND TURN LEFT INTO R51 PAUL KRUGER ROAD, TURN RIGHT INTO KINGSWAY ROAD, TURN LEFT INTO HEALD ROAD DROP OFF AND LOAD, TURN LEFT INTO PASWANE STREET DROP OFF AND LOAD, TURN LEFT INTO NGOMANE STREET DROP OFF AND LOAD, TURN RIGHT INTO SEHOKO STREET DROP OFF AND LOAD, PROCEED STRAIGHT INTO SIGALO STREET DROP OFF AND LOAD ALONG THE ROUTE, PROCEED STRAIGHT INTO TONGA STREET DROP OFF ALONG THE ROUTE , PROCEED STRAIGHT INTO RAMZA STREET DROP OFF AND LOAD ALONG THE ROUTE, PROCEED STRAIGHT INTO RAMZA STREET DROP OFF AND LOAD ALONG THE ROUTE, PROCEED STRAIGHT INTO RAMZA STREET DROP OFF AND LOAD ALONG THE ROUTE, PROCEED STRAIGHT INTO DUNGENI STREET DROP OFF AND LOAD ALONG THE ROUTE, TURN RIGHT INTO GUMEDE STREETDROP OFF AND LOAD ALONG THE ROUTE, PROCEED

STRAIGHT INTO TURTON STREET DROP OFF AND LOAD, PROCEED STRAIGHT INTO MOCKE STREET DROP OFF AND LOAD ALONG THE ROUTE, PROCEED STRAIGHT INTO EISELEN STREET DROP OFF AND LOAD, TURN RIGHT INTO SEYISO STREET DROP OFF AND LOAD, TURN RIGHT INTO MOLOKO STREET DROP OFF AND LOAD, TURN RIGHT INTO INAMA STREET DROP OFF AND LOAD, TURN LEFT INTO EISELEN STREET DROP OFF AND LOAD ALONG THE ROUTE, PROCEED STRAIGHT INTO DAVEYTON MAIN TAXI RANK DROP OFF AND LOAD AND RETURN BACK SAME ROUTE TO NORTHMEAD MALL TAXI RANK.

- 7.1.1.5 DAVEYTON MAIN TAXI RANK (Origin), SPRINGS STATION MAIN TAXI RANK (Destination) -GPEMMBTA0142(1000P81000OS00051301)FROM DAVEYTON STATION TAXI RANK LOAD,TURN RIGHT INTO EISELEN STREET, PROCEED STRAIGHT INTO HEALD ROAD,TURN RIGHT INTO KINGSWAY ROAD,TURN LEFT INTO R51 PAUL KRUGER ROAD,TURN LEFT INTO FOURTH AVENUE DROP OFF AND LOAD,TURN RIGHT INTO FIRST AVENUE DROP OFF AND LOAD,TURN LEFT INTO FIRST STREET DROP OFF AND LOAD,PROCEED STRAIGHT INTO SPRINGS STATION TAXI RANK DROP OFF AND LOAD AND RETURN BACK SAME ROUTE TO DAVEYTON MAIN TAXI RANK.
- 7.1.1.5 Benoni Taxi Rank (Origin), Leporogong(Lebowakgomo) (Lepelle-Nkumpi Rural) (Destination) -GPEMM(BTALD)0138B(1000XP520ALB10198777)FROM BENONI STATION TAXI RANK LOAD,ITURN LEFT INTO LUTON ROAD,TURN LEFT INTO LIVERPOOL ROAD, TURN RIGHT INTO HAPUR AVENUE,TURN LEFT INTO BUNYAN STREET,PROCEED STRAIGHT AND JOIN GREAT NORTH, TURN RIGHT INTO HIGH ROAD,TURN RIGHT INTO R21,OFF-RAMP AND TURN RIGHT INTO N1, OFF-RAMP AND TURN RIGHT INTO SETTLERS, PROCEED STRAIGHT AND PASS ROADTAN, ZEBEDIELA, GROOTHOEK, TURN RIGHT TO LEBOWA-KGOMO, HABAKUK CHIKOANE TAXI RANK DROP OFF AND LOAD AND RETURN BACK SAME ROUTE TO BENONI STATION TAXI RANK.
- 7.1.1.5 BENONI STATION TAXI RANK (Origin), Polokwane Indian Centre Taxi rank (Destination) -GPEMM(BTA-LD)0137(1000P150023G10198710)BENONI STATION TAXI RANK TO POLOKWANE TAXI RANK FROM BENONI STATION TAXI RANK LOAD,TURN RIGHT INTO LUTON ROAD,TURN LEFT INTO LIVERPOOL STREET,TURN RIGHT INTO HARPUR STREET,TURN LEFT INTO BUNYAN STREET,PROCEED STRAIGHT AND JOIN GREAT NORTH,TURN RIGHT INTO HIGH ROAD,PROCEED STRAIGHT AND JOIN R23,TURN RIGHT INTO R21,OFF RAMP INTO NI NORTH,TURN LEFT INTO R101,PROCEED STRAIGHT AND PASS NABOOMSPRUIT,POTGIETERRUS,PROCEED STRAIGHT WITH R101, PROCEED STRAIGHT INTO POLOKWANE TOWNLANDS,TURN RIGHT INTO POLOKWANE TAXI RANK DROP OFF AND LOAD AND RETURN BACK SAME ROUTE TO BENONI STATION TAXI RANK.
- 7.1.1.5 DUNSWART STATION TAXI RANK (Origin), SIYABUSWA TAXI RANK (Destination) -GPEMM(BTALD)0166(1001JS10024O10198864)FROM DUNSWART STATION TAXI RANK LOAD, TURN LEFT COMMISSIONER STREET, TURN RIGHT INTO MAIN REEF ROAD PROCEED STRAIGHT AND JOIN PRINCESS AVENUE, PROCEED STRAIGHT AND JOIN NEW MODDER ROAD,TURN LEFT INTO SNAKE ROAD,PROCEED STRAIGHT AND JOIN PRETORIA ROAD, PROCEED STRAIGHT AND JOIN BAPSFONTAIN R25, TURN LEFT INTO EKANDUSTRIA R568,PROCEED STRAIGHT AND PASS KWA-MHLANGA, PROCEED STRAIGHT AND PASS VAALBANK TURN RIGHT INTO MAPHOHLA INTO SIYABUSWA TAXI RANK DROP OFF AND LOAD AND RETURN BACK SAME ROUTE TO DUNSWART STATION TAXI RANK.
- 7.1.1.5 BENONI STATION TAXI RANK (Origin), Groblersdal (Groblersdal) (Destination) -GPEMM(BTALD)0169(1000P15201NM10198865)FROM BENONI STATION TAXI RANK LOAD,TURN LEFT INTO LUTON ROAD,TURN LEFT INTO LIVERPOOL ROAD, TURN RIGHT INTO HARPUR AVENUE, TURN RIGHT INTO VOORTREKKER STREET,TURN LEFT INTO R23, PROCEED STRAIGHT AND JOIN SNAKE ROAD,PROCEED STRAIGHT AND JOIN PRETORIA ROAD R25 (BAPSFONTEIN),PROCEED STRAIGHT AND PASS BRONKHORSPRUIT,PAS VERENA,PROCEED STRAIGHT AND PAASS DENNILTON .TURNRIGHTITNO R25,PROCEED STRAIGHT AND JOIN VAN RIEBEECK STREET,TURN RIGHT INTO VOORTREKKER STREET,TURN LEFT INTO KLIP STREET INTO GROBLERSDAL TAXI RANK DROP OFF AND LOAD AND RETURN BACK SAME ROUTE TO BENONI STATION TAXI RANK.
- 7.1.1.5 BENONI STATION TAXI RANK (Origin), Piet Retief (Piet Retief) (Destination) -GPEMM(BTALD)0141(1000P18201I410198861)FROM BENONI STATION TAXI RANK LOAD, TURN LEFT INTO LUTON ROAD, TURN RIGHT INTO LIVERPOOL ROAD, TURN LEFT INTO LANCASTER ROAD,TURN LEFT INTO R23,TURN RIGHT INTO MAIN REEF ROAD, TURN RIGHT INTO R51,TURN LEFT INTO FOURTH STREET,TURN LEFT INTO R29,ERMELO ROAD,PROCEED STRAIGHT AND PASS BETHAL N17,PROCEED STRAIGHT INTO ERMELLO R29,PROCEED STRAIGHT AND TURN RIGHT INTO PIET RETIEF ,TURN RIGHT INTO VOORTREKKER STREET INTO PIET RETIEF TAXI RANK DROP OFF AND LOAD AND RETURN BACK SAME ROUTE TO BENONI STATION TAXI RANK.
- 7.1.1.5 DUNSWART STATION TAXI RANK (Origin), Dennilton (Greater Groblersdal Rural) (Destination) -GPEMM(BTALD)0145(1001JS5200UX10198863)FROM DUNSWART STATION TAXI RANK LOAD, TURN LEFT INTO

COMMISIONER STREET, TURN RIGHT INTO MAIN REEF, PROCEED STRAIGHT INTO PRINCESS, PROCEED STRAIGHT AND JOIN NEW MODDER ROAD, TURN LEFT INTO SNAKE ROAD, INTO PRETORIA ROAD, PROCEED STRAIGHT INTO R25 (BAPSFONTEIN), PROCEED STRAIGHT AND PASS BRONKHORSTPRUIT, PROCEED STRAIGHT AND PASS VERENA DROP OFF ALONG THE ROUTE, PROCEED STRAIGHT INTO DENNILTON, TURN RIGHT INTO DENNILTON TAXI RANK DROP OFF AND LOAD AND RETURN SAME ROUTE TO DUNSWART STATION AXI RANK.

- 7.1.1.5 BENONI STATION TAXI RANK (Origin), Jane Furse Taxi rank(Ngwaritsi) (Destination) -GPEMM(BTALD)0143(1000P15000ZM10198782)FROM BENONI STATION RAXI RANK LOAD TURN LEFT INOT LUTON ROAD TURN RIGHT INTO LIVERPOOL ROAD TURN LEFT IOHARPUR STREET TURN RIGHT INO VOORTREEKEER TURN LEFT IO SNAKE ROAD PROCEED STRAIGHT ADNJOIN PRETORIA ROAD PROCEED STRAIGHT INO BAPSFONTEIN R25 PROCEED STRAIGHT INTO BRONKHORSTSPRUIT PROCEES INO DENNILTON PROCEED STRAIGHT INO GROBLESDAL PROCEED INTO STRAIGHT INO MOTETEMA PROCEED STRAIGHT INO TEFELKOP PROCEED STRAIGHT INTO MOSTERLOOS PROCEED STRAIGHT INO VLEISBOOM (MALAITA) PROCEED STRAIGHT INO NEBO PROCEED STRAIGHT INO GLENCOWIE PROCEED STRAIGHT INTO JANE FURSE TAXI RANK DROP OFF AND LOAD AND RETURN BACK SME ROUTE TO BENONI STATION TAXI RANK. KRUGER ROAD R51 TURN LEFT INTO N12 WITBANK PROCEED STRAIGHT AND JOIN N4 TURN LEFT INTO R40 WHIT RIVER DROP OFF ALONG THE ROUTE PROCEED STRAIGHT WITH R40 TO RETURN BACK SAME ROUTE TO DAVEYTON CBD TAXI RANK.
- 7.1.1.5 Daveyton Central (Daveyton Central) (Origin), Burgersfort Taxi Rank (Destination) -GPEMM(BTALD)0147(1000P85000ZA10198850)FROM DAVEYTON CBD TAXI RANK LOAD ,TURN RIGHT INTO EISELEN STREET,PROCEED STRAIGHT AND JOIN HEALD STREET, TURN RIGHT INTO KINGSWAY STREET, TURN LEFT INTO PAUL KRUGER ROAD R51, TURN LEFT INTO N12 WITBANK, PROCEED STRAIGHT AND JOIN N4,PROCEED STRAIGHT AND PASS TOLL GATE,TURN LEFT INTO VAN DYKSDRIFT,TURN RIGHT INTO HOSPITAL ROAD,PROCEED STRAIGHT INTO CHURCH STREET,TURN RIGHT INTO COWAN NTULI STREET,TURN LEFT INTO MEYER STREET,PROCEED STRAIGHT INTO R555,PROCEED STRAIGHT AND PASS STEELPOORT, TURN RIGHT INTO R555,TURN LEFT INTO BURGESFORT TAXI RANK DROP OFF AND LOAD AND RETURN BACK SAME ROUTE TO DAVEYTON CBD TAXI RANK.
- 7.1.1.5 BENONI STATION TAXI RANK (Origin), Kwamhlanga (Kwamahlanga) (Destination) -GPEMM(BTALD)0101(1000P18201D610198778)FROM BENONI STATION TAXI RANK LOAD, PROCEED STRAIGHT INTO LUTON ROAD, TURN LEFT INTO LIVERPOOL ROAD, TURN RIGHT INTO HARPUR AVENUE, TURN RIGHT INTO VOORTREKKER STREET, TURN LEFT INTO RANGEVIEW ROAD, PROCEED STRAIGHT AND JOIN SNAKE ROAD, PROCEED STRAIGHT AND JOIN PRETORIA ROAD, PROCEED STRAIGHT AND JOIN R25, BAPSFONTEIN ROAD, TURN LEFT INTO R568, PROCEED STRAIGHT INTO EKANGALA DROP OFF ALONG THE ROUTE, PROCEED STRAIGHT INTO KWAMHLANGA DROP OFF ALONG THE ROUTE, PROCEED STRAIGHT AND TURN RIGHT INTO KWA MHLANGA TAXI RANK DROP OFF AND LOAD AND RETURN BACK SAME ROUTE TO BENONI STATION TAXI RANK.
- 7.1.1.6 Daveyton Central (Daveyton Central) (Origin), Umtata Main Rank (Destination) -GPEMM(BTALD)0120(1000P830014B10198779)FROM DAVEYTON CBD TAXI RANK LOAD, TURN RIGHT INTO EISELEN STREET, PROCEED STRAIGHT INTO HEALD STREET, TURN RIGHT INTO KINGSWAY ROAD, TURN LEFT INTO PAUL KRUGER ROAD R51, TURN RIGHT INTO N12, TURN LEFT INTO N1, TURN RIGHT INTO 12, PROCEED STRAIGHT AND PASS THE FOLLOWING TOWNS SASOL, KROONSTAD, VENTERSBURG, WYNBURG, BLOEMFONTEIN, RIEDERSBURG, SMITHFIELD, ROUXVILLE, PROCEED STRAIGHT INTO ALIWAL NORTH, DROP OFF, PROCEED STRAIGHT INTO JAMESTOWN DROP OFF, PROCEED STRAIGHT INTO DODRECHT DROP OFF, PROCEED STRAIGHT INTO INDWE DROP OFF, PROCEED STRAIGHT INTO ELLIOT DROP OFF, PROCEED STRAIGHT INTO CALA DROP OFF, PROCEED STRAIGHT INTO ENGCOBO, DROP OFF, PROCEED STRAIGHT INTO UMTATA EAGLES TEMPORARY ALLOCATED TAXI RANK, DROP OFF AND LOD AND RETURN BACK SAME ROUTE TO DAVEYTON CBD TAXI RANK.
- 7.1.1.6 Daveyton Central (Daveyton Central) (Origin), Umtata Main Rank (Destination) -GPEMM(BTALD)0120A1(1000P830014B10198780)FROM DAVEYTON CBD TAXI RANK LOAD, TURN RIGHT INTO EISELEN STREET, PROCEED STRAIGHT INTO HEADLD STREET, TURN RIGHT INTO KINGSWAY ROAD, TURN LEFT INTO PAUL KRUGER ROAD R51, TURN RIGHT INTO N12, PROCEED STRAIGHT AND PASS HEIDELBURG, VILLIERS, WARDEN, HARRY SMITH, ESCOURT, MOOI RIVER, HOWICK, OFF RAMP INTO R99, TURN RIGHT INTO PIETERMARITZBURG, PROCEED STRAIGHT AMND PASS THE FOLLWING TOWNS RICHMOND, IXOPO, DROP OFF, PROCEED STRAIGHT AINOT UM, ZIMKHULU TAXI RANK DROP OFF, PROCEED STRAIGHT INTO KOKSTAD, DROP OFF, PROCEED STRAIGHT INTO MOUNT AYLIFF, DROP OFF, PROCEED STRAIGHT INTO MOUNT FRERE, DROP OFF, PROCEED STRAIGHT INTO QUMBU DROP OFF, PROCEED STRAIGHT INTO TSOLO DROP OFF, PROCEED STRAIGHT AND TURN RIGHT INTO MADEIRA STREET INTO EAGLES STREET TEMPORARY ALLOCATED TAXI RANK AND RETUIRN BACK SAME ROUTE TO DAVEYTTON CBD TAXI RANK.

- 7.1.1.6 Daveyton Central (Daveyton Central) (Origin), Bushbuckridge (Bushbuckridge Rural) (Destination) -GPEMM(BTALD)0144(1000P8820AMP10198781)FROM DAVEYTON CBD TAXI RANK LOAD ,TURN RIGHT INTO EISELEN STREET,PROCEED STRAIGHT AND JOIN HEALD STREET, TURN RIGHT INTO KINGSWAY STREET, TURN LEFT INTO PAUL KRUGER ROAD R51, TURN LEFT INTO N12 WITBANK, PROCEED STRAIGHT AND JOIN N4,TURN LEFT INTO R40 WHITE RIVER,DROP OFF ALONG THE ROUTE,PROCEED STRAIGHT WITH R40 TO HAZYVIEW DROP OFF,PROCEED STRAIGHT INTO PAULIAN DRO OFF,PROCEED STRAIGHT WITH R40 TO BUSHBUCKRIDGE TAXI RANK DROP OFF AND LOAD AND RETURN BACK SAME ROUTE TO DAVEYTON CBD TAXI RANK.
- 7.1.1.6 DAVEYTON CENTRAL TAXI RANK (Origin), KING WILLIAMSTOWN TAXI RANK (Destination) -GPEMM(BTALD)1121(1001JU10024Q00198871)FROM DAVEYTON CBD TAXI RANK LOAD,TURN RIGHT INTO EISELEN STREET, PROCEED STRAIGHT INTO HEADLD STREET,TURN RIGHT INTO KINGSWAY ROAD,TURN LEFT INTO PAUL KRUGER ROAD R51, TURN LEFT INTO N1, TURN RIGHT INTO 12, PROCEED STRAIGHT AND PASS THE FOLLOWING TOWNS :SASOL, KROONSTAD, VENTERSBURG,WYNBURG,BLOEMFONTEIN, RIEDERSBURG,SMITHFIELD,ROUXVILLE,PROCEED STRAIGHT INTO ALIWAL NORTH, DROP OFF,PROCEED STRAIGHT INTO JAMESTOWN DROP OFF,PROCEED STRAIGHT INTO QUEENSTOWN DROP OFF,PROCEED STRAIGHT INTO CATHCART DROP OFF,PROCEED STRAIGHT INTO STUTTERHEIM DROP OFF,PROCEED STRAIGHT AND TURN RIGHT INTO R46,PROCEED STRAIGHT INTO KING WILLIAM STOWN, INTO KING WILLIAMSTOWN TAXI RANK DROP OFF AND LOAD AND RETURN BACK SAME ROUTE TO DAVEYTON CBD TAXI RANK.
- 7.1.1.6 DAVEYTON CENTRAL TAXI RANK (Origin), Ermelo (Ermelo) (Destination) -GPEMM(BTALD)0140(1001JU82026010198869)FROM DAVEYTON CBD TAXI RANK LOAD,TURN RIGHT INTO EISELEN STREET,PROCEED STRAIGHT AND JOIN HEALD STREET, TURN RIGHT KINGSWAY ROAD, TURN LEFT INTO PAUL KRUGER ROAD R51,TURN LEFT INTO FOURTH STREET, TURN LEFT INTO ERMELO ROAD R29 ,PROCEED STRAIGHT AND PASS BETHAL N17 ,PROCEED STRAIGHT AND TURN RIGHT INTO ERMELO TAXI RANK DROP OFF AND LOAD AND RETURN BACK SAME ROUTE TO DAVEYTON CBD TAXI RANK.
- 7.1.1.6 BENONI STATION TAXI RANK (Origin), Vryheid Taxi Rank (Destination) -GPEMM(BTALD)1133(1000P12001A410198868)BENONI STATION TAXI RANK VRYHEID TAXI RANK FROM BENONI STATION TAXI RANK LOAD, TURN RIGHT INTO LUTON ROAD, TURN RIGHT INTO LIVERPOOL STREET, TURN LEFT INTO LANCASTER ROAD, TURN RIGHT INTO R23 HEIDELBURG ROAD, TURN LEFT INTO N3, TURN LEFT INTO R23, PROCEED STRAIGHT INTO BALFOUR ROAD, PROCEED STRAIGHT INTO STANDERTON, TURN RIGHT INTO WALTER SISULU DRIVE, TURN LEFT INTO DR. NELSON MANDELA DRIVE, RETURN BACK TO R23, PROCEED STRAIGHT INTO DAN PIENAAR STREET IN VOLKRUST, TURN LEFT INTO JOUBERT STREET, TURN RIGHT INTO LAINGSNEK STREET, PROCEED STRAIGHT INTO N11, PROCEED STRAIGHT AND TURN RIGHT INTO ALLEN STREET IN NEW CASTLE, INTO NEWCASTLE TAXI RANK DROP OFF, TURN LEFT INTO ALLEN STREET, PROCEED STRAIGHT AND JOIN N11, PROCEED STRAIGHT AND TURN LEFT INTO R68, TURN LEFT INTO R621, PROCEED STRAIGHT INTO KARREL LANDMAN STREET, TURN LEFT INTO VICTORIA STREET, INTO DUNDEE TAXI RANK DROP OFF, PROCEED STRAIGHT INTO R34, PROCEED STRAIGHT AND PASS KNGSLEY, BLOODRIVER, PROCEED STRAIGHT INTO CHURH STREEET, TURNLEFT INTO VRYHEID TAXI RANK DROP OFF AND LOAD AND RETURN BACK SAME ROUTE TO BENONI STATION TAXI RANK.
- 7.1.1.6 DAVEYTON MAIN TAXI RANK (Origin), Graskop (Graskop) (Destination) -GPEMM(BTALD)0159(1001K08200XO10225148)FROM DAVEYTON TAXI RANK TO MATIBIDI TAXI RANK.

# FORWARD JOURNEY:

FROM DAVEYTON MAIN TAXI RANK, DAVEYTON, DISTRICT BENONI IN EKURHULENI METROPOLITAN MUNICIPALITY AT GAUTENG PROVINCE, PROCEED TO HEALD STREET, TURN LEFT INTO KINGSWAY AND CONTINUE WITH KINGSWAY TO THE R22 ON-RAMP. PROCEED ALONG THE R22 TO WITBANK WHERE THE R22 BECOMES THE N4. CONTINUE ON THE N4 VIA MIDDLEBURG TO BELFAST. AT BELFAST TURN ONTO THE R540 TO LYDENBURG AT LYDENBURG TURN ONTO THE R36 AND TRAVEL VIA OHRIGSTAD TO MOGABA WHERETHE VEHILCE WILL TURN ONTO R532 AND TRAVEL TO 96 MATIBIDI LOCATION, SITUATED ON ELANDSFONTEIN 435, DISTRUCT PLIGRIMS REST IN MPUMALANGA PROVINCE.

# **RETURN JOURNEY:**

FROM 96 MATIBIDI LOCATION, SITUATED ON ELANDSFONTEIN 435 DISTRICT PILGRIMS REST, THE VEHICLE WILL TRAVEL ALONG R532 TO MOGABA AND THEN TURN ONTO THE R36 AND TRAVEL VIA OHRIGSTAD TO LYDENBURG AT LYDENBURG THE VEHICLE WILL TURN ONTO THE R540 AND TRAVEL TO BELFAST AT BELFAST CONTINUE ON THE N4 VIA MIDDLEBURG PROCEED ALONG N4 TO WITBANK WHERE THE N4 BECOMES THE R22 TAKE THE R22 OFF-RAMP AND TRAVEL TO KINGSWAY AND CONTINUE WITH KINGSWAY TURNING RIGHT INTO HEALD STREET AND PROCEED TO DAVEYTON MAIN TAXI RANK, DAVEYTON DISTRICT BENONI AT EKURHULENI METROPOLITAN MUNICIPALITY IN GAUTENG PROVINCE.

# **JOHANNESBURG**

Address to which representations must be submitted: The Secretary, Local Road Transportation Board, Private Bag X12, Johannesburg, 2000, and the respective applicant.

Adres waarheen vertoë gerig moet word: Die Sekretaris, Plaaslike Padvervoerraad, Privaat Sak X12, Johannesburg, 2000, en die betrokke applikant.

Full particulars in respect of each application are open to inspection at the Local Road Transportation Board's office.

Volle besonderhede ten opsigte van elke aansoek lê ter insae by die Plaaslike Padvervoerraad se kantoor.

# EKU - NMBT 33

VOSLOORUS, 1475

5) 1 x 4 (Seating)

3) 6687 MKOTA PLACE, MARIMBA GARDENS.

Gazette Number: EKU - NMBT 33 (02 Sep 2018)

1) AOGPGP0125411 2) BONGUMUSA DAVID NCUBE 6 7108285844084

4) not available New OL

6)

7.1.) Proposed List of Routes

7.1.1.) Metered taxi

7.1.1.1. Area of Operation - The conveyance: Metered taxi service.

National Route code: Board route code:

Destination: To any where in the Republic of South Africa. (This must be in accordance with the application made before the Gauteng Provincial Regulatory Entity. ).

Origin: The operator is allowed to start the journey from number 68 Maple Street, Pomona-Kempton Park Description:

Time Tables: Not applicable

Service conditions imposed by the Gauteng Provincial Regulatory Entity:

1. This operating license is subject to all relevant provisions of the National Land Transport Act 05 of 2009, the National Land Transport Regulations of 2009, the Regulations of Gauteng Public Transport Regulatory Entity of 2011, National Road Traffic Act 93 of 1996, Regulations in terms of the National Road Traffic Act, 1996 and all the by-laws relevant to the local authorities where the operator operates.

2. A valid certificate of fitness (COF) must be submitted to the Gauteng Provincial Regulatory Entity., on an annual basis, that is, one year from the date of issue.

3. The distinguishing mark issued with the operating licence must be displayed on the vehicle at all times in the manner prescribed.

4. The operator is allowed to operate a public transport service by means of a motor vehicle which is designed, or lawfully adapted, in compliance with the National Road Traffic Act, (Act No. 93 of 1996), to carry fewer than 7 seated persons, including the driver, where that vehicle:

(a) is available for hire by hailing, by telephone or otherwise;

(b) may stand for hire at a rank as defined above; and

(c) is equipped with a sealed meter calibrated to the specific vehicle in use, in good working order, for the purpose of determining the fare payable.

5. Metered taxis may leave their defined areas of operation if:

They carry the same passengers to and from their destinations or if

the taxi returns empty.

6. The vehicle must be marked in the prescribed manner.

7. The vehicle that was approved for the operations shall not be altered without the Gauteng Provincial Regulatory Entity's approval.

8. A metered taxi may be operated at a fare not determined by the meter if the fare for the particular journey is agreed before the journey begins.

9. The authority and conditions contained herein may be reviewed at any time.

NOTE: THESE CONDITIONS MUST BE DISPLAYED WITHIN THE VEHICLE AT ALL TIMES.

- GPBRCMETKEMP(1205LY1205LY00251225)The conveyance: Metered taxi service.

National Route code:

Board route code:

Destination: To any where in the Republic of South Africa. (This must be in accordance with the application made before the Gauteng Provincial Regulatory Entity. ).

Origin: The operator is allowed to start the journey from number 68 Maple Street, Pomona-Kempton Park

Description:

Time Tables: Not applicable

Service conditions imposed by the Gauteng Provincial Regulatory Entity:

1. This operating license is subject to all relevant provisions of the National Land Transport Act 05 of 2009, the National Land Transport Regulations of 2009, the Regulations of Gauteng Public Transport Regulatory Entity of 2011, National Road Traffic Act 93 of 1996, Regulations in terms of the National Road Traffic Act, 1996 and all the by-laws relevant to the local authorities where the operator operates.

2. A valid certificate of fitness (COF) must be submitted to the Gauteng Provincial Regulatory Entity., on an annual basis, that is, one year from the date of issue.

3. The distinguishing mark issued with the operating licence must be displayed on the vehicle at all times in the manner prescribed.

4. The operator is allowed to operate a public transport service by means of a motor vehicle which is designed, or lawfully adapted, in compliance with the National Road Traffic Act, (Act No. 93 of 1996), to carry fewer than 7 seated persons, including the driver, where that vehicle:

(a) is available for hire by hailing, by telephone or otherwise;

(b) may stand for hire at a rank as defined above; and

(c) is equipped with a sealed meter calibrated to the specific vehicle in use, in good working order, for the purpose of determining the fare payable.

5. Metered taxis may leave their defined areas of operation if:

They carry the same passengers to and from their destinations or if

the taxi returns empty.

6. The vehicle must be marked in the prescribed manner.

7. The vehicle that was approved for the operations shall not be altered without the Gauteng Provincial Regulatory

Entity's approval.

8. A metered taxi may be operated at a fare not determined by the meter if the fare for the particular journey is agreed before the journey begins.

9. The authority and conditions contained herein may be reviewed at any time.

NOTE: THESÉ CONDITIONS MUST BE DISPLAYED WITHIN THE VEHICLE AT ALL TIMES.

1) AOGPGP0125411 2) A.D VAN DER BERG 7407315027086 3) PO BOX 189, MIDSTREAM ESTATE, LYTTLETON, 0140 8 5) 1 x 4 (Seating) 4) not available New OL Gazette Number: EKU - NMBT 33 (02 Sep 2018)

6)

7.1.) Proposed List of Routes

7.1.1.) Metered taxi

7.1.1.1. Area of Operation - The conveyance: Metered taxi service.

National Route code:

Board route code:

Destination: To any where in the Republic of South Africa. (This must be in accordance with the application made before the Gauteng Provincial Regulatory Entity. ).

Origin: The operator is allowed to start the journey from number 68 Maple Street, Pomona-Kempton Park

Description: Time Tables: Not applicable

Service conditions imposed by the Gauteng Provincial Regulatory Entity:

1. This operating license is subject to all relevant provisions of the National Land Transport Act 05 of 2009, the National Land Transport Regulations of 2009, the Regulations of Gauteng Public Transport Regulatory Entity of 2011, National Road Traffic Act 93 of 1996, Regulations in terms of the National Road Traffic Act, 1996 and all the by-laws relevant to the local authorities where the operator operates.

2. A valid certificate of fitness (COF) must be submitted to the Gauteng Provincial Regulatory Entity., on an annual basis, that is, one year from the date of issue.

3. The distinguishing mark issued with the operating licence must be displayed on the vehicle at all times in the manner prescribed.

4. The operator is allowed to operate a public transport service by means of a motor vehicle which is designed, or lawfully adapted, in compliance with the National Road Traffic Act, (Act No. 93 of 1996), to carry fewer than 7 seated persons, including the driver, where that vehicle:

(a) is available for hire by hailing, by telephone or otherwise;

(b) may stand for hire at a rank as defined above; and

(c) is equipped with a sealed meter calibrated to the specific vehicle in use, in good working order, for the purpose of determining the fare payable.

5. Metered taxis may leave their defined areas of operation if:

They carry the same passengers to and from their destinations or if

the taxi returns empty.

6. The vehicle must be marked in the prescribed manner.

7. The vehicle that was approved for the operations shall not be altered without the Gauteng Provincial Regulatory Entity's approval.

8. A metered taxi may be operated at a fare not determined by the meter if the fare for the particular journey is agreed before the journey begins.

9. The authority and conditions contained herein may be reviewed at any time.

NOTE: THESE CONDITIONS MUST BE DISPLAYED WITHIN THE VEHICLE AT ALL TIMES.

- GPBRCMETKEMP(1205LY1205LY00251225)The conveyance: Metered taxi service.

National Route code:

Board route code:

Destination: To any where in the Republic of South Africa. (This must be in accordance with the application made before the Gauteng Provincial Regulatory Entity. ).

Origin: The operator is allowed to start the journey from number 68 Maple Street, Pomona-Kempton Park Description:

Time Tables: Not applicable

Service conditions imposed by the Gauteng Provincial Regulatory Entity:

1. This operating license is subject to all relevant provisions of the National Land Transport Act 05 of 2009, the National Land Transport Regulations of 2009, the Regulations of Gauteng Public Transport Regulatory Entity of 2011, National Road Traffic Act 93 of 1996, Regulations in terms of the National Road Traffic Act, 1996 and all the by-laws relevant to the local authorities where the operator operates.

2. A valid certificate of fitness (COF) must be submitted to the Gauteng Provincial Regulatory Entity., on an annual basis, that is, one year from the date of issue.

3. The distinguishing mark issued with the operating licence must be displayed on the vehicle at all times in the manner

prescribed.

<sup>4</sup>. The operator is allowed to operate a public transport service by means of a motor vehicle which is designed, or lawfully adapted, in compliance with the National Road Traffic Act, (Act No. 93 of 1996), to carry fewer than 7 seated persons, including the driver, where that vehicle:

(a) is available for hire by hailing, by telephone or otherwise;

(b) may stand for hire at a rank as defined above; and

(c) is equipped with a sealed meter calibrated to the specific vehicle in use, in good working order, for the purpose of determining the fare payable.

5. Metered taxis may leave their defined areas of operation if:

They carry the same passengers to and from their destinations or if

the taxi returns empty.

6. The vehicle must be marked in the prescribed manner.

7. The vehicle that was approved for the operations shall not be altered without the Gauteng Provincial Regulatory Entity's approval.

8. A metered taxi may be operated at a fare not determined by the meter if the fare for the particular journey is agreed before the journey begins.

9. The authority and conditions contained herein may be reviewed at any time.

NOTE: THESE CONDITIONS MUST BE DISPLAYED WITHIN THE VEHICLE AT ALL TIMES.

<text><text><text><text><text><text><text><text><text><text><text><text><list-item><list-item><list-item><list-item><list-item><list-item><list-item><list-item><list-item><list-item><list-item><text><text></text></text></list-item></list-item></list-item></list-item></list-item></list-item></list-item></list-item></list-item></list-item></list-item></text></text></text></text></text></text></text></text></text></text></text></text>	1) AOGPGP012541	4 2) SAMUEL MOKWANA 9201086071086	3) 24090 ETWAT\	NA, DAVEYTON, BENONI, 1519
<ul> <li>7.1.1.) Metered taxi</li> <li>7.1.1. Area of Operation - The conveyance: Metered taxi service. National Route code: Board route code: Destination: To any where in the Republic of South Africa. (This must be in accordance with the application made before the Gauteng Provincial Regulatory Entity.). Origin: The operator is allowed to start the journey from number 68 Maple Street, Pomona-Kempton Park Description: Time Tables: Not applicable</li> <li>Service conditions imposed by the Gauteng Provincial Regulatory Entity:</li> <li>1. This operating license is subject to all relevant provisions of the National Land Transport Act 05 of 2009, the National Land Transport Regulations of 2009, the Regulators of Gauteng Public Transport Regulatory Entity of 2011, National Road Traffic Act 30 of 1996, Regulators in terms of the National Road Traffic Act, 1996 and all the byl-aws relevant to the local authorities where the operator operates.</li> <li>2. A valid certificate of fitness (COF) must be submitted to the Gauteng Provincial Regulatory Entity., on an annual basis, that is, one year from the date of issue.</li> <li>3. The distinguishing mark issued with the operating licence must be displayed on the vehicle at all times in the manner prescribed.</li> <li>4. The operator is allowed to operate a public transport service by means of a motor vehicle which is designed, or lawfully adapted, in compliance with the National Road Traffic Act, (Act No. 93 of 1996), to carry fewer than 7 seated persons, including the driver, where that vehicle:</li> <li>(a) is available for hire by Anling, by telephone or otherwise;</li> <li>(b) may stand for hire ba ranks defined above; and</li> <li>(c) is equipped with a sealed meter calibrated to the specific vehicle in use, in good working order, for the purpose of determining the fare payable.</li> <li>5. Metered taxi may be operated at a fare not determined by the meter if the fare for the particular journey is agreed before the journey begins.</li> <li>9. The vehicle that was appr</li></ul>	4) not available	New OL	, ( ),	EKU - NMBT 33 (02 Sep 2018)
<ul> <li>National Route code:</li> <li>Board route code:</li> <li>Destination: To any where in the Republic of South Africa. (This must be in accordance with the application made before the Gauteng Provincial Regulatory Entity. ).</li> <li>Origin: The operator is allowed to start the journey from number 68 Maple Street,Pomona-Kempton Park Description:</li> <li>Time Tables: Not applicable</li> <li>Service conditions imposed by the Gauteng Provincial Regulatory Entity:</li> <li>1. This operating license is subject to all relevant provisions of the National Land Transport Act 05 of 2009, the National Land Transport Regulations of 2009, the Regulations of Gauteng Public Transport Regulatory Entity of 2011, National Road Traffic Act 93 of 1996, Regulations in terms of the National Road Traffic Act, 1996 and all the by-laws relevant to the local authorities where the operator operates.</li> <li>2. A valid certificate of fitness (COP) must be submitted to the Gauteng Provincial Regulatory Entity., on an annual basis, that is, one year from the date of issue.</li> <li>3. The distinguishing mark issued with the operating licence must be displayed on the vehicle at all times in the manner prescribed.</li> <li>4. The operator is allowed to operate a public transport service by means of a motor vehicle which is designed, or lawfully adapted, in compliance with the National Road Traffic Act, (Act No. 93 of 1996), to carry fewer than 7 seated persons, including the driver, where that vehicle:</li> <li>(a) is available for hire by hailing, by telephone or otherwise;</li> <li>(b) may stand for hire at a rank as defined above; and</li> <li>(c) is equipped with a sealed meter calibrated to the specific vehicle in use, in good working order, for the purpose of determining the fare payable.</li> <li>5. Metered taxis may leave their defined areas of operation sit.</li> <li>They carry the same passengers to and from their destinations or if the taxi returns empty.</li> <li>6. The vehicle must be marked in the prescribed manner.</li></ul>	, ,			
	National Ro Board route Destination the Gauten Origin: The Description Time Table Service cor 1. This ope Land Trans Road Traffi the local au 2. A valid of that is, one 3. The disti prescribed. 4. The oper adapted, in including th (a) is availa (b) may sta (c) is equip determining 5. Metered They carry the taxi retu 6. The vehi 7. The vehi Entity's app 8. A meteres before the j 9. The auth NOTE: TH - GPBRCM National Ro Board route	pute code: a code: To any where in the Republic of South Afri g Provincial Regulatory Entity. ). operator is allowed to start the journey from s: Not applicable iditions imposed by the Gauteng Provincial I rating license is subject to all relevant provis port Regulations of 2009, the Regulations of c Act 93 of 1996, Regulations in terms of the thorities where the operator operates. pertificate of fitness (COF) must be submitted year from the date of issue. Inguishing mark issued with the operating lice rator is allowed to operate a public transport compliance with the National Road Traffic A e driver, where that vehicle: ble for hire by hailing, by telephone or other nd for hire at a rank as defined above; and ped with a sealed meter calibrated to the spi the same passengers to and from their dest trus may leave their defined areas of opera the same passengers to and from their dest irns empty. cle must be marked in the prescribed manned cle that was approved for the operations share oroval. ad taxi may be operated at a fare not determ ourney begins. ority and conditions contained herein may b ESE CONDITIONS MUST BE DISPLAYED METKEMP(1205LY1205LY00251225)The co- pute code: a code: To any where in the Republic of South Afri	ca. (This must be in a number 68 Maple S Regulatory Entity: sions of the National I f Gauteng Public Tra e National Road Traff d to the Gauteng Pro ence must be display service by means of Act, (Act No. 93 of 19 wise; ecific vehicle in use, ation if: inations or if er. all not be altered with ined by the meter if t e reviewed at any tin WITHIN THE VEHIC proveyance: Metered f	treet,Pomona-Kempton Park Land Transport Act 05 of 2009, the National nsport Regulatory Entity of 2011, National fic Act, 1996 and all the by-laws relevant to vincial Regulatory Entity., on an annual basis, ved on the vehicle at all times in the manner a motor vehicle which is designed, or lawfully 96), to carry fewer than 7 seated persons, in good working order, for the purpose of out the Gauteng Provincial Regulatory he fare for the particular journey is agreed ne. LE AT ALL TIMES. taxi service. accordance with the application made before

Origin: The operator is allowed to start the journey from number 68 Maple Street, Pomona-Kempton Park Description:

Time Tables: Not applicable

Service conditions imposed by the Gauteng Provincial Regulatory Entity:

1. This operating license is subject to all relevant provisions of the National Land Transport Act 05 of 2009, the National Land Transport Regulations of 2009, the Regulations of Gauteng Public Transport Regulatory Entity of 2011, National Road Traffic Act 93 of 1996, Regulations in terms of the National Road Traffic Act, 1996 and all the by-laws relevant to the local authorities where the operator operates.

2. A valid certificate of fitness (COF) must be submitted to the Gauteng Provincial Regulatory Entity., on an annual basis, that is, one year from the date of issue.

3. The distinguishing mark issued with the operating licence must be displayed on the vehicle at all times in the manner prescribed.

4. The operator is allowed to operate a public transport service by means of a motor vehicle which is designed, or lawfully adapted, in compliance with the National Road Traffic Act, (Act No. 93 of 1996), to carry fewer than 7 seated persons, including the driver, where that vehicle:

(a) is available for hire by hailing, by telephone or otherwise;

(b) may stand for hire at a rank as defined above; and

(c) is equipped with a sealed meter calibrated to the specific vehicle in use, in good working order, for the purpose of determining the fare payable.

5. Metered taxis may leave their defined areas of operation if:

They carry the same passengers to and from their destinations or if

the taxi returns empty.

6. The vehicle must be marked in the prescribed manner.

7. The vehicle that was approved for the operations shall not be altered without the Gauteng Provincial Regulatory Entity's approval.

8. A metered taxi may be operated at a fare not determined by the meter if the fare for the particular journey is agreed before the journey begins.

9. The authority and conditions contained herein may be reviewed at any time.

NOTE: THESE CONDITIONS MUST BE DISPLAYED WITHIN THE VEHICLE AT ALL TIMES.

1) AOGPGP012542 0	7 2) MATTHEUS GERHARDUS DUROW 8901185125086	3) 17 VYGIE AVENUE, GLENMARAIS, KEMPTON PARK, 1619
4) not available 6)	New OL	5) 1 x 4 (Seating) Gazette Number: EKU - NMBT 33 (02 Sep 2018)

#### 7.1.) Proposed List of Routes

7.1.1.) Metered taxi

7.1.1.1. Area of Operation - The conveyance: Metered taxi service.

National Route code:

Board route code:

Destination: To any where in the Republic of South Africa. (This must be in accordance with the application made before the Gauteng Provincial Regulatory Entity. ).

Origin: The operator is allowed to start the journey from number 68 Maple Street, Pomona-Kempton Park Description:

Time Tables: Not applicable

Service conditions imposed by the Gauteng Provincial Regulatory Entity:

1. This operating license is subject to all relevant provisions of the National Land Transport Act 05 of 2009, the National Land Transport Regulations of 2009, the Regulations of Gauteng Public Transport Regulatory Entity of 2011, National Road Traffic Act 93 of 1996, Regulations in terms of the National Road Traffic Act, 1996 and all the by-laws relevant to the local authorities where the operator operates.

2. A valid certificate of fitness (COF) must be submitted to the Gauteng Provincial Regulatory Entity., on an annual basis, that is, one year from the date of issue.

3. The distinguishing mark issued with the operating licence must be displayed on the vehicle at all times in the manner prescribed.

4. The operator is allowed to operate a public transport service by means of a motor vehicle which is designed, or lawfully adapted, in compliance with the National Road Traffic Act, (Act No. 93 of 1996), to carry fewer than 7 seated persons, including the driver, where that vehicle:

(a) is available for hire by hailing, by telephone or otherwise;

(b) may stand for hire at a rank as defined above; and

(c) is equipped with a sealed meter calibrated to the specific vehicle in use, in good working order, for the purpose of determining the fare payable.

5. Metered taxis may leave their defined areas of operation if:

They carry the same passengers to and from their destinations or if

the taxi returns empty.

6. The vehicle must be marked in the prescribed manner.

7. The vehicle that was approved for the operations shall not be altered without the Gauteng Provincial Regulatory

Entity's approval.

8. A metered taxi may be operated at a fare not determined by the meter if the fare for the particular journey is agreed before the journey begins.

9. The authority and conditions contained herein may be reviewed at any time.

NOTE: THESE CONDITIONS MUST BE DISPLAYED WITHIN THE VEHICLE AT ALL TIMES.

- GPBRCMETKEMP(1205LY1205LY00251225)The conveyance: Metered taxi service.

National Route code:

Board route code:

Destination: To any where in the Republic of South Africa. (This must be in accordance with the application made before the Gauteng Provincial Regulatory Entity. ).

Origin: The operator is allowed to start the journey from number 68 Maple Street, Pomona-Kempton Park

Description:

Time Tables: Not applicable

Service conditions imposed by the Gauteng Provincial Regulatory Entity:

1. This operating license is subject to all relevant provisions of the National Land Transport Act 05 of 2009, the National Land Transport Regulations of 2009, the Regulations of Gauteng Public Transport Regulatory Entity of 2011, National Road Traffic Act 93 of 1996, Regulations in terms of the National Road Traffic Act, 1996 and all the by-laws relevant to the local authorities where the operator operates.

2. A valid certificate of fitness (COF) must be submitted to the Gauteng Provincial Regulatory Entity., on an annual basis, that is, one year from the date of issue.

3. The distinguishing mark issued with the operating licence must be displayed on the vehicle at all times in the manner prescribed.

4. The operator is allowed to operate a public transport service by means of a motor vehicle which is designed, or lawfully adapted, in compliance with the National Road Traffic Act, (Act No. 93 of 1996), to carry fewer than 7 seated persons, including the driver, where that vehicle:

(a) is available for hire by hailing, by telephone or otherwise;

(b) may stand for hire at a rank as defined above; and

(c) is equipped with a sealed meter calibrated to the specific vehicle in use, in good working order, for the purpose of determining the fare payable.

5. Metered taxis may leave their defined areas of operation if:

They carry the same passengers to and from their destinations or if

the taxi returns empty.

6. The vehicle must be marked in the prescribed manner.

7. The vehicle that was approved for the operations shall not be altered without the Gauteng Provincial Regulatory Entity's approval.

8. A metered taxi may be operated at a fare not determined by the meter if the fare for the particular journey is agreed before the journey begins.

3) 1091 BALOYI STREET, MKANSI SECTION,

EKU - NMBT 33 (02 Sep 2018)

PHOMOLONG, 1619

5) 1 x 4 (Seating) Gazette Number:

9. The authority and conditions contained herein may be reviewed at any time.

NOTE: THESE CONDITIONS MUST BE DISPLAYED WITHIN THE VEHICLE AT ALL TIMES.

1) AOGPGP0125428 2)	SEDZANI EPHRAIM NEVILIMADI
7	7511055783087

4) not available New OL

6)

7.1.) Proposed List of Routes

7.1.1.) Metered taxi

7.1.1.1. Area of Operation - The conveyance: Metered taxi service.

National Route code:

Board route code:

Destination: To any where in the Republic of South Africa. (This must be in accordance with the application made before the Gauteng Provincial Regulatory Entity. ).

Origin: The operator is allowed to start the journey from number 68 Maple Street, Pomona-Kempton Park Description:

Time Tables: Not applicable

Service conditions imposed by the Gauteng Provincial Regulatory Entity:

1. This operating license is subject to all relevant provisions of the National Land Transport Act 05 of 2009, the National Land Transport Regulations of 2009, the Regulations of Gauteng Public Transport Regulatory Entity of 2011, National Road Traffic Act 93 of 1996, Regulations in terms of the National Road Traffic Act, 1996 and all the by-laws relevant to the local authorities where the operator operates.

2. A valid certificate of fitness (COF) must be submitted to the Gauteng Provincial Regulatory Entity., on an annual basis, that is, one year from the date of issue.

3. The distinguishing mark issued with the operating licence must be displayed on the vehicle at all times in the manner prescribed.

4. The operator is allowed to operate a public transport service by means of a motor vehicle which is designed, or lawfully

adapted, in compliance with the National Road Traffic Act, (Act No. 93 of 1996), to carry fewer than 7 seated persons, including the driver, where that vehicle:

(a) is available for hire by hailing, by telephone or otherwise;

(b) may stand for hire at a rank as defined above; and

(c) is equipped with a sealed meter calibrated to the specific vehicle in use, in good working order, for the purpose of determining the fare payable.

5. Metered taxis may leave their defined areas of operation if:

They carry the same passengers to and from their destinations or if

the taxi returns empty.

6. The vehicle must be marked in the prescribed manner.

7. The vehicle that was approved for the operations shall not be altered without the Gauteng Provincial Regulatory Entity's approval.

8. A metered taxi may be operated at a fare not determined by the meter if the fare for the particular journey is agreed before the journey begins.

9. The authority and conditions contained herein may be reviewed at any time.

NOTE: THESE CONDITIONS MUST BE DISPLAYED WITHIN THE VEHICLE AT ALL TIMES.

- GPBRCMETKEMP(1205LY1205LY00251225)The conveyance: Metered taxi service.

National Route code:

Board route code:

Destination: To any where in the Republic of South Africa. (This must be in accordance with the application made before the Gauteng Provincial Regulatory Entity. ).

Origin: The operator is allowed to start the journey from number 68 Maple Street, Pomona-Kempton Park

Description:

Time Tables: Not applicable

Service conditions imposed by the Gauteng Provincial Regulatory Entity:

1. This operating license is subject to all relevant provisions of the National Land Transport Act 05 of 2009, the National Land Transport Regulations of 2009, the Regulations of Gauteng Public Transport Regulatory Entity of 2011, National Road Traffic Act 93 of 1996, Regulations in terms of the National Road Traffic Act, 1996 and all the by-laws relevant to the local authorities where the operator operates.

2. A valid certificate of fitness (COF) must be submitted to the Gauteng Provincial Regulatory Entity., on an annual basis, that is, one year from the date of issue.

3. The distinguishing mark issued with the operating licence must be displayed on the vehicle at all times in the manner prescribed.

4. The operator is allowed to operate a public transport service by means of a motor vehicle which is designed, or lawfully adapted, in compliance with the National Road Traffic Act, (Act No. 93 of 1996), to carry fewer than 7 seated persons, including the driver, where that vehicle:

(a) is available for hire by hailing, by telephone or otherwise;

(b) may stand for hire at a rank as defined above; and

(c) is equipped with a sealed meter calibrated to the specific vehicle in use, in good working order, for the purpose of determining the fare payable.

5. Metered taxis may leave their defined areas of operation if:

They carry the same passengers to and from their destinations or if

the taxi returns empty.

6. The vehicle must be marked in the prescribed manner.

7. The vehicle that was approved for the operations shall not be altered without the Gauteng Provincial Regulatory Entity's approval.

8. A metered taxi may be operated at a fare not determined by the meter if the fare for the particular journey is agreed before the journey begins.

9. The authority and conditions contained herein may be reviewed at any time.

NOTE: THESE CONDITIONS MUST BE DISPLAYED WITHIN THE VEHICLE AT ALL TIMES.

1) AOGI 3	PGP0125429 2) TUMELO QUEEN I	MOLOI 83091604540 <b>85</b> 27 STERKRIVER STREET, KEMPTON PARK, EKURHULENI, 1651	
4) not av	vailable New OL	5) 1 x 4 (Seating)	
6)		Gazette Number: EKU - NMBT 33 (02 Sep 2018)	
<ul><li>7.1.) Proposed List of Routes</li><li>7.1.1.) Metered taxi</li></ul>			
7.1.1.1. Area of Operation - The conveyance: Metered taxi service. National Route code:			

Destination: To any where in the Republic of South Africa. (This must be in accordance with the application made before the Gauteng Provincial Regulatory Entity. ).

Origin: The operator is allowed to start the journey from number 68 Maple Street, Pomona-Kempton Park Description:

Time Tables: Not applicable

Service conditions imposed by the Gauteng Provincial Regulatory Entity:

1. This operating license is subject to all relevant provisions of the National Land Transport Act 05 of 2009, the National Land Transport Regulations of 2009, the Regulations of Gauteng Public Transport Regulatory Entity of 2011, National Road Traffic Act 93 of 1996, Regulations in terms of the National Road Traffic Act, 1996 and all the by-laws relevant to the local authorities where the operator operates.

2. A valid certificate of fitness (COF) must be submitted to the Gauteng Provincial Regulatory Entity., on an annual basis, that is, one year from the date of issue.

3. The distinguishing mark issued with the operating licence must be displayed on the vehicle at all times in the manner prescribed.

4. The operator is allowed to operate a public transport service by means of a motor vehicle which is designed, or lawfully adapted, in compliance with the National Road Traffic Act, (Act No. 93 of 1996), to carry fewer than 7 seated persons, including the driver, where that vehicle:

(a) is available for hire by hailing, by telephone or otherwise;

(b) may stand for hire at a rank as defined above; and

(c) is equipped with a sealed meter calibrated to the specific vehicle in use, in good working order, for the purpose of determining the fare payable.

5. Metered taxis may leave their defined areas of operation if:

They carry the same passengers to and from their destinations or if

the taxi returns empty.

6. The vehicle must be marked in the prescribed manner.

7. The vehicle that was approved for the operations shall not be altered without the Gauteng Provincial Regulatory Entity's approval.

8. A metered taxi may be operated at a fare not determined by the meter if the fare for the particular journey is agreed before the journey begins.

9. The authority and conditions contained herein may be reviewed at any time.

NOTE: THESE CONDITIONS MUST BE DISPLAYED WITHIN THE VEHICLE AT ALL TIMES.

- GPBRCMETKEMP(1205LY1205LY00251225)The conveyance: Metered taxi service.

National Route code:

Board route code:

Destination: To any where in the Republic of South Africa. (This must be in accordance with the application made before the Gauteng Provincial Regulatory Entity. ).

Origin: The operator is allowed to start the journey from number 68 Maple Street, Pomona-Kempton Park

Description:

Time Tables: Not applicable

Service conditions imposed by the Gauteng Provincial Regulatory Entity:

1. This operating license is subject to all relevant provisions of the National Land Transport Act 05 of 2009, the National Land Transport Regulations of 2009, the Regulations of Gauteng Public Transport Regulatory Entity of 2011, National Road Traffic Act 93 of 1996, Regulations in terms of the National Road Traffic Act, 1996 and all the by-laws relevant to the local authorities where the operator operates.

2. A valid certificate of fitness (COF) must be submitted to the Gauteng Provincial Regulatory Entity., on an annual basis, that is, one year from the date of issue.

3. The distinguishing mark issued with the operating licence must be displayed on the vehicle at all times in the manner prescribed.

4. The operator is allowed to operate a public transport service by means of a motor vehicle which is designed, or lawfully adapted, in compliance with the National Road Traffic Act, (Act No. 93 of 1996), to carry fewer than 7 seated persons, including the driver, where that vehicle:

(a) is available for hire by hailing, by telephone or otherwise;

(b) may stand for hire at a rank as defined above; and

(c) is equipped with a sealed meter calibrated to the specific vehicle in use, in good working order, for the purpose of determining the fare payable.

5. Metered taxis may leave their defined areas of operation if:

They carry the same passengers to and from their destinations or if

the taxi returns empty.

6. The vehicle must be marked in the prescribed manner.

7. The vehicle that was approved for the operations shall not be altered without the Gauteng Provincial Regulatory Entity's approval.

8. A metered taxi may be operated at a fare not determined by the meter if the fare for the particular journey is agreed before the journey begins.

9. The authority and conditions contained herein may be reviewed at any time.

NOTE: THESE CONDITIONS MUST BE DISPLAYED WITHIN THE VEHICLE AT ALL TIMES.

# 1) AOGPGP0125431 2) N.N JELE 8707150027086

4) not available New OL

6)

3) 377 FROM PTN 112 WATERVALSPRUIT, WATERVALSPRUIT X9, EKURHULENI, 1450

5) 1 x 4 (Seating)

Gazette Number: FKU - NMBT 33 (02 Sep 2018)

Calotto Hambon. Lite Himbi do (ol cop Loro)

~,

#### 7.1.) Proposed List of Routes

7.1.1.) Metered taxi

7.1.1.1. Area of Operation - The conveyance: Metered taxi service.

National Route code:

Board route code: Destination: To any where in the Republic of South Africa. (This must be in accordance with the application made before the Gauteng Provincial Regulatory Entity.).

Origin: The operator is allowed to start the journey from number 68 Maple Street, Pomona-Kempton Park

Description:

Time Tables: Not applicable

Service conditions imposed by the Gauteng Provincial Regulatory Entity:

1. This operating license is subject to all relevant provisions of the National Land Transport Act 05 of 2009, the National Land Transport Regulations of 2009, the Regulations of Gauteng Public Transport Regulatory Entity of 2011, National Road Traffic Act 93 of 1996, Regulations in terms of the National Road Traffic Act, 1996 and all the by-laws relevant to the local authorities where the operator operates.

2. A valid certificate of fitness (COF) must be submitted to the Gauteng Provincial Regulatory Entity., on an annual basis, that is, one year from the date of issue.

3. The distinguishing mark issued with the operating licence must be displayed on the vehicle at all times in the manner prescribed.

4. The operator is allowed to operate a public transport service by means of a motor vehicle which is designed, or lawfully adapted, in compliance with the National Road Traffic Act, (Act No. 93 of 1996), to carry fewer than 7 seated persons, including the driver, where that vehicle:

(a) is available for hire by hailing, by telephone or otherwise;

(b) may stand for hire at a rank as defined above; and

(c) is equipped with a sealed meter calibrated to the specific vehicle in use, in good working order, for the purpose of determining the fare payable.

5. Metered taxis may leave their defined areas of operation if:

They carry the same passengers to and from their destinations or if

the taxi returns empty.

6. The vehicle must be marked in the prescribed manner.

7. The vehicle that was approved for the operations shall not be altered without the Gauteng Provincial Regulatory Entity's approval.

8. A metered taxi may be operated at a fare not determined by the meter if the fare for the particular journey is agreed before the journey begins.

9. The authority and conditions contained herein may be reviewed at any time.

NOTE: THESE CONDITIONS MUST BE DISPLAYED WITHIN THE VEHICLE AT ALL TIMES.

- GPBRCMETKEMP(1205LY1205LY00251225)The conveyance: Metered taxi service.

National Route code:

Board route code:

Destination: To any where in the Republic of South Africa. (This must be in accordance with the application made before the Gauteng Provincial Regulatory Entity. ).

Origin: The operator is allowed to start the journey from number 68 Maple Street, Pomona-Kempton Park

Description:

Time Tables: Not applicable

Service conditions imposed by the Gauteng Provincial Regulatory Entity:

1. This operating license is subject to all relevant provisions of the National Land Transport Act 05 of 2009, the National Land Transport Regulations of 2009, the Regulations of Gauteng Public Transport Regulatory Entity of 2011, National Road Traffic Act 93 of 1996, Regulations in terms of the National Road Traffic Act, 1996 and all the by-laws relevant to the local authorities where the operator operates.

2. A valid certificate of fitness (COF) must be submitted to the Gauteng Provincial Regulatory Entity., on an annual basis, that is, one year from the date of issue.

3. The distinguishing mark issued with the operating licence must be displayed on the vehicle at all times in the manner prescribed.

4. The operator is allowed to operate a public transport service by means of a motor vehicle which is designed, or lawfully adapted, in compliance with the National Road Traffic Act, (Act No. 93 of 1996), to carry fewer than 7 seated persons, including the driver, where that vehicle:

(a) is available for hire by hailing, by telephone or otherwise;

(b) may stand for hire at a rank as defined above; and

(c) is equipped with a sealed meter calibrated to the specific vehicle in use, in good working order, for the purpose of determining the fare payable.

5. Metered taxis may leave their defined areas of operation if:

They carry the same passengers to and from their destinations or if

the taxi returns empty.

6. The vehicle must be marked in the prescribed manner.

7. The vehicle that was approved for the operations shall not be altered without the Gauteng Provincial Regulatory Entity's approval

8. A metered taxi may be operated at a fare not determined by the meter if the fare for the particular journey is agreed

before the journey begins. 9. The authority and conditions contained herein may be reviewed at any time. NOTE: THESE CONDITIONS MUST BE DISPLAYED WITHIN THE VEHICLE AT ALL TIMES.

1) AOGPGP0125439 2) MASEKE THOBEJANE 78062554740853) 51 GROOT LETABA RIVIER DRIVE, NORKEM PARK 4 EXTENSION 2, KEMPTON PARK, 1619			
<ol> <li>4) not available</li> <li>6)</li> </ol>	New OL	5) 1 x 8 (Seating) Gazette Number:	EKU - NMBT 33 (02 Sep 2018)
7.1.) Proposed List of	of Poutes		
7.1.1.) Metered taxi			
<ul> <li>7.1.1.) Metered taxi</li> <li>7.1.1.) Area of Open National Ro Board route Destination: the Gautene Origin: The Description: Time Tables Service con 1. This oper Land Transs Road Traffic the local au 2. A valid c that is, one 3. The distin prescribed.</li> <li>4. The open adapted, in including th (a) is availa (b) may stat (c) is equipp determining 5. Metered They carry to the taxi retu 6. The vehic 7. The vehic 7. The vehic 7. The vehic 6. The vehic 7. The vehic 9. The authn NOTE: THE</li> <li> GPBRCM National Ro Board route Destination: the Gautene Origin: The Description: Time Tables Service con 1. This oper Land Trans, Road Traffic the local au 2. A valid c that is, one 3. The distin prescribed.</li> </ul>	eration - The conveyance: Metered taxi servi ute code: To any where in the Republic of South Afric provincial Regulatory Entity. ). operator is allowed to start the journey from s: Not applicable ditions imposed by the Gauteng Provincial F rating license is subject to all relevant provis port Regulations of 2009, the Regulations of c Act 93 of 1996, Regulations in terms of the thorities where the operator operates. ertificate of fitness (COF) must be submitted year from the date of issue. nguishing mark issued with the operating license ator is allowed to operate a public transport compliance with the National Road Traffic A e driver, where that vehicle: ble for hire by hailing, by telephone or other nd for hire at a rank as defined above; and bed with a sealed meter calibrated to the spet the fare payable. taxis may leave their defined areas of operat the same passengers to and from their desti- rns empty. cle must be marked in the prescribed manne cle that was approved for the operations sha roval. d taxi may be operated at a fare not determi- burney begins. ority and conditions contained herein may be SE CONDITIONS MUST BE DISPLAYED of the Same played to start the journey from s:: Not applicable ditions imposed by the Gauteng Provincial F rating license is subject to all relevant provis port Regulations of 2009, the Regulations of c Act 93 of 1996, Regulations in terms of the thorities where the operator operates. ertificate of fitness (COF) must be submitted year from the date of issue. ertificate of fitness (COF) must be submitted year from the date of issue. engulationg mark issued with the operating license is subject to all relevant provis port Regulations of 2009, the Regulations of the of fitness (COF) must be submitted year from the date of issue. engulating mark issued with the operating license year from the date of issue. engulating mark issued with the operating license year from the date of issue.	a. (This must be in a number 68 Maple S Regulatory Entity: ons of the National I Gauteng Public Tra National Road Traff I to the Gauteng Pro ence must be display service by means of ct, (Act No. 93 of 19 vise; ecific vehicle in use, i tion if: nations or if r. II not be altered with ned by the meter if the e reviewed at any tim WITHIN THE VEHIC nveyance: Metered the ca. (This must be in a number 68 Maple S Regulatory Entity: ons of the National I Gauteng Public Tra National Road Traff I to the Gauteng Pro ence must be display service by means of	Land Transport Act 05 of 2009, the National insport Regulatory Entity of 2011, National fic Act, 1996 and all the by-laws relevant to vincial Regulatory Entity., on an annual basis, we on the vehicle at all times in the manner a motor vehicle which is designed, or lawfully 96), to carry fewer than 7 seated persons, in good working order, for the purpose of out the Gauteng Provincial Regulatory he fare for the particular journey is agreed ne. LE AT ALL TIMES. axi service. accordance with the application made before treet,Pomona-Kempton Park Land Transport Act 05 of 2009, the National nsport Regulatory Entity of 2011, National fic Act, 1996 and all the by-laws relevant to vincial Regulatory Entity., on an annual basis, we on the vehicle at all times in the manner a motor vehicle which is designed, or lawfully
	e driver, where that vehicle:		
			9

(a) is available for hire by hailing, by telephone or otherwise;

(b) may stand for hire at a rank as defined above; and

(c) is equipped with a sealed meter calibrated to the specific vehicle in use, in good working order, for the purpose of determining the fare payable.

5. Metered taxis may leave their defined areas of operation if:

They carry the same passengers to and from their destinations or if

the taxi returns empty.

6. The vehicle must be marked in the prescribed manner.

7. The vehicle that was approved for the operations shall not be altered without the Gauteng Provincial Regulatory Entity's approval.

8. A metered taxi may be operated at a fare not determined by the meter if the fare for the particular journey is agreed before the journey begins.

9. The authority and conditions contained herein may be reviewed at any time.

NOTE: THESÉ CONDITIONS MUST BE DISPLAYED WITHIN THE VEHICLE AT ALL TIMES.

 1) AOGPGP0125439 2) NE MOLABE 7408046374086
 3) 1914 DURBAN DRIVE, WELGEDACHT EXT 1, SPRINGS, 1559

 4) not available
 New OL
 5) 1 x 4 (Seating)

 6)
 Gazette Number:
 EKU - NMBT 33 (02 Sep 2018)

 7.1.) Proposed List of Routes
 7.1.1.) Metered taxi

7.1.1.1. Area of Operation - The conveyance: Metered taxi service.

National Route code: Board route code:

Destination: To any where in the Republic of South Africa. (This must be in accordance with the application made before the Gauteng Provincial Regulatory Entity. ).

Origin: The operator is allowed to start the journey from number 68 Maple Street, Pomona-Kempton Park Description:

Time Tables: Not applicable

Service conditions imposed by the Gauteng Provincial Regulatory Entity:

1. This operating license is subject to all relevant provisions of the National Land Transport Act 05 of 2009, the National Land Transport Regulations of 2009, the Regulations of Gauteng Public Transport Regulatory Entity of 2011, National Road Traffic Act 93 of 1996, Regulations in terms of the National Road Traffic Act, 1996 and all the by-laws relevant to the local authorities where the operator operates.

2. A valid certificate of fitness (COF) must be submitted to the Gauteng Provincial Regulatory Entity., on an annual basis, that is, one year from the date of issue.

3. The distinguishing mark issued with the operating licence must be displayed on the vehicle at all times in the manner prescribed.

4. The operator is allowed to operate a public transport service by means of a motor vehicle which is designed, or lawfully adapted, in compliance with the National Road Traffic Act, (Act No. 93 of 1996), to carry fewer than 7 seated persons, including the driver, where that vehicle:

(a) is available for hire by hailing, by telephone or otherwise;

(b) may stand for hire at a rank as defined above; and

(c) is equipped with a sealed meter calibrated to the specific vehicle in use, in good working order, for the purpose of determining the fare payable.

5. Metered taxis may leave their defined areas of operation if:

They carry the same passengers to and from their destinations or if

the taxi returns empty.

6. The vehicle must be marked in the prescribed manner.

7. The vehicle that was approved for the operations shall not be altered without the Gauteng Provincial Regulatory Entity's approval.

8. A metered taxi may be operated at a fare not determined by the meter if the fare for the particular journey is agreed before the journey begins.

9. The authority and conditions contained herein may be reviewed at any time.

NOTE: THESE CONDITIONS MUST BE DISPLAYED WITHIN THE VEHICLE AT ALL TIMES.

- GPBRCMETKEMP(1205LY1205LY00251225)The conveyance: Metered taxi service.

National Route code:

Board route code:

Destination: To any where in the Republic of South Africa. (This must be in accordance with the application made before the Gauteng Provincial Regulatory Entity. ).

Origin: The operator is allowed to start the journey from number 68 Maple Street, Pomona-Kempton Park

Description:

Time Tables: Not applicable

Service conditions imposed by the Gauteng Provincial Regulatory Entity:

1. This operating license is subject to all relevant provisions of the National Land Transport Act 05 of 2009, the National Land Transport Regulations of 2009, the Regulations of Gauteng Public Transport Regulatory Entity of 2011, National Road Traffic Act 93 of 1996, Regulations in terms of the National Road Traffic Act, 1996 and all the by-laws relevant to the local authorities where the operator operates.

2. A valid certificate of fitness (COF) must be submitted to the Gauteng Provincial Regulatory Entity., on an annual basis, that is, one year from the date of issue.

3. The distinguishing mark issued with the operating licence must be displayed on the vehicle at all times in the manner prescribed.

4. The operator is allowed to operate a public transport service by means of a motor vehicle which is designed, or lawfully adapted, in compliance with the National Road Traffic Act, (Act No. 93 of 1996), to carry fewer than 7 seated persons, including the driver, where that vehicle:

(a) is available for hire by hailing, by telephone or otherwise;

(b) may stand for hire at a rank as defined above; and

(c) is equipped with a sealed meter calibrated to the specific vehicle in use, in good working order, for the purpose of determining the fare payable.

5. Metered taxis may leave their defined areas of operation if:

They carry the same passengers to and from their destinations or if

the taxi returns empty.

6. The vehicle must be marked in the prescribed manner.

7. The vehicle that was approved for the operations shall not be altered without the Gauteng Provincial Regulatory Entity's approval.

8. A metered taxi may be operated at a fare not determined by the meter if the fare for the particular journey is agreed before the journey begins.

9. The authority and conditions contained herein may be reviewed at any time.

NOTE: THESE CONDITIONS MUST BE DISPLAYED WITHIN THE VEHICLE AT ALL TIMES.

1) AOGPGP0125439 2) ITUMELENG ADOLF KEKANA 3) 1820 KENOSI STREET, EXT 3, VOSLOORUS, 1475 9506085564083 9 New OL 4) not available 5) 1 x 4 (Seating) Gazette Number: EKU - NMBT 33 (02 Sep 2018) 6) 7.1.) Proposed List of Routes 7.1.1.) Metered taxi 7.1.1.1. Area of Operation - The conveyance: Metered taxi service. National Route code: Board route code: Destination: To any where in the Republic of South Africa. (This must be in accordance with the application made before the Gauteng Provincial Regulatory Entity. ). Origin: The operator is allowed to start the journey from number 68 Maple Street, Pomona-Kempton Park Description: Time Tables: Not applicable Service conditions imposed by the Gauteng Provincial Regulatory Entity: 1. This operating license is subject to all relevant provisions of the National Land Transport Act 05 of 2009, the National Land Transport Regulations of 2009, the Regulations of Gauteng Public Transport Regulatory Entity of 2011, National Road Traffic Act 93 of 1996, Regulations in terms of the National Road Traffic Act, 1996 and all the by-laws relevant to the local authorities where the operator operates. 2. A valid certificate of fitness (COF) must be submitted to the Gauteng Provincial Regulatory Entity., on an annual basis, that is, one year from the date of issue. 3. The distinguishing mark issued with the operating licence must be displayed on the vehicle at all times in the manner prescribed. 4. The operator is allowed to operate a public transport service by means of a motor vehicle which is designed, or lawfully

adapted, in compliance with the National Road Traffic Act, (Act No. 93 of 1996), to carry fewer than 7 seated persons, including the driver, where that vehicle:

(a) is available for hire by hailing, by telephone or otherwise;

(b) may stand for hire at a rank as defined above; and

(c) is equipped with a sealed meter calibrated to the specific vehicle in use, in good working order, for the purpose of determining the fare payable.

5. Metered taxis may leave their defined areas of operation if:

They carry the same passengers to and from their destinations or if

the taxi returns empty.

6. The vehicle must be marked in the prescribed manner.

7. The vehicle that was approved for the operations shall not be altered without the Gauteng Provincial Regulatory Entity's approval.

8. A metered taxi may be operated at a fare not determined by the meter if the fare for the particular journey is agreed before the journey begins.

9. The authority and conditions contained herein may be reviewed at any time.

NOTE: THESE CONDITIONS MUST BE DISPLAYED WITHIN THE VEHICLE AT ALL TIMES.

- GPBRCMETKEMP(1205LY1205LY00251225)The conveyance: Metered taxi service.

National Route code: Board route code:

Destination: To any where in the Republic of South Africa. (This must be in accordance with the application made before the Gauteng Provincial Regulatory Entity. ).

Origin: The operator is allowed to start the journey from number 68 Maple Street, Pomona-Kempton Park

Description:

Time Tables: Not applicable

Service conditions imposed by the Gauteng Provincial Regulatory Entity:

1. This operating license is subject to all relevant provisions of the National Land Transport Act 05 of 2009, the National Land Transport Regulations of 2009, the Regulations of Gauteng Public Transport Regulatory Entity of 2011, National Road Traffic Act 93 of 1996, Regulations in terms of the National Road Traffic Act, 1996 and all the by-laws relevant to the local authorities where the operator operates.

2. A valid certificate of fitness (COF) must be submitted to the Gauteng Provincial Regulatory Entity., on an annual basis, that is, one year from the date of issue.

3. The distinguishing mark issued with the operating licence must be displayed on the vehicle at all times in the manner prescribed.

4. The operator is allowed to operate a public transport service by means of a motor vehicle which is designed, or lawfully adapted, in compliance with the National Road Traffic Act, (Act No. 93 of 1996), to carry fewer than 7 seated persons, including the driver, where that vehicle:

(a) is available for hire by hailing, by telephone or otherwise;

(b) may stand for hire at a rank as defined above; and

(c) is equipped with a sealed meter calibrated to the specific vehicle in use, in good working order, for the purpose of determining the fare payable.

5. Metered taxis may leave their defined areas of operation if:

They carry the same passengers to and from their destinations or if

the taxi returns empty.

6. The vehicle must be marked in the prescribed manner.

7. The vehicle that was approved for the operations shall not be altered without the Gauteng Provincial Regulatory Entity's approval.

8. A metered taxi may be operated at a fare not determined by the meter if the fare for the particular journey is agreed before the journey begins.

9. The authority and conditions contained herein may be reviewed at any time.

NOTE: THESE CONDITIONS MUST BE DISPLAYED WITHIN THE VEHICLE AT ALL TIMES.

1) AOGPGP0125447 2) MUSAWENKOSI ALBERTYN MASUKU 3) 12 BUHLE STREET, COMMERCIA EXT9, KEMPTON 7303156686082 PARK, 1619 4) not available New OL 5) 1 x 4 (Seating) Gazette Number: EKU - NMBT 33 (02 Sep 2018)

6)

#### 7.1.) Proposed List of Routes

7.1.1.) Metered taxi

7.1.1.1. Area of Operation - The conveyance: Metered taxi service.

National Route code:

Board route code:

Destination: To any where in the Republic of South Africa. (This must be in accordance with the application made before the Gauteng Provincial Regulatory Entity. ).

Origin: The operator is allowed to start the journey from number 68 Maple Street, Pomona-Kempton Park Description:

Time Tables: Not applicable

Service conditions imposed by the Gauteng Provincial Regulatory Entity:

1. This operating license is subject to all relevant provisions of the National Land Transport Act 05 of 2009, the National Land Transport Regulations of 2009, the Regulations of Gauteng Public Transport Regulatory Entity of 2011, National Road Traffic Act 93 of 1996, Regulations in terms of the National Road Traffic Act, 1996 and all the by-laws relevant to the local authorities where the operator operates.

2. A valid certificate of fitness (COF) must be submitted to the Gauteng Provincial Regulatory Entity., on an annual basis, that is, one year from the date of issue.

3. The distinguishing mark issued with the operating licence must be displayed on the vehicle at all times in the manner prescribed.

4. The operator is allowed to operate a public transport service by means of a motor vehicle which is designed, or lawfully adapted, in compliance with the National Road Traffic Act, (Act No. 93 of 1996), to carry fewer than 7 seated persons, including the driver, where that vehicle:

(a) is available for hire by hailing, by telephone or otherwise;

(b) may stand for hire at a rank as defined above; and

(c) is equipped with a sealed meter calibrated to the specific vehicle in use, in good working order, for the purpose of determining the fare payable.

5. Metered taxis may leave their defined areas of operation if:

They carry the same passengers to and from their destinations or if

the taxi returns empty.

6. The vehicle must be marked in the prescribed manner.

7. The vehicle that was approved for the operations shall not be altered without the Gauteng Provincial Regulatory Entity's approval.

8. A metered taxi may be operated at a fare not determined by the meter if the fare for the particular journey is agreed before the journey begins.

9. The authority and conditions contained herein may be reviewed at any time.

NOTE: THESE CONDITIONS MUST BE DISPLAYED WITHIN THE VEHICLE AT ALL TIMES.

- GPBRCMETKEMP(1205LY1205LY00251225)The conveyance: Metered taxi service.

National Route code:

Board route code:

Destination: To any where in the Republic of South Africa. (This must be in accordance with the application made before the Gauteng Provincial Regulatory Entity. ).

Origin: The operator is allowed to start the journey from number 68 Maple Street, Pomona-Kempton Park

Description:

Time Tables: Not applicable

Service conditions imposed by the Gauteng Provincial Regulatory Entity:

1. This operating license is subject to all relevant provisions of the National Land Transport Act 05 of 2009, the National Land Transport Regulations of 2009, the Regulations of Gauteng Public Transport Regulatory Entity of 2011, National Road Traffic Act 93 of 1996, Regulations in terms of the National Road Traffic Act, 1996 and all the by-laws relevant to the local authorities where the operator operates.

2. A valid certificate of fitness (COF) must be submitted to the Gauteng Provincial Regulatory Entity., on an annual basis, that is, one year from the date of issue.

3. The distinguishing mark issued with the operating licence must be displayed on the vehicle at all times in the manner prescribed.

4. The operator is allowed to operate a public transport service by means of a motor vehicle which is designed, or lawfully adapted, in compliance with the National Road Traffic Act, (Act No. 93 of 1996), to carry fewer than 7 seated persons, including the driver, where that vehicle:

(a) is available for hire by hailing, by telephone or otherwise;

(b) may stand for hire at a rank as defined above; and

(c) is equipped with a sealed meter calibrated to the specific vehicle in use, in good working order, for the purpose of determining the fare payable.

5. Metered taxis may leave their defined areas of operation if:

They carry the same passengers to and from their destinations or if

the taxi returns empty.

6. The vehicle must be marked in the prescribed manner.

7. The vehicle that was approved for the operations shall not be altered without the Gauteng Provincial Regulatory Entity's approval.

8. A metered taxi may be operated at a fare not determined by the meter if the fare for the particular journey is agreed before the journey begins.

9. The authority and conditions contained herein may be reviewed at any time.

NOTE: THESE CONDITIONS MUST BE DISPLAYED WITHIN THE VEHICLE AT ALL TIMES.

1) AOGPGP0125452 2) JAN NTHEBEREBE KEKANA	<ol><li>4098 TRY AGAIN STREET, TEMBISA, KEMPTON</li></ol>
4 8409025864088	PARK, 1632
4) not available New OL	5) 1 x 4 (Seating)
6)	Gazette Number: EKU - NMBT 33 (02 Sep 2018)

### 7.1.) Proposed List of Routes

7.1.1.) Metered taxi

7.1.1.1. Area of Operation - The conveyance: Metered taxi service.

National Route code:

Board route code:

Destination: To any where in the Republic of South Africa. (This must be in accordance with the application made before the Gauteng Provincial Regulatory Entity. ).

Origin: The operator is allowed to start the journey from number 68 Maple Street, Pomona-Kempton Park

Description:

Time Tables: Not applicable

Service conditions imposed by the Gauteng Provincial Regulatory Entity:

1. This operating license is subject to all relevant provisions of the National Land Transport Act 05 of 2009, the National Land Transport Regulations of 2009, the Regulations of Gauteng Public Transport Regulatory Entity of 2011, National

Road Traffic Act 93 of 1996, Regulations in terms of the National Road Traffic Act, 1996 and all the by-laws relevant to the local authorities where the operator operates.

2. A valid certificate of fitness (COF) must be submitted to the Gauteng Provincial Regulatory Entity., on an annual basis, that is, one year from the date of issue.

The distinguishing mark issued with the operating licence must be displayed on the vehicle at all times in the manner prescribed.

4. The operator is allowed to operate a public transport service by means of a motor vehicle which is designed, or lawfully adapted, in compliance with the National Road Traffic Act, (Act No. 93 of 1996), to carry fewer than 7 seated persons, including the driver, where that vehicle:

(a) is available for hire by hailing, by telephone or otherwise;

(b) may stand for hire at a rank as defined above; and

(c) is equipped with a sealed meter calibrated to the specific vehicle in use, in good working order, for the purpose of determining the fare payable.

5. Metered taxis may leave their defined areas of operation if:

They carry the same passengers to and from their destinations or if

the taxi returns empty.

6. The vehicle must be marked in the prescribed manner.

7. The vehicle that was approved for the operations shall not be altered without the Gauteng Provincial Regulatory Entity's approval.

8. A metered taxi may be operated at a fare not determined by the meter if the fare for the particular journey is agreed before the journey begins.

9. The authority and conditions contained herein may be reviewed at any time.

NOTE: THESE CONDITIONS MUST BE DISPLAYED WITHIN THE VEHICLE AT ALL TIMES.

- GPBRCMETKEMP(1205LY1205LY00251225)The conveyance: Metered taxi service.

National Route code:

Board route code:

Destination: To any where in the Republic of South Africa. (This must be in accordance with the application made before the Gauteng Provincial Regulatory Entity. ).

Origin: The operator is allowed to start the journey from number 68 Maple Street, Pomona-Kempton Park

Description:

Time Tables: Not applicable

Service conditions imposed by the Gauteng Provincial Regulatory Entity:

1. This operating license is subject to all relevant provisions of the National Land Transport Act 05 of 2009, the National Land Transport Regulations of 2009, the Regulations of Gauteng Public Transport Regulatory Entity of 2011, National Road Traffic Act 93 of 1996, Regulations in terms of the National Road Traffic Act, 1996 and all the by-laws relevant to the local authorities where the operator operates.

2. A valid certificate of fitness (COF) must be submitted to the Gauteng Provincial Regulatory Entity., on an annual basis, that is, one year from the date of issue.

3. The distinguishing mark issued with the operating licence must be displayed on the vehicle at all times in the manner prescribed.

4. The operator is allowed to operate a public transport service by means of a motor vehicle which is designed, or lawfully adapted, in compliance with the National Road Traffic Act, (Act No. 93 of 1996), to carry fewer than 7 seated persons, including the driver, where that vehicle:

(a) is available for hire by hailing, by telephone or otherwise;

(b) may stand for hire at a rank as defined above; and

(c) is equipped with a sealed meter calibrated to the specific vehicle in use, in good working order, for the purpose of determining the fare payable.

5. Metered taxis may leave their defined areas of operation if:

They carry the same passengers to and from their destinations or if

the taxi returns empty.

6. The vehicle must be marked in the prescribed manner.

7. The vehicle that was approved for the operations shall not be altered without the Gauteng Provincial Regulatory Entity's approval.

8. A metered taxi may be operated at a fare not determined by the meter if the fare for the particular journey is agreed before the journey begins.

9. The authority and conditions contained herein may be reviewed at any time.

NOTE: THESE CONDITIONS MUST BE DISPLAYED WITHIN THE VEHICLE AT ALL TIMES.

1) AOGPGP0125453 2) NICKOLUS THEATRE GESHON		3) 2362 VUMA ST	REET, LEKOKO SECTION,
3 VILAK	AZI 6011235647089	PHOMOLONG,	1632
4) not available New OL		5) 1 x 10 (Seating)	)
6)		Gazette Number:	EKU - NMBT 33 (02 Sep 2018)

7.1.) Proposed List of Routes

7.1.1.) Scholar Transport

- 7.1.1.1. Tembisa (Midrand/Rabie Ridge/Ivory Park) (Origin), Tembisa (Midrand/Rabie Ridge/Ivory Park) (Destination) GPBRCEDUVILAKAZINTG(1205LZ1205LZ00289560)The conveyance of Education service:
  - National Route code:
  - Board route code:
  - Destination: BERTHARRY ENGLISH PRIVATE SCHOOL.
  - Origin: TEMBISA .

Description: The Education service is specifically for the conveyance of learners, students, pre-school children, and supervisors between places of residence (their) and Education, institutions.

Time Tables: The schedules for this service is as follows:

- Departure times:06:00AM AND 07:25AM
- Return times:14:00PM AND 16:00PM

Service conditions imposed by the Gauteng Provincial Regulatory Entity:

1. This operating license is subject to all relevant provisions of the National Land Transport Act 05 of 2009, the National Land Transport Regulations of 2009, the Regulations of Gauteng Public Transport Regulatory Entity of 2011, National Road Traffic Act 93 of 1996, Regulations in terms of the National Road Traffic Act, 1996 and all the by-laws relevant to the local authorities where the operator operates.

2. A valid certificate of fitness (COF) must be submitted to the Board on an annual basis, that is, one year from the date of issue.

3. The distinguishing mark issued with the operating licence must be displayed on the vehicle at all times in the manner prescribed.

4. The operator is also allowed to transport individuals or groups of passengers (Learners and educators) to and from their educational institution on unscheduled trips that are concerned exclusively with education-related activities.
5. The holder of this operating licence must have in their vehicle, at all times, a completed passenger list reflecting the name, contact person, contact number and address of each passenger.

6. The vehicle that was approved for the operations shall not be altered without the Gauteng Provincial Regulatory Entity approval.

7. The authority and conditions contained herein may be reviewed at any time.

NOTE: THESE CONDITIONS MUST BE DISPLAYED WITHIN THE VEHICLE AT ALL TIMES.

1) AOGPGP0125454 4	2) MOTSATSI SYLVIA MAHLATJI 7912150325081	<ol> <li>6 MOTHLO AVE PARK, 1619</li> </ol>	ENUE, BIRCH ACRES, KEMPTON
<ol><li>not available</li></ol>	New OL	5) 1 x 4 (Seating)	
6)		Gazette Number:	EKU - NMBT 33 (02 Sep 2018)
7.1.) Proposed List c 7.1.1.) Metered taxi	f Routes		

7.1.1.1. Area of Operation - The conveyance: Metered taxi service.

National Route code:

Board route code:

Destination: To any where in the Republic of South Africa. (This must be in accordance with the application made before the Gauteng Provincial Regulatory Entity. ).

Origin: The operator is allowed to start the journey from number 68 Maple Street, Pomona-Kempton Park

Description:

Time Tables: Not applicable

Service conditions imposed by the Gauteng Provincial Regulatory Entity:

1. This operating license is subject to all relevant provisions of the National Land Transport Act 05 of 2009, the National Land Transport Regulations of 2009, the Regulations of Gauteng Public Transport Regulatory Entity of 2011, National Road Traffic Act 93 of 1996, Regulations in terms of the National Road Traffic Act, 1996 and all the by-laws relevant to the local authorities where the operator operates.

2. A valid certificate of fitness (COF) must be submitted to the Gauteng Provincial Regulatory Entity., on an annual basis, that is, one year from the date of issue.

3. The distinguishing mark issued with the operating licence must be displayed on the vehicle at all times in the manner prescribed.

4. The operator is allowed to operate a public transport service by means of a motor vehicle which is designed, or lawfully adapted, in compliance with the National Road Traffic Act, (Act No. 93 of 1996), to carry fewer than 7 seated persons, including the driver, where that vehicle:

(a) is available for hire by hailing, by telephone or otherwise;

(b) may stand for hire at a rank as defined above; and

(c) is equipped with a sealed meter calibrated to the specific vehicle in use, in good working order, for the purpose of determining the fare payable.

5. Metered taxis may leave their defined areas of operation if:

They carry the same passengers to and from their destinations or if

the taxi returns empty.

6. The vehicle must be marked in the prescribed manner.

7. The vehicle that was approved for the operations shall not be altered without the Gauteng Provincial Regulatory Entity's approval.

8. A metered taxi may be operated at a fare not determined by the meter if the fare for the particular journey is agreed before the journey begins.

9. The authority and conditions contained herein may be reviewed at any time.

NOTE: THESE CONDITIONS MUST BE DISPLAYED WITHIN THE VEHICLE AT ALL TIMES.

- GPBRCMETKEMP(1205LY1205LY00251225)The conveyance: Metered taxi service. National Route code:

Board route code:

Destination: To any where in the Republic of South Africa. (This must be in accordance with the application made before the Gauteng Provincial Regulatory Entity. ).

Origin: The operator is allowed to start the journey from number 68 Maple Street, Pomona-Kempton Park Description:

Time Tables: Not applicable

Service conditions imposed by the Gauteng Provincial Regulatory Entity:

1. This operating license is subject to all relevant provisions of the National Land Transport Act 05 of 2009, the National Land Transport Regulations of 2009, the Regulations of Gauteng Public Transport Regulatory Entity of 2011, National Road Traffic Act 93 of 1996, Regulations in terms of the National Road Traffic Act, 1996 and all the by-laws relevant to the local authorities where the operator operates.

2. A valid certificate of fitness (COF) must be submitted to the Gauteng Provincial Regulatory Entity., on an annual basis, that is one year from the date of issue

3. The distinguishing mark issued with the operating licence must be displayed on the vehicle at all times in the manner prescribed.

4. The operator is allowed to operate a public transport service by means of a motor vehicle which is designed, or lawfully adapted, in compliance with the National Road Traffic Act, (Act No. 93 of 1996), to carry fewer than 7 seated persons, including the driver, where that vehicle:

(a) is available for hire by hailing, by telephone or otherwise;

(b) may stand for hire at a rank as defined above; and

(c) is equipped with a sealed meter calibrated to the specific vehicle in use, in good working order, for the purpose of determining the fare payable.

5. Metered taxis may leave their defined areas of operation if:

They carry the same passengers to and from their destinations or if

the taxi returns empty.

6. The vehicle must be marked in the prescribed manner.

7. The vehicle that was approved for the operations shall not be altered without the Gauteng Provincial Regulatory Entity's approval.

8. A metered taxi may be operated at a fare not determined by the meter if the fare for the particular journey is agreed before the journey begins.

9. The authority and conditions contained herein may be reviewed at any time.

NOTE: THESE CONDITIONS MUST BE DISPLAYED WITHIN THE VEHICLE AT ALL TIMES.

1) AOGPGP0125455 2) CALI JIMMY RANGANI 83091957330813) 20129 INGOLWANE STREET, EXT 30 VOSLOORUS, BOKSBURG, 1475 New OL 5) 1 x 4 (Seating)

4) not available

6)

7.1.) Proposed List of Routes

7.1.1.) Metered taxi

7.1.1.1. Area of Operation - The conveyance: Metered taxi service.

National Route code:

Board route code:

Destination: To any where in the Republic of South Africa. (This must be in accordance with the application made before the Gauteng Provincial Regulatory Entity. ).

Gazette Number: EKU - NMBT 33 (02 Sep 2018)

Origin: The operator is allowed to start the journey from number 68 Maple Street, Pomona-Kempton Park

Description:

Time Tables: Not applicable

Service conditions imposed by the Gauteng Provincial Regulatory Entity:

1. This operating license is subject to all relevant provisions of the National Land Transport Act 05 of 2009, the National Land Transport Regulations of 2009, the Regulations of Gauteng Public Transport Regulatory Entity of 2011, National Road Traffic Act 93 of 1996, Regulations in terms of the National Road Traffic Act, 1996 and all the by-laws relevant to the local authorities where the operator operates.

2. A valid certificate of fitness (COF) must be submitted to the Gauteng Provincial Regulatory Entity., on an annual basis, that is, one year from the date of issue.

3. The distinguishing mark issued with the operating licence must be displayed on the vehicle at all times in the manner prescribed.

4. The operator is allowed to operate a public transport service by means of a motor vehicle which is designed, or lawfully adapted, in compliance with the National Road Traffic Act, (Act No. 93 of 1996), to carry fewer than 7 seated persons,

including the driver, where that vehicle:

(a) is available for hire by hailing, by telephone or otherwise;

(b) may stand for hire at a rank as defined above; and

(c) is equipped with a sealed meter calibrated to the specific vehicle in use, in good working order, for the purpose of determining the fare payable.

5. Metered taxis may leave their defined areas of operation if:

They carry the same passengers to and from their destinations or if

the taxi returns empty.

6. The vehicle must be marked in the prescribed manner.

7. The vehicle that was approved for the operations shall not be altered without the Gauteng Provincial Regulatory Entity's approval.

8. A metered taxi may be operated at a fare not determined by the meter if the fare for the particular journey is agreed before the journey begins.

9. The authority and conditions contained herein may be reviewed at any time.

NOTE: THESE CONDITIONS MUST BE DISPLAYED WITHIN THE VEHICLE AT ALL TIMES.

- GPBRCMETKEMP(1205LY1205LY00251225)The conveyance: Metered taxi service.

National Route code:

Board route code:

Destination: To any where in the Republic of South Africa. (This must be in accordance with the application made before the Gauteng Provincial Regulatory Entity. ).

Origin: The operator is allowed to start the journey from number 68 Maple Street, Pomona-Kempton Park Description:

Time Tables: Not applicable

Service conditions imposed by the Gauteng Provincial Regulatory Entity:

1. This operating license is subject to all relevant provisions of the National Land Transport Act 05 of 2009, the National Land Transport Regulations of 2009, the Regulations of Gauteng Public Transport Regulatory Entity of 2011, National Road Traffic Act 93 of 1996, Regulations in terms of the National Road Traffic Act, 1996 and all the by-laws relevant to the local authorities where the operator operates.

2. A valid certificate of fitness (COF) must be submitted to the Gauteng Provincial Regulatory Entity., on an annual basis, that is, one year from the date of issue.

3. The distinguishing mark issued with the operating licence must be displayed on the vehicle at all times in the manner prescribed.

4. The operator is allowed to operate a public transport service by means of a motor vehicle which is designed, or lawfully adapted, in compliance with the National Road Traffic Act, (Act No. 93 of 1996), to carry fewer than 7 seated persons, including the driver, where that vehicle:

(a) is available for hire by hailing, by telephone or otherwise;

(b) may stand for hire at a rank as defined above; and

(c) is equipped with a sealed meter calibrated to the specific vehicle in use, in good working order, for the purpose of determining the fare payable.

5. Metered taxis may leave their defined areas of operation if:

They carry the same passengers to and from their destinations or if

the taxi returns empty.

6. The vehicle must be marked in the prescribed manner.

7. The vehicle that was approved for the operations shall not be altered without the Gauteng Provincial Regulatory Entity's approval.

8. A metered taxi may be operated at a fare not determined by the meter if the fare for the particular journey is agreed before the journey begins.

9. The authority and conditions contained herein may be reviewed at any time.

NOTE: THESE CONDITIONS MUST BE DISPLAYED WITHIN THE VEHICLE AT ALL TIMES.

1) AOGPGP0125457 2) BZ SIBANYONI 8304090437086	<ol> <li>7/2472 ESSELEN PARK, EXTENSION 3, TEMBISA,</li></ol>
0	1632
<ul><li>4) not available New OL</li><li>6)</li></ul>	5) 1 x 4 (Seating) Gazette Number: EKU - NMBT 33 (02 Sep 2018)

7.1.) Proposed List of Routes

7.1.1.) Metered taxi

7.1.1.1. Area of Operation - The conveyance: Metered taxi service.

National Route code: Board route code:

Destination: To any where in the Republic of South Africa. (This must be in accordance with the application made before the Gauteng Provincial Regulatory Entity.).

Origin: The operator is allowed to start the journey from number 68 Maple Street, Pomona-Kempton Park

Description:

Time Tables: Not applicable

Service conditions imposed by the Gauteng Provincial Regulatory Entity:

1. This operating license is subject to all relevant provisions of the National Land Transport Act 05 of 2009, the National Land Transport Regulations of 2009, the Regulations of Gauteng Public Transport Regulatory Entity of 2011, National Road Traffic Act 93 of 1996, Regulations in terms of the National Road Traffic Act, 1996 and all the by-laws relevant to the local authorities where the operator operates.

2. A valid certificate of fitness (COF) must be submitted to the Gauteng Provincial Regulatory Entity., on an annual basis, that is, one year from the date of issue.

3. The distinguishing mark issued with the operating licence must be displayed on the vehicle at all times in the manner prescribed.

4. The operator is allowed to operate a public transport service by means of a motor vehicle which is designed, or lawfully adapted, in compliance with the National Road Traffic Act, (Act No. 93 of 1996), to carry fewer than 7 seated persons, including the driver, where that vehicle:

(a) is available for hire by hailing, by telephone or otherwise;

(b) may stand for hire at a rank as defined above; and

(c) is equipped with a sealed meter calibrated to the specific vehicle in use, in good working order, for the purpose of determining the fare payable.

5. Metered taxis may leave their defined areas of operation if:

They carry the same passengers to and from their destinations or if

the taxi returns empty.

6. The vehicle must be marked in the prescribed manner.

7. The vehicle that was approved for the operations shall not be altered without the Gauteng Provincial Regulatory Entity's approval.

8. A metered taxi may be operated at a fare not determined by the meter if the fare for the particular journey is agreed before the journey begins.

9. The authority and conditions contained herein may be reviewed at any time.

NOTE: THESE CONDITIONS MUST BE DISPLAYED WITHIN THE VEHICLE AT ALL TIMES.

- GPBRCMETKEMP(1205LY1205LY00251225)The conveyance: Metered taxi service.

National Route code:

Board route code:

Destination: To any where in the Republic of South Africa. (This must be in accordance with the application made before the Gauteng Provincial Regulatory Entity. ).

Origin: The operator is allowed to start the journey from number 68 Maple Street, Pomona-Kempton Park

Description:

Time Tables: Not applicable

Service conditions imposed by the Gauteng Provincial Regulatory Entity:

1. This operating license is subject to all relevant provisions of the National Land Transport Act 05 of 2009, the National Land Transport Regulations of 2009, the Regulations of Gauteng Public Transport Regulatory Entity of 2011, National Road Traffic Act 93 of 1996, Regulations in terms of the National Road Traffic Act, 1996 and all the by-laws relevant to the local authorities where the operator operates.

2. A valid certificate of fitness (COF) must be submitted to the Gauteng Provincial Regulatory Entity., on an annual basis, that is, one year from the date of issue.

3. The distinguishing mark issued with the operating licence must be displayed on the vehicle at all times in the manner prescribed.

4. The operator is allowed to operate a public transport service by means of a motor vehicle which is designed, or lawfully adapted, in compliance with the National Road Traffic Act, (Act No. 93 of 1996), to carry fewer than 7 seated persons, including the driver, where that vehicle:

(a) is available for hire by hailing, by telephone or otherwise;

(b) may stand for hire at a rank as defined above; and

(c) is equipped with a sealed meter calibrated to the specific vehicle in use, in good working order, for the purpose of determining the fare payable.

5. Metered taxis may leave their defined areas of operation if:

They carry the same passengers to and from their destinations or if

the taxi returns empty.

6. The vehicle must be marked in the prescribed manner.

7. The vehicle that was approved for the operations shall not be altered without the Gauteng Provincial Regulatory Entity's approval.

8. A metered taxi may be operated at a fare not determined by the meter if the fare for the particular journey is agreed before the journey begins.

9. The authority and conditions contained herein may be reviewed at any time.

NOTE: THESE CONDITIONS MUST BE DISPLAYED WITHIN THE VEHICLE AT ALL TIMES.

1) AOGPGP0125458 2) CELIWE KHOALI 8711070468081 5

4) not available New OL

6)

3) 1551 BUTHEEZI STREET, JABULANI, P O KWA-XUMA, 1868
5) 1 x 4 (Seating)
Gazette Number: EKU - NMBT 33 (02 Sep 2018)

### 7.1.) Proposed List of Routes

7.1.1.) Metered taxi

7.1.1.1. Area of Operation - The conveyance: Metered taxi service.

National Route code: Board route code:

Destination: To any where in the Republic of South Africa. (This must be in accordance with the application made before the Gauteng Provincial Regulatory Entity. ).

Origin: The operator is allowed to start the journey from number 68 Maple Street, Pomona-Kempton Park Description:

Time Tables: Not applicable

Service conditions imposed by the Gauteng Provincial Regulatory Entity:

1. This operating license is subject to all relevant provisions of the National Land Transport Act 05 of 2009, the National Land Transport Regulations of 2009, the Regulations of Gauteng Public Transport Regulatory Entity of 2011, National Road Traffic Act 93 of 1996, Regulations in terms of the National Road Traffic Act, 1996 and all the by-laws relevant to the local authorities where the operator operates.

2. A valid certificate of fitness (COF) must be submitted to the Gauteng Provincial Regulatory Entity., on an annual basis, that is, one year from the date of issue.

3. The distinguishing mark issued with the operating licence must be displayed on the vehicle at all times in the manner prescribed.

<sup>4</sup>. The operator is allowed to operate a public transport service by means of a motor vehicle which is designed, or lawfully adapted, in compliance with the National Road Traffic Act, (Act No. 93 of 1996), to carry fewer than 7 seated persons, including the driver, where that vehicle:

(a) is available for hire by hailing, by telephone or otherwise;

(b) may stand for hire at a rank as defined above; and

(c) is equipped with a sealed meter calibrated to the specific vehicle in use, in good working order, for the purpose of determining the fare payable.

5. Metered taxis may leave their defined areas of operation if:

They carry the same passengers to and from their destinations or if

the taxi returns empty.

6. The vehicle must be marked in the prescribed manner.

7. The vehicle that was approved for the operations shall not be altered without the Gauteng Provincial Regulatory Entity's approval.

8. A metered taxi may be operated at a fare not determined by the meter if the fare for the particular journey is agreed before the journey begins.

9. The authority and conditions contained herein may be reviewed at any time.

NOTE: THESE CONDITIONS MUST BE DISPLAYED WITHIN THE VEHICLE AT ALL TIMES.

- GPBRCMETKEMP(1205LY1205LY00251225)The conveyance: Metered taxi service.

National Route code:

Board route code:

Destination: To any where in the Republic of South Africa. (This must be in accordance with the application made before the Gauteng Provincial Regulatory Entity. ).

Origin: The operator is allowed to start the journey from number 68 Maple Street, Pomona-Kempton Park

Description:

Time Tables: Not applicable

Service conditions imposed by the Gauteng Provincial Regulatory Entity:

1. This operating license is subject to all relevant provisions of the National Land Transport Act 05 of 2009, the National Land Transport Regulations of 2009, the Regulations of Gauteng Public Transport Regulatory Entity of 2011, National Road Traffic Act 93 of 1996, Regulations in terms of the National Road Traffic Act, 1996 and all the by-laws relevant to the local authorities where the operator operates.

2. A valid certificate of fitness (COF) must be submitted to the Gauteng Provincial Regulatory Entity., on an annual basis, that is, one year from the date of issue.

3. The distinguishing mark issued with the operating licence must be displayed on the vehicle at all times in the manner prescribed.

4. The operator is allowed to operate a public transport service by means of a motor vehicle which is designed, or lawfully adapted, in compliance with the National Road Traffic Act, (Act No. 93 of 1996), to carry fewer than 7 seated persons, including the driver, where that vehicle:

(a) is available for hire by hailing, by telephone or otherwise;

(b) may stand for hire at a rank as defined above; and

(c) is equipped with a sealed meter calibrated to the specific vehicle in use, in good working order, for the purpose of determining the fare payable.

5. Metered taxis may leave their defined areas of operation if:

They carry the same passengers to and from their destinations or if

the taxi returns empty.

6. The vehicle must be marked in the prescribed manner.

7. The vehicle that was approved for the operations shall not be altered without the Gauteng Provincial Regulatory Entity's approval.

8. A metered taxi may be operated at a fare not determined by the meter if the fare for the particular journey is agreed before the journey begins.

# 9. The authority and conditions contained herein may be reviewed at any time.

NOTE: THESE CONDITIONS MUST BE DISPLAYED WITHIN THE VEHICLE AT ALL TIMES.

7.1.1.2. Area of Operation - The conveyance: Metered taxi service.

National Route code:

Board route code:

Destination: To any where in the Republic of South Africa. (This must be in accordance with the application made before the Gauteng Provincial Regulatory Entity. ).

Origin: The operator is allowed to start the journey from 1 CNR NORKEM PARK IN KEMPTON PARK.

Description:

Time Tables: Not applicable

Service conditions imposed by the Gauteng Provincial Regulatory Entity:

1. This operating license is subject to all relevant provisions of the National Land Transport Act 05 of 2009, the National Land Transport Regulations of 2009, the Regulations of Gauteng Public Transport Regulatory Entity of 2011, National Road Traffic Act 93 of 1996, Regulations in terms of the National Road Traffic Act, 1996 and all the by-laws relevant to the local authorities where the operator operates.

2. A valid certificate of fitness (COF) must be submitted to the Gauteng Provincial Regulatory Entity., on an annual basis, that is, one year from the date of issue.

3. The distinguishing mark issued with the operating licence must be displayed on the vehicle at all times in the manner prescribed.

4. The operator is allowed to operate a public transport service by means of a motor vehicle which is designed, or lawfully adapted, in compliance with the National Road Traffic Act, (Act No. 93 of 1996), to carry fewer than 7 seated persons, including the driver, where that vehicle:

(a) is available for hire by hailing, by telephone or otherwise;

(b) may stand for hire at a rank as defined above; and

(c) is equipped with a sealed meter calibrated to the specific vehicle in use, in good working order, for the purpose of determining the fare payable.

5. Metered taxis may leave their defined areas of operation if:

They carry the same passengers to and from their destinations or if the taxi returns empty.

6. The vehicle must be marked in the prescribed manner.

7. The vehicle that was approved for the operations shall not be altered without the Gauteng Provincial Regulatory Entity's approval.

8. A metered taxi may be operated at a fare not determined by the meter if the fare for the particular journey is agreed before the journey begins.

9. The authority and conditions contained herein may be reviewed at any time.

NOTE: THESE CONDITIONS MUST BE DISPLAYED WITHIN THE VEHICLE AT ALL TIMES. -

GPBRCMETKEMPT01(1205LP1205LP00227496)The conveyance: Metered taxi service.

National Route code:

Board route code:

Destination: To any where in the Republic of South Africa. (This must be in accordance with the application made before the Gauteng Provincial Regulatory Entity. ).

Origin: The operator is allowed to start the journey from 1 CNR NORKEM PARK IN KEMPTON PARK.

Description:

Time Tables: Not applicable

Service conditions imposed by the Gauteng Provincial Regulatory Entity:

1. This operating license is subject to all relevant provisions of the National Land Transport Act 05 of 2009, the National Land Transport Regulations of 2009, the Regulations of Gauteng Public Transport Regulatory Entity of 2011, National Road Traffic Act 93 of 1996, Regulations in terms of the National Road Traffic Act, 1996 and all the by-laws relevant to the local authorities where the operator operates.

2. A valid certificate of fitness (COF) must be submitted to the Gauteng Provincial Regulatory Entity., on an annual basis, that is, one year from the date of issue.

3. The distinguishing mark issued with the operating licence must be displayed on the vehicle at all times in the manner prescribed.

4. The operator is allowed to operate a public transport service by means of a motor vehicle which is designed, or lawfully adapted, in compliance with the National Road Traffic Act, (Act No. 93 of 1996), to carry fewer than 7 seated persons, including the driver, where that vehicle:

(a) is available for hire by hailing, by telephone or otherwise;

(b) may stand for hire at a rank as defined above; and

(c) is equipped with a sealed meter calibrated to the specific vehicle in use, in good working order, for the purpose of determining the fare payable.

5. Metered taxis may leave their defined areas of operation if:

They carry the same passengers to and from their destinations or if the taxi returns empty.

6. The vehicle must be marked in the prescribed manner.

7. The vehicle that was approved for the operations shall not be altered without the Gauteng Provincial Regulatory Entity's approval.

8. A metered taxi may be operated at a fare not determined by the meter if the fare for the particular journey is agreed before the journey begins.

9. The authority and conditions contained herein may be reviewed at any time.

NOTE: THESÉ CONDITIONS MUST BE DISPLAYED WITHIN THE VEHICLE AT ALL TIMES.

1) AOG 4			SECTION, TEM	TANE STREET, ENTSHONALANGA IBISA, 1632
<ol> <li>not a</li> </ol>	/ailable	New OL	5) 1 x 4 (Seating)	
6)			Gazette Number:	EKU - NMBT 33 (02 Sep 2018)
,	posed List Metered tax			
7.1.1.1.	Area of Op	eration - The conveyance: Metered ta:	xi service.	
7.1.1.)	Area of Op National Re Board route Destination Crigin: The Description Time Table Service cor 1. This ope Land Trans Road Traffi the local au 2. A valid c that is, one 3. The disti prescribed. 4. The oper adapted, in including th (a) is availa (b) may sta (c) is equip determining 5. Metered They carry the taxi retu 6. The vehi 7. The vehi Entity's app 8. A metere before the j	eration - The conveyance: Metered ta: bute code: a code: : To any where in the Republic of Sou g Provincial Regulatory Entity. ). operator is allowed to start the journe : s: Not applicable nditions imposed by the Gauteng Prov rating license is subject to all relevant port Regulations of 2009, the Regulat c Act 93 of 1996, Regulations in terms thorities where the operator operates cartificate of fitness (COF) must be sul year from the date of issue. inguishing mark issued with the operator ator is allowed to operate a public tran compliance with the National Road T the driver, where that vehicle: table for hire by hailing, by telephone of ind for hire at a rank as defined above ped with a sealed meter calibrated to g the fare payable. It taxis may leave their defined areas of the same passengers to and from the urns empty. cle must be marked in the prescribed cle that was approved for the operation proval. ed taxi may be operated at a fare not co ourney begins.	Ith Africa. (This must be in a ey from number 68 Maple Si rincial Regulatory Entity: provisions of the National I tions of Gauteng Public Trai s of the National Road Traff binitted to the Gauteng Pro- ting licence must be display nsport service by means of raffic Act, (Act No. 93 of 19) r otherwise; s; and the specific vehicle in use, i of operation if: ir destinations or if manner. ons shall not be altered with determined by the meter if th	Land Transport Act 05 of 2009, the National Insport Regulatory Entity of 2011, National ic Act, 1996 and all the by-laws relevant to vincial Regulatory Entity., on an annual basis, red on the vehicle at all times in the manner a motor vehicle which is designed, or lawfully 96), to carry fewer than 7 seated persons, in good working order, for the purpose of out the Gauteng Provincial Regulatory he fare for the particular journey is agreed
		ority and conditions contained herein ESE CONDITIONS MUST BE DISPL/		
	- GPBRCM National Ro Board route		The conveyance: Metered t	axi service.
	the Gauten	: To any where in the Republic of Sou g Provincial Regulatory Entity. ). operator is allowed to start the journe		accordance with the application made before
	Service cor 1. This ope Land Trans Road Traffi the local au 2. A valid of that is, one 3. The disti prescribed. 4. The open	s: Not applicable nditions imposed by the Gauteng Prov rating license is subject to all relevant port Regulations of 2009, the Regulat c Act 93 of 1996, Regulations in terms thorities where the operator operates certificate of fitness (COF) must be sul year from the date of issue. nguishing mark issued with the operator rator is allowed to operate a public training mark issues and the subject that the operator is allowed to operate a public training mark issues and the subject that the subject that the operator is allowed to operate a public training mark issues and the subject that the subject that the operator is allowed to operate a public training mark issues and the subject that the subject that the operator is allowed to operate a public training mark issues and the subject training mark issues and the subje	provisions of the National L tions of Gauteng Public Trais s of the National Road Traff bmitted to the Gauteng Pro- ting licence must be display nsport service by means of	Land Transport Act 05 of 2009, the National insport Regulatory Entity of 2011, National ic Act, 1996 and all the by-laws relevant to vincial Regulatory Entity., on an annual basis, red on the vehicle at all times in the manner a motor vehicle which is designed, or lawfully
	including th (a) is availa (b) may sta	e driver, where that vehicle: ble for hire by hailing, by telephone o nd for hire at a rank as defined above	r otherwise; ;; and	96), to carry fewer than 7 seated persons,
		ped with a sealed meter calibrated to the fare payable.	the specific vehicle in use, i	n good working order, for the purpose of

5. Metered taxis may leave their defined areas of operation if:

They carry the same passengers to and from their destinations or if

the taxi returns empty.

6. The vehicle must be marked in the prescribed manner.

7. The vehicle that was approved for the operations shall not be altered without the Gauteng Provincial Regulatory Entity's approval.

8. A metered taxi may be operated at a fare not determined by the meter if the fare for the particular journey is agreed before the journey begins.

9. The authority and conditions contained herein may be reviewed at any time.

NOTE: THESÉ CONDITIONS MUST BE DISPLAYÉD WITHIN THE VEHICLE AT ALL TIMES.

1) AOGPGP0125460 2) LC MPELE 8909151151085		<ol> <li>1842 UMQOALOTHI, CRESCENT, ALBERTON, 1458 Greater Alberton Taxi Association</li> </ol>
<ol> <li>4) not available</li> <li>New OL</li> <li>6)</li> </ol>		5) 1 x 15 (Seating) Gazette Number: EKU - NMBT 33 (02 Sep 2018)

7.1.) Proposed List of Routes

- 7.1.1.) Minibus taxi-type service
- 7.1.1.1. THOKOZA TEMPORARY ALLOCATED TAXI RANK NEXT TO COUNCIL ADMINSTRARTION OFFICES (Origin), ALBERTON PADSTOW TAXI RANK (Destination) - GPEMMGATA0701(1001LN1000AR00051967)FROM THOKOZA TEMPORARY ALLOCATED TAXI RANK NEXT TO COUNCIL ADMNINSTRATION OFFICES LOAD, PROCEED STRAIGHT INTO KHUMULO STREET, PROCEED STRAIGHT INTO BOSWORTH STREET OR TURN LEFT INTO PORTGIETER STREET PROCEED STRAIGHT AND TURN LEFT INTO OLD VEREENIGING ROAD AND TURN LEFT INTO HEIDELBURG ROAD ALONG THE ROAD DROP OFF AND LOAD PROCEED STRAIGHT AND TURN RIGHT INTO VOORTREKKER ROAD DROP OFF AND LOAD, TURN RIGHT INTO PADSTOW STREET,PROCEED STRAIGHT INTO PADSTOW TAXI RANK DROP OFF AND LOAD,AND RETURN BACK SAME ROUTE OR JOIN VOORTREKKER ROAD PROCEED AND JOIN SWARTKOPPIES ROAD,TURN LEFT INTO POTGIETER ROAD AND TURN RIGHT INTO KHUMALO STREET DROP OFF AND LOAD AND TURN LEFT INTO NKAKHI STREET DROP OFF AND LOAD, TURN RIGHT INTO YENDE STREET DROP OFF AND LOAD AND RETURN BACK TO THOKOZA TEMPORARY ALLOCATED TAXI RANK NEXT TO COUNCIL ADMINSTRATION OFFICES DROP OFF AND LOAD.AND RETURN BACK SAME ROUTE TO THOKOZA TEMPORARY ALLOCATED TAXI RANK NEXT TO COUNCIL ADMINISTRATION OFFICES.
- 7.1.1.2. THOKOZA TEMPORARY ALLOCATED TAXI RANK NEXT TO COUNCIL ADMINSTRARTION OFFICES (Origin), ALBERTON DU PLESSIS TAXI RANK (Destination) - GPEMMGATA0701A1(1001LN1000AS00051968)FROM THOKOZA TEMPORARY ALLOCATED TAXI RANK NEXT TO COUNCIL ADMNINSTRATION OFFICES LOAD,PROCEED STRAIGHT INTO KHUMALO STREET, PROCEED STRAIGHT INTO BOSWORTH STREET OR TURN LEFT INTO PORTGIETER STREET PROCEED STRAIGHT AND TURN LEFT INTO OLD VEREENIGING ROAD AND TURN LEFT INTO HEIDELBURG ROAD ALONG THE ROAD DROP OFF AND LOAD PROCEED STRAIGHT AND TURN RIGHT INTO VOORTREKKER ROAD DROP OFF AND LOAD, PROCEED AND TURN LEFT INTO DU PLESSIS STREET DROP OFF AND PROCEED STRAIGHT AND TURN RIGHT INTO DU PLESSIS TAXI RANK DROP OFF AND LOAD,AND RETURN BACK SAME ROUTE TO THOKOZA TEMPORARY ALLOCATED TAXI RANK NEXT TO COUNCIL ADMINSTRATION OFFICES.
- 7.1.1.3. THOKOZA TEMPORARY ALLOCATED TAXI RANK NEXT TO COUNCIL ADMINSTRARTION OFFICES (Origin), ALBERTON NORTH TAXI RANK (Destination) - GPEMMGATA0701A2(1000AG1000AS00051969)FROM THOKOZA TEMPORARY ALLOCATED TAXI RANK NEXT TO COUNCIL ADMINSTRATION OFFICES LOAD. PROCEED STRAIGHT INTO KHUMALO STREET, PROCEED STRAIGHT INTO BOSWORTH STREET OR TURN LEFT INTO PORTGIETER STREET PROCEED STRAIGHT AND TURN LEFT INTO OLD VEREENIGING ROAD AND TURN LEFT INTO HEIDELBURG ROAD ALONG THE ROAD DROP OFF AND LOAD PROCEED STRAIGHT AND TURN RIGHT INTO VOORTREKKER ROAD DROP OFF AND LOAD, PROCEED STRAIGHT AND JOIN HEILSTON STREET, AND TURN RIGHT INTO RING ROAD WEST ROAD, TURN RIGHT INTO CLINTON ROAD DROP OFF AND LOAD, TURN RIGHT INTO RED RUTH STREET DROP OFF AND LOAD, PROCEED STRAIGHT AND JOIN SEVENTH AVENUE TURN RIGHT INTO HENDRIK POTGIETER STREET, TURN LEFT INTO PIETER UYS AVENUE, TURN LEFT INTO RADIO ROAD AND TURN RIGHT INTO FIRST AVENUE AND TURN RIGHT INTO ALBERTON STATION ROAD DROP OFF AND LOAD AND RETURN TO ALBERTON NORTH TAXI RANK DROP OFF AND LOAD AND RETURN BACK SAME ROUTE TO THOKOZA TEMPORARY ALLOCATED TAXI RANK NEXT TO COUNCIL ADMINISTRATION OFFICES DROP OFF AND LOAD, PROCEED STRAIGHT INTO KHUMALO STREET DROP OFF AND LOAD AND TURN LEFT INTO NKAKHI STREET DROP OFF AND LOAD, TURN RIGHT INTO YENDE STREET DROP OFF AND LOAD AND RETURN BACK TO THOKOZA TEMPORARY ALLOCATED TAXI RANK NEXT TO COUNCIL ADMINSTRATION OFFICES DROP OFF AND LOAD.

- 7.1.1.4. THOKOZA TEMPORARY ALLOCATED TAXI RANK NEXT TO COUNCIL ADMINSTRARTION OFFICES (Origin). ALBERTON NORTH TAXI RANK (Destination) - GPEMMGATA0701A3(1001LN1000AS00051970)FROM THOKOZA TEMPORARY ALLOCATED TAXI RANK NEXT TO COUNCIL ADMINSTRATION OFFICES LOAD, PROCEED STRAIGHT INTO KHUMALO STREET TURN LEFT INTO POTGIETER STREET, PROCEED STRAIGHT AND TURN RIGHT INTO SWARTKOPPIES ROAD ALONG THE ROUTE DROP OFF AND LOAD, PROCEED AND JOIN VOORTREKKER ROAD DROP OFF AND LOAD, PROCEED STRAIGHT AND JOIN HEILSTON STREET, AND TURN RIGHT INTO RING ROAD WEST ROAD, TURN RIGHT INTO CLINTON ROAD DROP OFF AND LOAD, TURN RIGHT INTO RED RUTH STREET DROP OFF AND LOAD, PROCEED STRAIGHT AND JOIN SEVENTH AVENUE TURN RIGHT INTO HENDRIK POTGIETER STREET, TURN LEFT INTO PIETER UYS AVENUE, TURN LEFT INTO RADIO ROAD ANDTURN RIGHT INTO FIRST AVENUE AND TURN RIGHT INTO ALBERTON STATION ROAD DROP OFF AND LOAD AND RETURN TO ALBERTON NORTH TAXI RANK DROP OFF AND LOAD AND RETURN BACK SAME ROUTE TO THOKOZA TEMPORARY ALLOCATED TAXI RANK NEXT TO COUNCIL ADMINISTRATION OFFICES DROP OFF AND LOAD.PROCEED STRAIGHT INTO KHUMALO STREET DROP OFF AND LOAD AND TURN LEFT INTO NKAKHI STREET DROP OFF AND LOAD, TURN RIGHT INTO YENDE STREET DROP OFF AND LOAD AND RETURN BACK TO THOKOZA TEMPORARY ALLOCATED TAXI RANK NEXT TO COUNCIL ADMINISTRATION OFFICES DROP OFF AND LOAD.
- 7.1.1.5. THOKOZA TEMPORARY ALLOCATED TAXI RANK NEXT TO COUNCIL ADMINSTRARTION OFFICES (Origin), ALBERTON DU PLESSIS TAXI RANK (Destination) - GPEMMGATA0701A4(1001LN1000AS00051971)FROM THOKOZA TEMPORARY ALLOCATED TAXI RANK NEXT TO COUNCIL ADMNINISTRATION OFFICES LOAD,PROCEED STRAIGHT INTO KHUMALO STREET, PROCEED STRAIGHT INTO BOSWORTH STREET OR TURN LEFT INTO PORTGIETER STREET PROCEED STRAIGHT AND TURN LEFT INTO OLD VEREENIGING ROAD, TURN LEFT INTO HEIDELBURG ROAD ALONG THE ROAD DROP OFF AND LOAD PROCEED STRAIGHT AND TURN RIGHT INTO VOORTREKKER ROAD DROP OFF AND LOAD, PROCEED AND TURN LEFT INTO DU PLESSIS STREET DROP OFF AND PROCEED STRAIGHT AND TURN RIGHT INTO VOORTREKKER ROAD DROP OFF AND LOAD, PROCEED AND TURN LEFT INTO DU PLESSIS STREET DROP OFF AND PROCEED STRAIGHT AND TURN RIGHT INTO DU PLESSIS TAXI RANK DROP OFF AND LOAD,RETURN BACK SAME ROUTE UNTIL VOORTREKKER ROAD PROCEED AND JOIN SWARTKOPPIES ROAD,TURN LEFT INTO POTGIETER ROAD AND TURN RIGHT INTO KHUMALO STREET DROP OFF AND LOAD AND TURN LEFT INTO NKAKHI STREET DROP OFF AND LOAD, TURN RIGHT INTO YENDE STREET DROP OFF AND LOAD AND RETURN BACK TO THOKOZA TEMPORARY ALLOCATED TAXI RANK NEXT TO COUNCIL ADMINISTRATION OFFICES DROP OFF AND LOAD.
- 7.1.1.6. THOKOZA TEMPORARY ALLOCATED TAXI RANK NEXT TO COUNCIL ADMINSTRARTION OFFICES (Origin), VEREENIGING TAXIDO JUCTION TAXI RANK (Destination) - GPEMMGATA0702(1001LN1001I310051972)FROM TEMPORARY ALLOCATED TAXI RANK NEXT TO COUNCIL ADMINSTRATION OFFICES LOAD, PROCEED STRAIGHT INTO KHUMALO STREET, PROCEED AND TURN RIGHT INTO POTGIETER STREET, TURN RIGHT INTO OLD VEREENIGING ROAD, PROCEED STRAIGHT AND TURN RIGHT INTO KLIPRIVEIR ROAD DROP OFF NEXT TO NAMPAK INDUSTRIAL AREA, PROCEED AND TURN LEFT INTO R59 PROCEED STRAIGHT AND OFF RAMP INTO VOORTREKKER STREET DROP OFF, TURN LEFT UNION STREET DROP OFF, TURN LEFT INTO BEACONSFIELD STREET DROP OFF, PROCEED STRAIGHT INTO VEREENIGING TAXIDO JUNCTION TAXI RANK DROP OFF AND LOAD.

RETURN ROUTE: PROCEED STRAIGHT INTO SENATOR MARKS STREET, TURN RIGHT INTO VOORTREKKER STREET ON RAMP INTO R59 RETURN BACK THE SAME ROUTE AND DROP OFF ALONG THE ROUTE THOKOZA TEMPORARY ALLOCATED TAXI RANK NEXT TO COUNCIL ADMINSTRATION OFFICES.

- 7.1.1.7. THOKOZA TEMPORARY ALLOCATED TAXI RANK NEXT TO COUNCIL ADMINSTRARTION OFFICES (Origin), RESIDENSIA TEMPORARY ALLOCATED TAXI RANK(SHELL GARAGE) (Destination) -GPEMMGATA0703(1001LN1001JK10051973)FROM THOKOZA TEMPORARY ALLOCATED TAXI RANK NEXT TO COUNCIL ADMINISTRATION OFFICES LOAD, PROCEED STRAIGHT INTO KHUMALO STREET, PROCEED AND TURN RIGHT INTO POTGIETER STREET, TURN RIGHT INTO OLD VEREENIGING ROAD, PROCEED STRAIGHT AND TURN RIGHT INTO KLIPRIVIER ROAD DROP OFF NEXT TO NAMPAK INDUSTRIAL AREA, PROCEED STRAIGHT ON KLIPRIVIER ROAD, PROCEED AND JOIN M61 PROCEED STRAIGHT AND JOIN SPRINGBOK ROAD TURN RIGHT INTO R551 (DE DEUR) DROP OFF PROCEED AND TURN RIGHT INTO R82 JOHANNESBURG ROAD, TURN LEFT INTO R551 PROCEED AND TURN LEFT INTO SEBE STREET PROCEED STRAIGHT INTO RESIDENSIA TEMPORARY ALLOCATED TAXI RANK (SHELL GARAGE) DROP OFF AND LOAD, RETURN
- 7.1.1.8. THOKOZA TEMPORARY ALLOCATED TAXI RANK (Origin), ZONKIZIZWE TAXI RANK (Destination) -GPEMMGATA0704(1001LN1000A200051974)FROM THOKOZA TEMPORARY ALLOCATED TAXI RANK NEXT TO COUNCIL ADMINISTRATION OFFICES LOAD, PROCEED STRAIGHT INTO KHUMALO STREET PROCEED AND JOIN BOSWORTH STREET, TURN RIGHT INTO POTGIETER STREET, TURN RIGHT INTO OLD VEREENIGING ROAD, PROCEED STRAIGHT AND TURN LEFT INTO HEIDELBERG ROAD DROP OFF AND LOAD, TURN LEFT INTO ZONKIZIZWE TAXI RANK DROP OFF AND LOAD AND RETURN BACK SAME ROUTE TO THOKOZA TEMPORARY ALLOCATED TAXI RANK NEXT TO COUNCIL ADMINISTRATION OFFICES.
- 7.1.1.9. ALBERTON TAXI RANK (Origin), VOSLOORUS TRANSFER TAXI RANK (Destination) -GPEMMGATA0705(1000AS1001OA00051975)FROM ALBERTON TAXI RANK LOAD, TURN LEFT INTO PADSTOW STREET, TURN LEFT INTO VOORTREKKER STREET, TURN RIGHT INTO RING ROAD EAST, PROCEED STRAIGHT INTO HEIDELBERG ROAD, TURN LEFT INTO N3, OFF RAMP TO LEONDALE ROAD, TURN RIGHT INTO MOAGI ROAD, TURN LEFT INTO NOMBHELA STREET, TURN RIGHT INTO THEKWANE STREET, TURN LEFT INTO

RED SQUARE STREET, TURN RIGHT INTO NOMBHELA STREET, PROCEED STRAIGHT TO GOLD SPOT TAXI RANK DROP OFF AND LOAD, PROCEED STRAIGHT INTO SAM SEKOATI AVENUE, TURN; LEFT INTO SITHOHIMELA STREET, TURN LEFT INTO UMKHOMISO STREET, TURN LEFT INTO MAHOODISA STREET, TURN RIGHT INTO MNGANU ROAD, TURN RIGHT INTO MBANDE STREET, PROCEED STRAIGHT INTO KHOZA ROAD, TURN LEFT INTO ROBOTS, PROCEED STRAIGHT TO JOIN M.C. BOTHA DRIVE, PROCEED STRAIGHT INTO BARRY MARAIS ROAD, TURN LEFT INTO M3, TURN LEFT INTO R554, TURN LEFT INTO M61 SOUTH VEREENIGING ROAD, TURN RIGHT INTO TO DAN JACOBS STREET, TURN RIGHT INTO BOSWORTH STREET, TURN RIGHT INTO POTGIETER STREET, TURN RIGHT IN TO SWARTKPOPPIES ROAD, PROCEED STRAIGHT INTO VOORTTREKKER STREET, TURN INTO RING ROAD WEST, KRITZINGER ROAD TURN TO BLOUTULP ROAD, TURN LEFT INTO JACOBA STREET, TURN RIGHT INTO PRINSLOO STREET, TURN LEFT INTO PIETER UYS, TURN RIGHT INTO HENDRICK POTGIETER STREET, TURN LEFT INTO SEVENTH AVENUE, PROCEED STRAIGHT INTO REDRUTH ROAD, TURN LEFT INTO CLINTON ROAD, TURN LEFT INTO HELSTON ROAD, BACK TO VOORTREKKER STREET.

- 7.1.1.1 THOKOZA TEMPORARY ALLOCATED TAXI RANK NEXT TO COUNCIL ADMINSTRARTION OFFICES (Origin), RANDHART(CORNER JACQUELINE STREET AND FORE STREET) PENZACE STREET (Destination) -GPEMMGATA0706(1001LN1354CD00051976)FROM THOKOZA TEMPORARY ALLOCATED TAXI RANK NEXT TO COUNCIL ADMINISTRATION OFFICES LOAD PROCEED STRAIGHT INTO KHUMALO STREET PROCEED AND JOIN BOSWORTH STREET, TURN LEFT INTO POTGIETER STREET, TURN RIGHT INTO SWARTKOPPPIES ROAD, TURN LEFT INTO JACQUELINE STREET DROP OFF AND LOAD ALONG THE ROUTE, PROCEED STRAIGHT AND TURN RIGHT INTO GENERAL ALBERT STREET DROP OFF AND LOAD ALONG THE ROUTE, TURN RIGHT INTO FORE STREET DROP OFF AND LOAD AND RETURN BACK SAME ROUTE TO THOKOZA TEMPORARY ALLOCATED TAXI RANK NEXT TO CONCIL ADMINISTRATION OFFICES.
- 7.1.1.1 ALBERTON TAXI RANK (Origin), Jane Furse Taxi rank(Ngwaritsi) (Destination) -GPEMMGATA0707(1000AS5000ZM10051977)FROM ALBERTON ROYAL YORK TAXI RANK LOAD TURN LEFT INTO RING ROAD, TURN RIGHT INTO VOORTREKKER STREET, TURN LEFT INTO N12 WITBANK FREEWAY OFF RAMP INTO R21 PASS JOHANNESBURG INTERNATIONAL AIRPORT, OFF RAMP INTO R21, OFF RAMP AND TURN RIGHT INTO R25, PASS BAPSFONTEIN DROP OFF AND LOAD, WELBEKEND DROP OFF AND LOAD, BRONKHORSPRUIT DROP OFF AND LOAD, PROCEED STRAIGHT INTO VERENA DROP OFF AND LOAD, PROCEED STRAIGHT INTO DINELTON DROP OFF AND LOAD, TURN RIGHT INTO VAN RIEBEECK STREET, AT GROBLESDAL DROP OFF AND LOAD, JOIN STOFBURG ROAD TURN LEFT INTO MOTETEMA ROAD ALONG THE ROUTE DROP OFF AND LOAD, AT TAFELKOP DROP OFF AND LOAD, LUKAU DROP OFF AND LOAD, AT MONSTERLOS DROP OFF AND LOAD, TURN LEFT INTO VLEISBOOM ROAD ALONG THE ROUTE DROP OFF AND LOAD, TURN LEFT INTO VLEISBOOM ROAD ALONG THE ROUTE DROP OFF AND LOAD, GLENCOWIE DROP OFF AND LOAD, TURN RIGHT INTO JANEFURSE TAXI RANK DROP OFF AND LOAD AND RETURN BACK THE SAME ROUTE TO ALBERTON ROYAL YORK TAXI RANK.
- 7.1.1.1 THOKOZA TEMPORARY ALLOCATED TAXI RANK NEXT TO COUNCIL ADMINSTRARTION OFFICES (Origin), BARAGWANATH HOSPITAL MAIN TAXI RANK (Destination) - GPEMMGATA0708(1001LN1001GE10051979)FROM THOKOZA TEMPORARY ALLOCATED TAXI RANK NEXT TO COUNCIL ADMINISTRATION OFFICES LOAD TURN LEFT INTO KHUMALO STREET PROCEED STRAIGHT AND JOIN BOSWORTH STREET LOAD, TURN LEFT INTO POTGIETER STREET LOAD, TURN LEFT INTO SWARTKOPPIES ROAD, PROCEED AND TURN RIGHT INTO R59, PROCEED STRAIGHT AND TURN LEFT INTO N12, PROCEED STRAIGHT INTO KLIPRIVIER ROAD DROP OFF AND LOAD, JOIN XAVIER STREET, TURN RIGHT INTO RIFLE RANGE ROAD(ROBERT SAM ) DROP OFF AND LOAD, PROCEED STRAIGHT INTO MANSONCO DROP OFF AND LOAD TURN LEFT AND RIGHT INTO SABAX ROADT TURN RIGHT DROP OFF AND LOAD TURN LEFT INTO AERODROME ROAD DROP OFF AND LOAD, TURN RIGHT INTO SOUTH GATE MALL DROP OFF AND LOAD, TURN LEFT INTO POTCHEFSTROOM ROAD DROP OFF AND LOAD,PROCEED INTO BARAGWANATH HOSPITAL TAXI RANK
- 7.1.1.1 PHOLA PARK TAXI RANK(THOKOZA) (Origin), FARADAY TAXI RANK (Destination) -GPEMMGATA0711(10009Z1001JV00051982)FROM PHOLA PARK TAXI RANK LOAD, TURN RIGHT INO YENDE3 STREET, TURN RIGHT INTO K146, PROCEED STRAIGHT AND JOIN R59, PROCEED STRAIGHT AND JOIN N3/N12, PROCEED STRAIGHT INTO SOUTH RAND ROAD, TURN LEFT INTO HEIDELBURG ROAD, PROCEED STRAIGHT AND JOIN JOE SLOVO DRIVE, TURN LEFT INTO END STREET, TURN LEFT INTO WEMMER JUBILLE STREET, TURN LEFT INTO ELOFF STREET, PROCEED STRAIGHT AND TURN LEFT INTO FARADAY TAXI RANK DROP OFF AND LOAD AND RETURN BACK SAME ROUTE TO THOKOZA TEMPORARY ALLOCATED TAXI RANK.
- 7.1.1.1 THOKOZA TEMPORARY ALLOCATED TAXI RANK (Origin), ORANGE FARM TAXI RANK (Destination) -GPEMMGATA0712(1001LN1001BP10051984)FROM THOKOZA TEMPORARY ALLOCATED TAXI RANK LOAD, TURN LEFT INTO KHUMALO STREET, PROCEED STRAIGHT INTO BOSWORTH, TURN LEFT INTO POTGIETER STREET DROP OFF AND LOAD, PROCEED STRAIGHT AND TURN LEFT INTO SWARTKOPPIES ROAD DROP OFF AND LOAD, PROCEED STRAIGHT AND TURN RIGHT INTO R550 VEREENIGING ROAD TURN RIGHT INTO R553 VANDERBIJL ROAD, PROCEED STRAIGHT AND TURN LEFT INTO LINK ROAD, TURN LEFT INTO ORANGE FARM TAXI RANK DROP OFF AND LOAD AND RETURN BACK SAME ROUTE TO THOKOZA TEMPORARY ALLOCATED TAXI RANK.

- 7.1.1.1 THOKOZA TEMPORARY ALLOCATED TAXI RANK (Origin), KRITZINGER STREET(VERWOERD PARK) (Destination) -GPEMMGATA0713(1001LN1000AS00051986)FROM THOKOZA TEMPORARY ALLOCATED TAXI RANK LOAD, TURN LEFT INTO KHUMALO STREET, PROCEE3D STRAIGHT INTO BOSWORTH STREET, TURN LEFT INTO VEREENIGING ROAD, PROCEED STRAIGHT AND TURN LEFT INTO HEIDELBURG ROAD, TURN RIGHT INTOI VOORTREKEER STREET, PROCEED STRAIGHT INTO RING ROAD EAST, TURN RIGHT INTO PADSTOW DROP OFF ALONG THE ROAD, TURN RIGHT INTO 2ND AVENUE STREET DROP OFF, PROCEED STRAIGHT INTO KRITZINGER STREET DROP OFF AND LOAD AND RETURN BACK SAME ROUTE TO THOKOZA TEMPORARY ALLOCATED TAXI RANK.
- 7.1.1.1 PALMRIDGE TEMPORARY ALLOCATED TAXI RANK (Origin), VAN RIEBEECK TAXI RANK(ALBERTON) (Destination) - GPEMMGATA0714(10009X1000AR00051987)FROM PALMRIDGE TEMPORARY ALLOCATED TAXI RANK LOAD, TURN RIGHT INTO CELTIS ROAD, TURN RIGHT INTO TEEBOS LANE ROAD, TURN RIGHT INTO K91, TURN LEFT INTO K46, PROCEED STRAIGHT AND TURN RIGHT INTO KLIPRIVIER, TURN LEFT INTO VEREENIGING ROAD, TURN LEFT INTO HEIDELBURG ROAD, TURN RIGHT INTO VOORTREKER ROAD DROP OFF AND LOAD, TURN LEFT INTO PENZANCE STREET, TURN RIGHT INTO CLINTON ROAD, TURN RIGHT INTO REDRUTH STREET, DROP OFF AND LOAD, PROCEED STRAIGHT INTO 7TH AVENUE DROP OFF AND LOAD, TURN RIGHT INTO HENDRICK POTGIETER STREET DROP OF AND LOAD, TURN LEFT INTO VAN RIBEECK TAXI RANK DROP OFF AND LOAD AND RETURN BACK SAME ROUTE TO PALMRIDGE TEMPORARY ALLOCATED TAXI RANK.
- 7.1.1.1 THOKOZA TEMPORARY ALLOCATED TAXI RANK (Origin), CORNER GARFIELD, POTGIETER STREET & SWARTKOPPIES/ALRODE SNACK BAR TEMPORARY ALLOCATED TAXI RANK(ALROD -GPEMMGATA0715(1001LN1000AE00051988)FROM THOKOZA TEMPORARY ALLOCATED TAXI RANK LOAD, TURN LEFT INTO KHUMALO STREET, PROCEED STRAIGHT INTO BOSWORTH STREERT, TURN LEFT INTO POT GIETER STREET DROP OFF AND LOAD, PROCEED STRAIGHT AND TURN RIGHT INTO DAN JACOBS STREET DROP OFF AND LOAD, TURN LEFT INTO CHRIS STREET OR ARNOLD STREET DROP OFF AND LOAD, TURN LEFT INTO GARFIELD STREET DROP OFF AND LOAD, TURN LEFT INTO SWARTKOPPIES STREET, TURN LEFT INTO POTGIEER STREET DROP OFF AND LOAD AND RETURN BACK SAME ROUTE TO THOKOZA TEMPORARY ALLOCATED TAXI RANK.
- 7.1.1.1 THOKOZA TEMPORARY ALLOCATED TAXI RANK (Origin), J.G. STRYDOM STREET & POTGIETER STREET (MAYBERRY PARK) (Destination) - GPEMMGATA0716(1001LN1205BZ00051989)FROM THOKOZA TEMPORARY ALLOCATED TAXI RANK, TURN LEFT INTO KHUMALO STREET, PROCEED STRAIGHT AND JOIN POTGIETER ROAD DROP OFF AND LOAD, TURN LEFT INTO BENTONITE STREET DROP OFF AND LOAD, TURN LEFT INTO FLAMINK STREET DROP OFF AND LOAD, PROCEED STRAIGHT AND TURN RIGHT INTO DELPHINIUM STREET DROP OFF AND, LOAD, TURN RIGHT INTO J.G. STRYDOM STREET DROP OFF AND LOAD AND RETURN BACK SAME ROUTE TO THOKOZA TEMPORARY ALLOCATED TAXI RANK.
- 7.1.1.1 PALMRIDGE TEMPORARY ALLOCATED TAXI RANK (Origin), JOHANNESBURG CORNER JOUBERT STREET & BREE STREET TEMPORARY ALLOCATED TAXI RANK (Destination) -GPEMMGATA0719(10009X1001NX10051991)FROM PALMRIDGE TEMPORARY ALLOCATED TAXI RANK LOAD, PROCEED STRAIGHT INTO CELTIS STREET, TURN RIGHT INTO TEEBOS LYN, PROCEED STRAIGHT AND TURN RIGHT INTO K91, TURN LEFT INTO K146, PROCEED STRAIGHT AND TURN LEFT INTO R556, PROCEED STRAIGHT AND TURN RIGHT INTO BOYSENS ROAD DROP OFF AND LOAD,TURN RIGHT INTO SAUER STREET DROP OFF, TURN RIGHT INTO BREE STREET DROP OFF AND LOAD,

RETURN ROUTE:FROM BREE AND JOUBERT STREET TAXI RANK, TURN RIGHT INTO JEPPE STREET, TURN LEFT INTO SIMMONDS STREET, PROCEED STRAIGHT AND JOIN BOYSENS STREET, TURN LEFT INTO R556, TURN RIGHT INTO K146, TURN RIGHT INTO K91, AND RETURN BACKI SAME ROUTE TO PALMRIDGE TEMPORARY ALLOCATED TAXI RANK.

7.1.1.2 PALMRIDGE TEMPORARY ALLOCATED TAXI RANK (Origin), JOHANNESBURG CORNER JOUBERT STREET & BREE STREET TEMPORARY ALLOCATED TAXI RANK (Destination) -GPEMMGATA0719A1(10009X1001NX10051992)FROM PALMRIDGE TEMPORARY ALLOCATED TAXI RANK LOAD, PROCEED STRAIGHT INTO CELTIS STREET, TURN RIGHT INTO TEEBOS LYN, PROCEED STRAIGHT AND JOIN PIETERSON ROAD, TURN RIGHT INTO ABRAHAM STREET, INTO ADEN PARK TAXI RANK LOAD, RETURN BACK TO ABRAHAM STREET AND JOIN PIETERSON STREET, TURN LEFT INOT K146, PROCED STRAIGHT AND TURN RIGHT INTO R556, PROCEED STRAIGHT INTO BOYSENS STREET DROP OFF AND LOAD, TURN RIGHT INTO SAUER STREET DROP OFF, TURN RIGHT INTO BREE STREET DROP OFF AND LOAD,

RETURN ROUTE: FROM BREE AND JOUBERT STREET TAXI RANK, TURN RIGHT INTO JEPPE STREE, TURN LEFT INTO SIMMONDS STREET, PROCEED STRAIGHT AND JOIN BOYSENS STREET, TURN LEFT INTO R556,

TURN RIGHT INTO K146, TURN RIGHT INTO K91, AND RETURN BACK SAME ROUTE TO PALMRIDGE TEMPORARY ALLOCATED TAXI RANK.

- 7.1.1.2 PHOLA PARK TAXI RANK(THOKOZA) (Origin), JOHANNESBURG NOORD STREET TEMPORARY ALLOCATED TAXI RANK (Destination) - GPEMMGATA0722(10010X1001ND10051993)FROM PHOLA PARK TAXI RANK LOAD, TURN RIGHT INTO YENDE STREET, TURN RIGHT INTO K146, PROCEED STRAIGHT AND JOIN R556, PROCEED STRAIGHT AND JOIN J.G.STRYDOM STREET, TURN LEFT INTO HENNIE ALBERT STREET, TURN RIGHT INTO MICHELLE STREET, TURN LEFT AND JOIN R59, TURN RIGHT INTO SOUTH RAND ROAD, PROCEED STRAIGHT AND TURN LEFT INTO HEIDELBURG ROAD, PROCEED STRAIGHT INTO JOE SLOVO DRIVE, TURN LEFT INTO END STREET, TURN LEFT INTO WEMMER JUBILLE STREET, TURN RIGHT INTO VON WILLIEGH DROP OFF, TURN LEFT INTO JEPPE STREET DROP OFF, TURN RIGHT INTO KRUIS STREET DROP OFF, TURN RIGHT INTO BREE STREET DROP OFF, TURN LEFT INTO PLEIN STREET, TURN RIGHT INTO NOORD TEMPORARY ALLOCATED TAXI RANK DROP OFF AND LOAD. RETURN ROUTE: FROM NOORD RANK TURN RIGHT INTO END STREET, TURN LEFT INTO ROCKEY STREET, TURN RIGHT INTO SIVEWRIGHT STREET, PROCEED STRAIGHT AND JOIN M2, POROCEED STRAIGHT AND JOIN HEIDELBURG ROAD BACK TO PHOLA PARK TAXI RANK.
- 7.1.1.2 THOKOZA TEMPORARY ALLOCATED TAXI RANK (Origin), BRAKENHURST TEMPORARY ALLOCATED TAXI RANK (Destination) - GPEMMGATA0723(1001P01001P700051994)FROM THOKOZA TEMPORARY ALLOCATED TAXI RANK LOAD, TURN LEFT INTO KHUMALO STREET, PROCEED STRAIGHT INTO BOSWORTH STREET, TURN LEFT INTO POTGIETER STREET DROP OFF AND LOAD, PROCEED STRAIGHT AND TURN LEFT INTO SWAARTKOPPIES ROAD, TURN LEFT INTO VERMOOTEN ROAD DROP OFF AND LOAD, TURN LEFT INTO ABEL MOLLER STREET DROP OFF AND LOAD, RETURN BACK TO VERMOOTEN STREET, PROCEED STRAIGHT INTO PRINCE ALBERT STREET DROP OFF AND LOAD, PROCEED STRAIGHT AND JOIN RAE FRANKEL STREET DROP OF AND LOAD, TURN LEFT INTO HENNIE ALBERT STREET DROP OFF AND LOAD, PROCEED STRAIGHT AND TURN RIGHT INTO ANDRIES STREET DROP OFF AND LOAD, TURN RIGHT INTO DE VAAL STREET DROP OFF AND LOAD, PROCEED STRAIGHT AND TURN RIGHT INTO RAE FRANKEL STREET DROP OFF AND LOAD, BACK SAME ROUTE TO THOKOZA TEMPORARY ALLOCATED TAXI RANK.
- 7.1.1.2 THOKOZA TEMPORARY ALLOCATED TAXI RANK (Origin), BRAKENHURST TEMPORARY ALLOCATED TAXI RANK (Destination) GPEMMGATA0723A1(1001P01001P700051995)FROM THOKOZA TEMPORARY ALLOCATED TAXI RANK LOAD, TURN LEFT INTO KHUMALO STREET, TURN RIGHT INTO YENDE STREET, TURN RIGHT INTO K146 TURN LEFT INTO R556, TURN RIGHT INTO J.G.STRYDOM STREET DROP OFF AND LOAD, TURN LEFT INTO HENNIE ALBERT DROP OFF AND LOAD, TURN RIGHT INTO RAE FRANKEL STREET DROP OFF AND LOAD, PROCEED STRAIGHT AND JOIN PRINCE ALBERT DROP OFF AND LOAD, TURN LEFT INTO VERMOOTEN STREET DROP OFF AND LOAD, TURN RIGHT INTO ABEL MOLLER STREET DROP OFF AND LOAD, PROCEED STRAIGHT AND TURN RIGHT INTO BLPHINIUM STREET DROP OFF AND LOAD, PROCEED STRAIGHT AND TURN RIGHT INTO DELPHINIUM STREET DROP OFF AND LOAD, PROCEED STRAIGHT AND TURN RIGHT INTO ABEL MOLLER STREET DROP OFF AND LOAD, AND RETURN BACK SAME ROUTE TO THOKOZA TEMPORARY ALLOCATED TAXI RANK.
- 7.1.1.2 THOKOZA TEMPORARY ALLOCATED TAXI RANK (Origin), DIMAPAINT TAXI RANK (Destination) -GPEMM(GATA)0717(1001P01001P600119764)FROM THOKOZA TEMPORARY ALLOCATED TAXI RANK LOAD, PROCEED STRAIGHT INTO BOSWORTH STREET DROP OFF AND LOAD, TURN RIGHT INTO DAN JACOBS STREET DROP OFF AND LOAD, TURN LEFT INTO OLD VEREENIGING ROAD DROP OFF AND LOAD, TURN LEFT INTO COMBRINK STREET DROP OFF AND LOAD, TURN LEFT INTO GARFIELD STREET DROP OFF AND LOAD AND RETURN BACK SAME ROUTE TO THOKOZA TEMPORARY ALLOCATED TAXI RANK.

1) AOGPGP0125460 2) LUNGILE MABUZA 8410260673085 6	3) 113 GABELA STREET, THOKOZA, ALBERTON, 1426
4) not available New OL	5) 1 x 4 (Seating)
6)	Gazette Number: EKU - NMBT 33 (02 Sep 2018)
<ul><li>7.1.) Proposed List of Routes</li><li>7.1.1.) Metered taxi</li></ul>	
7.1.1.1. Area of Operation - The conveyance: Metered taxi serv	<i>v</i> ice.
National Route code:	
Board route code:	ica. (This must be in accordance with the application made before
the Gauteng Provincial Regulatory Entity. ).	ica. (This must be in accordance with the application made before
Origin: The operator is allowed to start the journey from	N KEMPTON PARK IN EKURHULENI.
Description:	
Time Tables: Not applicable	Degulatory Entity
Service conditions imposed by the Gauteng Provincial	5 , ,
	26

1. This operating license is subject to all relevant provisions of the National Land Transport Act 05 of 2009, the National Land Transport Regulations of 2009, the Regulations of Gauteng Public Transport Regulatory Entity of 2011, National Road Traffic Act 93 of 1996, Regulations in terms of the National Road Traffic Act, 1996 and all the by-laws relevant to the local authorities where the operator operates.

2. A valid certificate of fitness (COF) must be submitted to the Gauteng Provincial Regulatory Entity., on an annual basis, that is, one year from the date of issue.

3. The distinguishing mark issued with the operating licence must be displayed on the vehicle at all times in the manner prescribed.

4. The operator is allowed to operate a public transport service by means of a motor vehicle which is designed, or lawfully adapted, in compliance with the National Road Traffic Act, (Act No. 93 of 1996), to carry fewer than 7 seated persons, including the driver, where that vehicle:

(a) is available for hire by hailing, by telephone or otherwise;

(b) may stand for hire at a rank as defined above; and

(c) is equipped with a sealed meter calibrated to the specific vehicle in use, in good working order, for the purpose of determining the fare payable.

5. Metered taxis may leave their defined areas of operation if:

They carry the same passengers to and from their destinations or if the taxi returns empty.

6. The vehicle must be marked in the prescribed manner.

7. The vehicle that was approved for the operations shall not be altered without the Gauteng Provincial Regulatory Entity's approval.

8. A metered taxi may be operated at a fare not determined by the meter if the fare for the particular journey is agreed before the journey begins.

9. The authority and conditions contained herein may be reviewed at any time.

NOTE: THESE CONDITIONS MUST BE DISPLAYED WITHIN THE VEHICLE AT ALL TIMES. -

GPBRCMETKEMPT(1205LY1205LY00207477)The conveyance: Metered taxi service.

National Route code:

Board route code:

Destination: To any where in the Republic of South Africa. (This must be in accordance with the application made before the Gauteng Provincial Regulatory Entity. ).

Origin: The operator is allowed to start the journey from KEMPTON PARK IN EKURHULENI.

Description:

Time Tables: Not applicable

Service conditions imposed by the Gauteng Provincial Regulatory Entity:

1. This operating license is subject to all relevant provisions of the National Land Transport Act 05 of 2009, the National Land Transport Regulations of 2009, the Regulations of Gauteng Public Transport Regulatory Entity of 2011, National Road Traffic Act 93 of 1996, Regulations in terms of the National Road Traffic Act, 1996 and all the by-laws relevant to the local authorities where the operator operates.

2. A valid certificate of fitness (COF) must be submitted to the Gauteng Provincial Regulatory Entity., on an annual basis, that is, one year from the date of issue.

3. The distinguishing mark issued with the operating licence must be displayed on the vehicle at all times in the manner prescribed.

4. The operator is allowed to operate a public transport service by means of a motor vehicle which is designed, or lawfully adapted, in compliance with the National Road Traffic Act, (Act No. 93 of 1996), to carry fewer than 7 seated persons, including the driver, where that vehicle:

(a) is available for hire by hailing, by telephone or otherwise;

(b) may stand for hire at a rank as defined above; and

(c) is equipped with a sealed meter calibrated to the specific vehicle in use, in good working order, for the purpose of determining the fare payable.

5. Metered taxis may leave their defined areas of operation if:

They carry the same passengers to and from their destinations or if the taxi returns empty.

6. The vehicle must be marked in the prescribed manner.

7. The vehicle that was approved for the operations shall not be altered without the Gauteng Provincial Regulatory Entity's approval.

8. A metered taxi may be operated at a fare not determined by the meter if the fare for the particular journey is agreed before the journey begins.

Gazette Number: EKU - NMBT 33 (02 Sep 2018)

9. The authority and conditions contained herein may be reviewed at any time.

NOTE: THESÉ CONDITIONS MUST BE DISPLAYED WITHIN THE VEHICLE AT ALL TIMES.

6)

7.1.) Proposed List of Routes

7.1.1.) Metered taxi

7.1.1.1. Area of Operation - The conveyance: Metered taxi service. National Route code:

<sup>1)</sup> AOGPGP0125460 2) LUNGILE MABUZA 84102606730853) 113 GABELA STREET, THOKOZA, ALBERTON, 1426774) not availableNew OL5) 1 x 4 (Seating)

Board route code:

Destination: To any where in the Republic of South Africa. (This must be in accordance with the application made before the Gauteng Provincial Regulatory Entity. ).

Origin: The operator is allowed to start the journey from number 68 Maple Street, Pomona-Kempton Park

Description: Time Tables: Not applicable

Service conditions imposed by the Gauteng Provincial Regulatory Entity:

1. This operating license is subject to all relevant provisions of the National Land Transport Act 05 of 2009, the National Land Transport Regulations of 2009, the Regulations of Gauteng Public Transport Regulatory Entity of 2011, National Road Traffic Act 93 of 1996, Regulations in terms of the National Road Traffic Act, 1996 and all the by-laws relevant to the local authorities where the operator operates.

2. A valid certificate of fitness (COF) must be submitted to the Gauteng Provincial Regulatory Entity., on an annual basis, that is, one year from the date of issue.

3. The distinguishing mark issued with the operating licence must be displayed on the vehicle at all times in the manner prescribed.

4. The operator is allowed to operate a public transport service by means of a motor vehicle which is designed, or lawfully adapted, in compliance with the National Road Traffic Act, (Act No. 93 of 1996), to carry fewer than 7 seated persons, including the driver, where that vehicle:

(a) is available for hire by hailing, by telephone or otherwise;

(b) may stand for hire at a rank as defined above; and

(c) is equipped with a sealed meter calibrated to the specific vehicle in use, in good working order, for the purpose of determining the fare payable.

5. Metered taxis may leave their defined areas of operation if:

They carry the same passengers to and from their destinations or if the taxi returns empty.

6. The vehicle must be marked in the prescribed manner.

7. The vehicle that was approved for the operations shall not be altered without the Gauteng Provincial Regulatory

Entity's approval.

8. A metered taxi may be operated at a fare not determined by the meter if the fare for the particular journey is agreed before the journey begins.

9. The authority and conditions contained herein may be reviewed at any time.

NOTE: THESE CONDITIONS MUST BE DISPLAYED WITHIN THE VEHICLE AT ALL TIMES.

- GPBRCMETKEMP(1205LY1205LY00251225)The conveyance: Metered taxi service.

National Route code:

Board route code:

Destination: To any where in the Republic of South Africa. (This must be in accordance with the application made before the Gauteng Provincial Regulatory Entity. ).

Origin: The operator is allowed to start the journey from number 68 Maple Street, Pomona-Kempton Park Description:

Time Tables: Not applicable

Service conditions imposed by the Gauteng Provincial Regulatory Entity:

1. This operating license is subject to all relevant provisions of the National Land Transport Act 05 of 2009, the National Land Transport Regulations of 2009, the Regulations of Gauteng Public Transport Regulatory Entity of 2011, National Road Traffic Act 93 of 1996, Regulations in terms of the National Road Traffic Act, 1996 and all the by-laws relevant to the local authorities where the operator operates.

2. A valid certificate of fitness (COF) must be submitted to the Gauteng Provincial Regulatory Entity., on an annual basis, that is, one year from the date of issue.

3. The distinguishing mark issued with the operating licence must be displayed on the vehicle at all times in the manner prescribed.

4. The operator is allowed to operate a public transport service by means of a motor vehicle which is designed, or lawfully adapted, in compliance with the National Road Traffic Act, (Act No. 93 of 1996), to carry fewer than 7 seated persons, including the driver, where that vehicle:

(a) is available for hire by hailing, by telephone or otherwise;

(b) may stand for hire at a rank as defined above; and

(c) is equipped with a sealed meter calibrated to the specific vehicle in use, in good working order, for the purpose of determining the fare payable.

5. Metered taxis may leave their defined areas of operation if:

They carry the same passengers to and from their destinations or if

the taxi returns empty.

6. The vehicle must be marked in the prescribed manner.

7. The vehicle that was approved for the operations shall not be altered without the Gauteng Provincial Regulatory Entity's approval.

8. A metered taxi may be operated at a fare not determined by the meter if the fare for the particular journey is agreed before the journey begins.

9. The authority and conditions contained herein may be reviewed at any time.

NOTE: THESÉ CONDITIONS MUST BE DISPLAYED WITHIN THE VEHICLE AT ALL TIMES.

7			2092851090 <b>8</b> 6 38 LIMARIE GOODMAN ROAD, BEYERSPARK, BOKSBURG, 1450
<ol> <li>4) not a</li> </ol>	vailable	New OL	5) 1 x 4 (Seating)
6)			Gazette Number: EKU - NMBT 33 (02 Sep 2018)
,	•	t of Routes	
7.1.1.)	Metered ta	xi	
7.1.1.1.		peration - The conveyance: Meter	ed taxi service.
	Board rou	Route code: te code:	
	Destinatio	n: To any where in the Republic o	f South Africa. (This must be in accordance with the application made before
		ng Provincial Regulatory Entity. ).	ourney from number 68 Maple Street,Pomona-Kempton Park
	Descriptio		
		es: Not applicable	Description Description - Entitle
		onditions imposed by the Gauteng erating license is subject to all rele	Provincial Regulatory Entity: evant provisions of the National Land Transport Act 05 of 2009, the National
	Land Tran Road Traf	sport Regulations of 2009, the Re	gulations of Gauteng Public Transport Regulatory Entity of 2011, National terms of the National Road Traffic Act, 1996 and all the by-laws relevant to
			ie submitted to the Gauteng Provincial Regulatory Entity., on an annual basi
	that is, on	e year from the date of issue.	
	3. The dis prescribed	5 S	perating licence must be displayed on the vehicle at all times in the manner
	4. The ope adapted, i	erator is allowed to operate a publ	ic transport service by means of a motor vehicle which is designed, or lawful ad Traffic Act, (Act No. 93 of 1996), to carry fewer than 7 seated persons,
		lable for hire by hailing, by telepho	ne or otherwise;
	(b) may st	and for hire at a rank as defined a	bove; and
		pped with a sealed meter calibrate	ed to the specific vehicle in use, in good working order, for the purpose of
	5. Metere	d taxis may leave their defined an	
		y the same passengers to and fror turns empty.	n their destinations or if
	6. The vel	nicle must be marked in the presci	
			erations shall not be altered without the Gauteng Provincial Regulatory
	Entity's ap 8. A meter		not determined by the meter if the fare for the particular journey is agreed
	before the	journey begins.	
			erein may be reviewed at any time. SPLAYED WITHIN THE VEHICLE AT ALL TIMES.
	- GPBRC	METKEMP(1205LY1205LY00251	225)The conveyance: Metered taxi service.
		Route code:	
	Board rou Destinatio		f South Africa. (This must be in accordance with the application made before
	the Gaute	ng Provincial Regulatory Entity. ).	
	Origin: Th Descriptio		purney from number 68 Maple Street,Pomona-Kempton Park
		es: Not applicable	
	Service co	onditions imposed by the Gauteng	
			evant provisions of the National Land Transport Act 05 of 2009, the National gulations of Gauteng Public Transport Regulatory Entity of 2011, National
			terms of the National Road Traffic Act, 1996 and all the by-laws relevant to
		authorities where the operator ope	
		e year from the date of issue.	be submitted to the Gauteng Provincial Regulatory Entity., on an annual basi
	3. The dis	tinguishing mark issued with the o	perating licence must be displayed on the vehicle at all times in the manner
	prescribed		ic transport service by means of a motor vehicle which is designed, or lawful
	adapted, i including	n compliance with the National Ro the driver, where that vehicle:	ad Traffic Act, (Act No. 93 of 1996), to carry fewer than 7 seated persons,
		lable for hire by hailing, by telepho and for hire at a rank as defined a	
			to the specific vehicle in use, in good working order, for the purpose of
	determinir	ng the fare payable.	
		ed taxis may leave their defined are y the same passengers to and from	
			29

the taxi returns empty.

6. The vehicle must be marked in the prescribed manner.

7. The vehicle that was approved for the operations shall not be altered without the Gauteng Provincial Regulatory Entity's approval.

8. A metered taxi may be operated at a fare not determined by the meter if the fare for the particular journey is agreed before the journey begins.

9. The authority and conditions contained herein may be reviewed at any time.

NOTE: THESÉ CONDITIONS MUST BE DISPLAYED WITHIN THE VEHICLE AT ALL TIMES.

1) AOGPGP0125463 2) MIRIAM MOFOKENG-BROWN 5 5311190827085 3) 1A IRENE STREET, GERMISTON, EKURHULENI,

5	5311190827085	1401	
<ol><li>not available</li></ol>	New OL	5) 1 x 4 (Seating)	
6)		Gazette Number:	EKU - NMBT 33 (02 Sep 2018)

#### 7.1.) Proposed List of Routes

7.1.1.) Metered taxi

7.1.1.1. Area of Operation - The conveyance: Metered taxi service.

National Route code:

Board route code:

Destination: To any where in the Republic of South Africa. (This must be in accordance with the application made before the Gauteng Provincial Regulatory Entity. ).

Origin: The operator is allowed to start the journey from number 68 Maple Street, Pomona-Kempton Park Description:

Time Tables: Not applicable

Service conditions imposed by the Gauteng Provincial Regulatory Entity:

1. This operating license is subject to all relevant provisions of the National Land Transport Act 05 of 2009, the National Land Transport Regulations of 2009, the Regulations of Gauteng Public Transport Regulatory Entity of 2011, National Road Traffic Act 93 of 1996, Regulations in terms of the National Road Traffic Act, 1996 and all the by-laws relevant to the local authorities where the operator operates.

2. A valid certificate of fitness (COF) must be submitted to the Gauteng Provincial Regulatory Entity., on an annual basis, that is, one year from the date of issue.

3. The distinguishing mark issued with the operating licence must be displayed on the vehicle at all times in the manner prescribed.

4. The operator is allowed to operate a public transport service by means of a motor vehicle which is designed, or lawfully adapted, in compliance with the National Road Traffic Act, (Act No. 93 of 1996), to carry fewer than 7 seated persons, including the driver, where that vehicle:

(a) is available for hire by hailing, by telephone or otherwise;

(b) may stand for hire at a rank as defined above; and

(c) is equipped with a sealed meter calibrated to the specific vehicle in use, in good working order, for the purpose of determining the fare payable.

5. Metered taxis may leave their defined areas of operation if:

They carry the same passengers to and from their destinations or if

the taxi returns empty.

6. The vehicle must be marked in the prescribed manner.

7. The vehicle that was approved for the operations shall not be altered without the Gauteng Provincial Regulatory Entity's approval.

8. A metered taxi may be operated at a fare not determined by the meter if the fare for the particular journey is agreed before the journey begins.

9. The authority and conditions contained herein may be reviewed at any time.

NOTE: THESE CONDITIONS MUST BE DISPLAYED WITHIN THE VEHICLE AT ALL TIMES.

- GPBRCMETKEMP(1205LY1205LY00251225)The conveyance: Metered taxi service.

National Route code:

Board route code:

Destination: To any where in the Republic of South Africa. (This must be in accordance with the application made before the Gauteng Provincial Regulatory Entity. ).

Origin: The operator is allowed to start the journey from number 68 Maple Street, Pomona-Kempton Park

Description:

Time Tables: Not applicable

Service conditions imposed by the Gauteng Provincial Regulatory Entity:

1. This operating license is subject to all relevant provisions of the National Land Transport Act 05 of 2009, the National Land Transport Regulations of 2009, the Regulations of Gauteng Public Transport Regulatory Entity of 2011, National Road Traffic Act 93 of 1996, Regulations in terms of the National Road Traffic Act, 1996 and all the by-laws relevant to the local authorities where the operator operates.

2. A valid certificate of fitness (COF) must be submitted to the Gauteng Provincial Regulatory Entity., on an annual basis, that is, one year from the date of issue.

3. The distinguishing mark issued with the operating licence must be displayed on the vehicle at all times in the manner prescribed.

4. The operator is allowed to operate a public transport service by means of a motor vehicle which is designed, or lawfully adapted, in compliance with the National Road Traffic Act, (Act No. 93 of 1996), to carry fewer than 7 seated persons, including the driver, where that vehicle:

(a) is available for hire by hailing, by telephone or otherwise;

(b) may stand for hire at a rank as defined above; and

(c) is equipped with a sealed meter calibrated to the specific vehicle in use, in good working order, for the purpose of determining the fare payable.

5. Metered taxis may leave their defined areas of operation if:

They carry the same passengers to and from their destinations or if

the taxi returns empty.

6. The vehicle must be marked in the prescribed manner.

7. The vehicle that was approved for the operations shall not be altered without the Gauteng Provincial Regulatory Entity's approval.

8. A metered taxi may be operated at a fare not determined by the meter if the fare for the particular journey is agreed before the journey begins.

9. The authority and conditions contained herein may be reviewed at any time.

NOTE: THESE CONDITIONS MUST BE DISPLAYED WITHIN THE VEHICLE AT ALL TIMES.

1) AOGPGP012546	4 2) PATRICK THEMBEKHAYA CONCO	3) 26 GAMKARIVIER CRESCENT, DALPARK	DALPARK
1	6006215729089	EXTENSION 6, BRAKPAN, 1541	
<ol><li>not available</li></ol>	New OL	5) 1 x 4 (Seating)	
6)		Gazette Number: EKU - NMBT 33 (02 Sep 2018)	3 (02 Sep 2018)

7.1.) Proposed List of Routes

7.1.1.) Metered taxi

7.1.1.1. Area of Operation - The conveyance: Metered taxi service.

National Route code:

Board route code:

Destination: To any where in the Republic of South Africa. (This must be in accordance with the application made before the Gauteng Provincial Regulatory Entity. ).

Origin: The operator is allowed to start the journey from number 68 Maple Street, Pomona-Kempton Park Description:

Time Tables: Not applicable

Service conditions imposed by the Gauteng Provincial Regulatory Entity:

1. This operating license is subject to all relevant provisions of the National Land Transport Act 05 of 2009, the National Land Transport Regulations of 2009, the Regulations of Gauteng Public Transport Regulatory Entity of 2011, National Road Traffic Act 93 of 1996, Regulations in terms of the National Road Traffic Act, 1996 and all the by-laws relevant to the local authorities where the operator operates.

2. A valid certificate of fitness (COF) must be submitted to the Gauteng Provincial Regulatory Entity., on an annual basis, that is, one year from the date of issue.

3. The distinguishing mark issued with the operating licence must be displayed on the vehicle at all times in the manner prescribed.

4. The operator is allowed to operate a public transport service by means of a motor vehicle which is designed, or lawfully adapted, in compliance with the National Road Traffic Act, (Act No. 93 of 1996), to carry fewer than 7 seated persons, including the driver, where that vehicle:

(a) is available for hire by hailing, by telephone or otherwise;

(b) may stand for hire at a rank as defined above; and

(c) is equipped with a sealed meter calibrated to the specific vehicle in use, in good working order, for the purpose of determining the fare payable.

5. Metered taxis may leave their defined areas of operation if:

They carry the same passengers to and from their destinations or if

the taxi returns empty.

6. The vehicle must be marked in the prescribed manner.

7. The vehicle that was approved for the operations shall not be altered without the Gauteng Provincial Regulatory Entity's approval.

8. A metered taxi may be operated at a fare not determined by the meter if the fare for the particular journey is agreed before the journey begins.

9. The authority and conditions contained herein may be reviewed at any time.

NOTE: THESE CONDITIONS MUST BE DISPLAYED WITHIN THE VEHICLE AT ALL TIMES.

- GPBRCMETKEMP(1205LY1205LY00251225)The conveyance: Metered taxi service.

National Route code:

Board route code:

Destination: To any where in the Republic of South Africa. (This must be in accordance with the application made before

the Gauteng Provincial Regulatory Entity. ).

Origin: The operator is allowed to start the journey from number 68 Maple Street, Pomona-Kempton Park

Description: Time Tables: Not applicable

Service conditions imposed by the Gauteng Provincial Regulatory Entity:

1. This operating license is subject to all relevant provisions of the National Land Transport Act 05 of 2009, the National Land Transport Regulations of 2009, the Regulations of Gauteng Public Transport Regulatory Entity of 2011, National Road Traffic Act 93 of 1996, Regulations in terms of the National Road Traffic Act, 1996 and all the by-laws relevant to the local authorities where the operator operates.

2. A valid certificate of fitness (COF) must be submitted to the Gauteng Provincial Regulatory Entity., on an annual basis, that is, one year from the date of issue.

The distinguishing mark issued with the operating licence must be displayed on the vehicle at all times in the manner prescribed.

4. The operator is allowed to operate a public transport service by means of a motor vehicle which is designed, or lawfully adapted, in compliance with the National Road Traffic Act, (Act No. 93 of 1996), to carry fewer than 7 seated persons, including the driver, where that vehicle:

(a) is available for hire by hailing, by telephone or otherwise;

(b) may stand for hire at a rank as defined above; and

(c) is equipped with a sealed meter calibrated to the specific vehicle in use, in good working order, for the purpose of determining the fare payable.

5. Metered taxis may leave their defined areas of operation if:

They carry the same passengers to and from their destinations or if

the taxi returns empty.

6. The vehicle must be marked in the prescribed manner.

7. The vehicle that was approved for the operations shall not be altered without the Gauteng Provincial Regulatory Entity's approval.

8. A metered taxi may be operated at a fare not determined by the meter if the fare for the particular journey is agreed before the journey begins.

9. The authority and conditions contained herein may be reviewed at any time.

NOTE: THESE CONDITIONS MUST BE DISPLAYED WITHIN THE VEHICLE AT ALL TIMES.

1) AOGPGP0125466 2) BONANI STANLEY MHLONGO		3) 14593 SILUMA DRIVE, SPRUITVIEW, KATLEHONG,	
4	7606055695081	1400	
<ol><li>not available</li></ol>	New OL	5) 1 x 4 (Seating)	
6)		Gazette Number: EKU - NMBT 33 (02 Sep 2018)	

-

7.1.) Proposed List of Routes

7.1.1.) Metered taxi

7.1.1.1. Area of Operation - The conveyance: Metered taxi service.

National Route code:

Board route code:

Destination: To any where in the Republic of South Africa. (This must be in accordance with the application made before the Gauteng Provincial Regulatory Entity. ).

Origin: The operator is allowed to start the journey from number 68 Maple Street, Pomona-Kempton Park

Description:

Time Tables: Not applicable

Service conditions imposed by the Gauteng Provincial Regulatory Entity:

1. This operating license is subject to all relevant provisions of the National Land Transport Act 05 of 2009, the National Land Transport Regulations of 2009, the Regulations of Gauteng Public Transport Regulatory Entity of 2011, National Road Traffic Act 93 of 1996, Regulations in terms of the National Road Traffic Act, 1996 and all the by-laws relevant to the local authorities where the operator operates.

2. A valid certificate of fitness (COF) must be submitted to the Gauteng Provincial Regulatory Entity., on an annual basis, that is, one year from the date of issue.

3. The distinguishing mark issued with the operating licence must be displayed on the vehicle at all times in the manner prescribed.

4. The operator is allowed to operate a public transport service by means of a motor vehicle which is designed, or lawfully adapted, in compliance with the National Road Traffic Act, (Act No. 93 of 1996), to carry fewer than 7 seated persons, including the driver, where that vehicle:

(a) is available for hire by hailing, by telephone or otherwise;

(b) may stand for hire at a rank as defined above; and

(c) is equipped with a sealed meter calibrated to the specific vehicle in use, in good working order, for the purpose of determining the fare payable.

5. Metered taxis may leave their defined areas of operation if:

They carry the same passengers to and from their destinations or if

the taxi returns empty.

6. The vehicle must be marked in the prescribed manner.

7. The vehicle that was approved for the operations shall not be altered without the Gauteng Provincial Regulatory Entity's approval.

8. A metered taxi may be operated at a fare not determined by the meter if the fare for the particular journey is agreed before the journey begins.

9. The authority and conditions contained herein may be reviewed at any time.

NOTE: THESE CONDITIONS MUST BE DISPLAYED WITHIN THE VEHICLE AT ALL TIMES.

- GPBRCMETKEMP(1205LY1205LY00251225)The conveyance: Metered taxi service. National Route code:

Board route code:

Destination: To any where in the Republic of South Africa. (This must be in accordance with the application made before the Gauteng Provincial Regulatory Entity. ).

Origin: The operator is allowed to start the journey from number 68 Maple Street, Pomona-Kempton Park

Description:

Time Tables: Not applicable

Service conditions imposed by the Gauteng Provincial Regulatory Entity:

1. This operating license is subject to all relevant provisions of the National Land Transport Act 05 of 2009, the National Land Transport Regulations of 2009, the Regulations of Gauteng Public Transport Regulatory Entity of 2011, National Road Traffic Act 93 of 1996, Regulations in terms of the National Road Traffic Act, 1996 and all the by-laws relevant to the local authorities where the operator operates.

2. A valid certificate of fitness (COF) must be submitted to the Gauteng Provincial Regulatory Entity., on an annual basis, that is, one year from the date of issue.

3. The distinguishing mark issued with the operating licence must be displayed on the vehicle at all times in the manner prescribed.

4. The operator is allowed to operate a public transport service by means of a motor vehicle which is designed, or lawfully adapted, in compliance with the National Road Traffic Act, (Act No. 93 of 1996), to carry fewer than 7 seated persons, including the driver, where that vehicle:

(a) is available for hire by hailing, by telephone or otherwise;

(b) may stand for hire at a rank as defined above; and

(c) is equipped with a sealed meter calibrated to the specific vehicle in use, in good working order, for the purpose of determining the fare payable.

5. Metered taxis may leave their defined areas of operation if:

They carry the same passengers to and from their destinations or if

the taxi returns empty.

6. The vehicle must be marked in the prescribed manner.

7. The vehicle that was approved for the operations shall not be altered without the Gauteng Provincial Regulatory Entity's approval.

8. A metered taxi may be operated at a fare not determined by the meter if the fare for the particular journey is agreed before the journey begins.

9. The authority and conditions contained herein may be reviewed at any time.

NOTE: THESE CONDITIONS MUST BE DISPLAYED WITHIN THE VEHICLE AT ALL TIMES.

1) AOGPGP012546	7 2) PRINCE JOHANNES MASANGO	3) 7513 MATSOBA	ANE STREET, EXT 1 TOKOZA,
0	8504286195089	ALBERTON, 14	26
<ol><li>not available</li></ol>	New OL	5) 1 x 4 (Seating)	
6)		Gazette Number:	EKU - NMBT 33 (02 Sep 2018)

7.1.) Proposed List of Routes

7.1.1.) Metered taxi

7.1.1.1. Area of Operation - The conveyance: Metered taxi service.

National Route code:

Board route code:

Destination: To any where in the Republic of South Africa. (This must be in accordance with the application made before the Gauteng Provincial Regulatory Entity. ).

Origin: The operator is allowed to start the journey from number 68 Maple Street, Pomona-Kempton Park

Description:

Time Tables: Not applicable

Service conditions imposed by the Gauteng Provincial Regulatory Entity:

1. This operating license is subject to all relevant provisions of the National Land Transport Act 05 of 2009, the National Land Transport Regulations of 2009, the Regulations of Gauteng Public Transport Regulatory Entity of 2011, National Road Traffic Act 93 of 1996, Regulations in terms of the National Road Traffic Act, 1996 and all the by-laws relevant to the local authorities where the operator operates.

2. A valid certificate of fitness (COF) must be submitted to the Gauteng Provincial Regulatory Entity., on an annual basis, that is, one year from the date of issue.

3. The distinguishing mark issued with the operating licence must be displayed on the vehicle at all times in the manner prescribed.

4. The operator is allowed to operate a public transport service by means of a motor vehicle which is designed, or lawfully adapted, in compliance with the National Road Traffic Act, (Act No. 93 of 1996), to carry fewer than 7 seated persons, including the driver, where that vehicle:

(a) is available for hire by hailing, by telephone or otherwise;

(b) may stand for hire at a rank as defined above; and

(c) is equipped with a sealed meter calibrated to the specific vehicle in use, in good working order, for the purpose of determining the fare payable.

5. Metered taxis may leave their defined areas of operation if:

They carry the same passengers to and from their destinations or if

the taxi returns empty.

6. The vehicle must be marked in the prescribed manner.

7. The vehicle that was approved for the operations shall not be altered without the Gauteng Provincial Regulatory Entity's approval.

8. A metered taxi may be operated at a fare not determined by the meter if the fare for the particular journey is agreed before the journey begins.

9. The authority and conditions contained herein may be reviewed at any time.

NOTE: THESE CONDITIONS MUST BE DISPLAYED WITHIN THE VEHICLE AT ALL TIMES.

- GPBRCMETKEMP(1205LY1205LY00251225)The conveyance: Metered taxi service.

National Route code:

Board route code:

Destination: To any where in the Republic of South Africa. (This must be in accordance with the application made before the Gauteng Provincial Regulatory Entity. ).

Origin: The operator is allowed to start the journey from number 68 Maple Street, Pomona-Kempton Park Description:

Time Tables: Not applicable

Service conditions imposed by the Gauteng Provincial Regulatory Entity:

1. This operating license is subject to all relevant provisions of the National Land Transport Act 05 of 2009, the National Land Transport Regulations of 2009, the Regulations of Gauteng Public Transport Regulatory Entity of 2011, National Road Traffic Act 93 of 1996, Regulations in terms of the National Road Traffic Act, 1996 and all the by-laws relevant to the local authorities where the operator operates.

2. A valid certificate of fitness (COF) must be submitted to the Gauteng Provincial Regulatory Entity., on an annual basis, that is, one year from the date of issue.

3. The distinguishing mark issued with the operating licence must be displayed on the vehicle at all times in the manner prescribed.

4. The operator is allowed to operate a public transport service by means of a motor vehicle which is designed, or lawfully adapted, in compliance with the National Road Traffic Act, (Act No. 93 of 1996), to carry fewer than 7 seated persons, including the driver, where that vehicle:

(a) is available for hire by hailing, by telephone or otherwise;

(b) may stand for hire at a rank as defined above; and

(c) is equipped with a sealed meter calibrated to the specific vehicle in use, in good working order, for the purpose of determining the fare payable.

5. Metered taxis may leave their defined areas of operation if:

They carry the same passengers to and from their destinations or if

the taxi returns empty.

6. The vehicle must be marked in the prescribed manner.

7. The vehicle that was approved for the operations shall not be altered without the Gauteng Provincial Regulatory Entity's approval.

8. A metered taxi may be operated at a fare not determined by the meter if the fare for the particular journey is agreed before the journey begins.

9. The authority and conditions contained herein may be reviewed at any time.

NOTE: THESE CONDITIONS MUST BE DISPLAYED WITHIN THE VEHICLE AT ALL TIMES.

<ol> <li>AOGPGP0125467         <ul> <li>4</li> <li>4) not available</li> <li>6)</li> </ul> </li> </ol>	7 2) MMADIBOKE ISAAC LEDWABA 8305175915086 New OL	<sup>´</sup> 1632 5) 1 x 4 (Seating)	SECTION, TEMBISA, KEMPTON PARK, EKU - NMBT 33 (02 Sep 2018)
7.1.) Proposed List c 7.1.1.) Metered taxi			
7.1.1.1. Area of Ope	eration - The conveyance: Metered taxi serv	/ice.	

7.1.1.1. Area of Operation - The conveyance: Metered taxi service. National Route code:

Board route code:

Destination: To any where in the Republic of South Africa. (This must be in accordance with the application made before the Gauteng Provincial Regulatory Entity. ).

Origin: The operator is allowed to start the journey from number 68 Maple Street, Pomona-Kempton Park

Description:

Time Tables: Not applicable

Service conditions imposed by the Gauteng Provincial Regulatory Entity:

1. This operating license is subject to all relevant provisions of the National Land Transport Act 05 of 2009, the National Land Transport Regulations of 2009, the Regulations of Gauteng Public Transport Regulatory Entity of 2011, National Road Traffic Act 93 of 1996, Regulations in terms of the National Road Traffic Act, 1996 and all the by-laws relevant to the local authorities where the operator operates.

2. A valid certificate of fitness (COF) must be submitted to the Gauteng Provincial Regulatory Entity., on an annual basis, that is, one year from the date of issue.

3. The distinguishing mark issued with the operating licence must be displayed on the vehicle at all times in the manner prescribed.

4. The operator is allowed to operate a public transport service by means of a motor vehicle which is designed, or lawfully adapted, in compliance with the National Road Traffic Act, (Act No. 93 of 1996), to carry fewer than 7 seated persons, including the driver, where that vehicle:

(a) is available for hire by hailing, by telephone or otherwise;

(b) may stand for hire at a rank as defined above; and

(c) is equipped with a sealed meter calibrated to the specific vehicle in use, in good working order, for the purpose of determining the fare payable.

5. Metered taxis may leave their defined areas of operation if:

They carry the same passengers to and from their destinations or if the taxi returns empty.

6. The vehicle must be marked in the prescribed manner.

7. The vehicle that was approved for the operations shall not be altered without the Gauteng Provincial Regulatory Entity's approval.

8. A metered taxi may be operated at a fare not determined by the meter if the fare for the particular journey is agreed before the journey begins.

9. The authority and conditions contained herein may be reviewed at any time.

NOTE: THESE CONDITIONS MUST BE DISPLAYED WITHIN THE VEHICLE AT ALL TIMES.

- GPBRCMETKEMP(1205LY1205LY00251225)The conveyance: Metered taxi service.

National Route code:

Board route code:

Destination: To any where in the Republic of South Africa. (This must be in accordance with the application made before the Gauteng Provincial Regulatory Entity. ).

Origin: The operator is allowed to start the journey from number 68 Maple Street, Pomona-Kempton Park

Description:

Time Tables: Not applicable

Service conditions imposed by the Gauteng Provincial Regulatory Entity:

1. This operating license is subject to all relevant provisions of the National Land Transport Act 05 of 2009, the National Land Transport Regulations of 2009, the Regulations of Gauteng Public Transport Regulatory Entity of 2011, National Road Traffic Act 93 of 1996, Regulations in terms of the National Road Traffic Act, 1996 and all the by-laws relevant to the local authorities where the operator operates.

2. A valid certificate of fitness (COF) must be submitted to the Gauteng Provincial Regulatory Entity., on an annual basis, that is, one year from the date of issue.

3. The distinguishing mark issued with the operating licence must be displayed on the vehicle at all times in the manner prescribed.

4. The operator is allowed to operate a public transport service by means of a motor vehicle which is designed, or lawfully adapted, in compliance with the National Road Traffic Act, (Act No. 93 of 1996), to carry fewer than 7 seated persons, including the driver, where that vehicle:

(a) is available for hire by hailing, by telephone or otherwise;

(b) may stand for hire at a rank as defined above; and

(c) is equipped with a sealed meter calibrated to the specific vehicle in use, in good working order, for the purpose of determining the fare payable.

5. Metered taxis may leave their defined areas of operation if:

They carry the same passengers to and from their destinations or if

the taxi returns empty.

6. The vehicle must be marked in the prescribed manner.

7. The vehicle that was approved for the operations shall not be altered without the Gauteng Provincial Regulatory Entity's approval.

8. A metered taxi may be operated at a fare not determined by the meter if the fare for the particular journey is agreed before the journey begins.

9. The authority and conditions contained herein may be reviewed at any time.

NOTE: THESE CONDITIONS MUST BE DISPLAYED WITHIN THE VEHICLE AT ALL TIMES.

1) AOGPGP0125467 2)	UZWELITHE JOHANNES NKWEMDE	3)	15474 CHOSE STREET, TSAKANE, BRAKPAN, 1540
5	7912145270087		

4) not available New OL

5) 1 x 4 (Seating)

6)

Gazette Number: EKU - NMBT 33 (02 Sep 2018)

#### 7.1.) Proposed List of Routes

7.1.1.) Metered taxi

7.1.1.1. Area of Operation - The conveyance: Metered taxi service.

National Route code:

Board route code:

Destination: To any where in the Republic of South Africa. (This must be in accordance with the application made before the Gauteng Provincial Regulatory Entity. ).

Origin: The operator is allowed to start the journey from number 68 Maple Street, Pomona-Kempton Park

Description: Time Tables: Not applicable

Service conditions imposed by the Gauteng Provincial Regulatory Entity:

1. This operating license is subject to all relevant provisions of the National Land Transport Act 05 of 2009, the National Land Transport Regulations of 2009, the Regulations of Gauteng Public Transport Regulatory Entity of 2011, National Road Traffic Act 93 of 1996, Regulations in terms of the National Road Traffic Act, 1996 and all the by-laws relevant to the local authorities where the operator operates.

2. A valid certificate of fitness (COF) must be submitted to the Gauteng Provincial Regulatory Entity., on an annual basis, that is, one year from the date of issue.

3. The distinguishing mark issued with the operating licence must be displayed on the vehicle at all times in the manner prescribed.

4. The operator is allowed to operate a public transport service by means of a motor vehicle which is designed, or lawfully adapted, in compliance with the National Road Traffic Act, (Act No. 93 of 1996), to carry fewer than 7 seated persons, including the driver, where that vehicle:

(a) is available for hire by hailing, by telephone or otherwise;

(b) may stand for hire at a rank as defined above; and

(c) is equipped with a sealed meter calibrated to the specific vehicle in use, in good working order, for the purpose of determining the fare payable.

5. Metered taxis may leave their defined areas of operation if:

They carry the same passengers to and from their destinations or if

the taxi returns empty.

6. The vehicle must be marked in the prescribed manner.

7. The vehicle that was approved for the operations shall not be altered without the Gauteng Provincial Regulatory Entity's approval.

8. A metered taxi may be operated at a fare not determined by the meter if the fare for the particular journey is agreed before the journey begins.

9. The authority and conditions contained herein may be reviewed at any time.

NOTE: THESE CONDITIONS MUST BE DISPLAYED WITHIN THE VEHICLE AT ALL TIMES.

- GPBRCMETKEMP(1205LY1205LY00251225)The conveyance: Metered taxi service.

National Route code:

Board route code:

Destination: To any where in the Republic of South Africa. (This must be in accordance with the application made before the Gauteng Provincial Regulatory Entity. ).

Origin: The operator is allowed to start the journey from number 68 Maple Street, Pomona-Kempton Park

Description:

Time Tables: Not applicable

Service conditions imposed by the Gauteng Provincial Regulatory Entity:

1. This operating license is subject to all relevant provisions of the National Land Transport Act 05 of 2009, the National Land Transport Regulations of 2009, the Regulations of Gauteng Public Transport Regulatory Entity of 2011, National Road Traffic Act 93 of 1996, Regulations in terms of the National Road Traffic Act, 1996 and all the by-laws relevant to the local authorities where the operator operates.

2. A valid certificate of fitness (COF) must be submitted to the Gauteng Provincial Regulatory Entity., on an annual basis, that is, one year from the date of issue.

3. The distinguishing mark issued with the operating licence must be displayed on the vehicle at all times in the manner prescribed.

4. The operator is allowed to operate a public transport service by means of a motor vehicle which is designed, or lawfully adapted, in compliance with the National Road Traffic Act, (Act No. 93 of 1996), to carry fewer than 7 seated persons, including the driver, where that vehicle:

(a) is available for hire by hailing, by telephone or otherwise;

(b) may stand for hire at a rank as defined above; and

(c) is equipped with a sealed meter calibrated to the specific vehicle in use, in good working order, for the purpose of determining the fare payable.

5. Metered taxis may leave their defined areas of operation if:

They carry the same passengers to and from their destinations or if

the taxi returns empty.

6. The vehicle must be marked in the prescribed manner.

7. The vehicle that was approved for the operations shall not be altered without the Gauteng Provincial Regulatory Entity's approval.

36

8. A metered taxi may be operated at a fare not determined by the meter if the fare for the particular journey is agreed before the journey begins.

TEMBISA, 1632

3) 4850 MASHEGO STREET, PHOMOLONG SECTION,

9. The authority and conditions contained herein may be reviewed at any time.

1) AOGPGP0125467 2) S' BUSISO MATHEW KHESWA

8908106054089

8

NOTE: THESE CONDITIONS MUST BE DISPLAYED WITHIN THE VEHICLE AT ALL TIMES.

<ol><li>not available</li></ol>	New OL	5) 1 x 4 (Seating)	
6)		Gazette Number:	EKU - NMBT 33 (02 Sep 2018)
7.1.) Proposed List o	of Routes		
7.1.1.) Metered taxi			
National Rou Board route Destination: the Gauteng Origin: The G Description: Time Tables Service cond 1. This opera Land Transp Road Traffic the local aut 2. A valid ce that is, one y 3. The distin prescribed. 4. The opera adapted, in o including the (a) is availab (b) may stan (c) is equipp determining 5. Metered to They carry to the taxi retur 6. The vehic 7. The vehic 7. The vehic 7. The vehic Entity's appr 8. A metered before the jo 9. The authon NOTE: THE - GPBRCMI National Rou Board route Destination:	code: To any where in the Republic of South Afric provincial Regulatory Entity. ). operator is allowed to start the journey from S: Not applicable ditions imposed by the Gauteng Provincial F rating license is subject to all relevant provis port Regulations of 2009, the Regulations of c Act 93 of 1996, Regulations in terms of the thorities where the operator operates. ertificate of fitness (COF) must be submitted year from the date of issue. nguishing mark issued with the operating lice ator is allowed to operate a public transport compliance with the National Road Traffic A e driver, where that vehicle: ble for hire by hailing, by telephone or other nd for hire at a rank as defined above; and bed with a sealed meter calibrated to the spe- the fare payable. taxis may leave their defined areas of operations the same passengers to and from their desti- rns empty. cle must be marked in the prescribed manne- cle that was approved for the operations shar- roval. d taxi may be operated at a fare not determi- burney begins. ority and conditions contained herein may b ESE CONDITIONS MUST BE DISPLAYED IETKEMP(1205LY1205LY00251225)The co- ute code: code:	ca. (This must be in a number 68 Maple S Regulatory Entity: ions of the National I Gauteng Public Trai National Road Traff to the Gauteng Pro- ence must be display service by means of cct, (Act No. 93 of 19) wise; ecific vehicle in use, i ation if: nations or if er. Il not be altered with ined by the meter if the reviewed at any tim WITHIN THE VEHIC nveyance: Metered t	and Transport Act 05 of 2009, the National nsport Regulatory Entity of 2011, National ic Act, 1996 and all the by-laws relevant to vincial Regulatory Entity., on an annual basis, red on the vehicle at all times in the manner a motor vehicle which is designed, or lawfully 96), to carry fewer than 7 seated persons, in good working order, for the purpose of out the Gauteng Provincial Regulatory he fare for the particular journey is agreed ne. LE AT ALL TIMES.

Origin: The operator is allowed to start the journey from number 68 Maple Street, Pomona-Kempton Park

Description:

Time Tables: Not applicable

Service conditions imposed by the Gauteng Provincial Regulatory Entity:

1. This operating license is subject to all relevant provisions of the National Land Transport Act 05 of 2009, the National Land Transport Regulations of 2009, the Regulations of Gauteng Public Transport Regulatory Entity of 2011, National Road Traffic Act 93 of 1996, Regulations in terms of the National Road Traffic Act, 1996 and all the by-laws relevant to the local authorities where the operator operates.

2. A valid certificate of fitness (COF) must be submitted to the Gauteng Provincial Regulatory Entity., on an annual basis, that is, one year from the date of issue.

3. The distinguishing mark issued with the operating licence must be displayed on the vehicle at all times in the manner prescribed.

4. The operator is allowed to operate a public transport service by means of a motor vehicle which is designed, or lawfully adapted, in compliance with the National Road Traffic Act, (Act No. 93 of 1996), to carry fewer than 7 seated persons,

including the driver, where that vehicle:

(a) is available for hire by hailing, by telephone or otherwise;

(b) may stand for hire at a rank as defined above; and

(c) is equipped with a sealed meter calibrated to the specific vehicle in use, in good working order, for the purpose of determining the fare payable.

5. Metered taxis may leave their defined areas of operation if:

They carry the same passengers to and from their destinations or if

the taxi returns empty.

6. The vehicle must be marked in the prescribed manner.

7. The vehicle that was approved for the operations shall not be altered without the Gauteng Provincial Regulatory Entity's approval.

8. A metered taxi may be operated at a fare not determined by the meter if the fare for the particular journey is agreed before the journey begins.

9. The authority and conditions contained herein may be reviewed at any time.

NOTE: THESE CONDITIONS MUST BE DISPLAYED WITHIN THE VEHICLE AT ALL TIMES.

1) AOGPGP01254	68 2) MANKOPANE STANDFORD LANGA	3) 6398 MOTHOMO STREET, BIRCH ARCRES EXT 39,
5	7011225545086	KEMPTON PARK, 1618
<ol><li>not available</li></ol>	New OL	5) 1 x 4 (Seating)
6)		Gazette Number: EKU - NMBT 33 (02 Sep 2018)

7.1.) Proposed List of Routes

7.1.1.) Metered taxi

7.1.1.1. Area of Operation - The conveyance: Metered taxi service.

National Route code:

Board route code:

Destination: To any where in the Republic of South Africa. (This must be in accordance with the application made before the Gauteng Provincial Regulatory Entity. ).

Origin: The operator is allowed to start the journey from number 68 Maple Street, Pomona-Kempton Park

Description: Time Tables: Not applicable

Service conditions imposed by the Gauteng Provincial Regulatory Entity:

1. This operating license is subject to all relevant provisions of the National Land Transport Act 05 of 2009, the National Land Transport Regulations of 2009, the Regulations of Gauteng Public Transport Regulatory Entity of 2011, National Road Traffic Act 93 of 1996, Regulations in terms of the National Road Traffic Act, 1996 and all the by-laws relevant to the local authorities where the operator operates.

2. A valid certificate of fitness (COF) must be submitted to the Gauteng Provincial Regulatory Entity., on an annual basis, that is, one year from the date of issue.

3. The distinguishing mark issued with the operating licence must be displayed on the vehicle at all times in the manner prescribed.

4. The operator is allowed to operate a public transport service by means of a motor vehicle which is designed, or lawfully adapted, in compliance with the National Road Traffic Act, (Act No. 93 of 1996), to carry fewer than 7 seated persons, including the driver, where that vehicle:

(a) is available for hire by hailing, by telephone or otherwise;

(b) may stand for hire at a rank as defined above; and

(c) is equipped with a sealed meter calibrated to the specific vehicle in use, in good working order, for the purpose of determining the fare payable.

5. Metered taxis may leave their defined areas of operation if:

They carry the same passengers to and from their destinations or if

the taxi returns empty.

6. The vehicle must be marked in the prescribed manner.

7. The vehicle that was approved for the operations shall not be altered without the Gauteng Provincial Regulatory Entity's approval.

8. A metered taxi may be operated at a fare not determined by the meter if the fare for the particular journey is agreed before the journey begins.

9. The authority and conditions contained herein may be reviewed at any time.

NOTE: THESE CONDITIONS MUST BE DISPLAYED WITHIN THE VEHICLE AT ALL TIMES.

- GPBRCMETKEMP(1205LY1205LY00251225)The conveyance: Metered taxi service.

National Route code: Board route code:

Destination: To any where in the Republic of South Africa. (This must be in accordance with the application made before the Gauteng Provincial Regulatory Entity.).

Origin: The operator is allowed to start the journey from number 68 Maple Street, Pomona-Kempton Park

Description:

Time Tables: Not applicable

Service conditions imposed by the Gauteng Provincial Regulatory Entity:

1. This operating license is subject to all relevant provisions of the National Land Transport Act 05 of 2009, the National Land Transport Regulations of 2009, the Regulations of Gauteng Public Transport Regulatory Entity of 2011, National Road Traffic Act 93 of 1996, Regulations in terms of the National Road Traffic Act, 1996 and all the by-laws relevant to the local authorities where the operator operates.

2. A valid certificate of fitness (COF) must be submitted to the Gauteng Provincial Regulatory Entity., on an annual basis, that is, one year from the date of issue.

3. The distinguishing mark issued with the operating licence must be displayed on the vehicle at all times in the manner prescribed.

4. The operator is allowed to operate a public transport service by means of a motor vehicle which is designed, or lawfully adapted, in compliance with the National Road Traffic Act, (Act No. 93 of 1996), to carry fewer than 7 seated persons, including the driver, where that vehicle:

(a) is available for hire by hailing, by telephone or otherwise;

(b) may stand for hire at a rank as defined above; and

(c) is equipped with a sealed meter calibrated to the specific vehicle in use, in good working order, for the purpose of determining the fare payable.

5. Metered taxis may leave their defined areas of operation if:

They carry the same passengers to and from their destinations or if

the taxi returns empty.

6. The vehicle must be marked in the prescribed manner.

7. The vehicle that was approved for the operations shall not be altered without the Gauteng Provincial Regulatory Entity's approval.

8. A metered taxi may be operated at a fare not determined by the meter if the fare for the particular journey is agreed before the journey begins.

9. The authority and conditions contained herein may be reviewed at any time.

NOTE: THESE CONDITIONS MUST BE DISPLAYED WITHIN THE VEHICLE AT ALL TIMES.

1) AOGPGP0125468 2) MANKOPANE STANDFORD LANGA         3) 6398 MOTHOMO STREET           6         7011225545086         KEMPTON PARK, 1618			10 STREET, BIRCH ARCRES EXT 39, RK. 1618	
	4) not available	New OL	5) 1 x 4 (Seating)	
	6)		Gazette Number:	EKU - NMBT 33 (02 Sep 2018)
	7.1.) Proposed List ( 7.1.1.) Metered taxi			
	,			
	<ul> <li>7.1.1.1. Area of Ope National RC Board route Destination the Gauten Origin: The Description Time Table Service cor 1. This opel Land Trans Road Traffit the local au 2. A valid of that is, one 3. The distin prescribed.</li> <li>4. The oper adapted, in including th (a) is availa (b) may sta (c) is equipp determining 5. Metered</li> </ul>	eration - The conveyance: Metered taxi servi- bute code: a code: : To any where in the Republic of South Afric g Provincial Regulatory Entity. ). operator is allowed to start the journey from : s: Not applicable iditions imposed by the Gauteng Provincial F rating license is subject to all relevant provis port Regulations of 2009, the Regulations of c Act 93 of 1996, Regulations in terms of the thorities where the operator operates. sertificate of fitness (COF) must be submitted year from the date of issue. nguishing mark issued with the operating lice	ca. (This must be in a number 68 Maple S Regulatory Entity: ions of the National L Gauteng Public Tra National Road Traff to the Gauteng Pro ence must be display service by means of act, (Act No. 93 of 19) wise; ecific vehicle in use, i ation if:	Land Transport Act 05 of 2009, the National Insport Regulatory Entity of 2011, National ic Act, 1996 and all the by-laws relevant to vincial Regulatory Entity., on an annual basis, red on the vehicle at all times in the manner a motor vehicle which is designed, or lawfully 96), to carry fewer than 7 seated persons,
	the taxi retu 6. The vehi	irns empty. cle must be marked in the prescribed manne	er.	
		cle that was approved for the operations sha		out the Gauteng Provincial Regulatory
	8. A metere	ed taxi may be operated at a fare not determi ourney begins.	ined by the meter if the	ne fare for the particular journey is agreed
				39

9. The authority and conditions contained herein may be reviewed at any time. NOTE: THESE CONDITIONS MUST BE DISPLAYED WITHIN THE VEHICLE AT ALL TIMES.

- GPBRCMETKEMP(1205LY1205LY00251225)The conveyance: Metered taxi service.

National Route code: Board route code:

Destination: To any where in the Republic of South Africa. (This must be in accordance with the application made before the Gauteng Provincial Regulatory Entity. ).

Origin: The operator is allowed to start the journey from number 68 Maple Street, Pomona-Kempton Park Description:

Time Tables: Not applicable

Service conditions imposed by the Gauteng Provincial Regulatory Entity:

1. This operating license is subject to all relevant provisions of the National Land Transport Act 05 of 2009, the National Land Transport Regulations of 2009, the Regulations of Gauteng Public Transport Regulatory Entity of 2011, National Road Traffic Act 93 of 1996, Regulations in terms of the National Road Traffic Act, 1996 and all the by-laws relevant to the local authorities where the operator operates.

2. A valid certificate of fitness (COF) must be submitted to the Gauteng Provincial Regulatory Entity., on an annual basis, that is, one year from the date of issue.

3. The distinguishing mark issued with the operating licence must be displayed on the vehicle at all times in the manner prescribed.

4. The operator is allowed to operate a public transport service by means of a motor vehicle which is designed, or lawfully adapted, in compliance with the National Road Traffic Act, (Act No. 93 of 1996), to carry fewer than 7 seated persons, including the driver, where that vehicle:

(a) is available for hire by hailing, by telephone or otherwise;

(b) may stand for hire at a rank as defined above; and

(c) is equipped with a sealed meter calibrated to the specific vehicle in use, in good working order, for the purpose of determining the fare payable.

5. Metered taxis may leave their defined areas of operation if:

They carry the same passengers to and from their destinations or if

the taxi returns empty.

6. The vehicle must be marked in the prescribed manner.

7. The vehicle that was approved for the operations shall not be altered without the Gauteng Provincial Regulatory Entity's approval.

8. A metered taxi may be operated at a fare not determined by the meter if the fare for the particular journey is agreed before the journey begins.

9. The authority and conditions contained herein may be reviewed at any time.

NOTE: THESE CONDITIONS MUST BE DISPLAYED WITHIN THE VEHICLE AT ALL TIMES.

1)	AOGPGP0125468	2) MANKOPANE STANDFORD LANGA	3) 6398 MOTHOM	O STREET, BIRCH ARCRES EXT 39,
	7	7011225545086	KEMPTON PAR	K, 1618
4)	not available	New OL	5) 1 x 4 (Seating)	
6)			Gazette Number:	EKU - NMBT 33 (02 Sep 2018)

7.1.) Proposed List of Routes

7.1.1.) Metered taxi

7.1.1.1. Area of Operation - The conveyance: Metered taxi service.

National Route code:

Board route code:

Destination: To any where in the Republic of South Africa. (This must be in accordance with the application made before the Gauteng Provincial Regulatory Entity. ).

Origin: The operator is allowed to start the journey from number 68 Maple Street, Pomona-Kempton Park

Description:

Time Tables: Not applicable

Service conditions imposed by the Gauteng Provincial Regulatory Entity:

1. This operating license is subject to all relevant provisions of the National Land Transport Act 05 of 2009, the National Land Transport Regulations of 2009, the Regulations of Gauteng Public Transport Regulatory Entity of 2011, National Road Traffic Act 93 of 1996, Regulations in terms of the National Road Traffic Act, 1996 and all the by-laws relevant to the local authorities where the operator operates.

2. A valid certificate of fitness (COF) must be submitted to the Gauteng Provincial Regulatory Entity., on an annual basis, that is, one year from the date of issue.

3. The distinguishing mark issued with the operating licence must be displayed on the vehicle at all times in the manner prescribed.

4. The operator is allowed to operate a public transport service by means of a motor vehicle which is designed, or lawfully adapted, in compliance with the National Road Traffic Act, (Act No. 93 of 1996), to carry fewer than 7 seated persons, including the driver, where that vehicle:

(a) is available for hire by hailing, by telephone or otherwise;

(b) may stand for hire at a rank as defined above; and

(c) is equipped with a sealed meter calibrated to the specific vehicle in use, in good working order, for the purpose of determining the fare payable.

5. Metered taxis may leave their defined areas of operation if:

They carry the same passengers to and from their destinations or if

the taxi returns empty.

6. The vehicle must be marked in the prescribed manner.

7. The vehicle that was approved for the operations shall not be altered without the Gauteng Provincial Regulatory Entity's approval.

8. A metered taxi may be operated at a fare not determined by the meter if the fare for the particular journey is agreed before the journey begins.

9. The authority and conditions contained herein may be reviewed at any time.

NOTE: THESE CONDITIONS MUST BE DISPLAYED WITHIN THE VEHICLE AT ALL TIMES.

- GPBRCMETKEMP(1205LY1205LY00251225)The conveyance: Metered taxi service.

National Route code:

Board route code:

Destination: To any where in the Republic of South Africa. (This must be in accordance with the application made before the Gauteng Provincial Regulatory Entity. ).

Origin: The operator is allowed to start the journey from number 68 Maple Street, Pomona-Kempton Park Description:

Time Tables: Not applicable

Service conditions imposed by the Gauteng Provincial Regulatory Entity:

1. This operating license is subject to all relevant provisions of the National Land Transport Act 05 of 2009, the National Land Transport Regulations of 2009, the Regulations of Gauteng Public Transport Regulatory Entity of 2011, National Road Traffic Act 93 of 1996, Regulations in terms of the National Road Traffic Act, 1996 and all the by-laws relevant to the local authorities where the operator operates.

2. A valid certificate of fitness (COF) must be submitted to the Gauteng Provincial Regulatory Entity., on an annual basis, that is, one year from the date of issue.

3. The distinguishing mark issued with the operating licence must be displayed on the vehicle at all times in the manner prescribed.

4. The operator is allowed to operate a public transport service by means of a motor vehicle which is designed, or lawfully adapted, in compliance with the National Road Traffic Act, (Act No. 93 of 1996), to carry fewer than 7 seated persons, including the driver, where that vehicle:

(a) is available for hire by hailing, by telephone or otherwise;

(b) may stand for hire at a rank as defined above; and

(c) is equipped with a sealed meter calibrated to the specific vehicle in use, in good working order, for the purpose of determining the fare payable.

5. Metered taxis may leave their defined areas of operation if:

They carry the same passengers to and from their destinations or if

the taxi returns empty.

6. The vehicle must be marked in the prescribed manner.

7. The vehicle that was approved for the operations shall not be altered without the Gauteng Provincial Regulatory Entity's approval.

8. A metered taxi may be operated at a fare not determined by the meter if the fare for the particular journey is agreed before the journey begins.

9. The authority and conditions contained herein may be reviewed at any time.

NOTE: THESE CONDITIONS MUST BE DISPLAYED WITHIN THE VEHICLE AT ALL TIMES.

1) AOGPGP0125472 2) A.M MATHYE 7512115731082 2		<ol> <li>4449/60 LEOPARD SREET, DAWNPARK, BOKSBURG, 1459</li> </ol>		
	4) not available	New OL	5) 1 x 4 (Seating)	
	6)		Gazette Number:	EKU - NMBT 33 (02 Sep 2018)
	7.1.) Proposed List of	of Routes		
7.1.1.) Metered taxi				
7.1.1.1. Area of Operation - The conveyance: Metered taxi service. National Route code: Board route code:				
Destination: To any where in the Republic of South Africa. (This must be in accordance with the application mad the Gauteng Provincial Regulatory Entity.).				accordance with the application made before
	Origin: The	operator is allowed to start the journey from	number 68 Maple S	treet,Pomona-Kempton Park
Description:				
	Time Tables	s: Not applicable		
	Service con	ditions imposed by the Gauteng Provincial	Regulatory Entity:	

1. This operating license is subject to all relevant provisions of the National Land Transport Act 05 of 2009, the National

Land Transport Regulations of 2009, the Regulations of Gauteng Public Transport Regulatory Entity of 2011, National Road Traffic Act 93 of 1996, Regulations in terms of the National Road Traffic Act, 1996 and all the by-laws relevant to the local authorities where the operator operates.

2. A valid certificate of fitness (COF) must be submitted to the Gauteng Provincial Regulatory Entity., on an annual basis, that is, one year from the date of issue.

3. The distinguishing mark issued with the operating licence must be displayed on the vehicle at all times in the manner prescribed.

4. The operator is allowed to operate a public transport service by means of a motor vehicle which is designed, or lawfully adapted, in compliance with the National Road Traffic Act, (Act No. 93 of 1996), to carry fewer than 7 seated persons, including the driver, where that vehicle:

(a) is available for hire by hailing, by telephone or otherwise;

(b) may stand for hire at a rank as defined above; and

(c) is equipped with a sealed meter calibrated to the specific vehicle in use, in good working order, for the purpose of determining the fare payable.

5. Metered taxis may leave their defined areas of operation if:

They carry the same passengers to and from their destinations or if

the taxi returns empty.

6. The vehicle must be marked in the prescribed manner.

7. The vehicle that was approved for the operations shall not be altered without the Gauteng Provincial Regulatory Entity's approval.

8. A metered taxi may be operated at a fare not determined by the meter if the fare for the particular journey is agreed before the journey begins.

9. The authority and conditions contained herein may be reviewed at any time.

NOTE: THESE CONDITIONS MUST BE DISPLAYED WITHIN THE VEHICLE AT ALL TIMES.

- GPBRCMETKEMP(1205LY1205LY00251225)The conveyance: Metered taxi service.

National Route code:

Board route code:

Destination: To any where in the Republic of South Africa. (This must be in accordance with the application made before the Gauteng Provincial Regulatory Entity. ).

Origin: The operator is allowed to start the journey from number 68 Maple Street, Pomona-Kempton Park

Description:

Time Tables: Not applicable

Service conditions imposed by the Gauteng Provincial Regulatory Entity:

1. This operating license is subject to all relevant provisions of the National Land Transport Act 05 of 2009, the National Land Transport Regulations of 2009, the Regulations of Gauteng Public Transport Regulatory Entity of 2011, National Road Traffic Act 93 of 1996, Regulations in terms of the National Road Traffic Act, 1996 and all the by-laws relevant to the local authorities where the operator operates.

2. A valid certificate of fitness (COF) must be submitted to the Gauteng Provincial Regulatory Entity., on an annual basis, that is, one year from the date of issue.

3. The distinguishing mark issued with the operating licence must be displayed on the vehicle at all times in the manner prescribed.

4. The operator is allowed to operate a public transport service by means of a motor vehicle which is designed, or lawfully adapted, in compliance with the National Road Traffic Act, (Act No. 93 of 1996), to carry fewer than 7 seated persons, including the driver, where that vehicle:

(a) is available for hire by hailing, by telephone or otherwise;

(b) may stand for hire at a rank as defined above; and

(c) is equipped with a sealed meter calibrated to the specific vehicle in use, in good working order, for the purpose of determining the fare payable.

5. Metered taxis may leave their defined areas of operation if:

They carry the same passengers to and from their destinations or if

the taxi returns empty.

6. The vehicle must be marked in the prescribed manner.

7. The vehicle that was approved for the operations shall not be altered without the Gauteng Provincial Regulatory Entity's approval.

8. A metered taxi may be operated at a fare not determined by the meter if the fare for the particular journey is agreed before the journey begins.

9. The authority and conditions contained herein may be reviewed at any time.

NOTE: THESE CONDITIONS MUST BE DISPLAYED WITHIN THE VEHICLE AT ALL TIMES.

1) AOGPGP0125472 2) M.S PITSI 7611225278081

3

4) not available New OL

6)

3) 15 PENDORING AVE, GLENMARRAIS EXT 1, KEMPTONPARK, 1619
5) 1 x 4 (Seating)
Gazette Number: EKU - NMBT 33 (02 Sep 2018)

7.1.) Proposed List of Routes

42

7.1.1.) Metered taxi

7.1.1.1. Area of Operation - The conveyance: Metered taxi service.

National Route code:

Board route code:

Destination: To any where in the Republic of South Africa. (This must be in accordance with the application made before the Gauteng Provincial Regulatory Entity. ).

Origin: The operator is allowed to start the journey from number 68 Maple Street, Pomona-Kempton Park

Description:

Time Tables: Not applicable

Service conditions imposed by the Gauteng Provincial Regulatory Entity:

1. This operating license is subject to all relevant provisions of the National Land Transport Act 05 of 2009, the National Land Transport Regulations of 2009, the Regulations of Gauteng Public Transport Regulatory Entity of 2011, National Road Traffic Act 93 of 1996, Regulations in terms of the National Road Traffic Act, 1996 and all the by-laws relevant to the local authorities where the operator operates.

2. A valid certificate of fitness (COF) must be submitted to the Gauteng Provincial Regulatory Entity., on an annual basis, that is, one year from the date of issue.

3. The distinguishing mark issued with the operating licence must be displayed on the vehicle at all times in the manner prescribed.

4. The operator is allowed to operate a public transport service by means of a motor vehicle which is designed, or lawfully adapted, in compliance with the National Road Traffic Act, (Act No. 93 of 1996), to carry fewer than 7 seated persons, including the driver, where that vehicle:

(a) is available for hire by hailing, by telephone or otherwise;

(b) may stand for hire at a rank as defined above; and

(c) is equipped with a sealed meter calibrated to the specific vehicle in use, in good working order, for the purpose of determining the fare payable.

5. Metered taxis may leave their defined areas of operation if:

They carry the same passengers to and from their destinations or if

the taxi returns empty.

6. The vehicle must be marked in the prescribed manner.

7. The vehicle that was approved for the operations shall not be altered without the Gauteng Provincial Regulatory Entity's approval.

8. A metered taxi may be operated at a fare not determined by the meter if the fare for the particular journey is agreed before the journey begins.

9. The authority and conditions contained herein may be reviewed at any time.

NOTE: THESE CONDITIONS MUST BE DISPLAYED WITHIN THE VEHICLE AT ALL TIMES.

- GPBRCMETKEMP(1205LY1205LY00251225)The conveyance: Metered taxi service.

National Route code:

Board route code:

Destination: To any where in the Republic of South Africa. (This must be in accordance with the application made before the Gauteng Provincial Regulatory Entity. ).

Origin: The operator is allowed to start the journey from number 68 Maple Street, Pomona-Kempton Park

Description:

Time Tables: Not applicable

Service conditions imposed by the Gauteng Provincial Regulatory Entity:

1. This operating license is subject to all relevant provisions of the National Land Transport Act 05 of 2009, the National Land Transport Regulations of 2009, the Regulations of Gauteng Public Transport Regulatory Entity of 2011, National Road Traffic Act 93 of 1996, Regulations in terms of the National Road Traffic Act, 1996 and all the by-laws relevant to the local authorities where the operator operates.

2. A valid certificate of fitness (COF) must be submitted to the Gauteng Provincial Regulatory Entity., on an annual basis, that is, one year from the date of issue.

3. The distinguishing mark issued with the operating licence must be displayed on the vehicle at all times in the manner prescribed.

4. The operator is allowed to operate a public transport service by means of a motor vehicle which is designed, or lawfully adapted, in compliance with the National Road Traffic Act, (Act No. 93 of 1996), to carry fewer than 7 seated persons, including the driver, where that vehicle:

(a) is available for hire by hailing, by telephone or otherwise;

(b) may stand for hire at a rank as defined above; and

(c) is equipped with a sealed meter calibrated to the specific vehicle in use, in good working order, for the purpose of determining the fare payable.

5. Metered taxis may leave their defined areas of operation if:

They carry the same passengers to and from their destinations or if

the taxi returns empty.

6. The vehicle must be marked in the prescribed manner.

7. The vehicle that was approved for the operations shall not be altered without the Gauteng Provincial Regulatory Entity's approval.

8. A metered taxi may be operated at a fare not determined by the meter if the fare for the particular journey is agreed before the journey begins.

9. The authority and conditions contained herein may be reviewed at any time.

.....

## NOTE: THESE CONDITIONS MUST BE DISPLAYED WITHIN THE VEHICLE AT ALL TIMES.

1) AOGPGP012547 1	5 2) S.S SHABANGU 8606205302082	<ol> <li>3) 1934 SIMUNYE 1632</li> </ol>	STREET, PHOMOLONG, TEMBISA,
<ol> <li>4) not available</li> <li>6)</li> </ol>	New OL	5) 1 x 4 (Seating) Gazette Number:	EKU - NMBT 33 (02 Sep 2018)
- /			- (
<ul><li>7.1.) Proposed List (</li><li>7.1.1.) Metered taxi</li></ul>			
7111 Area of One	eration - The conveyance: Metered taxi servi	re	
National Ro Board route	oute code:		
the Gauten	g Provincial Regulatory Entity.).		accordance with the application made before
Description		number 68 Maple St	reet,Pomona-Kempton Park
	s: Not applicable	Pogulatony Entity:	
1. This oper	Iditions imposed by the Gauteng Provincial F rating license is subject to all relevant provisi port Regulations of 2009, the Regulations of	ons of the National L	
the local au	c Act 93 of 1996, Regulations in terms of the thorities where the operator operates.		-
that is, one	year from the date of issue.		vincial Regulatory Entity., on an annual basis,
<ol> <li>The disting prescribed.</li> </ol>	nguishing mark issued with the operating lice	ence must be display	ed on the vehicle at all times in the manner
4. The oper adapted, in	compliance with the National Road Traffic A		a motor vehicle which is designed, or lawfully 96), to carry fewer than 7 seated persons,
	e driver, where that vehicle: ble for hire by hailing, by telephone or other	vise;	
(b) may sta	nd for hire at a rank as defined above; and		
	ped with a sealed meter calibrated to the spe I the fare payable.	cific venicle in use, i	n good working order, for the purpose of
5. Metered	taxis may leave their defined areas of opera		
the taxi retu	the same passengers to and from their desti- irns empty.	nations of it	
	cle must be marked in the prescribed manne cle that was approved for the operations sha		out the Gauteng Provincial Regulatory
Entity's app			с с <i>у</i>
before the j	ourney begins.		
	ority and conditions contained herein may be ESE CONDITIONS MUST BE DISPLAYED N		
- GPBRCM National Ro	IETKEMP(1205LY1205LY00251225)The col oute code:	nveyance: Metered ta	axi service.
	: To any where in the Republic of South Afric	a. (This must be in a	accordance with the application made before
Origin: The	g Provincial Regulatory Entity. ). operator is allowed to start the journey from	number 68 Maple St	reet,Pomona-Kempton Park
Description Time Table	: s: Not applicable		
Service cor	iditions imposed by the Gauteng Provincial F		
Land Trans	rating license is subject to all relevant provisi port Regulations of 2009, the Regulations of A to 20 of 4000. Deputations is to prove of the	Gauteng Public Tran	nsport Regulatory Entity of 2011, National
the local au	c Act 93 of 1996, Regulations in terms of the thorities where the operator operates.		
	ertificate of fitness (COF) must be submitted year from the date of issue.	to the Gauteng Prov	vincial Regulatory Entity., on an annual basis,
	nguishing mark issued with the operating lice	nce must be display	ed on the vehicle at all times in the manner
4. The oper adapted, in	compliance with the National Road Traffic A		a motor vehicle which is designed, or lawfully 96), to carry fewer than 7 seated persons,
(a) is availa	e driver, where that vehicle: ble for hire by hailing, by telephone or other of for hire at a number of final above and	vise;	
(b) may sta	nd for hire at a rank as defined above; and		44
			44

(c) is equipped with a sealed meter calibrated to the specific vehicle in use, in good working order, for the purpose of determining the fare payable.

5. Metered taxis may leave their defined areas of operation if:

They carry the same passengers to and from their destinations or if

the taxi returns empty.

6. The vehicle must be marked in the prescribed manner.

7. The vehicle that was approved for the operations shall not be altered without the Gauteng Provincial Regulatory Entity's approval.

8. A metered taxi may be operated at a fare not determined by the meter if the fare for the particular journey is agreed before the journey begins.

9. The authority and conditions contained herein may be reviewed at any time.

NOTE: THESE CONDITIONS MUST BE DISPLAYED WITHIN THE VEHICLE AT ALL TIMES.

1) AOGPGP0125475 2) C VAN DER LITH 9307190053082 3) 8 FRANSCHOEK STREET, BEYERS PARK, BOKSBURG, 1560 2 4) not available New OL 5) 1 x 4 (Seating) Gazette Number: EKU - NMBT 33 (02 Sep 2018) 6) 7.1.) Proposed List of Routes 7.1.1.) Metered taxi 7.1.1.1. Area of Operation - The conveyance: Metered taxi service. National Route code: Board route code: Destination: To any where in the Republic of South Africa. (This must be in accordance with the application made before the Gauteng Provincial Regulatory Entity. ). Origin: The operator is allowed to start the journey from number 68 Maple Street, Pomona-Kempton Park Description: Time Tables: Not applicable Service conditions imposed by the Gauteng Provincial Regulatory Entity: 1. This operating license is subject to all relevant provisions of the National Land Transport Act 05 of 2009, the National Land Transport Regulations of 2009, the Regulations of Gauteng Public Transport Regulatory Entity of 2011, National Road Traffic Act 93 of 1996, Regulations in terms of the National Road Traffic Act, 1996 and all the by-laws relevant to the local authorities where the operator operates. 2. A valid certificate of fitness (COF) must be submitted to the Gauteng Provincial Regulatory Entity., on an annual basis, that is, one year from the date of issue. 3. The distinguishing mark issued with the operating licence must be displayed on the vehicle at all times in the manner prescribed. 4. The operator is allowed to operate a public transport service by means of a motor vehicle which is designed, or lawfully adapted, in compliance with the National Road Traffic Act, (Act No. 93 of 1996), to carry fewer than 7 seated persons, including the driver, where that vehicle: (a) is available for hire by hailing, by telephone or otherwise; (b) may stand for hire at a rank as defined above; and (c) is equipped with a sealed meter calibrated to the specific vehicle in use, in good working order, for the purpose of determining the fare payable. 5. Metered taxis may leave their defined areas of operation if: They carry the same passengers to and from their destinations or if the taxi returns empty. 6. The vehicle must be marked in the prescribed manner. 7. The vehicle that was approved for the operations shall not be altered without the Gauteng Provincial Regulatory Entity's approval. 8. A metered taxi may be operated at a fare not determined by the meter if the fare for the particular journey is agreed before the journey begins. 9. The authority and conditions contained herein may be reviewed at any time. NOTE: THESE CONDITIONS MUST BE DISPLAYED WITHIN THE VEHICLE AT ALL TIMES. - GPBRCMETKEMP(1205LY1205LY00251225)The conveyance: Metered taxi service. National Route code: Board route code: Destination: To any where in the Republic of South Africa. (This must be in accordance with the application made before the Gauteng Provincial Regulatory Entity. ). Origin: The operator is allowed to start the journey from number 68 Maple Street, Pomona-Kempton Park Description: Time Tables: Not applicable Service conditions imposed by the Gauteng Provincial Regulatory Entity: 1. This operating license is subject to all relevant provisions of the National Land Transport Act 05 of 2009, the National Land Transport Regulations of 2009, the Regulations of Gauteng Public Transport Regulatory Entity of 2011, National 45

Road Traffic Act 93 of 1996, Regulations in terms of the National Road Traffic Act, 1996 and all the by-laws relevant to the local authorities where the operator operates.

2. A valid certificate of fitness (COF) must be submitted to the Gauteng Provincial Regulatory Entity., on an annual basis, that is, one year from the date of issue.

3. The distinguishing mark issued with the operating licence must be displayed on the vehicle at all times in the manner prescribed.

4. The operator is allowed to operate a public transport service by means of a motor vehicle which is designed, or lawfully adapted, in compliance with the National Road Traffic Act, (Act No. 93 of 1996), to carry fewer than 7 seated persons, including the driver, where that vehicle:

(a) is available for hire by hailing, by telephone or otherwise;

(b) may stand for hire at a rank as defined above; and

(c) is equipped with a sealed meter calibrated to the specific vehicle in use, in good working order, for the purpose of determining the fare payable.

5. Metered taxis may leave their defined areas of operation if:

They carry the same passengers to and from their destinations or if

the taxi returns empty.

6. The vehicle must be marked in the prescribed manner.

7. The vehicle that was approved for the operations shall not be altered without the Gauteng Provincial Regulatory Entity's approval.

8. A metered taxi may be operated at a fare not determined by the meter if the fare for the particular journey is agreed before the journey begins.

3) 4733 DEMOCRACY STREET, PHOLOLONG,

Gazette Number: EKU - NMBT 33 (02 Sep 2018)

9. The authority and conditions contained herein may be reviewed at any time.

NOTE: THESE CONDITIONS MUST BE DISPLAYED WITHIN THE VEHICLE AT ALL TIMES.

1) AOGPGP0125475 2) O.F MBAMBO 8904265964085 4

4) not available New OL

6)

#### 7.1.) Proposed List of Routes

7.1.1.) Metered taxi

7.1.1.1. Area of Operation - The conveyance: Metered taxi service.

National Route code: Board route code:

Destination: To any where in the Republic of South Africa. (This must be in accordance with the application made before the Gauteng Provincial Regulatory Entity. ).

TEMBISA, 1632

5) 1 x 4 (Seating)

Origin: The operator is allowed to start the journey from number 68 Maple Street, Pomona-Kempton Park Description:

Time Tables: Not applicable

Service conditions imposed by the Gauteng Provincial Regulatory Entity:

1. This operating license is subject to all relevant provisions of the National Land Transport Act 05 of 2009, the National Land Transport Regulations of 2009, the Regulations of Gauteng Public Transport Regulatory Entity of 2011, National Road Traffic Act 93 of 1996, Regulations in terms of the National Road Traffic Act, 1996 and all the by-laws relevant to the local authorities where the operator operates.

2. A valid certificate of fitness (COF) must be submitted to the Gauteng Provincial Regulatory Entity., on an annual basis, that is, one year from the date of issue.

3. The distinguishing mark issued with the operating licence must be displayed on the vehicle at all times in the manner prescribed.

4. The operator is allowed to operate a public transport service by means of a motor vehicle which is designed, or lawfully adapted, in compliance with the National Road Traffic Act, (Act No. 93 of 1996), to carry fewer than 7 seated persons, including the driver, where that vehicle:

(a) is available for hire by hailing, by telephone or otherwise;

(b) may stand for hire at a rank as defined above; and

(c) is equipped with a sealed meter calibrated to the specific vehicle in use, in good working order, for the purpose of determining the fare payable.

5. Metered taxis may leave their defined areas of operation if:

They carry the same passengers to and from their destinations or if

the taxi returns empty.

6. The vehicle must be marked in the prescribed manner.

7. The vehicle that was approved for the operations shall not be altered without the Gauteng Provincial Regulatory Entity's approval.

8. A metered taxi may be operated at a fare not determined by the meter if the fare for the particular journey is agreed before the journey begins.

9. The authority and conditions contained herein may be reviewed at any time.

NOTE: THESE CONDITIONS MUST BE DISPLAYED WITHIN THE VEHICLE AT ALL TIMES.

46

- GPBRCMETKEMP(1205LY1205LY00251225)The conveyance: Metered taxi service.

National Route code:

Board route code:

Destination: To any where in the Republic of South Africa. (This must be in accordance with the application made before the Gauteng Provincial Regulatory Entity. ).

Origin: The operator is allowed to start the journey from number 68 Maple Street, Pomona-Kempton Park

Description:

Time Tables: Not applicable

Service conditions imposed by the Gauteng Provincial Regulatory Entity:

1. This operating license is subject to all relevant provisions of the National Land Transport Act 05 of 2009, the National Land Transport Regulations of 2009, the Regulations of Gauteng Public Transport Regulatory Entity of 2011, National Road Traffic Act 93 of 1996, Regulations in terms of the National Road Traffic Act, 1996 and all the by-laws relevant to the local authorities where the operator operates.

2. A valid certificate of fitness (COF) must be submitted to the Gauteng Provincial Regulatory Entity., on an annual basis, that is, one year from the date of issue.

3. The distinguishing mark issued with the operating licence must be displayed on the vehicle at all times in the manner prescribed.

4. The operator is allowed to operate a public transport service by means of a motor vehicle which is designed, or lawfully adapted, in compliance with the National Road Traffic Act, (Act No. 93 of 1996), to carry fewer than 7 seated persons, including the driver, where that vehicle:

(a) is available for hire by hailing, by telephone or otherwise;

(b) may stand for hire at a rank as defined above; and

(c) is equipped with a sealed meter calibrated to the specific vehicle in use, in good working order, for the purpose of determining the fare payable.

5. Metered taxis may leave their defined areas of operation if:

They carry the same passengers to and from their destinations or if

the taxi returns empty.

6. The vehicle must be marked in the prescribed manner.

7. The vehicle that was approved for the operations shall not be altered without the Gauteng Provincial Regulatory Entity's approval.

8. A metered taxi may be operated at a fare not determined by the meter if the fare for the particular journey is agreed before the journey begins.

9. The authority and conditions contained herein may be reviewed at any time.

NOTE: THESE CONDITIONS MUST BE DISPLAYED WITHIN THE VEHICLE AT ALL TIMES.

 1) AOGPGP0125475 2) MOGALANE TRANSPORT & LOGISTIC 30 21749/69 SEFUDIFUDI STREET, EXT 6 PONONG, 2015/334932/07

 4) not available
 New OL
 5) 1 x 4 (Seating)

 6)
 Gazette Number:
 EKU - NMBT 33 (02 Sep 2018)

7.1.) Proposed List of Routes

7.1.1.) Metered taxi

7.1.1.1. Area of Operation - The conveyance: Metered taxi service.

National Route code:

Board route code:

Destination: To any where in the Republic of South Africa. (This must be in accordance with the application made before the Gauteng Provincial Regulatory Entity. ).

Origin: The operator is allowed to start the journey from number 68 Maple Street, Pomona-Kempton Park

Description: Time Tables: Not applicable

Service conditions imposed by the Gauteng Provincial Regulatory Entity:

1. This operating license is subject to all relevant provisions of the National Land Transport Act 05 of 2009, the National Land Transport Regulations of 2009, the Regulations of Gauteng Public Transport Regulatory Entity of 2011, National Road Traffic Act 93 of 1996, Regulations in terms of the National Road Traffic Act, 1996 and all the by-laws relevant to the local authorities where the operator operates.

2. A valid certificate of fitness (COF) must be submitted to the Gauteng Provincial Regulatory Entity., on an annual basis, that is, one year from the date of issue.

3. The distinguishing mark issued with the operating licence must be displayed on the vehicle at all times in the manner prescribed.

4. The operator is allowed to operate a public transport service by means of a motor vehicle which is designed, or lawfully adapted, in compliance with the National Road Traffic Act, (Act No. 93 of 1996), to carry fewer than 7 seated persons, including the driver, where that vehicle:

(a) is available for hire by hailing, by telephone or otherwise;

(b) may stand for hire at a rank as defined above; and

(c) is equipped with a sealed meter calibrated to the specific vehicle in use, in good working order, for the purpose of determining the fare payable.

5. Metered taxis may leave their defined areas of operation if:

They carry the same passengers to and from their destinations or if

the taxi returns empty.

6. The vehicle must be marked in the prescribed manner.

7. The vehicle that was approved for the operations shall not be altered without the Gauteng Provincial Regulatory Entity's approval.

8. A metered taxi may be operated at a fare not determined by the meter if the fare for the particular journey is agreed before the journey begins.

9. The authority and conditions contained herein may be reviewed at any time.

NOTE: THESE CONDITIONS MUST BE DISPLAYED WITHIN THE VEHICLE AT ALL TIMES.

- GPBRCMETKEMP(1205LY1205LY00251225)The conveyance: Metered taxi service.

National Route code:

Board route code:

Destination: To any where in the Republic of South Africa. (This must be in accordance with the application made before the Gauteng Provincial Regulatory Entity. ).

Origin: The operator is allowed to start the journey from number 68 Maple Street, Pomona-Kempton Park

Description:

Time Tables: Not applicable

Service conditions imposed by the Gauteng Provincial Regulatory Entity:

1. This operating license is subject to all relevant provisions of the National Land Transport Act 05 of 2009, the National Land Transport Regulations of 2009, the Regulations of Gauteng Public Transport Regulatory Entity of 2011, National Road Traffic Act 93 of 1996, Regulations in terms of the National Road Traffic Act, 1996 and all the by-laws relevant to the local authorities where the operator operates.

2. A valid certificate of fitness (COF) must be submitted to the Gauteng Provincial Regulatory Entity., on an annual basis, that is, one year from the date of issue.

3. The distinguishing mark issued with the operating licence must be displayed on the vehicle at all times in the manner prescribed.

4. The operator is allowed to operate a public transport service by means of a motor vehicle which is designed, or lawfully adapted, in compliance with the National Road Traffic Act, (Act No. 93 of 1996), to carry fewer than 7 seated persons, including the driver, where that vehicle:

(a) is available for hire by hailing, by telephone or otherwise;

(b) may stand for hire at a rank as defined above; and

(c) is equipped with a sealed meter calibrated to the specific vehicle in use, in good working order, for the purpose of determining the fare payable.

5. Metered taxis may leave their defined areas of operation if:

They carry the same passengers to and from their destinations or if

the taxi returns empty.

6. The vehicle must be marked in the prescribed manner.

7. The vehicle that was approved for the operations shall not be altered without the Gauteng Provincial Regulatory Entity's approval.

8. A metered taxi may be operated at a fare not determined by the meter if the fare for the particular journey is agreed before the journey begins.

9. The authority and conditions contained herein may be reviewed at any time.

NOTE: THESE CONDITIONS MUST BE DISPLAYED WITHIN THE VEHICLE AT ALL TIMES.

1) AOGPGP0125482 2) H.R MOKOENA 6009065890084 6	<ol> <li>8 FERRARI STREET, DAWN PARK, BOKSBURG, 1459</li> </ol>
4) not available New OL	5) 1 x 10 (Seating)
6)	Gazette Number: EKU - NMBT 33 (02 Sep 2018)

#### 7.1.) Proposed List of Routes

7.1.1.) Charter service

7.1.1.1. Johannesburg Other (Johannesburg South) (Origin), Johannesburg Other (Johannesburg South) (Destination) -

GPBRCCHARTER(12059J12059J00204008)The conveyance : Charter type service.

National Route code:

Destination: To points with a common destination within the boundaries of the Republic of South Africa and back to points within the province of Gauteng.

Origin: From points situated within the Province of Gauteng.

Description: Trips must be between points situated within the Province of Gauteng to points with a common destination within the boundaries of the Republic of South Africa and transporting the same group back to the starting points within the Province of Gauteng.

Time Tables: Pre-arranged trips.

7	ALPRIC TOURS (PTY) LTD 2015/414116/07	X27, EDENVALE	67, 2 HARRIS STREET EDEN GLE E, 1609	EN
<ul><li>4) not available</li><li>No</li><li>6)</li></ul>	ew OL	5) 1 x 4 (Seating) Gazette Number:	EKU - NMBT 33 (02 Sep 2018)	
<ul><li>7.1.) Proposed List of R</li><li>7.1.1.) Metered taxi</li></ul>	outes			
<ul> <li>7.1.1.) Metered taxi</li> <li>7.1.1.1 Area of Operati National Route Board route coor Destination: To the Gauteng Pr Origin: The oper Description: Time Tables: N Service condition 1. This operation Land Transport Road Traffic Act the local author 2. A valid certifit that is, one yea 3. The distinguin prescribed.</li> <li>4. The operator adapted, in con- including the dr (a) is available (b) may stand ff (c) is equipped determining the 5. Metered tax They carry the the taxi returns 6. The vehicle of 7. The vehicle of 7. The vehicle of 7. The vehicle of 8. A metered ta before the journ 9. The authority NOTE: THESE</li> <li>GPBRCMETI National Route Board route coor Destination: To the Gauteng Pr Origin: The oper Description: Time Tables: N Service condition 1. This operation Land Transport Road Traffic Act the local author 2. A valid certifi that is, one yea 3. The distinguin prescribed.</li> <li>4. The operator adapted, in con- including the dr (a) is available (b) may stand ff (c) is equipped</li> </ul>	on - The conveyance: Metered taxi service code: de: any where in the Republic of South Afric ovincial Regulatory Entity. ). rator is allowed to start the journey from ot applicable ons imposed by the Gauteng Provincial R gg license is subject to all relevant provisis. Regulations of 2009, the Regulations of t 93 of 1996, Regulations in terms of the ities where the operator operates. ficate of fitness (COF) must be submitted r from the date of issue. shing mark issued with the operating lice is allowed to operate a public transport s mpliance with the National Road Traffic Ad- iver, where that vehicle: for hire by hailing, by telephone or otherw or hire at a rank as defined above; and with a sealed meter calibrated to the spe fare payable. is may leave their defined areas of operal same passengers to and from their destir empty. nust be marked in the prescribed manner hat was approved for the operations shal al. xi may be operated at a fare not determine they begins. / and conditions contained herein may be E CONDITIONS MUST BE DISPLAYED V KEMP(1205LY1205LY00251225)The cor code: de: any where in the Republic of South Afric ovincial Regulatory Entity. ). erator is allowed to start the journey from ot applicable ons imposed by the Gauteng Provincial R gg license is subject to all relevant provisio. Regulations of 2009, the Regulations of t 93 of 1996, Regulations in terms of the ities where the operator operates. ficate of fitness (COF) must be submitted r from the date of issue. shing mark issued with the operating lice is allowed to operate a public transport s ficate of fitness (COF) must be submitted r from the date of issue. shing mark issued with the operating lice is allowed to operate a public transport s ficate of fitness (COF) must be submitted r for hire by hailing, by telephone or otherw or hire at rank as defined above; and with a sealed meter calibrated to the spe	a. (This must be in a number 68 Maple St egulatory Entity: ons of the National L Gauteng Public Trar National Road Traffi to the Gauteng Prov nce must be displaye ervice by means of a st, (Act No. 93 of 199 citic vehicle in use, in tion if: not be altered without the by the meter if the reviewed at any tim VITHIN THE VEHICL weyance: Metered ta a. (This must be in a number 68 Maple St egulatory Entity: ons of the National L Gauteng Public Trar National Road Traffi to the Gauteng Prov nce must be displaye ervice by means of a ct, (Act No. 93 of 199 vise;	reet,Pomona-Kempton Park and Transport Act 05 of 2009, the Natisport Regulatory Entity of 2011, Natic c Act, 1996 and all the by-laws releva- rincial Regulatory Entity., on an annu- ed on the vehicle at all times in the m a motor vehicle which is designed, or 96), to carry fewer than 7 seated pers in good working order, for the purpose but the Gauteng Provincial Regulator refare for the particular journey is ag e. .E AT ALL TIMES. axi service. ccordance with the application made reet,Pomona-Kempton Park and Transport Act 05 of 2009, the Natisport Regulatory Entity of 2011, Natic c Act, 1996 and all the by-laws releva- rincial Regulatory Entity., on an annu- ed on the vehicle at all times in the m a motor vehicle which is designed, or 96), to carry fewer than 7 seated pers	ational onal ant to al basis, anner clawfully ons, e of y reed before ational onal ant to al basis, anner clawfully ons,
	is may leave their defined areas of opera same passengers to and from their destir			
			4	9

the taxi returns empty.

6. The vehicle must be marked in the prescribed manner.

7. The vehicle that was approved for the operations shall not be altered without the Gauteng Provincial Regulatory Entity's approval.

8. A metered taxi may be operated at a fare not determined by the meter if the fare for the particular journey is agreed before the journey begins.

3) THE VINEYARD 67, 2 HARRIS STREET EDEN GLEN

Gazette Number: EKU - NMBT 33 (02 Sep 2018)

X27, EDENVALE, 1609

5) 1 x 4 (Seating)

9. The authority and conditions contained herein may be reviewed at any time.

NOTE: THESÉ CONDITIONS MUST BE DISPLAYED WITHIN THE VEHICLE AT ALL TIMES.

1) AOGPGP0125487 2) ALPRIC TOURS (PTY) LTD 0 2015/414116/07

4) not available New OL

6)

7.1.) Proposed List of Routes

7.1.1.) Metered taxi

7.1.1.1. Area of Operation - The conveyance: Metered taxi service.

National Route code:

Board route code:

Destination: To any where in the Republic of South Africa. (This must be in accordance with the application made before the Gauteng Provincial Regulatory Entity. ).

Origin: The operator is allowed to start the journey from number 68 Maple Street, Pomona-Kempton Park Description:

Time Tables: Not applicable

Service conditions imposed by the Gauteng Provincial Regulatory Entity:

1. This operating license is subject to all relevant provisions of the National Land Transport Act 05 of 2009, the National Land Transport Regulations of 2009, the Regulations of Gauteng Public Transport Regulatory Entity of 2011, National Road Traffic Act 93 of 1996, Regulations in terms of the National Road Traffic Act, 1996 and all the by-laws relevant to the local authorities where the operator operates.

2. A valid certificate of fitness (COF) must be submitted to the Gauteng Provincial Regulatory Entity., on an annual basis, that is, one year from the date of issue.

3. The distinguishing mark issued with the operating licence must be displayed on the vehicle at all times in the manner prescribed.

4. The operator is allowed to operate a public transport service by means of a motor vehicle which is designed, or lawfully adapted, in compliance with the National Road Traffic Act, (Act No. 93 of 1996), to carry fewer than 7 seated persons, including the driver, where that vehicle:

(a) is available for hire by hailing, by telephone or otherwise;

(b) may stand for hire at a rank as defined above; and

(c) is equipped with a sealed meter calibrated to the specific vehicle in use, in good working order, for the purpose of determining the fare payable.

5. Metered taxis may leave their defined areas of operation if:

They carry the same passengers to and from their destinations or if

the taxi returns empty.

6. The vehicle must be marked in the prescribed manner.

7. The vehicle that was approved for the operations shall not be altered without the Gauteng Provincial Regulatory Entity's approval.

8. A metered taxi may be operated at a fare not determined by the meter if the fare for the particular journey is agreed before the journey begins.

9. The authority and conditions contained herein may be reviewed at any time.

NOTE: THESE CONDITIONS MUST BE DISPLAYED WITHIN THE VEHICLE AT ALL TIMES.

- GPBRCMETKEMP(1205LY1205LY00251225)The conveyance: Metered taxi service.

National Route code:

Board route code:

Destination: To any where in the Republic of South Africa. (This must be in accordance with the application made before the Gauteng Provincial Regulatory Entity. ).

Origin: The operator is allowed to start the journey from number 68 Maple Street, Pomona-Kempton Park

Description:

Time Tables: Not applicable

Service conditions imposed by the Gauteng Provincial Regulatory Entity:

1. This operating license is subject to all relevant provisions of the National Land Transport Act 05 of 2009, the National Land Transport Regulations of 2009, the Regulations of Gauteng Public Transport Regulatory Entity of 2011, National Road Traffic Act 93 of 1996, Regulations in terms of the National Road Traffic Act, 1996 and all the by-laws relevant to the local authorities where the operator operates.

2. A valid certificate of fitness (COF) must be submitted to the Gauteng Provincial Regulatory Entity., on an annual basis, that is, one year from the date of issue.

3. The distinguishing mark issued with the operating licence must be displayed on the vehicle at all times in the manner prescribed.

4. The operator is allowed to operate a public transport service by means of a motor vehicle which is designed, or lawfully adapted, in compliance with the National Road Traffic Act, (Act No. 93 of 1996), to carry fewer than 7 seated persons, including the driver, where that vehicle:

(a) is available for hire by hailing, by telephone or otherwise;

(b) may stand for hire at a rank as defined above; and

(c) is equipped with a sealed meter calibrated to the specific vehicle in use, in good working order, for the purpose of determining the fare payable.

5. Metered taxis may leave their defined areas of operation if:

They carry the same passengers to and from their destinations or if

the taxi returns empty.

6. The vehicle must be marked in the prescribed manner.

7. The vehicle that was approved for the operations shall not be altered without the Gauteng Provincial Regulatory Entity's approval.

8. A metered taxi may be operated at a fare not determined by the meter if the fare for the particular journey is agreed before the journey begins.

9. The authority and conditions contained herein may be reviewed at any time.

NOTE: THESE CONDITIONS MUST BE DISPLAYED WITHIN THE VEHICLE AT ALL TIMES.

1) AOGPGP0125487 2) YVONNE NKHENSANI NGOBENI<br/>5 73062607250843) 7376 MOTUMISI STREET, TOKOZA, ALBERTON,<br/>14264) not availableNew OL5) 1 x 4 (Seating)6)Gazette Number:EKU - NMBT 33 (02 Sep 2018)

7.1.) Proposed List of Routes

7.1.1.) Metered taxi

7.1.1.1. Area of Operation - The conveyance: Metered taxi service.

National Route code:

Board route code:

Destination: To any where in the Republic of South Africa. (This must be in accordance with the application made before the Gauteng Provincial Regulatory Entity. ).

Origin: The operator is allowed to start the journey from number 68 Maple Street, Pomona-Kempton Park Description:

Time Tables: Not applicable

Service conditions imposed by the Gauteng Provincial Regulatory Entity:

1. This operating license is subject to all relevant provisions of the National Land Transport Act 05 of 2009, the National Land Transport Regulations of 2009, the Regulations of Gauteng Public Transport Regulatory Entity of 2011, National Road Traffic Act 93 of 1996, Regulations in terms of the National Road Traffic Act, 1996 and all the by-laws relevant to the local authorities where the operator operates.

2. A valid certificate of fitness (COF) must be submitted to the Gauteng Provincial Regulatory Entity., on an annual basis, that is, one year from the date of issue.

3. The distinguishing mark issued with the operating licence must be displayed on the vehicle at all times in the manner prescribed.

4. The operator is allowed to operate a public transport service by means of a motor vehicle which is designed, or lawfully adapted, in compliance with the National Road Traffic Act, (Act No. 93 of 1996), to carry fewer than 7 seated persons, including the driver, where that vehicle:

(a) is available for hire by hailing, by telephone or otherwise;

(b) may stand for hire at a rank as defined above; and

(c) is equipped with a sealed meter calibrated to the specific vehicle in use, in good working order, for the purpose of determining the fare payable.

5. Metered taxis may leave their defined areas of operation if:

They carry the same passengers to and from their destinations or if

the taxi returns empty.

6. The vehicle must be marked in the prescribed manner.

7. The vehicle that was approved for the operations shall not be altered without the Gauteng Provincial Regulatory Entity's approval.

8. A metered taxi may be operated at a fare not determined by the meter if the fare for the particular journey is agreed before the journey begins.

9. The authority and conditions contained herein may be reviewed at any time.

NOTE: THESÉ CONDITIONS MUST BE DISPLAYED WITHIN THE VEHICLE AT ALL TIMES.

- GPBRCMETKEMP(1205LY1205LY00251225)The conveyance: Metered taxi service.

National Route code:

Board route code:

Destination: To any where in the Republic of South Africa. (This must be in accordance with the application made before

the Gauteng Provincial Regulatory Entity. ).

Origin: The operator is allowed to start the journey from number 68 Maple Street, Pomona-Kempton Park

Description: Time Tables: Not applicable

Service conditions imposed by the Gauteng Provincial Regulatory Entity:

1. This operating license is subject to all relevant provisions of the National Land Transport Act 05 of 2009, the National Land Transport Regulations of 2009, the Regulations of Gauteng Public Transport Regulatory Entity of 2011, National Road Traffic Act 93 of 1996, Regulations in terms of the National Road Traffic Act, 1996 and all the by-laws relevant to the local authorities where the operator operates.

2. A valid certificate of fitness (COF) must be submitted to the Gauteng Provincial Regulatory Entity., on an annual basis, that is, one year from the date of issue.

3. The distinguishing mark issued with the operating licence must be displayed on the vehicle at all times in the manner prescribed.

4. The operator is allowed to operate a public transport service by means of a motor vehicle which is designed, or lawfully adapted, in compliance with the National Road Traffic Act, (Act No. 93 of 1996), to carry fewer than 7 seated persons, including the driver, where that vehicle:

(a) is available for hire by hailing, by telephone or otherwise;

(b) may stand for hire at a rank as defined above; and

(c) is equipped with a sealed meter calibrated to the specific vehicle in use, in good working order, for the purpose of determining the fare payable.

5. Metered taxis may leave their defined areas of operation if:

They carry the same passengers to and from their destinations or if

the taxi returns empty.

6. The vehicle must be marked in the prescribed manner.

7. The vehicle that was approved for the operations shall not be altered without the Gauteng Provincial Regulatory Entity's approval.

8. A metered taxi may be operated at a fare not determined by the meter if the fare for the particular journey is agreed before the journey begins.

9. The authority and conditions contained herein may be reviewed at any time.

NOTE: THESE CONDITIONS MUST BE DISPLAYED WITHIN THE VEHICLE AT ALL TIMES.

1) AOGPGP012548	7 2) YVONNE NKHENSANI NGOBENI	3) 7376 MOTUMIS	SI STREET, TOKOZA, ALBERTON,
7	7306260725084	1426	
<ol><li>not available</li></ol>	New OL	5) 1 x 4 (Seating)	
6)		Gazette Number:	EKU - NMBT 33 (02 Sep 2018)

6)

7.1.) Proposed List of Routes

7.1.1.) Metered taxi

7.1.1.1. Area of Operation - The conveyance: Metered taxi service.

National Route code:

Board route code:

Destination: To any where in the Republic of South Africa. (This must be in accordance with the application made before the Gauteng Provincial Regulatory Entity. ).

Origin: The operator is allowed to start the journey from number 68 Maple Street, Pomona-Kempton Park

Description:

Time Tables: Not applicable

Service conditions imposed by the Gauteng Provincial Regulatory Entity:

1. This operating license is subject to all relevant provisions of the National Land Transport Act 05 of 2009, the National Land Transport Regulations of 2009, the Regulations of Gauteng Public Transport Regulatory Entity of 2011, National Road Traffic Act 93 of 1996, Regulations in terms of the National Road Traffic Act, 1996 and all the by-laws relevant to the local authorities where the operator operates.

2. A valid certificate of fitness (COF) must be submitted to the Gauteng Provincial Regulatory Entity., on an annual basis, that is, one year from the date of issue.

3. The distinguishing mark issued with the operating licence must be displayed on the vehicle at all times in the manner prescribed.

4. The operator is allowed to operate a public transport service by means of a motor vehicle which is designed, or lawfully adapted, in compliance with the National Road Traffic Act, (Act No. 93 of 1996), to carry fewer than 7 seated persons, including the driver, where that vehicle:

(a) is available for hire by hailing, by telephone or otherwise;

(b) may stand for hire at a rank as defined above; and

(c) is equipped with a sealed meter calibrated to the specific vehicle in use, in good working order, for the purpose of determining the fare payable.

5. Metered taxis may leave their defined areas of operation if:

They carry the same passengers to and from their destinations or if

the taxi returns empty.

6. The vehicle must be marked in the prescribed manner.

7. The vehicle that was approved for the operations shall not be altered without the Gauteng Provincial Regulatory Entity's approval.

8. A metered taxi may be operated at a fare not determined by the meter if the fare for the particular journey is agreed before the journey begins.

9. The authority and conditions contained herein may be reviewed at any time.

NOTE: THESE CONDITIONS MUST BE DISPLAYED WITHIN THE VEHICLE AT ALL TIMES.

- GPBRCMETKEMP(1205LY1205LY00251225)The conveyance: Metered taxi service. National Route code:

Board route code:

Destination: To any where in the Republic of South Africa. (This must be in accordance with the application made before the Gauteng Provincial Regulatory Entity. ).

Origin: The operator is allowed to start the journey from number 68 Maple Street, Pomona-Kempton Park

Description:

Time Tables: Not applicable

Service conditions imposed by the Gauteng Provincial Regulatory Entity:

1. This operating license is subject to all relevant provisions of the National Land Transport Act 05 of 2009, the National Land Transport Regulations of 2009, the Regulations of Gauteng Public Transport Regulatory Entity of 2011, National Road Traffic Act 93 of 1996, Regulations in terms of the National Road Traffic Act, 1996 and all the by-laws relevant to the local authorities where the operator operates.

2. A valid certificate of fitness (COF) must be submitted to the Gauteng Provincial Regulatory Entity., on an annual basis, that is, one year from the date of issue.

3. The distinguishing mark issued with the operating licence must be displayed on the vehicle at all times in the manner prescribed.

4. The operator is allowed to operate a public transport service by means of a motor vehicle which is designed, or lawfully adapted, in compliance with the National Road Traffic Act, (Act No. 93 of 1996), to carry fewer than 7 seated persons, including the driver, where that vehicle:

(a) is available for hire by hailing, by telephone or otherwise;

(b) may stand for hire at a rank as defined above; and

(c) is equipped with a sealed meter calibrated to the specific vehicle in use, in good working order, for the purpose of determining the fare payable.

5. Metered taxis may leave their defined areas of operation if:

They carry the same passengers to and from their destinations or if

the taxi returns empty.

6. The vehicle must be marked in the prescribed manner.

7. The vehicle that was approved for the operations shall not be altered without the Gauteng Provincial Regulatory Entity's approval.

8. A metered taxi may be operated at a fare not determined by the meter if the fare for the particular journey is agreed before the journey begins.

9. The authority and conditions contained herein may be reviewed at any time.

NOTE: THESE CONDITIONS MUST BE DISPLAYED WITHIN THE VEHICLE AT ALL TIMES.

1) AOGPGP0125488 2) DLOKWAKHE SIBUSISO NTANZI 3) 7957 MAZIBKOSTREET A8, TOKOZA, EKU	JRHULENI,		
9 7011085421089 1426 SIMUNYE TAXI ASSOCIATION	1426 SIMUNYE TAXI ASSOCIATION		
4) not available New OL 5) 1 x 15 (Seating)			
6) Gazette Number: EKU - NMBT 33 (02 Sep 2	018)		

7.1.) Proposed List of Routes

7.1.1.) Minibus taxi-type service

7.1.1.1. BELLE OMBRE MAIN TAXI RANK (Origin), Burgersfort Taxi Rank (Destination) -

- GPTSH(SITA)3401(1001R95000ZA10120851)FROM BELLE OMBRE RANK LOAD, TURN RIGHT INTO SHUBART STREET, TURN LEFT INTO SCHOEMAN STREET AND JOIN N4, PROCEED STRAIGHTAND OFF RAMP IN MIDDLEBURG R35, TURN RIGHT INTO ROSENEKAL OFF LOAD, PROCEED STRAIGHT ON R555, TO STEEL POORT OFF LOAD, TURN RIGHT INTO R37, PROCEED STRAIGHT AND TURN LEFT INTO BURGERSFORT TAXI RANK DROP OFF AND LOAD AND RETURN BACK SAME ROUTE STRAIGHT INTO PRETORUIS STREET TURN LEFT INTO MANDELA STREET AND TURN RIGHT INTO SKINNER STREET , AND TURN RIGHT INTO ANDRIES STREET, TURN RIGHT INTO SCHEIDING STREET, AND TURN RIGHT INTO BOSMAN STREET, OFF LOAD AND TURN LEFT INTO PRETORIUS STREET, TURN RIGHT INTO POTGIETER STREET AND PROCEED STREAGHT INTO POTGIETER STREET AND PROCEED STRAIGHT INTO BELLE OMBRE TAXI RANK
- 7.1.1.2. BELLE OMBRE MAIN TAXI RANK (Origin), Giyani Taxi Rank (Destination) -

GPTSH(SITA)3402(1001R95001EP10120852)FROM GIYANE TAXI RANK LOAD, TURN RIGHT INTO SHIRBART STREET, TURN LEFT INTO SCHOEMAN STREET, JOIN N1 NORTH, PROCEED STRAIGHT INTO BAKWENA PLAZA TOLL GATE, PROCEED STRAIGHT INTO CAROUSEL PLAZA, TURN LEFT INTO R101 IN VAN RENSBURG, PROCEED STRAIGHT INTO PHIPHIRUST, PROCEED ON N1 THROUGH PIETERSBURG, OFF RAMP INTO

53

GROBLERS STREET TURN LEFT INTO MARKET STEET, JOIN N1 STREET TO MATOKS, OFF LOAD AT MASUBELELE TAXI RANK PROCEED STRAIGHT INTO RAMOKGOPA ROAD, OFF RAMP INTO MOEKETSI ROAD, JOIN R81, PROCEED STRAIGHT INTO GIYANE SHELL GARAGE AND PROCEED STRAIGHT INTO GIYANE TAXI RANK OFF LOAD AND LOAD AND RETURN BACK SAME ROUTE UNTIL N1, JOIN N2 NORTH PRETORIA STREET AND TURN LEFT INTO NELSON MANDELA DRIVE, TURN RIGHT INTO SKINNER STREET, TURN LEFT INTO ANDRIES STREET, TURN RIGHT INTO SCHEIDING STREET, TURN RIGH INTO BOSMAN STREET OFF LOAD, TURN LEFT INTO PRETIORIUS STREET, TURN RIGHT INTO POTGIETER STREET, OFF LOAD AT BELLE OMBRE TAXI RANK.

- 7.1.1.3. PRETORIA BLOED STREET MAIN TAXI RANK (Origin), Marapyane (Dr J S Moroka Rural) (Destination) -GPTSH(SITA)3403(10010L8201M610120853)FROM PRETORIA BLOED WEST TAXI RANK LOAD, TURN LEFT INTO VAN DER WALT AND TURN RIGHT INTO BOOM STREET, TURN LEFT INTO DR SALVAGE, PROCEED STRAIGHT INTO SOUTPAN ROAD, TURN LEFT INTO C.R. SWART AVENUE, TURN RIGHT INTO STORMVOEL, TURN LEFT INTO N1 NORTH, OFF RAMP INTO PIENAARS RIVER TURN RIGHT INTO RUST DER VENTER, TURN LEFT INTO PANKOP VILLAGE, OFF LOAD, PROCEED STRAIGHT UNTIL PHAKE VILLAGE, OFF LOAD PROCEED STRAIGHT UNTIL MAMEHLAKE VILLAGE, OFF LOAD PROCEED STRAIGHT UNTIL NOKANENG VILLAGE OFF LOAD, PROCEED UNTIL SIABE VILLAGE OFF LOAD PROCEED STRAIGHT AND TURN RIGHT INTO MARAPIYANE TAXI RANK, OFF LOAD AND LAOD AND RETURN BACK THE SAME ROUT UNTIL PRINSLOO STREET. TURN RIGHT INTO BLOED STREET TURN RIGHT INTO RIET STREET, TURN RIGHTI INTO WALKER STREET TURN INTO SCHEIDING STREET AND PROCEED STRAIGHT INTO BOSMAN STREET OFF LOAD AND TURN LEFT INTO BLOED STREET PROCEED STRAIGHT AND TURN RIGHT INTO BLOED AND TURN LEFT INTO BLOED STREET TURN RIGHT INTO RIET STREET, TURN RIGHT INTO BLOED AND TURN LEFT INTO BLOED STREET TURN RIGHT INTO POTGIETER STREET, PROCEED INTO BELL OMBRE STREET OFF LOAD AND RETURN LEFT INTO POTGIETER STREET, PROCEED INTO BELL OMBRE STREET OFF LOAD AND RETURN TO BOOM STREET TURN RIGHT INTO BLOEDWEST TAXI RANK.
- 7.1.1.4. HAMMANSKRAAL/KOPANONG MAIN TAXI RANK (Origin), Marapyane (Dr J S Moroka Rural) (Destination) -GPTSH(SITA)3304(1001Q08201M610195969)FROM HAMMANSKRAAL TAXI RANK TURN LEFT INTO MAMAKARA ROAD. TURN LEFT INTO RUSTE IWTER ROAD, TURN RIGHT INTO PANKOP ROAD, OFFLOAD AND PROCEED AND OFFLOAD IN PHAKE, PROCEED TO MAMETHLAKE AND OFFLOAD, PROCEED TO NOKENG AND OFFLOAD, TURN LEFT TOWARDS GA-SEABE AND OFFLOAD, TURN RIGHT TOWARDS GREENSIDE OFFLOAD AND PROCEED TO MARAPYANE, TURN RIGHT INTO MARAPYANE TAXI RANK OOFLOAD AND LOAD. RETURN THE SAME WAY BACK TO HAMMANSKRAAL TAXI RANK.
- 7.1.1.5. BELLE OMBRE MAIN TAXI RANK (Origin), Giyani Taxi Rank (Destination) -GPTSH(SITA)3305(1001R95001EP10195971)FROM BELLE OMBRE TAXI RANK LOAD, TURN RIGHT INTO SCHUBART STREET, TURN LEFT INTO SCHOEMAN STREET, PROCEED STRAIGHT AND JOIN N1 NORTH, PROCEED STRAIGHT INTO BAKWENA PLAZA TOLL GATE, PROCEED STAIGHT INTO CAROUSEL PLAZA, TURNLEFT INMTO R101, IN VAN RENSBURG, PROCEED STRAIGHT INTO PHIPHIRUST, PROCEED STRAIGHT ON N1 THROUGH PIETERSBURG, OFF RAMP INTO GROBLERS STREET, TURTNNLEFT INTO MARKET STREET, PROCEED STAIGHT AND JOIN N1, TO MATOKS DROP OFF, AT MASUBELELE TAXI RANK, PROCEED STRAIGHT WITH RAMPOKGOPA ROAD.OFF RAMP INTO MOEKETSI ROAD PROCEED STRAIGHT AND JOIN R81, PROCEED STRAIGHT INTO GIYANE SHELL GARAGE DROP OFF, PROCEED STRAIGHT AND JOIN R81, PROCEED STRAIGHT INTO GIYANE SHELL GARAGE DROP OFF, PROCEED STRAIGHT INTO GIYANE TAXI RANK DROP OFF AND LOAD. RETURN ROUTE: RETURN BACK SAME ROUTE UNTIL N1, PROCEED STRAIGHT AND JOIN N1, PROCEED STRAIGHT AND JOIN TO BELLE NM2 NORTH, NORTH PRETORIA STREET, TURN LEFT INTYO NELSON MANDELA DRIVE, TURN RIGHT INTO SKINNERT STREET, TURN LEFT INTO ANDRIES STREET, TURN RIGHT INTO SCHEIDING STREET, TURN RIGHT INTO BOSMAN STREET, DROP OFF, AT BELLE OMBRE TAXI RANK.
- 7.1.1.6. BELLE OMBRE MAIN TAXI RANK (Origin), Hoedspruit (Drakensberg Rural) (Destination) -GPTSH(SITA)3302(1001R95209C510195973)FROM BELLE OMBRE TAXI RANK LOAD, TURN LEFT INTO BOOM STREET, PROCEED AND JOIN EDMOND STREET, TURN RIGHT INTO MANDELA DRIVE, TURN LEFT INTO SCHOEMAN STREET AD JOIN N14 HIGH WAY TOWARDS WITBANK AND TURN LEFT INTO BELLFAST AND RIHGT INTO DULLSTROOM ROAD AND PROCEED LYDENBURG, PROCEED TO OHRIGSTAD, PROCEED AND PASS THROUGH JG STRYDOM TUNNEL AND LEFT INTO TZANEEN ROAD, TURN LEFT INTO THE OAKS TAXI RANK FOOLOAD AND LOAD, RETURN THE SAME ROUTE UNTIL N4 AND JOIN PRETORIA STREET, TURN LEFT INTO PRISLOO STREET, TURN RIHGT NITO READ STREET, TURN RIGHT INTO WALKER STREET STREET THEN PROCEED INTO AND RIGHT INTO SCHEDING STREET, PROCEED INTO BOSMAN STREET, OFFLOAD AND TURN LEFT INTOBLOED STREET AND RIGHT INTO JERUSALEM STREET, OFFLOAD AND TURN RIGHT INTO BOOM STREET, TURN LEFT INTO POTGIETER STREET AND STRAIGHT INTO BELLE OMBRE TAXI RANK OFFLOAD AND LOAD.
- 7.1.1.7. HAMMANSKRAAL/KOPANONG MAIN TAXI RANK (Origin), Marapyane (Dr J S Moroka Rural) (Destination) -GPTSH(SITA)3304A(1001Q08201M610196053)FROM HAMMANSKRAAL TAXI RANK TURN LEFT INTO MAMAKARA ROAD. TURN RIGHT INTO R101, PROCEED STRAIGHT AND JOIN PIENAARS, TURN RIGHT INTO RUST DE WINTER ROAD, TURN LEFT INTO PANKOP ROAD, PROCEED STRAIGHT OFF LOADING AND LOAD ALL THE WAY UNTIL MARAPYANE TAXI RANK OFF-LOAD AND LOAD AND BACK THE SAME ROUTE.
- 7.1.1.8. BLOED STREET TAXI RANK (Origin), NATALSPRUIT HOSPITAL TAXI RANK (Destination) -

GTSH(SITA)3306(10010510024510197754)FROM BLOED MALL TAXI RANK TURN RIGHT INTO BLOED STR, AND TURN LEFT INTO THABO SEHUME (ANDRIES) STR. PROCEED INTO NELSON MANDELA DRIVE, JOIN M3, JOIN N14 AT THE TRAFFIC LIGHTS TURN RIGHT, IMMEDIATELY TURN LEFT INTO N14. PROCEED INTO N1(JHB) PROCEED ALONG N1 (JHB) INTO N3, TURN LEFT INTO OLD HEIDELBURG RD, AND TURN RIGHT INTO BLACK REEF RD. TURN RIGHT, PROCEED WITH BLACK REEF RD. JOIN KGOTSO STR, PROCEED INTO NATALSPRUIT TAXI RANK DROP –OFF AND LOAD. RETURN THE SAME ROUTE.

ALTERNATIVE ROUTE: FROM BLOED MALL TAXI RANK TURN RIGHT INTO BLOED STR, AND LEFT INTO THABO SEHUME (ANDRIES) STR. PROCEED INTO NELSON MANDELA DRIVE, JOIN R21. PROCEED AND JOIN R24 (JHB) JOIN N3. TURN LEFT INTO OLD HEIDELBURG RD, AND TURN RIGHT INTO BLACK REEF RD, TURN RIGHT . PROCEED WITH BLACK REEF RD. JOIN KGOTSO STR, PROCEED INTO NATALSPRUIT TAXI RANK DROP-OFF AND LOAD.

#### 7.1.1.9. BLOED STREET TAXI RANK (Origin), Esangweni (Esangweni) (Destination) -

GTSH(SITA)3307(1001051000)B10197755)FROM BLOED MALL TAXI RANK TURN RIGHT INTO BLOED STR, AND TURN LEFT INTO SCHUBART STR. PROCEED TO CORRECTIONAL SERVICES. PROCEED WITH BEN SCHOEMAN HIGHWAY. JOIN N14, PROCEED INTO N1(JHB) OFF –RAMP INTO ALLAN ROAD. PROCEED INTO MODDERFONTEIN RD. PROCEED AND TURN LEFT INTO E.T MDAKA AVENUE, TURN LEFT INTO MADUNA DRIVE. TURN LEFT INTO NYATHI STR. TURN LEFT INTO ANDREW MAPHETO DRIVE. TURN RIGHT INTO BENDI STR. TURN LEFT INTO THITENG / ESANGWENI TAXI RANK. DROP-OFF AND LOAD.RETURN THE SAME ROUTE.

FROM BLOED TAXI RANK TURN RIGHT INTO BLOED STR, TURN LEFT INTO ANDRIES STR. PROCEED AND TURN RIGHT INTO NELSON MANDELA DRIVE. PROCEED INTO M18 (CENTURION). TURN RIGHT INTO EUFEES RD (M7) IMMEDIATELY TURN LEFT INTO M14. PROCEED INTO N1 (JHB) OFF-RAMP INTO ERASMUS (OLD JHB RD). PROCEED AND TURN RIGHT INTO BRAKFONTEIN RD. (R562). PROCEED AND TURN RIGHT INTO MODDERFONTEIN RD. PROCEED AND TURN LEFT INTO E.T MDAKA AVENUE. TURN LEFT INTO MADUNA DRIVE . TURN LEFT INTO NYATHI STR. TURN LEFT INTO ANDREW MAPHETO DRIVE . TURN RIGHT INTO BENDI STR. TURN LEFT INTO THITENG / ESANGWENI TAXI RANK DROP –OFF AND LOAD.

ALTERNATIVE ROUTE: FROM BLOED MALL TAXI RANK TURN RIGHT INTO BLOED STR, TURN LEFT INTO THABO SEHUME (ANDRIES) STR. PROCEED TO M18 (OLIFANTSFONTEIN RD) TURN RIGHT INTO R562 (MIDRAND). PROCEED AND TURN LEFT INTO INDUSTRIAL RD. PROCEED INTO RTJ NAMANE DR. PROCEED AND RIGHT INTO ANDREW MAPHETO DR. PROCEED AND TURN LEFT INTO BENJAMIN STR. PROCEED AND TURN LEFT INTO THITENG TAXI RANK DROP-OFF AND LOAD.

1) AOGPGP012549	00 2) MAPOBELA REBECCA MIYA	3) 354 DR E NDOBE AVENUE, SPRUITVIEW,
8	9003050290084	GERMISTON, 1400
<ol><li>not available</li></ol>	New OL	5) 1 x 4 (Seating)
6)		Gazette Number: EKU - NMBT 33 (02 Sep 2018)

7.1.) Proposed List of Routes

7.1.1.) Metered taxi

7.1.1.1. Area of Operation - The conveyance: Metered taxi service. National Route code:

Board route code:

Destination: To any where in the Republic of South Africa. (This must be in accordance with the application made before the Gauteng Provincial Regulatory Entity. ).

Origin: The operator is allowed to start the journey from number 68 Maple Street, Pomona-Kempton Park

Description: Time Tables: Not applicable

Service conditions imposed by the Gauteng Provincial Regulatory Entity:

1. This operating license is subject to all relevant provisions of the National Land Transport Act 05 of 2009, the National Land Transport Regulations of 2009, the Regulations of Gauteng Public Transport Regulatory Entity of 2011, National Road Traffic Act 93 of 1996, Regulations in terms of the National Road Traffic Act, 1996 and all the by-laws relevant to the local authorities where the operator operates.

2. A valid certificate of fitness (COF) must be submitted to the Gauteng Provincial Regulatory Entity., on an annual basis, that is, one year from the date of issue.

3. The distinguishing mark issued with the operating licence must be displayed on the vehicle at all times in the manner prescribed.

4. The operator is allowed to operate a public transport service by means of a motor vehicle which is designed, or lawfully adapted, in compliance with the National Road Traffic Act, (Act No. 93 of 1996), to carry fewer than 7 seated persons, including the driver, where that vehicle:

(a) is available for hire by hailing, by telephone or otherwise;

6)

(b) may stand for hire at a rank as defined above: and (c) is equipped with a sealed meter calibrated to the specific vehicle in use, in good working order, for the purpose of determining the fare payable. 5. Metered taxis may leave their defined areas of operation if: They carry the same passengers to and from their destinations or if the taxi returns empty. 6. The vehicle must be marked in the prescribed manner. 7. The vehicle that was approved for the operations shall not be altered without the Gauteng Provincial Regulatory Entity's approval. 8. A metered taxi may be operated at a fare not determined by the meter if the fare for the particular journey is agreed before the journey begins. 9. The authority and conditions contained herein may be reviewed at any time. NOTE: THESE CONDITIONS MUST BE DISPLAYED WITHIN THE VEHICLE AT ALL TIMES. - GPBRCMETKEMP(1205LY1205LY00251225)The conveyance: Metered taxi service. National Route code: Board route code: Destination: To any where in the Republic of South Africa. (This must be in accordance with the application made before the Gauteng Provincial Regulatory Entity. ). Origin: The operator is allowed to start the journey from number 68 Maple Street, Pomona-Kempton Park Description: Time Tables: Not applicable Service conditions imposed by the Gauteng Provincial Regulatory Entity: 1. This operating license is subject to all relevant provisions of the National Land Transport Act 05 of 2009, the National Land Transport Regulations of 2009, the Regulations of Gauteng Public Transport Regulatory Entity of 2011, National Road Traffic Act 93 of 1996, Regulations in terms of the National Road Traffic Act, 1996 and all the by-laws relevant to the local authorities where the operator operates. 2. A valid certificate of fitness (COF) must be submitted to the Gauteng Provincial Regulatory Entity., on an annual basis, that is, one year from the date of issue. 3. The distinguishing mark issued with the operating licence must be displayed on the vehicle at all times in the manner prescribed. 4. The operator is allowed to operate a public transport service by means of a motor vehicle which is designed, or lawfully adapted, in compliance with the National Road Traffic Act, (Act No. 93 of 1996), to carry fewer than 7 seated persons, including the driver, where that vehicle: (a) is available for hire by hailing, by telephone or otherwise; (b) may stand for hire at a rank as defined above; and (c) is equipped with a sealed meter calibrated to the specific vehicle in use, in good working order, for the purpose of determining the fare payable. 5. Metered taxis may leave their defined areas of operation if: They carry the same passengers to and from their destinations or if the taxi returns empty. 6. The vehicle must be marked in the prescribed manner. 7. The vehicle that was approved for the operations shall not be altered without the Gauteng Provincial Regulatory Entity's approval. 8. A metered taxi may be operated at a fare not determined by the meter if the fare for the particular journey is agreed before the journey begins. 9. The authority and conditions contained herein may be reviewed at any time. NOTE: THESE CONDITIONS MUST BE DISPLAYED WITHIN THE VEHICLE AT ALL TIMES. 1) AOGPGP0125491 2) PHALANE TRAVEL SERVICES (PTY) 3) 12 SUNTIDE CLUB, 101 MOOIRIVER DRIVE, LTD 2016/118626/07 NORKEM PARK, 1619 New OI 5) 1 x 4 (Seating) 4) not available Gazette Number: EKU - NMBT 33 (02 Sep 2018) 7.1.) Proposed List of Routes 7.1.1.) Metered taxi 7.1.1.1. Area of Operation - The conveyance: Metered taxi service. National Route code: Board route code: Destination: To any where in the Republic of South Africa. (This must be in accordance with the application made before the Gauteng Provincial Regulatory Entity. ). Origin: The operator is allowed to start the journey from number 68 Maple Street, Pomona-Kempton Park Description: Time Tables: Not applicable Service conditions imposed by the Gauteng Provincial Regulatory Entity: 1. This operating license is subject to all relevant provisions of the National Land Transport Act 05 of 2009, the National 56

Land Transport Regulations of 2009, the Regulations of Gauteng Public Transport Regulatory Entity of 2011, National Road Traffic Act 93 of 1996, Regulations in terms of the National Road Traffic Act, 1996 and all the by-laws relevant to the local authorities where the operator operates.

2. A valid certificate of fitness (COF) must be submitted to the Gauteng Provincial Regulatory Entity., on an annual basis, that is, one year from the date of issue.

3. The distinguishing mark issued with the operating licence must be displayed on the vehicle at all times in the manner prescribed.

4. The operator is allowed to operate a public transport service by means of a motor vehicle which is designed, or lawfully adapted, in compliance with the National Road Traffic Act, (Act No. 93 of 1996), to carry fewer than 7 seated persons, including the driver, where that vehicle:

(a) is available for hire by hailing, by telephone or otherwise;

(b) may stand for hire at a rank as defined above; and

(c) is equipped with a sealed meter calibrated to the specific vehicle in use, in good working order, for the purpose of determining the fare payable.

5. Metered taxis may leave their defined areas of operation if:

They carry the same passengers to and from their destinations or if

the taxi returns empty.

6. The vehicle must be marked in the prescribed manner.

7. The vehicle that was approved for the operations shall not be altered without the Gauteng Provincial Regulatory Entity's approval.

8. A metered taxi may be operated at a fare not determined by the meter if the fare for the particular journey is agreed before the journey begins.

9. The authority and conditions contained herein may be reviewed at any time.

NOTE: THESE CONDITIONS MUST BE DISPLAYED WITHIN THE VEHICLE AT ALL TIMES.

- GPBRCMETKEMP(1205LY1205LY00251225)The conveyance: Metered taxi service.

National Route code:

Board route code:

Destination: To any where in the Republic of South Africa. (This must be in accordance with the application made before the Gauteng Provincial Regulatory Entity. ).

Origin: The operator is allowed to start the journey from number 68 Maple Street, Pomona-Kempton Park

Description:

Time Tables: Not applicable

Service conditions imposed by the Gauteng Provincial Regulatory Entity:

1. This operating license is subject to all relevant provisions of the National Land Transport Act 05 of 2009, the National Land Transport Regulations of 2009, the Regulations of Gauteng Public Transport Regulatory Entity of 2011, National Road Traffic Act 93 of 1996, Regulations in terms of the National Road Traffic Act, 1996 and all the by-laws relevant to the local authorities where the operator operates.

2. A valid certificate of fitness (COF) must be submitted to the Gauteng Provincial Regulatory Entity., on an annual basis, that is, one year from the date of issue.

3. The distinguishing mark issued with the operating licence must be displayed on the vehicle at all times in the manner prescribed.

<sup>4</sup>. The operator is allowed to operate a public transport service by means of a motor vehicle which is designed, or lawfully adapted, in compliance with the National Road Traffic Act, (Act No. 93 of 1996), to carry fewer than 7 seated persons, including the driver, where that vehicle:

(a) is available for hire by hailing, by telephone or otherwise;

(b) may stand for hire at a rank as defined above; and

(c) is equipped with a sealed meter calibrated to the specific vehicle in use, in good working order, for the purpose of determining the fare payable.

5. Metered taxis may leave their defined areas of operation if:

They carry the same passengers to and from their destinations or if

the taxi returns empty.

6. The vehicle must be marked in the prescribed manner.

7. The vehicle that was approved for the operations shall not be altered without the Gauteng Provincial Regulatory Entity's approval.

8. A metered taxi may be operated at a fare not determined by the meter if the fare for the particular journey is agreed before the journey begins.

9. The authority and conditions contained herein may be reviewed at any time.

NOTE: THESE CONDITIONS MUST BE DISPLAYED WITHIN THE VEHICLE AT ALL TIMES.

1) AOGPGP012549	1 2) KAMOGELO MOKGAETJI PHALANE	3)	<b>UNIT 46 SYRINGA</b>
2	8708290765080		KEMPTON PARK,
4) ( ) ( ) ( )		->	4 4 (0 11 )

4) not available New OL

6)

3) UNIT 46 SYRINGA MEWS, COLLIN-PAUL SREET, KEMPTON PARK, 1619
5) 1 x 4 (Seating)
Gazette Number: EKU - NMBT 33 (02 Sep 2018)

7.1.) Proposed List of Routes

57

### 7.1.1.) Metered taxi

7.1.1.1. Area of Operation - The conveyance: Metered taxi service.

National Route code:

Board route code:

Destination: To any where in the Republic of South Africa. (This must be in accordance with the application made before the Gauteng Provincial Regulatory Entity. ).

Origin: The operator is allowed to start the journey from number 68 Maple Street, Pomona-Kempton Park

Description:

Time Tables: Not applicable

Service conditions imposed by the Gauteng Provincial Regulatory Entity:

1. This operating license is subject to all relevant provisions of the National Land Transport Act 05 of 2009, the National Land Transport Regulations of 2009, the Regulations of Gauteng Public Transport Regulatory Entity of 2011, National Road Traffic Act 93 of 1996, Regulations in terms of the National Road Traffic Act, 1996 and all the by-laws relevant to the local authorities where the operator operates.

2. A valid certificate of fitness (COF) must be submitted to the Gauteng Provincial Regulatory Entity., on an annual basis, that is, one year from the date of issue.

3. The distinguishing mark issued with the operating licence must be displayed on the vehicle at all times in the manner prescribed.

4. The operator is allowed to operate a public transport service by means of a motor vehicle which is designed, or lawfully adapted, in compliance with the National Road Traffic Act, (Act No. 93 of 1996), to carry fewer than 7 seated persons, including the driver, where that vehicle:

(a) is available for hire by hailing, by telephone or otherwise;

(b) may stand for hire at a rank as defined above; and

(c) is equipped with a sealed meter calibrated to the specific vehicle in use, in good working order, for the purpose of determining the fare payable.

5. Metered taxis may leave their defined areas of operation if:

They carry the same passengers to and from their destinations or if

the taxi returns empty.

6. The vehicle must be marked in the prescribed manner.

7. The vehicle that was approved for the operations shall not be altered without the Gauteng Provincial Regulatory Entity's approval.

8. A metered taxi may be operated at a fare not determined by the meter if the fare for the particular journey is agreed before the journey begins.

9. The authority and conditions contained herein may be reviewed at any time.

NOTE: THESE CONDITIONS MUST BE DISPLAYED WITHIN THE VEHICLE AT ALL TIMES.

- GPBRCMETKEMP(1205LY1205LY00251225)The conveyance: Metered taxi service.

National Route code:

Board route code:

Destination: To any where in the Republic of South Africa. (This must be in accordance with the application made before the Gauteng Provincial Regulatory Entity. ).

Origin: The operator is allowed to start the journey from number 68 Maple Street, Pomona-Kempton Park

Description:

Time Tables: Not applicable

Service conditions imposed by the Gauteng Provincial Regulatory Entity:

1. This operating license is subject to all relevant provisions of the National Land Transport Act 05 of 2009, the National Land Transport Regulations of 2009, the Regulations of Gauteng Public Transport Regulatory Entity of 2011, National Road Traffic Act 93 of 1996, Regulations in terms of the National Road Traffic Act, 1996 and all the by-laws relevant to the local authorities where the operator operates.

2. A valid certificate of fitness (COF) must be submitted to the Gauteng Provincial Regulatory Entity., on an annual basis, that is, one year from the date of issue.

3. The distinguishing mark issued with the operating licence must be displayed on the vehicle at all times in the manner prescribed.

<sup>4</sup>. The operator is allowed to operate a public transport service by means of a motor vehicle which is designed, or lawfully adapted, in compliance with the National Road Traffic Act, (Act No. 93 of 1996), to carry fewer than 7 seated persons, including the driver, where that vehicle:

(a) is available for hire by hailing, by telephone or otherwise;

(b) may stand for hire at a rank as defined above; and

(c) is equipped with a sealed meter calibrated to the specific vehicle in use, in good working order, for the purpose of determining the fare payable.

5. Metered taxis may leave their defined areas of operation if:

They carry the same passengers to and from their destinations or if

the taxi returns empty.

6. The vehicle must be marked in the prescribed manner.

7. The vehicle that was approved for the operations shall not be altered without the Gauteng Provincial Regulatory Entity's approval.

8. A metered taxi may be operated at a fare not determined by the meter if the fare for the particular journey is agreed before the journey begins.

9. The authority and conditions contained herein may be reviewed at any time.

## NOTE: THESE CONDITIONS MUST BE DISPLAYED WITHIN THE VEHICLE AT ALL TIMES.

......

1) AOGPGP012549 3	1 2) MAPOBELA REBECCA MIYA 9003050290084	3) 354 DR E NDOBE / GERMISTON, 1400	AVENUE, SPRUITVIEW,	
<ol> <li>4) not available</li> <li>6)</li> </ol>	New OL	5) 1 x 4 (Seating) Gazette Number: Ek	KU - NMBT 33 (02 Sep 2018)	
,	of Pourtes			
7.1.1.) Metered taxi	i Roules			
<ul> <li>4) not available</li> <li>6)</li> <li>7.1.) Proposed List of</li> <li>7.1.1.) Metered taxi</li> <li>7.1.1.1. Area of Ope National Ro Board route Destination: the Gauteng Origin: The Description: Time Tables Service con</li> <li>1. This oper Land Transis Road Traffic the local auf</li> <li>2. A valid c that is, one</li> <li>3. The distin prescribed.</li> <li>4. The oper adapted, in including the (a) is availal (b) may star (c) is equipp determining</li> <li>5. Metered They carry to the taxi retu</li> <li>6. The vehic Entity's app</li> <li>8. A metere before the joi 9. The authon NOTE: THE</li> <li>GPBRCM National Ro Board route Destination: the Gauteng Origin: The Description: Time Tables Service con</li> <li>1. This oper Land Transis Road Traffic</li> </ul>	New OL of Routes eration - The conveyance: Metered taxi servi ute code: code: To any where in the Republic of South Africe g Provincial Regulatory Entity. ). operator is allowed to start the journey from s: Not applicable ditions imposed by the Gauteng Provincial F rating license is subject to all relevant provisi port Regulations of 2009, the Regulations of 2 Act 93 of 1996, Regulations in terms of the thorities where the operator operates. ertificate of fitness (COF) must be submitted year from the date of issue. nguishing mark issued with the operating licent ator is allowed to operate a public transport is compliance with the National Road Traffic A a driver, where that vehicle: ble for hire by hailing, by telephone or otherwind for hire at a rank as defined above; and wed with a sealed meter calibrated to the spe- the fare payable. taxis may leave their defined areas of operar he same passengers to and from their destiins envel. d taxi may be operated at a fare not determing true be marked in the prescribed manner cle that was approved for the operations shar roval. d taxi may be operated at a fare not determing purpey begins. ority and conditions contained herein may be SE CONDITIONS MUST BE DISPLAYED M ETKEMP(1205LY1205LY00251225)The con- ute code: To any where in the Republic of South Africe g Provincial Regulatory Entity. ). operator is allowed to start the journey from s: Not applicable ditions imposed by the Gauteng Provincial F ating license is subject to all relevant provisis port Regulations of 2009, the Regulations of a Act 93 of 1996, Regulations in terms of the	5) 1 x 4 (Seating) Gazette Number: Eff Cazette Number: Eff Cazette Number: Eff Cazette Number: Eff Cazette Number: Eff Cazette Number: Eff Cazette Number 68 Maple Street Regulatory Entity: Ons of the National Land Gauteng Public Transpor National Road Traffic A to the Gauteng Province nce must be displayed of Service by means of a mo ct, (Act No. 93 of 1996), vise; cific vehicle in use, in go tion if: nations or if r. I not be altered without the ned by the meter if the fact reviewed at any time. VITHIN THE VEHICLE of nveyance: Metered taxis a. (This must be in acco number 68 Maple Street Regulatory Entity: ons of the National Land Gauteng Public Transpor	KU - NMBT 33 (02 Sep 2018) ordance with the application made before et,Pomona-Kempton Park d Transport Act 05 of 2009, the National ort Regulatory Entity of 2011, National Act, 1996 and all the by-laws relevant to cial Regulatory Entity., on an annual basis on the vehicle at all times in the manner notor vehicle which is designed, or lawful , to carry fewer than 7 seated persons, ood working order, for the purpose of the Gauteng Provincial Regulatory fare for the particular journey is agreed AT ALL TIMES. service. ordance with the application made before et,Pomona-Kempton Park d Transport Act 05 of 2009, the National ort Regulatory Entity of 2011, National	is, Ily
<ol><li>A valid c</li></ol>	thorities where the operator operates. ertificate of fitness (COF) must be submitted year from the date of issue.	to the Gauteng Provinc	cial Regulatory Entity., on an annual basis	s,
	nguishing mark issued with the operating lice	nce must be displayed o	on the vehicle at all times in the manner	
4. The oper- adapted, in including the (a) is availa	ator is allowed to operate a public transport a compliance with the National Road Traffic A e driver, where that vehicle: ble for hire by hailing, by telephone or otherw of for hire at a rank as defined above, and	ct, (Act No. 93 of 1996),		lly
(b) may star	nd for hire at a rank as defined above; and		59	

# **CONTINUES ON PAGE 898 - PART 8**

This gazette is also available free online at www.gpwonline.co.za



		Vol. 639	21	September September	2018	No. 41911	
		$\subset$	Part	8 OF 9	$\supset$		
					ISSN	1682-5843	
Q		N.B. The Governmen not be held respons "Hard Copies" or submitted for pul	ible for the "Electronic	quality of c Files"	9 771	682 584003	41911
	AIC	OS HELPLINE:	0800-(	0123-22			re

(c) is equipped with a sealed meter calibrated to the specific vehicle in use, in good working order, for the purpose of determining the fare payable.

5. Metered taxis may leave their defined areas of operation if:

They carry the same passengers to and from their destinations or if

the taxi returns empty.

6. The vehicle must be marked in the prescribed manner.

7. The vehicle that was approved for the operations shall not be altered without the Gauteng Provincial Regulatory Entity's approval.

8. A metered taxi may be operated at a fare not determined by the meter if the fare for the particular journey is agreed before the journey begins.

9. The authority and conditions contained herein may be reviewed at any time.

NOTE: THESE CONDITIONS MUST BE DISPLAYED WITHIN THE VEHICLE AT ALL TIMES.

1) AOGPGP0125495 2) ANDREW KHOSA 8204055722086 3) UNIT 2330 OASIS ESTATE, TERENURE, KEMPTON PARK, 1619 9 4) not available New OL 5) 1 x 4 (Seating) Gazette Number: EKU - NMBT 33 (02 Sep 2018) 6) 7.1.) Proposed List of Routes 7.1.1.) Metered taxi 7.1.1.1. Area of Operation - The conveyance: Metered taxi service. National Route code: Board route code: Destination: To any where in the Republic of South Africa. (This must be in accordance with the application made before the Gauteng Provincial Regulatory Entity. ). Origin: The operator is allowed to start the journey from number 68 Maple Street, Pomona-Kempton Park Description: Time Tables: Not applicable Service conditions imposed by the Gauteng Provincial Regulatory Entity: 1. This operating license is subject to all relevant provisions of the National Land Transport Act 05 of 2009, the National Land Transport Regulations of 2009, the Regulations of Gauteng Public Transport Regulatory Entity of 2011, National Road Traffic Act 93 of 1996, Regulations in terms of the National Road Traffic Act, 1996 and all the by-laws relevant to the local authorities where the operator operates. 2. A valid certificate of fitness (COF) must be submitted to the Gauteng Provincial Regulatory Entity., on an annual basis, that is, one year from the date of issue. 3. The distinguishing mark issued with the operating licence must be displayed on the vehicle at all times in the manner prescribed. 4. The operator is allowed to operate a public transport service by means of a motor vehicle which is designed, or lawfully adapted, in compliance with the National Road Traffic Act, (Act No. 93 of 1996), to carry fewer than 7 seated persons, including the driver, where that vehicle: (a) is available for hire by hailing, by telephone or otherwise; (b) may stand for hire at a rank as defined above; and (c) is equipped with a sealed meter calibrated to the specific vehicle in use, in good working order, for the purpose of determining the fare payable. 5. Metered taxis may leave their defined areas of operation if: They carry the same passengers to and from their destinations or if the taxi returns empty. The vehicle must be marked in the prescribed manner. 7. The vehicle that was approved for the operations shall not be altered without the Gauteng Provincial Regulatory Entity's approval. 8. A metered taxi may be operated at a fare not determined by the meter if the fare for the particular journey is agreed before the journey begins. 9. The authority and conditions contained herein may be reviewed at any time. NOTE: THESE CONDITIONS MUST BE DISPLAYED WITHIN THE VEHICLE AT ALL TIMES. - GPBRCMETKEMP(1205LY1205LY00251225)The conveyance: Metered taxi service. National Route code: Board route code: Destination: To any where in the Republic of South Africa. (This must be in accordance with the application made before the Gauteng Provincial Regulatory Entity. ). Origin: The operator is allowed to start the journey from number 68 Maple Street, Pomona-Kempton Park Description: Time Tables: Not applicable Service conditions imposed by the Gauteng Provincial Regulatory Entity: 1. This operating license is subject to all relevant provisions of the National Land Transport Act 05 of 2009, the National Land Transport Regulations of 2009, the Regulations of Gauteng Public Transport Regulatory Entity of 2011, National 60

Road Traffic Act 93 of 1996, Regulations in terms of the National Road Traffic Act, 1996 and all the by-laws relevant to the local authorities where the operator operates.

2. A valid certificate of fitness (COF) must be submitted to the Gauteng Provincial Regulatory Entity., on an annual basis, that is, one year from the date of issue.

3. The distinguishing mark issued with the operating licence must be displayed on the vehicle at all times in the manner prescribed.

4. The operator is allowed to operate a public transport service by means of a motor vehicle which is designed, or lawfully adapted, in compliance with the National Road Traffic Act, (Act No. 93 of 1996), to carry fewer than 7 seated persons, including the driver, where that vehicle:

(a) is available for hire by hailing, by telephone or otherwise;

(b) may stand for hire at a rank as defined above; and

(c) is equipped with a sealed meter calibrated to the specific vehicle in use, in good working order, for the purpose of determining the fare payable.

5. Metered taxis may leave their defined areas of operation if:

They carry the same passengers to and from their destinations or if

the taxi returns empty.

6. The vehicle must be marked in the prescribed manner.

7. The vehicle that was approved for the operations shall not be altered without the Gauteng Provincial Regulatory Entity's approval.

8. A metered taxi may be operated at a fare not determined by the meter if the fare for the particular journey is agreed before the journey begins.

9. The authority and conditions contained herein may be reviewed at any time.

NOTE: THESE CONDITIONS MUST BE DISPLAYED WITHIN THE VEHICLE AT ALL TIMES.

3) 17 VYGIE AVENUE, GLENMARAIS, KEMPTON PARK, 1619

Gazette Number: EKU - NMBT 33 (02 Sep 2018)

- 1) AOGPGP0125496 2) MATTHEUS GERHARDUS DUROW 2 8901185125086
- 4) not available New OL
- 6)

#### 7.1.) Proposed List of Routes

7.1.1.) Metered taxi

7.1.1.1. Area of Operation - The conveyance: Metered taxi service.

National Route code: Board route code:

Destination: To any where in the Republic of South Africa. (This must be in accordance with the application made before the Gauteng Provincial Regulatory Entity. ).

5) 1 x 4 (Seating)

Origin: The operator is allowed to start the journey from number 68 Maple Street, Pomona-Kempton Park Description:

Time Tables: Not applicable

Service conditions imposed by the Gauteng Provincial Regulatory Entity:

1. This operating license is subject to all relevant provisions of the National Land Transport Act 05 of 2009, the National Land Transport Regulations of 2009, the Regulations of Gauteng Public Transport Regulatory Entity of 2011, National Road Traffic Act 93 of 1996, Regulations in terms of the National Road Traffic Act, 1996 and all the by-laws relevant to the local authorities where the operator operates.

2. A valid certificate of fitness (COF) must be submitted to the Gauteng Provincial Regulatory Entity., on an annual basis, that is, one year from the date of issue.

3. The distinguishing mark issued with the operating licence must be displayed on the vehicle at all times in the manner prescribed.

4. The operator is allowed to operate a public transport service by means of a motor vehicle which is designed, or lawfully adapted, in compliance with the National Road Traffic Act, (Act No. 93 of 1996), to carry fewer than 7 seated persons, including the driver, where that vehicle:

(a) is available for hire by hailing, by telephone or otherwise;

(b) may stand for hire at a rank as defined above; and

(c) is equipped with a sealed meter calibrated to the specific vehicle in use, in good working order, for the purpose of determining the fare payable.

5. Metered taxis may leave their defined areas of operation if:

They carry the same passengers to and from their destinations or if

the taxi returns empty.

6. The vehicle must be marked in the prescribed manner.

7. The vehicle that was approved for the operations shall not be altered without the Gauteng Provincial Regulatory Entity's approval.

8. A metered taxi may be operated at a fare not determined by the meter if the fare for the particular journey is agreed before the journey begins.

9. The authority and conditions contained herein may be reviewed at any time.

NOTE: THESE CONDITIONS MUST BE DISPLAYED WITHIN THE VEHICLE AT ALL TIMES.

- GPBRCMETKEMP(1205LY1205LY00251225)The conveyance: Metered taxi service.

National Route code:

Board route code:

Destination: To any where in the Republic of South Africa. (This must be in accordance with the application made before the Gauteng Provincial Regulatory Entity. ).

Origin: The operator is allowed to start the journey from number 68 Maple Street, Pomona-Kempton Park

Description:

Time Tables: Not applicable

Service conditions imposed by the Gauteng Provincial Regulatory Entity:

1. This operating license is subject to all relevant provisions of the National Land Transport Act 05 of 2009, the National Land Transport Regulations of 2009, the Regulations of Gauteng Public Transport Regulatory Entity of 2011, National Road Traffic Act 93 of 1996, Regulations in terms of the National Road Traffic Act, 1996 and all the by-laws relevant to the local authorities where the operator operates.

2. A valid certificate of fitness (COF) must be submitted to the Gauteng Provincial Regulatory Entity., on an annual basis, that is, one year from the date of issue.

3. The distinguishing mark issued with the operating licence must be displayed on the vehicle at all times in the manner prescribed.

4. The operator is allowed to operate a public transport service by means of a motor vehicle which is designed, or lawfully adapted, in compliance with the National Road Traffic Act, (Act No. 93 of 1996), to carry fewer than 7 seated persons, including the driver, where that vehicle:

(a) is available for hire by hailing, by telephone or otherwise;

(b) may stand for hire at a rank as defined above; and

(c) is equipped with a sealed meter calibrated to the specific vehicle in use, in good working order, for the purpose of determining the fare payable.

5. Metered taxis may leave their defined areas of operation if:

They carry the same passengers to and from their destinations or if

the taxi returns empty.

6. The vehicle must be marked in the prescribed manner.

7. The vehicle that was approved for the operations shall not be altered without the Gauteng Provincial Regulatory Entity's approval.

8. A metered taxi may be operated at a fare not determined by the meter if the fare for the particular journey is agreed before the journey begins.

9. The authority and conditions contained herein may be reviewed at any time.

NOTE: THESE CONDITIONS MUST BE DISPLAYED WITHIN THE VEHICLE AT ALL TIMES.

1) AOGPGP0125498	2) GUGU NDLOVU 7703270400080	<ol> <li>217 NTSHONA</li></ol>	LANGA SECTION, TEMBISA,
5		KEMPTON PAF	RK, 1632
<ul><li>4) not available New OL</li><li>6)</li></ul>		5) 1 x 4 (Seating) Gazette Number:	EKU - NMBT 33 (02 Sep 2018)

7.1.) Proposed List of Routes

7.1.1.) Metered taxi

7.1.1.1. Area of Operation - The conveyance: Metered taxi service.

National Route code:

Board route code:

Destination: To any where in the Republic of South Africa. (This must be in accordance with the application made before the Gauteng Provincial Regulatory Entity. ).

Origin: The operator is allowed to start the journey from number 68 Maple Street, Pomona-Kempton Park

Description: Time Tables: Not applicable

Service conditions imposed by the Gauteng Provincial Regulatory Entity:

1. This operating license is subject to all relevant provisions of the National Land Transport Act 05 of 2009, the National Land Transport Regulations of 2009, the Regulations of Gauteng Public Transport Regulatory Entity of 2011, National Road Traffic Act 93 of 1996, Regulations in terms of the National Road Traffic Act, 1996 and all the by-laws relevant to the local authorities where the operator operates.

2. A valid certificate of fitness (COF) must be submitted to the Gauteng Provincial Regulatory Entity., on an annual basis, that is, one year from the date of issue.

3. The distinguishing mark issued with the operating licence must be displayed on the vehicle at all times in the manner prescribed.

<sup>4</sup>. The operator is allowed to operate a public transport service by means of a motor vehicle which is designed, or lawfully adapted, in compliance with the National Road Traffic Act, (Act No. 93 of 1996), to carry fewer than 7 seated persons, including the driver, where that vehicle:

(a) is available for hire by hailing, by telephone or otherwise;

(b) may stand for hire at a rank as defined above; and

(c) is equipped with a sealed meter calibrated to the specific vehicle in use, in good working order, for the purpose of determining the fare payable.

5. Metered taxis may leave their defined areas of operation if:

They carry the same passengers to and from their destinations or if

the taxi returns empty.

6. The vehicle must be marked in the prescribed manner.

7. The vehicle that was approved for the operations shall not be altered without the Gauteng Provincial Regulatory Entity's approval.

8. A metered taxi may be operated at a fare not determined by the meter if the fare for the particular journey is agreed before the journey begins.

9. The authority and conditions contained herein may be reviewed at any time.

NOTE: THESE CONDITIONS MUST BE DISPLAYED WITHIN THE VEHICLE AT ALL TIMES.

- GPBRCMETKEMP(1205LY1205LY00251225)The conveyance: Metered taxi service.

National Route code:

Destination: To any where in the Republic of South Africa. (This must be in accordance with the application made before the Gauteng Provincial Regulatory Entity. ).

Origin: The operator is allowed to start the journey from number 68 Maple Street, Pomona-Kempton Park

Description:

Time Tables: Not applicable

Service conditions imposed by the Gauteng Provincial Regulatory Entity:

1. This operating license is subject to all relevant provisions of the National Land Transport Act 05 of 2009, the National Land Transport Regulations of 2009, the Regulations of Gauteng Public Transport Regulatory Entity of 2011, National Road Traffic Act 93 of 1996, Regulations in terms of the National Road Traffic Act, 1996 and all the by-laws relevant to the local authorities where the operator operates.

2. A valid certificate of fitness (COF) must be submitted to the Gauteng Provincial Regulatory Entity., on an annual basis, that is, one year from the date of issue.

3. The distinguishing mark issued with the operating licence must be displayed on the vehicle at all times in the manner prescribed.

4. The operator is allowed to operate a public transport service by means of a motor vehicle which is designed, or lawfully adapted, in compliance with the National Road Traffic Act, (Act No. 93 of 1996), to carry fewer than 7 seated persons, including the driver, where that vehicle:

(a) is available for hire by hailing, by telephone or otherwise;

(b) may stand for hire at a rank as defined above; and

(c) is equipped with a sealed meter calibrated to the specific vehicle in use, in good working order, for the purpose of determining the fare payable.

5. Metered taxis may leave their defined areas of operation if:

They carry the same passengers to and from their destinations or if

the taxi returns empty.

6. The vehicle must be marked in the prescribed manner.

7. The vehicle that was approved for the operations shall not be altered without the Gauteng Provincial Regulatory Entity's approval.

8. A metered taxi may be operated at a fare not determined by the meter if the fare for the particular journey is agreed before the journey begins.

9. The authority and conditions contained herein may be reviewed at any time.

NOTE: THESE CONDITIONS MUST BE DISPLAYED WITHIN THE VEHICLE AT ALL TIMES.

1) AOGPGP01254	98 2) NOKUTHULA ADOL	PHIN MSIMANGO 3) UNIT 46 ELWOOD, 199 VYS STREET, RYNFIELD,
7	8907230234088	BENONI, 1514
<ol><li>not available</li></ol>	New OL	5) 1 x 4 (Seating)

6)

### 7.1.) Proposed List of Routes

7.1.1.) Metered taxi

7.1.1.1. Area of Operation - The conveyance: Metered taxi service.

National Route code:

Board route code:

Destination: To any where in the Republic of South Africa. (This must be in accordance with the application made before the Gauteng Provincial Regulatory Entity. ).

Gazette Number: EKU - NMBT 33 (02 Sep 2018)

Origin: The operator is allowed to start the journey from number 68 Maple Street, Pomona-Kempton Park Description:

Time Tables: Not applicable

Service conditions imposed by the Gauteng Provincial Regulatory Entity:

1. This operating license is subject to all relevant provisions of the National Land Transport Act 05 of 2009, the National Land Transport Regulations of 2009, the Regulations of Gauteng Public Transport Regulatory Entity of 2011, National Road Traffic Act 93 of 1996, Regulations in terms of the National Road Traffic Act, 1996 and all the by-laws relevant to the local authorities where the operator operates.

2. A valid certificate of fitness (COF) must be submitted to the Gauteng Provincial Regulatory Entity., on an annual basis, that is, one year from the date of issue.

3. The distinguishing mark issued with the operating licence must be displayed on the vehicle at all times in the manner prescribed.

4. The operator is allowed to operate a public transport service by means of a motor vehicle which is designed, or lawfully adapted, in compliance with the National Road Traffic Act, (Act No. 93 of 1996), to carry fewer than 7 seated persons, including the driver, where that vehicle:

(a) is available for hire by hailing, by telephone or otherwise;

(b) may stand for hire at a rank as defined above; and

(c) is equipped with a sealed meter calibrated to the specific vehicle in use, in good working order, for the purpose of determining the fare payable.

5. Metered taxis may leave their defined areas of operation if:

They carry the same passengers to and from their destinations or if

the taxi returns empty.

6. The vehicle must be marked in the prescribed manner.

7. The vehicle that was approved for the operations shall not be altered without the Gauteng Provincial Regulatory Entity's approval.

8. A metered taxi may be operated at a fare not determined by the meter if the fare for the particular journey is agreed before the journey begins.

9. The authority and conditions contained herein may be reviewed at any time.

NOTE: THESE CONDITIONS MUST BE DISPLAYED WITHIN THE VEHICLE AT ALL TIMES.

- GPBRCMETKEMP(1205LY1205LY00251225)The conveyance: Metered taxi service.

National Route code:

Board route code:

Destination: To any where in the Republic of South Africa. (This must be in accordance with the application made before the Gauteng Provincial Regulatory Entity. ).

Origin: The operator is allowed to start the journey from number 68 Maple Street, Pomona-Kempton Park

Description:

Time Tables: Not applicable

Service conditions imposed by the Gauteng Provincial Regulatory Entity:

1. This operating license is subject to all relevant provisions of the National Land Transport Act 05 of 2009, the National Land Transport Regulations of 2009, the Regulations of Gauteng Public Transport Regulatory Entity of 2011, National Road Traffic Act 93 of 1996, Regulations in terms of the National Road Traffic Act, 1996 and all the by-laws relevant to the local authorities where the operator operates.

2. A valid certificate of fitness (COF) must be submitted to the Gauteng Provincial Regulatory Entity., on an annual basis, that is, one year from the date of issue.

3. The distinguishing mark issued with the operating licence must be displayed on the vehicle at all times in the manner prescribed.

4. The operator is allowed to operate a public transport service by means of a motor vehicle which is designed, or lawfully adapted, in compliance with the National Road Traffic Act, (Act No. 93 of 1996), to carry fewer than 7 seated persons, including the driver, where that vehicle:

(a) is available for hire by hailing, by telephone or otherwise;

(b) may stand for hire at a rank as defined above; and

(c) is equipped with a sealed meter calibrated to the specific vehicle in use, in good working order, for the purpose of determining the fare payable.

5. Metered taxis may leave their defined areas of operation if:

They carry the same passengers to and from their destinations or if

the taxi returns empty.

6. The vehicle must be marked in the prescribed manner.

7. The vehicle that was approved for the operations shall not be altered without the Gauteng Provincial Regulatory Entity's approval.

8. A metered taxi may be operated at a fare not determined by the meter if the fare for the particular journey is agreed before the journey begins.

9. The authority and conditions contained herein may be reviewed at any time.

NOTE: THESE CONDITIONS MUST BE DISPLAYED WITHIN THE VEHICLE AT ALL TIMES.

1) AOGPGP0125499	2) MARK ANTHONY VORSTER	3) 28 SABIE ROA	D, BARDENE X27, BOKSBURG, 1459
4	7608025177083		
<ol><li>not available</li></ol>	New OL	5) 1 x 4 (Seating)	
6)		Gazette Number:	EKU - NMBT 33 (02 Sep 2018)

7.1.) Proposed List of Routes

7.1.1.) Metered taxi

7.1.1.1. Area of Operation - The conveyance: Metered taxi service. National Route code: Board route code:

Destination: To any where in the Republic of South Africa. (This must be in accordance with the application made before the Gauteng Provincial Regulatory Entity. ).

Origin: The operator is allowed to start the journey from number 68 Maple Street, Pomona-Kempton Park

Description:

Time Tables: Not applicable

Service conditions imposed by the Gauteng Provincial Regulatory Entity:

1. This operating license is subject to all relevant provisions of the National Land Transport Act 05 of 2009, the National Land Transport Regulations of 2009, the Regulations of Gauteng Public Transport Regulatory Entity of 2011, National Road Traffic Act 93 of 1996, Regulations in terms of the National Road Traffic Act, 1996 and all the by-laws relevant to the local authorities where the operator operates.

2. A valid certificate of fitness (COF) must be submitted to the Gauteng Provincial Regulatory Entity., on an annual basis, that is, one year from the date of issue.

3. The distinguishing mark issued with the operating licence must be displayed on the vehicle at all times in the manner prescribed.

4. The operator is allowed to operate a public transport service by means of a motor vehicle which is designed, or lawfully adapted, in compliance with the National Road Traffic Act, (Act No. 93 of 1996), to carry fewer than 7 seated persons, including the driver, where that vehicle:

(a) is available for hire by hailing, by telephone or otherwise;

(b) may stand for hire at a rank as defined above; and

(c) is equipped with a sealed meter calibrated to the specific vehicle in use, in good working order, for the purpose of determining the fare payable.

5. Metered taxis may leave their defined areas of operation if:

They carry the same passengers to and from their destinations or if

the taxi returns empty.

6. The vehicle must be marked in the prescribed manner.

7. The vehicle that was approved for the operations shall not be altered without the Gauteng Provincial Regulatory Entity's approval.

8. A metered taxi may be operated at a fare not determined by the meter if the fare for the particular journey is agreed before the journey begins.

9. The authority and conditions contained herein may be reviewed at any time.

NOTE: THESE CONDITIONS MUST BE DISPLAYED WITHIN THE VEHICLE AT ALL TIMES.

- GPBRCMETKEMP(1205LY1205LY00251225)The conveyance: Metered taxi service.

National Route code:

Board route code:

Destination: To any where in the Republic of South Africa. (This must be in accordance with the application made before the Gauteng Provincial Regulatory Entity. ).

Origin: The operator is allowed to start the journey from number 68 Maple Street, Pomona-Kempton Park Description:

Time Tables: Not applicable

Service conditions imposed by the Gauteng Provincial Regulatory Entity:

1. This operating license is subject to all relevant provisions of the National Land Transport Act 05 of 2009, the National Land Transport Regulations of 2009, the Regulations of Gauteng Public Transport Regulatory Entity of 2011, National Road Traffic Act 93 of 1996, Regulations in terms of the National Road Traffic Act, 1996 and all the by-laws relevant to the local authorities where the operator operates.

2. A valid certificate of fitness (COF) must be submitted to the Gauteng Provincial Regulatory Entity., on an annual basis, that is, one year from the date of issue.

3. The distinguishing mark issued with the operating licence must be displayed on the vehicle at all times in the manner prescribed.

4. The operator is allowed to operate a public transport service by means of a motor vehicle which is designed, or lawfully adapted, in compliance with the National Road Traffic Act, (Act No. 93 of 1996), to carry fewer than 7 seated persons, including the driver, where that vehicle:

(a) is available for hire by hailing, by telephone or otherwise;

(b) may stand for hire at a rank as defined above; and

(c) is equipped with a sealed meter calibrated to the specific vehicle in use, in good working order, for the purpose of determining the fare payable.

5. Metered taxis may leave their defined areas of operation if:

They carry the same passengers to and from their destinations or if

the taxi returns empty.

6. The vehicle must be marked in the prescribed manner.

7. The vehicle that was approved for the operations shall not be altered without the Gauteng Provincial Regulatory Entity's approval.

8. A metered taxi may be operated at a fare not determined by the meter if the fare for the particular journey is agreed before the journey begins.

9. The authority and conditions contained herein may be reviewed at any time.

NOTE: THESÉ CONDITIONS MUST BE DISPLAYED WITHIN THE VEHICLE AT ALL TIMES.

1) AOGPGP0125507 2) WHITE FEATHERS ENTERPRISE 9 2018/292998/07	3) PO BOX 2166, WITKOPPEN, JHB, 2068			
<ul><li>4) not available New OL</li><li>6)</li></ul>	5) 1 x 4 (Seating) Gazette Number: EKU - NMBT 33 (02 Sep 2018)			
<ul><li>7.1.) Proposed List of Routes</li><li>7.1.1.) Metered taxi</li></ul>				
7.1.1.1. Area of Operation - From points within 105 AMATUNG	ULU STREET ESTHERPARK KEMPTON PARK GAUTENG			
1619 in Ekurhuleni Metro to points within the boundar GPBRCMETWHITE(GPGPBRCMETWHI0290593)Frc	ies of South Africa - om points within 105 AMATUNGULU STREET,			
ESTHERPARK, KEMPTON PARK, GAUTENG, 1619 i	n Ekurhuleni Metro to points within the boundaries of South Africa			
1) AOGPGP0125508 2) SOLANI KHOZA 7211105613083 8	<ol> <li>3) 162 XUBENE SECTION, TEMBISA, EKURHULENI, 1632</li> </ol>			
4) not available New OL	5) 1 x 4 (Seating)			
6)	Gazette Number: EKU - NMBT 33 (02 Sep 2018)			
<ul><li>7.1.) Proposed List of Routes</li><li>7.1.1.) Metered taxi</li></ul>				
7.1.1.1. Area of Operation - The conveyance: Metered taxi ser	vice			
National Route code:				
	rica. (This must be in accordance with the application made before			
the Gauteng Provincial Regulatory Entity. ). Origin: The operator is allowed to start the journey fror	n number 68 Maple Street Pomona-Kempton Park			
Description:				
Time Tables: Not applicable Service conditions imposed by the Gauteng Provincial	Regulatory Entity			
<ol> <li>This operating license is subject to all relevant provide the subject to all relevant pro</li></ol>	isions of the National Land Transport Act 05 of 2009, the National			
	of Gauteng Public Transport Regulatory Entity of 2011, National ne National Road Traffic Act, 1996 and all the by-laws relevant to			
the local authorities where the operator operates.				
<ol><li>A valid certificate of fitness (COF) must be submitted that is, one year from the date of issue.</li></ol>	ed to the Gauteng Provincial Regulatory Entity., on an annual basis,			
	cence must be displayed on the vehicle at all times in the manner			
prescribed. 4. The operator is allowed to operate a public transport service by means of a motor vehicle which is designed, or lawfully adapted, in compliance with the National Road Traffic Act, (Act No. 93 of 1996), to carry fewer than 7 seated persons,				
including the driver, where that vehicle: (a) is available for hire by hailing, by telephone or otherwise;				
(b) may stand for hire at a rank as defined above; and (c) is equipped with a sealed meter calibrated to the specific vehicle in use, in good working order, for the purpose of				
determining the fare payable.				
<ol><li>Metered taxis may leave their defined areas of ope They carry the same passengers to and from their des</li></ol>				
the taxi returns empty. 6. The vehicle must be marked in the prescribed manr	ner.			
	all not be altered without the Gauteng Provincial Regulatory			
8. A metered taxi may be operated at a fare not deterr	nined by the meter if the fare for the particular journey is agreed			
before the journey begins. 9. The authority and conditions contained herein may				
NOTE: THESE CONDITIONS MUST BE DISPLAYED	) WITHIN THE VEHICLE AT ALL TIMES.			
- GPBRCMETKEMP(1205LY1205LY00251225)The c National Route code:	onveyance: Metered taxi service.			
	rica. (This must be in accordance with the application made before			
the Gauteng Provincial Regulatory Entity. ). Origin: The operator is allowed to start the journey fror Description:	n number 68 Maple Street, Pomona-Kempton Park			
Time Tables: Not applicable				
	Regulatory Entity: isions of the National Land Transport Act 05 of 2009, the National of Gauteng Public Transport Regulatory Entity of 2011, National			
	66			

Road Traffic Act 93 of 1996, Regulations in terms of the National Road Traffic Act, 1996 and all the by-laws relevant to the local authorities where the operator operates.

2. A valid certificate of fitness (COF) must be submitted to the Gauteng Provincial Regulatory Entity., on an annual basis, that is, one year from the date of issue.

3. The distinguishing mark issued with the operating licence must be displayed on the vehicle at all times in the manner prescribed.

4. The operator is allowed to operate a public transport service by means of a motor vehicle which is designed, or lawfully adapted, in compliance with the National Road Traffic Act, (Act No. 93 of 1996), to carry fewer than 7 seated persons, including the driver, where that vehicle:

(a) is available for hire by hailing, by telephone or otherwise;

(b) may stand for hire at a rank as defined above; and

(c) is equipped with a sealed meter calibrated to the specific vehicle in use, in good working order, for the purpose of determining the fare payable.

5. Metered taxis may leave their defined areas of operation if:

They carry the same passengers to and from their destinations or if

the taxi returns empty.

6. The vehicle must be marked in the prescribed manner.

7. The vehicle that was approved for the operations shall not be altered without the Gauteng Provincial Regulatory Entity's approval.

8. A metered taxi may be operated at a fare not determined by the meter if the fare for the particular journey is agreed before the journey begins.

9. The authority and conditions contained herein may be reviewed at any time.

NOTE: THESE CONDITIONS MUST BE DISPLAYED WITHIN THE VEHICLE AT ALL TIMES.

1) AOGPGP0125509 2) NOMKHOSI PRINCESS MDLULI 3) 563263 NDIPE STREET, GERMISTON, EKURHULENI, 8712250630086 9 5) 1 x 4 (Seating)

4) not available New OL

6)

### 7.1.) Proposed List of Routes

7.1.1.) Metered taxi

7.1.1.1. Area of Operation - The conveyance: Metered taxi service.

National Route code: Board route code:

Destination: To any where in the Republic of South Africa. (This must be in accordance with the application made before the Gauteng Provincial Regulatory Entity. ).

1401

Gazette Number: EKU - NMBT 33 (02 Sep 2018)

Origin: The operator is allowed to start the journey from number 68 Maple Street, Pomona-Kempton Park Description:

Time Tables: Not applicable

Service conditions imposed by the Gauteng Provincial Regulatory Entity:

1. This operating license is subject to all relevant provisions of the National Land Transport Act 05 of 2009, the National Land Transport Regulations of 2009, the Regulations of Gauteng Public Transport Regulatory Entity of 2011, National Road Traffic Act 93 of 1996, Regulations in terms of the National Road Traffic Act, 1996 and all the by-laws relevant to the local authorities where the operator operates.

2. A valid certificate of fitness (COF) must be submitted to the Gauteng Provincial Regulatory Entity., on an annual basis, that is, one year from the date of issue.

3. The distinguishing mark issued with the operating licence must be displayed on the vehicle at all times in the manner prescribed.

4. The operator is allowed to operate a public transport service by means of a motor vehicle which is designed, or lawfully adapted, in compliance with the National Road Traffic Act, (Act No. 93 of 1996), to carry fewer than 7 seated persons, including the driver, where that vehicle:

(a) is available for hire by hailing, by telephone or otherwise;

(b) may stand for hire at a rank as defined above; and

(c) is equipped with a sealed meter calibrated to the specific vehicle in use, in good working order, for the purpose of determining the fare payable.

5. Metered taxis may leave their defined areas of operation if:

They carry the same passengers to and from their destinations or if

the taxi returns empty.

6. The vehicle must be marked in the prescribed manner.

7. The vehicle that was approved for the operations shall not be altered without the Gauteng Provincial Regulatory Entity's approval.

8. A metered taxi may be operated at a fare not determined by the meter if the fare for the particular journey is agreed before the journey begins.

9. The authority and conditions contained herein may be reviewed at any time.

NOTE: THESE CONDITIONS MUST BE DISPLAYED WITHIN THE VEHICLE AT ALL TIMES.

- GPBRCMETKEMP(1205LY1205LY00251225)The conveyance: Metered taxi service.

National Route code:

Board route code:

Destination: To any where in the Republic of South Africa. (This must be in accordance with the application made before the Gauteng Provincial Regulatory Entity. ).

Origin: The operator is allowed to start the journey from number 68 Maple Street, Pomona-Kempton Park

Description:

Time Tables: Not applicable

Service conditions imposed by the Gauteng Provincial Regulatory Entity:

1. This operating license is subject to all relevant provisions of the National Land Transport Act 05 of 2009, the National Land Transport Regulations of 2009, the Regulations of Gauteng Public Transport Regulatory Entity of 2011, National Road Traffic Act 93 of 1996, Regulations in terms of the National Road Traffic Act, 1996 and all the by-laws relevant to the local authorities where the operator operates.

2. A valid certificate of fitness (COF) must be submitted to the Gauteng Provincial Regulatory Entity., on an annual basis, that is, one year from the date of issue.

3. The distinguishing mark issued with the operating licence must be displayed on the vehicle at all times in the manner prescribed.

4. The operator is allowed to operate a public transport service by means of a motor vehicle which is designed, or lawfully adapted, in compliance with the National Road Traffic Act, (Act No. 93 of 1996), to carry fewer than 7 seated persons, including the driver, where that vehicle:

(a) is available for hire by hailing, by telephone or otherwise;

(b) may stand for hire at a rank as defined above; and

(c) is equipped with a sealed meter calibrated to the specific vehicle in use, in good working order, for the purpose of determining the fare payable.

5. Metered taxis may leave their defined areas of operation if:

They carry the same passengers to and from their destinations or if

the taxi returns empty.

6. The vehicle must be marked in the prescribed manner.

7. The vehicle that was approved for the operations shall not be altered without the Gauteng Provincial Regulatory Entity's approval.

8. A metered taxi may be operated at a fare not determined by the meter if the fare for the particular journey is agreed before the journey begins.

9. The authority and conditions contained herein may be reviewed at any time.

NOTE: THESE CONDITIONS MUST BE DISPLAYED WITHIN THE VEHICLE AT ALL TIMES.

1) AOGPGP0125517 4	2) BB MAKHUBELA 7803076046085	3) 272 IBAXA SE 1632	CTION, TEMBISA, KEMPTON PARK,
<ol><li>not available</li></ol>	New OL	5) 1 x 4 (Seating)	)
6)		Gazette Number:	EKU - NMBT 33 (02 Sep 2018)

7.1.) Proposed List of Routes

7.1.1.) Metered taxi

7.1.1.1. Area of Operation - The conveyance: Metered taxi service.

National Route code:

Board route code:

Destination: To any where in the Republic of South Africa. (This must be in accordance with the application made before the Gauteng Provincial Regulatory Entity. ).

Origin: The operator is allowed to start the journey from number 68 Maple Street, Pomona-Kempton Park

Description: Time Tables: Not applicable

Service conditions imposed by the Gauteng Provincial Regulatory Entity:

1. This operating license is subject to all relevant provisions of the National Land Transport Act 05 of 2009, the National Land Transport Regulations of 2009, the Regulations of Gauteng Public Transport Regulatory Entity of 2011, National Road Traffic Act 93 of 1996, Regulations in terms of the National Road Traffic Act, 1996 and all the by-laws relevant to the local authorities where the operator operates.

2. A valid certificate of fitness (COF) must be submitted to the Gauteng Provincial Regulatory Entity., on an annual basis, that is, one year from the date of issue.

3. The distinguishing mark issued with the operating licence must be displayed on the vehicle at all times in the manner prescribed.

<sup>4</sup>. The operator is allowed to operate a public transport service by means of a motor vehicle which is designed, or lawfully adapted, in compliance with the National Road Traffic Act, (Act No. 93 of 1996), to carry fewer than 7 seated persons, including the driver, where that vehicle:

(a) is available for hire by hailing, by telephone or otherwise;

(b) may stand for hire at a rank as defined above; and

(c) is equipped with a sealed meter calibrated to the specific vehicle in use, in good working order, for the purpose of determining the fare payable.

5. Metered taxis may leave their defined areas of operation if:

They carry the same passengers to and from their destinations or if

the taxi returns empty.

6. The vehicle must be marked in the prescribed manner.

7. The vehicle that was approved for the operations shall not be altered without the Gauteng Provincial Regulatory Entity's approval.

8. A metered taxi may be operated at a fare not determined by the meter if the fare for the particular journey is agreed before the journey begins.

9. The authority and conditions contained herein may be reviewed at any time.

NOTE: THESE CONDITIONS MUST BE DISPLAYED WITHIN THE VEHICLE AT ALL TIMES.

- GPBRCMETKEMP(1205LY1205LY00251225)The conveyance: Metered taxi service.

National Route code:

Destination: To any where in the Republic of South Africa. (This must be in accordance with the application made before the Gauteng Provincial Regulatory Entity. ).

Origin: The operator is allowed to start the journey from number 68 Maple Street, Pomona-Kempton Park

Description:

Time Tables: Not applicable

Service conditions imposed by the Gauteng Provincial Regulatory Entity:

1. This operating license is subject to all relevant provisions of the National Land Transport Act 05 of 2009, the National Land Transport Regulations of 2009, the Regulations of Gauteng Public Transport Regulatory Entity of 2011, National Road Traffic Act 93 of 1996, Regulations in terms of the National Road Traffic Act, 1996 and all the by-laws relevant to the local authorities where the operator operates.

2. A valid certificate of fitness (COF) must be submitted to the Gauteng Provincial Regulatory Entity., on an annual basis, that is, one year from the date of issue.

3. The distinguishing mark issued with the operating licence must be displayed on the vehicle at all times in the manner prescribed.

4. The operator is allowed to operate a public transport service by means of a motor vehicle which is designed, or lawfully adapted, in compliance with the National Road Traffic Act, (Act No. 93 of 1996), to carry fewer than 7 seated persons, including the driver, where that vehicle:

(a) is available for hire by hailing, by telephone or otherwise;

(b) may stand for hire at a rank as defined above; and

(c) is equipped with a sealed meter calibrated to the specific vehicle in use, in good working order, for the purpose of determining the fare payable.

5. Metered taxis may leave their defined areas of operation if:

They carry the same passengers to and from their destinations or if

the taxi returns empty.

6. The vehicle must be marked in the prescribed manner.

7. The vehicle that was approved for the operations shall not be altered without the Gauteng Provincial Regulatory Entity's approval.

8. A metered taxi may be operated at a fare not determined by the meter if the fare for the particular journey is agreed before the journey begins.

9. The authority and conditions contained herein may be reviewed at any time.

NOTE: THESE CONDITIONS MUST BE DISPLAYED WITHIN THE VEHICLE AT ALL TIMES.

1) AOGPGP01255	17 2) MANDLA LOYARD NGONYAMA	3) 14 OSTEND ROAD, KLIPOORTJIE, EKURHULENI,	
6	7101045575080	1401	
<ol><li>not available</li></ol>	New OL	5) 1 x 4 (Seating)	
6)		Gazette Number: EKU - NMBT 33 (02 Sep 2018)	

### 7.1.) Proposed List of Routes

7.1.1.) Metered taxi

7.1.1.1. Area of Operation - The conveyance: Metered taxi service.

National Route code:

Board route code:

Destination: To any where in the Republic of South Africa. (This must be in accordance with the application made before the Gauteng Provincial Regulatory Entity. ).

Origin: The operator is allowed to start the journey from number 68 Maple Street, Pomona-Kempton Park Description:

Time Tables: Not applicable

Service conditions imposed by the Gauteng Provincial Regulatory Entity:

1. This operating license is subject to all relevant provisions of the National Land Transport Act 05 of 2009, the National Land Transport Regulations of 2009, the Regulations of Gauteng Public Transport Regulatory Entity of 2011, National Road Traffic Act 93 of 1996, Regulations in terms of the National Road Traffic Act, 1996 and all the by-laws relevant to the local authorities where the operator operates.

2. A valid certificate of fitness (COF) must be submitted to the Gauteng Provincial Regulatory Entity., on an annual basis, that is, one year from the date of issue.

3. The distinguishing mark issued with the operating licence must be displayed on the vehicle at all times in the manner prescribed.

4. The operator is allowed to operate a public transport service by means of a motor vehicle which is designed, or lawfully adapted, in compliance with the National Road Traffic Act, (Act No. 93 of 1996), to carry fewer than 7 seated persons, including the driver, where that vehicle:

(a) is available for hire by hailing, by telephone or otherwise;

(b) may stand for hire at a rank as defined above; and

(c) is equipped with a sealed meter calibrated to the specific vehicle in use, in good working order, for the purpose of determining the fare payable.

5. Metered taxis may leave their defined areas of operation if:

They carry the same passengers to and from their destinations or if

the taxi returns empty.

6. The vehicle must be marked in the prescribed manner.

7. The vehicle that was approved for the operations shall not be altered without the Gauteng Provincial Regulatory Entity's approval.

8. A metered taxi may be operated at a fare not determined by the meter if the fare for the particular journey is agreed before the journey begins.

9. The authority and conditions contained herein may be reviewed at any time.

NOTE: THESE CONDITIONS MUST BE DISPLAYED WITHIN THE VEHICLE AT ALL TIMES.

- GPBRCMETKEMP(1205LY1205LY00251225)The conveyance: Metered taxi service.

National Route code:

Board route code:

Destination: To any where in the Republic of South Africa. (This must be in accordance with the application made before the Gauteng Provincial Regulatory Entity. ).

Origin: The operator is allowed to start the journey from number 68 Maple Street, Pomona-Kempton Park

Description:

Time Tables: Not applicable

Service conditions imposed by the Gauteng Provincial Regulatory Entity:

1. This operating license is subject to all relevant provisions of the National Land Transport Act 05 of 2009, the National Land Transport Regulations of 2009, the Regulations of Gauteng Public Transport Regulatory Entity of 2011, National Road Traffic Act 93 of 1996, Regulations in terms of the National Road Traffic Act, 1996 and all the by-laws relevant to the local authorities where the operator operates.

2. A valid certificate of fitness (COF) must be submitted to the Gauteng Provincial Regulatory Entity., on an annual basis, that is, one year from the date of issue.

3. The distinguishing mark issued with the operating licence must be displayed on the vehicle at all times in the manner prescribed.

4. The operator is allowed to operate a public transport service by means of a motor vehicle which is designed, or lawfully adapted, in compliance with the National Road Traffic Act, (Act No. 93 of 1996), to carry fewer than 7 seated persons, including the driver, where that vehicle:

(a) is available for hire by hailing, by telephone or otherwise;

(b) may stand for hire at a rank as defined above; and

(c) is equipped with a sealed meter calibrated to the specific vehicle in use, in good working order, for the purpose of determining the fare payable.

5. Metered taxis may leave their defined areas of operation if:

They carry the same passengers to and from their destinations or if

the taxi returns empty.

6. The vehicle must be marked in the prescribed manner.

7. The vehicle that was approved for the operations shall not be altered without the Gauteng Provincial Regulatory Entity's approval.

8. A metered taxi may be operated at a fare not determined by the meter if the fare for the particular journey is agreed before the journey begins.

9. The authority and conditions contained herein may be reviewed at any time.

NOTE: THESE CONDITIONS MUST BE DISPLAYED WITHIN THE VEHICLE AT ALL TIMES.

1) AOGPGP0125518	3 2) PATIENCE NOKULUNGA Makhaye	3) 8045 SURIYA S	TREET, ROODEKOP EXTENSION 11,
0	8810240977086	GERMISTON, 1	401
<ol><li>not available</li></ol>	New OL	5) 1 x 4 (Seating)	
6)		Gazette Number:	EKU - NMBT 33 (02 Sep 2018)

7.1.) Proposed List of Routes

7.1.1.) Metered taxi

7.1.1.1. Area of Operation - The conveyance: Metered taxi service. National Route code: Board route code:

Destination: To any where in the Republic of South Africa. (This must be in accordance with the application made before the Gauteng Provincial Regulatory Entity. ).

Origin: The operator is allowed to start the journey from number 68 Maple Street, Pomona-Kempton Park

Description:

Time Tables: Not applicable

Service conditions imposed by the Gauteng Provincial Regulatory Entity:

1. This operating license is subject to all relevant provisions of the National Land Transport Act 05 of 2009, the National Land Transport Regulations of 2009, the Regulations of Gauteng Public Transport Regulatory Entity of 2011, National Road Traffic Act 93 of 1996, Regulations in terms of the National Road Traffic Act, 1996 and all the by-laws relevant to the local authorities where the operator operates.

2. A valid certificate of fitness (COF) must be submitted to the Gauteng Provincial Regulatory Entity., on an annual basis, that is, one year from the date of issue.

3. The distinguishing mark issued with the operating licence must be displayed on the vehicle at all times in the manner prescribed.

4. The operator is allowed to operate a public transport service by means of a motor vehicle which is designed, or lawfully adapted, in compliance with the National Road Traffic Act, (Act No. 93 of 1996), to carry fewer than 7 seated persons, including the driver, where that vehicle:

(a) is available for hire by hailing, by telephone or otherwise;

(b) may stand for hire at a rank as defined above; and

(c) is equipped with a sealed meter calibrated to the specific vehicle in use, in good working order, for the purpose of determining the fare payable.

5. Metered taxis may leave their defined areas of operation if:

They carry the same passengers to and from their destinations or if

the taxi returns empty.

6. The vehicle must be marked in the prescribed manner.

7. The vehicle that was approved for the operations shall not be altered without the Gauteng Provincial Regulatory Entity's approval.

8. A metered taxi may be operated at a fare not determined by the meter if the fare for the particular journey is agreed before the journey begins.

9. The authority and conditions contained herein may be reviewed at any time.

NOTE: THESE CONDITIONS MUST BE DISPLAYED WITHIN THE VEHICLE AT ALL TIMES.

- GPBRCMETKEMP(1205LY1205LY00251225)The conveyance: Metered taxi service.

National Route code:

Board route code:

Destination: To any where in the Republic of South Africa. (This must be in accordance with the application made before the Gauteng Provincial Regulatory Entity. ).

Origin: The operator is allowed to start the journey from number 68 Maple Street, Pomona-Kempton Park Description:

Time Tables: Not applicable

Service conditions imposed by the Gauteng Provincial Regulatory Entity:

1. This operating license is subject to all relevant provisions of the National Land Transport Act 05 of 2009, the National Land Transport Regulations of 2009, the Regulations of Gauteng Public Transport Regulatory Entity of 2011, National Road Traffic Act 93 of 1996, Regulations in terms of the National Road Traffic Act, 1996 and all the by-laws relevant to the local authorities where the operator operates.

2. A valid certificate of fitness (COF) must be submitted to the Gauteng Provincial Regulatory Entity., on an annual basis, that is, one year from the date of issue.

3. The distinguishing mark issued with the operating licence must be displayed on the vehicle at all times in the manner prescribed.

4. The operator is allowed to operate a public transport service by means of a motor vehicle which is designed, or lawfully adapted, in compliance with the National Road Traffic Act, (Act No. 93 of 1996), to carry fewer than 7 seated persons, including the driver, where that vehicle:

(a) is available for hire by hailing, by telephone or otherwise;

(b) may stand for hire at a rank as defined above; and

(c) is equipped with a sealed meter calibrated to the specific vehicle in use, in good working order, for the purpose of determining the fare payable.

5. Metered taxis may leave their defined areas of operation if:

They carry the same passengers to and from their destinations or if

the taxi returns empty.

6. The vehicle must be marked in the prescribed manner.

7. The vehicle that was approved for the operations shall not be altered without the Gauteng Provincial Regulatory Entity's approval.

8. A metered taxi may be operated at a fare not determined by the meter if the fare for the particular journey is agreed before the journey begins.

9. The authority and conditions contained herein may be reviewed at any time.

NOTE: THESÉ CONDITIONS MUST BE DISPLAYED WITHIN THE VEHICLE AT ALL TIMES.

.....

1) AOGPGP0125520 7	2) T.M MAMPURU 9012140229085		CH VILLAGE 6, CNR BROOKHILL E, GERMISTON, 1401	
<ol> <li>4) not available</li> <li>6)</li> </ol>	New OL	5) 1 x 4 (Seating) Gazette Number:	EKU - NMBT 33 (02 Sep 2018)	
7.1.) Proposed List c	f Routes			
7.1.1.) Metered taxi				
<ul> <li>7.1.) Proposed List of</li> <li>7.1.1) Metered taxi</li> <li>7.1.1.1 Area of Ope National Ro Board route Destination: the Gauteng Origin: The Description: Time Tables Service con</li> <li>1. This oper Land Transy Road Traffic the local auf</li> <li>2. A valid ci that is, one y</li> <li>3. The distin prescribed.</li> <li>4. The opera adapted, in including the (a) is availal (b) may star</li> <li>(c) is equipp determining</li> <li>5. Metered They carry t the taxi retu</li> <li>6. The vehic 7. The vehic Entity's appi</li> <li>8. A meteree before the jo 9. The authon NOTE: THE</li> <li>GPBRCM National Ro Board route Destination: the Gauteng Origin: The Description: Time Tables</li> <li>Service con</li> <li>1. This oper Land Transy Road Traffic the local auf</li> <li>2. A valid ci</li> </ul>	ration - The conveyance: Metered taxi servi- ute code: To any where in the Republic of South Afric provincial Regulatory Entity. ). operator is allowed to start the journey from s: Not applicable ditions imposed by the Gauteng Provincial F ating license is subject to all relevant provisi port Regulations of 2009, the Regulations of Act 93 of 1996, Regulations in terms of the horities where the operator operates. ertificate of fitness (COF) must be submitted year from the date of issue. guishing mark issued with the operating license to actor is allowed to operate a public transport sc compliance with the National Road Traffic A e driver, where that vehicle: ole for hire by hailing, by telephone or otherwid for hire at a rank as defined above; and red with a sealed meter calibrated to the spet the fare payable. taxis may leave their defined areas of opera he same passengers to and from their destin ms empty. de must be marked in the prescribed manne de that was approved for the operations sha roval. d taxi may be operated at a fare not determine ourney begins. ority and conditions contained herein may be ESE CONDITIONS MUST BE DISPLAYED V ETKEMP(1205LY1205LY00251225)The con- ute code: To any where in the Republic of South Africo provincial Regulatory Entity. ). operator is allowed to start the journey from	ce. a. (This must be in a number 68 Maple St Regulatory Entity: ons of the National L Gauteng Public Trar National Road Traffi to the Gauteng Prov ince must be displaye service by means of a ct, (Act No. 93 of 199 vise; cific vehicle in use, in tion if: nations or if r. Il not be altered withous ned by the meter if the reviewed at any time WITHIN THE VEHICI inveyance: Metered ta a. (This must be in a number 68 Maple St Regulatory Entity: ons of the National L Gauteng Public Trar National Road Traffi	and Transport Act 05 of 2009, the National isport Regulatory Entity of 2011, National c Act, 1996 and all the by-laws relevant to vincial Regulatory Entity., on an annual bas ed on the vehicle at all times in the manner a motor vehicle which is designed, or lawfu 36), to carry fewer than 7 seated persons, in good working order, for the purpose of but the Gauteng Provincial Regulatory he fare for the particular journey is agreed e. LE AT ALL TIMES. axi service. ccordance with the application made befor reet,Pomona-Kempton Park and Transport Act 05 of 2009, the Nationa isport Regulatory Entity of 2011, National c Act, 1996 and all the by-laws relevant to	ıl r ully
<ol><li>The distin prescribed.</li></ol>	guishing mark issued with the operating lice	nce must be display	ed on the vehicle at all times in the manner	ſ
4. The opera adapted, in including the	ator is allowed to operate a public transport s compliance with the National Road Traffic A e driver, where that vehicle:	ct, (Act No. 93 of 199		ılly
	ble for hire by hailing, by telephone or otherv nd for hire at a rank as defined above; and	vise;		
determining	ed with a sealed meter calibrated to the spe the fare payable.		n good working order, for the purpose of	
5. Metered	taxis may leave their defined areas of opera he same passengers to and from their destil			
			72	

the taxi returns empty.

6. The vehicle must be marked in the prescribed manner.

7. The vehicle that was approved for the operations shall not be altered without the Gauteng Provincial Regulatory Entity's approval.

8. A metered taxi may be operated at a fare not determined by the meter if the fare for the particular journey is agreed before the journey begins.

9. The authority and conditions contained herein may be reviewed at any time.

NOTE: THESE CONDITIONS MUST BE DISPLAYED WITHIN THE VEHICLE AT ALL TIMES.

1) AOGPGP0125521 2) P.M NDLOVU 7310085666085

3) UNIT 17, 47 KEMPTONPARK ROAD, KEMPTOPARK,

3		1619
4) not available	New OL	5) 1 x 4 (Seating)
6)		Gazette Number: EKU - NMBT 33 (02 Sep 2018)

7.1.) Proposed List of Routes

7.1.1.) Metered taxi

7.1.1.1. Area of Operation - The conveyance: Metered taxi service.

National Route code:

Board route code:

Destination: To any where in the Republic of South Africa. (This must be in accordance with the application made before the Gauteng Provincial Regulatory Entity. ).

Origin: The operator is allowed to start the journey from number 68 Maple Street, Pomona-Kempton Park Description:

Time Tables: Not applicable

Service conditions imposed by the Gauteng Provincial Regulatory Entity:

1. This operating license is subject to all relevant provisions of the National Land Transport Act 05 of 2009, the National Land Transport Regulations of 2009, the Regulations of Gauteng Public Transport Regulatory Entity of 2011, National Road Traffic Act 93 of 1996, Regulations in terms of the National Road Traffic Act, 1996 and all the by-laws relevant to the local authorities where the operator operates.

2. A valid certificate of fitness (COF) must be submitted to the Gauteng Provincial Regulatory Entity., on an annual basis, that is, one year from the date of issue.

3. The distinguishing mark issued with the operating licence must be displayed on the vehicle at all times in the manner prescribed.

4. The operator is allowed to operate a public transport service by means of a motor vehicle which is designed, or lawfully adapted, in compliance with the National Road Traffic Act, (Act No. 93 of 1996), to carry fewer than 7 seated persons, including the driver, where that vehicle:

(a) is available for hire by hailing, by telephone or otherwise;

(b) may stand for hire at a rank as defined above; and

(c) is equipped with a sealed meter calibrated to the specific vehicle in use, in good working order, for the purpose of determining the fare payable.

5. Metered taxis may leave their defined areas of operation if:

They carry the same passengers to and from their destinations or if

the taxi returns empty.

6. The vehicle must be marked in the prescribed manner.

7. The vehicle that was approved for the operations shall not be altered without the Gauteng Provincial Regulatory Entity's approval.

8. A metered taxi may be operated at a fare not determined by the meter if the fare for the particular journey is agreed before the journey begins.

9. The authority and conditions contained herein may be reviewed at any time.

NOTE: THESE CONDITIONS MUST BE DISPLAYED WITHIN THE VEHICLE AT ALL TIMES.

- GPBRCMETKEMP(1205LY1205LY00251225)The conveyance: Metered taxi service.

National Route code:

Board route code:

Destination: To any where in the Republic of South Africa. (This must be in accordance with the application made before the Gauteng Provincial Regulatory Entity.).

Origin: The operator is allowed to start the journey from number 68 Maple Street, Pomona-Kempton Park

Description:

Time Tables: Not applicable

Service conditions imposed by the Gauteng Provincial Regulatory Entity:

1. This operating license is subject to all relevant provisions of the National Land Transport Act 05 of 2009, the National Land Transport Regulations of 2009, the Regulations of Gauteng Public Transport Regulatory Entity of 2011, National Road Traffic Act 93 of 1996, Regulations in terms of the National Road Traffic Act, 1996 and all the by-laws relevant to the local authorities where the operator operates.

2. A valid certificate of fitness (COF) must be submitted to the Gauteng Provincial Regulatory Entity., on an annual basis, that is, one year from the date of issue.

3. The distinguishing mark issued with the operating licence must be displayed on the vehicle at all times in the manner prescribed.

4. The operator is allowed to operate a public transport service by means of a motor vehicle which is designed, or lawfully adapted, in compliance with the National Road Traffic Act, (Act No. 93 of 1996), to carry fewer than 7 seated persons, including the driver, where that vehicle:

(a) is available for hire by hailing, by telephone or otherwise;

(b) may stand for hire at a rank as defined above; and

(c) is equipped with a sealed meter calibrated to the specific vehicle in use, in good working order, for the purpose of determining the fare payable.

5. Metered taxis may leave their defined areas of operation if:

They carry the same passengers to and from their destinations or if

the taxi returns empty.

6. The vehicle must be marked in the prescribed manner.

7. The vehicle that was approved for the operations shall not be altered without the Gauteng Provincial Regulatory Entity's approval.

8. A metered taxi may be operated at a fare not determined by the meter if the fare for the particular journey is agreed before the journey begins.

EKU - NMBT 33 (02 Sep 2018)

9. The authority and conditions contained herein may be reviewed at any time.

NOTE: THESE CONDITIONS MUST BE DISPLAYED WITHIN THE VEHICLE AT ALL TIMES.

1) AOGPGP0125521 2) M.M GULUBE 6203105604080 3) 222 LEBOENG SECTION, TEMBISA, KEMPTON 5 PARK, 1632 5) 1 x 4 (Seating) 4) not available New OL Gazette Number:

6)

7.1.) Proposed List of Routes

7.1.1.) Metered taxi

7.1.1.1. Area of Operation - From points within 222 LEBOENG SECTION, TEMBISA, KEMPTON PARK 1628 in Ekurhuleni Metro to points within the boundaries of South Africa - GPBRCMETGULUBE(GPGPBRCMETGUL0290714)From points within 222 LEBOENG SECTION, TEMBISA, KEMPTON PARK 1628 in Ekurhuleni Metro to points within the boundaries of South Africa

3) 5328 INDABANI STREET, LANGAVILLE, BRAKPAN, 1) AOGPGP0125523 2) MMAMOGALE MERRIAM MOGOFE 0 6303160511087 1540 4) not available New OL 5) 1 x 15 (Seating) Gazette Number: EKU - NMBT 33 (02 Sep 2018) 6) 7.1.) Proposed List of Routes 7.1.1.) Charter service 7.1.1.1. Johannesburg Other (Johannesburg South) (Origin), Johannesburg Other (Johannesburg South) (Destination) -GPBRCCHARTER(12059J12059J00204008)The conveyance : Charter type service. National Route code: Board route code: Destination: To points with a common destination within the boundaries of the Republic of South Africa and back to points within the province of Gauteng. Origin: From points situated within the Province of Gauteng. Description: Trips must be between points situated within the Province of Gauteng to points with a common destination within the boundaries of the Republic of South Africa and transporting the same group back to the starting points within the Province of Gauteng. Time Tables: Pre-arranged trips. 1) AOGPGP0125523 2) MMAMOGALE MERRIAM MOGOFE 3) 5328 INDABANI STREET, LANGAVILLE, BRAKPAN, 6303160511087 1540 4) not available New OL 5) 1 x 15 (Seating) 6) Gazette Number: EKU - NMBT 33 (02 Sep 2018) 7.1.) Proposed List of Routes 7.1.1.) Charter service 7.1.1.1. Johannesburg Other (Johannesburg South) (Origin), Johannesburg Other (Johannesburg South) (Destination) -GPBRCCHARTER(12059J12059J00204008)The conveyance : Charter type service.

within the province of Gauteng. Origin: From points situated within the Province of Description: Trips must be between points situate	within the boundaries of the Republic of South Africa and back to points f Gauteng. d within the Province of Gauteng to points with a common destination ica and transporting the same group back to the starting points within
1) AOGPGP0125525 2) PHILLEMON MOSWANA KOMAI 8 8710165876083	NE 3) BLOCK 20C, SETHOKGOA HOSTEL, TEMBISA, 1632
<ul><li>4) not available New OL</li><li>6)</li></ul>	5) 1 x 4 (Seating) Gazette Number: EKU - NMBT 33 (02 Sep 2018)
<ul><li>7.1.) Proposed List of Routes</li><li>7.1.1.) Metered taxi</li></ul>	
points within the boundaries of South Africa - GPE	C SETHOKGOA HOSTEL, TEMBISA, 1632 in Ekurhuleni Metro to 3RCMETKOMANEPM(GPGPBRCMETKOM0290777)From points within 1632 in Ekurhuleni Metro to points within the boundaries of South Africa
1) AOGPGP0125526 2) VESHAN PILLAY 871012515508 0	1 3) 19 JACANA STREEET, MARCRENZIE, BENONI, 1501
<ul><li>4) not available New OL</li><li>6)</li></ul>	5) 1 x 4 (Seating) Gazette Number: EKU - NMBT 33 (02 Sep 2018)
<ul><li>7.1.) Proposed List of Routes</li><li>7.1.1.) Metered taxi</li></ul>	
to points within the boundaries of South Africa - G	A STREET, BENONI, MACKENZIE PARK X1 1501 in Ekurhuleni Metro PBRCMETPILLAY(GPGPBRCMETPIL0290788)From points within 19 X1 1501 in Ekurhuleni Metro to points within the boundaries of South
1) AOGPGP0125528 2) APRIL SOLOMON NCONGWAN 4 6404075282085	E 3) 132 JANSEN CLOSE, SHARON PARK, SPRINGS, 1496
<ul><li>4) not available New OL</li><li>6)</li></ul>	5) 1 x 22 (Seating) Gazette Number: EKU - NMBT 33 (02 Sep 2018)
<ul><li>7.1.) Proposed List of Routes</li><li>7.1.1.) Charter service</li></ul>	
GPBRCCHARTER(12059J12059J00204008)The National Route code: Board route code:	
within the province of Gauteng. Origin: From points situated within the Province of Description: Trips must be between points situate	within the boundaries of the Republic of South Africa and back to points f Gauteng. d within the Province of Gauteng to points with a common destination ica and transporting the same group back to the starting points within
1) AOGPGP0125534 2) BLESSED SIRKING NIG SA 0 INVESTMENTS (PTY)LTD 2012/0952261/07	3) 39 POWER STR UNIT 107, AUBMAY C, GERMISTON, 1401
0 INVESTMENTS (PTY)LTD	,

## 7.1.1.) Metered taxi

7.1.1.1. Area of Operation - From points within 39 POWER STREET UNIT, 107 AUBMAY C,1401 in Ekurhuleni Metro to points within the boundaries of South Africa - GPBRCMETBLESSED(GPGPBRCMETBLE0290878)From points within 39 POWER STREET UNIT, 107 AUBMAY C,1401 in Ekurhuleni Metro to points within the boundaries of South Africa

1) AOGPGP012553	7 2) DJ KHUMALO 6304195552088	3) 462 MHLANGA	STR LANGAVILLE EXT2, TSAKANE,	
9	9 BRAKPAN, 1500			
<ol> <li>4) not available</li> <li>6)</li> </ol>	New OL	5) 1 x 15 (Seating) Gazette Number:	EKU - NMBT 33 (02 Sep 2018)	
7.1.) Proposed List of	of Routes			
7.1.1.) Charter serv				
within the p Origin: Fron	rovince of Gauteng. n points situated within the Province of Gaute	eng.	e Republic of South Africa and back to points	
within the b the Province	: Trips must be between points situated within oundaries of the Republic of South Africa and e of Gauteng. s: Pre-arranged trips.			
1) AOGPGP012554	6 2) EVIDENCE MULAUDZI 9302035684084	43) 2311 SUNFISH PARK, TEMBIS		
4) not available	New OL	5) 1 x 4 (Seating)	, 1002	
6)		Gazette Number:	EKU - NMBT 33 (02 Sep 2018)	
7.1.) Proposed List ( 7.1.1.) Metered taxi	of Routes			
,	eration - The conveyance: Metered taxi servio	æ.		
National Ro Board route	oute code:		accordance with the application made before	
the Gauten	g Provincial Regulatory Entity. ). operator is allowed to start the journey from	,		
Description				
Service con	ditions imposed by the Gauteng Provincial R			
Land Trans Road Traffic	rating license is subject to all relevant provision port Regulations of 2009, the Regulations of c Act 93 of 1996, Regulations in terms of the	Gauteng Public Trai	nsport Regulatory Entity of 2011, National	
<ol><li>A valid c</li></ol>	thorities where the operator operates. ertificate of fitness (COF) must be submitted year from the date of issue.	to the Gauteng Prov	vincial Regulatory Entity., on an annual basis,	
	nguishing mark issued with the operating lice	nce must be display	ed on the vehicle at all times in the manner	
4. The oper adapted, in	4. The operator is allowed to operate a public transport service by means of a motor vehicle which is designed, or lawfully adapted, in compliance with the National Road Traffic Act, (Act No. 93 of 1996), to carry fewer than 7 seated persons, including the driver, where that vehicle:			
(a) is availa (b) may sta	ble for hire by hailing, by telephone or otherwind for hire at a rank as defined above; and			
determining	bed with a sealed meter calibrated to the spe the fare payable.		n good working order, for the purpose of	
	taxis may leave their defined areas of operative same passengers to and from their destir trns empty.			
7. The vehic	cle must be marked in the prescribed manned cle that was approved for the operations shall		out the Gauteng Provincial Regulatory	
	d taxi may be operated at a fare not determir ourney begins.	ned by the meter if th	ne fare for the particular journey is agreed	
			76	

9. The authority and conditions contained herein may be reviewed at any time.

NOTE: THESÉ CONDITIONS MUST BE DISPLAYED WITHIN THE VEHICLE AT ALL TIMES.

- GPBRCMETKEMP(1205LY1205LY00251225)The conveyance: Metered taxi service.

National Route code: Board route code:

Destination: To any where in the Republic of South Africa. (This must be in accordance with the application made before the Gauteng Provincial Regulatory Entity.).

Origin: The operator is allowed to start the journey from number 68 Maple Street, Pomona-Kempton Park Description:

Time Tables: Not applicable

Service conditions imposed by the Gauteng Provincial Regulatory Entity:

1. This operating license is subject to all relevant provisions of the National Land Transport Act 05 of 2009, the National Land Transport Regulations of 2009, the Regulations of Gauteng Public Transport Regulatory Entity of 2011, National Road Traffic Act 93 of 1996, Regulations in terms of the National Road Traffic Act, 1996 and all the by-laws relevant to the local authorities where the operator operates.

2. A valid certificate of fitness (COF) must be submitted to the Gauteng Provincial Regulatory Entity., on an annual basis, that is, one year from the date of issue.

3. The distinguishing mark issued with the operating licence must be displayed on the vehicle at all times in the manner prescribed.

4. The operator is allowed to operate a public transport service by means of a motor vehicle which is designed, or lawfully adapted, in compliance with the National Road Traffic Act, (Act No. 93 of 1996), to carry fewer than 7 seated persons, including the driver, where that vehicle:

(a) is available for hire by hailing, by telephone or otherwise;

(b) may stand for hire at a rank as defined above; and

(c) is equipped with a sealed meter calibrated to the specific vehicle in use, in good working order, for the purpose of determining the fare payable.

5. Metered taxis may leave their defined areas of operation if:

They carry the same passengers to and from their destinations or if

the taxi returns empty.

6. The vehicle must be marked in the prescribed manner.

7. The vehicle that was approved for the operations shall not be altered without the Gauteng Provincial Regulatory Entity's approval.

8. A metered taxi may be operated at a fare not determined by the meter if the fare for the particular journey is agreed before the journey begins.

9. The authority and conditions contained herein may be reviewed at any time.

NOTE: THESE CONDITIONS MUST BE DISPLAYED WITHIN THE VEHICLE AT ALL TIMES.

1) AOGPGP0125547	7 2) FUNOKWAKHE MKHWANAZI	<ol> <li>3) 14 OUDORING STF</li></ol>	REET, MARAIS STEYN PARK,
5	8008225292080	KEMPTON PARK, 1	1609
<ol> <li>4) not available</li> <li>6)</li> </ol>	New OL	5) 1 x 4 (Seating) Gazette Number: EK	(U - NMBT 33 (02 Sep 2018)

7.1.) Proposed List of Routes

7.1.1.) Metered taxi

7.1.1.1. Area of Operation - The conveyance: Metered taxi service.

National Route code:

Board route code:

Destination: To any where in the Republic of South Africa. (This must be in accordance with the application made before the Gauteng Provincial Regulatory Entity. ).

Origin: The operator is allowed to start the journey from number 68 Maple Street, Pomona-Kempton Park

Description:

Time Tables: Not applicable

Service conditions imposed by the Gauteng Provincial Regulatory Entity:

1. This operating license is subject to all relevant provisions of the National Land Transport Act 05 of 2009, the National Land Transport Regulations of 2009, the Regulations of Gauteng Public Transport Regulatory Entity of 2011, National Road Traffic Act 93 of 1996, Regulations in terms of the National Road Traffic Act, 1996 and all the by-laws relevant to the local authorities where the operator operates.

2. A valid certificate of fitness (COF) must be submitted to the Gauteng Provincial Regulatory Entity., on an annual basis, that is, one year from the date of issue.

3. The distinguishing mark issued with the operating licence must be displayed on the vehicle at all times in the manner prescribed.

4. The operator is allowed to operate a public transport service by means of a motor vehicle which is designed, or lawfully adapted, in compliance with the National Road Traffic Act, (Act No. 93 of 1996), to carry fewer than 7 seated persons, including the driver, where that vehicle:

(a) is available for hire by hailing, by telephone or otherwise;

6

6)

(b) may stand for hire at a rank as defined above: and

(c) is equipped with a sealed meter calibrated to the specific vehicle in use, in good working order, for the purpose of determining the fare payable. 5. Metered taxis may leave their defined areas of operation if: They carry the same passengers to and from their destinations or if the taxi returns empty. 6. The vehicle must be marked in the prescribed manner. 7. The vehicle that was approved for the operations shall not be altered without the Gauteng Provincial Regulatory Entity's approval. 8. A metered taxi may be operated at a fare not determined by the meter if the fare for the particular journey is agreed before the journey begins. 9. The authority and conditions contained herein may be reviewed at any time. NOTE: THESE CONDITIONS MUST BE DISPLAYED WITHIN THE VEHICLE AT ALL TIMES. - GPBRCMETKEMP(1205LY1205LY00251225)The conveyance: Metered taxi service. National Route code: Board route code: Destination: To any where in the Republic of South Africa. (This must be in accordance with the application made before the Gauteng Provincial Regulatory Entity. ). Origin: The operator is allowed to start the journey from number 68 Maple Street, Pomona-Kempton Park Description: Time Tables: Not applicable Service conditions imposed by the Gauteng Provincial Regulatory Entity: 1. This operating license is subject to all relevant provisions of the National Land Transport Act 05 of 2009, the National Land Transport Regulations of 2009, the Regulations of Gauteng Public Transport Regulatory Entity of 2011, National Road Traffic Act 93 of 1996, Regulations in terms of the National Road Traffic Act, 1996 and all the by-laws relevant to the local authorities where the operator operates. 2. A valid certificate of fitness (COF) must be submitted to the Gauteng Provincial Regulatory Entity., on an annual basis, that is, one year from the date of issue. 3. The distinguishing mark issued with the operating licence must be displayed on the vehicle at all times in the manner prescribed. 4. The operator is allowed to operate a public transport service by means of a motor vehicle which is designed, or lawfully adapted, in compliance with the National Road Traffic Act, (Act No. 93 of 1996), to carry fewer than 7 seated persons, including the driver, where that vehicle: (a) is available for hire by hailing, by telephone or otherwise; (b) may stand for hire at a rank as defined above; and (c) is equipped with a sealed meter calibrated to the specific vehicle in use, in good working order, for the purpose of determining the fare payable. 5. Metered taxis may leave their defined areas of operation if: They carry the same passengers to and from their destinations or if the taxi returns empty. 6. The vehicle must be marked in the prescribed manner. 7. The vehicle that was approved for the operations shall not be altered without the Gauteng Provincial Regulatory Entity's approval. 8. A metered taxi may be operated at a fare not determined by the meter if the fare for the particular journey is agreed before the journey begins. 9. The authority and conditions contained herein may be reviewed at any time. NOTE: THESE CONDITIONS MUST BE DISPLAYED WITHIN THE VEHICLE AT ALL TIMES. 1) AOGPGP0125548 2) URBAN SAFE TRAVEL (PTY) LTD 3) 3 THEUNIS STREET, MALVERN EAST X7, 2016/197604/07 **BEDFORDVIEW**, 2008 4) not available New OL 5) 1 x 4 (Seating) Gazette Number: EKU - NMBT 33 (02 Sep 2018) 7.1.) Proposed List of Routes 7.1.1.) Metered taxi 7.1.1.1. Area of Operation - The conveyance: Metered taxi service. National Route code: Board route code: Destination: To any where in the Republic of South Africa. (This must be in accordance with the application made before the Gauteng Provincial Regulatory Entity. ). Origin: The operator is allowed to start the journey from number 68 Maple Street, Pomona-Kempton Park Description: Time Tables: Not applicable Service conditions imposed by the Gauteng Provincial Regulatory Entity: 1. This operating license is subject to all relevant provisions of the National Land Transport Act 05 of 2009, the National 78

Land Transport Regulations of 2009, the Regulations of Gauteng Public Transport Regulatory Entity of 2011, National Road Traffic Act 93 of 1996, Regulations in terms of the National Road Traffic Act, 1996 and all the by-laws relevant to the local authorities where the operator operates.

2. A valid certificate of fitness (COF) must be submitted to the Gauteng Provincial Regulatory Entity., on an annual basis, that is, one year from the date of issue.

3. The distinguishing mark issued with the operating licence must be displayed on the vehicle at all times in the manner prescribed.

4. The operator is allowed to operate a public transport service by means of a motor vehicle which is designed, or lawfully adapted, in compliance with the National Road Traffic Act, (Act No. 93 of 1996), to carry fewer than 7 seated persons, including the driver, where that vehicle:

(a) is available for hire by hailing, by telephone or otherwise;

(b) may stand for hire at a rank as defined above; and

(c) is equipped with a sealed meter calibrated to the specific vehicle in use, in good working order, for the purpose of determining the fare payable.

5. Metered taxis may leave their defined areas of operation if:

They carry the same passengers to and from their destinations or if

the taxi returns empty.

6. The vehicle must be marked in the prescribed manner.

7. The vehicle that was approved for the operations shall not be altered without the Gauteng Provincial Regulatory Entity's approval.

8. A metered taxi may be operated at a fare not determined by the meter if the fare for the particular journey is agreed before the journey begins.

9. The authority and conditions contained herein may be reviewed at any time.

NOTE: THESE CONDITIONS MUST BE DISPLAYED WITHIN THE VEHICLE AT ALL TIMES.

- GPBRCMETKEMP(1205LY1205LY00251225)The conveyance: Metered taxi service.

National Route code:

Board route code:

Destination: To any where in the Republic of South Africa. (This must be in accordance with the application made before the Gauteng Provincial Regulatory Entity. ).

Origin: The operator is allowed to start the journey from number 68 Maple Street, Pomona-Kempton Park

Description:

Time Tables: Not applicable

Service conditions imposed by the Gauteng Provincial Regulatory Entity:

1. This operating license is subject to all relevant provisions of the National Land Transport Act 05 of 2009, the National Land Transport Regulations of 2009, the Regulations of Gauteng Public Transport Regulatory Entity of 2011, National Road Traffic Act 93 of 1996, Regulations in terms of the National Road Traffic Act, 1996 and all the by-laws relevant to the local authorities where the operator operates.

2. A valid certificate of fitness (COF) must be submitted to the Gauteng Provincial Regulatory Entity., on an annual basis, that is, one year from the date of issue.

3. The distinguishing mark issued with the operating licence must be displayed on the vehicle at all times in the manner prescribed.

4. The operator is allowed to operate a public transport service by means of a motor vehicle which is designed, or lawfully adapted, in compliance with the National Road Traffic Act, (Act No. 93 of 1996), to carry fewer than 7 seated persons, including the driver, where that vehicle:

(a) is available for hire by hailing, by telephone or otherwise;

(b) may stand for hire at a rank as defined above; and

(c) is equipped with a sealed meter calibrated to the specific vehicle in use, in good working order, for the purpose of determining the fare payable.

5. Metered taxis may leave their defined areas of operation if:

They carry the same passengers to and from their destinations or if

the taxi returns empty.

6. The vehicle must be marked in the prescribed manner.

7. The vehicle that was approved for the operations shall not be altered without the Gauteng Provincial Regulatory Entity's approval.

8. A metered taxi may be operated at a fare not determined by the meter if the fare for the particular journey is agreed before the journey begins.

9. The authority and conditions contained herein may be reviewed at any time.

NOTE: THESE CONDITIONS MUST BE DISPLAYED WITHIN THE VEHICLE AT ALL TIMES.

## **JOHANNESBURG**

Address to which representations must be submitted: The Secretary, Local Road Transportation Board, Private Bag X12, Johannesburg, 2000, and the respective applicant.

Adres waarheen vertoë gerig moet word: Die Sekretaris, Plaaslike Padvervoerraad, Privaat Sak X12, Johannesburg, 2000, en die betrokke applikant.

Full particulars in respect of each application are open to inspection at the Local Road Transportation Board's office.

Volle besonderhede ten opsigte van elke aansoek lê ter insae by die Plaaslike Padvervoerraad se kantoor.

3) THE VINEYARD 67, 2 HARRIS STREET EDEN GLEN

Gazette Number: EKU - NMBT 33 (02 Sep 2018)

X27, EDENVALE, 1609

5) 1 x 4 (Seating)

# EKU - NMBT 33 PART 2

1) AOGPGP0125487 2) ALPRIC TOURS (PTY) LTD

- 2 2015/414116/07
- 4) not available New OL
- 6)
- 7.1.) Proposed List of Routes

## 7.1.1.) Metered taxi

7.1.1.1. Area of Operation - The conveyance: Metered taxi service.

National Route code: Board route code:

Destination: To any where in the Republic of South Africa. (This must be in accordance with the application made before the Gauteng Provincial Regulatory Entity. ).

Origin: The operator is allowed to start the journey from number 68 Maple Street, Pomona-Kempton Park Description:

Time Tables: Not applicable

Service conditions imposed by the Gauteng Provincial Regulatory Entity:

1. This operating license is subject to all relevant provisions of the National Land Transport Act 05 of 2009, the National Land Transport Regulations of 2009, the Regulations of Gauteng Public Transport Regulatory Entity of 2011, National Road Traffic Act 93 of 1996, Regulations in terms of the National Road Traffic Act, 1996 and all the by-laws relevant to the local authorities where the operator operates.

2. A valid certificate of fitness (COF) must be submitted to the Gauteng Provincial Regulatory Entity., on an annual basis, that is, one year from the date of issue.

3. The distinguishing mark issued with the operating licence must be displayed on the vehicle at all times in the manner prescribed.

4. The operator is allowed to operate a public transport service by means of a motor vehicle which is designed, or lawfully adapted, in compliance with the National Road Traffic Act, (Act No. 93 of 1996), to carry fewer than 7 seated persons, including the driver, where that vehicle:

(a) is available for hire by hailing, by telephone or otherwise;

(b) may stand for hire at a rank as defined above; and

(c) is equipped with a sealed meter calibrated to the specific vehicle in use, in good working order, for the purpose of determining the fare payable.

5. Metered taxis may leave their defined areas of operation if:

They carry the same passengers to and from their destinations or if

the taxi returns empty.

6. The vehicle must be marked in the prescribed manner.

7. The vehicle that was approved for the operations shall not be altered without the Gauteng Provincial Regulatory Entity's approval.

8. A metered taxi may be operated at a fare not determined by the meter if the fare for the particular journey is agreed before the journey begins.

9. The authority and conditions contained herein may be reviewed at any time.

NOTE: THESE CONDITIONS MUST BE DISPLAYED WITHIN THE VEHICLE AT ALL TIMES.

- GPBRCMETKEMP(1205LY1205LY00251225)The conveyance: Metered taxi service.

National Route code:

Board route code:

Destination: To any where in the Republic of South Africa. (This must be in accordance with the application made before the Gauteng Provincial Regulatory Entity. ).

Origin: The operator is allowed to start the journey from number 68 Maple Street, Pomona-Kempton Park

Description:

Time Tables: Not applicable

Service conditions imposed by the Gauteng Provincial Regulatory Entity:

1. This operating license is subject to all relevant provisions of the National Land Transport Act 05 of 2009, the National Land Transport Regulations of 2009, the Regulations of Gauteng Public Transport Regulatory Entity of 2011, National Road Traffic Act 93 of 1996, Regulations in terms of the National Road Traffic Act, 1996 and all the by-laws relevant to the local authorities where the operator operates.

2. A valid certificate of fitness (COF) must be submitted to the Gauteng Provincial Regulatory Entity., on an annual basis, that is, one year from the date of issue.

3. The distinguishing mark issued with the operating licence must be displayed on the vehicle at all times in the manner prescribed.

4. The operator is allowed to operate a public transport service by means of a motor vehicle which is designed, or lawfully adapted, in compliance with the National Road Traffic Act, (Act No. 93 of 1996), to carry fewer than 7 seated persons, including the driver, where that vehicle:

(a) is available for hire by hailing, by telephone or otherwise;

(b) may stand for hire at a rank as defined above; and

(c) is equipped with a sealed meter calibrated to the specific vehicle in use, in good working order, for the purpose of determining the fare payable.

5. Metered taxis may leave their defined areas of operation if:

They carry the same passengers to and from their destinations or if

the taxi returns empty.

6. The vehicle must be marked in the prescribed manner.

7. The vehicle that was approved for the operations shall not be altered without the Gauteng Provincial Regulatory

Entity's approval.

8. A metered taxi may be operated at a fare not determined by the meter if the fare for the particular journey is agreed before the journey begins.

9. The authority and conditions contained herein may be reviewed at any time.

NOTE: THESÉ CONDITIONS MUST BE DISPLAYED WITHIN THE VEHICLE AT ALL TIMES.

1) AOGPGP0125489 2) JASON MICHAEL JOFFE 9209285109086 38 LIMARIE GOODMAN ROAD, BEYERSPARK, 9 BOKSBURG, 1450 4) not available New OL 5) 1 x 4 (Seating)

6)

7.1.) Proposed List of Routes

7.1.1.) Metered taxi

7.1.1.1. Area of Operation - The conveyance: Metered taxi service.

National Route code:

Board route code:

Destination: To any where in the Republic of South Africa. (This must be in accordance with the application made before the Gauteng Provincial Regulatory Entity. ).

Gazette Number: EKU - NMBT 33 (02 Sep 2018)

Origin: The operator is allowed to start the journey from number 68 Maple Street, Pomona-Kempton Park

Description: Time Tables: Not applicable

Time Tables. Not applicable

Service conditions imposed by the Gauteng Provincial Regulatory Entity:

1. This operating license is subject to all relevant provisions of the National Land Transport Act 05 of 2009, the National Land Transport Regulations of 2009, the Regulations of Gauteng Public Transport Regulatory Entity of 2011, National Road Traffic Act 93 of 1996, Regulations in terms of the National Road Traffic Act, 1996 and all the by-laws relevant to the local authorities where the operator operates.

2. A valid certificate of fitness (COF) must be submitted to the Gauteng Provincial Regulatory Entity., on an annual basis, that is, one year from the date of issue.

3. The distinguishing mark issued with the operating licence must be displayed on the vehicle at all times in the manner prescribed.

4. The operator is allowed to operate a public transport service by means of a motor vehicle which is designed, or lawfully adapted, in compliance with the National Road Traffic Act, (Act No. 93 of 1996), to carry fewer than 7 seated persons, including the driver, where that vehicle:

(a) is available for hire by hailing, by telephone or otherwise;

(b) may stand for hire at a rank as defined above; and

(c) is equipped with a sealed meter calibrated to the specific vehicle in use, in good working order, for the purpose of determining the fare payable.

5. Metered taxis may leave their defined areas of operation if:

They carry the same passengers to and from their destinations or if

the taxi returns empty.

6. The vehicle must be marked in the prescribed manner.

7. The vehicle that was approved for the operations shall not be altered without the Gauteng Provincial Regulatory Entity's approval.

8. A metered taxi may be operated at a fare not determined by the meter if the fare for the particular journey is agreed before the journey begins.

9. The authority and conditions contained herein may be reviewed at any time.

NOTE: THESE CONDITIONS MUST BE DISPLAYED WITHIN THE VEHICLE AT ALL TIMES.

- GPBRCMETKEMP(1205LY1205LY00251225)The conveyance: Metered taxi service.

National Route code:

Board route code:

Destination: To any where in the Republic of South Africa. (This must be in accordance with the application made before the Gauteng Provincial Regulatory Entity. ).

Origin: The operator is allowed to start the journey from number 68 Maple Street, Pomona-Kempton Park Description:

Time Tables: Not applicable

Service conditions imposed by the Gauteng Provincial Regulatory Entity:

1. This operating license is subject to all relevant provisions of the National Land Transport Act 05 of 2009, the National Land Transport Regulations of 2009, the Regulations of Gauteng Public Transport Regulatory Entity of 2011, National Road Traffic Act 93 of 1996, Regulations in terms of the National Road Traffic Act, 1996 and all the by-laws relevant to the local authorities where the operator operates.

2. A valid certificate of fitness (COF) must be submitted to the Gauteng Provincial Regulatory Entity., on an annual basis, that is, one year from the date of issue.

3. The distinguishing mark issued with the operating licence must be displayed on the vehicle at all times in the manner

prescribed.

<sup>4</sup>. The operator is allowed to operate a public transport service by means of a motor vehicle which is designed, or lawfully adapted, in compliance with the National Road Traffic Act, (Act No. 93 of 1996), to carry fewer than 7 seated persons, including the driver, where that vehicle:

(a) is available for hire by hailing, by telephone or otherwise;

(b) may stand for hire at a rank as defined above; and

(c) is equipped with a sealed meter calibrated to the specific vehicle in use, in good working order, for the purpose of determining the fare payable.

5. Metered taxis may leave their defined areas of operation if:

They carry the same passengers to and from their destinations or if

the taxi returns empty.

6. The vehicle must be marked in the prescribed manner.

7. The vehicle that was approved for the operations shall not be altered without the Gauteng Provincial Regulatory Entity's approval.

8. A metered taxi may be operated at a fare not determined by the meter if the fare for the particular journey is agreed before the journey begins.

9. The authority and conditions contained herein may be reviewed at any time.

NOTE: THESE CONDITIONS MUST BE DISPLAYED WITHIN THE VEHICLE AT ALL TIMES.

### PORT ELIZABETH

Address to which representations must be submitted: The Secretary, Local Road Transportation Board, Private Bag X6010, Port Elizabeth, 6056, and the respective applicant.

Adres waarheen vertoë gerig moet word: Die Sekretaris, Plaaslike Padvervoerraad, Privaat Sak X6010, Port Elizabeth, 6056, en die betrokke applikant.

Full particulars in respect of each application are open to inspection at the Local Road Transportation Board's office.

Volle besonderhede ten opsigte van elke aansoek lê ter insae by die Plaaslike Padvervoerraad se kantoor.

No. 41911 923

#### GGECWD006(PE6) 1) AOECWDLB1492 2) NDOVHISENI HUMPHREY MUNGOMEN) P.O BOX 3072, DZANANI, 0955 6107215149086 63 4) not available New OL 5) 1 x 4 (Seating) 6) Gazette Number: PE6 (21 Sep 2018) 7.1.) Proposed List of Routes 7.1.1.) Metered taxi 7.1.1.1. Area of Operation - FROM POINTS SITUATED WITHIN THE NELSON MANDELA METROPOLITAN AREA OF PORT ELIZABETH TO POINTS SITUATED WITHIN THE PROVINCE OF THE EASTERN CAPE AND RETURN. -ECBRCWDMCAB002(ECECBRCWDMCAB0128722)FROM POINTS SITUATED WITHIN THE NELSON MANDELA METROPOLITAN AREA OF PORT ELIZABETH TO POINTS SITUATED WITHIN THE PROVINCE OF THE EASTERN CAPE AND RETURN. 1) AOECWDLB1492 2) RONALDO OELOFSE 8908295103085 3) 80 AMBERBO STREET, DESPATCH, 6229 65 4) not available New OL 5) 1 x 4 (Seating) Gazette Number: PE6 (21 Sep 2018) 6) 7.1.) Proposed List of Routes 7.1.1.) Metered taxi 7.1.1.1. Area of Operation - FROM POINTS SITUATED WITHIN THE NELSON MANDELA METROPOLITAN AREA OF PORT ELIZABETH TO POINTS SITUATED WITHIN THE PROVINCE OF THE EASTERN CAPE AND RETURN. -ECBRCWDMCAB002(ECECBRCWDMCAB0128722)FROM POINTS SITUATED WITHIN THE NELSON MANDELA METROPOLITAN AREA OF PORT ELIZABETH TO POINTS SITUATED WITHIN THE PROVINCE OF THE EASTERN CAPE AND RETURN. 1) AOECWDLB1492 2) PULENG FLORINA MOSEME 3) 1 HERITAGE HILL, PIERRE STREET SOUTH END, 8803200799087 PORT ELIZABETH, 6001 70 4) not available 5) 1 x 4 (Seating) New OL PE6 (21 Sep 2018) 6) Gazette Number: 7.1.) Proposed List of Routes 7.1.1.) Metered taxi 7.1.1.1. Area of Operation - FROM POINTS SITUATED WITHIN THE NELSON MANDELA METROPOLITAN AREA OF PORT ELIZABETH TO POINTS SITUATED WITHIN THE PROVINCE OF THE EASTERN CAPE AND RETURN. -ECBRCWDMCAB002(ECECBRCWDMCAB0128722)FROM POINTS SITUATED WITHIN THE NELSON MANDELA METROPOLITAN AREA OF PORT ELIZABETH TO POINTS SITUATED WITHIN THE PROVINCE OF THE EASTERN CAPE AND RETURN. 1) AOECWDLB1492 2) DIANNE FIONA WHITTING 3) 147 WHYTELEAF DRIVE, ALGOA PARK, PORT 7012180164087 ELIZABETH, 6001 77 4) not available New OL 5) 1 x 4 (Seating) Gazette Number: PE6 (21 Sep 2018) 6) 7.1.) Proposed List of Routes 7.1.1.) Metered taxi 7.1.1.1. Area of Operation - FROM POINTS SITUATED WITHIN THE NELSON MANDELA METROPOLITAN AREA OF PORT ELIZABETH TO POINTS SITUATED WITHIN THE PROVINCE OF THE EASTERN CAPE AND RETURN. -ECBRCWDMCAB002(ECECBRCWDMCAB0128722)FROM POINTS SITUATED WITHIN THE NELSON MANDELA METROPOLITAN AREA OF PORT ELIZABETH TO POINTS SITUATED WITHIN THE PROVINCE OF THE EASTERN CAPE AND RETURN. 1) AOECWDLB1492 2) DIANNE FIONA WHITTING 3) 147 WHYTELEAF DRIVE, ALGOA PARK, PORT 7012180164087 ELIZABETH, 6001 78 4) not available New OL 5) 1 x 4 (Seating) Gazette Number: PE6 (21 Sep 2018) 6) 7.1.) Proposed List of Routes 1

### 7.1.1.) Metered taxi

- 7.1.1.1. Area of Operation FROM POINTS SITUATED WITHIN THE NELSON MANDELA METROPOLITAN AREA OF PORT ELIZABETH TO POINTS SITUATED WITHIN THE PROVINCE OF THE EASTERN CAPE AND RETURN. -ECBRCWDMCAB002(ECECBRCWDMCAB0128722)FROM POINTS SITUATED WITHIN THE NELSON MANDELA METROPOLITAN AREA OF PORT ELIZABETH TO POINTS SITUATED WITHIN THE PROVINCE OF THE EASTERN CAPE AND RETURN.
- 1) AOECWDLB1492 2) PJA JORDAAN 6607225041082 79
- 4) not available New OL

- 3) 78 Berg Street, West View, Somerset East, 5850 NORWICH LONG DISTANCE TAXI ASSOCIATION
  5) 1 x 15 (Seating)
- 6) NORWICH LONG DISTANCE TAXI ASSOCIATION PO BOX Gazette Number: PE6 (21 Sep 2018) 22078, MAIN STREET, PORT ELIZABETH, 6001

- 7.1.1.) Minibus taxi-type service
- 7.1.1.1. Somerset East (Origin), Somerset East (Destination) ecbrcwd292(3100JI3100JI00045707)From taxi rank in Francis str into Worcester str into Charles str into old Suurberg rd into Coetzee dr into Perserverance str into Grace Cresc into Gemsbok str into Flamingo str into Porcupine str into Mossie str into Inyala str into Falcon str into Bossery str into Perserverance str into Coetzee str into Hope str into Bird dr into Carnation str into Petunia dr an return via the same route.
- 7.1.1.2. Somerset East (Origin), Somerset East (Destination) ecbrcwd293(3100JI3100JI00045708)From taxi rank in Francis str into Berg str into Jonas str into Kalelaway into Paulsmith into Berg str into Primrose into Protea cresc into Belgraviaway into Primrose str into Belgravia rd and return via the same route.
- 7.1.1.3. Somerset East (Origin), Somerset East (Destination) ecbrcwd296(3100JI3100JI00045711)From taxi rank in Francis str into First Ave, old location into Koffie str into Eight Ave, old location into into Glen Avon into Siyanxoba str into Nompumelelo into Hlungulu str into Zebra str and return via the same route.
- 7.1.1.4. Somerset East (Origin), Somerset East (Destination) ecbrcwd297(3100JI3100JI00045712)From taxi rank in Francis str into Worcester str into Charles str into Glen Avon rd into First Ave , New Brighton into Mjadu str into Takayi str into Mkuli str into Grootboom str into Queen str into Indwe str into Gugulethu str and return via the same route.
- 7.1.1.5. Somerset East (Origin), Port Elizabeth (Destination) ecbrcwd298(3100JI3100NP10045713)From taxi rank in Francis str into Worcester str onto R63 via Cookhouse station (pick up & drop off) onto N10 via Golden Valley bus shelter (pick up & drop off) via Middleton (pick up & drop off) via Alicedale taxi rank on the corner of Main rd and Ontspanning str (drop off & pick up) via Paterson bus shelters (pick up & drop off) via N2 into Colchester str into Colchester garage (pick up & drop off) onto Settlers Freeway to Norwich taxi rank, Strand str, Port Elizabeth (pick up & drop off) and return via the same route.
- 7.1.1.6. Somerset East (Origin), Cape Town CBD (City of Cape Town) (Destination) ecbrcwd299(3100JI4209SS10045714)From taxi rank in Francis str into Worcester str onto R63 via Cookhouse station (pick up & drop off) onto N10 via Golden Valley bus shelter (pick up & drop off) via Alicedale taxi rank on the corner of Main rd and Ontspanning str (drop off & pick up) via Paterson bus shelters (pick up & drop off) via N2 into Colchester str into Colchester garage (pick up & drop off) onto Settlers Freeway to Norwich taxi rank, Strand str, Port Elizabeth (pick up & drop off) proceed Elizabeth back onto the N2 via Humansdorp taxi rank (drop off & pick up) via New Horizons taxi rank, Plettenberg Bay (drop off & pick up) via Knysna taxi rank in Nelson str (drop off & pick up) via St. Marks Square taxi rank, George (drop off & pick up) via Mossel Bay taxi rank in Bill Jeffrey Dr (drop off & pick up) proceed to Belhar taxi rank on the corner of Alabama & Hanover Str, Cape Town (drop off & pick up) and return via the same route
- 7.1.1.7. Somerset East (Origin), Oudtshoorn (Destination) ecbrcwd300(3100JI4100GA10045715)From taxi rank in Francis str into Worcester str onto R62 via Pearston taxi rank (drop off & pick up) onto R75 via taxi rank on corner of Narsing & Snowdrop Str, Graaff-Reinet (pick up & drop off) onto N9 via Jones str taxi rank, Aberdeen (pick up & drop off) via Dam str taxi rank, Willowmore (drop off & pick up) proceed to Oudtshoorn taxi rank (drop off & pick up) and return via the same route.
- 7.1.1.8. Somerset East (Origin), Cape Town CBD (City of Cape Town) (Destination) ecbrcwd301(3100JI4209SS10045716)From taxi rank in Francis str into Worcester str onto R62 via Pearston taxi rank (drop off & pick up) onto R75 via taxi rank on corner of Narsing & Snowdrop Str, Graaff-Reinet (pick up & drop off) onto N9 via Jones str taxi rank, Aberdeen (pick up & drop off) onto R61 via Beaufort West via Leeugamka via Laingsburg via Touwsrivier via De Doorns via Worcester via Paarl proceed to Belhar taxi rank on the corner of Alabama & Hanover Str, Cape Town (pick up & drop off) and return via the same route.
- 7.1.1.9. Somerset East (Origin), Middelburg EC (Destination) ecbrcwd302(3100JI3100DM10045717)From taxi rank in Francis str into Worcester str onto R63 via Cookhouse station (pick up & drop off) via Beeren str taxi rank, Cradock (drop off & pick up) to Middelburg taxi rank (drop off & pick up) and return via the same route.

<sup>7.1.)</sup> Proposed List of Routes

- 7.1.1.1 Somerset East (Origin), East London (Destination) ecbrcwd303(3100JI31004U10045718)From taxi rank in Francis str into Worcester str onto R63 via Cookhouse station (pick up & drop off) onto N10 via Bedford taxi rank (pick up & drop off) via Fort Beaufort taxi rank (pick up & drop off) via Alice taxi rank (pick up & drop off) via Forum taxi rank, Lookey Str, King William's Town (pick up & drop off) to East London city taxi rank (drop off & pick up) and return via the same route.
- 7.1.1.1 Somerset East (Origin), Upington (Destination) ecbrcwd304(3100JI9100LS10045719)From taxi rank in Francis str into Worcester str onto R63 via Cookhouse station (pick up & drop off) via Beeren Str taxi rank, Cradock (pick up & drop off) via Middelburg station (pick up & drop off) onto the N10 via De Aar station (pick up & drop off) via Britstown via Prieska to Good Hope taxi rank, Upington (pick up & drop off) and return via the same route.

<ol> <li>AOECWDLB1492</li> <li>84</li> <li>4) not available</li> </ol>	2) DEVON DEON CERFONTEIN 9103275205089 New OL	<ul> <li>3) 9 TOTIUS DRIV ELIZABETH, 60</li> <li>5) 1 x 4 (Seating)</li> </ul>	/E, OVERBAAKENS, PORT )20
6)		Gazette Number:	PE6 (21 Sep 2018)
7.1.) Proposed List of 7.1.1.) Metered taxi			
ELIZABETH ECBRCWD	1 TO POINTS SITUATED WITHIN THE PR MCAB002(ECECBRCWDMCAB0128722)F LITAN AREA OF PORT ELIZABETH TO P(	OVINCE OF THE EA	
1) AOECWDLB1492 86	2) SIYASANGA TAPI 8711125473086	3) 36 Msimpofu st	reet, KwaNobuhle, Uitenhage, 6242
<ol> <li>4) not available</li> <li>6)</li> </ol>	New OL	5) 1 x 4 (Seating) Gazette Number:	PE6 (21 Sep 2018)
7.1.) Proposed List of 7.1.1.) Metered taxi			
ELIZABETH ECBRCWD	I TO POINTS SITUATED WITHIN THE PR MCAB002(ECECBRCWDMCAB0128722)F LITAN AREA OF PORT ELIZABETH TO PO	OVINCE OF THE EA	
1) AOECWDLB1492 89	2) LWAZI KNOWLEDGE NONGOGO 7510175743088	3) BOX 12921, CE	ENTRAL, PORT ELIZABETH, 6006
<ol> <li>4) not available</li> <li>6)</li> </ol>	New OL	5) 1 x 4 (Seating) Gazette Number:	PE6 (21 Sep 2018)
7.1.) Proposed List of 7.1.1.) Metered taxi			
ELIZABETH ECBRCWD	I TO POINTS SITUATED WITHIN THE PR MCAB002(ECECBRCWDMCAB0128722)F LITAN AREA OF PORT ELIZABETH TO PO	OVINCE OF THE EA	
1) AOECWDLB1492 91	2 2) NTUTHUKO BRIAN DLAMINI 9506045166086	3) 28 3RD Avenue	e, Algoa Park, PORT ELIZABETH, 6005
<ul><li>4) not available</li><li>6)</li></ul>	New OL	5) 1 x 4 (Seating) Gazette Number:	PE6 (21 Sep 2018)
7.1.) Proposed List of 7.1.1.) Metered taxi			
,		N THE NELSON MAI	NDELA METROPOLITAN AREA OF PORT 3

ELIZABETH TO POINTS SITUATED WITHIN THE PROVINCE OF THE EASTERN CAPE AND RETURN. -ECBRCWDMCAB002(ECECBRCWDMCAB0128722)FROM POINTS SITUATED WITHIN THE NELSON MANDELA METROPOLITAN AREA OF PORT ELIZABETH TO POINTS SITUATED WITHIN THE PROVINCE OF THE EASTERN CAPE AND RETURN.

1) AOECWDLB1492 2) N.E. Magaqa 7110075514083 93	<ol> <li>NO7 NZOTOYI DRIVE, KUYGA GREENBUSHES, PORT ELIZABETH, 6390 Western Suburbs Taxi Association</li> </ol>
4) not available New OL	5) 1 x 15 (Seating)
<ol> <li>Western Suburbs Taxi Association Highfield Road Kempstone Motors, Port Elizabeth , Port Elizabeth , 6001</li> </ol>	Gazette Number: PE6 (21 Sep 2018)

7.1.) Proposed List of Routes

7.1.1.) Minibus taxi-type service

7.1.1.1. Greenbushes (Nelson Mandela Rural) (Origin), Korsten (Nelson Mandela Rural) (Destination) ecbrcwd001(3209U33200CY00045270)From Kuyga taxi rank, Greenbushes into Old Cape Rd onto Freeway (N2), into Disa Ave into Burt Dr into Kempston Rd into Durban Rd, into Cottrell Str into taxi rank on the corner of Cottrell Str and Highfield Rd, Korsten and return via the same route.

- 7.1.1.2. Korsten (Nelson Mandela Rural) (Origin), Korsten (Nelson Mandela Rural) (Destination) ecbrcwd002(3200CY3200CY00045271)From taxi rank on the corner of Cottrell Str and Highfield Rd, Korsten into Cottrell Str into Durban Rd into Kempston Rd into Burt Dr into Disa Ave into Warbler Str (or from taxi rank into Highfield Rd into Ablett Str into Standford Rd onto N2 in Warbler Str – no pick up) to Westering area and return via Boshoff Str onto the Freeway (N2) into Disa Ave into Burt Drive into Kempston Rd into Durban Rd into Cottrell Str into the taxi rank on the corner of Cottrell Str and Highfield Road, Korsten.
- 7.1.1.3. COTTERELL (Korsten) (Origin), Draaifontein (Nelson Mandela Rural) (Destination) ecbrcwd003(332I363209U800045272)From taxi rank on the corner of Cottrell Str and Highfield Rd, Korsten into Cottrell Str into Durban Rd into Kempston Rd into Burt Dr into Disa Ave onto Freeway (N2), (or from taxi rank into Highfield Rd into Ablett Str into Standford Rd onto N2 Freeway – no pick up) left at turn-off to Kragga Kamma Rd, via Sunridge Park, Lorraine, Theescombe, Richmond, Lakeside, Colleen Glen to Seaview and Draaifontein area and return via the same route or

Return via Colleen Glen, Lakeside, Richmond, Theescombe, Lorraine, Sunridge Park into Kragga Kamma Rd onto Old Cape Road via Newton Park, Greenacres, down Langenhoven Dr into Kempston Rd into Durban Rd into Cottrell Str into taxi rank on the corner of Cottrell Str and Highfield Rd, Korsten.

- 7.1.1.4. COTTERELL (Korsten) (Origin), THORNHILL (Mount Croix) (Destination) ecbrcwd006(33217O3329YE00045275)From taxi rank on the corner of Cottrell Str and Highfield Rd, Korsten into Cottrell Str into Durban Rd into Kempston Rd into Burt Dr into Disa Ave onto Freeway (N2) into Old Cape Rd, (or from taxi rank into Highfield Rd into Ablett Str into Standford Rd onto N2 Freeway into Old Cape Rd no pick up) via Linton Grange, Kabega Park, Rowallan Park to Kuyga taxi rank, Greenbushes proceed to St. Albans, to Witteklip(Woodridge School) proceed to Thornhill station (pick up & drop off) and return via the same route.
- 7.1.1.5. COTTERELL (Korsten) (Origin), Kabega Park (Nelson Mandela Rural) (Destination) ecbrcwd004(332I7O3200E000045273)From taxi rank on the corner of Cottrell Str and Highfield Rd, Korsten into Cottrell Str into Durban Rd into Kempston Rd into Burt Dr into Disa Ave onto Freeway (N2), (or from taxi rank into Highfield Rd into Ablett Str into Standford Rd onto N2 Freeway – no pick up) into second turn-off into Samantha Rd into Frikkie Kotze Dr into Walker Dr (Sherwood area) into Devon Rd into Caledon Str into Headingley Rd into Penridge Rd into Delt Str into Avondale Rd, Kabega Park into Northumberland Ave into Old Cape Rd onto Freeway (N2) into Disa Ave into Burt Drive into Kempston Rd into Durban Rd into Cottrell Str into taxi rank on the corner of Cottrell Str and Highfield Road, Korsten.
- 7.1.1.6. COTTERELL (Korsten) (Origin), Lorraine (Nelson Mandela Rural) (Destination) ecbrcwd005(332I7O3200E100045274)From taxi rank on the corner of Cottrell Str and Highfield Rd into Cottrell Str into Durban Rd into Kempston Rd into Burt Dr into Disa Ave onto Freeway (N2), (or from taxi rank into Highfield Rd into Ablett Str into Standford Rd onto N2 Freeway – no pick up), left turn-off to Kragga Kamma turn at robot in Circular dr into Van Eck Str into Luneville Rd into Kragga Kamma Rd onto Freeway (N2), into Disa Ave into Burt Dr into Kempston Rd into Durban Rd to taxi rank at the corner of Cottrell Str and Highfield rd, Korsten or

Return from Luneville Rd into Van Eck Str into Pine Ave into William Moffett Expressway to Old Cape Rd into Langenhoven Dr into Kempston Rd into Gately Rd into Cottrell Str into taxi rank at the corner of Cottrell Str and Highfield Rd, Korsten.

1) AOECWDLB1492 2) N.E. Magaqa 7110075514083 94 3) NO7 NZOTOYI DRIVE, KUYGA GREENBUSHES, PORT ELIZABETH, 6390 Western Suburbs Taxi

4) not available New OL

 Western Suburbs Taxi Association Highfield Road Kempstone Motors, Port Elizabeth , Port Elizabeth , 6001 Association 5) 1 x 15 (Seating) Gazette Number: PE6 (21 Sep 2018)

- 7.1.) Proposed List of Routes
- 7.1.1.) Minibus taxi-type service
- 7.1.1.1. COTTERELL (Korsten) (Origin), Lorraine (Nelson Mandela Rural) (Destination) ecbrcwd005(332I7O3200E100045274)From taxi rank on the corner of Cottrell Str and Highfield Rd into Cottrell Str into Durban Rd into Kempston Rd into Burt Dr into Disa Ave onto Freeway (N2), (or from taxi rank into Highfield Rd into Ablett Str into Standford Rd onto N2 Freeway – no pick up), left turn-off to Kragga Kamma turn at robot in Circular dr into Van Eck Str into Luneville Rd into Kragga Kamma Rd onto Freeway (N2), into Disa Ave into Burt Dr into Kempston Rd into

Durban Rd to taxi rank at the corner of Cottrell Str and Highfield rd, Korsten or

Return from Luneville Rd into Van Eck Str into Pine Ave into William Moffett Expressway to Old Cape Rd into Langenhoven Dr into Kempston Rd into Gately Rd into Cottrell Str into taxi rank at the corner of Cottrell Str and Highfield Rd, Korsten.

- 7.1.1.2. COTTERELL (Korsten) (Origin), THORNHILL (Mount Croix) (Destination) ecbrcwd006(33217O3329YE00045275)From taxi rank on the corner of Cottrell Str and Highfield Rd, Korsten into Cottrell Str into Durban Rd into Kempston Rd into Burt Dr into Disa Ave onto Freeway (N2) into Old Cape Rd, (or from taxi rank into Highfield Rd into Ablett Str into Standford Rd onto N2 Freeway into Old Cape Rd no pick up) via Linton Grange, Kabega Park, Rowallan Park to Kuyga taxi rank, Greenbushes proceed to St. Albans, to Witteklip(Woodridge School) proceed to Thornhill station (pick up & drop off) and return via the same route.
- 7.1.1.3. COTTERELL (Korsten) (Origin), Draaifontein (Nelson Mandela Rural) (Destination) ecbrcwd003(332I363209U800045272)From taxi rank on the corner of Cottrell Str and Highfield Rd, Korsten into Cottrell Str into Durban Rd into Kempston Rd into Burt Dr into Disa Ave onto Freeway (N2), (or from taxi rank into Highfield Rd into Ablett Str into Standford Rd onto N2 Freeway – no pick up) left at turn-off to Kragga Kamma Rd, via Sunridge Park, Lorraine, Theescombe, Richmond, Lakeside, Colleen Glen to Seaview and Draaifontein area and return via the same route or

Return via Colleen Glen, Lakeside, Richmond, Theescombe, Lorraine, Sunridge Park into Kragga Kamma Rd onto Old Cape Road via Newton Park, Greenacres, down Langenhoven Dr into Kempston Rd into Durban Rd into Cottrell Str into taxi rank on the corner of Cottrell Str and Highfield Rd, Korsten.

7.1.1.4. COTTERELL (Korsten) (Origin), Kabega Park (Nelson Mandela Rural) (Destination) ecbrcwd004(332I7O3200E000045273)From taxi rank on the corner of Cottrell Str and Highfield Rd, Korsten into Cottrell Str into Durban Rd into Kempston Rd into Burt Dr into Disa Ave onto Freeway (N2), (or from taxi rank into Highfield Rd into Ablett Str into Standford Rd onto N2 Freeway – no pick up) into second turn-off into Samantha Rd into Frikkie Kotze Dr into Walker Dr (Sherwood area) into Devon Rd into Caledon Str into Headingley Rd into Penridge Rd into Delt Str into Avondale Rd, Kabega Park into Northumberland Ave into Old Cape Rd onto Freeway (N2) into Disa Ave into Burt Drive into Kempston Rd into Durban Rd into Cottrell Str into taxi rank on the corner of Cottrell Str and Highfield Road, Korsten.

7.1.1.5. Greenbushes (Nelson Mandela Rural) (Origin), Korsten (Nelson Mandela Rural) (Destination) ecbrcwd001(3209U33200CY00045270)From Kuyga taxi rank, Greenbushes into Old Cape Rd onto Freeway (N2), into Disa Ave into Burt Dr into Kempston Rd into Durban Rd, into Cottrell Str into taxi rank on the corner of Cottrell Str and Highfield Rd, Korsten and return via the same route.

7.1.1.6. Korsten (Nelson Mandela Rural) (Origin), Korsten (Nelson Mandela Rural) (Destination) ecbrcwd002(3200CY3200CY00045271)From taxi rank on the corner of Cottrell Str and Highfield Rd, Korsten into Cottrell Str into Durban Rd into Kempston Rd into Burt Dr into Disa Ave into Warbler Str (or from taxi rank into Highfield Rd into Ablett Str into Standford Rd onto N2 in Warbler Str – no pick up) to Westering area and return via Boshoff Str onto the Freeway (N2) into Disa Ave into Burt Drive into Kempston Rd into Durban Rd into Cottrell Str into the taxi rank on the corner of Cottrell Str and Highfield Road, Korsten.

1) AOECWDLB1493	3 2) NAUSHAD ADAM 7705095257082	3) 30 Amery Creso	cent, Summerstrand,	Port Elizabeth
02		6001		
<ol><li>not available</li></ol>	New OL	5) 1 x 4 (Seating)		
6)		Gazette Number:	PE6 (21 Sep 2018)	)

7.1.) Proposed List of Routes

7.1.1.) Metered taxi

7.1.1.1. Area of Operation - FROM POINTS SITUATED WITHIN THE NELSON MANDELA METROPOLITAN AREA OF PORT ELIZABETH TO POINTS SITUATED WITHIN THE PROVINCE OF THE EASTERN CAPE AND RETURN. -ECBRCWDMCAB002(ECECBRCWDMCAB0128722)FROM POINTS SITUATED WITHIN THE NELSON MANDELA

.....

METROPOLITAN AREA OF PORT ELIZABETH TO POINTS SITUATED WITHIN THE PROVINCE OF THE EASTERN CAPE AND RETURN.

1) AOE 08	CWDLB1493	2) THOZAMA ELIZABETH GORA 6210140653089	3) 18 The factory, 6000	302 walmer Boulevard, Port Elizabeth,
4) not a 6)	vailable	New OL	5) 1 x 4 (Seating) Gazette Number:	PE6 (21 Sep 2018)
,	oposed List o Metered taxi	f Routes		
7.1.1.1.	ELIZABETH		VINCE OF THE EA	STERN CAPE AND RETURN
1) AOE 09	CWDLB1493	2) N I Noveve 4605050638081		Road, KwaNobuhle, Uitenhage, 6230 District Taxi Association
<ol> <li>4) not a</li> <li>6) Uiter</li> </ol>		New OL trict Taxi Association PO Box 1330, nage , 6230	5) 1 x 15 (Seating)	
,	oposed List o Minibus taxi-t			
7.1.1.1.	into Durban	Drigin), Uitenhage (Destination) - ecbrcwd3 Str into Magennis Str into MelBrookes Ave yana Str into Mondile Rd, join Ponana Tini F	cross the bridge into	Matanzima Rd into Ponana Tini Rd into Zinto
	Matanzima I	Durban Str Taxi Rank into Durban Str into Ma Rd into Ponana Tini Rd into Mondile rd into rence Vinqi Rd into Ponana Tini Rd and retu	Pilani Ntsiko Rd into	Ngeyakhe Str into 1st Ave into Pilani Ntsiko
	Matanzima I	urban Str Taxi Rank into Durban Str into Ma Rd into Ponana Tini Rd into Mbengo Rd into e same route.		
		ourban Str Taxi Rank into Durban Str into Ma Rd into Ponana Tini Rd into Mondile str into		Brooks Ave cross the bridge into la Str into Ponana Tini Rd and return via the
		oa Str into Nyanda Str into Nxarane Str cros	s Pityana Str into Po	nana Tini Rd and return to Durban Str Taxi
7.1.1.2.	Durban Str i Potao Str inf Str into Siwa	nto Magennis Rd into MelBrooks Rd into Ma	atanzima Rd into Ka Ilungulu into Hintsa Str into Relu Str join	into Phalo Str into Matanzima Rd into Nkulu
	Mabandla R the end of T	Durban Str Taxi Rank into Durban Str into Ma d into Bantom Str cross Bucwa Str then cro yok's ville, then into Helen Joseph into Phile labandla Square and return via the same ro	ess Nkohli Str then c mon Kona into Fund	ross Zolile Nogcazi Str down into Bantom to
7.1.1.3.	Uitenhage ir rank, Kirkwo	Drigin), Kirkwood (Destination) - ecbrcwd37 ito lower Drostdy join Caledon into Church S iod (pick up & drop off) and return via the sa ely via Addo taxi rank.	Str then Graaff-Reine	
7.1.1.4.	Uitenhage ir	Origin), Port Elizabeth (Destination) - ecbrcv ito Durban Str into Algoa Rd via Despatch jo van Mbeki ave into Holland Str into Strand S	oin R75 then into Uit	enhage Road via Kwamagxaki and Kwadwesi
7.1.1.5.	Uitenhage (	Drigin), Njoli Square (Nelson Mandela Rural	) (Destination) - ecb	rcwd379(3100L93209UO00045817)From
				6

Durban Str Taxi Rank, Uitenhage into Durban Str into Algoa Rd via Despatch, join R75 into Ralo then into Koyana then into Njoli Square taxi rank and return via Daku Rd, Struandale Rd, Koyana Str and join R75 back to Durban Str Taxi Rank, Uitenhage.

- 7.1.1.6. Uitenhage (Origin), Uitenhage (Destination) ecbrcwd380(3100L93100L900045818)From Durban Str Taxi rank into Durban Str into Gibon Str into Kamesh Rd then turn into 24th Ave into Maduna Rd into 20th Ave, Tambo Village, then join 24th Ave and return via the same route.
- 7.1.1.7. Uitenhage (Origin), Despatch (Destination) ecbrcwd381(3100L931004700045819)From Durban Str taxi rank proceed into Algoa Rd pass Goodyear and Volkswagen factories pass the bridge and turn into Botha Rd into Main Rd, Despatch proceed across the robot into Azalia Park and turn back into Main Rd, Despatch proceed until turn into Handel Str into Berg Str into Bergsig Str proceed to Daleview pass Resevoir Hills proceed and turn into Lorrie Rd pass Kayamnandi Cemetary into Thobil Busakwe Str down to 4-way stop proceed into Fort Calata Str proceed pass Nomathamsanqa School into Nonthinga Str proceed to J Moroko Str join Busakwe Str into Chief Albert Luthuli Rd into Voortrekker Str into Botha Str proceed into Durban Str to Durban str taxi rank, Uitenhage.
- 7.1.1.8. Uitenhage (Origin), Uitenhage (Destination) ecbrcwd382(3100L93100L900045820)From Durban Str taxi rank into Caledon Str proceed into Market Str into Birds Str into John Str (pick up and drop off) proceed into Cuyler Str cross bridge to join Rocklands Rd (pick up and drop off) to Rocklands turn into Wide Horizon Rd and to all farms surroundings or proceed straight to Rocklands garage (pick up & drop off), proceed via Thornhill and all surroundings farms and via Fairview (pick up and drop off) proceed to St. Albans (pick up & drop off) and return via the same route.
- 7.1.1.9. Uitenhage (Origin), Umtata (Destination) ecbrcwd383(3100L93100LI10045821)From Durban Str Taxi Rank, Uitenhage into Durban Str into Drostdy Rd into Caledon Str to Riebeeck Hoogte into Daniel Pienaar Rd into Addo Rd into Coega Rd join the N2 via Beaufort str taxi rank, Grahamstown (pick up & drop off) via Peddie (pick up & drop off) via Walker str taxi rank, King William's Town (pick up & drop off) via Main str, Bisho (pick up & drop off) via Butterworth via Main str, Komga (pick up & drop off) via Main str, Idutywa (pick up & drop off) straight into Mandela Dr into the taxi rank at York Rd, Umtata (pick up & drop off)and return via the same route.
- 7.1.1.1 Uitenhage (Origin), Graaff-Reinet (Destination) ecbrcwd384(3100L931006B10045822)From Durban Str Taxi Rank, Uitenhage into Durban Str into Market Str into Caledon Str into Church Str join Graaff-Reinet Rd onto the R75 via Bricks Field str, Jansenville (pick up & drop off) to Goedhals Square, Graaff-Reinet (pick up & drop off) and return via the same route.
- 1) AOECWDLB1493 2) CONRAD ANGELO DAMONS 3) 223 Kamesh Road, Rosedale, Uitenhage, 6229 7111185165089 16 4) not available New OL 5) 1 x 6 (Seating) 6) Gazette Number: PE6 (21 Sep 2018) 7.1.) Proposed List of Routes 7.1.1.) Charter service 7.1.1.1. Nelson Mandela Metropolitan area (Origin), Nelson Mandela Metropolitan area (Destination) -ECBRCWDCHART001(3100P03100P000128167)FROM POINTS SITUATED WITHIN THE NELSON MANDELA METROPOLITAN AREA OF PORT ELIZABETH TO POINTS SITUATED WITHIN THE REPUBLIC OF SOUTH AFRICA AND RETURN. 1) AOECWDLB1493 2) CONRAD ANGELO DAMONS 3) 223 Kamesh Road, Rosedale, Uitenhage, 6229 17 7111185165089 4) not available New OL 5) 1 x 4 (Seating) Gazette Number: PE6 (21 Sep 2018) 6) 7.1.) Proposed List of Routes 7.1.1.) Metered taxi 7.1.1.1. Area of Operation - FROM POINTS SITUATED WITHIN THE NELSON MANDELA METROPOLITAN AREA OF PORT ELIZABETH TO POINTS SITUATED WITHIN THE PROVINCE OF THE EASTERN CAPE AND RETURN. -ECBRCWDMCAB002(ECECBRCWDMCAB0128722)FROM POINTS SITUATED WITHIN THE NELSON MANDELA METROPOLITAN AREA OF PORT ELIZABETH TO POINTS SITUATED WITHIN THE PROVINCE OF THE EASTERN CAPE AND RETURN. 1) AOECWDLB1493 2) EMMANUEL HAPPY-BOY SHEZI 3) 4 AVALON CRESCENT, PIER STREET, SUIDEINDE, 20 6812155377080 PORT ELIZABETH, 6001 5) 1 x 4 (Seating) 4) not available New OI 7

Gazette Number: PE6 (21 Sep 2018)

6)

7.1.) Proposed List of Routes7.1.1.) Metered taxi

7.1.1.1. Area of Operation - FROM POINTS SITUATED WITHIN THE NELSON MANDELA METROPOLITAN AREA OF PORT ELIZABETH TO POINTS SITUATED WITHIN THE PROVINCE OF THE EASTERN CAPE AND RETURN. -ECBRCWDMCAB002(ECECBRCWDMCAB0128722)FROM POINTS SITUATED WITHIN THE NELSON MANDELA METROPOLITAN AREA OF PORT ELIZABETH TO POINTS SITUATED WITHIN THE PROVINCE OF THE EASTERN CAPE AND RETURN.

1) AOECWDLB1493 21	2) LOYISO FIYANI 8111225694089	<ol> <li>3) 18 PROSPECT 6070</li> </ol>	ROAD, WALMER, PORT ELIZABETH,
<ol> <li>4) not available</li> <li>6)</li> </ol>	New OL	5) 1 x 6 (Seating) Gazette Number:	PE6 (21 Sep 2018)

7.1.) Proposed List of Routes

7.1.1.) Metered taxi

7.1.1.1. Area of Operation - FROM POINTS SITUATED WITHIN THE NELSON MANDELA METROPOLITAN AREA OF PORT ELIZABETH TO POINTS SITUATED WITHIN THE PROVINCE OF THE EASTERN CAPE AND RETURN. -ECBRCWDMCAB002(ECECBRCWDMCAB0128722)FROM POINTS SITUATED WITHIN THE NELSON MANDELA METROPOLITAN AREA OF PORT ELIZABETH TO POINTS SITUATED WITHIN THE PROVINCE OF THE EASTERN CAPE AND RETURN.

1) AOECWDLB1493 2) DUMA KHULWANA 7706115845088	· · · · · · · · · · · · · · · · · · ·
23	HUMANSDORP, 6300 Humansdorp Taxi Association
4) not available New OL	5) 1 x 6 (Seating)
6) Humansdorp Taxi Association P.O Box 1359, Humansdorp	Gazette Number: PE6 (21 Sep 2018)
Humansdorp, 6300	

7.1.) Proposed List of Routes

7.1.1.) Minibus taxi-type service

- 7.1.1.1. Humansdorp (Origin), Kruisfontein (Humansdorp) (Destination) ecbrcwd099(31008832001300045462)From Humansdorp taxi rank, Voortrekker rd, into Booysen str, into Jacob str, Arcadia, into Felix str shelters, Kruisfontein (pick up & drop off along the route) and return via the same route.
- 7.1.1.2. Humansdorp (Origin), St Francis Bay (Destination) ecbrcwd100(3100883100JP00045463)From Humansdorp taxi rank, Voortrekker rd, into main rd, via the Kwanomzamo township (pick up & drop off Main road) proceed to China Camp taxi rank, St Francis Bay (pick up & drop off) and return via the same route.
- 7.1.1.3. Humansdorp (Origin), Jeffrey's Bay (Destination) ecbrcwd101(31008831008Y00045464)From Humansdorp taxi rank, Voortrekker rd onto the R102 proceed to the Friendly Grocer taxi rank, Jeffreys Bay (pick up & drop off) and return via the same route.
- 7.1.1.4. Humansdorp (Origin), Patensie (Destination) ecbrcwd102(3100883100GK00045465)From Humansdorp taxi rank, Voortrekker rd onto the R331 via the Hankey taxi rank in Main road (pick up & drop off) and proceed on the R331 to Patensie taxi rank, Ramaposa Location (pick up & drop off) and return via the same route.
- 7.1.1.5. Humansdorp (Origin), Kareedouw (Destination) ecbrcwd103(31008831009810045466)From Humansdorp taxi rank, Voortrekker rd onto the R102, turn onto the R62 proceed to the Uitkyk taxi rank, Kareedouw (pick up and drop off) and return via the same route.
- 7.1.1.6. Humansdorp (Origin), Griffin Street Taxi Rank (Port Elizabeth) (Destination) ecbrcwd104(310088320AG910045467)From Humansdorp taxi rank, Voortrekker rd onto the R102 via Jeffreys Bay, Friendly Grocer (pick up & drop off) then onto the N2 Freeway to Port Elizabeth onto Stanford rd, with stops at Cleary Park taxi rank (pick up & drop off), Livingstone Hospital (pick up & drop off), Mercantile Hospital (pick up & drop off) to Griffen Str taxi rank (pick up & drop off) and return via the same route.
- 7.1.1.7. Humansdorp (Origin), Mdantsane (East London) (Destination) ecbrcwd105(3100883204IW10045468)From Humansdorp taxi rank, Voortrekker rd onto the N2 Freeway via Port Elizabeth, via Colchester, via Grahamstown, via Peddie, via King Williams Town to Highway taxi rank, Mdantsane East London (drop off & pick up) and return via the same route.

7.1.1.8. Humansdorp (Origin), Port Shepstone (Destination) - ecbrcwd113(3100882100HE10045476)From Humansdorp taxi rank onto the N2 via Port Elizabeth via Grahamstown via Bisho via Butterworth via Umtata via Mount Frere via Bizana to Sgodini taxi rank, Port Shepstone (pick up & drop off) and return via the same route.

1) AOE 24	CWDLB1493	3 2) THANDIKHAYA EXCELLENT MAGENGELELE 8211255715083	3) 8 Nicholas Bell	street, Walmer, Port Elizabeth, 6070
4) not a	available	New OL	5) 1 x 4 (Seating)	
6)			Gazette Number:	PE6 (21 Sep 2018)
,	roposed List Metered tax			
7.1.1.1.	ELIZABETI ECBRCWD METROPO	eration - FROM POINTS SITUATED WITHIN H TO POINTS SITUATED WITHIN THE PRO MCAB002(ECECBRCWDMCAB0128722)FI PLITAN AREA OF PORT ELIZABETH TO PC D RETURN.	OVINCE OF THE EA ROM POINTS SITU	STERN CAPE AND RETURN ATED WITHIN THE NELSON MANDELA
1) AOE 25	CWDLB1493	3 2) DUMA KHULWANA 7706115845088		RSE, KWANOMZAMO LOCATION, P, 6300 Humansdorp Taxi Association
	available	New OL	5) $1 \times 6$ (Seating)	
6) Hum		i Association P.O Box 1359, Humansdorp,	Gazette Number:	PE6 (21 Sep 2018)
	roposed List			
7.1.1.)	Minibus taxi	-type service		
7.1.1.1.		· · · · · · · · · · · · · · · · · · ·		08Y00045464)From Humansdorp taxi rank, eys Bay (pick up & drop off) and return via the
7.1.1.2.	Voortrekke Kwanomza	r rd, into main rd, via the		00JP00045463)From Humansdorp taxi rank, mp taxi rank, St Francis Bay (pick up & drop
7.1.1.3.	Humansdo	rp (Origin), Kruisfontein (Humansdorp) (Dest rp taxi rank, Voortrekker rd, into Booysen str Arcadia, into Felix str shelters, Kruisfontein (p	, into É	99(31008832001300045462)From
7.1.1.4.	onto the N2	rp (Origin), Port Shepstone (Destination) - ec 2 via Port Elizabeth via Grahamstown via Bis i rank, Port Shepstone (pick up & drop off) a	ho via Butterworth v	
7.1.1.5.	taxi rank, V off) via Tho Factory En Freeway via (drop off) vi	rp (Origin), Khayelitsha (Khayelitsha) (Destin 'oortrekker rd onto the R102 via Clarkson tax rrnham & Sundrift shelters ( pick up & drop o trance (pick up & drop off) via Witcher factor a the Toll Gate via Kwanokuthula taxi rank, ia Thembalethu taxi rank, George (drop off) cape Town (drop off) and return via the same	ki rank (pick up & dro ff) via Stormriver Po ry, Coldstream (pick Plettenberg Bay (dro via Kwanonqaba tax	st Office (pick up & drop off) via Boskor up & drop off) and then left onto the N2 op off) via Knysna taxi rank in Nelson street
7.1.1.6.	the R62 via shelter (pic	rp (Origin), Avontuur (Destination) - ecbrcwd I Kareedouw taxi rank (pick up & drop off) via k up & drop off) via Louterwater shelter (pick arlem, to Avontuur, Railway Station (pick up &	a Joubertina, Rivenia up & drop off) via M	lisgund, Kritzingers Garage (pick up & drop
7.1.1.7.	ecbrcwd10 Friendly Gr Park taxi ra	rp (Origin), Griffin Street Taxi Rank (Port Eliz 4(310088320AG910045467)From Humansd ocer (pick up & drop off) then onto the N2 Fr nk (pick up & drop off), Livingstone Hospital taxi rank (pick up & drop off) and return via th	orp taxi rank, Voortr eeway to Port Elizal (pick up & drop off),	ekker rd onto the R102 via Jeffreys Bay, beth onto Stanford rd, with stops at Cleary

7.1.1.8. Humansdorp (Origin), Patensie (Destination) - ecbrcwd102(3100883100GK00045465)From Humansdorp taxi rank, Voortrekker rd onto the R331 via the Hankey taxi rank in Main road (pick up & drop off) and proceed on the R331 to Patensie taxi rank, Ramaposa Location (pick up & drop off) and return via the same route.

- 1) AOECWDLB1493 2) DUMA KHULWANA 7706115845088 27
- 4) not available New OL

7.1.) Proposed List of Routes 7.1.1.) Minibus taxi-type service

6) Humansdorp Taxi Association P.O Box 1359, Humansdorp, Gazette Number: PE6 (21 Sep 2018)

3) 17 GOLF COURSE, KWANOMZAMO LOCATION. HUMANSDORP, 6300 Humansdorp Taxi Association 5) 1 x 6 (Seating)

Humansdorp, 6300

- 7.1.1.1. Humansdorp (Origin), Baviaans Rural (Destination) ecbrcwd111(31008831000Y10045474)From Humansdorp taxi rank onto the R102 via Clarkson shelters (pick up & drop off) via Woodlands shelters (pick up & drop off) via Witelsbos Post Office (pick up & drop off) via Thornham - Sandrift (pick up & drop off) via Stormsriver Post Office (pick up & drop off) via Boskor Entrance (pick up & drop off) to Witcher Factory, Coldstream (pick up & drop off) and return via the same route.
- 7.1.1.2. Humansdorp (Origin), Mdantsane (East London) (Destination) ecbrcwd105(3100883204IW10045468)From Humansdorp taxi rank, Voortrekker rd onto the N2 Freeway via Port Elizabeth, via Colchester, via Grahamstown, via Peddie, via King Williams Town to Highway taxi rank, Mdantsane East London (drop off & pick up) and return via the same route
- 7.1.1.3. Humansdorp (Origin), Middelburg EC (Destination) ecbrcwd108(3100883100DM10045471)From Humansdorp taxi rank, Voortrekker rd onto the N2 Freeway then onto the R334 via Rocklands, via Durban road taxi rank, Uitenhage (pick up & drop off) via Enon taxi rank, Kirkwood (pick up & drop off) via Wolwefontein, via Kwazamukucinga taxi rank, Jansenville (pick up & drop off) via Mark Plein taxi rank, Graaff-Reinet (drop off only) to Kwanonzame taxi rank, Middelburg (pick up & drop off) and return via the same route.
- 7.1.1.4. Humansdorp (Origin), Khayelitsha (Khayelitsha) (Destination) ecbrcwd109(3100884200P910045472)From Humansdorp taxi rank, Voortrekker rd onto the R102 via Clarkson taxi rank (pick up & drop off) via Witelsbos shelters (pick up & drop off) via Thornham & Sundrift shelters (pick up & drop off) via Stormriver Post Office (pick up & drop off) via Boskor Factory Entrance (pick up & drop off) via Witcher factory, Coldstream (pick up & drop off) and then left onto the N2 Freeway via the Toll Gate via Kwanokuthula taxi rank, Plettenberg Bay (drop off) via Knysna taxi rank in Nelson street (drop off) via Thembalethu taxi rank, George (drop off) via Kwanongaba taxi rank, Mossel Bay (drop off) to Khayelitsha taxi rank, Cape Town (drop off) and return via the same route.
- 7.1.1.5. Humansdorp (Origin), Pietersburg (Destination) ecbrcwd112(3100885100H410045475)From Humansdorp taxi rank onto the N2 via Port Elizabeth via Grahamstown via Fort Beaufort onto N5 via Queenstown via Aliwal North (pick up & drop off) via Bloemfontein onto N1 via Kroonstad via. Pretoria (pick up & drop off) proceed to Moria taxi rank, Pietersburg (pick up & drop off) and return via the same route.
- 7.1.1.6. Humansdorp (Origin), Middelburg EC (Destination) ecbrcwd114(3100883100DM10045477)From Humansdorp taxi rank onto R102 onto R62 via Kareedouw via Misgund via Uniondale onto N9 via Aberdeen via Graaff-Reinet to Thembalethu taxi rank, Middleburg (pick up & drop off) and return via the same route.
- 7.1.1.7. Humansdorp (Origin), Kruisfontein (Humansdorp) (Destination) ecbrcwd099(31008832001300045462)From Humansdorp taxi rank, Voortrekker rd, into Booysen str, into Jacob str, Arcadia, into Felix str shelters, Kruisfontein (pick up & drop off along the route) and return via the same route.
- 7.1.1.8. Humansdorp (Origin), St Francis Bay (Destination) ecbrcwd100(3100883100JP00045463)From Humansdorp taxi rank, Voortrekker rd, into main rd, via the Kwanomzamo township (pick up & drop off Main road) proceed to China Camp taxi rank, St Francis Bay (pick up & drop off) and return via the same route.

1) AOECWDLB1493 2) BUSH GUEST HOUSE 201842309607 3) 8 MURRAY STREET, GRAAF-REINET, 6280 28

4) not available New OL 6)

5) 1 x 14 (Seating) Gazette Number: PE6 (21 Sep 2018)

7.1.) Proposed List of Routes

7.1.1.) Charter service

7.1.1.1. Graaff-Reinet (Origin), Graaff-Reinet (Destination) - ECBRCWDCHART039(31006B31006B00128386)FROM POINTS SITUATED WITHIN THE BEYERS NAUDE LOCAL MUNICIPAL AREA OF GRAAFF-REINET TO POINTS SITUATED WITHIN THE REPUBLIC OF SOUTH AFRICA AND RETURN.

1) AOECWDLB1493 2) MOHAMMED NASEEM AHMED

3) 7 PHLOX STREET, MALABAR, PORT ELIZABETH,

30 4) not a 6)	available	9201115269081 New OL	6020 5) 1 x 4 (Seating) Gazette Number:	PE6 (21 Sep 2018)
,	roposed List o Metered taxi	f Routes		
7.1.1.1.	ELIZABETH ECBRCWDI	ration - FROM POINTS SITUATED WITHIN TO POINTS SITUATED WITHIN THE PRC MCAB002(ECECBRCWDMCAB0128722)FF .ITAN AREA OF PORT ELIZABETH TO PO RETURN.	VINCE OF THE EAR ROM POINTS SITUA	STERN CAPE AND RETURN ATED WITHIN THE NELSON MANDELA
1) AOE 34	CWDLB1493	2) CARL-UWE HITZEROTH 92013050830	9001	REET, KORSTEN, PORT ELIZABETH,
4) not a 6)	available	New OL	5) 1 x 4 (Seating) Gazette Number:	PE6 (21 Sep 2018)
,	roposed List o Metered taxi	f Routes		
7.1.1.1.	ELIZABETH ECBRCWDI	ration - FROM POINTS SITUATED WITHIN TO POINTS SITUATED WITHIN THE PRC MCAB002(ECECBRCWDMCAB0128722)FF .ITAN AREA OF PORT ELIZABETH TO PO RETURN.	VINCE OF THE EAR ROM POINTS SITUA	STERN CAPE AND RETURN ATED WITHIN THE NELSON MANDELA
1) AOE 50	CWDLB1493	2) JUSTIN ARTHUR OORTMAN 8412065259086		JIS STREET, GELVANDALE, PORT 20 East Cape Long Distance Taxi
6) East		Transfer of OL istance Taxi Association 14 Yew Street, ıbeth, 6020	5) 1 x 13 (Seating)	PE6 (21 Sep 2018)
,	roposed List o Minibus taxi-t			
7.1.1.1.	ecbrcwd076 Langenhove into Sixth Av	lson Mandela Rural) (Origin), Walmer (Nelso (3200CY3200CH00045434)From taxi rank i en Dr into Norvic Lane into Haven Rd into Ri re into Cape Rd into William Moffet Express am Moffet Express Way into Main Road Wa	n Claire Str, Korsten ng Rd proceed into F Way into Allan Dr in	into Cottrell Str into Durban Rd into Pickering Str into Second Ave into Frank Str to Wheeler Dr into Mildon Rd into Channon
	into Overbaa into William Str, Korsten Alternative F	Return Route : From William Moffet Express	owards shopping col jenhoven Dr into Du Way into Cape Rd ii	Way into Circular Dr into A.G. Visser Lane mplex right at San Africa out at San Africa rban Rd into Cottrell Str into taxi rank, Claire nto Sixth Ave into Burt Dr into Langenhoven
7.1.1.2.	Korsten (Ne ecbrcwd080	an Rd into Cottrell Str into taxi rank, Claire S Ison Mandela Rural) (Origin), Greenacres (N (3200CY3209PF00045438)From taxi rank i n Dr into Ring Rd into Greenacres taxi rank	Velson Mandela Rura n Claire Str, Korsten	into Cottrell Str into Durban Rd into C.J.
7.1.1.3.	ecbrcwd081 Rd into Cottr into Gail Rd	(Nelson Mandela Rural) (Origin), Timothy V (3209PF320AGE00045439)From Greenact rell Str into Highfield Rd into Ablett Str into S into Helenvale terminus into Standford Rd to Soudien Rd into William Slabbert Dr, Bloem	es taxi rank into Ring Standford Rd into Au o Cleary Park taxi ra	ý Řd into C.J. Langenhoven Dr into Durban brey Str into Beetlestone Rd into Kobus Rd
7.1.1.4.	ecbrcwd082	(Nelson Mandela Rural) (Origin), North End (3209PF3200D400045440)From Greenacre eed into Theale Str back into Govan Mbeki	s taxi rank into Cape	e Rd into Albany Rd into Govan Mbeki Ave to
7.1.1.5.		lson Mandela Rural) (Origin), Greenacres (f (3209UM3209PF00045441)From Norwich ta		al) (Destination) - Str into Grace Str into Govan Mbeki Ave into

Whites Rd into Western Rd into Rink Str or around Park Dr and into Rink Str into Cape Rd or straight into Westbourne Rd into Buckingham Rd or from Cape Rd into Albany Rd and into Buckingham Rd into Mount Rd into Cape Rd into Conningham Rd into Norvic Lane and into Rochelle Rd into Pimlicko Str into Ring Rd into Greenacres Taxi Rank and return via the same route.

1) AOECW 60	VDLB1493	2) FAGON MARCHIN BURGINS 9609125131085	3) 6 SALEM ROAD 6025	), WESTERING, PORT ELIZABETH,
4) not avai	ilable	New OL	5) 1 x 4 (Seating)	
6)			Gazette Number:	PE6 (21 Sep 2018)
7.1.) Prop 7.1.1.) Me		f Routes		
,				
E E M	LIZABETH		OVINCE OF THE EAR ROM POINTS SITUA	STERN CAPE AND RETURN
1) AOECW 84	VDLB1493	2) LOYD RIAAN ROSSOUW 8010275212	20 <b>8</b> 3 16 Armeria, EX <sup>-</sup>	∇ 30 Bethelsdorp, Port Elizabeth, 6059
4) not avai	ilable	New OL	5) 1 x 15 (Seating)	
6)			Gazette Number:	PE6 (21 Sep 2018)
7.1.) Prop	osed List o	f Routes		
7.1.1.) Ch				
E	CBRCWD		M POINTS SITUATE	
		2) Leornard David Herman 440515512608	363) 21 Bulys Street	Ricemendal Port Elizabeth 6059 Algoa
85	VDLD1495		Taxi Associatior	· · · ·
<ol><li>not avai</li></ol>		New OL	5) 1 x 13 (Seating)	
	⁻axi Associa th, 6059	ation PO Box 82, Cleary Estate, Port	Gazette Number:	PE6 (21 Sep 2018)
7.1.) Prop	osed List o	f Routes		
7.1.1.) Mii	nibus taxi-t	ype service		
e		(Nelson Mandela Rural) (Origin), Greenacr (3209PK3209PF00045289)From Cleary Pa		Rural) (Destination) - dford rd into Kempston rd into Langenhoven
R	Ring rd into	taxi rank at Checkers at Greenacres and re	turn via the same rou	ute.
eo R	cbrcwd013 Rensburg st	(Nelson Mandela Rural) (Origin), Bloemend (3209PK32007P00045288)a) From Clea r into Soudien rd through William Slammert Slammert dr then into Lingelelie into Mputhe	ry Park taxi rank into over Lawrence Eras	Norman Middleton over Standford into mus dr into Kroonenberg str into Kayser str
b) Si	,	Cleary Park taxi rank into Norman Middleton ad across until in Timothy Valley and return		o Lawrence Erasmus dr into William
eo Bi Bi	cbrcwd011 ooysens P ooysens P		ary Park taxi rank into lammert dr proceed t Cresc into Coral rd to	
(		Cleary Park taxi rank into Norman Middletor ng Centre taxi rank and return via the same		nto Booysens Park drive until Booysens
7.1.1.4. C	leary Park	(Nelson Mandela Rural) (Origin), Bloemend	lal (Nelson Mandela	Rural) (Destination) -

ecbrcwd010(3209PK32007P00045284)a) From Cleary Park taxi rank into Norman Middleton into Standford rd proceed until Heathcote rd and into William Slammert and proceed to corner of William Slammert & Lawrence Erasmus dr and return via the same route.

b) From Cleary Park taxi rank into Norman Middleton across into Rensburg str into Soudien rd into William Slammert into Kroonenberg then into William Slammert and return via the same route.

7.1.1.5. Cleary Park (Nelson Mandela Rural) (Origin), STRAND(S/B) (PE-Central) (Destination) ecbrcwd008(3209PK332F7Y00045282)a) From Cleary Park taxi rank into University rd into Standford rd into Gail rd into Kobus rd into Beetlestone rd into Standford rd into Ablett str into Highfield rd into Cottrell str into Standford rd across into Harrower rd into Fettes rd left at Traffic circle to Hennens and into Govan Mbeki ave proceed until Russell rd and then into Strand str until rank and return via the same route.

b) From Cleary Park taxi rank into University rd into Standford rd proceed until Bridge turn left on N2 and proceed to town into Strand str until taxi rank and return via Govan Mbeki into Harrower rd across into Standford rd proceed into University rd into Cleary Park taxi rank.

1) AOECWDLB1493 86	2) SADIA BARDIEN 8803291005089	/	e, Hillside, PORT ELIZABETH, 6059 G DISTANCE TAXI ASSOCIATION
<ol><li>not available</li></ol>	New OL	5) 1 x 15 (Seating)	
	DISTANCE TAXI ASSOCIATION PO BOX EET, PORT ELIZABETH, 6001	Gazette Number:	PE6 (21 Sep 2018)

7.1.) Proposed List of Routes

7.1.1.) Minibus taxi-type service

- 7.1.1.1. Norwich (Nelson Mandela Rural) (Origin), Upington (Destination) ecbrcwd206(3209UM9100LS10045598)From Norwich Taxi Rank into Strand Str into Victoria Quay into Manchester Str, into Govan Mbeki Ave, to Uitenhage Rd into Despatch then via Constitution taxi rank, Uitenhage, via Springbok str, Jansenville (R75)(pick up & drop off), via taxi rank on corner of Narsing & Snowdrop Str, Graaff-Reinet (R63), via Middelburg station(N9) via De Aar station (N10), via Britstown (N10), via Prieska (N10), to Good Hope taxi rank, Upington (pick up & drop off) and return via the same route.
- 7.1.1.2. Norwich (Nelson Mandela Rural) (Origin), Cradock (Destination) ecbrcwd203(3209UM31003H10045594)From Norwich Taxi Rank into Strand Str into Victoria Quay into Manchester Str, into Govan Mbeki Ave onto N2 via Colchester, via Paterson rank (pick up & drop off), via Cookhouse Station (pick up & drop off) via Norwich Long Distance Taxi Rank, Francis Str, Somerset East (pick up & drop off) to Beeren Str taxi rank, Cradock (pick up & drop off) and return via the same route.
- 7.1.1.3. Norwich (Nelson Mandela Rural) (Origin), Cape Town CBD (City of Cape Town) (Destination) ecbrcwd200(3209UM4209SS10045590)From Norwich taxi rank into Strand Str into Victoria Quay, into Manchester Str, into Govan Mbeki Ave into Mount Rd, onto the N2 via Kareedouw (pick up & drop off) via Canvada Str bus shelters, Joubertina (pick up & drop off) via Krakeel via Louterwater (pick up & drop off) via Misgund (pick up & drop off) via Haarlem (pick up & drop off) via Avontuur (pick up & drop off) via Uniondale (R62) (pick up & drop off) via De Rust (R339) (pick up & drop off) via Dysselsdorp (N12) via Springbok Avenue Circle, Oudtshoorn (pick up & drop off) via Calitzdorp (R62) via Ladismith via Barrydale via Montagu via Ashton (N15) via Robertson via Worcester (N1) via Paarl to Belhar taxi rank on the corner of Alabama & Hanover Str, Cape Town (pick up & drop off) and return via the same route.
- 7.1.1.4. Norwich (Nelson Mandela Rural) (Origin), Cape Town CBD (City of Cape Town) (Destination) ecbrcwd199(3209UM4209SS10045588)From Norwich Taxi Rank into Strand Str into Victoria Quay, into Manchester Str, into Govan Mbeki Ave into Mount Rd onto the N2, via Humansdorp Taxi Rank (drop off & pick up) via the New Horizons taxi rank, Plettenberg Bay (drop off & pick up) via Knysna Taxi Rank in Nelson Street (drop off & pick up) via Norwich Taxi Rank, St. Marks Square, George (pick up & drop off) via Mossel Bay Taxi rank in Bill Jeffrey Dr (pick up & drop off) to Belhar taxi rank on the corner of Alabama & Hanover Str, Cape Town (pick up & drop off) and return via the same route.
- 7.1.1.5. Norwich (Nelson Mandela Rural) (Origin), Greenacres (Nelson Mandela Rural) (Destination) ecbrcwd197(3209UM3209PF00045585)From Norwich rank along Strand Str into Baakens str into Whites str into Rink str into Cape rd into Hospitaal str into Buckingham str into Mount rd into Cape rd into Greyville str into Rink str to Greenacres taxi rank and return via the same route.
- 7.1.1.6. Norwich (Nelson Mandela Rural) (Origin), Seaview (Seaview) (Destination) ecbrcwd195(3209UM32001J00045583)From Norwich rank along Strand Str into M9 into Walmer Boulevard into Fifth Ave, into Villiers Rd into Sixth Ave into Main Rd (Walmer) into 17th Ave into Harold Str (Charlo) into Walter Rd into Buffelsfontein Rd (Mount Pleasant) into Seaview Rd into Old Seaview Road Bus shelters and return via the same route.
- 7.1.1.7. Norwich (Nelson Mandela Rural) (Origin), Uitenhage (Destination) ecbrcwd194(3209UM3100L900045581)From Norwich rank along Strand Street into Russell Rd, into Govan Mbeki Ave, Along Commercial Rd, into Uitenhage Rd, into Dyke Rd, into Old Uitenhage Rd, into Constitution rank, Uitenhage and return via the same route.

- 7.1.1.8. Norwich (Nelson Mandela Rural) (Origin), Forest Hill (Nelson Mandela Rural) (Destination) ecbrcwd193(3209UM3200CR00045580)From Norwich rank along Strand Street into Walmer Boulevard into Mitchell Str, along Forest Hill Drive until end at bus shelters and return via the same route.
- 7.1.1.9. Norwich (Nelson Mandela Rural) (Origin), UPE (Urban) (Nelson Mandela Rural) (Destination) ecbrcwd192(3209UM3209UN00045579)From Norwich rank along Strand Str into Humewood Dr right on 2nd Avenue, into College Campus into 3rd Avenue, into Erasmus Dr into Admirelity Dr into University Dr turn into rank at UPE and return via the same route.
- 1) AOECWDLB1493 2) SADIA BARDIEN 8803291005089 87
- 3) 154 -3rd Avenue, Hillside, PORT ELIZABETH, 6059 NORWICH LONG DISTANCE TAXI ASSOCIATION

4) not available New OL

- 5) 1 x 15 (Seating)
- 6) NORWICH LONG DISTANCE TAXI ASSOCIATION PO BOX Gazette Number: PE6 (21 Sep 2018) 22078, MAIN STREET, PORT ELIZABETH, 6001

- 7.1.1.) Minibus taxi-type service
- 7.1.1.1. Norwich (Nelson Mandela Rural) (Origin), Cradock (Destination) ecbrcwd203(3209UM31003H10045594)From Norwich Taxi Rank into Strand Str into Victoria Quay into Manchester Str, into Govan Mbeki Ave onto N2 via Colchester, via Paterson rank (pick up & drop off), via Cookhouse Station (pick up & drop off) via Norwich Long Distance Taxi Rank, Francis Str, Somerset East (pick up & drop off) to Beeren Str taxi rank, Cradock (pick up & drop off) and return via the same route.
- 7.1.1.2. Norwich (Nelson Mandela Rural) (Origin), Middelburg EC (Destination) ecbrcwd202(3209UM3100DM10045592)From Norwich Taxi Rank into Strand Str into Victoria Quay into Manchester Str, into Govan Mbeki Ave via Uitenhage Rd to Despatch, Constitution taxi rank, Uitenhage (pick up & drop off), Glenconnor (R75), via Springbok Str, Jansenville (pick up & drop off) via taxi rank on corner of Narsing & Snowdrop Str, Graaff-Reinet (pick up & drop off) onto N9 to Middelburg Station (pick up & drop off) and return via the same route.
- 7.1.1.3. Norwich (Nelson Mandela Rural) (Origin), Cape Town CBD (City of Cape Town) (Destination) ecbrcwd200(3209UM4209SS10045590)From Norwich taxi rank into Strand Str into Victoria Quay, into Manchester Str, into Govan Mbeki Ave into Mount Rd, onto the N2 via Kareedouw (pick up & drop off) via Canvada Str bus shelters, Joubertina (pick up & drop off) via Krakeel via Louterwater (pick up & drop off) via Misgund (pick up & drop off) via Haarlem (pick up & drop off) via Avontuur (pick up & drop off) via Uniondale (R62) (pick up & drop off) via De Rust (R339) (pick up & drop off) via Dysselsdorp (N12) via Springbok Avenue Circle, Oudtshoorn (pick up & drop off) via Calitzdorp (R62) via Ladismith via Barrydale via Montagu via Ashton (N15) via Robertson via Worcester (N1) via Paarl to Belhar taxi rank on the corner of Alabama & Hanover Str, Cape Town (pick up & drop off) and return via the same route.
- 7.1.1.4. Norwich (Nelson Mandela Rural) (Origin), Cape Town CBD (City of Cape Town) (Destination) ecbrcwd199(3209UM4209SS10045588)From Norwich Taxi Rank into Strand Str into Victoria Quay, into Manchester Str, into Govan Mbeki Ave into Mount Rd onto the N2, via Humansdorp Taxi Rank (drop off & pick up) via the New Horizons taxi rank, Plettenberg Bay (drop off & pick up) via Knysna Taxi Rank in Nelson Street (drop off & pick up) via Norwich Taxi Rank, St. Marks Square, George (pick up & drop off) via Mossel Bay Taxi rank in Bill Jeffrey Dr (pick up & drop off) to Belhar taxi rank on the corner of Alabama & Hanover Str, Cape Town (pick up & drop off) and return via the same route.
- 7.1.1.5. Norwich (Nelson Mandela Rural) (Origin), Walmer (Nelson Mandela Rural) (Destination) ecbrcwd198(3209UM3200CH00045586)From Norwich rank along Strand Str into Baakens str into Whites str into Rink str into Cape rd into William Moffet rd into Walmer main rd into 6th ave into De Villiers str into 5th ave into Hugh rd into Walmer rd onto M9 into Strand str to Norwich taxi rank.
- 7.1.1.6. Norwich (Nelson Mandela Rural) (Origin), Missionvale (Nelson Mandela Rural) (Destination) ecbrcwd196(3209UM32007W00045584)From Norwich rank along Strand Str into Russell Rd into Govan Mbeki Ave into Uitenhage Rd into Commercial Rd into Uitenhage Rd into Dyke Rd into Rottingdean Rd into St. Leonards Rd into Dyke Road into Old Bethelsdorp Rd into Old Uitenhage Rd (Missionvale) to bus shelters at Vista University and return via the same route.
- 7.1.1.7. Norwich (Nelson Mandela Rural) (Origin), Seaview (Seaview) (Destination) ecbrcwd195(3209UM32001J00045583)From Norwich rank along Strand Str into M9 into Walmer Boulevard into Fifth Ave, into Villiers Rd into Sixth Ave into Main Rd (Walmer) into 17th Ave into Harold Str (Charlo) into Walter Rd into Buffelsfontein Rd (Mount Pleasant) into Seaview Rd into Old Seaview Road Bus shelters and return via the same route.
- 7.1.1.8. Norwich (Nelson Mandela Rural) (Origin), Uitenhage (Destination) ecbrcwd194(3209UM3100L900045581)From Norwich rank along Strand Street into Russell Rd, into Govan Mbeki Ave, Along Commercial Rd, into Uitenhage Rd, into Dyke Rd, into Old Uitenhage Rd, into Constitution rank, Uitenhage and return via the same route.
- 7.1.1.9. Norwich (Nelson Mandela Rural) (Origin), Forest Hill (Nelson Mandela Rural) (Destination) -

<sup>7.1.)</sup> Proposed List of Routes

ecbrcwd193(3209UM3200CR00045580)From Norwich rank along Strand Street into Walmer Boulevard into Mitchell Str, along Forest Hill Drive until end at bus shelters and return via the same route.

1) AOECWDLB1493 88	3 2) DARZEN RANGASAMY 47102151140	833) P.O BOX 2129,	North End, Port Elizabeth, 6056	
<ol> <li>4) not available</li> <li>6)</li> </ol>	New OL	5) 1 x 60 (Seating) Gazette Number:		
7.1.) Proposed List 7.1.1.) Charter serv				
7.1.1.1. Nelson Mar ECBRCWD	ndela Metropolitan area (Origin), Nelson Mar DCHART001(3100P03100P000128167)FRO ILITAN AREA OF PORT ELIZABETH TO PC	M POINTS SITUATE	D WITHIN THE NELSON MANDELA	ICA
1) AOECWDLB1494 04	2) ANELE SOTOMELA 8806305661086	3) 3592 Tonjeni St	reet, Kwazakhele, Port Elizabeth, 6502	
<ol> <li>4) not available</li> <li>6)</li> </ol>	New OL	5) 1 x 4 (Seating) Gazette Number:	PE6 (21 Sep 2018)	
7.1.) Proposed List 7.1.1.) Metered tax				
ELIZABETI ECBRCWE	eration - FROM POINTS SITUATED WITHIN H TO POINTS SITUATED WITHIN THE PRO MCAB002(ECECBRCWDMCAB0128722)FI ILITAN AREA OF PORT ELIZABETH TO PC RETURN.	OVINCE OF THE EAS ROM POINTS SITUA	STERN CAPE AND RETURN .TED WITHIN THE NELSON MANDELA	l.
1) AOECWDLB1494 10	2) SICELO NGQOTSO 8010155722086	3) Flat 2 Mzame Si ELIZABETH, 60	treet, KWADWESI GARDENS, PORT	
<ul><li>4) not available</li><li>6)</li></ul>	New OL	5) 1 x 4 (Seating) Gazette Number:	PE6 (21 Sep 2018)	
7.1.) Proposed List 7.1.1.) Metered tax				
7.1.1.1. Area of Op ELIZABETI ECBRCWD	eration - FROM POINTS SITUATED WITHIN H TO POINTS SITUATED WITHIN THE PRO MCAB002(ECECBRCWDMCAB0128722)FI ILITAN AREA OF PORT ELIZABETH TO PO	OVINCE OF THE EAS ROM POINTS SITUA	STERN CAPE AND RETURN TED WITHIN THE NELSON MANDELA	١
1) AOECWDLB1494 11	2) ELROY WINSTON ESAU 6303205210		et, Bloemendale, Port Elizabeth, 6001 G DISTANCE TAXI ASSOCIATION	
<ol> <li>4) not available</li> <li>6) NORWICH LONG</li> </ol>	New OL G DISTANCE TAXI ASSOCIATION PO BOX REET, PORT ELIZABETH, 6001	5) 1 x 15 (Seating)		
7.1.) Proposed List 7.1.1.) Minibus taxi				
7.1.1.1. Norwich (N ecbrcwd19 Ave, into Vi	elson Mandela Rural) (Origin), Seaview (Sea 5(3209UM32001J00045583)From Norwich r illiers Rd into Sixth Ave into Main Rd (Walme ein Rd (Mount Pleasant) into Seaview Rd into	ank along Strand Str er) into 17th Ave into	into M9 into Walmer Boulevard into Fifth Harold Str (Charlo) into Walter Rd into	
Norwich rai	elson Mandela Rural) (Origin), Uitenhage (D nk along Strand Street into Russell Rd, into ( nto Old Uitenhage Rd, into Constitution rank,	Govan Mbeki Ave, Ale	ong Commercial Rd, into Uitenhage Rd,	into
			15	

- 7.1.1.3. Norwich (Nelson Mandela Rural) (Origin), Middelburg EC (Destination) ecbrcwd202(3209UM3100DM10045592)From Norwich Taxi Rank into Strand Str into Victoria Quay into Manchester Str, into Govan Mbeki Ave via Uitenhage Rd to Despatch, Constitution taxi rank, Uitenhage (pick up & drop off), Glenconnor (R75), via Springbok Str, Jansenville (pick up & drop off) via taxi rank on corner of Narsing & Snowdrop Str, Graaff-Reinet (pick up & drop off) onto N9 to Middelburg Station (pick up & drop off) and return via the same route.
- 7.1.1.4. Norwich (Nelson Mandela Rural) (Origin), Cape Town CBD (City of Cape Town) (Destination) ecbrcwd200(3209UM4209SS10045590)From Norwich taxi rank into Strand Str into Victoria Quay, into Manchester Str, into Govan Mbeki Ave into Mount Rd, onto the N2 via Kareedouw (pick up & drop off) via Canvada Str bus shelters, Joubertina (pick up & drop off) via Krakeel via Louterwater (pick up & drop off) via Misgund (pick up & drop off) via Haarlem (pick up & drop off) via Avontuur (pick up & drop off) via Uniondale (R62) (pick up & drop off) via De Rust (R339) (pick up & drop off) via Dysselsdorp (N12) via Springbok Avenue Circle, Oudtshoorn (pick up & drop off) via Calitzdorp (R62) via Ladismith via Barrydale via Montagu via Ashton (N15) via Robertson via Worcester (N1) via Paarl to Belhar taxi rank on the corner of Alabama & Hanover Str, Cape Town (pick up & drop off) and return via the same route.
- 7.1.1.5. Norwich (Nelson Mandela Rural) (Origin), Cape Town CBD (City of Cape Town) (Destination) ecbrcwd199(3209UM4209SS10045588)From Norwich Taxi Rank into Strand Str into Victoria Quay, into Manchester Str, into Govan Mbeki Ave into Mount Rd onto the N2, via Humansdorp Taxi Rank (drop off & pick up) via the New Horizons taxi rank, Plettenberg Bay (drop off & pick up) via Knysna Taxi Rank in Nelson Street (drop off & pick up) via Norwich Taxi Rank, St. Marks Square, George (pick up & drop off) via Mossel Bay Taxi rank in Bill Jeffrey Dr (pick up & drop off) to Belhar taxi rank on the corner of Alabama & Hanover Str, Cape Town (pick up & drop off) and return via the same route.
- 7.1.1.6. Norwich (Nelson Mandela Rural) (Origin), Walmer (Nelson Mandela Rural) (Destination) ecbrcwd198(3209UM3200CH00045586)From Norwich rank along Strand Str into Baakens str into Whites str into Rink str into Cape rd into William Moffet rd into Walmer main rd into 6th ave into De Villiers str into 5th ave into Hugh rd into Walmer rd onto M9 into Strand str to Norwich taxi rank.
- 7.1.1.7. Norwich (Nelson Mandela Rural) (Origin), Missionvale (Nelson Mandela Rural) (Destination) ecbrcwd196(3209UM32007W00045584)From Norwich rank along Strand Str into Russell Rd into Govan Mbeki Ave into Uitenhage Rd into Commercial Rd into Uitenhage Rd into Dyke Rd into Rottingdean Rd into St. Leonards Rd into Dyke Road into Old Bethelsdorp Rd into Old Uitenhage Rd (Missionvale) to bus shelters at Vista University and return via the same route.
- 7.1.1.8. Norwich (Nelson Mandela Rural) (Origin), Upington (Destination) ecbrcwd206(3209UM9100LS10045598)From Norwich Taxi Rank into Strand Str into Victoria Quay into Manchester Str, into Govan Mbeki Ave, to Uitenhage Rd into Despatch then via Constitution taxi rank, Uitenhage, via Springbok str, Jansenville (R75)(pick up & drop off), via taxi rank on corner of Narsing & Snowdrop Str, Graaff-Reinet (R63), via Middelburg station(N9) via De Aar station (N10), via Britstown (N10), via Prieska (N10), to Good Hope taxi rank, Upington (pick up & drop off) and return via the same route.
- 7.1.1.9. Norwich (Nelson Mandela Rural) (Origin), Cradock (Destination) ecbrcwd203(3209UM31003H10045594)From Norwich Taxi Rank into Strand Str into Victoria Quay into Manchester Str, into Govan Mbeki Ave onto N2 via Colchester, via Paterson rank (pick up & drop off), via Cookhouse Station (pick up & drop off) via Norwich Long Distance Taxi Rank, Francis Str, Somerset East (pick up & drop off) to Beeren Str taxi rank, Cradock (pick up & drop off) and return via the same route.

4) not available New OL

6)

5) 1 x 6 (Seating) Gazette Number: PE6 (21 Sep 2018)

Gazette Number: PE6 (21 Sep 2018)

7.1.) Proposed List of Routes

7.1.1.) Charter service

7.1.1.1. Nelson Mandela Metropolitan area (Origin), Nelson Mandela Metropolitan area (Destination) -ECBRCWDCHART001(3100P03100P000128167)FROM POINTS SITUATED WITHIN THE NELSON MANDELA METROPOLITAN AREA OF PORT ELIZABETH TO POINTS SITUATED WITHIN THE REPUBLIC OF SOUTH AFRICA AND RETURN.

6)

7.1.) Proposed List of Routes

<sup>1)</sup> AOECWDLB1494 2) ELROY WINSTON ESAU 6303205210083 56 Soudien Street, Bloemendale, Port Elizabeth, 6001 12

 <sup>1)</sup> AOECWDLB1494
 2) LUYANDA GABELANA 85011056270863)
 13 LURCERNE AVENUE, FORESTHILL, PORT ELIZABETH, 6001

 20
 0
 5) 1 x 4 (Seating)

### 7.1.1.) Metered taxi

7.1.1.1. Area of Operation - FROM POINTS SITUATED WITHIN THE NELSON MANDELA METROPOLITAN AREA OF PORT ELIZABETH TO POINTS SITUATED WITHIN THE PROVINCE OF THE EASTERN CAPE AND RETURN. -ECBRCWDMCAB002(ECECBRCWDMCAB0128722)FROM POINTS SITUATED WITHIN THE NELSON MANDELA METROPOLITAN AREA OF PORT ELIZABETH TO POINTS SITUATED WITHIN THE PROVINCE OF THE EASTERN CAPE AND RETURN.

AOECWDLB1494 2) Mogamat Ra'ees Carloo 92012152340848) 83 Vander Kemp Street, Parkside, PORT ELIZABETH, 6020
 not available New OL 5) 1 x 4 (Seating)
 Gazette Number: PE6 (21 Sep 2018)
 7.1.) Proposed List of Routes
 7.1.1) Metered taxi

7.1.1.1. Area of Operation - FROM POINTS SITUATED WITHIN THE NELSON MANDELA METROPOLITAN AREA OF PORT ELIZABETH TO POINTS SITUATED WITHIN THE PROVINCE OF THE EASTERN CAPE AND RETURN. -ECBRCWDMCAB002(ECECBRCWDMCAB0128722)FROM POINTS SITUATED WITHIN THE NELSON MANDELA METROPOLITAN AREA OF PORT ELIZABETH TO POINTS SITUATED WITHIN THE PROVINCE OF THE EASTERN CAPE AND RETURN.

1) AOECWDLB1494	2) K MZILENI 9103016367081
28	

4) not available New OL

6) GRAHAMSTOWN TAXI ASSOCIATION 7 LINK STREET, GRAHAMSTOWN, GRAHAMSTOWN, 6140 3) 295 EXT4, GRAHAMSTOWN, 6139 GRAHAMSTOWN TAXI ASSOCIATION
5) 1 x 15 (Seating)

Gazette Number: PE6 (21 Sep 2018)

#### 7.1.1.) Minibus taxi-type service

- 7.1.1.1. Grahamstown (Origin), Johannesburg Taxi Rank (Destination) ecbrcwd096(31006E1000Z310045458)From taxi rank, Link str, Grahamstown via Beaufort str via Raglan rd onto N2 freeway via Fort Beaufort via Seymore via Whittlesea, Queenstown via Jamestown via Aliwal North via Rouxville, via Bloemfontein proceed to Park Station taxi rank, Johannesburg (pick up & drop off) and return via the same route.
- 7.1.1.2. Grahamstown (Origin), Umtata (Destination) ecbrcwd094(31006E3100L110045456)From taxi rank, Link str, Grahamstown via Beaufort str via Raglan rd onto N2 freeway via Peddie via King taxi rank, Tyler str, King William's Town (pick up & drop off) via Kei rd via Butterworth via Idutywa proceed to Golden Egg taxi rank, Umtata (pick up & drop off) and return via the same route.
- 7.1.1.3. Grahamstown (Origin), King Williams Town Taxi Rank (Destination) ecbrcwd089(31006E30012U10045450)From taxi rank, Link str, Grahamstown via Beaufort str via Raglan rd onto N2 freeway via Peddie to King taxi rank, Tyler str, King William's Town (pick up & drop off) and return via the same route.
- 7.1.1.4. Grahamstown (Origin), Khayelitsha (Khayelitsha) (Destination) ecbrcwd088(31006E4200P910045449)From taxi rank, Link str, Grahamstown into Beaufort str onto N2 freeway via Colchester via Port Elizabeth via Hankey via Humansdorp via N2 Freeway via Kwanothula taxi rank, Plettenberg Bay (pick up & drop off) via taxi rank into Nielson Str, Knysna (pick up & drop off) via Thembalethu taxi rank, George (pick up & drop off) via Kwanonqaba taxi rank, Mossel Bay (pick up & drop off) proceed to Khayelitsha taxi rank, Cape Town (pick up & drop off) and return via the same route.
- 7.1.1.5. Grahamstown (Origin), Motherwell (Nelson Mandela Rural) (Destination) ecbrcwd087(31006E3200JS10045448)From taxi rank, Link str, Grahamstown into Beaufort str onto N2 freeway via Colchester to Ngxungxu taxi rank, Ngonyama str, Motherwell, Port Elizabeth (pick up & drop off) and return via the same route.
- 7.1.1.6. Grahamstown (Origin), Grahamstown (Destination) ecbrcwd086(31006E31006E00045447)1. From Queen Str taxi rank into Chapel Str into Beaufort Str and Raglan Rd into Albert Rd into "A" Street into Kenya into "B" Street into "D" Street then into Newtown Extension into Raglan Rd and return via the same route.

2. From Queen Str taxi rank into Chapel Str into Beaufort Str and Raglan Rd into Albert Rd into Mandela Rd - Tantyi, turn into Ncame Str, Joza into Sani Str, Extension 5, 6, 7 and 8, then turn into Vellem Str into Nompondo and return via the same route.

3. From Queen Str taxi rank into Chapel Str into Beaufort Str and Raglan Rd into Albert Rd into "B" Street into "D" Street then into Newtown Extension into Raglan Rd and return via the same route.

7.1.1.7. Grahamstown (Origin), Mdantsane (East London) (Destination) - ecbrcwd098(31006E3204IW10045461)From taxi rank,

<sup>7.1.)</sup> Proposed List of Routes

Link str, Grahamstown via Beaufort str via Raglan rd onto N2 freeway via Peddie via King William's Town proceed to Highway taxi rank, Mdantsane, East London (pick up & drop off) and return via the same route.

- 7.1.1.8. Grahamstown (Origin), Grahamstown (Grahamstown) (Destination) ecbrcwd0986(31006E32008300201546)From Queens Street, join Beaufort Street, Raglan Road via Vukani Location, Kenya, "B" Street, "D" Street, Newtown Extension join Raglan Road and return on the same route.
- 7.1.1.9. Grahamstown (Origin), Grahamstown (Grahamstown) (Destination) ecbrcwd0985(31006E32008300201545)From Queen Street Taxi Rank, join High Street, Elliff Street, via Hoegenoeg, Extension 10 and return on the same route.

1) AOECWDLB1494 37	4 2) ADMIRE MUSIMWA 8111266013181		COURT, 8 SALFORD ROAD, PORT ELIZABETH, 6045	
4) not available	New OL	5) 1 x 4 (Seating)		
6)		Gazette Number:	PE6 (21 Sep 2018)	
7.1.) Proposed List 7.1.1.) Metered tax				
ELIZABETI ECBRCWE METROPC	eration - FROM POINTS SITUATED WITHIN H TO POINTS SITUATED WITHIN THE PR DMCAB002(ECECBRCWDMCAB0128722)F DLITAN AREA OF PORT ELIZABETH TO PC D RETURN.	OVINCE OF THE EA	STERN CAPE AND RETURN ATED WITHIN THE NELSON MANDELA	
1) AOECWDLB1494 41	4 2) LUYANDA NGONI 8607305674081	3) 5 Mxokozeli stro Elizabeth, 6001	eet, Kuyga -Greenbushes, Port	
4) not available	New OL	5) 1 x 4 (Seating)		
6)		Gazette Number:	PE6 (21 Sep 2018)	
7.1.) Proposed List 7.1.1.) Metered tax				
ELIZABETI ECBRCWE METROPC	eration - FROM POINTS SITUATED WITHIN H TO POINTS SITUATED WITHIN THE PRO MCAB002(ECECBRCWDMCAB0128722)F ULITAN AREA OF PORT ELIZABETH TO PO RETURN.	OVINCE OF THE EA	STERN CAPE AND RETURN ATED WITHIN THE NELSON MANDELA	
1) AOECWDLB1494 42	4 2) QHAMANI SADDAM BAM 9101155440081	3) 17 SARA AVEN ELIZABETH, 60	IUE, BLUEWATERBAY, PORT 000	
4) not available	New OL	5) 1 x 4 (Seating)		
6)		Gazette Number:	PE6 (21 Sep 2018)	
7.1.) Proposed List 7.1.1.) Metered tax				
7.1.1.1. Area of Operation - FROM POINTS SITUATED WITHIN THE NELSON MANDELA METROPOLITAN AREA OF PORT ELIZABETH TO POINTS SITUATED WITHIN THE PROVINCE OF THE EASTERN CAPE AND RETURN ECBRCWDMCAB002(ECECBRCWDMCAB0128722)FROM POINTS SITUATED WITHIN THE NELSON MANDELA METROPOLITAN AREA OF PORT ELIZABETH TO POINTS SITUATED WITHIN THE PROVINCE OF THE EASTERN CAPE AND RETURN.				
1) AOECWDLB1494 43	4 2) JODIAN VAUGHAN FURST 9501165298082	3) 63 Sydenham F	Rd, Sydenham, Port Elizabeth, 6000	
4) not available	New OL	5) 1 x 4 (Seating)		
6)		Gazette Number:	PE6 (21 Sep 2018)	
7.1.) Proposed List 7.1.1.) Metered tax				
	eration - FROM POINTS SITUATED WITHI H TO POINTS SITUATED WITHIN THE PRO			Г
			18	

ECBRCWDMCAB002(ECECBRCWDMCAB0128722)FROM POINTS SITUATED WITHIN THE NELSON MANDELA METROPOLITAN AREA OF PORT ELIZABETH TO POINTS SITUATED WITHIN THE PROVINCE OF THE EASTERN CAPE AND RETURN.

45	2) BRENDA MUKOMBE 8712241188186 New OL	ELIZABETH, 60 5) 1 x 4 (Seating)	
7.1.) Proposed List o 7.1.1.) Metered taxi	f Routes		
ELIZABETH ECBRCWDI	ration - FROM POINTS SITUATED WITHIN TO POINTS SITUATED WITHIN THE PRO MCAB002(ECECBRCWDMCAB0128722)FF ITAN AREA OF PORT ELIZABETH TO PO RETURN.	VINCE OF THE EAS	STERN CAPE AND RETURN ATED WITHIN THE NELSON MANDELA
1) AOECWDLB1494 57	2) GREEN BOLTINA 4305075166081	,	REET, NEW BRIGHTON, PORT 00 PORT ELIZABETH UNCEDO ASSOCIATION
<ol> <li>4) not available</li> <li>6)</li> </ol>	New OL	5) 1 x 15 (Seating) Gazette Number:	PE6 (21 Sep 2018)

7.1.) Proposed List of Routes

7.1.1.) Minibus taxi-type service

- 7.1.1.1. Port Elizabeth (Origin), Port Elizabeth (Destination) ecbrcwd436(3100NP3100NP00045885)From Salamntu taxi rank, Kwazakhele into Daku Rd into Seyisi Str into Matomela through to Maqanda Str into Tshangana Str through to Ave A into Ferguson Rd into old Grahamstown Rd into Baxter Rd into Burman Rd through to M4 to Govan Mbeki Ave to Cawood Str taxi rank, North End and return via the same route.
- 7.1.1.2. Port Elizabeth (Origin), Port Elizabeth (Destination) ecbrcwd435(3100NP3100NP00045884)From Ngonyama taxi rank, Motherwell into Ngonyama Rd into Maku Rd into Addo Rd onto the N2 turn left to Kempston Rd off ramp up CJ Langenhoven Rd turn left to Greenacres Shopping Complex taxi rank and return via the same Route
- 7.1.1.3. Port Elizabeth (Origin), Port Elizabeth (Destination) ecbrcwd434(3100NP3100NP00045883)From Ngonyama taxi rank, Motherwell into Ngonyama Rd into Maku Rd into Addo Rd onto the N2 turn left to city off ramp M4 turn left to Humewood then into University Rd proceed to UPE Entrance, Summerstrand (drop off only) and return via the same route.
- 7.1.1.4. Port Elizabeth (Origin), Port Elizabeth (Destination) ecbrcwd433(3100NP3100NP00045881)From Ngonyama taxi rank, Motherwell into Ngonyama Rd into Maku Rd into Addo Rd onto the N2 turn left to Kempston Rd off ramp up CJ Langenhoven Rd into Cape Rd into William Moffett Rd into Buffelsfontein Rd proceed till end of the Road at the Chinese Shop (Mount Pleasant) and return via the same route.
- 7.1.1.5. Njoli Square (Nelson Mandela Rural) (Origin), Khayelitsha (Khayelitsha) (Destination) ecbrcwd443(3209UO4200P910045899)From Njoli taxi rank, Kwazakhele alond Daku Rd, into Struandale Rd, into Ntshekisa Rd, into Uitenhage Rd onto the N2, via Humansdorp, via Plettenberg Bay, Skosana taxi rank, (drop off & pick up) via Knysna, Nelson Str taxi rank (drop off & pick up) via George, Cradock Str taxi rank (drop off & pick up) via Mosselbay, Bill Jeffrey Dr taxi rank (drop off & pick up) via Riversdale, via Riviersonderend, via Swellendam, via Caledon, via Grabouw via Somerset West proceed to the Khayelitsha taxi rank, Cape Town (drop off & pick up) and return via the same route.
- 7.1.1.6. Njoli Square (Nelson Mandela Rural) (Origin), Umtata (Destination) ecbrcwd448(3209UO3100L110045905)From Njoli taxi rank, Kwazakhele down Daku Rd then onto the M17 into Addo Rd onto the N2 via Grahamstown, Raglan Str taxi rank (drop off & pick up) via Peddie taxi rank (drop off & pick up) via King William's Town, Market Square taxi rank (drop off & pick up) via Komga via Butterworth, Grubb Str taxi rank (drop off & pick up) then via Idutywa to Eagle Str taxi rank, Umtata (drop off & pick up) and return via the same route.
- 7.1.1.7. Njoli Square (Nelson Mandela Rural) (Origin), East London (Destination) ecbrcwd445(3209UO31004U10045902)From Njoli taxi rank, Kwazakhele down Daku Rd then onto the M17 into Addo Rd onto the N2 via Ncanaha onto the R72 via Alexandria taxi rank (drop off & pick up) via Kenton-on-sea taxi rank (drop off & pick up) via Port Alfred taxi rank (drop off & pick up) proceed to North Str taxi rank, East London (drop off & pick up) and return via the same route.
- 7.1.1.8. Njoli Square (Nelson Mandela Rural) (Origin), Johannesburg Other (Johannesburg South) (Destination) ecbrcwd444(3209UO12059J10045901)From Njoli taxi rank, Kwazakhele down Daku Rd then onto the M17 into Addo Rd

onto the N2 Freeway, then onto the R67 via Whittlesea taxi rank (drop off & pick up) via Queenstown, turn onto the N6 via Aliwal North, via Rouxville, via Smithfield, via Reddersburg, via Bloemfontein, via Kroonstad, via Ventersburg then proceed to the Park Station taxi rank, Johannesburg (drop off & pick up) and return via Colesburg, onto the N9, via Noupoort, via Middelburg, via Cradock then onto the N10 via Cookhouse, via Paterson, onto the N2, into Addo Rd, onto M17 then into Daku Rd to Njoli taxi rank, Kwazakhele, Port Elizabeth.

7.1.1.9. Port Elizabeth (Origin), Port Elizabeth (Destination) - ecbrcwd428(3100NP3100NP00045875)From NU2 taxi rank, Motherwell turn into Ngonyama Rd, then into Maku Rd into Addo Rd into NU2, turn left to city off ramp M4 to Sidon Str into Darling Str into Govan Mbeki Ave, turn into Cawood Str, North End and return via the same route.

1) AOECWDLB1494 2) RICHARD PATRICK KIVIDO 58 6008095119084	<ol> <li>104A NORTHRIDGE PIGEON STREET, COTSWOLD, PORT ELIZABETH, 6045</li> </ol>
4) not available New OL	5) 1 x 4 (Seating)
6)	Gazette Number: PE6 (21 Sep 2018)
<ul><li>7.1.) Proposed List of Routes</li><li>7.1.1.) Metered taxi</li></ul>	
ELIZABETH TO POINTS SITUATED WITHIN THE P ECBRCWDMCAB002(ECECBRCWDMCAB0128722	HIN THE NELSON MANDELA METROPOLITAN AREA OF PORT ROVINCE OF THE EASTERN CAPE AND RETURN FROM POINTS SITUATED WITHIN THE NELSON MANDELA POINTS SITUATED WITHIN THE PROVINCE OF THE EASTERN
1) AOECWDLB1494 2) RICHARD PATRICK KIVIDO 59 6008095119084	<ol> <li>104A NORTHRIDGE PIGEON STREET, COTSWOLD, PORT ELIZABETH, 6045</li> </ol>
4) not available New OL	5) 1 x 4 (Seating)
6)	Gazette Number: PE6 (21 Sep 2018)
<ul><li>7.1.) Proposed List of Routes</li><li>7.1.1.) Metered taxi</li></ul>	
ELIZABETH TO POINTS SITUATED WITHIN THE P ECBRCWDMCAB002(ECECBRCWDMCAB0128722	HIN THE NELSON MANDELA METROPOLITAN AREA OF PORT ROVINCE OF THE EASTERN CAPE AND RETURN )FROM POINTS SITUATED WITHIN THE NELSON MANDELA POINTS SITUATED WITHIN THE PROVINCE OF THE EASTERN
1) AOECWDLB1494 2) MOHAMUD ADAN OMAR 92061863 66	5518) 14 Windsor Road, Central, Uitenhage, 6229
4) not available New OL	5) 1 x 4 (Seating)
6)	Gazette Number: PE6 (21 Sep 2018)
<ul><li>7.1.) Proposed List of Routes</li><li>7.1.1.) Metered taxi</li></ul>	
ELIZABETH TO POINTS SITUATED WITHIN THE P ECBRCWDMCAB002(ECECBRCWDMCAB0128722	IIN THE NELSON MANDELA METROPOLITAN AREA OF PORT ROVINCE OF THE EASTERN CAPE AND RETURN )FROM POINTS SITUATED WITHIN THE NELSON MANDELA POINTS SITUATED WITHIN THE PROVINCE OF THE EASTERN
1) AOECWDLB1494 2) M.M Dabula 6902155823082 77	<ol> <li>87 MGWENYANA STREET, NU6 MOTHERWELL, PORT ELIZABETH, 6211 Western Suburbs Taxi Association</li> </ol>
4) not available New OL	5) 1 x 15 (Seating)
<ul> <li>Western Suburbs Taxi Association Highfield Road Kempstone Motors, Port Elizabeth , Port Elizabeth , 6001</li> </ul>	Gazette Number: PE6 (21 Sep 2018)
7.1.) Proposed List of Routes	
7.1.1.) Minibus taxi-type service	
	Mandela Rural) (Destination) - 20

ecbrcwd003(332I363209U800045272)From taxi rank on the corner of Cottrell Str and Highfield Rd, Korsten into Cottrell Str into Durban Rd into Kempston Rd into Burt Dr into Disa Ave onto Freeway (N2), (or from taxi rank into Highfield Rd into Ablett Str into Standford Rd onto N2 Freeway – no pick up) left at turn-off to Kragga Kamma Rd, via Sunridge Park, Lorraine, Theescombe, Richmond, Lakeside, Colleen Glen to Seaview and Draaifontein area and return via the same route

Return via Colleen Glen, Lakeside, Richmond, Theescombe, Lorraine, Sunridge Park into Kragga Kamma Rd onto Old Cape Road via Newton Park, Greenacres, down Langenhoven Dr into Kempston Rd into Durban Rd into Cottrell Str into taxi rank on the corner of Cottrell Str and Highfield Rd, Korsten.

- 7.1.1.2. COTTERELL (Korsten) (Origin), Kabega Park (Nelson Mandela Rural) (Destination) ecbrcwd004(332I7O3200E000045273)From taxi rank on the corner of Cottrell Str and Highfield Rd, Korsten into Cottrell Str into Durban Rd into Kempston Rd into Burt Dr into Disa Ave onto Freeway (N2), (or from taxi rank into Highfield Rd into Ablett Str into Standford Rd onto N2 Freeway – no pick up) into second turn-off into Samantha Rd into Frikkie Kotze Dr into Walker Dr (Sherwood area) into Devon Rd into Caledon Str into Headingley Rd into Penridge Rd into Delt Str into Avondale Rd, Kabega Park into Northumberland Ave into Old Cape Rd onto Freeway (N2) into Disa Ave into Burt Drive into Kempston Rd into Durban Rd into Cottrell Str into taxi rank on the corner of Cottrell Str and Highfield Road, Korsten.
- 7.1.1.3. COTTERELL (Korsten) (Origin), THORNHILL (Mount Croix) (Destination) ecbrcwd006(332I7O3329YE00045275)From taxi rank on the corner of Cottrell Str and Highfield Rd, Korsten into Cottrell Str into Durban Rd into Kempston Rd into Burt Dr into Disa Ave onto Freeway (N2) into Old Cape Rd, (or from taxi rank into Highfield Rd into Ablett Str into Standford Rd onto N2 Freeway into Old Cape Rd no pick up) via Linton Grange, Kabega Park, Rowallan Park to Kuyga taxi rank, Greenbushes proceed to St. Albans, to Witteklip(Woodridge School) proceed to Thornhill station (pick up & drop off) and return via the same route.
- 7.1.1.4. Korsten (Nelson Mandela Rural) (Origin), Korsten (Nelson Mandela Rural) (Destination) ecbrcwd002(3200CY3200CY00045271)From taxi rank on the corner of Cottrell Str and Highfield Rd, Korsten into Cottrell Str into Durban Rd into Kempston Rd into Burt Dr into Disa Ave into Warbler Str (or from taxi rank into Highfield Rd into Ablett Str into Standford Rd onto N2 in Warbler Str – no pick up) to Westering area and return via Boshoff Str onto the Freeway (N2) into Disa Ave into Burt Drive into Kempston Rd into Durban Rd into Cottrell Str into the taxi rank on the corner of Cottrell Str and Highfield Road, Korsten.
- 7.1.1.5. Greenbushes (Nelson Mandela Rural) (Origin), Korsten (Nelson Mandela Rural) (Destination) ecbrcwd001(3209U33200CY00045270)From Kuyga taxi rank, Greenbushes into Old Cape Rd onto Freeway (N2), into Disa Ave into Burt Dr into Kempston Rd into Durban Rd, into Cottrell Str into taxi rank on the corner of Cottrell Str and Highfield Rd, Korsten and return via the same route.
- 7.1.1.6. COTTERELL (Korsten) (Origin), Lorraine (Nelson Mandela Rural) (Destination) ecbrcwd005(332I7O3200E100045274)From taxi rank on the corner of Cottrell Str and Highfield Rd into Cottrell Str into Durban Rd into Kempston Rd into Burt Dr into Disa Ave onto Freeway (N2), (or from taxi rank into Highfield Rd into Ablett Str into Standford Rd onto N2 Freeway – no pick up), left turn-off to Kragga Kamma turn at robot in Circular dr into Van Eck Str into Luneville Rd into Kragga Kamma Rd onto Freeway (N2), into Disa Ave into Burt Dr into Kempston Rd into Durban Rd to taxi rank at the corner of Cottrell Str and Highfield rd, Korsten or

Return from Luneville Rd into Van Eck Str into Pine Ave into William Moffett Expressway to Old Cape Rd into Langenhoven Dr into Kempston Rd into Gately Rd into Cottrell Str into taxi rank at the corner of Cottrell Str and Highfield Rd, Korsten.

1) AOECWDLB1494 91	2) MANDY GAIL MARAIS 660601006408	353) 14 Windsor Glades, Springfield Road, Charlo, PORT ELIZABETH, 6070
4) not available	New OL	5) 1 x 4 (Seating)
6)		Gazette Number: PE6 (21 Sep 2018)
7.1.) Proposed List of 7.1.1.) Metered taxi		

7.1.1.1. Area of Operation - FROM POINTS SITUATED WITHIN THE NELSON MANDELA METROPOLITAN AREA OF PORT ELIZABETH TO POINTS SITUATED WITHIN THE PROVINCE OF THE EASTERN CAPE AND RETURN. -ECBRCWDMCAB002(ECECBRCWDMCAB0128722)FROM POINTS SITUATED WITHIN THE NELSON MANDELA METROPOLITAN AREA OF PORT ELIZABETH TO POINTS SITUATED WITHIN THE PROVINCE OF THE EASTERN CAPE AND RETURN.

6)

PF6 (21 Sen 2018)

21

Gazette Number:

AOECWDLB1494 2) MANDY GAIL MARAIS 66060100640853) 14 Windsor Glades , Springfield Road, Charlo, PORT 92 ELIZABETH, 6070
 not available New OL 5) 1 x 4 (Seating)

.....

.....

~,	Culous (10,100) Lo (L. Cop Lo (C)
<ul><li>7.1.) Proposed List of Routes</li><li>7.1.1.) Metered taxi</li></ul>	
1) AOECWDLB1494 2) BUKHOSIBAKHE QINA 920116586008	, , , , , , , , , , , , , , , , , , , ,
93 4) not available New OL 6)	ELIZABETH, 6212 5) 1 x 4 (Seating) Gazette Number: PE6 (21 Sep 2018)
<ul><li>7.1.) Proposed List of Routes</li><li>7.1.1.) Metered taxi</li></ul>	
1) AOECWDLB1495 2) AYOOB SUPPLIERS 201105512423 19	3) 33 Carpenter Street, Westering, Port Elizabeth, 6025
<ul><li>4) not available New OL</li><li>6)</li></ul>	5) 1 x 14 (Seating) Gazette Number: PE6 (21 Sep 2018)
7.1.) Proposed List of Routes 7.1.1.) Charter service	
7.1.1.1. Nelson Mandela Metropolitan area (Origin), Nelson Mar ECBRCWDCHART001(3100P03100P000128167)FRO	ndela Metropolitan area (Destination) - M POINTS SITUATED WITHIN THE NELSON MANDELA DINTS SITUATED WITHIN THE REPUBLIC OF SOUTH AFRICA
1) AOECWDLB1495 2) EMMERSON BURUVURU 20 8302076284084	3) 3 Honey bird Court , Perkins Street, NorthEnd, PORT ELIZABETH, 6001
<ul><li>4) not available New OL</li><li>6)</li></ul>	5) 1 x 4 (Seating) Gazette Number: PE6 (21 Sep 2018)
<ul><li>7.1.) Proposed List of Routes</li><li>7.1.1.) Metered taxi</li></ul>	
1) AOECWDLB1495 2) Shiraz Laher 6506265221085 23	3) 31 Haworthia Drive, Malabar, Port Elizabeth, 6020
<ul><li>4) not available New OL</li><li>6)</li></ul>	5) 1 x 4 (Seating) Gazette Number: PE6 (21 Sep 2018)
7.1.) Proposed List of Routes 7.1.1.) Metered taxi	
7.1.1.1. Area of Operation - FROM POINTS SITUATED WITHIN ELIZABETH TO POINTS SITUATED WITHIN THE PRO	

METROPOLITAN AREA OF PORT ELIZABETH TO POINTS SITUATED WITHIN THE PROVINCE OF THE EASTERN CAPE AND RETURN.

1) AOECWDLB1495 2) SHAMEERA LAHER 9402050189082 3) 31 Haworthia Drive, Malabar, Port Elizabeth, 6020 24 New OL 4) not available 5) 1 x 4 (Seating) Gazette Number: PE6 (21 Sep 2018) 6) 7.1.) Proposed List of Routes 7.1.1.) Metered taxi 7.1.1.1. Area of Operation - FROM POINTS SITUATED WITHIN THE NELSON MANDELA METROPOLITAN AREA OF PORT ELIZABETH TO POINTS SITUATED WITHIN THE PROVINCE OF THE EASTERN CAPE AND RETURN. ECBRCWDMCAB002(ECECBRCWDMCAB0128722)FROM POINTS SITUATED WITHIN THE NELSON MANDELA METROPOLITAN AREA OF PORT ELIZABETH TO POINTS SITUATED WITHIN THE PROVINCE OF THE EASTERN CAPE AND RETURN. 3) 12 ZONO STREET, ZWIDE, PORT ELIZABETH, 6201 1) AOECWDLB1495 2) T.T. MASALA 7807195411088 25 PORT ELIZABETH AND DISTRICTS TAXI ASSOCIATION 4) not available New OL 5) 1 x 15 (Seating) 6) PORT ELIZABETH AND DISTRICTS TAXI ASSOCIATION Gazette Number: PE6 (21 Sep 2018) 801 CORNER HOUSE, MAIN STREET, PORT ELIZABETH, 6001 7.1.) Proposed List of Routes 7.1.1.) Minibus taxi-type service 7.1.1.1. Njoli Square (Nelson Mandela Rural) (Origin), Griffin Street Taxi Rank (Port Elizabeth) (Destination) ecbrcwd021(3209UO320AG900045298)From Njoli Square, Kwazakhele along Njoli Rd into Ntshekisa Str into Commercial Rd. Govan Mbeki Ave to Griffen Str Taxi Rank and return via Holland Str into Govan Mbeki Ave onto Settlers Freeway into Burman Road into Old Grahamstown Rd into Ferguson via Mendi Rd into Ngesi str into Ntshekisa Rd into Njoli Road to Njoli Square, Kwazakhele. 7.1.1.2. NJOLI (Kwazakhele) (Origin), Durban Metro (Destination) - ecbrcwd056(332GEE21004R10045359)From Singlemen's Quarters taxi rank, Njoli Rd, Kwazakhele into Ntshekisa Str into Ferguson Rd into old Grahamstown rd onto N2 via Nanaga via Grahamstown via Peddie via King William's Town via Komga via Butterworth (drop off) via Idutywa (drop off), via Umtata Main rank, York rd (drop off & pick up) via Qumbu (drop off) via Mount Frere via Mount Ayliff via Kokstad via Hardin via Port Shepstone via Empangeni to Beria Str taxi rank, Durban (pick up & drop off) and return via the same route. 7.1.1.3. Griffin Street Taxi Rank (Port Elizabeth) (Origin), East London (Destination) ecbrcwd055(320AG931004U10045358)From Griffen Str taxi rank Holland Str into Govan Mbeki Avenue onto Settlers Freeway, N2 north via Colchester, via Grahamstown, via Beaufort Street taxi rank (drop off) via Peddie taxi rank (drop off) to Cathcart Str taxi rank, King William's Town (pick up & drop off) proceed onto N2 to Mdantsane, Qumza High Way taxi rank, East London (pick up & drop off) and return via the same route. 7.1.1.4. Griffin Street Taxi Rank (Port Elizabeth) (Origin), Mount Pleasant B(Urban) (Nelson Mandela Rural) (Destination) ecbrcwd044(320AG93209US00045347) From Griffen Str taxi rank, Holland Str into Govan Mbeki Ave onto Settlers freeway into Walmer Boulevard into 5th Ave into Villiers Rd into 6th Ave into Main Road (Walmer) into William Moffat Str into Harold Str (Charlo) into Walter Rd into Buffelsfontein Rd (Mount Pleasant) into Athlone Str into Cyrill Str taxi rank and return via High Str same route or Buffelsfontein, Walmer Boulevard, onto Settlers freeway, Strand Str to Griffen Str taxi rank. 7.1.1.5. GOVAN MBEKI (PE-Central) (Origin), UPE (Urban) (Nelson Mandela Rural) (Destination) ecbrcwd042(332AG83209UN00045342)From Griffen str taxi rank, Holland Str into Govan Mbeki Ave onto Settlers freeway into Humewood Dr into 2nd Ave into College Campus, into 3rd Ave into Erasmus dr into Admirelity Dr into University Drive and turn at UPE Entrance and return via the same route. 7.1.1.6. XHAMA (Motherwell) (Origin), Griffin Street Taxi Rank (Port Elizabeth) (Destination) ecbrcwd040(3328W2320AG900045340)From Xhama Str taxi rank, NU12, Motherwell into Nkcembe str into Ngedle str into Addo rd onto N2 Freeway (Settlers) via Russell rd to Griffen str taxi rank and return via the same route. 7.1.1.7. Motherwell (Nelson Mandela Rural) (Origin), DURBAN (Korsten) (Destination) ecbrcwd039(3200JS332AQQ00045316)From NU1 taxi rank, Motherwell along Ngonyama str into Maku rd into Addo rd 23

onto N2 Freeway into Kempston rd into Durban rd taxi rank, Korsten and return via Kempston rd, N2, Addo rd, onto M17 into Tyinirha str into Ngonyama str to NU6 taxi rank.

7.1.1.8. Griffin Street Taxi Rank (Port Elizabeth) (Origin), Humansdorp (Destination) -

ecbrcwd062(320AG931008810045366)From Griffin Str taxi rank Holland Str into Govan Mbeki Ave onto Settlers Freeway, onto N2 via R330 to Hankey Main Rd taxi rank (pick up & drop off) proceed R330 to Meerblock taxi rank, Jeffreys Bay (pick up & drop off) back onto R330 onto R102 to Humansdorp taxi rank (pick up & drop off) and return via R102 onto N2 to Griffen Str taxi rank, Port Elizabeth.

1) AOECWDLB1495 2) VP Qukubana 6009205666089 27	<ol> <li>48 Gwali Street, KwaNobuhle, Uitenhage, 6242 Uitenhage and District Taxi Association</li> </ol>
4) not available New OL	5) 1 x 13 (Seating)
<ol> <li>6) Uitenhage and District Taxi Association PO Box 1330, Uitenhage, Uitenhage, 6230</li> </ol>	Gazette Number: PE6 (21 Sep 2018)

7.1.) Proposed List of Routes

7.1.1.) Minibus taxi-type service

7.1.1.1. Uitenhage (Origin), Uitenhage (Destination) - ecbrcwd376(3100L93100L900045814)a) From Durban Str Taxi Rank into Durban Str into Magennis Rd into MelBrooks Rd into Matanzima Rd into Kama Str into Ngangelizwe into Ndlambe into Potao Str into Tshiwo Str into Phalo Str into Khozi into Hlungulu into Hintsa into Phalo Str into Matanzima Rd into Nkulu Str into Siwasa Str into Siwani into Tyhulu Str into Rayi Str into Relu Str joining Bucwa Str into Kwinana Str into Lindani Cresc then into Mabandla Square and return via the same route.

b) From Durban Str Taxi Rank into Durban Str into Magennis Rd into Melbrooks Rd into Matanzima Rd into Mabandla Rd into Bantom Str cross Bucwa Str then cross Nkohli Str then cross Zolile Nogcazi Str down into Bantom to the end of Tyok's ville, then into Helen Joseph into Philemon Kona into Fundam into Bucwa into Kwinana into Lindani Cresc into Mabandla Square and return via the same route.

- 7.1.1.2. Uitenhage (Origin), Kirkwood (Destination) ecbrcwd377(3100L931009Q10045815)From Durban Str Taxi Rank, Uitenhage into lower Drostdy join Caledon into Church Str then Graaff-Reinet Rd, turn onto R75 to Moses Mabida taxi rank, Kirkwood (pick up & drop off) and return via the same route. Or alternatively via Addo taxi rank.
- 7.1.1.3. Uitenhage (Origin), Port Elizabeth (Destination) ecbrcwd378(3100L93100NP00045816)From Durban Str Taxi Rank, Uitenhage into Durban Str into Algoa Rd via Despatch join R75 then into Uitenhage Road via Kwamagxaki and Kwadwesi then into Govan Mbeki ave into Holland Str into Strand Str Taxi Rank, Port Elizabeth and return via the same route.
- 7.1.1.4. Uitenhage (Origin), Njoli Square (Nelson Mandela Rural) (Destination) ecbrcwd379(3100L93209UO00045817)From Durban Str Taxi Rank, Uitenhage into Durban Str into Algoa Rd via Despatch, join R75 into Ralo then into Koyana then into Njoli Square taxi rank and return via Daku Rd, Struandale Rd, Koyana Str and join R75 back to Durban Str Taxi Rank, Uitenhage.
- 7.1.1.5. Uitenhage (Origin), Uitenhage (Destination) ecbrcwd380(3100L93100L900045818)From Durban Str Taxi rank into Durban Str into Gibon Str into Kamesh Rd then turn into 24th Ave into Maduna Rd into 20th Ave, Tambo Village, then join 24th Ave and return via the same route.
- 7.1.1.6. Uitenhage (Origin), Despatch (Destination) ecbrcwd381(3100L931004700045819)From Durban Str taxi rank proceed into Algoa Rd pass Goodyear and Volkswagen factories pass the bridge and turn into Botha Rd into Main Rd, Despatch proceed across the robot into Azalia Park and turn back into Main Rd, Despatch proceed until turn into Handel Str into Berg Str into Bergsig Str proceed to Daleview pass Resevoir Hills prceed and turn into Lorrie Rd pass Kayamnandi Cemetary into Thobil Busakwe Str down to 4-way stop proceed into Fort Calata Str proceed pass Nomathamsanqa School into Nonthinga Str proceed to J Moroko Str join Busakwe Str into Chief Albert Luthuli Rd into Voortrekker Str into Botha Str proceed into Durban Str to Durban str taxi rank, Uitenhage.
- 7.1.1.7. Uitenhage (Origin), Uitenhage (Destination) ecbrcwd382(3100L93100L900045820)From Durban Str taxi rank into Caledon Str proceed into Market Str into Birds Str into John Str (pick up and drop off) proceed into Cuyler Str cross bridge to join Rocklands Rd (pick up and drop off) to Rocklands turn into Wide Horizon Rd and to all farms surroundings or proceed straight to Rocklands garage (pick up & drop off), proceed via Thornhill and all surroundings farms and via Fairview (pick up and drop off) proceed to St. Albans (pick up & drop off) and return via the same route.
- 7.1.1.8. Uitenhage (Origin), Uitenhage (Destination) ecbrcwd375(3100L93100L900045813)a) From Durban Str Taxi Rank into Durban Str into Magennis Str into MelBrookes Ave cross the bridge into Matanzima Rd into Ponana Tini Rd into Zinto Str cross Pityana Str into Mondile Rd, join Ponana Tini Rd again and return via the same route.

b) From Durban Str Taxi Rank into Durban Str into Magennis Str into MelBrookes Ave cross the bridge into Matanzima Rd into Ponana Tini Rd into Mondile rd into Pilani Ntsiko Rd into Ngeyakhe Str into 1st Ave into Pilani Ntsiko Rd into Lawrence Vingi Rd into Ponana Tini Rd and return via the same route.

c) From Durban Str Taxi Rank into Durban Str into Magennis Str into MelBrookes Ave cross the bridge into Matanzima Rd into Ponana Tini Rd into Mbengo Rd into Pilani Ntsiko Rd into Lawrence Vinqi into Ponana Tini Rd and return via the same route.

d) From Durban Str Taxi Rank into Durban Str into Magennis Str into MelBrooks Ave cross the bridge into Matanzima Rd into Ponana Tini Rd into Mondile str into Makapa Str into Dlala Str into Ponana Tini Rd and return via the same route

From Makapa Str into Nyanda Str into Nxarane Str cross Pityana Str into Ponana Tini Rd and return to Durban Str Taxi Rank.

- 7.1.1.9. Uitenhage (Origin), Umtata (Destination) ecbrcwd383(3100L93100L110045821)From Durban Str Taxi Rank, Uitenhage into Durban Str into Drostdy Rd into Caledon Str to Riebeeck Hoogte into Daniel Pienaar Rd into Addo Rd into Coega Rd join the N2 via Beaufort str taxi rank, Grahamstown (pick up & drop off) via Peddie (pick up & drop off) via Walker str taxi rank, King William's Town (pick up & drop off) via Main str, Bisho (pick up & drop off) via Butterworth via Main str, Komga (pick up & drop off) via Main str, Idutywa (pick up & drop off) straight into Mandela Dr into the taxi rank at York Rd, Umtata (pick up & drop off)and return via the same route.
- 7.1.1.1 Uitenhage (Origin), Graaff-Reinet (Destination) ecbrcwd384(3100L931006B10045822)From Durban Str Taxi Rank, Uitenhage into Durban Str into Market Str into Caledon Str into Church Str join Graaff-Reinet Rd onto the R75 via Bricks Field str, Jansenville (pick up & drop off) to Goedhals Square, Graaff-Reinet (pick up & drop off) and return via the same route.

1) AOECWDLB1495 2) Deric Media Management 2018344650037) 3 7th Avenue, Newton Park, PORT ELIZABETH, 6045 30

4) not available New OL

6)

7.1.) Proposed List of Routes

7.1.1.) Tuck-Tuck

7.1.1.1. Summerstrand (Nelson Mandela Rural) (Origin), Humewood (Nelson Mandela Rural) (Destination) -ECBRCWDTUKTUK001(1200CS1200CT00291835)BETWEEN POINTS WITHIN SUMMERSTAND AND HUMEWOOD.

5) 1 x 6 (Seating) Gazette Number:

5) 1 x 13 (Seating)

Gazette Number: PE6 (21 Sep 2018)

PE6 (21 Sep 2018)

1) AOECWDLB1495 2) CLIVE PHILLIP DAMONS 630330509008\$ 38 Reynders street, ARCADIA, PORT ELIZABETH, 31 6059

4) not available	New OL
6)	

7.1.) Proposed List of Routes

7.1.1.) Charter service

7.1.1.1. Nelson Mandela Metropolitan area (Origin), Nelson Mandela Metropolitan area (Destination) -ECBRCWDCHART001(3100P03100P000128167)FROM POINTS SITUATED WITHIN THE NELSON MANDELA METROPOLITAN AREA OF PORT ELIZABETH TO POINTS SITUATED WITHIN THE REPUBLIC OF SOUTH AFRICA AND RETURN.

1) AOECWDLB1495 2) Deric Media Management 2018344650037) 3 7th Avenue, Newton Park, PORT ELIZABETH, 6045 33

<ol><li>not available</li></ol>	New OL	5) 1 x 6 (Seating)		
6)		Gazette Number:	PE6 (21 Sep 2018)	
7.1.) Proposed List	of Routes			

7.1.1.) Tuck-Tuck

35

7.1.1.1. Summerstrand (Nelson Mandela Rural) (Origin), Humewood (Nelson Mandela Rural) (Destination) -ECBRCWDTUKTUK001(1200CS1200CT00291835)BETWEEN POINTS WITHIN SUMMERSTAND AND HUMEWOOD.

1) AOECWDLB1495 2) Deric Media Management 2018344650037) 3 7th Avenue, Newton Park, PORT ELIZABETH, 6045

4) not available New OL

5) 1 x 6 (Seating)

6)	Gazette Number: PE6 (21 Sep 2018)
<ul><li>7.1.) Proposed List of Routes</li><li>7.1.1.) Tuck-Tuck</li></ul>	
7.1.1.1. Summerstrand (Nelson Mandela Rural) (Origin), Humer ECBRCWDTUKTUK001(1200CS1200CT00291835)BE	wood (Nelson Mandela Rural) (Destination) - TWEEN POINTS WITHIN SUMMERSTAND AND HUMEWOOD.
1) AOECWDLB1495 2) Deric Media Management 2018344650 37	003) 3 7th Avenue, Newton Park, PORT ELIZABETH, 6045
<ul><li>4) not available New OL</li><li>6)</li></ul>	5) 1 x 6 (Seating) Gazette Number: PE6 (21 Sep 2018)
<ul><li>7.1.) Proposed List of Routes</li><li>7.1.1.) Tuck-Tuck</li></ul>	
7.1.1.1. Summerstrand (Nelson Mandela Rural) (Origin), Humer ECBRCWDTUKTUK001(1200CS1200CT00291835)BE	wood (Nelson Mandela Rural) (Destination) - TWEEN POINTS WITHIN SUMMERSTAND AND HUMEWOOD.
1) AOECWDLB1495 2) Deric Media Management 2018344650 39	003) 3 7th Avenue, Newton Park, PORT ELIZABETH, 6045
<ol> <li>4) not available New OL</li> <li>6)</li> </ol>	5) 1 x 6 (Seating) Gazette Number: PE6 (21 Sep 2018)
<ul><li>7.1.) Proposed List of Routes</li><li>7.1.1.) Tuck-Tuck</li></ul>	
7.1.1.1. Summerstrand (Nelson Mandela Rural) (Origin), Humev ECBRCWDTUKTUK001(1200CS1200CT00291835)BE	wood (Nelson Mandela Rural) (Destination) - TWEEN POINTS WITHIN SUMMERSTAND AND HUMEWOOD.
1) AOECWDLB1495 2) SAGLO AUTO (PTY)LTD 2015080722 47	03) 54 UNION ROAD, WALMER, PORT ELIZABETH, 6070
<ul><li>4) not available New OL</li><li>6)</li></ul>	5) 1 x 4 (Seating) Gazette Number: PE6 (21 Sep 2018)
<ul><li>7.1.) Proposed List of Routes</li><li>7.1.1.) Metered taxi</li></ul>	
1) AOECWDLB1495 2) MPUMELELO ZAMIZA 720401575708 84	2 3) 143 BUMBANA STREET, NU 4A MOTHERWELL, PORT ELIZABETH, 6001 PORT ELIZABETH AND DISTRICTS TAXI ASSOCIATION
<ol> <li>4) not available New OL</li> <li>6) PORT ELIZABETH AND DISTRICTS TAXI ASSOCIATION 801 CORNER HOUSE, MAIN STREET, PORT ELIZABETH, 6001</li> </ol>	5) 1 x 15 (Seating) Gazette Number: PE6 (21 Sep 2018)
<ul><li>7.1.) Proposed List of Routes</li><li>7.1.1.) Minibus taxi-type service</li></ul>	
7.1.1.1. NU6 Motherwell (Nelson Mandela Rural) (Origin), Griffin ecbrcwd038(3209UR320AG900045315)From NU6 taxi Grahamstown Rd through Swartkops, onto N2 freeway	n Street Taxi Rank (Port Elizabeth) (Destination) - rank, Weza Str, Motherwell into Nzunga Str onto M17 into old through to Griffen Str taxi rank and return via M17 into Nzunga Str ba Str into Nkcembe Str to Xhama str taxi rank, N12, Motherwell.
7.1.1.2. Njoli Square (Nelson Mandela Rural) (Origin), Griffin St ecbrcwd021(3209UO320AG900045298)From Njoli Squ	
	26

Commercial Rd,

Govan Mbeki Ave to Griffen Str Taxi Rank and return via Holland Str into Govan Mbeki Ave onto Settlers Freeway into Burman Road into Old Grahamstown Rd into Ferguson via Mendi Rd into Ngesi str into Ntshekisa Rd into Njoli Road to Njoli Square,Kwazakhele.

- 7.1.1.3. Griffin Street Taxi Rank (Port Elizabeth) (Origin), Mount Pleasant B(Urban) (Nelson Mandela Rural) (Destination) ecbrcwd044(320AG93209US00045347)From Griffen Str taxi rank, Holland Str into Govan Mbeki Ave onto Settlers freeway into Walmer Boulevard into 5th Ave into Villiers Rd into 6th Ave into Main Road (Walmer) into William Moffat Str into Harold Str (Charlo) into Walter Rd into Buffelsfontein Rd (Mount Pleasant) into Athlone Str into Cyrill Str taxi rank and return via High Str same route or Buffelsfontein, Walmer Boulevard, onto Settlers freeway, Strand Str to Griffen Str taxi rank.
- 7.1.1.4. XHAMA (Motherwell) (Origin), Griffin Street Taxi Rank (Port Elizabeth) (Destination) ecbrcwd040(3328W2320AG900045340)From Xhama Str taxi rank, NU12, Motherwell into Nkcembe str into Ngedle str into Addo rd onto N2 Freeway (Settlers) via Russell rd to Griffen str taxi rank and return via the same route.
- 7.1.1.5. Njoli Square (Nelson Mandela Rural) (Origin), Korsten (Nelson Mandela Rural) (Destination) ecbrcwd022(3209UO3200CY00045299)From Njoli Square, Kwazakhele along Njoli Rd into Ntshekisa Str into Chase Str into Keeton Str into Lindsay Rd into Standford Rd into Durban Rd taxi rank, Korsten and return via the same route.
- 7.1.1.6. NJOLI (Kwazakhele) (Origin), Engcobo (Destination) ecbrcwd058(332GEE31005D10045362)From Singlemen's Quarters taxi rank, Njoli rd, Kwazakhele into Ntshekisa Str into Ferguson Rd into old Grahamstown Rdn into Baxter Rd into Burman Rd onto N2 via Nanaga via Grahamstown, via Fort Beaufort via Seymour via Whittlesea via Queenstown via Cofimvaba to Engcobo High str taxi rank (pick up & drop off) and return via the same route.
- 7.1.1.7. NGONYAMA (Motherwell) (Origin), Uitenhage (Destination) ecbrcwd059(332KSP3100L900045363)From Ngxungxu taxi rank, NU1, Ngonyama str, Motherwell along Ngoyama str into Maku rd into Addo rd onto M20 onto M6 Despatch rd into Durban rd taxi rank, Uitenhage (pick up & drop off) and return via the same route.
- 7.1.1.8. Griffin Street Taxi Rank (Port Elizabeth) (Origin), Humansdorp (Destination) ecbrcwd062(320AG931008810045366)From Griffin Str taxi rank Holland Str into Govan Mbeki Ave onto Settlers Freeway, onto N2 via R330 to Hankey Main Rd taxi rank (pick up & drop off) proceed R330 to Meerblock taxi rank, Jeffreys Bay (pick up & drop off) back onto R330 onto R102 to Humansdorp taxi rank (pick up & drop off) and return via R102 onto N2 to Griffen Str taxi rank, Port Elizabeth.

1) AOECWDLB1495 86	2) FRIMPONG ADU GYAMFI 8008096044180	3) 5 5th Avenue, Walmer, Port Elizabeth, 6070	
4) not available	New OL	5) 1 x 4 (Seating)	
6)		Gazette Number: PE6 (21 Sep 2018)	
7.1.) Proposed List c	of Routes		
7.1.1.) Metered taxi			
ELIZABETH ECBRCWDI	I TO POINTS SITUATED WITHIN THE PR MCAB002(ECECBRCWDMCAB0128722)F LITAN AREA OF PORT ELIZABETH TO P(	N THE NELSON MANDELA METROPOLITAN AREA O OVINCE OF THE EASTERN CAPE AND RETURN ROM POINTS SITUATED WITHIN THE NELSON MAN DINTS SITUATED WITHIN THE PROVINCE OF THE E	IDELA
1) AOECWDLB1495 99	2) TOZAMILE NTSANGANA 850731527	9089 76 Mzwandile street, Joeslovo, Despatch, 6220	
4) not available	New OL	5) 1 x 6 (Seating)	
6)		Gazette Number: PE6 (21 Sep 2018)	
7.1.) Proposed List c			
7.1.1.) Charter servi	ce		
7.1.1.1. Nelson Mandela Metropolitan area (Origin), Nelson Mandela Metropolitan area (Destination) - ECBRCWDCHART001(3100P03100P000128167)FROM POINTS SITUATED WITHIN THE NELSON MANDELA METROPOLITAN AREA OF PORT ELIZABETH TO POINTS SITUATED WITHIN THE REPUBLIC OF SOUTH AFRICA AND RETURN.			
1) AOECWDLB1496 00	2) TIMOTHY OTIENO 8705086261183	<ol> <li>33 Askeaton, Mitchell Street, SouthEnd, PORT ELIZABETH, 6001</li> </ol>	
			27

4) not available 6)	New OL	5) 1 x 4 (Seating) Gazette Number:	PE6 (21 Sep 2018)
7.1.) Proposed List 7.1.1.) Charter ser			
ECBRCW	andela Metropolitan area (Origin), Nelson Mar DCHART001(3100P03100P000128167)FRO DLITAN AREA OF PORT ELIZABETH TO PC JRN.	M POINTS SITUATE	D WITHIN THÉ NELSON MANDELA
1) AOECWDLB149 01	6 2) TIMOTHY OTIENO 8705086261183	3) 33 Askeaton , M ELIZABETH, 60	/itchell Street, SouthEnd, PORT 01
<ol> <li>4) not available</li> <li>6)</li> </ol>	New OL	5) 1 x 4 (Seating) Gazette Number:	PE6 (21 Sep 2018)
7.1.) Proposed List 7.1.1.) Charter ser			
ECBRCW	ndela Metropolitan area (Origin), Nelson Maı DCHART001(3100P03100P000128167)FRO DLITAN AREA OF PORT ELIZABETH TO PO JRN.	M POINTS SITUATE	D WITHIN THE NELSON MANDELA
1) AOECWDLB149 08	6 2) Thobela Telfort Moyikwa 80090958670		et, Bloemendal, Port Elizabeth, 6001 TH AND DISTRICTS TAXI
,	New OL TH AND DISTRICTS TAXI ASSOCIATION OUSE, MAIN STREET, PORT ELIZABETH,	5) 1 x 15 (Seating)	PE6 (21 Sep 2018)
7.1.) Proposed List 7.1.1.) Minibus tax			
7.1.1.1. Griffin Stre ecbrcwd06 Freeway, o Jeffreys B	eet Taxi Rank (Port Elizabeth) (Origin), Huma 2(320AG931008810045366)From Griffin Str onto N2 via R330 to Hankey Main Rd taxi ran ay (pick up & drop off) back onto R330 onto F N2 to Griffen Str taxi rank, Port Elizabeth.	taxi rank Holland Str k (pick up & drop off)	into Govan Mbeki Ave onto Settlers proceed R330 to Meerblock taxi rank,
ecbrcwd03 Main Rd, M via Holland	o (Nelson Mandela Rural) (Origin), Griffin Stro 32(320079320AG900045309)From KwaNoxo Missionvale into Uitenhage Rd into Commerci d str onto Settlers Freeway into Commercial renhage Rd, Main Rd, Missionvale, Kleinskoo	lo Township taxi rank al Rd, into Govan Mt	s into old Uitenhage Rd through Kleinskool, beki Ave into Griffen Str taxi rank and return
ecbrcwd03 Grahamsto	erwell (Nelson Mandela Rural) (Origin), Griffin 88(3209UR320AG900045315)From NU6 taxi own Rd through Swartkops, onto N2 freeway Str into Nyara str into Kaulela Str into Tyityat	rank, Weza Str, Moth through to Griffen Str	nerwell into Nzunga Str onto M17 into old r taxi rank and return via M17 into Nzunga Str
Quarters ta Nanaga vi via Umtata	vazakhele) (Origin), Durban Metro (Destinatio axi rank, Njoli Rd, Kwazakhele into Ntshekisa a Grahamstown via Peddie via King William's a Main rank, York rd (drop off & pick up) via Q Port Shepstone via Empangeni to Beria Str	Str into Ferguson Ro Town via Komga via umbu (drop off) via N	d into old Grahamstown rd onto N2 via Butterworth (drop off) via Idutywa (drop off), Aount Frere via Mount Ayliff via Kokstad via
ecbrcwd02 Commerci	,	are, Kwazakhele alo	ng Njoli Rd`into Ntshekisa Str into
Ave onto S	eki Ave to Griffen Str Taxi Rank and return vi Settlers Freeway into Burman Road into Old C Rd into Ngesi str into Ntshekisa Rd into Njoli	Grahamstown Rd into	Ferguson
			28

- 7.1.1.6. NJOLI (Kwazakhele) (Origin), Engcobo (Destination) ecbrcwd058(332GEE31005D10045362)From Singlemen's Quarters taxi rank, Njoli rd, Kwazakhele into Ntshekisa Str into Ferguson Rd into old Grahamstown Rdn into Baxter Rd into Burman Rd onto N2 via Nanaga via Grahamstown, via Fort Beaufort via Seymour via Whittlesea via Queenstown via Cofimvaba to Engcobo High str taxi rank (pick up & drop off) and return via the same route.
- 7.1.1.7. GOVAN MBEKI (PE-Central) (Origin), UPE (Urban) (Nelson Mandela Rural) (Destination) ecbrcwd042(332AG83209UN00045342)From Griffen str taxi rank, Holland Str into Govan Mbeki Ave onto Settlers freeway into Humewood Dr into 2nd Ave into College Campus, into 3rd Ave into Erasmus dr into Admirelity Dr into University Drive and turn at UPE Entrance and return via the same route.
- 7.1.1.8. Griffin Street Taxi Rank (Port Elizabeth) (Origin), East London (Destination) ecbrcwd055(320AG931004U10045358)From Griffen Str taxi rank Holland Str into Govan Mbeki Avenue onto Settlers Freeway, N2 north via Colchester, via Grahamstown, via Beaufort Street taxi rank (drop off) via Peddie taxi rank (drop off) to Cathcart Str taxi rank, King William's Town (pick up & drop off) proceed onto N2 to Mdantsane, Qumza High Way taxi rank, East London (pick up & drop off) and return via the same route.
- 7.1.1.9. MKWENKWE (KwaDwesi) (Origin), Griffin Street Taxi Rank (Port Elizabeth) (Destination) ecbrcwd046(332EVB320AG900045349)From Mkwenkwe str taxi rank, Kwadwesi along Mkwenkwe str cross Uitenhage rd into Ralo str into Bethelsdorp rd into Uitenhage rd into Commercial rd into Govan Mbeki Ave into Griffen str taxi rank and return via the same route.
- AOECWDLB1496 2) M Nase 5202135751086
   S 3143 Eluphumiweni, Soweto On Sea, Port Elizabeth, 6001 PORT ELIZABETH AND DISTRICTS TAXI ASSOCIATION
   PORT ELIZABETH AND DISTRICTS TAXI ASSOCIATION 801 CORNER HOUSE, MAIN STREET, PORT ELIZABETH, 6001
   S 3143 Eluphumiweni, Soweto On Sea, Port Elizabeth, 6001 PORT ELIZABETH AND DISTRICTS TAXI ASSOCIATION
   S 1 x 13 (Seating)
   Gazette Number: PE6 (21 Sep 2018)

7.1.1.) Minibus taxi-type service

- 7.1.1.1. Griffin Street Taxi Rank (Port Elizabeth) (Origin), Walmer (Nelson Mandela Rural) (Destination) ecbrcwd045(320AG93200CH00045348)From Griffen Str taxi rank, Holland Str into Govan Mbeki Ave into Russell Rd via Cape Rd into Target Kloof Str into River Rd into 8th Ave into Main Road (Walmer) into 9th Ave cross Heugh Rd into Fountain Str to Fountain Str taxi rank and return via the same route, or via Heugh Rd into 6th Ave into Target Kloof, into Cape Rd, Russell Rd to Griffen Str taxi rank.
- 7.1.1.2. GOVAN MBEKI (PE-Central) (Origin), UPE (Urban) (Nelson Mandela Rural) (Destination) ecbrcwd042(332AG83209UN00045342)From Griffen str taxi rank, Holland Str into Govan Mbeki Ave onto Settlers freeway into Humewood Dr into 2nd Ave into College Campus, into 3rd Ave into Erasmus dr into Admirelity Dr into University Drive and turn at UPE Entrance and return via the same route.
- 7.1.1.3. Njoli Square (Nelson Mandela Rural) (Origin), Griffin Street Taxi Rank (Port Elizabeth) (Destination) ecbrcwd021(3209UO320AG900045298)From Njoli Square, Kwazakhele along Njoli Rd into Ntshekisa Str into Commercial Rd, Govan Mbeki Ave to Griffen Str Taxi Rank and return via Holland Str into Govan Mbeki Ave onto Settlers Freeway into Burman Road into Old Grahamstown Rd into Ferguson via Mendi Rd into Ngesi str into Ntshekisa Rd into Njoli Road to Njoli Square,Kwazakhele.
- 7.1.1.4. NU6 Motherwell (Nelson Mandela Rural) (Origin), Griffin Street Taxi Rank (Port Elizabeth) (Destination) ecbrcwd038(3209UR320AG900045315)From NU6 taxi rank, Weza Str, Motherwell into Nzunga Str onto M17 into old Grahamstown Rd through Swartkops, onto N2 freeway through to Griffen Str taxi rank and return via M17 into Nzunga Str into Weza Str into Nyara str into Kaulela Str into Tyityaba Str into Nkcembe Str to Xhama str taxi rank, N12, Motherwell.
- 7.1.1.5. NJOLI (Kwazakhele) (Origin), Siwalala Taxi Rank (Destination) ecbrcwd057(332GEE30014I10045360)From Singlemen's Quarters taxi rank, Njoli Rd, Kwazakhele into Ntshekisa Str into Ferguson Rd into old Grahamstown rd onto N2 via Nanaga via Grahamstown via Peddie via King William's Town via Komga via Butterworth (drop off) via Idutywa (drop off), via Umtata Main rank, York rd (pick up & drop off) and return via the same route.
- 7.1.1.6. NJOLI (Kwazakhele) (Origin), Engcobo (Destination) ecbrcwd058(332GEE31005D10045362)From Singlemen's Quarters taxi rank, Njoli rd, Kwazakhele into Ntshekisa Str into Ferguson Rd into old Grahamstown Rdn into Baxter Rd into Burman Rd onto N2 via Nanaga via Grahamstown, via Fort Beaufort via Seymour via Whittlesea via Queenstown via Cofimvaba to Engcobo High str taxi rank (pick up & drop off) and return via the same route.
- 7.1.1.7. KwaNoxolo (Nelson Mandela Rural) (Origin), Griffin Street Taxi Rank (Port Elizabeth) (Destination) ecbrcwd032(320079320AG900045309)From KwaNoxolo Township taxi rank into old Uitenhage Rd through Kleinskool, Main Rd, Missionvale into Uitenhage Rd into Commercial Rd, into Govan Mbeki Ave into Griffen Str taxi rank and return

via Holland str onto Settlers Freeway into Commercial Rd into Uitenhage Rd, Main Rd, Missionvale, Kleinskool to KwaNoxolo taxi rank.

- 7.1.1.8. Griffin Street Taxi Rank (Port Elizabeth) (Origin), Humansdorp (Destination)
  - ecbrcwd062(320AG931008810045366)From Griffin Str taxi rank Holland Str into Govan Mbeki Ave onto Settlers Freeway, onto N2 via R330 to Hankey Main Rd taxi rank (pick up & drop off) proceed R330 to Meerblock taxi rank, Jeffreys Bay (pick up & drop off) back onto R330 onto R102 to Humansdorp taxi rank (pick up & drop off) and return via R102 onto N2 to Griffen Str taxi rank, Port Elizabeth.

 AOECWDLB1496 2) MICHAEL ZOLANI NOZUKWA 33 7506165355081
 9911 Isaya Street, Walmer, PORT ELIZABETH, 6070 PORT ELIZABETH AND DISTRICTS TAXI ASSOCIATION
 not available New OL
 PORT ELIZABETH AND DISTRICTS TAXI ASSOCIATION 801 CORNER HOUSE, MAIN STREET, PORT ELIZABETH, 6001
 PORT ELIZABETH AND DISTRICTS TAXI ASSOCIATION 801 CORNER HOUSE, MAIN STREET, PORT ELIZABETH, 6001

7.1.) Proposed List of Routes

7.1.1.) Minibus taxi-type service

7.1.1.1. Griffin Street Taxi Rank (Port Elizabeth) (Origin), Humansdorp (Destination) ecbrcwd062(320AG931008810045366)From Griffin Str taxi rank Holland Str into Govan Mbeki Ave onto Settlers Freeway, onto N2 via R330 to Hankey Main Rd taxi rank (pick up & drop off) proceed R330 to Meerblock taxi rank, Jeffreys Bay (pick up & drop off) back onto R330 onto R102 to Humansdorp taxi rank (pick up & drop off) and return via R102 onto N2 to Griffen Str taxi rank, Port Elizabeth.

7.1.1.2. KwaNoxolo (Nelson Mandela Rural) (Origin), Griffin Street Taxi Rank (Port Elizabeth) (Destination) ecbrcwd032(320079320AG900045309)From KwaNoxolo Township taxi rank into old Uitenhage Rd through Kleinskool, Main Rd, Missionvale into Uitenhage Rd into Commercial Rd, into Govan Mbeki Ave into Griffen Str taxi rank and return via Holland str onto Settlers Freeway into Commercial Rd into Uitenhage Rd. Main Rd, Missionvale, Kleinskool to KwaNoxolo taxi rank.

- 7.1.1.3. Njoli Square (Nelson Mandela Rural) (Origin), Griffin Street Taxi Rank (Port Elizabeth) (Destination) ecbrcwd021(3209UO320AG900045298)From Njoli Square, Kwazakhele along Njoli Rd into Ntshekisa Str into Commercial Rd, Govan Mbeki Ave to Griffen Str Taxi Rank and return via Holland Str into Govan Mbeki Ave onto Settlers Freeway into Burman Road into Old Grahamstown Rd into Ferguson via Mendi Rd into Ngesi str into Ntshekisa Rd into Njoli Road to Njoli Square,Kwazakhele.
- 7.1.1.4. NJOLI (Kwazakhele) (Origin), Engcobo (Destination) ecbrcwd058(332GEE31005D10045362)From Singlemen's Quarters taxi rank, Njoli rd, Kwazakhele into Ntshekisa Str into Ferguson Rd into old Grahamstown Rdn into Baxter Rd into Burman Rd onto N2 via Nanaga via Grahamstown, via Fort Beaufort via Seymour via Whittlesea via Queenstown via Cofimvaba to Engcobo High str taxi rank (pick up & drop off) and return via the same route.
- 7.1.1.5. GOVAN MBEKI (PE-Central) (Origin), UPE (Urban) (Nelson Mandela Rural) (Destination) ecbrcwd042(332AG83209UN00045342)From Griffen str taxi rank, Holland Str into Govan Mbeki Ave onto Settlers freeway into Humewood Dr into 2nd Ave into College Campus, into 3rd Ave into Erasmus dr into Admirelity Dr into University Drive and turn at UPE Entrance and return via the same route.
- 7.1.1.6. NU6 Motherwell (Nelson Mandela Rural) (Origin), Griffin Street Taxi Rank (Port Elizabeth) (Destination) ecbrcwd038(3209UR320AG900045315)From NU6 taxi rank, Weza Str, Motherwell into Nzunga Str onto M17 into old Grahamstown Rd through Swartkops, onto N2 freeway through to Griffen Str taxi rank and return via M17 into Nzunga Str into Weza Str into Nyara str into Kaulela Str into Tyityaba Str into Nkcembe Str to Xhama str taxi rank, N12, Motherwell.
- 7.1.1.7. Griffin Street Taxi Rank (Port Elizabeth) (Origin), Mount Pleasant B(Urban) (Nelson Mandela Rural) (Destination) ecbrcwd044(320AG93209US00045347)From Griffen Str taxi rank, Holland Str into Govan Mbeki Ave onto Settlers freeway into Walmer Boulevard into 5th Ave into Villiers Rd into 6th Ave into Main Road (Walmer) into William Moffat Str into Harold Str (Charlo) into Walter Rd into Buffelsfontein Rd (Mount Pleasant) into Athlone Str into Cyrill Str taxi rank and return via High Str same route or Buffelsfontein, Walmer Boulevard, onto Settlers freeway, Strand Str to Griffen Str taxi rank.
- 7.1.1.8. Griffin Street Taxi Rank (Port Elizabeth) (Origin), East London (Destination) ecbrcwd055(320AG931004U10045358)From Griffen Str taxi rank Holland Str into Govan Mbeki Avenue onto Settlers Freeway, N2 north via Colchester, via Grahamstown, via Beaufort Street taxi rank (drop off) via Peddie taxi rank (drop off) to Cathcart Str taxi rank, King William's Town (pick up & drop off) proceed onto N2 to Mdantsane, Qumza High Way taxi rank, East London (pick up & drop off) and return via the same route.
- 7.1.1.9. NJOLI (Kwazakhele) (Origin), Durban Metro (Destination) ecbrcwd056(332GEE21004R10045359)From Singlemen's

Quarters taxi rank, Njoli Rd, Kwazakhele into Ntshekisa Str into Ferguson Rd into old Grahamstown rd onto N2 via Nanaga via Grahamstown via Peddie via King William's Town via Komga via Butterworth (drop off) via Idutywa (drop off), via Umtata Main rank, York rd (drop off & pick up) via Qumbu (drop off) via Mount Frere via Mount Ayliff via Kokstad via Hardin via Port Shepstone via Empangeni to Beria Str taxi rank, Durban (pick up & drop off) and return via the same route.

36	8203185305085 w OL	<ol> <li>77 Zamukulungi: ELIZABETH, 62</li> <li>1 x 7 (Seating)</li> <li>Gazette Number:</li> </ol>	sa street, Motherwell Nu2, PORT 11 PE6 (21 Sep 2018)
0)		Gazelle Number.	FE0 (21 Sep 2010)
<ul><li>7.1.) Proposed List of Ro</li><li>7.1.1.) Metered taxi</li></ul>	utes		
ELIZABETH TO ECBRCWDMCA	POINTS SITUATED WITHIN THE PROV B002(ECECBRCWDMCAB0128722)FRO N AREA OF PORT ELIZABETH TO POIN	/INCE OF THE EAS OM POINTS SITUA	
, , , ,	MONDE WELLINGTON KLAAS 6601035522084		et, NU 2 Motherwell, PORT 11 PORT ELIZABETH UNCEDO ASSOCIATION
6) PORT ELIZABETH UN	w OL ICEDO SERVICE TAXI ASSOCIATION reet, Port Elizabeth, 6001	5) 1 x 15 (Seating) Gazette Number:	
<ul><li>7.1.) Proposed List of Ro</li><li>7.1.1.) Minibus taxi-type</li></ul>			
ecbrcwd443(320 Ntshekisa Rd, in up) via Knysna, I Mosselbay, Bill J	Nelson Str taxi rank (drop off & pick up) v Jeffrey Dr taxi rank (drop off & pick up) via	nk, Kwazakhele alo nsdorp, via Plettenb via George, Cradocł a Riversdale, via Riv	nd Daku Rd, into Struandale Rd, into erg Bay, Skosana taxi rank, (drop off & pick
ecbrcwd444(320 onto the N2 Free via Aliwal North,	eway, then onto the R67 via Whittlesea ta	nk, Kwazakhele dov axi rank (drop off & p sburg, via Bloemfon	vn Daku Rd then onto the M17 into Addo Rd bick up) via Queenstown, turn onto the N6 tein, via Kroonstad, via Ventersburg then

7.1.1.3. Njoli Square (Nelson Mandela Rural) (Origin), East London (Destination) - ecbrcwd445(3209UO31004U10045902)From Njoli taxi rank, Kwazakhele down Daku Rd then onto the M17 into Addo Rd onto the N2 via Ncanaha onto the R72 via Alexandria taxi rank (drop off & pick up) via Kenton-on-sea taxi rank (drop off & pick up) via Port Alfred taxi rank (drop off & pick up) proceed to North Str taxi rank, East London (drop off & pick up) and return via the same route.

M17 then into Daku Rd to Njoli taxi rank, Kwazakhele, Port Elizabeth.

Noupoort, via Middelburg, via Cradock then onto the N10 via Cookhouse, via Paterson, onto the N2, into Addo Rd, onto

- 7.1.1.4. Njoli Square (Nelson Mandela Rural) (Origin), Umtata (Destination) ecbrcwd448(3209UO3100L110045905)From Njoli taxi rank, Kwazakhele down Daku Rd then onto the M17 into Addo Rd onto the N2 via Grahamstown, Raglan Str taxi rank (drop off & pick up) via Peddie taxi rank (drop off & pick up) via King William's Town, Market Square taxi rank (drop off & pick up) via Komga via Butterworth, Grubb Str taxi rank (drop off & pick up) then via Idutywa to Eagle Str taxi rank, Umtata (drop off & pick up) and return via the same route.
- 7.1.1.5. Port Elizabeth (Origin), Port Elizabeth (Destination) ecbrcwd428(3100NP3100NP00045875)From NU2 taxi rank, Motherwell turn into Ngonyama Rd, then into Maku Rd into Addo Rd into NU2, turn left to city off ramp M4 to Sidon Str into Darling Str into Govan Mbeki Ave, turn into Cawood Str, North End and return via the same route.
- 7.1.1.6. Port Elizabeth (Origin), Uitenhage (Destination) ecbrcwd429(3100NP3100L900045876)From Njoli Square taxi rank, Kwazakhele up Daku Rd, into Struandale Rd into Spondo Str into Uitenhage Rd via Despatch then join Algoa Rd turn into Drostdy Str into Constitution Rd taxi rank, Uitenhage and return via Kwamagxaki Ralo Str then Koyana Str into Njoli Rd to Njoli Square taxi rank.

- 7.1.1.7. Port Elizabeth (Origin), Port Elizabeth (Destination) ecbrcwd433(3100NP3100NP00045881)From Ngonyama taxi rank, Motherwell into Ngonyama Rd into Maku Rd into Addo Rd onto the N2 turn left to Kempston Rd off ramp up CJ Langenhoven Rd into Cape Rd into William Moffett Rd into Buffelsfontein Rd proceed till end of the Road at the Chinese Shop (Mount Pleasant) and return via the same route.
- 7.1.1.8. Port Elizabeth (Origin), Port Elizabeth (Destination) ecbrcwd434(3100NP3100NP00045883)From Ngonyama taxi rank, Motherwell into Ngonyama Rd into Maku Rd into Addo Rd onto the N2 turn left to city off ramp M4 turn left to Humewood then into University Rd proceed to UPE Entrance, Summerstrand (drop off only) and return via the same route.
- 7.1.1.9. Port Elizabeth (Origin), Port Elizabeth (Destination) ecbrcwd435(3100NP3100NP00045884)From Ngonyama taxi rank, Motherwell into Ngonyama Rd into Maku Rd into Addo Rd onto the N2 turn left to Kempston Rd off ramp up CJ Langenhoven Rd turn left to Greenacres Shopping Complex taxi rank and return via the same Route

1) AOECWDLB1496 50	2) MONDE WELLINGTON KLAAS 6601035522084	, ,	et, NU 2 Motherwell, PORT 11 PORT ELIZABETH UNCEDO
		SERVICE TAXI	ASSOCIATION
<ol><li>not available</li></ol>	New OL	5) 1 x 15 (Seating)	
6) PORT ELIZABETH	I UNCEDO SERVICE TAXI ASSOCIATION	Gazette Number:	PE6 (21 Sep 2018)
P.O. Box 145, Mai	n street, Port Elizabeth, 6001		

- 7.1.1.) Minibus taxi-type service
- 7.1.1.1. Port Elizabeth (Origin), Port Elizabeth (Destination) ecbrcwd435(3100NP3100NP00045884)From Ngonyama taxi rank, Motherwell into Ngonyama Rd into Maku Rd into Addo Rd onto the N2 turn left to Kempston Rd off ramp up CJ Langenhoven Rd turn left to Greenacres Shopping Complex taxi rank and return via the same Route
- 7.1.1.2. Njoli Square (Nelson Mandela Rural) (Origin), Khayelitsha (Khayelitsha) (Destination) ecbrcwd443(3209UO4200P910045899)From Njoli taxi rank, Kwazakhele alond Daku Rd, into Struandale Rd, into Ntshekisa Rd, into Uitenhage Rd onto the N2, via Humansdorp, via Plettenberg Bay, Skosana taxi rank, (drop off & pick up) via Knysna, Nelson Str taxi rank (drop off & pick up) via George, Cradock Str taxi rank (drop off & pick up) via Mosselbay, Bill Jeffrey Dr taxi rank (drop off & pick up) via Riversdale, via Riviersonderend, via Swellendam, via Caledon, via Grabouw via Somerset West proceed to the Khayelitsha taxi rank, Cape Town (drop off & pick up) and return via the same route.
- 7.1.1.3. Port Elizabeth (Origin), Port Elizabeth (Destination) ecbrcwd433(3100NP3100NP00045881)From Ngonyama taxi rank, Motherwell into Ngonyama Rd into Maku Rd into Addo Rd onto the N2 turn left to Kempston Rd off ramp up CJ Langenhoven Rd into Cape Rd into William Moffett Rd into Buffelsfontein Rd proceed till end of the Road at the Chinese Shop (Mount Pleasant) and return via the same route.
- 7.1.1.4. Port Elizabeth (Origin), Port Elizabeth (Destination) ecbrcwd434(3100NP3100NP00045883)From Ngonyama taxi rank, Motherwell into Ngonyama Rd into Maku Rd into Addo Rd onto the N2 turn left to city off ramp M4 turn left to Humewood then into University Rd proceed to UPE Entrance, Summerstrand (drop off only) and return via the same route.
- 7.1.1.5. Port Elizabeth (Origin), Port Elizabeth (Destination) ecbrcwd428(3100NP3100NP00045875)From NU2 taxi rank, Motherwell turn into Ngonyama Rd, then into Maku Rd into Addo Rd into NU2, turn left to city off ramp M4 to Sidon Str into Darling Str into Govan Mbeki Ave, turn into Cawood Str, North End and return via the same route.
- 7.1.1.6. Port Elizabeth (Origin), Uitenhage (Destination) ecbrcwd429(3100NP3100L900045876)From Njoli Square taxi rank, Kwazakhele up Daku Rd, into Struandale Rd into Spondo Str into Uitenhage Rd via Despatch then join Algoa Rd turn into Drostdy Str into Constitution Rd taxi rank, Uitenhage and return via Kwamagxaki Ralo Str then Koyana Str into Njoli Rd to Njoli Square taxi rank.
- 7.1.1.7. Njoli Square (Nelson Mandela Rural) (Origin), Umtata (Destination) ecbrcwd448(3209UO3100L110045905)From Njoli taxi rank, Kwazakhele down Daku Rd then onto the M17 into Addo Rd onto the N2 via Grahamstown, Raglan Str taxi rank (drop off & pick up) via Peddie taxi rank (drop off & pick up) via King William's Town, Market Square taxi rank (drop off & pick up) via Komga via Butterworth, Grubb Str taxi rank (drop off & pick up) then via Idutywa to Eagle Str taxi rank, Umtata (drop off & pick up) and return via the same route.
- 7.1.1.8. Njoli Square (Nelson Mandela Rural) (Origin), Johannesburg Other (Johannesburg South) (Destination) ecbrcwd444(3209UO12059J10045901)From Njoli taxi rank, Kwazakhele down Daku Rd then onto the M17 into Addo Rd onto the N2 Freeway, then onto the R67 via Whittlesea taxi rank (drop off & pick up) via Queenstown, turn onto the N6 via Aliwal North, via Rouxville, via Smithfield, via Reddersburg, via Bloemfontein, via Kroonstad, via Ventersburg then proceed to the Park Station taxi rank, Johannesburg (drop off & pick up) and return via Colesburg, onto the N9, via Noupoort, via Middelburg, via Cradock then onto the N10 via Cookhouse, via Paterson, onto the N2, into Addo Rd, onto M17 then into Daku Rd to Njoli taxi rank, Kwazakhele, Port Elizabeth.
- 7.1.1.9. Njoli Square (Nelson Mandela Rural) (Origin), East London (Destination) ecbrcwd445(3209UO31004U10045902)From

Njoli taxi rank, Kwazakhele down Daku Rd then onto the M17 into Addo Rd onto the N2 via Ncanaha onto the R72 via Alexandria taxi rank (drop off & pick up) via Kenton-on-sea taxi rank (drop off & pick up) via Port Alfred taxi rank (drop off & pick up) proceed to North Str taxi rank, East London (drop off & pick up) and return via the same route.

- 1) AOECWDLB1496 2) Michael Eric Daniels 7202205719086 51
- 4) not available New OL
- 6) GRAHAMSTOWN TAXI ASSOCIATION 7 LINK STREET, GRAHAMSTOWN, GRAHAMSTOWN, 6140

7.1.1.) Minibus taxi-type service

3) 6 HELLIER STREET, GRAHAMSTOWN, 6139 GRAHAMSTOWN TAXI ASSOCIATION
5) 1 x 12 (Seating)
Gazette Number: PE6 (21 Sep 2018)

- 7.1.1.1. Grahamstown (Origin), Khayelitsha (Khayelitsha) (Destination) ecbrcwd088(31006E4200P910045449)From taxi rank, Link str, Grahamstown into Beaufort str onto N2 freeway via Colchester via Port Elizabeth via Hankey via Humansdorp via N2 Freeway via Kwanothula taxi rank, Plettenberg Bay (pick up & drop off) via taxi rank into Nielson Str, Knysna (pick up & drop off) via Thembalethu taxi rank, George (pick up & drop off) via Kwanonqaba taxi rank, Mossel Bay (pick up & drop off) proceed to Khayelitsha taxi rank, Cape Town (pick up & drop off) and return via the same route.
- 7.1.1.2. Grahamstown (Origin), Johannesburg Taxi Rank (Destination) ecbrcwd096(31006E1000Z310045458)From taxi rank, Link str, Grahamstown via Beaufort str via Raglan rd onto N2 freeway via Fort Beaufort via Seymore via Whittlesea, Queenstown via Jamestown via Aliwal North via Rouxville, via Bloemfontein proceed to Park Station taxi rank, Johannesburg (pick up & drop off) and return via the same route.
- 7.1.1.3. Grahamstown (Origin), Mdantsane (East London) (Destination) ecbrcwd098(31006E3204IW10045461)From taxi rank, Link str, Grahamstown via Beaufort str via Raglan rd onto N2 freeway via Peddie via King William's Town proceed to Highway taxi rank, Mdantsane, East London (pick up & drop off) and return via the same route.
- 7.1.1.4. Grahamstown (Origin), Grahamstown (Destination) ecbrcwd086(31006E31006E00045447)1. From Queen Str taxi rank into Chapel Str into Beaufort Str and Raglan Rd into Albert Rd into "A" Street into Kenya into "B" Street into "D" Street then into Newtown Extension into Raglan Rd and return via the same route.

2. From Queen Str taxi rank into Chapel Str into Beaufort Str and Raglan Rd into Albert Rd into Mandela Rd -Tantyi, turn into Ncame Str, Joza into Sani Str, Extension 5, 6, 7 and 8, then turn into Vellem Str into Nompondo and return via the same route.

3. From Queen Str taxi rank into Chapel Str into Beaufort Str and Raglan Rd into Albert Rd into "B" Street into "D" Street then into Newtown Extension into Raglan Rd and return via the same route.

1) AOECWDLB1496	2) RIAAN MOOLMAN 8202235043084	3) 12 Nicolette roa	d, LORAINE, PORT ELIZABETH, 6070
<ul><li>4) not available</li></ul>	New OL	5) 1 x 4 (Seating)	
6)		Gazette Number:	PE6 (21 Sep 2018)

7.1.) Proposed List of Routes

7.1.1.) Metered taxi

7.1.1.1. Area of Operation - FROM POINTS SITUATED WITHIN THE NELSON MANDELA METROPOLITAN AREA OF PORT ELIZABETH TO POINTS SITUATED WITHIN THE PROVINCE OF THE EASTERN CAPE AND RETURN. -ECBRCWDMCAB002(ECECBRCWDMCAB0128722)FROM POINTS SITUATED WITHIN THE NELSON MANDELA METROPOLITAN AREA OF PORT ELIZABETH TO POINTS SITUATED WITHIN THE PROVINCE OF THE EASTERN CAPE AND RETURN.

1) AOECWDLB1496 2) HUBB HOLDINGS 201543316407 54	<li>407 ELMDOR BEACH ROAD, HUMEWOOD, PORT ELIZABETH, 6001</li>
<ul><li>4) not available New OL</li><li>6)</li></ul>	5) 1 x 2 (Seating) Gazette Number: PE6 (21 Sep 2018)
7.1.) Proposed List of Routes	

7.1.1.) Tuck-Tuck

7.1.1.1. Summerstrand (Nelson Mandela Rural) (Origin), Humewood (Nelson Mandela Rural) (Destination) -ECBRCWDTUKTUK001(1200CS1200CT00291835)BETWEEN POINTS WITHIN SUMMERSTAND AND HUMEWOOD.

<sup>7.1.)</sup> Proposed List of Routes

1) AOECWDLB1496 2) ONTIME PROJECTS 200407691623 57	3) PO BOX 50018, COLLEEN GLEN, PORT ELIZABETH, 6018
<ul><li>4) not available New OL</li><li>6)</li></ul>	5) 1 x 21 (Seating) Gazette Number: PE6 (21 Sep 2018)
<ul><li>7.1.) Proposed List of Routes</li><li>7.1.1.) Charter service</li></ul>	
7.1.1.1. Nelson Mandela Metropolitan area (Origin), Nelson Ma ECBRCWDCHART001(3100P03100P000128167)FRC	ndela Metropolitan area (Destination) - DM POINTS SITUATED WITHIN THE NELSON MANDELA DINTS SITUATED WITHIN THE REPUBLIC OF SOUTH AFRICA
1) AOECWDLB1496 2) ONTIME PROJECTS 200407691623	3) PO BOX 50018, COLLEEN GLEN, PORT ELIZABETH,
58 4) not available New OL	6018 5) 1 x 21 (Seating)
6)	Gazette Number: PE6 (21 Sep 2018)
<ul><li>7.1.) Proposed List of Routes</li><li>7.1.1.) Charter service</li></ul>	
	ndela Metropolitan area (Destination) - DM POINTS SITUATED WITHIN THE NELSON MANDELA DINTS SITUATED WITHIN THE REPUBLIC OF SOUTH AFRICA
1) AOECWDLB1496 2) ONTIME PROJECTS 200407691623 59	3) PO BOX 50018, COLLEEN GLEN, PORT ELIZABETH, 6018
4) not available New OL 6)	5) 1 x 42 (Seating) Gazette Number: PE6 (21 Sep 2018)
<ul><li>7.1.) Proposed List of Routes</li><li>7.1.1.) Charter service</li></ul>	
	ndela Metropolitan area (Destination) - DM POINTS SITUATED WITHIN THE NELSON MANDELA DINTS SITUATED WITHIN THE REPUBLIC OF SOUTH AFRICA
1) AOECWDLB1496 2) ONTIME PROJECTS 200407691623	3) PO BOX 50018, COLLEEN GLEN, PORT ELIZABETH,
60	6018
<ul><li>4) not available New OL</li><li>6)</li></ul>	5) 1 x 21 (Seating) Gazette Number: PE6 (21 Sep 2018)
<ul><li>7.1.) Proposed List of Routes</li><li>7.1.1.) Charter service</li></ul>	
	ndela Metropolitan area (Destination) - M POINTS SITUATED WITHIN THE NELSON MANDELA DINTS SITUATED WITHIN THE REPUBLIC OF SOUTH AFRICA
1) AOECWDLB1496 2) ONTIME PROJECTS 200407691623	3) PO BOX 50018, COLLEEN GLEN, PORT ELIZABETH,
61 4) not available New OL 6)	6018 5) 1 x 30 (Seating) Gazette Number: PE6 (21 Sep 2018)
7.1.) Proposed List of Routes	
7.1.1.) Charter service	ndela Matropolitan area (Destination)
7.1.1.1. Nelson Mandela Metropolitan area (Origin), Nelson Ma	ndela Metropolitan area (Destination) - 34

ECBRCWDCHART001(3100P03100P000128167)FROM POINTS SITUATED WITHIN THE NELSON MANDELA METROPOLITAN AREA OF PORT ELIZABETH TO POINTS SITUATED WITHIN THE REPUBLIC OF SOUTH AFRICA AND RETURN.

1) AOECWDLB1490 62	6 2) ONTIME PROJECTS 200407691623	3) PO BOX 50018, COLLEEN GLEN, PORT ELIZABETH, 6018
<ol> <li>4) not available</li> <li>6)</li> </ol>	New OL	5) 1 x 21 (Seating) Gazette Number: PE6 (21 Sep 2018)
0)		Gazette Nulliber. PE0 (21 Sep 2010)
7.1.) Proposed List 7.1.1.) Charter serv		
ECBRCWE	DLITAN AREA OF PORT ELIZABETH TO PO	INDELA METROPOLITAN AREA (DESTINATION) - DM POINTS SITUATED WITHIN THE NELSON MANDELA OINTS SITUATED WITHIN THE REPUBLIC OF SOUTH AFRICA
1) AOECWDLB1490 63	6 2) ONTIME PROJECTS 200407691623	3) PO BOX 50018, COLLEEN GLEN, PORT ELIZABETH, 6018
<ol> <li>4) not available</li> <li>6)</li> </ol>	New OL	5) 1 x 21 (Seating) Gazette Number: PE6 (21 Sep 2018)
7.1.) Proposed List	of Routes	
7.1.1.) Charter serv	vice	
ECBRCWE	DLITAN AREÀ OF PORT ELIZABETH TO PO	andela Metropolitan area (Destination) - DM POINTS SITUATED WITHIN THE NELSON MANDELA OINTS SITUATED WITHIN THE REPUBLIC OF SOUTH AFRICA
1) AOECWDLB149	6 2) DUNGULANI TRADING 2008064928	233) PO BOX 4194. KWANOBUHLE. UITENHAGE. 6242
66	, 	
<ol> <li>4) not available</li> <li>6)</li> </ol>	New OL	5) 1 x 21 (Seating) Gazette Number: PE6 (21 Sep 2018)
7.1.) Proposed List 7.1.1.) Charter serv		
7.1.1.1. Uitenhage SITUATED	(Origin), Uitenhage (Destination) - ECBRCV	VDCHART004(3100L93100L900128177)FROM POINTS DPOLITAN AREA OF UITENHAGE TO POINTS SITUATED ETURN.
1) AOECWDLB1490 71	6 2) V MKOHLI 4508215465087	3) 11 MGALAGALA STREET, KWADWESI, PORT ELIZABETH, 6001
<ul><li>4) not available</li><li>6)</li></ul>	New OL	5) 1 x 28 (Seating) Gazette Number: PE6 (21 Sep 2018)
7.1.) Proposed List		
7.1.1.) Charter serv		
ECBRCWE	DLITAN AREÀ OF PORT ELIZABETH TO PO	Indela Metropolitan area (Destination) - DM POINTS SITUATED WITHIN THE NELSON MANDELA OINTS SITUATED WITHIN THE REPUBLIC OF SOUTH AFRICA
1) AOECWDLB1490 73	6 2) L Mapakati 3401305132083	<ol> <li>11 Fife Avenue, Rowallan Park, PORT ELIZABETH, 6025 PORT ELIZABETH AND DISTRICTS TAXI ASSOCIATION</li> </ol>
4) not available	New OL	5) 1 x 13 (Seating)
6)		Gazette Number: PF6 (21 Sep 2018)
		35

Calotto Hambon. . Lo (L. 1000 Lo 10)

ς,

7.1.) Proposed List of Routes

7.1.1.) Minibus taxi-type service

- 7.1.1.1. NJOLI (Kwazakhele) (Origin), Engcobo (Destination) ecbrcwd058(332GEE31005D10045362)From Singlemen's Quarters taxi rank, Njoli rd, Kwazakhele into Ntshekisa Str into Ferguson Rd into old Grahamstown Rdn into Baxter Rd into Burman Rd onto N2 via Nanaga via Grahamstown, via Fort Beaufort via Seymour via Whittlesea via Queenstown via Cofimvaba to Engcobo High str taxi rank (pick up & drop off) and return via the same route.
- 7.1.1.2. Griffin Street Taxi Rank (Port Elizabeth) (Origin), Humansdorp (Destination) ecbrcwd062(320AG931008810045366)From Griffin Str taxi rank Holland Str into Govan Mbeki Ave onto Settlers Freeway, onto N2 via R330 to Hankey Main Rd taxi rank (pick up & drop off) proceed R330 to Meerblock taxi rank, Jeffreys Bay (pick up & drop off) back onto R330 onto R102 to Humansdorp taxi rank (pick up & drop off) and return via R102 onto N2 to Griffen Str taxi rank, Port Elizabeth.
- 7.1.1.3. NJOLI (Kwazakhele) (Origin), Durban Metro (Destination) ecbrcwd056(332GEE21004R10045359)From Singlemen's Quarters taxi rank, Njoli Rd, Kwazakhele into Ntshekisa Str into Ferguson Rd into old Grahamstown rd onto N2 via Nanaga via Grahamstown via Peddie via King William's Town via Komga via Butterworth (drop off) via Idutywa (drop off), via Umtata Main rank, York rd (drop off & pick up) via Qumbu (drop off) via Mount Frere via Mount Ayliff via Kokstad via Hardin via Port Shepstone via Empangeni to Beria Str taxi rank, Durban (pick up & drop off) and return via the same route.
- 7.1.1.4. Griffin Street Taxi Rank (Port Elizabeth) (Origin), East London (Destination) ecbrcwd055(320AG931004U10045358)From Griffen Str taxi rank Holland Str into Govan Mbeki Avenue onto Settlers Freeway, N2 north via Colchester, via Grahamstown, via Beaufort Street taxi rank (drop off) via Peddie taxi rank (drop off) to Cathcart Str taxi rank, King William's Town (pick up & drop off) proceed onto N2 to Mdantsane, Qumza High Way taxi rank, East London (pick up & drop off) and return via the same route.
- 7.1.1.5. Griffin Street Taxi Rank (Port Elizabeth) (Origin), Mount Pleasant B(Urban) (Nelson Mandela Rural) (Destination) ecbrcwd044(320AG93209US00045347)From Griffen Str taxi rank, Holland Str into Govan Mbeki Ave onto Settlers freeway into Walmer Boulevard into 5th Ave into Villiers Rd into 6th Ave into Main Road (Walmer) into William Moffat Str into Harold Str (Charlo) into Walter Rd into Buffelsfontein Rd (Mount Pleasant) into Athlone Str into Cyrill Str taxi rank and return via High Str same route or Buffelsfontein, Walmer Boulevard, onto Settlers freeway, Strand Str to Griffen Str taxi rank.
- 7.1.1.6. GOVAN MBEKI (PE-Central) (Origin), UPE (Urban) (Nelson Mandela Rural) (Destination) ecbrcwd041(332AG83209UN00045341)From Griffen str taxi rank, Holland Str into Govan Mbeki Ave onto Settlers Freeway into Humewood Dr into Admirelity Dr into University Dr and turn at UPE Entrance and return via the same route.
- 7.1.1.7. Njoli Square (Nelson Mandela Rural) (Origin), Griffin Street Taxi Rank (Port Elizabeth) (Destination) ecbrcwd021(3209UO320AG900045298)From Njoli Square, Kwazakhele along Njoli Rd into Ntshekisa Str into Commercial Rd, Govan Mbeki Ave to Griffen Str Taxi Rank and return via Holland Str into Govan Mbeki Ave onto Settlers Freeway into Burman Road into Old Grahamstown Rd into Ferguson via Mendi Rd into Ngesi str into Ntshekisa Rd into Njoli Road to Njoli Square,Kwazakhele.
- 7.1.1.8. NU6 Motherwell (Nelson Mandela Rural) (Origin), Griffin Street Taxi Rank (Port Elizabeth) (Destination) ecbrcwd038(3209UR320AG900045315)From NU6 taxi rank, Weza Str, Motherwell into Nzunga Str onto M17 into old Grahamstown Rd through Swartkops, onto N2 freeway through to Griffen Str taxi rank and return via M17 into Nzunga Str into Weza Str into Nyara str into Kaulela Str into Tyityaba Str into Nkcembe Str to Xhama str taxi rank, N12, Motherwell.
- 7.1.1.9. KwaNoxolo (Nelson Mandela Rural) (Origin), Griffin Street Taxi Rank (Port Elizabeth) (Destination) ecbrcwd032(320079320AG900045309)From KwaNoxolo Township taxi rank into old Uitenhage Rd through Kleinskool, Main Rd, Missionvale into Uitenhage Rd into Commercial Rd, into Govan Mbeki Ave into Griffen Str taxi rank and return via Holland str onto Settlers Freeway into Commercial Rd into Uitenhage Rd, Main Rd, Missionvale, Kleinskool to KwaNoxolo taxi rank.

6201

5) 1 x 4 (Seating)

1)	AOECWDLB1496	2)	NKOSINATHI LIMROD ZWENI
	75		8008026030085

4) not available New OL

6)

7.1.) Proposed List of Routes

7.1.1.) Metered taxi

7.1.1.1. Area of Operation - FROM POINTS SITUATED WITHIN THE NELSON MANDELA METROPOLITAN AREA OF PORT ELIZABETH TO POINTS SITUATED WITHIN THE PROVINCE OF THE EASTERN CAPE AND RETURN. -ECBRCWDMCAB002(ECECBRCWDMCAB0128722)FROM POINTS SITUATED WITHIN THE NELSON MANDELA

36

3) 37 Mkhiwane Street, KWADWESI, PORT ELIZABETH,

Gazette Number: PE6 (21 Sep 2018)

# METROPOLITAN AREA OF PORT ELIZABETH TO POINTS SITUATED WITHIN THE PROVINCE OF THE EASTERN CAPE AND RETURN.

5) 1 x 15 (Seating)

Gazette Number: PE6 (21 Sep 2018)

- 1) AOECWDLB1496 2) SIMPIWE, ELLIOT ZATU 70122562500833) 42 MIMOSA ROAD, FAIRVIEW, PORT ELIZABETH, 84 6070 Western Suburbs Taxi Association
- 4) not available New OL
- 6) Western Suburbs Taxi Association Highfield Road Kempstone Motors, Port Elizabeth , Port Elizabeth , 6001
- 7.1.) Proposed List of Routes

7.1.1.) Minibus taxi-type service

- 7.1.1.1. Greenbushes (Nelson Mandela Rural) (Origin), Korsten (Nelson Mandela Rural) (Destination) ecbrcwd001(3209U33200CY00045270)From Kuyga taxi rank, Greenbushes into Old Cape Rd onto Freeway (N2), into Disa Ave into Burt Dr into Kempston Rd into Durban Rd, into Cottrell Str into taxi rank on the corner of Cottrell Str and Highfield Rd, Korsten and return via the same route.
- 7.1.1.2. Korsten (Nelson Mandela Rural) (Origin), Korsten (Nelson Mandela Rural) (Destination) ecbrcwd002(3200CY3200CY00045271)From taxi rank on the corner of Cottrell Str and Highfield Rd, Korsten into Cottrell Str into Durban Rd into Kempston Rd into Burt Dr into Disa Ave into Warbler Str (or from taxi rank into Highfield Rd into Ablett Str into Standford Rd onto N2 in Warbler Str – no pick up) to Westering area and return via Boshoff Str onto the Freeway (N2) into Disa Ave into Burt Drive into Kempston Rd into Durban Rd into Cottrell Str into the taxi rank on the corner of Cottrell Str and Highfield Road, Korsten.
- 7.1.1.3. COTTERELL (Korsten) (Origin), Draaifontein (Nelson Mandela Rural) (Destination) ecbrcwd003(332I363209U800045272)From taxi rank on the corner of Cottrell Str and Highfield Rd, Korsten into Cottrell Str into Durban Rd into Kempston Rd into Burt Dr into Disa Ave onto Freeway (N2), (or from taxi rank into Highfield Rd into Ablett Str into Standford Rd onto N2 Freeway – no pick up) left at turn-off to Kragga Kamma Rd, via Sunridge Park, Lorraine, Theescombe, Richmond, Lakeside, Colleen Glen to Seaview and Draaifontein area and return via the same route or

Return via Colleen Glen, Lakeside, Richmond, Theescombe, Lorraine, Sunridge Park into Kragga Kamma Rd onto Old Cape Road via Newton Park, Greenacres, down Langenhoven Dr into Kempston Rd into Durban Rd into Cottrell Str into taxi rank on the corner of Cottrell Str and Highfield Rd, Korsten.

7.1.1.4. COTTERELL (Korsten) (Origin), Kabega Park (Nelson Mandela Rural) (Destination) ecbrcwd004(332I7O3200E000045273)From taxi rank on the corner of Cottrell Str and Highfield Rd, Korsten into Cottrell Str into Durban Rd into Kempston Rd into Burt Dr into Disa Ave onto Freeway (N2), (or from taxi rank into Highfield Rd into Ablett Str into Standford Rd onto N2 Freeway – no pick up) into second turn-off into Samantha Rd into Frikkie Kotze Dr into Walker Dr (Sherwood area) into Devon Rd into Caledon Str into Headingley Rd into Penridge Rd into Delt Str into Avondale Rd, Kabega Park into Northumberland Ave into Old Cape Rd onto Freeway (N2) into Disa Ave into Burt Drive into Kempston Rd into Durban Rd into Cottrell Str into taxi rank on the corner of Cottrell Str and Highfield Road, Korsten.

7.1.1.5. COTTERELL (Korsten) (Origin), Lorraine (Nelson Mandela Rural) (Destination) ecbrcwd005(332I7O3200E100045274)From taxi rank on the corner of Cottrell Str and Highfield Rd into Cottrell Str into Durban Rd into Kempston Rd into Burt Dr into Disa Ave onto Freeway (N2), (or from taxi rank into Highfield Rd into Ablett Str into Standford Rd onto N2 Freeway – no pick up), left turn-off to Kragga Kamma turn at robot in Circular dr into Van Eck Str into Luneville Rd into Kragga Kamma Rd onto Freeway (N2), into Disa Ave into Burt Dr into Kempston Rd into Durban Rd to taxi rank at the corner of Cottrell Str and Highfield rd, Korsten or

Return from Luneville Rd into Van Eck Str into Pine Ave into William Moffett Expressway to Old Cape Rd into Langenhoven Dr into Kempston Rd into Gately Rd into Cottrell Str into taxi rank at the corner of Cottrell Str and Highfield Rd, Korsten.

7.1.1.6. COTTERELL (Korsten) (Origin), THORNHILL (Mount Croix) (Destination) - ecbrcwd006(332I7O3329YE00045275)From taxi rank on the corner of Cottrell Str and Highfield Rd, Korsten into Cottrell Str into Durban Rd into Kempston Rd into Burt Dr into Disa Ave onto Freeway (N2) into Old Cape Rd, (or from taxi rank into Highfield Rd into Ablett Str into Standford Rd onto N2 Freeway into Old Cape Rd – no pick up) via Linton Grange, Kabega Park, Rowallan Park to Kuyga taxi rank, Greenbushes proceed to St. Albans, to Witteklip(Woodridge School) proceed to Thornhill station (pick up & drop off) and return via the same route.

1) AOECWDLB1496 85	2) RIAAN MOOLMAN 8202235043084	3) 12 Nicolette roa	ad, LORAINE, PORT ELIZABETH, 6070
4) not available	New OL	5) 1 x 4 (Seating)	
6)		Gazette Number:	PE6 (21 Sep 2018)

7.1.1.) Metered taxi

7.1.1.1. Area of Operation - FROM POINTS SITUATED WITHIN THE NELSON MANDELA METROPOLITAN AREA OF PORT ELIZABETH TO POINTS SITUATED WITHIN THE PROVINCE OF THE EASTERN CAPE AND RETURN. -ECBRCWDMCAB002(ECECBRCWDMCAB0128722)FROM POINTS SITUATED WITHIN THE NELSON MANDELA METROPOLITAN AREA OF PORT ELIZABETH TO POINTS SITUATED WITHIN THE PROVINCE OF THE EASTERN CAPE AND RETURN.

/	2) BUNCWANE PHILASANDE NGILANA	3) 33 DR AD Keet,	WAVE CREST, JE	EFFRYS BAY,	6330
86	9011105608085				
<ol><li>not available</li></ol>	New OL	5) 1 x 4 (Seating)			
6)		Gazette Number:	PE6 (21 Sep 2018	8)	

7.1.) Proposed List of Routes

7.1.1.) Metered taxi

7.1.1.1. Area of Operation - FROM POINTS SITUATED WITHIN THE NELSON MANDELA METROPOLITAN AREA OF PORT ELIZABETH TO POINTS SITUATED WITHIN THE PROVINCE OF THE EASTERN CAPE AND RETURN. -ECBRCWDMCAB002(ECECBRCWDMCAB0128722)FROM POINTS SITUATED WITHIN THE NELSON MANDELA METROPOLITAN AREA OF PORT ELIZABETH TO POINTS SITUATED WITHIN THE PROVINCE OF THE EASTERN CAPE AND RETURN.

1) AOECWDLB1496	2) XOLANI SCHOLTS 7007165525088	3) 16149 KANIE S	FREET, VEEPLAAS, PORT
92		ELIZABETH, 60	01 PORT ELIZABETH UNCEDO
		SERVICE TAXI	ASSOCIATION
4) not available	New OL	5) 1 x 15 (Seating)	
6) PORT ELIZABETH	I UNCEDO SERVICE TAXI ASSOCIATION	Gazette Number:	PE6 (21 Sep 2018)
P.O. Box 145, Mai	n street, Port Elizabeth, 6001		

7.1.) Proposed List of Routes

7.1.1.) Minibus taxi-type service

- 7.1.1.1. Njoli Square (Nelson Mandela Rural) (Origin), Johannesburg Other (Johannesburg South) (Destination) ecbrcwd444(3209UO12059J10045901)From Njoli taxi rank, Kwazakhele down Daku Rd then onto the M17 into Addo Rd onto the N2 Freeway, then onto the R67 via Whittlesea taxi rank (drop off & pick up) via Queenstown, turn onto the N6 via Aliwal North, via Rouxville, via Smithfield, via Reddersburg, via Bloemfontein, via Kroonstad, via Ventersburg then proceed to the Park Station taxi rank, Johannesburg (drop off & pick up) and return via Colesburg, onto the N9, via Noupoort, via Middelburg, via Cradock then onto the N10 via Cookhouse, via Paterson, onto the N2, into Addo Rd, onto M17 then into Daku Rd to Njoli taxi rank, Kwazakhele, Port Elizabeth.
- 7.1.1.2. Njoli Square (Nelson Mandela Rural) (Origin), East London (Destination) ecbrcwd445(3209UO31004U10045902)From Njoli taxi rank, Kwazakhele down Daku Rd then onto the M17 into Addo Rd onto the N2 via Ncanaha onto the R72 via Alexandria taxi rank (drop off & pick up) via Kenton-on-sea taxi rank (drop off & pick up) via Port Alfred taxi rank (drop off & pick up) proceed to North Str taxi rank, East London (drop off & pick up) and return via the same route.
- 7.1.1.3. Njoli Square (Nelson Mandela Rural) (Origin), Umtata (Destination) ecbrcwd448(3209UO3100L110045905)From Njoli taxi rank, Kwazakhele down Daku Rd then onto the M17 into Addo Rd onto the N2 via Grahamstown, Raglan Str taxi rank (drop off & pick up) via Peddie taxi rank (drop off & pick up) via King William's Town, Market Square taxi rank (drop off & pick up) via Komga via Butterworth, Grubb Str taxi rank (drop off & pick up) then via Idutywa to Eagle Str taxi rank, Umtata (drop off & pick up) and return via the same route.
- 7.1.1.4. Port Elizabeth (Origin), Port Elizabeth (Destination) ecbrcwd428(3100NP3100NP00045875)From NU2 taxi rank, Motherwell turn into Ngonyama Rd, then into Maku Rd into Addo Rd into NU2, turn left to city off ramp M4 to Sidon Str into Darling Str into Govan Mbeki Ave, turn into Cawood Str, North End and return via the same route.
- 7.1.1.5. Port Elizabeth (Origin), Uitenhage (Destination) ecbrcwd429(3100NP3100L900045876)From Njoli Square taxi rank, Kwazakhele up Daku Rd, into Struandale Rd into Spondo Str into Uitenhage Rd via Despatch then join Algoa Rd turn into Drostdy Str into Constitution Rd taxi rank, Uitenhage and return via Kwamagxaki Ralo Str then Koyana Str into Njoli Rd to Njoli Square taxi rank.
- 7.1.1.6. Port Elizabeth (Origin), Port Elizabeth (Destination) ecbrcwd433(3100NP3100NP00045881)From Ngonyama taxi rank, Motherwell into Ngonyama Rd into Maku Rd into Addo Rd onto the N2 turn left to Kempston Rd off ramp up CJ Langenhoven Rd into Cape Rd into William Moffett Rd into Buffelsfontein Rd proceed till end of the Road at the Chinese Shop (Mount Pleasant) and return via the same route.

- 7.1.1.7. Port Elizabeth (Origin), Port Elizabeth (Destination) ecbrcwd435(3100NP3100NP00045884)From Ngonyama taxi rank, Motherwell into Ngonyama Rd into Maku Rd into Addo Rd onto the N2 turn left to Kempston Rd off ramp up CJ Langenhoven Rd turn left to Greenacres Shopping Complex taxi rank and return via the same Route
- 7.1.1.8. Port Elizabeth (Origin), Port Elizabeth (Destination) ecbrcwd434(3100NP3100NP00045883)From Ngonyama taxi rank, Motherwell into Ngonyama Rd into Maku Rd into Addo Rd onto the N2 turn left to city off ramp M4 turn left to Humewood then into University Rd proceed to UPE Entrance, Summerstrand (drop off only) and return via the same route.
- 7.1.1.9. Njoli Square (Nelson Mandela Rural) (Origin), Khayelitsha (Khayelitsha) (Destination) ecbrcwd443(3209UO4200P910045899)From Njoli taxi rank, Kwazakhele alond Daku Rd, into Struandale Rd, into Ntshekisa Rd, into Uitenhage Rd onto the N2, via Humansdorp, via Plettenberg Bay, Skosana taxi rank, (drop off & pick up) via Knysna, Nelson Str taxi rank (drop off & pick up) via George, Cradock Str taxi rank (drop off & pick up) via Mosselbay, Bill Jeffrey Dr taxi rank (drop off & pick up) via Riversdale, via Riviersonderend, via Swellendam, via Caledon, via Grabouw via Somerset West proceed to the Khayelitsha taxi rank, Cape Town (drop off & pick up) and return via the same route.

1) AOECWDLB1496 95	2) DENNY SAULS 8612115269080	3) 20 Hof street, S	YDENHAM, PORT ELIZABETH, 6001
<ul><li>4) not available</li><li>6)</li></ul>	New OL	5) 1 x 4 (Seating) Gazette Number:	PE6 (21 Sep 2018)

7.1.1.) Metered taxi

7.1.1.1. Area of Operation - FROM POINTS SITUATED WITHIN THE NELSON MANDELA METROPOLITAN AREA OF PORT ELIZABETH TO POINTS SITUATED WITHIN THE PROVINCE OF THE EASTERN CAPE AND RETURN. -ECBRCWDMCAB002(ECECBRCWDMCAB0128722)FROM POINTS SITUATED WITHIN THE NELSON MANDELA METROPOLITAN AREA OF PORT ELIZABETH TO POINTS SITUATED WITHIN THE PROVINCE OF THE EASTERN CAPE AND RETURN.

1) AOECWDLB1496 2) MEZIEM LASSARIAN ENWERE 99 7109025989189	<li>3) 2 LANDSDOWN STREET, RICHMOND HILL, PORT ELIZABETH, 6001</li>
7109023989189	ELIZABETH, 000T
4) not available New OL	5) 1 x 4 (Seating)
6)	Gazette Number: PE6 (21 Sep 2018)

7.1.) Proposed List of Routes

7.1.1.) Metered taxi

7.1.1.1. Area of Operation - FROM POINTS SITUATED WITHIN THE NELSON MANDELA METROPOLITAN AREA OF PORT ELIZABETH TO POINTS SITUATED WITHIN THE PROVINCE OF THE EASTERN CAPE AND RETURN. -ECBRCWDMCAB002(ECECBRCWDMCAB0128722)FROM POINTS SITUATED WITHIN THE NELSON MANDELA METROPOLITAN AREA OF PORT ELIZABETH TO POINTS SITUATED WITHIN THE PROVINCE OF THE EASTERN CAPE AND RETURN.

1)	AOECWDLB1497 00	2) NOZISA BLOSSOM JAMES 6909241057088	3) 11 CORRICE R	D, CHARLO, PORT ELIZABETH, 6070
4)	not available	New OL	5) 1 x 4 (Seating)	
6)			Gazette Number:	PE6 (21 Sep 2018)

7.1.) Proposed List of Routes

7.1.1.) Metered taxi

7.1.1.1. Area of Operation - FROM POINTS SITUATED WITHIN THE NELSON MANDELA METROPOLITAN AREA OF PORT ELIZABETH TO POINTS SITUATED WITHIN THE PROVINCE OF THE EASTERN CAPE AND RETURN. -ECBRCWDMCAB002(ECECBRCWDMCAB0128722)FROM POINTS SITUATED WITHIN THE NELSON MANDELA METROPOLITAN AREA OF PORT ELIZABETH TO POINTS SITUATED WITHIN THE PROVINCE OF THE EASTERN CAPE AND RETURN.

1) AOECWDLB1497 01	<ol> <li>NOZISA BLOSSOM JAMES 6909241057088</li> </ol>	3) 11 CORRICE R	RD, CHARLO, PORT ELIZABETH, 6070
4) not available	New OL	5) 1 x 4 (Seating)	
6)		Gazette Number:	PE6 (21 Sep 2018)

~ <i>i</i>	
<ul><li>7.1.) Proposed List of Routes</li><li>7.1.1.) Metered taxi</li></ul>	
ELIZABETH TO POINTS SITUATED WITHIN THE P ECBRCWDMCAB002(ECECBRCWDMCAB0128722	HIN THE NELSON MANDELA METROPOLITAN AREA OF PORT ROVINCE OF THE EASTERN CAPE AND RETURN )FROM POINTS SITUATED WITHIN THE NELSON MANDELA POINTS SITUATED WITHIN THE PROVINCE OF THE EASTERN
1) AOECWDLB1497 2) REAL CUT ENGINEERING 03 200710887523	3) PO BOX 34498, NEWTON PARK, PORT ELIZABETH, 6055
<ol> <li>4) not available New OL</li> <li>6)</li> </ol>	5) 1 x 65 (Seating) Gazette Number: PE6 (21 Sep 2018)
<ul><li>7.1.) Proposed List of Routes</li><li>7.1.1.) Charter service</li></ul>	
7.1.1.1. Nelson Mandela Metropolitan area (Origin), Nelson M ECBRCWDCHART001(3100P03100P000128167)FR	landela Metropolitan area (Destination) - ROM POINTS SITUATED WITHIN THE NELSON MANDELA POINTS SITUATED WITHIN THE REPUBLIC OF SOUTH AFRICA
	beth (Blue Horizon Bay) (Destination) - M WALKER DRIVE SHOPPING COMPLEX, ITALIAN CLUB IN RSON HIGH SCHOOL IN PORT ELIZABETH AND RETURN VIA
1) AOECWDLB1497 2) SANGO FENI 9212185581081 04	3) UNIT 100 BLOCK 4, WILLODENE VILLAGE, FAIRVIEW, 6070
<ul><li>4) not available New OL</li><li>6)</li></ul>	5) 1 x 4 (Seating) Gazette Number: PE6 (21 Sep 2018)
<ul><li>7.1.) Proposed List of Routes</li><li>7.1.1.) Metered taxi</li></ul>	
7.1.1.1. Area of Operation - FROM POINTS SITUATED WITH ELIZABETH TO POINTS SITUATED WITHIN THE P ECBRCWDMCAB002(ECECBRCWDMCAB0128722	HIN THE NELSON MANDELA METROPOLITAN AREA OF PORT ROVINCE OF THE EASTERN CAPE AND RETURN )FROM POINTS SITUATED WITHIN THE NELSON MANDELA POINTS SITUATED WITHIN THE PROVINCE OF THE EASTERN
1) AOECWDLB1497 2) THULANI MKHOHLI 930604034308	,
10 4) not available New OL 6)	6201 5) 1 x 4 (Seating) Gazette Number: PE6 (21 Sep 2018)
<ul><li>7.1.) Proposed List of Routes</li><li>7.1.1.) Metered taxi</li></ul>	
7.1.1.1. Area of Operation - FROM POINTS SITUATED WITH ELIZABETH TO POINTS SITUATED WITHIN THE P ECBRCWDMCAB002(ECECBRCWDMCAB0128722	HIN THE NELSON MANDELA METROPOLITAN AREA OF PORT ROVINCE OF THE EASTERN CAPE AND RETURN )FROM POINTS SITUATED WITHIN THE NELSON MANDELA POINTS SITUATED WITHIN THE PROVINCE OF THE EASTERN
1) AOECWDLB1497 2) X Maswana 4404155311087 11	3) 58 Mjijwa Street, Zwide, Port Elizabeth, 6201 PORT ELIZABETH UNCEDO SERVICE TAXI ASSOCIATION
<ol> <li>not available New OL</li> <li>PORT ELIZABETH UNCEDO SERVICE TAXI ASSOCIATIO P.O. Box 145, Main street, Port Elizabeth, 6001</li> </ol>	5) 1 x 13 (Seating)
	40

#### 7.1.1.) Minibus taxi-type service

- 7.1.1.1. Njoli Square (Nelson Mandela Rural) (Origin), Johannesburg Other (Johannesburg South) (Destination) ecbrcwd444(3209UO12059J10045901)From Njoli taxi rank, Kwazakhele down Daku Rd then onto the M17 into Addo Rd onto the N2 Freeway, then onto the R67 via Whittlesea taxi rank (drop off & pick up) via Queenstown, turn onto the N6 via Aliwal North, via Rouxville, via Smithfield, via Reddersburg, via Bloemfontein, via Kroonstad, via Ventersburg then proceed to the Park Station taxi rank, Johannesburg (drop off & pick up) and return via Colesburg, onto the N9, via Noupoort, via Middelburg, via Cradock then onto the N10 via Cookhouse, via Paterson, onto the N2, into Addo Rd, onto M17 then into Daku Rd to Njoli taxi rank, Kwazakhele, Port Elizabeth.
- 7.1.1.2. Njoli Square (Nelson Mandela Rural) (Origin), Khayelitsha (Khayelitsha) (Destination) ecbrcwd443(3209UO4200P910045899)From Njoli taxi rank, Kwazakhele alond Daku Rd, into Struandale Rd, into Ntshekisa Rd, into Uitenhage Rd onto the N2, via Humansdorp, via Plettenberg Bay, Skosana taxi rank, (drop off & pick up) via Knysna, Nelson Str taxi rank (drop off & pick up) via George, Cradock Str taxi rank (drop off & pick up) via Mosselbay, Bill Jeffrey Dr taxi rank (drop off & pick up) via Riversdale, via Riviersonderend, via Swellendam, via Caledon, via Grabouw via Somerset West proceed to the Khayelitsha taxi rank, Cape Town (drop off & pick up) and return via the same route.
- 7.1.1.3. Njoli Square (Nelson Mandela Rural) (Origin), Durban Metro (Destination) ecbrcwd441(3209UO21004R10045896)From Njoli taxi rank, Kwazakhele down Daku Rd then onto the M17 into Addo Rd onto the N2 via Grahamstown, Raglan Str taxi rank (drop off & pick up) via Peddie taxi rank (drop off & pick up) via King William's Town, Market Square taxi rank (drop off & pick up) via Butterworth, Grubb Str taxi rank (drop off & pick up) then via Idutywa, via Umtata, Eagle Str taxi rank (drop off & pick up) via Qumba, via Mount Frere, via Mount Ayliff, via Kokstad, via Hardin, via Port Shepstone, proceed to the Swintin Str taxi rank next to the Walmer Hostel, Durban (drop off & pick up) and return via the same route.
- 7.1.1.4. Port Elizabeth (Origin), Port Elizabeth (Destination) ecbrcwd434(3100NP3100NP00045883)From Ngonyama taxi rank, Motherwell into Ngonyama Rd into Maku Rd into Addo Rd onto the N2 turn left to city off ramp M4 turn left to Humewood then into University Rd proceed to UPE Entrance, Summerstrand (drop off only) and return via the same route.
- 7.1.1.5. Port Elizabeth (Origin), Port Elizabeth (Destination) ecbrcwd435(3100NP3100NP00045884)From Ngonyama taxi rank, Motherwell into Ngonyama Rd into Maku Rd into Addo Rd onto the N2 turn left to Kempston Rd off ramp up CJ Langenhoven Rd turn left to Greenacres Shopping Complex taxi rank and return via the same Route
- 7.1.1.6. Port Elizabeth (Origin), Port Elizabeth (Destination) ecbrcwd430(3100NP3100NP00045877)From Kwalamani taxi rank, Kwazakhele into Koyana Str through to Spondo Str into Uitenhage Rd into Chase Str into Keeton Str into Lindsay Rd into Standford Rd into Harrower Rd to New Law Courts, North End and return via the same route.
- 7.1.1.7. Port Elizabeth (Origin), Port Elizabeth (Destination) ecbrcwd431(3100NP3100NP00045879)From Kwalamani taxi rank, Kwazakhele into Koyana Str through to Spondo Str into Uitenhage Rd into Govan Mbeki Ave into Holland Str into Victoria Quay to Cawood Str taxi rank, North End and return via the same route.
- 7.1.1.8. Port Elizabeth (Origin), Port Elizabeth (Destination) ecbrcwd432(3100NP3100NP00045880)From Ngonyama taxi rank, Motherwell into Ngonyama Rd into Maku Rd into Addo Rd onto the N2 turn left to city off ramp M4 to Sidon Str into Darling Str into Govan Mbeki Ave into Holland Str into Victoria Quay to Cawood Str taxi rank, North End and return via the same route.

 1) AOECWDLB1497 15	2) G C Ngilana 5708275962085	3) 33 DR AD KEET BAY, 6330	I STREET, WAVECREST, JEFFRYS
<ol> <li>not available</li> </ol>	New OL	5) 1 x 4 (Seating)	
6)		Gazette Number:	PE6 (21 Sep 2018)
7.1.) Proposed List o 7.1.1.) Metered taxi	fRoutes		
ELIZABETH ECBRCWDM	ration - FROM POINTS SITUATED WITHIN TO POINTS SITUATED WITHIN THE PRO //CAB002(ECECBRCWDMCAB0128722)FF ITAN AREA OF PORT ELIZABETH TO PO RETURN.	VINCE OF THE EAS ROM POINTS SITUA	STERN CAPE AND RETURN ATED WITHIN THE NELSON MANDELA

1) AOECWDLB1497 2) DE Zamani 6002105612089	3) 34 Sobuza Str, NU2 Motherwell, Port Elizabeth, 6211
21	PORT ELIZABETH UNCEDO SERVICE TAXI
	ASSOCIATION
<ol> <li>LECWDLB105158 Additional Authority</li> </ol>	5) 1 x 15 (Seating)

- 6) PORT ELIZABETH UNCEDO SERVICE TAXI ASSOCIATION Gazette Number: PE6 (21 Sep 2018) P.O. Box 145, Main street, Port Elizabeth, 6001
- 7.1.) Proposed List of Routes
- 7.1.1.) Minibus taxi-type service
- 7.1.1.1. Port Elizabeth (Origin), Port Elizabeth (Destination) ecbrcwd428(3100NP3100NP00045875)From NU2 taxi rank, Motherwell turn into Ngonyama Rd, then into Maku Rd into Addo Rd into NU2, turn left to city off ramp M4 to Sidon Str into Darling Str into Govan Mbeki Ave, turn into Cawood Str, North End and return via the same route.
- 7.1.1.2. Port Elizabeth (Origin), Uitenhage (Destination) ecbrcwd429(3100NP3100L900045876)From Njoli Square taxi rank, Kwazakhele up Daku Rd, into Struandale Rd into Spondo Str into Uitenhage Rd via Despatch then join Algoa Rd turn into Drostdy Str into Constitution Rd taxi rank, Uitenhage and return via Kwamagxaki Ralo Str then Koyana Str into Njoli Rd to Njoli Square taxi rank.
- 7.1.1.3. Port Elizabeth (Origin), Port Elizabeth (Destination) ecbrcwd433(3100NP3100NP00045881)From Ngonyama taxi rank, Motherwell into Ngonyama Rd into Maku Rd into Addo Rd onto the N2 turn left to Kempston Rd off ramp up CJ Langenhoven Rd into Cape Rd into William Moffett Rd into Buffelsfontein Rd proceed till end of the Road at the Chinese Shop (Mount Pleasant) and return via the same route.
- 7.1.1.4. Port Elizabeth (Origin), Port Elizabeth (Destination) ecbrcwd434(3100NP3100NP00045883)From Ngonyama taxi rank, Motherwell into Ngonyama Rd into Maku Rd into Addo Rd onto the N2 turn left to city off ramp M4 turn left to Humewood then into University Rd proceed to UPE Entrance, Summerstrand (drop off only) and return via the same route.
- 7.1.1.5. Port Elizabeth (Origin), Port Elizabeth (Destination) ecbrcwd435(3100NP3100NP00045884)From Ngonyama taxi rank, Motherwell into Ngonyama Rd into Maku Rd into Addo Rd onto the N2 turn left to Kempston Rd off ramp up CJ Langenhoven Rd turn left to Greenacres Shopping Complex taxi rank and return via the same Route
- 7.1.1.6. Njoli Square (Nelson Mandela Rural) (Origin), Khayelitsha (Khayelitsha) (Destination) ecbrcwd443(3209UO4200P910045899)From Njoli taxi rank, Kwazakhele alond Daku Rd, into Struandale Rd, into Ntshekisa Rd, into Uitenhage Rd onto the N2, via Humansdorp, via Plettenberg Bay, Skosana taxi rank, (drop off & pick up) via Knysna, Nelson Str taxi rank (drop off & pick up) via George, Cradock Str taxi rank (drop off & pick up) via Mosselbay, Bill Jeffrey Dr taxi rank (drop off & pick up) via Riversdale, via Riviersonderend, via Swellendam, via Caledon, via Grabouw via Somerset West proceed to the Khayelitsha taxi rank, Cape Town (drop off & pick up) and return via the same route.
- 7.1.1.7. Njoli Square (Nelson Mandela Rural) (Origin), Johannesburg Other (Johannesburg South) (Destination) ecbrcwd444(3209UO12059J10045901)From Njoli taxi rank, Kwazakhele down Daku Rd then onto the M17 into Addo Rd onto the N2 Freeway, then onto the R67 via Whittlesea taxi rank (drop off & pick up) via Queenstown, turn onto the N6 via Aliwal North, via Rouxville, via Smithfield, via Reddersburg, via Bloemfontein, via Kroonstad, via Ventersburg then proceed to the Park Station taxi rank, Johannesburg (drop off & pick up) and return via Colesburg, onto the N9, via Noupoort, via Middelburg, via Cradock then onto the N10 via Cookhouse, via Paterson, onto the N2, into Addo Rd, onto M17 then into Daku Rd to Njoli taxi rank, Kwazakhele, Port Elizabeth.
- 7.1.1.8. Njoli Square (Nelson Mandela Rural) (Origin), Umtata (Destination) ecbrcwd448(3209UO3100L110045905)From Njoli taxi rank, Kwazakhele down Daku Rd then onto the M17 into Addo Rd onto the N2 via Grahamstown, Raglan Str taxi rank (drop off & pick up) via Peddie taxi rank (drop off & pick up) via King William's Town, Market Square taxi rank (drop off & pick up) via Komga via Butterworth, Grubb Str taxi rank (drop off & pick up) then via Idutywa to Eagle Str taxi rank, Umtata (drop off & pick up) and return via the same route.
- 7.1.1.9. Njoli Square (Nelson Mandela Rural) (Origin), East London (Destination) ecbrcwd445(3209UO31004U10045902)From Njoli taxi rank, Kwazakhele down Daku Rd then onto the M17 into Addo Rd onto the N2 via Ncanaha onto the R72 via Alexandria taxi rank (drop off & pick up) via Kenton-on-sea taxi rank (drop off & pick up) via Port Alfred taxi rank (drop off & pick up) proceed to North Str taxi rank, East London (drop off & pick up) and return via the same route.
- 7.2.) Current List of Routes
- 7.2.1.) Minibus taxi-type service
- 7.2.1.1. Port Elizabeth (Origin), Port Elizabeth (Destination) ecbrcwd433(3100NP3100NP00045881)From Ngonyama taxi rank, Motherwell into Ngonyama Rd into Maku Rd into Addo Rd onto the N2 turn left to Kempston Rd off ramp up CJ Langenhoven Rd into Cape Rd into William Moffett Rd into Buffelsfontein Rd proceed till end of the Road at the Chinese Shop (Mount Pleasant) and return via the same route.
- 7.2.1.2. Port Elizabeth (Origin), Port Elizabeth (Destination) ecbrcwd434(3100NP3100NP00045883)From Ngonyama taxi rank, Motherwell into Ngonyama Rd into Maku Rd into Addo Rd onto the N2 turn left to city off ramp M4 turn left to Humewood then into University Rd proceed to UPE Entrance, Summerstrand (drop off only) and return via the same route.
- 7.2.1.3. Port Elizabeth (Origin), Port Elizabeth (Destination) ecbrcwd428(3100NP3100NP00045875)From NU2 taxi rank, Motherwell turn into Ngonyama Rd, then into Maku Rd into Addo Rd into NU2, turn left to city off ramp M4 to Sidon Str

into Darling Str into Govan Mbeki Ave, turn into Cawood Str, North End and return via the same route.

- 7.2.1.4. Port Elizabeth (Origin), Uitenhage (Destination) ecbrcwd429(3100NP3100L900045876)From Njoli Square taxi rank, Kwazakhele up Daku Rd, into Struandale Rd into Spondo Str into Uitenhage Rd via Despatch then join Algoa Rd turn into Drostdy Str into Constitution Rd taxi rank, Uitenhage and return via Kwamagxaki Ralo Str then Koyana Str into Njoli Rd to Njoli Square taxi rank.
- 7.2.1.5. Port Elizabeth (Origin), Port Elizabeth (Destination) ecbrcwd435(3100NP3100NP00045884)From Ngonyama taxi rank, Motherwell into Ngonyama Rd into Maku Rd into Addo Rd onto the N2 turn left to Kempston Rd off ramp up CJ Langenhoven Rd turn left to Greenacres Shopping Complex taxi rank and return via the same Route
- 7.2.1.6. Njoli Square (Nelson Mandela Rural) (Origin), Khayelitsha (Khayelitsha) (Destination) ecbrcwd443(3209UO4200P910045899)From Njoli taxi rank, Kwazakhele alond Daku Rd, into Struandale Rd, into Ntshekisa Rd, into Uitenhage Rd onto the N2, via Humansdorp, via Plettenberg Bay, Skosana taxi rank, (drop off & pick up) via Knysna, Nelson Str taxi rank (drop off & pick up) via George, Cradock Str taxi rank (drop off & pick up) via Mosselbay, Bill Jeffrey Dr taxi rank (drop off & pick up) via Riversdale, via Riviersonderend, via Swellendam, via Caledon, via Grabouw via Somerset West proceed to the Khayelitsha taxi rank, Cape Town (drop off & pick up) and return via the same route.
- 7.2.1.7. Njoli Square (Nelson Mandela Rural) (Origin), Johannesburg Other (Johannesburg South) (Destination) ecbrcwd444(3209UO12059J10045901)From Njoli taxi rank, Kwazakhele down Daku Rd then onto the M17 into Addo Rd onto the N2 Freeway, then onto the R67 via Whittlesea taxi rank (drop off & pick up) via Queenstown, turn onto the N6 via Aliwal North, via Rouxville, via Smithfield, via Reddersburg, via Bloemfontein, via Kroonstad, via Ventersburg then proceed to the Park Station taxi rank, Johannesburg (drop off & pick up) and return via Colesburg, onto the N9, via Noupoort, via Middelburg, via Cradock then onto the N10 via Cookhouse, via Paterson, onto the N2, into Addo Rd, onto M17 then into Daku Rd to Njoli taxi rank, Kwazakhele, Port Elizabeth.

3) 8664 MAVANA STREET, KWAZAKHELE, PORT

ELIZABETH, 6205 PORT ELIZABETH AND

DISTRICTS TAXI ASSOCIATION

Gazette Number: PE6 (21 Sep 2018)

5) 1 x 15 (Seating)

- 1) AOECWDLB1497 2) M.C. Makina 8802226269083 32
- not available New OL
- 6) PORT ELIZABETH AND DISTRICTS TAXI ASSOCIATION 801 CORNER HOUSE, MAIN STREET, PORT ELIZABETH, 6001
- 7.1.) Proposed List of Routes
- 7.1.1.) Minibus taxi-type service
- 7.1.1.1. Njoli Square (Nelson Mandela Rural) (Origin), Griffin Street Taxi Rank (Port Elizabeth) (Destination) ecbrcwd021(3209UO320AG900045298)From Njoli Square, Kwazakhele along Njoli Rd into Ntshekisa Str into Commercial Rd, Govan Mbeki Ave to Griffen Str Taxi Rank and return via Holland Str into Govan Mbeki Ave onto Settlers Freeway into Burman Road into Old Grahamstown Rd into Ferguson via Mendi Rd into Ngesi str into Ntshekisa Rd into Njoli Road to Njoli Square,Kwazakhele.
- 7.1.1.2. XHAMA (Motherwell) (Origin), Griffin Street Taxi Rank (Port Elizabeth) (Destination) ecbrcwd040(3328W2320AG900045340)From Xhama Str taxi rank, NU12, Motherwell into Nkcembe str into Ngedle str into Addo rd onto N2 Freeway (Settlers) via Russell rd to Griffen str taxi rank and return via the same route.
- 7.1.1.3. MKWENKWE (KwaDwesi) (Origin), DURBAN (Korsten) (Destination) ecbrcwd047(332EVB332AQQ00045350)From Mkwenkwe str taxi rank, Kwadwesi along Mkwenkwe str cross Uitenhage rd into Ralo str into Bethelsdorp rd into Uitenhage rd into Chase str into Keeton str into Lindsay rd into Standford rd into Durban rd taxi rank, Korsten and return via the same route.
- 7.1.1.4. NJOLI (Kwazakhele) (Origin), Durban Metro (Destination) ecbrcwd056(332GEE21004R10045359)From Singlemen's Quarters taxi rank, Njoli Rd, Kwazakhele into Ntshekisa Str into Ferguson Rd into old Grahamstown rd onto N2 via Nanaga via Grahamstown via Peddie via King William's Town via Komga via Butterworth (drop off) via Idutywa (drop off), via Umtata Main rank, York rd (drop off & pick up) via Qumbu (drop off) via Mount Frere via Mount Ayliff via Kokstad via Hardin via Port Shepstone via Empangeni to Beria Str taxi rank, Durban (pick up & drop off) and return via the same route.
- 7.1.1.5. NJOLI (Kwazakhele) (Origin), Engcobo (Destination) ecbrcwd058(332GEE31005D10045362)From Singlemen's Quarters taxi rank, Njoli rd, Kwazakhele into Ntshekisa Str into Ferguson Rd into old Grahamstown Rdn into Baxter Rd into Burman Rd onto N2 via Nanaga via Grahamstown, via Fort Beaufort via Seymour via Whittlesea via Queenstown via Cofimvaba to Engcobo High str taxi rank (pick up & drop off) and return via the same route.
- 7.1.1.6. Griffin Street Taxi Rank (Port Elizabeth) (Origin), Humansdorp (Destination) ecbrcwd062(320AG931008810045366)From Griffin Str taxi rank Holland Str into Govan Mbeki Ave onto Settlers

Freeway, onto N2 via R330 to Hankey Main Rd taxi rank (pick up & drop off) proceed R330 to Meerblock taxi rank, Jeffreys Bay (pick up & drop off) back onto R330 onto R102 to Humansdorp taxi rank (pick up & drop off) and return via R102 onto N2 to Griffen Str taxi rank, Port Elizabeth.

- 7.1.1.7. Seyisi Square (Nelson Mandela Rural) (Origin), Griffin Street Taxi Rank (Port Elizabeth) (Destination) ecbrcwd023(3209UP320AG900045300)From Seyisi Square taxi rank, Kwazakhele along Seyisi Str into Maqanda Str into Moduka Str into Ntshekisa Str into Commercial Rd into Govan Mbeki Ave to Griffin Str taxi rank and return via Holland Str into Govan Mbeki Ave onto Settlers Freeway into Burman Road into Old Grahamstown Rd into Ferguson Rd into Ave A into Tshangana Str into Maqanda Str into Seyisi Square taxi rank.
- 7.1.1.8. Seyisi Square (Nelson Mandela Rural) (Origin), DURBAN (Korsten) (Destination) ecbrcwd024(3209UP332AQQ00045301)From Seyisi Square taxi rank, Kwazakhele along Seyisi Str into Maqanda Str into Moduka Str into Ntshekisa Str into Chase Str into Keeton Str into Rd into Standford Rd into Durban Road taxi rank, Korsten and return via the same route.

<ol> <li>AOECWDLB1497 34</li> <li>not available</li> <li>6)</li> </ol>	2) EUSTACIA CANDICE AGNEW 8702170344082 New OL	<ul> <li>3) 46 CROSSANDRA COURT, MALABAR, PORT ELIZABETH, 6020</li> <li>5) 1 x 4 (Seating)</li> <li>Gazette Number: PE6 (21 Sep 2018)</li> </ul>
7.1.) Proposed List 7.1.1.) Metered taxi		
7111 Area of On	eration - FROM POINTS SITUATED WITH	HIN THE NELSON MANDELA METROPOLITAN AREA OF PORT

7.1.1.1. Area of Operation - FROM POINTS SITUATED WITHIN THE NELSON MANDELA METROPOLITAN AREA OF PORT ELIZABETH TO POINTS SITUATED WITHIN THE PROVINCE OF THE EASTERN CAPE AND RETURN. -ECBRCWDMCAB002(ECECBRCWDMCAB0128722)FROM POINTS SITUATED WITHIN THE NELSON MANDELA METROPOLITAN AREA OF PORT ELIZABETH TO POINTS SITUATED WITHIN THE PROVINCE OF THE EASTERN CAPE AND RETURN.

1) AOECWDLB1497	2) BONGILE MAQINA 8101155478082	3) 6392 TSHAWUKA STREET, KWAZAKHELE, PORT
35		ELIZABETH, 6205
<ol><li>not available</li></ol>	New OL	5) 1 x 4 (Seating)
6)		Gazette Number: PE6 (21 Sep 2018)

7.1.) Proposed List of Routes

7.1.1.) Metered taxi

7.1.1.1. Area of Operation - FROM POINTS SITUATED WITHIN THE NELSON MANDELA METROPOLITAN AREA OF PORT ELIZABETH TO POINTS SITUATED WITHIN THE PROVINCE OF THE EASTERN CAPE AND RETURN. -ECBRCWDMCAB002(ECECBRCWDMCAB0128722)FROM POINTS SITUATED WITHIN THE NELSON MANDELA METROPOLITAN AREA OF PORT ELIZABETH TO POINTS SITUATED WITHIN THE PROVINCE OF THE EASTERN CAPE AND RETURN.

1) AOECWDLB1497 37	2) LUVO MKONTO 8008185310088	<ol> <li>41 Pinnacle 7, Buffelsfontein Road, WALMER, PORT ELIZABETH, 6070</li> </ol>	
<ol> <li>4) not available</li> <li>6)</li> </ol>	New OL	5) 1 x 6 (Seating) Gazette Number: PE6 (21 Sep 2018)	
- /			

7.1.) Proposed List of Routes

7.1.1.) Metered taxi

7.1.1.1. Area of Operation - FROM POINTS SITUATED WITHIN THE NELSON MANDELA METROPOLITAN AREA OF PORT ELIZABETH TO POINTS SITUATED WITHIN THE PROVINCE OF THE EASTERN CAPE AND RETURN. -ECBRCWDMCAB002(ECECBRCWDMCAB0128722)FROM POINTS SITUATED WITHIN THE NELSON MANDELA METROPOLITAN AREA OF PORT ELIZABETH TO POINTS SITUATED WITHIN THE PROVINCE OF THE EASTERN CAPE AND RETURN.

1) AOECWDLB1497 38	2) SIHLE MAKWEDINI 9310025948088	3) 24 Joubert Stree 6001	et, Parsons Hill, PORT ELIZABETH,
4) not available	New OL	5) 1 x 4 (Seating)	
6)		Gazette Number:	PE6 (21 Sep 2018)

7.1.1.) Metered taxi

7.1.1.1. Area of Operation - FROM POINTS SITUATED WITHIN THE NELSON MANDELA METROPOLITAN AREA OF PORT ELIZABETH TO POINTS SITUATED WITHIN THE PROVINCE OF THE EASTERN CAPE AND RETURN. -ECBRCWDMCAB002(ECECBRCWDMCAB0128722)FROM POINTS SITUATED WITHIN THE NELSON MANDELA METROPOLITAN AREA OF PORT ELIZABETH TO POINTS SITUATED WITHIN THE PROVINCE OF THE EASTERN CAPE AND RETURN.

1) AOECWDLB1497 42	2) M D MBONDA 5201095672084	3) 17 MTIYA STR ELIZABETH, 62	EET, NEW BRIGHTON, PORT 205	
4) not available	New OL	5) 1 x 15 (Seating		
6)			PE6 (21 Sep 2018)	
7.1.) Proposed List of	of Routes			
7.1.1.) Charter servi				
ECBRCWD		M POINTS SITUATE		
1) AOECWDLB1497 44	2) KOENA MAMAROPENG MASHITISH 9201085916083	D 3) 62 Gundwana s 6202	street, KwaMagxaki, PORT ELIZABETH,	
4) not available	New OL	5) 1 x 4 (Seating)		
6)		Gazette Number:	PE6 (21 Sep 2018)	
7.1.) Proposed List o 7.1.1.) Metered taxi	of Routes			
7.1.1.1. Area of Operation - FROM POINTS SITUATED WITHIN THE NELSON MANDELA METROPOLITAN AREA OF PORT ELIZABETH TO POINTS SITUATED WITHIN THE PROVINCE OF THE EASTERN CAPE AND RETURN ECBRCWDMCAB002(ECECBRCWDMCAB0128722)FROM POINTS SITUATED WITHIN THE NELSON MANDELA METROPOLITAN AREA OF PORT ELIZABETH TO POINTS SITUATED WITHIN THE PROVINCE OF THE EASTERN CAPE AND RETURN.				
1) AOECWDLB1497 45	2) PREMIER HOSPITALITY GROUP (PT LTD 201744167707	(Y3) 1 CAPE ROAD	, UITENHAGE, UITENHAGE, 6229	
4) not available	New OL	5) 1 x 85 (Seating	)	
6)		Gazette Number:	PE6 (21 Sep 2018)	
7.1.) Proposed List of 7.1.1.) Charter servi				
SITUATED	Origin), Uitenhage (Destination) - ECBRCW WITHIN THE NELSON MANDELA METRO E REPUBLIC OF SOUTH AFRICA AND RE	POLITAN ARÈA OF		
1) AOECWDLB1497 47	2) PREMIER PRECISION PROPERTIES (PTY) LTD 197101283707	3) 1 CAPE ROAD	, UITENHAGE, UITENHAGE, 6229	
	New OL	5) 1 x 87 (Seating	)	
6)			PE6 (21 Sep 2018)	
7.1.) Proposed List of Routes				
7.1.1.) Charter service				
7.1.1.1. Uitenhage (Origin), Uitenhage (Destination) - ECBRCWDCHART004(3100L93100L900128177)FROM POINTS SITUATED WITHIN THE NELSON MANDELA METROPOLITAN AREA OF UITENHAGE TO POINTS SITUATED WITHIN THE REPUBLIC OF SOUTH AFRICA AND RETURN.				

968 No. 41911	GOVERNMENT GAZE	ETTE, 21 SEPTEN	/BER 2018
1) AOECWDLB1497 2) BUYILE 83 5407145		3) 212 Bloza, Rocl	klands, UITENHAGE, 6008
4) not available New OL 6)		5) 1 x 7 (Seating) Gazette Number:	PE6 (21 Sep 2018)
7.1.) Proposed List of Routes 7.1.1.) Educational Transport			
			100L900292938)FROM THE RESIDENTIAL CKLANDS, UITENHAGE AND RETURN VIA
7.1.2.) Charter service			
SITUATED WITHIN THE		POLITAN ARÈA OF	93100L900128177)FROM POINTS UITENHAGE TO POINTS SITUATED
1) AOECWDLB1497 2) James F 92 5707185		East Cape Long	et, Schauderville, Port Elizabeth, 6001 9 Distance Taxi Association
<ol> <li>4) not available New OL</li> <li>6) East Cape Long Distance Taxi Sanctor, Port Elizabeth, 6020</li> </ol>	Association 14 Yew Street,	5) 1 x 14 (Seating) Gazette Number:	
<ul><li>7.1.) Proposed List of Routes</li><li>7.1.1.) Minibus taxi-type service</li></ul>			
Str into Standford Rd into	9PK00045431)From taxi rank o Aubrey Str or Beetlestone Ro nto Old Standford Rd back into	in Claire Str, Korsten d into Kobus Rd into (	al) (Destination) - into Cottrell Str into Highfield Rd into Ablett Gail Rd or into Baatjies Str, Helenvale into niversity Rd and into Cleary Park Taxi rank
Straight to Cleary Park ta	AGE00045433)From taxi rank	in Claire Str, Korster nto Rensburg Str, Arc	estination) - n into Cottrell Str into Durban or Standford Rd cadia into Soudien Rd into William Slabbert
Langenhoven Dr into No into Sixth Ave into Cape	0CH00045434)From taxi rank rvic Lane into Haven Rd into F	in Claire Str, Korster Ring Rd proceed into I s Way into Allan Dr in	n into Cottrell Str into Durban Rd into Pickering Str into Second Ave into Frank Str to Wheeler Dr into Mildon Rd into Channon
into Overbaakens Rd into into William Moffet Expre Str, Korsten. Alternative Return Route	o William Moffet Express Way ss Way into Cape Rd into Lan	towards shopp <sup>i</sup> ng co igenhoven Dr into Du s Way into Cape Rd i	Way into Circular Dr into A.G. Visser Lane mplex right at San Africa out at San Africa rban Rd into Cottrell Str into taxi rank, Claire nto Sixth Ave into Burt Dr into Langenhoven
7.1.1.4. Greenacres (Nelson Mar ecbrcwd081(3209PF320 Rd into Cottrell Str into H	ndela Rural) (Origin), Timothy AGE00045439)From Greenac lighfield Rd into Ablett Str into	Valley (Port Elizabeth res taxi rank into Rin Standford Rd into Au	) (Destination) - g Rd into C.J. Langenhoven Dr into Durban brey Str into Beetlestone Rd into Kobus Rd het through Salsonaville into Rensburg Str

Arcadia into Soudien Rd into William Slabbert Dr, Bloemendal to Timothy Valley (Ext 21) and return via the same route.
7.1.1.5. Norwich (Nelson Mandela Rural) (Origin), Greenacres (Nelson Mandela Rural) (Destination) - ecbrcwd083(3209UM3209PF00045441)From Norwich taxi rank into Strand Str into Grace Str into Govan Mbeki Ave into Whites Rd into Western Rd into Rink Str or around Park Dr and into Rink Str into Cape Rd or straight into Westbourne Rd into Buckingham Rd or from Cape Rd into Albany Rd and into Buckingham Rd into Mount Rd into Cape Rd into Conningham Rd into Norvic Lane and into Rochelle Rd into Pimlicko Str into Ring Rd into Greenacres Taxi Rank and return via the same route.

into Gail Rd into Helenvale terminus into Standford Rd to Cleary Park taxi rank through Salsoneville into Rensburg Str,

7.1.1.6. Korsten (Nelson Mandela Rural) (Origin), Norwich (Nelson Mandela Rural) (Destination) ecbrcwd077(3200CY3209UM00045435)From taxi rank in Claire Str, Korsten into Highfield Rd into Haworthia Dr into Saliehout Str, u-turn at Stream Str back into Saliehout Str into Haworthia Dr into Gail Rd into Saggitarius Rd, u-turn into Saggitarius Str into Gail Rd into Haworthia Dr into Calendula Dr, u-turn at Linum Str back into Calendula Dr into

Haworthia Dr into Highfield Rd into Cottrell Str into Standford Rd via Harrower Rd via Fettes Rd via Kempston Rd via Uitenhage Rd via Govan Mbeki Ave via Holland Str via Russell Rd into Strand Str to Norwich taxi rank and return via the same route.

- 7.1.1.7. Korsten (Nelson Mandela Rural) (Origin), Bethelsdorp (Nelson Mandela Rural) (Destination) ecbrcwd078(3200CY32007C00045436)From taxi rank in Claire Str, Korsten into Cottrell Str into Durban Rd or Standford Rd straight to Cleary Park Taxi Rank into Rensburg Street into Soudien Rd into Akeer Str into Lawrence Erasmus Dr to Ext. 27/28/29/31/32/33/34 into Rensburg Str into Barberry Dr into Velocia Dr into Strelitzia Str into Barberry Dr into Pincushion Str into Rensburg Str into Butterlilly into Barberry Dr into Rensburg Str and return via the same route.
- 7.1.1.8. Korsten (Nelson Mandela Rural) (Origin), Uitenhage (Destination) ecbrcwd079(3200CY3100L900045437)From taxi rank in Claire Str, Korsten into Cottrell Str into Durban Rd or Standford Rd proceed into Rensburg Str into Soudien Rd and then into Old Uitenhage Rd to Durban Rd taxi rank, Uitenhage and return via the same route.
- 7.1.1.9. Korsten (Nelson Mandela Rural) (Origin), Greenacres (Nelson Mandela Rural) (Destination) ecbrcwd080(3200CY3209PF00045438)From taxi rank in Claire Str, Korsten into Cottrell Str into Durban Rd into C.J. Langenhoven Dr into Ring Rd into Greenacres taxi rank and return via the same route.

1) AOECWDLB1497 2) D HOR 4711140081082 93	<ol> <li>85 VAN DER KEMP STREET, PARKSIDE, PORT ELIZABETH, 6020 East Cape Long Distance Taxi Association</li> </ol>
<ul><li>4) not available New OL</li><li>6)</li></ul>	5) 1 x 14 (Seating) Gazette Number: PE6 (21 Sep 2018)

7.1.) Proposed List of Routes

- 7.1.1.) Minibus taxi-type service
- 7.1.1.1. Korsten (Nelson Mandela Rural) (Origin), Greenacres (Nelson Mandela Rural) (Destination) ecbrcwd080(3200CY3209PF00045438)From taxi rank in Claire Str, Korsten into Cottrell Str into Durban Rd into C.J. Langenhoven Dr into Ring Rd into Greenacres taxi rank and return via the same route.
- 7.1.1.2. Greenacres (Nelson Mandela Rural) (Origin), Timothy Valley (Port Elizabeth) (Destination) ecbrcwd081(3209PF320AGE00045439)From Greenacres taxi rank into Ring Rd into C.J. Langenhoven Dr into Durban Rd into Cottrell Str into Highfield Rd into Ablett Str into Standford Rd into Aubrey Str into Beetlestone Rd into Kobus Rd into Gail Rd into Helenvale terminus into Standford Rd to Cleary Park taxi rank through Salsoneville into Rensburg Str, Arcadia into Soudien Rd into William Slabbert Dr, Bloemendal to Timothy Valley (Ext 21) and return via the same route.
- 7.1.1.3. Korsten (Nelson Mandela Rural) (Origin), Bethelsdorp (Nelson Mandela Rural) (Destination) ecbrcwd078(3200CY32007C00045436)From taxi rank in Claire Str, Korsten into Cottrell Str into Durban Rd or Standford Rd straight to Cleary Park Taxi Rank into Rensburg Street into Soudien Rd into Akeer Str into Lawrence Erasmus Dr to Ext. 27/28/29/31/32/33/34 into Rensburg Str into Barberry Dr into Velocia Dr into Strelitzia Str into Barberry Dr into Pincushion Str into Rensburg Str into Butterlilly into Barberry Dr into Rensburg Str and return via the same route.
- 7.1.1.4. Korsten (Nelson Mandela Rural) (Origin), Uitenhage (Destination) ecbrcwd079(3200CY3100L900045437)From taxi rank in Claire Str, Korsten into Cottrell Str into Durban Rd or Standford Rd proceed into Rensburg Str into Soudien Rd and then into Old Uitenhage Rd to Durban Rd taxi rank, Uitenhage and return via the same route.
- 7.1.1.5. Norwich (Nelson Mandela Rural) (Origin), Greenacres (Nelson Mandela Rural) (Destination) ecbrcwd083(3209UM3209PF00045441)From Norwich taxi rank into Strand Str into Grace Str into Govan Mbeki Ave into Whites Rd into Western Rd into Rink Str or around Park Dr and into Rink Str into Cape Rd or straight into Westbourne Rd into Buckingham Rd or from Cape Rd into Albany Rd and into Buckingham Rd into Mount Rd into Cape Rd into Conningham Rd into Norvic Lane and into Rochelle Rd into Pimlicko Str into Ring Rd into Greenacres Taxi Rank and return via the same route.
- 7.1.1.6. Korsten (Nelson Mandela Rural) (Origin), Walmer (Nelson Mandela Rural) (Destination) ecbrcwd076(3200CY3200CH00045434)From taxi rank in Claire Str, Korsten into Cottrell Str into Durban Rd into Langenhoven Dr into Norvic Lane into Haven Rd into Ring Rd proceed into Pickering Str into Second Ave into Frank Str into Sixth Ave into Cape Rd into William Moffet Express Way into Allan Dr into Wheeler Dr into Mildon Rd into Channon Str into William Moffet Express Way into Main Road Walmer to Walmer Park Shopping Complex.

Return : From Walmer Park Shopping Complex into William Moffet Express Way into Circular Dr into A.G. Visser Lane into Overbaakens Rd into William Moffet Express Way towards shopping complex right at San Africa out at San Africa into William Moffet Express Way into Cape Rd into Langenhoven Dr into Durban Rd into Cottrell Str into taxi rank, Claire Str, Korsten.

Alternative Return Route : From William Moffet Express Way into Cape Rd into Sixth Ave into Burt Dr into Langenhoven Dr into Durban Rd into Cottrell Str into taxi rank, Claire Str, Korsten.

7.1.1.7. Korsten (Nelson Mandela Rural) (Origin), Norwich (Nelson Mandela Rural) (Destination) -

ecbrcwd077(3200CY3209UM00045435)From taxi rank in Claire Str, Korsten into Highfield Rd into Haworthia Dr into Saliehout Str, u-turn at Stream Str back into Saliehout Str into Haworthia Dr into Gail Rd into Saggitarius Rd, u-turn into Saggitarius Str into Gail Rd into Haworthia Dr into Calendula Dr, u-turn at Linum Str back into Calendula Dr into Haworthia Dr into Highfield Rd into Cottrell Str into Standford Rd via Harrower Rd via Fettes Rd via Kempston Rd via Uitenhage Rd via Govan Mbeki Ave via Holland Str via Russell Rd into Strand Str to Norwich taxi rank and return via the same route.

- 7.1.1.8. Korsten (Nelson Mandela Rural) (Origin), Cleary Park (Nelson Mandela Rural) (Destination) ecbrcwd074(3200CY3209PK00045431)From taxi rank in Claire Str, Korsten into Cottrell Str into Highfield Rd into Ablett Str into Standford Rd into Aubrey Str or Beetlestone Rd into Kobus Rd into Gail Rd or into Baatjies Str, Helenvale into Fitchards Str Terminus into Old Standford Rd back into Standford Rd into University Rd and into Cleary Park Taxi rank and return via the same route.
- 7.1.1.9. Korsten (Nelson Mandela Rural) (Origin), Timothy Valley (Port Elizabeth) (Destination) ecbrcwd075(3200CY320AGE00045433)From taxi rank in Claire Str, Korsten into Cottrell Str into Durban or Standford Rd Straight to Cleary Park taxi rank through Salsoneville into Rensburg Str, Arcadia into Soudien Rd into William Slabbert Dr, Bloemendal to Timothy Valley (Ext 21) and return via the same route.

, , , ,	NATHON GERALD ABRAHAMS 1185249089	3) 32 LOUIS BOTH 6230	HA STREET, LEVYVALE, UITENHAGE,
<ol> <li>4) not available</li> <li>New O</li> <li>6)</li> </ol>	L	5) 1 x 13 (Seating) Gazette Number:	PE6 (21 Sep 2018)

7.1.) Proposed List of Routes

7.1.1.) Staff service

7.1.1.1. Uitenhage (Origin), Uitenhage (Destination) - ECBRCWDUNSCHED076(1100L91100L900292939)EMPLOYEES FROM LOGISTIC PARK FROM THEIR RESIDENTIAL AREAS OF ROSEDALE, LANGA, MOUNTAIN VIEW, MANDELA, GAMBLE, DE MIST, VAN RIEBEECK HOOGTE, KWANOBUHLE AND DESPATCH TO THEIR PLACE OF EMPLOYMENT AT Q-PLUS IN LOGISTIC PARK, UITENHAGE AND RETURN VIA THE SAME ROUTE.

1)	AOECWDLB1497 99	2) SM Bekwa 4603155642082	3) 103 Sakuba Str, Zwide, Port Elizabeth, 6201 PORT ELIZABETH UNCEDO SERVICE TAXI ASSOCIATION		
4) 6)	not available		5) 1 x 15 (Seating) Gazette Number:	PE6 (21 Sep 2018)	

7.1.) Proposed List of Routes

- 7.1.1.) Minibus taxi-type service
- 7.1.1.1. Njoli Square (Nelson Mandela Rural) (Origin), East London (Destination) ecbrcwd445(3209UO31004U10045902)From Njoli taxi rank, Kwazakhele down Daku Rd then onto the M17 into Addo Rd onto the N2 via Ncanaha onto the R72 via Alexandria taxi rank (drop off & pick up) via Kenton-on-sea taxi rank (drop off & pick up) via Port Alfred taxi rank (drop off & pick up) proceed to North Str taxi rank, East London (drop off & pick up) and return via the same route.
- 7.1.1.2. Njoli Square (Nelson Mandela Rural) (Origin), Johannesburg Other (Johannesburg South) (Destination) ecbrcwd444(3209UO12059J10045901)From Njoli taxi rank, Kwazakhele down Daku Rd then onto the M17 into Addo Rd onto the N2 Freeway, then onto the R67 via Whittlesea taxi rank (drop off & pick up) via Queenstown, turn onto the N6 via Aliwal North, via Rouxville, via Smithfield, via Reddersburg, via Bloemfontein, via Kroonstad, via Ventersburg then proceed to the Park Station taxi rank, Johannesburg (drop off & pick up) and return via Colesburg, onto the N9, via Noupoort, via Middelburg, via Cradock then onto the N10 via Cookhouse, via Paterson, onto the N2, into Addo Rd, onto M17 then into Daku Rd to Njoli taxi rank, Kwazakhele, Port Elizabeth.
- 7.1.1.3. Njoli Square (Nelson Mandela Rural) (Origin), Umtata (Destination) ecbrcwd448(3209UO3100L110045905)From Njoli taxi rank, Kwazakhele down Daku Rd then onto the M17 into Addo Rd onto the N2 via Grahamstown, Raglan Str taxi rank (drop off & pick up) via Peddie taxi rank (drop off & pick up) via King William's Town, Market Square taxi rank (drop off & pick up) via Komga via Butterworth, Grubb Str taxi rank (drop off & pick up) then via Idutywa to Eagle Str taxi rank, Umtata (drop off & pick up) and return via the same route.
- 7.1.1.4. Njoli Square (Nelson Mandela Rural) (Origin), Khayelitsha (Khayelitsha) (Destination) ecbrcwd443(3209UO4200P910045899)From Njoli taxi rank, Kwazakhele alond Daku Rd, into Struandale Rd, into Ntshekisa Rd, into Uitenhage Rd onto the N2, via Humansdorp, via Plettenberg Bay, Skosana taxi rank, (drop off & pick up) via Knysna, Nelson Str taxi rank (drop off & pick up) via George, Cradock Str taxi rank (drop off & pick up) via Mosselbay, Bill Jeffrey Dr taxi rank (drop off & pick up) via Riversdale, via Riviersonderend, via Swellendam, via Caledon, via Grabouw via Somerset West proceed to the Khayelitsha taxi rank, Cape Town (drop off & pick up) and return via the same route.

- 7.1.1.5. Port Elizabeth (Origin), Port Elizabeth (Destination) ecbrcwd435(3100NP3100NP00045884)From Ngonyama taxi rank, Motherwell into Ngonyama Rd into Maku Rd into Addo Rd onto the N2 turn left to Kempston Rd off ramp up CJ Langenhoven Rd turn left to Greenacres Shopping Complex taxi rank and return via the same Route
- 7.1.1.6. Port Elizabeth (Origin), Port Elizabeth (Destination) ecbrcwd434(3100NP3100NP00045883)From Ngonyama taxi rank, Motherwell into Ngonyama Rd into Maku Rd into Addo Rd onto the N2 turn left to city off ramp M4 turn left to Humewood then into University Rd proceed to UPE Entrance, Summerstrand (drop off only) and return via the same route.
- 7.1.1.7. Port Elizabeth (Origin), Port Elizabeth (Destination) ecbrcwd433(3100NP3100NP00045881)From Ngonyama taxi rank, Motherwell into Ngonyama Rd into Maku Rd into Addo Rd onto the N2 turn left to Kempston Rd off ramp up CJ Langenhoven Rd into Cape Rd into William Moffett Rd into Buffelsfontein Rd proceed till end of the Road at the Chinese Shop (Mount Pleasant) and return via the same route.
- 7.1.1.8. Port Elizabeth (Origin), Uitenhage (Destination) ecbrcwd429(3100NP3100L900045876)From Njoli Square taxi rank, Kwazakhele up Daku Rd, into Struandale Rd into Spondo Str into Uitenhage Rd via Despatch then join Algoa Rd turn into Drostdy Str into Constitution Rd taxi rank, Uitenhage and return via Kwamagxaki Ralo Str then Koyana Str into Njoli Rd to Njoli Square taxi rank.
- 7.1.1.9. Port Elizabeth (Origin), Port Elizabeth (Destination) ecbrcwd428(3100NP3100NP00045875)From NU2 taxi rank, Motherwell turn into Ngonyama Rd, then into Maku Rd into Addo Rd into NU2, turn left to city off ramp M4 to Sidon Str into Darling Str into Govan Mbeki Ave, turn into Cawood Str, North End and return via the same route.

1) AOECWDLB149 00	8 2) Thembekile Reginald Ramncwana 6407225546085	<ol> <li>81 Luthuli Street, NU 2 Motherwell, Port Elizabeth, 6211 PORT ELIZABETH UNCEDO SERVICE TAXI ASSOCIATION</li> </ol>
<ol> <li>4) not available</li> <li>6)</li> </ol>	New OL	5) 1 x 15 (Seating) Gazette Number: PE6 (21 Sep 2018)

- 7.1.1.1. Port Elizabeth (Origin), Port Elizabeth (Destination) ecbrcwd428(3100NP3100NP00045875)From NU2 taxi rank, Motherwell turn into Ngonyama Rd, then into Maku Rd into Addo Rd into NU2, turn left to city off ramp M4 to Sidon Str into Darling Str into Govan Mbeki Ave, turn into Cawood Str, North End and return via the same route.
- 7.1.1.2. Port Elizabeth (Origin), Uitenhage (Destination) ecbrcwd429(3100NP3100L900045876)From Njoli Square taxi rank, Kwazakhele up Daku Rd, into Struandale Rd into Spondo Str into Uitenhage Rd via Despatch then join Algoa Rd turn into Drostdy Str into Constitution Rd taxi rank, Uitenhage and return via Kwamagxaki Ralo Str then Koyana Str into Njoli Rd to Njoli Square taxi rank.
- 7.1.1.3. Port Elizabeth (Origin), Port Elizabeth (Destination) ecbrcwd433(3100NP3100NP00045881)From Ngonyama taxi rank, Motherwell into Ngonyama Rd into Maku Rd into Addo Rd onto the N2 turn left to Kempston Rd off ramp up CJ Langenhoven Rd into Cape Rd into William Moffett Rd into Buffelsfontein Rd proceed till end of the Road at the Chinese Shop (Mount Pleasant) and return via the same route.
- 7.1.1.4. Port Elizabeth (Origin), Port Elizabeth (Destination) ecbrcwd434(3100NP3100NP00045883)From Ngonyama taxi rank, Motherwell into Ngonyama Rd into Maku Rd into Addo Rd onto the N2 turn left to city off ramp M4 turn left to Humewood then into University Rd proceed to UPE Entrance, Summerstrand (drop off only) and return via the same route.
- 7.1.1.5. Port Elizabeth (Origin), Port Elizabeth (Destination) ecbrcwd435(3100NP3100NP00045884)From Ngonyama taxi rank, Motherwell into Ngonyama Rd into Maku Rd into Addo Rd onto the N2 turn left to Kempston Rd off ramp up CJ Langenhoven Rd turn left to Greenacres Shopping Complex taxi rank and return via the same Route
- 7.1.1.6. Njoli Square (Nelson Mandela Rural) (Origin), Umtata (Destination) ecbrcwd448(3209UO3100L110045905)From Njoli taxi rank, Kwazakhele down Daku Rd then onto the M17 into Addo Rd onto the N2 via Grahamstown, Raglan Str taxi rank (drop off & pick up) via Peddie taxi rank (drop off & pick up) via King William's Town, Market Square taxi rank (drop off & pick up) via Komga via Butterworth, Grubb Str taxi rank (drop off & pick up) then via Idutywa to Eagle Str taxi rank, Umtata (drop off & pick up) and return via the same route.
- 7.1.1.7. Njoli Square (Nelson Mandela Rural) (Origin), Johannesburg Other (Johannesburg South) (Destination) ecbrcwd444(3209UO12059J10045901)From Njoli taxi rank, Kwazakhele down Daku Rd then onto the M17 into Addo Rd onto the N2 Freeway, then onto the R67 via Whittlesea taxi rank (drop off & pick up) via Queenstown, turn onto the N6 via Aliwal North, via Rouxville, via Smithfield, via Reddersburg, via Bloemfontein, via Kroonstad, via Ventersburg then proceed to the Park Station taxi rank, Johannesburg (drop off & pick up) and return via Colesburg, onto the N9, via Noupoort, via Middelburg, via Cradock then onto the N10 via Cookhouse, via Paterson, onto the N2, into Addo Rd, onto M17 then into Daku Rd to Njoli taxi rank, Kwazakhele, Port Elizabeth.
- 7.1.1.8. Njoli Square (Nelson Mandela Rural) (Origin), Khayelitsha (Khayelitsha) (Destination) -

<sup>7.1.1.)</sup> Minibus taxi-type service

ecbrcwd443(3209UO4200P910045899)From Nioli taxi rank. Kwazakhele alond Daku Rd. into Struandale Rd. into Ntshekisa Rd, into Uitenhage Rd onto the N2, via Humansdorp, via Plettenberg Bay, Skosana taxi rank, (drop off & pick up) via Knysna, Nelson Str taxi rank (drop off & pick up) via George, Cradock Str taxi rank (drop off & pick up) via Mosselbay, Bill Jeffrey Dr taxi rank (drop off & pick up) via Riversdale, via Riviersonderend, via Swellendam, via Caledon, via Grabouw via Somerset West proceed to the Khayelitsha taxi rank, Cape Town (drop off & pick up) and return via the same route.

7.1.1.9. Njoli Square (Nelson Mandela Rural) (Origin), East London (Destination) - ecbrcwd445(3209UO31004U10045902)From Njoli taxi rank, Kwazakhele down Daku Rd then onto the M17 into Addo Rd onto the N2 via Ncanaha onto the R72 via Alexandria taxi rank (drop off & pick up) via Kenton-on-sea taxi rank (drop off & pick up) via Port Alfred taxi rank (drop off & pick up) proceed to North Str taxi rank, East London (drop off & pick up) and return via the same route.

1)	AOECWDLB1498 01	2) NA NDYOVA 4807075865083	3)		ehlala street, Kwa-Zakhele, Port PORT ELIZABETH UNCEDO ASSOCIATION
4)	not available	New OL	5)	1 x 6 (Seating)	
6)	PORT FLIZABETH	UNCEDO SERVICE TAXI ASSOCIATION	Ga	azette Number:	PE6 (21 Sep 2018)

SOCIATION Gazette Number: PE6 (21 Sep 2018) P.O. Box 145, Main street, Port Elizabeth, 6001

7.1.) Proposed List of Routes

- 7.1.1.) Minibus taxi-type service
- 7.1.1.1. Nioli Square (Nelson Mandela Rural) (Origin). East London (Destination) ecbrcwd445(3209UO31004U10045902)From Njoli taxi rank, Kwazakhele down Daku Rd then onto the M17 into Addo Rd onto the N2 via Ncanaha onto the R72 via Alexandria taxi rank (drop off & pick up) via Kenton-on-sea taxi rank (drop off & pick up) via Port Alfred taxi rank (drop off & pick up) proceed to North Str taxi rank, East London (drop off & pick up) and return via the same route.
- 7.1.1.2. Njoli Square (Nelson Mandela Rural) (Origin), Johannesburg Other (Johannesburg South) (Destination) ecbrcwd444(3209UO12059J10045901)From Njoli taxi rank, Kwazakhele down Daku Rd then onto the M17 into Addo Rd onto the N2 Freeway, then onto the R67 via Whittlesea taxi rank (drop off & pick up) via Queenstown, turn onto the N6 via Aliwal North, via Rouxville, via Smithfield, via Reddersburg, via Bloemfontein, via Kroonstad, via Ventersburg then proceed to the Park Station taxi rank, Johannesburg (drop off & pick up) and return via Colesburg, onto the N9, via Noupoort, via Middelburg, via Cradock then onto the N10 via Cookhouse, via Paterson, onto the N2, into Addo Rd, onto M17 then into Daku Rd to Njoli taxi rank, Kwazakhele, Port Elizabeth.
- 7.1.1.3. Njoli Square (Nelson Mandela Rural) (Origin), Umtata (Destination) ecbrcwd448(3209UO3100L110045905)From Njoli taxi rank, Kwazakhele down Daku Rd then onto the M17 into Addo Rd onto the N2 via Grahamstown, Raglan Str taxi rank (drop off & pick up) via Peddie taxi rank (drop off & pick up) via King William's Town, Market Square taxi rank (drop off & pick up) via Komga via Butterworth, Grubb Str taxi rank (drop off & pick up) then via Idutywa to Eagle Str taxi rank, Umtata (drop off & pick up) and return via the same route.

7.1.1.4. Njoli Square (Nelson Mandela Rural) (Origin), Khayelitsha (Khayelitsha) (Destination) ecbrcwd443(3209UO4200P910045899)From Njoli taxi rank, Kwazakhele alond Daku Rd, into Struandale Rd, into Ntshekisa Rd, into Uitenhage Rd onto the N2, via Humansdorp, via Plettenberg Bay, Skosana taxi rank, (drop off & pick up) via Knysna, Nelson Str taxi rank (drop off & pick up) via George, Cradock Str taxi rank (drop off & pick up) via Mosselbay, Bill Jeffrey Dr taxi rank (drop off & pick up) via Riversdale, via Riviersonderend, via Swellendam, via Caledon, via Grabouw via Somerset West proceed to the Khayelitsha taxi rank, Cape Town (drop off & pick up) and return via the same route

1) AOECWDLB1498 2) Makwedini MATINISE 5712055402080 3) 39 GQUNGE, SWARTKOPS VALLEY, PORT 02 ELIZABETH, 6210 PORT ELIZABETH UNCEDO SERVICE TAXI ASSOCIATION

4) not available New OL

5) 1 x 15 (Seating) 6) PORT ELIZABETH UNCEDO SERVICE TAXI ASSOCIATION Gazette Number: PE6 (21 Sep 2018) P.O. Box 145, Main street, Port Elizabeth, 6001

7.1.) Proposed List of Routes

7.1.1.) Minibus taxi-type service

7.1.1.1. Njoli Square (Nelson Mandela Rural) (Origin), Khayelitsha (Khayelitsha) (Destination) ecbrcwd443(3209UO4200P910045899)From Njoli taxi rank, Kwazakhele alond Daku Rd, into Struandale Rd, into Ntshekisa Rd, into Uitenhage Rd onto the N2, via Humansdorp, via Plettenberg Bay, Skosana taxi rank, (drop off & pick up) via Knysna, Nelson Str taxi rank (drop off & pick up) via George, Cradock Str taxi rank (drop off & pick up) via Mosselbay, Bill Jeffrey Dr taxi rank (drop off & pick up) via Riversdale, via Riviersonderend, via Swellendam, via Caledon, via Grabouw via Somerset West proceed to the Khavelitsha taxi rank, Cape Town (drop off & pick up) and return via the same route.

- 7.1.1.2. Port Elizabeth (Origin), Port Elizabeth (Destination) ecbrcwd434(3100NP3100NP00045883)From Ngonyama taxi rank, Motherwell into Ngonyama Rd into Maku Rd into Addo Rd onto the N2 turn left to city off ramp M4 turn left to Humewood then into University Rd proceed to UPE Entrance, Summerstrand (drop off only) and return via the same route.
- 7.1.1.3. Port Elizabeth (Origin), Port Elizabeth (Destination) ecbrcwd435(3100NP3100NP00045884)From Ngonyama taxi rank, Motherwell into Ngonyama Rd into Maku Rd into Addo Rd onto the N2 turn left to Kempston Rd off ramp up CJ Langenhoven Rd turn left to Greenacres Shopping Complex taxi rank and return via the same Route
- 7.1.1.4. Port Elizabeth (Origin), Port Elizabeth (Destination) ecbrcwd433(3100NP3100NP00045881)From Ngonyama taxi rank, Motherwell into Ngonyama Rd into Maku Rd into Addo Rd onto the N2 turn left to Kempston Rd off ramp up CJ Langenhoven Rd into Cape Rd into William Moffett Rd into Buffelsfontein Rd proceed till end of the Road at the Chinese Shop (Mount Pleasant) and return via the same route.
- 7.1.1.5. Port Elizabeth (Origin), Uitenhage (Destination) ecbrcwd429(3100NP3100L900045876)From Njoli Square taxi rank, Kwazakhele up Daku Rd, into Struandale Rd into Spondo Str into Uitenhage Rd via Despatch then join Algoa Rd turn into Drostdy Str into Constitution Rd taxi rank, Uitenhage and return via Kwamagxaki Ralo Str then Koyana Str into Njoli Rd to Njoli Square taxi rank.
- 7.1.1.6. Port Elizabeth (Origin), Port Elizabeth (Destination) ecbrcwd428(3100NP3100NP00045875)From NU2 taxi rank, Motherwell turn into Ngonyama Rd, then into Maku Rd into Addo Rd into NU2, turn left to city off ramp M4 to Sidon Str into Darling Str into Govan Mbeki Ave, turn into Cawood Str, North End and return via the same route.
- 7.1.1.7. Njoli Square (Nelson Mandela Rural) (Origin), Umtata (Destination) ecbrcwd448(3209UO3100L110045905)From Njoli taxi rank, Kwazakhele down Daku Rd then onto the M17 into Addo Rd onto the N2 via Grahamstown, Raglan Str taxi rank (drop off & pick up) via Peddie taxi rank (drop off & pick up) via King William's Town, Market Square taxi rank (drop off & pick up) via Komga via Butterworth, Grubb Str taxi rank (drop off & pick up) then via Idutywa to Eagle Str taxi rank, Umtata (drop off & pick up) and return via the same route.
- 7.1.1.8. Njoli Square (Nelson Mandela Rural) (Origin), Johannesburg Other (Johannesburg South) (Destination) ecbrcwd444(3209UO12059J10045901)From Njoli taxi rank, Kwazakhele down Daku Rd then onto the M17 into Addo Rd onto the N2 Freeway, then onto the R67 via Whittlesea taxi rank (drop off & pick up) via Queenstown, turn onto the N6 via Aliwal North, via Rouxville, via Smithfield, via Reddersburg, via Bloemfontein, via Kroonstad, via Ventersburg then proceed to the Park Station taxi rank, Johannesburg (drop off & pick up) and return via Colesburg, onto the N9, via Noupoort, via Middelburg, via Cradock then onto the N10 via Cookhouse, via Paterson, onto the N2, into Addo Rd, onto M17 then into Daku Rd to Njoli taxi rank, Kwazakhele, Port Elizabeth.
- 7.1.1.9. Njoli Square (Nelson Mandela Rural) (Origin), East London (Destination) ecbrcwd445(3209UO31004U10045902)From Njoli taxi rank, Kwazakhele down Daku Rd then onto the M17 into Addo Rd onto the N2 via Ncanaha onto the R72 via Alexandria taxi rank (drop off & pick up) via Kenton-on-sea taxi rank (drop off & pick up) via Port Alfred taxi rank (drop off & pick up) proceed to North Str taxi rank, East London (drop off & pick up) and return via the same route.

1)	AOECWDLB1498	2) Makwedini MATINISE 5712055402080	, , ,	
	04		7 -	10 PORT ELIZABETH UNCEDO
			SERVICE TAXI	ASSOCIATION
4)	not available	New OL	5) 1 x 15 (Seating)	
6)	PORT ELIZABETH	I UNCEDO SERVICE TAXI ASSOCIATION	Gazette Number:	PE6 (21 Sep 2018)
,	P.O. Box 145, Main	n street, Port Elizabeth, 6001		

7.1.) Proposed List of Routes

7.1.1.) Minibus taxi-type service

- 7.1.1.1. Njoli Square (Nelson Mandela Rural) (Origin), East London (Destination) ecbrcwd445(3209UO31004U10045902)From Njoli taxi rank, Kwazakhele down Daku Rd then onto the M17 into Addo Rd onto the N2 via Ncanaha onto the R72 via Alexandria taxi rank (drop off & pick up) via Kenton-on-sea taxi rank (drop off & pick up) via Port Alfred taxi rank (drop off & pick up) proceed to North Str taxi rank, East London (drop off & pick up) and return via the same route.
- 7.1.1.2. Njoli Square (Nelson Mandela Rural) (Origin), Johannesburg Other (Johannesburg South) (Destination) ecbrcwd444(3209UO12059J10045901)From Njoli taxi rank, Kwazakhele down Daku Rd then onto the M17 into Addo Rd onto the N2 Freeway, then onto the R67 via Whittlesea taxi rank (drop off & pick up) via Queenstown, turn onto the N6 via Aliwal North, via Rouxville, via Smithfield, via Reddersburg, via Bloemfontein, via Kroonstad, via Ventersburg then proceed to the Park Station taxi rank, Johannesburg (drop off & pick up) and return via Colesburg, onto the N9, via Noupoort, via Middelburg, via Cradock then onto the N10 via Cookhouse, via Paterson, onto the N2, into Addo Rd, onto M17 then into Daku Rd to Njoli taxi rank, Kwazakhele, Port Elizabeth.
- 7.1.1.3. Njoli Square (Nelson Mandela Rural) (Origin), Khayelitsha (Khayelitsha) (Destination) ecbrcwd443(3209UO4200P910045899)From Njoli taxi rank, Kwazakhele alond Daku Rd, into Struandale Rd, into Ntshekisa Rd, into Uitenhage Rd onto the N2, via Humansdorp, via Plettenberg Bay, Skosana taxi rank, (drop off & pick up) via Knysna, Nelson Str taxi rank (drop off & pick up) via George, Cradock Str taxi rank (drop off & pick up) via

Mosselbay, Bill Jeffrey Dr taxi rank (drop off & pick up) via Riversdale, via Riviersonderend, via Swellendam, via Caledon, via Grabouw via Somerset West proceed to the Khayelitsha taxi rank, Cape Town (drop off & pick up) and return via the same route.

- 7.1.1.4. Njoli Square (Nelson Mandela Rural) (Origin), Umtata (Destination) ecbrcwd448(3209UO3100L110045905)From Njoli taxi rank, Kwazakhele down Daku Rd then onto the M17 into Addo Rd onto the N2 via Grahamstown, Raglan Str taxi rank (drop off & pick up) via Peddie taxi rank (drop off & pick up) via King William's Town, Market Square taxi rank (drop off & pick up) via Komga via Butterworth, Grubb Str taxi rank (drop off & pick up) then via Idutywa to Eagle Str taxi rank, Umtata (drop off & pick up) and return via the same route.
- 7.1.1.5. Port Elizabeth (Origin), Port Elizabeth (Destination) ecbrcwd428(3100NP3100NP00045875)From NU2 taxi rank, Motherwell turn into Ngonyama Rd, then into Maku Rd into Addo Rd into NU2, turn left to city off ramp M4 to Sidon Str into Darling Str into Govan Mbeki Ave, turn into Cawood Str, North End and return via the same route.
- 7.1.1.6. Port Elizabeth (Origin), Port Elizabeth (Destination) ecbrcwd433(3100NP3100NP00045881)From Ngonyama taxi rank, Motherwell into Ngonyama Rd into Maku Rd into Addo Rd onto the N2 turn left to Kempston Rd off ramp up CJ Langenhoven Rd into Cape Rd into William Moffett Rd into Buffelsfontein Rd proceed till end of the Road at the Chinese Shop (Mount Pleasant) and return via the same route.
- 7.1.1.7. Port Elizabeth (Origin), Uitenhage (Destination) ecbrcwd429(3100NP3100L900045876)From Njoli Square taxi rank, Kwazakhele up Daku Rd, into Struandale Rd into Spondo Str into Uitenhage Rd via Despatch then join Algoa Rd turn into Drostdy Str into Constitution Rd taxi rank, Uitenhage and return via Kwamagxaki Ralo Str then Koyana Str into Njoli Rd to Njoli Square taxi rank.
- 7.1.1.8. Port Elizabeth (Origin), Port Elizabeth (Destination) ecbrcwd434(3100NP3100NP00045883)From Ngonyama taxi rank, Motherwell into Ngonyama Rd into Maku Rd into Addo Rd onto the N2 turn left to city off ramp M4 turn left to Humewood then into University Rd proceed to UPE Entrance, Summerstrand (drop off only) and return via the same route.
- 7.1.1.9. Port Elizabeth (Origin), Port Elizabeth (Destination) ecbrcwd435(3100NP3100NP00045884)From Ngonyama taxi rank, Motherwell into Ngonyama Rd into Maku Rd into Addo Rd onto the N2 turn left to Kempston Rd off ramp up CJ Langenhoven Rd turn left to Greenacres Shopping Complex taxi rank and return via the same Route
- 1) AOECWDLB14982) SL Khani 73100154410883) 17 Cwili street, Swartkops valley, Port Elizabeth, 6210<br/>PORT ELIZABETH UNCEDO SERVICE TAXI<br/>ASSOCIATION4) not availableNew OL5) 1 x 15 (Seating)6)Gazette Number:PE6 (21 Sep 2018)
- 7.1.) Proposed List of Routes
- 7.1.1.) Minibus taxi-type service
- 7.1.1.1. Port Elizabeth (Origin), Port Elizabeth (Destination) ecbrcwd435(3100NP3100NP00045884)From Ngonyama taxi rank, Motherwell into Ngonyama Rd into Maku Rd into Addo Rd onto the N2 turn left to Kempston Rd off ramp up CJ Langenhoven Rd turn left to Greenacres Shopping Complex taxi rank and return via the same Route
- 7.1.1.2. Njoli Square (Nelson Mandela Rural) (Origin), Khayelitsha (Khayelitsha) (Destination) ecbrcwd443(3209UO4200P910045899)From Njoli taxi rank, Kwazakhele alond Daku Rd, into Struandale Rd, into Ntshekisa Rd, into Uitenhage Rd onto the N2, via Humansdorp, via Plettenberg Bay, Skosana taxi rank, (drop off & pick up) via Knysna, Nelson Str taxi rank (drop off & pick up) via George, Cradock Str taxi rank (drop off & pick up) via Mosselbay, Bill Jeffrey Dr taxi rank (drop off & pick up) via Riversdale, via Riviersonderend, via Swellendam, via Caledon, via Grabouw via Somerset West proceed to the Khayelitsha taxi rank, Cape Town (drop off & pick up) and return via the same route.
- 7.1.1.3. Port Elizabeth (Origin), Port Elizabeth (Destination) ecbrcwd434(3100NP3100NP00045883)From Ngonyama taxi rank, Motherwell into Ngonyama Rd into Maku Rd into Addo Rd onto the N2 turn left to city off ramp M4 turn left to Humewood then into University Rd proceed to UPE Entrance, Summerstrand (drop off only) and return via the same route.
- 7.1.1.4. Port Elizabeth (Origin), Port Elizabeth (Destination) ecbrcwd433(3100NP3100NP00045881)From Ngonyama taxi rank, Motherwell into Ngonyama Rd into Maku Rd into Addo Rd onto the N2 turn left to Kempston Rd off ramp up CJ Langenhoven Rd into Cape Rd into William Moffett Rd into Buffelsfontein Rd proceed till end of the Road at the Chinese Shop (Mount Pleasant) and return via the same route.
- 7.1.1.5. Port Elizabeth (Origin), Uitenhage (Destination) ecbrcwd429(3100NP3100L900045876)From Njoli Square taxi rank, Kwazakhele up Daku Rd, into Struandale Rd into Spondo Str into Uitenhage Rd via Despatch then join Algoa Rd turn into Drostdy Str into Constitution Rd taxi rank, Uitenhage and return via Kwamagxaki Ralo Str then Koyana Str into Njoli Rd to Njoli Square taxi rank.
- 7.1.1.6. Port Elizabeth (Origin), Port Elizabeth (Destination) ecbrcwd428(3100NP3100NP00045875)From NU2 taxi rank,

Motherwell turn into Ngonyama Rd, then into Maku Rd into Addo Rd into NU2, turn left to city off ramp M4 to Sidon Str into Darling Str into Govan Mbeki Ave, turn into Cawood Str, North End and return via the same route.

- 7.1.1.7. Njoli Square (Nelson Mandela Rural) (Origin), Umtata (Destination) ecbrcwd448(3209UO3100L110045905)From Njoli taxi rank, Kwazakhele down Daku Rd then onto the M17 into Addo Rd onto the N2 via Grahamstown, Raglan Str taxi rank (drop off & pick up) via Peddie taxi rank (drop off & pick up) via King William's Town, Market Square taxi rank (drop off & pick up) via Komga via Butterworth, Grubb Str taxi rank (drop off & pick up) then via Idutywa to Eagle Str taxi rank, Umtata (drop off & pick up) and return via the same route.
- 7.1.1.8. Njoli Square (Nelson Mandela Rural) (Origin), East London (Destination) ecbrcwd445(3209UO31004U10045902)From Njoli taxi rank, Kwazakhele down Daku Rd then onto the M17 into Addo Rd onto the N2 via Ncanaha onto the R72 via Alexandria taxi rank (drop off & pick up) via Kenton-on-sea taxi rank (drop off & pick up) via Port Alfred taxi rank (drop off & pick up) proceed to North Str taxi rank, East London (drop off & pick up) and return via the same route.
- 7.1.1.9. Njoli Square (Nelson Mandela Rural) (Origin), Johannesburg Other (Johannesburg South) (Destination) ecbrcwd444(3209UO12059J10045901)From Njoli taxi rank, Kwazakhele down Daku Rd then onto the M17 into Addo Rd onto the N2 Freeway, then onto the R67 via Whittlesea taxi rank (drop off & pick up) via Queenstown, turn onto the N6 via Aliwal North, via Rouxville, via Smithfield, via Reddersburg, via Bloemfontein, via Kroonstad, via Ventersburg then proceed to the Park Station taxi rank, Johannesburg (drop off & pick up) and return via Colesburg, onto the N9, via Noupoort, via Middelburg, via Cradock then onto the N10 via Cookhouse, via Paterson, onto the N2, into Addo Rd, onto M17 then into Daku Rd to Njoli taxi rank, Kwazakhele, Port Elizabeth.

1) AOECWDLB1498 2 09	2) SIMILO, LENNOX TSAWU 8109095883089	ELIZABETH, 6	TREET, JOE SLOVO WEST, PORT 001 PORT ELIZABETH UNCEDO I ASSOCIATION
4) not available N 6)	New OL	5) 1 x 6 (Seating) Gazette Number:	PE6 (21 Sep 2018)

7.1.) Proposed List of Routes

7.1.1.) Minibus taxi-type service

- 7.1.1.1. Njoli Square (Nelson Mandela Rural) (Origin), East London (Destination) ecbrcwd445(3209UO31004U10045902)From Njoli taxi rank, Kwazakhele down Daku Rd then onto the M17 into Addo Rd onto the N2 via Ncanaha onto the R72 via Alexandria taxi rank (drop off & pick up) via Kenton-on-sea taxi rank (drop off & pick up) via Port Alfred taxi rank (drop off & pick up) proceed to North Str taxi rank, East London (drop off & pick up) and return via the same route.
- 7.1.1.2. Njoli Square (Nelson Mandela Rural) (Origin), Johannesburg Other (Johannesburg South) (Destination) ecbrcwd444(3209UO12059J10045901)From Njoli taxi rank, Kwazakhele down Daku Rd then onto the M17 into Addo Rd onto the N2 Freeway, then onto the R67 via Whittlesea taxi rank (drop off & pick up) via Queenstown, turn onto the N6 via Aliwal North, via Rouxville, via Smithfield, via Reddersburg, via Bloemfontein, via Kroonstad, via Ventersburg then proceed to the Park Station taxi rank, Johannesburg (drop off & pick up) and return via Colesburg, onto the N9, via Noupoort, via Middelburg, via Cradock then onto the N10 via Cookhouse, via Paterson, onto the N2, into Addo Rd, onto M17 then into Daku Rd to Njoli taxi rank, Kwazakhele, Port Elizabeth.
- 7.1.1.3. Njoli Square (Nelson Mandela Rural) (Origin), Umtata (Destination) ecbrcwd448(3209UO3100L110045905)From Njoli taxi rank, Kwazakhele down Daku Rd then onto the M17 into Addo Rd onto the N2 via Grahamstown, Raglan Str taxi rank (drop off & pick up) via Peddie taxi rank (drop off & pick up) via King William's Town, Market Square taxi rank (drop off & pick up) via Komga via Butterworth, Grubb Str taxi rank (drop off & pick up) then via Idutywa to Eagle Str taxi rank, Umtata (drop off & pick up) and return via the same route.
- 7.1.1.4. Njoli Square (Nelson Mandela Rural) (Origin), Khayelitsha (Khayelitsha) (Destination) ecbrcwd443(3209UO4200P910045899)From Njoli taxi rank, Kwazakhele alond Daku Rd, into Struandale Rd, into Ntshekisa Rd, into Uitenhage Rd onto the N2, via Humansdorp, via Plettenberg Bay, Skosana taxi rank, (drop off & pick up) via Knysna, Nelson Str taxi rank (drop off & pick up) via George, Cradock Str taxi rank (drop off & pick up) via Mosselbay, Bill Jeffrey Dr taxi rank (drop off & pick up) via Riversdale, via Riviersonderend, via Swellendam, via Caledon, via Grabouw via Somerset West proceed to the Khayelitsha taxi rank, Cape Town (drop off & pick up) and return via the same route.

7.1.) Proposed List of Routes

AOECWDLB1498 2) MAFU WILMOT MSIZI 5201235728085 3) 28 MANGCAKA STREET, KWAMAGXAKI, PORT ELIZABETH, 6201 PORT ELIZABETH UNCEDO SERVICE TAXI ASSOCIATION
 not available New OL 5) 1 x 6 (Seating)
 PORT ELIZABETH UNCEDO SERVICE TAXI ASSOCIATION Gazette Number: PE6 (21 Sep 2018) P.O. Box 145, Main street, Port Elizabeth, 6001

# 7.1.1.) Minibus taxi-type service

same route

- 7.1.1.1. Njoli Square (Nelson Mandela Rural) (Origin), Khayelitsha (Khayelitsha) (Destination) ecbrcwd443(3209UO4200P910045899)From Njoli taxi rank, Kwazakhele alond Daku Rd, into Struandale Rd, into Ntshekisa Rd, into Uitenhage Rd onto the N2, via Humansdorp, via Plettenberg Bay, Skosana taxi rank, (drop off & pick up) via Knysna, Nelson Str taxi rank (drop off & pick up) via George, Cradock Str taxi rank (drop off & pick up) via Mosselbay, Bill Jeffrey Dr taxi rank (drop off & pick up) via Riversdale, via Riviersonderend, via Swellendam, via Caledon, via Grabouw via Somerset West proceed to the Khayelitsha taxi rank, Cape Town (drop off & pick up) and return via the
- 7.1.1.2. Njoli Square (Nelson Mandela Rural) (Origin), Umtata (Destination) ecbrcwd448(3209UO3100L110045905)From Njoli taxi rank, Kwazakhele down Daku Rd then onto the M17 into Addo Rd onto the N2 via Grahamstown, Raglan Str taxi rank (drop off & pick up) via Peddie taxi rank (drop off & pick up) via King William's Town, Market Square taxi rank (drop off & pick up) via Komga via Butterworth, Grubb Str taxi rank (drop off & pick up) then via Idutywa to Eagle Str taxi rank, Umtata (drop off & pick up) and return via the same route.
- 7.1.1.3. Njoli Square (Nelson Mandela Rural) (Origin), Johannesburg Other (Johannesburg South) (Destination) ecbrcwd444(3209UO12059J10045901)From Njoli taxi rank, Kwazakhele down Daku Rd then onto the M17 into Addo Rd onto the N2 Freeway, then onto the R67 via Whittlesea taxi rank (drop off & pick up) via Queenstown, turn onto the N6 via Aliwal North, via Rouxville, via Smithfield, via Reddersburg, via Bloemfontein, via Kroonstad, via Ventersburg then proceed to the Park Station taxi rank, Johannesburg (drop off & pick up) and return via Colesburg, onto the N9, via Noupoort, via Middelburg, via Cradock then onto the N10 via Cookhouse, via Paterson, onto the N2, into Addo Rd, onto M17 then into Daku Rd to Njoli taxi rank, Kwazakhele, Port Elizabeth.
- 7.1.1.4. Njoli Square (Nelson Mandela Rural) (Origin), East London (Destination) ecbrcwd445(3209UO31004U10045902)From Njoli taxi rank, Kwazakhele down Daku Rd then onto the M17 into Addo Rd onto the N2 via Ncanaha onto the R72 via Alexandria taxi rank (drop off & pick up) via Kenton-on-sea taxi rank (drop off & pick up) via Port Alfred taxi rank (drop off & pick up) proceed to North Str taxi rank, East London (drop off & pick up) and return via the same route.

1) AOECWDLB1498 11	2) FUNDILE BOYCE 7912225199081	3) 60 NGOMA STREET, NU9 MOTHERWELL, PORT ELZABETH, 6211 PORT ELIZABETH UNCEDO SERVICE TAXI ASSOCIATION
<ol> <li>4) not available</li> <li>6)</li> </ol>	New OL	5) 1 x 15 (Seating) Gazette Number: PE6 (21 Sep 2018)

7.1.) Proposed List of Routes

- 7.1.1.) Minibus taxi-type service
- 7.1.1.1. Njoli Square (Nelson Mandela Rural) (Origin), East London (Destination) ecbrcwd445(3209UO31004U10045902)From Njoli taxi rank, Kwazakhele down Daku Rd then onto the M17 into Addo Rd onto the N2 via Ncanaha onto the R72 via Alexandria taxi rank (drop off & pick up) via Kenton-on-sea taxi rank (drop off & pick up) via Port Alfred taxi rank (drop off & pick up) proceed to North Str taxi rank, East London (drop off & pick up) and return via the same route.
- 7.1.1.2. Njoli Square (Nelson Mandela Rural) (Origin), Khayelitsha (Khayelitsha) (Destination) ecbrcwd443(3209UO4200P910045899)From Njoli taxi rank, Kwazakhele alond Daku Rd, into Struandale Rd, into Ntshekisa Rd, into Uitenhage Rd onto the N2, via Humansdorp, via Plettenberg Bay, Skosana taxi rank, (drop off & pick up) via Knysna, Nelson Str taxi rank (drop off & pick up) via George, Cradock Str taxi rank (drop off & pick up) via Mosselbay, Bill Jeffrey Dr taxi rank (drop off & pick up) via Riversdale, via Riviersonderend, via Swellendam, via Caledon, via Grabouw via Somerset West proceed to the Khayelitsha taxi rank, Cape Town (drop off & pick up) and return via the same route.
- 7.1.1.3. Njoli Square (Nelson Mandela Rural) (Origin), Johannesburg Other (Johannesburg South) (Destination) ecbrcwd444(3209UO12059J10045901)From Njoli taxi rank, Kwazakhele down Daku Rd then onto the M17 into Addo Rd onto the N2 Freeway, then onto the R67 via Whittlesea taxi rank (drop off & pick up) via Queenstown, turn onto the N6 via Aliwal North, via Rouxville, via Smithfield, via Reddersburg, via Bloemfontein, via Kroonstad, via Ventersburg then proceed to the Park Station taxi rank, Johannesburg (drop off & pick up) and return via Colesburg, onto the N9, via Noupoort, via Middelburg, via Cradock then onto the N10 via Cookhouse, via Paterson, onto the N2, into Addo Rd, onto M17 then into Daku Rd to Njoli taxi rank, Kwazakhele, Port Elizabeth.
- 7.1.1.4. Njoli Square (Nelson Mandela Rural) (Origin), Umtata (Destination) ecbrcwd448(3209UO3100L110045905)From Njoli taxi rank, Kwazakhele down Daku Rd then onto the M17 into Addo Rd onto the N2 via Grahamstown, Raglan Str taxi rank (drop off & pick up) via Peddie taxi rank (drop off & pick up) via King William's Town, Market Square taxi rank (drop off & pick up) via Komga via Butterworth, Grubb Str taxi rank (drop off & pick up) then via Idutywa to Eagle Str taxi rank, Umtata (drop off & pick up) and return via the same route.
- 7.1.1.5. Port Elizabeth (Origin), Port Elizabeth (Destination) ecbrcwd435(3100NP3100NP00045884)From Ngonyama taxi rank, Motherwell into Ngonyama Rd into Maku Rd into Addo Rd onto the N2 turn left to Kempston Rd off ramp up CJ Langenhoven Rd turn left to Greenacres Shopping Complex taxi rank and return via the same Route

- 7.1.1.6. Port Elizabeth (Origin), Port Elizabeth (Destination) ecbrcwd434(3100NP3100NP00045883)From Ngonyama taxi rank, Motherwell into Ngonyama Rd into Maku Rd into Addo Rd onto the N2 turn left to city off ramp M4 turn left to Humewood then into University Rd proceed to UPE Entrance, Summerstrand (drop off only) and return via the same route.
- 7.1.1.7. Port Elizabeth (Origin), Uitenhage (Destination) ecbrcwd429(3100NP3100L900045876)From Njoli Square taxi rank, Kwazakhele up Daku Rd, into Struandale Rd into Spondo Str into Uitenhage Rd via Despatch then join Algoa Rd turn into Drostdy Str into Constitution Rd taxi rank, Uitenhage and return via Kwamagxaki Ralo Str then Koyana Str into Njoli Rd to Njoli Square taxi rank.
- 7.1.1.8. Port Elizabeth (Origin), Port Elizabeth (Destination) ecbrcwd433(3100NP3100NP00045881)From Ngonyama taxi rank, Motherwell into Ngonyama Rd into Maku Rd into Addo Rd onto the N2 turn left to Kempston Rd off ramp up CJ Langenhoven Rd into Cape Rd into William Moffett Rd into Buffelsfontein Rd proceed till end of the Road at the Chinese Shop (Mount Pleasant) and return via the same route.
- 7.1.1.9. Port Elizabeth (Origin), Port Elizabeth (Destination) ecbrcwd428(3100NP3100NP00045875)From NU2 taxi rank, Motherwell turn into Ngonyama Rd, then into Maku Rd into Addo Rd into NU2, turn left to city off ramp M4 to Sidon Str into Darling Str into Govan Mbeki Ave, turn into Cawood Str, North End and return via the same route.

1) AOECWDLB1498 2 12	2) SW Huys 4307075596085	<ol> <li>117 Pityana Street, Kwa-Nobuhle, Uitenhage, 624 UITENHAGE UNCEDO SERVICE TAXI ASSOCIA</li> </ol>	
4) not available N 6)	New OL	5) 1 x 13 (Seating) Gazette Number: PE6 (21 Sep 2018)	

7.1.) Proposed List of Routes

- 7.1.1.) Minibus taxi-type service
- 7.1.1.1. Uitenhage (Origin), Uitenhage (Via Point 1), Uitenhage (Destination) ecbrcwd457(3100L93100L900045915)From Constitution Str taxi rank, into Drostdy Str into Durban Str into Magennis Str into Melbrookes Str into Matanzima Rd into Jabavu Str into Mabandla Rd into Hopa Str into Bucwa Str into Philmon Kona Str into Zolile Nogcazi into Douz Str into Triza Str back to Zolile Nogcazi Str into Philmon Kona Str into Fundam Str into Bucwa Str into Bantom Str into Mabandla Rd into Matanzima Rd, Melbrookes Ave, into Magennis Str, Durban Str, Drostdy Str back to Constitution Str taxi rank.
- 7.1.1.2. Uitenhage (Origin), Uitenhage (Destination) ecbrcwd458(3100L93100L900045916)From Constitution Str taxi rank, into Drostdy Str across Durban Str into Magennis Str into Melbrookes Str into Matanzima Rd, into Ponana Tini Rd, into Pityana Str into Dlala Str into Mtyingizane Str into Kinikini Str into Mondile Str into Philani Ntsika Str into Ngeyakhe Str into 1st Ave into 2nd Ave, into Ngeyakhe Str into Philani Ntsika Str, right into Lawrence Vinqi Str and return via the same route.
- 7.1.1.3. Uitenhage (Origin), Uitenhage (Destination) ecbrcwd459(3100L93100L900045917)From Constitution Str taxi rank, into Drostdy Str into Durban Rd, into Magennis Str into Melbrookes Str into Matanzima Rd, into Ponana Tini Rd, into Tize Str into Ponana Tini Rd, into Lawrence Vinqi Str into Cushe Str into Matomela Str into Tenth Ave stop at Ntili Str and return into Tenth Ave into Lawrence Vinqi Str into Ponana Tini Rd, and return to Constitution Str taxi rank via Matanzima Rd, Melbrookes Str, Magennis Str, Durban Str and Drostdy Str.
- 7.1.1.4. Uitenhage (Origin), Korsten (Nelson Mandela Rural) (Destination) ecbrcwd462(3100L93200CY00045921)ROUTE 1 From Constitution Str taxi rank, Uitenhage into upper Drostdy Str, into Caledon Str, proceed to Union Rd and join Old Uitenhage Rd, into Algoa Rd into Commercial Rd into upper Kempston Rd into Stanford Rd into Berg Str Square taxi rank, Korsten (pick up & drop off)and return past Livingstone Hospital, right into Chase Str into Algoa Rd and into old Uitenhage Rd to Constitution Str taxi rank, Uitenhage.

# ROUTE 2

From Constitution Str taxi rank, Uitenhage into upper Drostdy Str into Caledon Str proceed to Union Rd and join old Uitenhage Rd into Algoa Rd into Chase Rd, into Keeton Str, into Lindsay Rd, into Stanford Rd, into Jackson Str, into Durban Rd, down Cottrell Str into Stanford Rd and turn into Berg Str Square taxi rank, Korsten (pick up & drop off) and return via Kempston Rd into Commercial Rd onto Uitenhage Rd, into Despatch Main Rd into Durban Rd into Drostdy and proceed to Constitution Str taxi rank, Uitenhage.

### ROUTE 3

From Constitution Str taxi rank, Uitenhage into Ralo Str (Kwamagxaki) into Koyana Str turn left at Njoli Square and proceed with upper Daku Rd into Struandale Rd proceed into Spondo Str, into Algoa Rd down Chase Str into Stanford Rd proceed and turn into Newell Str into Durban Rd down Cottrell Str into Stanford Rd to Berg Str Square taxi rank, Korsten (pick up & drop off) and return via the same route.

7.1.1.5. Uitenhage (Origin), Motherwell (Nelson Mandela Rural) (Destination) - ecbrcwd463(3100L93200JS00045922)ROUTE 1 From Constitution Taxi Rank, Uitenhage into Constitution Rd, into Chase Str, into Caledon Str, into Van der Stel Str, into Daniel Pienaar, into Amanzi Estate, back to Coega Rd, into Addo Rd, into Maku Rd, into Ngonyama Rd, straight to Edolweni taxi rank, Motherwell (pick up & drop off) and return via the same route.

# ROUTE 2

From Constitution Taxi Rank, Uitenhage into Constitution Rd, into Upper Drostdy, into Caledon Str, down Union to R333, into R20, into Coega Rd, into Addo Rd, into Maku Rd, into Ngonyama Rd, straight to Edolweni taxi rank, Motherwell (pick up & drop off) and return via the same route.

7.1.1.6. Uitenhage (Origin), Addo (Sunday's River Valley Rural) (Destination) - ecbrcwd464(3100L932006B10045923)ROUTE 1 From Constitution Str Taxi Rank, Uitenhage into Constitution Rd, into Chase Str into Caldedon Str, into Van Der Stel Str, into Daniel Pienaar, into Amanzi Estate, back to Coega Rd, into Addo Rd, into Maku Rd, into Ngonyama Rd, into Nomathamsanga Rd to Addo Taxi Rank, Addo (pick up & drop off) and return via the same route.

### ROUTE 2

From Constitution Str Taxi Rank, Uitenhage into Constitution Rd, into Upper Drostdy, into Caledon Str down Union to R333 into R20, into Coega Rd, into Addo Rd into Maku Rd, into Ngonyama Rd into Nomathamsanqa Rd, to Addo Taxi Rank, Addo (pick up & drop off) and return via the same route.

7.1.1.7. Uitenhage (Origin), Queenstown (Destination) - ecbrcwd466(3100L93100HT10045927)From Kwamboya taxi rank, Kwanobuhle, into Mabandla Rd into Matanzima Rd, into Melbrookes Ave into Coega Rd onto N2 through Patterson, via Zuurberg, via Kommadagga, via Rippon, via Somerset-East, via Cookhouse (Shell Garage)(pick up & drop off) proceed to Uncedo Taxi Rank, Bedford (pick up & drop off), to Uncedo Taxi Rank, Queen Str, Adelaide (pick up & drop off) onto Uncedo Taxi Rank, Campbell Str, Fort Beaufort (pick up & drop off), via Balfour, via Seymour, to Whittle Sea Taxi Rank, (pick up & drop off) to Uncedo Taxi Rank, Somerset Str, Queenstown (drop off) and return via the same route.

7.1.1.8. Uitenhage (Origin), Johannesburg Other (Johannesburg South) (Destination) ecbrcwd467(3100L912059J10045928)ROUTE 1
From Constitution Rd taxi rank, Uitenhage via Paterson via Cookhouse via Bedford via Adelaide via Fort Beaufort
proceed to Seymour to Whittlesea proceed to Queenstown and proceed to Aliwal North to Bloemfontein, proceed with N1
to Kokstad and to Park Station, Johannesburg (drop off) and return via the same route.

#### ROUTE 2

From Constitution Rd taxi rank, Uitenhage via Jansenville via Graaff-Reinet via Middelburg via Noupoort via Colesburg via Springfontein via Bloemfontein to Kroonstad and to Park Station, Johannesburg (drop off) and return via the same route.

7.1.1.9. Uitenhage (Origin), Khayelitsha (Khayelitsha) (Destination) - ecbrcwd469(3100L94200P910045930)From Kwamboya taxi rank, Kwanobuhle into Mabandla Rd into Matanzima Rd into Melbrookes Ave into Magennis Str into Durban Str into Cuyler Str onto Old Cape Rd via Rocklands via JeffreysBay via Hankey via Boskor past Humansdorp (N2) via Plettenberg Bay via Knysna (N2) via Thembalethu taxi rank, George (pick up & drop off) via Mossel Bay via Riversdale via Heidelberg (N2) via Swellendam via Riviersonderend via Caledon via Grabouw (N2) via Somerset West via Strand to Site "C" taxi rank, Khayelitsha, Cape Town (drop off & pick up) and return via the same route.

1) AOECWDLB1498 2) M NGXENGE 7302255370085 13	3) 5354 JAKAVULA STREET, KWAZAKHELE, PORT ELIZABETH, 6205 PORT ELIZABETH UNCEDO SERVICE TAXI ASSOCIATION		
4) not available New OL	5) 1 x 15 (Seating)		
<ol> <li>PORT ELIZABETH UNCEDO SERVICE TAXI ASSOCIATION Gazette Number: PE6 (21 Sep 2018)</li> <li>P.O. Box 145, Main street, Port Elizabeth, 6001</li> </ol>			

# 7.1.) Proposed List of Routes

7.1.1.) Minibus taxi-type service

- 7.1.1.1. Njoli Square (Nelson Mandela Rural) (Origin), Umtata (Destination) ecbrcwd448(3209UO3100L110045905)From Njoli taxi rank, Kwazakhele down Daku Rd then onto the M17 into Addo Rd onto the N2 via Grahamstown, Raglan Str taxi rank (drop off & pick up) via Peddie taxi rank (drop off & pick up) via King William's Town, Market Square taxi rank (drop off & pick up) via Komga via Butterworth, Grubb Str taxi rank (drop off & pick up) then via Idutywa to Eagle Str taxi rank, Umtata (drop off & pick up) and return via the same route.
- 7.1.1.2. Njoli Square (Nelson Mandela Rural) (Origin), Johannesburg Other (Johannesburg South) (Destination) ecbrcwd444(3209UO12059J10045901)From Njoli taxi rank, Kwazakhele down Daku Rd then onto the M17 into Addo Rd onto the N2 Freeway, then onto the R67 via Whittlesea taxi rank (drop off & pick up) via Queenstown, turn onto the N6 via Aliwal North, via Rouxville, via Smithfield, via Reddersburg, via Bloemfontein, via Kroonstad, via Ventersburg then proceed to the Park Station taxi rank, Johannesburg (drop off & pick up) and return via Colesburg, onto the N9, via Noupoort, via Middelburg, via Cradock then onto the N10 via Cookhouse, via Paterson, onto the N2, into Addo Rd, onto M17 then into Daku Rd to Njoli taxi rank, Kwazakhele, Port Elizabeth.
- 7.1.1.3. Njoli Square (Nelson Mandela Rural) (Origin), East London (Destination) ecbrcwd445(3209UO31004U10045902)From Njoli taxi rank, Kwazakhele down Daku Rd then onto the M17 into Addo Rd onto the N2 via Ncanaha onto the R72 via Alexandria taxi rank (drop off & pick up) via Kenton-on-sea taxi rank (drop off & pick up) via Port Alfred taxi rank (drop off

& pick up) proceed to North Str taxi rank, East London (drop off & pick up) and return via the same route.

- 7.1.1.4. Port Elizabeth (Origin), Port Elizabeth (Destination) ecbrcwd428(3100NP3100NP00045875)From NU2 taxi rank, Motherwell turn into Ngonyama Rd, then into Maku Rd into Addo Rd into NU2, turn left to city off ramp M4 to Sidon Str into Darling Str into Govan Mbeki Ave, turn into Cawood Str, North End and return via the same route.
- 7.1.1.5. Port Elizabeth (Origin), Port Elizabeth (Destination) ecbrcwd433(3100NP3100NP00045881)From Ngonyama taxi rank, Motherwell into Ngonyama Rd into Maku Rd into Addo Rd onto the N2 turn left to Kempston Rd off ramp up CJ Langenhoven Rd into Cape Rd into William Moffett Rd into Buffelsfontein Rd proceed till end of the Road at the Chinese Shop (Mount Pleasant) and return via the same route.
- 7.1.1.6. Port Elizabeth (Origin), Port Elizabeth (Destination) ecbrcwd434(3100NP3100NP00045883)From Ngonyama taxi rank, Motherwell into Ngonyama Rd into Maku Rd into Addo Rd onto the N2 turn left to city off ramp M4 turn left to Humewood then into University Rd proceed to UPE Entrance, Summerstrand (drop off only) and return via the same route.
- 7.1.1.7. Port Elizabeth (Origin), Uitenhage (Destination) ecbrcwd429(3100NP3100L900045876)From Njoli Square taxi rank, Kwazakhele up Daku Rd, into Struandale Rd into Spondo Str into Uitenhage Rd via Despatch then join Algoa Rd turn into Drostdy Str into Constitution Rd taxi rank, Uitenhage and return via Kwamagxaki Ralo Str then Koyana Str into Njoli Rd to Njoli Square taxi rank.
- 7.1.1.8. Port Elizabeth (Origin), Port Elizabeth (Destination) ecbrcwd435(3100NP3100NP00045884)From Ngonyama taxi rank, Motherwell into Ngonyama Rd into Maku Rd into Addo Rd onto the N2 turn left to Kempston Rd off ramp up CJ Langenhoven Rd turn left to Greenacres Shopping Complex taxi rank and return via the same Route
- 7.1.1.9. Njoli Square (Nelson Mandela Rural) (Origin), Khayelitsha (Khayelitsha) (Destination) ecbrcwd443(3209UO4200P910045899)From Njoli taxi rank, Kwazakhele alond Daku Rd, into Struandale Rd, into Ntshekisa Rd, into Uitenhage Rd onto the N2, via Humansdorp, via Plettenberg Bay, Skosana taxi rank, (drop off & pick up) via Knysna, Nelson Str taxi rank (drop off & pick up) via George, Cradock Str taxi rank (drop off & pick up) via Mosselbay, Bill Jeffrey Dr taxi rank (drop off & pick up) via Riversdale, via Riviersonderend, via Swellendam, via Caledon, via Grabouw via Somerset West proceed to the Khayelitsha taxi rank, Cape Town (drop off & pick up) and return via the same route.
- 1) AOECWDLB14982) NONKULULEKO MAVIS MATSHAYA<br/>143) 12 FUNDAM STREET, KWANOBUHLE, UITENHAGE,<br/>6242 Uitenhage and District Taxi Association
- 4) not available New OL
- 6) Uitenhage and District Taxi Association PO Box 1330, Uitenhage , Uitenhage , 6230

6242 Uitenhage and District Taxi Association
5) 1 x 15 (Seating)
Gazette Number: PE6 (21 Sep 2018)

- 7.1.) Proposed List of Routes
- 7.1.1.) Minibus taxi-type service
- 7.1.1.1. Uitenhage (Origin), Graaff-Reinet (Destination) ecbrcwd384(3100L931006B10045822)From Durban Str Taxi Rank, Uitenhage into Durban Str into Market Str into Caledon Str into Church Str join Graaff-Reinet Rd onto the R75 via Bricks Field str, Jansenville (pick up & drop off) to Goedhals Square, Graaff-Reinet (pick up & drop off) and return via the same route.
- 7.1.1.2. Uitenhage (Origin), Uitenhage (Destination) ecbrcwd382(3100L93100L900045820)From Durban Str taxi rank into Caledon Str proceed into Market Str into Birds Str into John Str (pick up and drop off) proceed into Cuyler Str cross bridge to join Rocklands Rd (pick up and drop off) to Rocklands turn into Wide Horizon Rd and to all farms surroundings or proceed straight to Rocklands garage (pick up & drop off), proceed via Thornhill and all surroundings farms and via Fairview (pick up and drop off) proceed to St. Albans (pick up & drop off) and return via the same route.
- 7.1.1.3. Uitenhage (Origin), Umtata (Destination) ecbrcwd383(3100L93100LI10045821)From Durban Str Taxi Rank, Uitenhage into Durban Str into Drostdy Rd into Caledon Str to Riebeeck Hoogte into Daniel Pienaar Rd into Addo Rd into Coega Rd join the N2 via Beaufort str taxi rank, Grahamstown (pick up & drop off) via Peddie (pick up & drop off) via Walker str taxi rank, King William's Town (pick up & drop off) via Main str, Bisho (pick up & drop off) via Butterworth via Main str, Komga (pick up & drop off) via Main str, Idutywa (pick up & drop off) straight into Mandela Dr into the taxi rank at York Rd, Umtata (pick up & drop off)and return via the same route.
- 7.1.1.4. Uitenhage (Origin), Uitenhage (Destination) ecbrcwd375(3100L93100L900045813)a) From Durban Str Taxi Rank into Durban Str into Magennis Str into MelBrookes Ave cross the bridge into Matanzima Rd into Ponana Tini Rd into Zinto Str cross Pityana Str into Mondile Rd, join Ponana Tini Rd again and return via the same route.

b) From Durban Str Taxi Rank into Durban Str into Magennis Str into MelBrookes Ave cross the bridge into Matanzima Rd into Ponana Tini Rd into Mondile rd into Pilani Ntsiko Rd into Ngeyakhe Str into 1st Ave into Pilani Ntsiko Rd into Lawrence Vinqi Rd into Ponana Tini Rd and return via the same route.

c) From Durban Str Taxi Rank into Durban Str into Magennis Str into MelBrookes Ave cross the bridge into

Matanzima Rd into Ponana Tini Rd into Mbengo Rd into Pilani Ntsiko Rd into Lawrence Vinqi into Ponana Tini Rd and return via the same route.

d) From Durban Str Taxi Rank into Durban Str into Magennis Str into MelBrooks Ave cross the bridge into Matanzima Rd into Ponana Tini Rd into Mondile str into Makapa Str into Dlala Str into Ponana Tini Rd and return via the same route or

From Makapa Str into Nyanda Str into Nxarane Str cross Pityana Str into Ponana Tini Rd and return to Durban Str Taxi Rank.

7.1.1.5. Uitenhage (Origin), Uitenhage (Destination) - ecbrcwd376(3100L93100L900045814)a) From Durban Str Taxi Rank into Durban Str into Magennis Rd into MelBrooks Rd into Matanzima Rd into Kama Str into Ngangelizwe into Ndlambe into Potao Str into Tshiwo Str into Phalo Str into Khozi into Hlungulu into Hintsa into Phalo Str into Matanzima Rd into Nkulu Str into Siwasa Str into Siwani into Tyhulu Str into Rayi Str into Relu Str joining Bucwa Str into Kwinana Str into Lindani Cresc then into Mabandla Square and return via the same route.

b) From Durban Str Taxi Rank into Durban Str into Magennis Rd into Melbrooks Rd into Matanzima Rd into Mabandla Rd into Bantom Str cross Bucwa Str then cross Nkohli Str then cross Zolile Nogcazi Str down into Bantom to the end of Tyok's ville, then into Helen Joseph into Philemon Kona into Fundam into Bucwa into Kwinana into Lindani Cresc into Mabandla Square and return via the same route.

- 7.1.1.6. Uitenhage (Origin), Port Elizabeth (Destination) ecbrcwd378(3100L93100NP00045816)From Durban Str Taxi Rank, Uitenhage into Durban Str into Algoa Rd via Despatch join R75 then into Uitenhage Road via Kwamagxaki and Kwadwesi then into Govan Mbeki ave into Holland Str into Strand Str Taxi Rank, Port Elizabeth and return via the same route.
- 7.1.1.7. Uitenhage (Origin), Njoli Square (Nelson Mandela Rural) (Destination) ecbrcwd379(3100L93209UO00045817)From Durban Str Taxi Rank, Uitenhage into Durban Str into Algoa Rd via Despatch, join R75 into Ralo then into Koyana then into Njoli Square taxi rank and return via Daku Rd, Struandale Rd, Koyana Str and join R75 back to Durban Str Taxi Rank, Uitenhage.
- 7.1.1.8. Uitenhage (Origin), Uitenhage (Destination) ecbrcwd380(3100L93100L900045818)From Durban Str Taxi rank into Durban Str into Gibon Str into Kamesh Rd then turn into 24th Ave into Maduna Rd into 20th Ave, Tambo Village, then join 24th Ave and return via the same route.

1) AOECWDLB1498         2) SIMILO, LENNOX TSAWU         3) 7 THUMANI STR           15         8109095883089         ELIZABETH, 600           SERVICE TAXI A	)1 PORT ELIZABETH UNCEDO ASSOCIATION
4) not available New OL 5) 1 x 15 (Seating)	

6) PORT ELIZABETH UNCEDO SERVICE TAXI ASSOCIATION Gazette Number: PE6 (21 Sep 2018) P.O. Box 145, Main street, Port Elizabeth, 6001

- 7.1.1.1. Port Elizabeth (Origin), Port Elizabeth (Destination) ecbrcwd428(3100NP3100NP00045875)From NU2 taxi rank, Motherwell turn into Ngonyama Rd, then into Maku Rd into Addo Rd into NU2, turn left to city off ramp M4 to Sidon Str into Darling Str into Govan Mbeki Ave, turn into Cawood Str, North End and return via the same route.
- 7.1.1.2. Port Elizabeth (Origin), Port Elizabeth (Destination) ecbrcwd434(3100NP3100NP00045883)From Ngonyama taxi rank, Motherwell into Ngonyama Rd into Maku Rd into Addo Rd onto the N2 turn left to city off ramp M4 turn left to Humewood then into University Rd proceed to UPE Entrance, Summerstrand (drop off only) and return via the same route.
- 7.1.1.3. Port Elizabeth (Origin), Port Elizabeth (Destination) ecbrcwd435(3100NP3100NP00045884)From Ngonyama taxi rank, Motherwell into Ngonyama Rd into Maku Rd into Addo Rd onto the N2 turn left to Kempston Rd off ramp up CJ Langenhoven Rd turn left to Greenacres Shopping Complex taxi rank and return via the same Route
- 7.1.1.4. Port Elizabeth (Origin), Uitenhage (Destination) ecbrcwd429(3100NP3100L900045876)From Njoli Square taxi rank, Kwazakhele up Daku Rd, into Struandale Rd into Spondo Str into Uitenhage Rd via Despatch then join Algoa Rd turn into Drostdy Str into Constitution Rd taxi rank, Uitenhage and return via Kwamagxaki Ralo Str then Koyana Str into Njoli Rd to Njoli Square taxi rank.
- 7.1.1.5. Port Elizabeth (Origin), Port Elizabeth (Destination) ecbrcwd433(3100NP3100NP00045881)From Ngonyama taxi rank, Motherwell into Ngonyama Rd into Maku Rd into Addo Rd onto the N2 turn left to Kempston Rd off ramp up CJ Langenhoven Rd into Cape Rd into William Moffett Rd into Buffelsfontein Rd proceed till end of the Road at the Chinese Shop (Mount Pleasant) and return via the same route.
- 7.1.1.6. Njoli Square (Nelson Mandela Rural) (Origin), East London (Destination) ecbrcwd445(3209UO31004U10045902)From Njoli taxi rank, Kwazakhele down Daku Rd then onto the M17 into Addo Rd onto the N2 via Ncanaha onto the R72 via

<sup>7.1.)</sup> Proposed List of Routes

<sup>7.1.1.)</sup> Minibus taxi-type service

Alexandria taxi rank (drop off & pick up) via Kenton-on-sea taxi rank (drop off & pick up) via Port Alfred taxi rank (drop off & pick up) proceed to North Str taxi rank, East London (drop off & pick up) and return via the same route.

- 7.1.1.7. Njoli Square (Nelson Mandela Rural) (Origin), Umtata (Destination) ecbrcwd448(3209UO3100LI10045905)From Njoli taxi rank, Kwazakhele down Daku Rd then onto the M17 into Addo Rd onto the N2 via Grahamstown, Raglan Str taxi rank (drop off & pick up) via Peddie taxi rank (drop off & pick up) via King William's Town, Market Square taxi rank (drop off & pick up) via Komga via Butterworth, Grubb Str taxi rank (drop off & pick up) then via Idutywa to Eagle Str taxi rank, Umtata (drop off & pick up) and return via the same route.
- 7.1.1.8. Njoli Square (Nelson Mandela Rural) (Origin), Khayelitsha (Khayelitsha) (Destination) ecbrcwd443(3209UO4200P910045899)From Njoli taxi rank, Kwazakhele alond Daku Rd, into Struandale Rd, into Ntshekisa Rd, into Uitenhage Rd onto the N2, via Humansdorp, via Plettenberg Bay, Skosana taxi rank, (drop off & pick up) via Knysna, Nelson Str taxi rank (drop off & pick up) via George, Cradock Str taxi rank (drop off & pick up) via Mosselbay, Bill Jeffrey Dr taxi rank (drop off & pick up) via Riversdale, via Riviersonderend, via Swellendam, via Caledon, via Grabouw via Somerset West proceed to the Khayelitsha taxi rank, Cape Town (drop off & pick up) and return via the same route.
- 7.1.1.9. Njoli Square (Nelson Mandela Rural) (Origin), Johannesburg Other (Johannesburg South) (Destination) ecbrcwd444(3209UO12059J10045901)From Njoli taxi rank, Kwazakhele down Daku Rd then onto the M17 into Addo Rd onto the N2 Freeway, then onto the R67 via Whittlesea taxi rank (drop off & pick up) via Queenstown, turn onto the N6 via Aliwal North, via Rouxville, via Smithfield, via Reddersburg, via Bloemfontein, via Kroonstad, via Ventersburg then proceed to the Park Station taxi rank, Johannesburg (drop off & pick up) and return via Colesburg, onto the N9, via Noupoort, via Middelburg, via Cradock then onto the N10 via Cookhouse, via Paterson, onto the N2, into Addo Rd, onto M17 then into Daku Rd to Njoli taxi rank, Kwazakhele, Port Elizabeth.

3) 173 Ponana Tini Road, Kwa-Nobuhle T/Ship,

Gazette Number: PE6 (21 Sep 2018)

TAXI ASSOCIATION

5) 1 x 13 (Seating)

UITENHAGE, 6242 UITENHAGE UNCEDO SERVICE

- 1) AOECWDLB1498 2) MS Mbewu 5805025357085 16
- 4) not available New OL
- 6) UITENHAGE UNCEDO SERVICE TAXI ASSOCIATION PO BOX 1384, UITENHAGE, UITENHAGE, 6230
- 7.1.) Proposed List of Routes
- 7.1.1.) Minibus taxi-type service
- 7.1.1.1. Uitenhage (Origin), Uitenhage (Via Point 1), Uitenhage (Destination) ecbrcwd457(3100L93100L900045915)From Constitution Str taxi rank, into Drostdy Str into Durban Str into Magennis Str into Melbrookes Str into Matanzima Rd into Jabavu Str into Mabandla Rd into Hopa Str into Bucwa Str into Philmon Kona Str into Zolile Nogcazi into Douz Str into Triza Str back to Zolile Nogcazi Str into Philmon Kona Str into Fundam Str into Bucwa Str into Bantom Str into Mabandla Rd into Matanzima Rd, Melbrookes Ave, into Magennis Str, Durban Str, Drostdy Str back to Constitution Str taxi rank.
- 7.1.1.2. Uitenhage (Origin), Uitenhage (Destination) ecbrcwd458(3100L93100L900045916)From Constitution Str taxi rank, into Drostdy Str across Durban Str into Magennis Str into Melbrookes Str into Matanzima Rd, into Ponana Tini Rd, into Pityana Str into Dala Str into Mtyingizane Str into Kinikini Str into Mondile Str into Philani Ntsika Str into Ngeyakhe Str into 1st Ave into 2nd Ave, into Ngeyakhe Str into Philani Ntsika Str, right into Lawrence Vinqi Str and return via the same route.
- 7.1.1.3. Uitenhage (Origin), Johannesburg Other (Johannesburg South) (Destination) -

ecbrcwd467(3100L912059J10045928)ROUTE 1

From Constitution Rd taxi rank, Uitenhage via Paterson via Cookhouse via Bedford via Adelaide via Fort Beaufort proceed to Seymour to Whittlesea proceed to Queenstown and proceed to Aliwal North to Bloemfontein, proceed with N1 to Kokstad and to Park Station, Johannesburg (drop off) and return via the same route.

ROUTE 2

From Constitution Rd taxi rank, Uitenhage via Jansenville via Graaff-Reinet via Middelburg via Noupoort via Colesburg via Springfontein via Bloemfontein to Kroonstad and to Park Station, Johannesburg (drop off) and return via the same route.

7.1.1.4. Uitenhage (Origin), Addo (Sunday's River Valley Rural) (Destination) - ecbrcwd464(3100L932006B10045923)ROUTE 1 From Constitution Str Taxi Rank, Uitenhage into Constitution Rd, into Chase Str into Caldedon Str, into Van Der Stel Str, into Daniel Pienaar, into Amanzi Estate, back to Coega Rd, into Addo Rd, into Maku Rd, into Ngonyama Rd, into Nomathamsanga Rd to Addo Taxi Rank, Addo (pick up & drop off) and return via the same route.

ROUTE 2

From Constitution Str Taxi Rank, Uitenhage into Constitution Rd, into Upper Drostdy, into Caledon Str down Union to R333 into R20, into Coega Rd, into Addo Rd into Maku Rd, into Ngonyama Rd into Nomathamsanqa Rd, to Addo Taxi Rank, Addo (pick up & drop off) and return via the same route.

- 7.1.1.5. Uitenhage (Origin), Uitenhage (Destination) ecbrcwd459(3100L93100L900045917)From Constitution Str taxi rank, into Drostdy Str into Durban Rd, into Magennis Str into Melbrookes Str into Matanzima Rd, into Ponana Tini Rd, into Tize Str into Ponana Tini Rd, into Lawrence Vinqi Str into Cushe Str into Matomela Str into Tenth Ave stop at Ntili Str and return into Tenth Ave into Lawrence Vinqi Str into Ponana Tini Rd, and return to Constitution Str taxi rank via Matanzima Rd, Melbrookes Str, Magennis Str, Durban Str and Drostdy Str.
- 7.1.1.6. Uitenhage (Origin), Klipplaat (Destination) ecbrcwd472(3100L931009U10045934)From Constitution Str taxi rank, Uitenhage into Drostdy Str into Constitution Str into Market Str into Caledon Str into Church Str onto Graaff-Reinet Rd, onto R75 via Kleinpoort, Glenconnor, through Wolwefontein onto R329 to Baroe, turn onto gravel Rd to Klipplaat taxi rank (drop off & pick up) and return via the same route.
- 7.1.1.7. Uitenhage (Origin), Korsten (Nelson Mandela Rural) (Destination) ecbrcwd462(3100L93200CY00045921)ROUTE 1 From Constitution Str taxi rank, Uitenhage into upper Drostdy Str, into Caledon Str, proceed to Union Rd and join Old Uitenhage Rd, into Algoa Rd into Commercial Rd into upper Kempston Rd into Stanford Rd into Berg Str Square taxi rank, Korsten (pick up & drop off)and return past Livingstone Hospital, right into Chase Str into Algoa Rd and into old Uitenhage Rd to Constitution Str taxi rank, Uitenhage.

### ROUTE 2

From Constitution Str taxi rank, Uitenhage into upper Drostdy Str into Caledon Str proceed to Union Rd and join old Uitenhage Rd into Algoa Rd into Chase Rd, into Keeton Str, into Lindsay Rd, into Stanford Rd, into Jackson Str, into Durban Rd, down Cottrell Str into Stanford Rd and turn into Berg Str Square taxi rank, Korsten (pick up & drop off) and return via Kempston Rd into Commercial Rd onto Uitenhage Rd, into Despatch Main Rd into Durban Rd into Drostdy and proceed to Constitution Str taxi rank, Uitenhage.

#### ROUTE 3

From Constitution Str taxi rank, Uitenhage into Ralo Str (Kwamagxaki) into Koyana Str turn left at Njoli Square and proceed with upper Daku Rd into Struandale Rd proceed into Spondo Str, into Algoa Rd down Chase Str into Stanford Rd proceed and turn into Newell Str into Durban Rd down Cottrell Str into Stanford Rd to Berg Str Square taxi rank, Korsten (pick up & drop off) and return via the same route.

- 7.1.1.8. Uitenhage (Origin), Queenstown (Destination) ecbrcwd466(3100L93100HT10045927)From Kwamboya taxi rank, Kwanobuhle, into Mabandla Rd into Matanzima Rd, into Melbrookes Ave into Coega Rd onto N2 through Patterson, via Zuurberg, via Kommadagga, via Rippon, via Somerset-East, via Cookhouse (Shell Garage)(pick up & drop off) proceed to Uncedo Taxi Rank, Bedford (pick up & drop off), to Uncedo Taxi Rank, Queen Str, Adelaide (pick up & drop off) onto Uncedo Taxi Rank, Campbell Str, Fort Beaufort (pick up & drop off), via Balfour, via Seymour, to Whittle Sea Taxi Rank, (pick up & drop off) to Uncedo Taxi Rank, Somerset Str, Queenstown (drop off) and return via the same route.
- 7.1.1.9. Uitenhage (Origin), Khayelitsha (Khayelitsha) (Destination) ecbrcwd469(3100L94200P910045930)From Kwamboya taxi rank, Kwanobuhle into Mabandla Rd into Matanzima Rd into Melbrookes Ave into Magennis Str into Durban Str into Cuyler Str onto Old Cape Rd via Rocklands via JeffreysBay via Hankey via Boskor past Humansdorp (N2) via Plettenberg Bay via Knysna (N2) via Thembalethu taxi rank, George (pick up & drop off) via Mossel Bay via Riversdale via Heidelberg (N2) via Swellendam via Riviersonderend via Caledon via Grabouw (N2) via Somerset West via Strand to Site "C" taxi rank, Khayelitsha, Cape Town (drop off & pick up) and return via the same route.

5) 1 x 15 (Seating)

3) 14 MGIBE STREET, KHAYAMNANDI, DESPATCH,

6220 Uitenhage and District Taxi Association

Gazette Number: PE6 (21 Sep 2018)

- 1) AOECWDLB1498 2) K E PETER 7208175349085 17
- 4) not available New OL
- 6) Uitenhage and District Taxi Association PO Box 1330, Uitenhage, Uitenhage, 6230
- 7.1.) Proposed List of Routes
- 7.1.1.) Minibus taxi-type service
- 7.1.1.1. Uitenhage (Origin), Umtata (Destination) ecbrcwd383(3100L93100LI10045821)From Durban Str Taxi Rank, Uitenhage into Durban Str into Drostdy Rd into Caledon Str to Riebeeck Hoogte into Daniel Pienaar Rd into Addo Rd into Coega Rd join the N2 via Beaufort str taxi rank, Grahamstown (pick up & drop off) via Peddie (pick up & drop off) via Walker str taxi rank, King William's Town (pick up & drop off) via Main str, Bisho (pick up & drop off) via Butterworth via Main str, Komga (pick up & drop off) via Main str, Idutywa (pick up & drop off) straight into Mandela Dr into the taxi rank at York Rd, Umtata (pick up & drop off)and return via the same route.
- 7.1.1.2. Uitenhage (Origin), Graaff-Reinet (Destination) ecbrcwd384(3100L931006B10045822)From Durban Str Taxi Rank, Uitenhage into Durban Str into Market Str into Caledon Str into Church Str join Graaff-Reinet Rd onto the R75 via Bricks Field str, Jansenville (pick up & drop off) to Goedhals Square, Graaff-Reinet (pick up & drop off) and return via the same route.
- 7.1.1.3. Uitenhage (Origin), Despatch (Destination) ecbrcwd381(3100L931004700045819)From Durban Str taxi rank proceed into Algoa Rd pass Goodyear and Volkswagen factories pass the bridge and turn into Botha Rd into Main Rd, Despatch proceed across the robot into Azalia Park and turn back into Main Rd, Despatch proceed until turn into Handel Str into

Berg Str into Bergsig Str proceed to Daleview pass Resevoir Hills prceed and turn into Lorrie Rd pass Kayamnandi Cemetary into Thobil Busakwe Str down to 4-way stop proceed into Fort Calata Str proceed pass Nomathamsanqa School into Nonthinga Str proceed to J Moroko Str join Busakwe Str into Chief Albert Luthuli Rd into Voortrekker Str into Botha Str proceed into Durban Str to Durban str taxi rank, Uitenhage.

- 7.1.1.4. Uitenhage (Origin), Uitenhage (Destination) ecbrcwd382(3100L93100L900045820)From Durban Str taxi rank into Caledon Str proceed into Market Str into Birds Str into John Str (pick up and drop off) proceed into Cuyler Str cross bridge to join Rocklands Rd (pick up and drop off) to Rocklands turn into Wide Horizon Rd and to all farms surroundings or proceed straight to Rocklands garage (pick up & drop off), proceed via Thornhill and all surroundings farms and via Fairview (pick up and drop off) proceed to St. Albans (pick up & drop off) and return via the same route.
- 7.1.1.5. Uitenhage (Origin), Njoli Square (Nelson Mandela Rural) (Destination) ecbrcwd379(3100L93209UO00045817)From Durban Str Taxi Rank, Uitenhage into Durban Str into Algoa Rd via Despatch, join R75 into Ralo then into Koyana then into Njoli Square taxi rank and return via Daku Rd, Struandale Rd, Koyana Str and join R75 back to Durban Str Taxi Rank, Uitenhage.
- 7.1.1.6. Uitenhage (Origin), Uitenhage (Destination) ecbrcwd376(3100L93100L900045814)a) From Durban Str Taxi Rank into Durban Str into Magennis Rd into MelBrooks Rd into Matanzima Rd into Kama Str into Ngangelizwe into Ndlambe into Potao Str into Tshiwo Str into Phalo Str into Khozi into Hlungulu into Hintsa into Phalo Str into Matanzima Rd into Nkulu Str into Siwasa Str into Siwani into Tyhulu Str into Rayi Str into Relu Str joining Bucwa Str into Kwinana Str into Lindani Cresc then into Mabandla Square and return via the same route.

b) From Durban Str Taxi Rank into Durban Str into Magennis Rd into Melbrooks Rd into Matanzima Rd into Mabandla Rd into Bantom Str cross Bucwa Str then cross Nkohli Str then cross Zolile Nogcazi Str down into Bantom to the end of Tyok's ville, then into Helen Joseph into Philemon Kona into Fundam into Bucwa into Kwinana into Lindani Cresc into Mabandla Square and return via the same route.

- 7.1.1.7. Uitenhage (Origin), Port Elizabeth (Destination) ecbrcwd378(3100L93100NP00045816)From Durban Str Taxi Rank, Uitenhage into Durban Str into Algoa Rd via Despatch join R75 then into Uitenhage Road via Kwamagxaki and Kwadwesi then into Govan Mbeki ave into Holland Str into Strand Str Taxi Rank, Port Elizabeth and return via the same route.
- 7.1.1.8. Uitenhage (Origin), Uitenhage (Destination) ecbrcwd375(3100L93100L900045813)a) From Durban Str Taxi Rank into Durban Str into Magennis Str into MelBrookes Ave cross the bridge into Matanzima Rd into Ponana Tini Rd into Zinto Str cross Pityana Str into Mondile Rd, join Ponana Tini Rd again and return via the same route.

b) From Durban Str Taxi Rank into Durban Str into Magennis Str into MelBrookes Ave cross the bridge into Matanzima Rd into Ponana Tini Rd into Mondile rd into Pilani Ntsiko Rd into Ngeyakhe Str into 1st Ave into Pilani Ntsiko Rd into Lawrence Vingi Rd into Ponana Tini Rd and return via the same route.

c) From Durban Str Taxi Rank into Durban Str into Magennis Str into MelBrookes Ave cross the bridge into Matanzima Rd into Ponana Tini Rd into Mbengo Rd into Pilani Ntsiko Rd into Lawrence Vinqi into Ponana Tini Rd and return via the same route.

d) From Durban Str Taxi Rank into Durban Str into Magennis Str into MelBrooks Ave cross the bridge into Matanzima Rd into Ponana Tini Rd into Mondile str into Makapa Str into Dlala Str into Ponana Tini Rd and return via the same route or

From Makapa Str into Nyanda Str into Nxarane Str cross Pityana Str into Ponana Tini Rd and return to Durban Str Taxi Rank.

1) AOEC\ 18	VDLB1498	2) RONALD MEYER 6805275206080	,	ET, GREENFIELD, UITENHAGE, 6229 NCEDO SERVICE TAXI ASSOCIATION
4) not ava	ilable	New OL	5) 1 x 15 (Seating)	
,		EDO SERVICE TAXI ASSOCIATION PO IAGE, UITENHAGE, 6230	Gazette Number:	PE6 (21 Sep 2018)
7.1.) Prop	osed List of	Routes		

7.1.1.) Minibus taxi-type service

7.1.1.1. Uitenhage (Origin), Khayelitsha (Khayelitsha) (Destination) - ecbrcwd469(3100L94200P910045930)From Kwamboya taxi rank, Kwanobuhle into Mabandla Rd into Matanzima Rd into Melbrookes Ave into Magennis Str into Durban Str into Cuyler Str onto Old Cape Rd via Rocklands via JeffreysBay via Hankey via Boskor past Humansdorp (N2) via Plettenberg Bay via Knysna (N2) via Thembalethu taxi rank, George (pick up & drop off) via Mossel Bay via Riversdale via Heidelberg (N2) via Swellendam via Riviersonderend via Caledon via Grabouw (N2) via Somerset West via Strand to Site "C" taxi rank, Khayelitsha, Cape Town (drop off & pick up) and return via the same route.

7.1.1.2. Uitenhage (Origin), Johannesburg Other (Johannesburg South) (Destination) ecbrcwd467(3100L912059J10045928)ROUTE 1 From Constitution Rd taxi rank, Uitenhage via Paterson via Cookhouse via Bedford via Adelaide via Fort Beaufort proceed to Seymour to Whittlesea proceed to Queenstown and proceed to Aliwal North to Bloemfontein, proceed with N1 to Kokstad and to Park Station, Johannesburg (drop off) and return via the same route.

**ROUTE 2** 

From Constitution Rd taxi rank, Uitenhage via Jansenville via Graaff-Reinet via Middelburg via Noupoort via Colesburg via Springfontein via Bloemfontein to Kroonstad and to Park Station, Johannesburg (drop off) and return via the same route.

- 7.1.1.3. Uitenhage (Origin), Durban Metro (Destination) ecbrcwd468(3100L921004R10045929)From Constitution Rd taxi rank, Uitenhage via Grahamstown via Peddie via King William's Town via Komga to Butterworth via Umtata go pass Qumbu pass Mount Ayliff via Kokstad via Port Shepstone and to Walmer Hostel, Durban (drop off) and return via the same route.
- 7.1.1.4. Uitenhage (Origin), Uitenhage (Destination) ecbrcwd460(3100L93100L900045918)From Constitution Str taxi rank, into Drostdy Str into Durban Str turn into Gibbon Str turn to Dover Ave into Van Rooyen Str into Carl Vianey Str into McCarthy Str into Bloekom Str into Chestnut Str onto Acacia Str into Pappegaai Str into Patrys Str into Muscovey Str into Lovebird Str left into Kamesh Rd, into Lapland into Tuna Str into Kamesh Rd and return via the same route. OR

Return from Tuna Str Circle, straight into Kamesh Str, into Lanner Str turn into Acacia Str, into Tired Rd, into Malad Str into Seagull Str into Plover Str into Rosedale Dr, into Acacia Str into Kamesh Str, straight into Caledon Str, turn into Bird Str into Johan Cronje Square through Rich Str and return to Constitution Str taxi rank.

- 7.1.1.5. Uitenhage (Origin), Uitenhage (Destination) ecbrcwd461(3100L93100L900045919)From Constitution Str taxi rank, turn left into Upper Drostdy Str into Constitution Str, into Chase Str, into Caledon Str, straight into Kamesh Str, into Bloekom Str, into Chestnut Str, into Acacia Str, into Pappegaai Str, into Patrys Str, into Muscovey Str, on to Lovebird Str, into Kamesh Str, over the bridge into Lapland, into Tuna Str and stop at Tuna Circle and return via the same route to Constitution Str taxi rank.
- 7.1.1.6. Uitenhage (Origin), Uitenhage (Via Point 1), Uitenhage (Destination) ecbrcwd457(3100L93100L900045915)From Constitution Str taxi rank, into Drostdy Str into Durban Str into Magennis Str into Melbrookes Str into Matanzima Rd into Jabavu Str into Mabandla Rd into Hopa Str into Bucwa Str into Philmon Kona Str into Zolile Nogcazi into Douz Str into Triza Str back to Zolile Nogcazi Str into Philmon Kona Str into Fundam Str into Bucwa Str into Bantom Str into Mabandla Rd into Matanzima Rd, Melbrookes Ave, into Magennis Str, Durban Str, Drostdy Str back to Constitution Str taxi rank.
- 7.1.1.7. Uitenhage (Origin), Uitenhage (Destination) ecbrcwd459(3100L93100L900045917)From Constitution Str taxi rank, into Drostdy Str into Durban Rd, into Magennis Str into Melbrookes Str into Matanzima Rd, into Ponana Tini Rd, into Tize Str into Ponana Tini Rd, into Lawrence Vinqi Str into Cushe Str into Matomela Str into Tenth Ave stop at Ntili Str and return into Tenth Ave into Lawrence Vinqi Str into Ponana Tini Rd, and return to Constitution Str taxi rank via Matanzima Rd, Melbrookes Str, Magennis Str, Durban Str and Drostdy Str.
- 7.1.1.8. Uitenhage (Origin), Addo (Sunday's River Valley Rural) (Destination) ecbrcwd464(3100L932006B10045923)ROUTE 1 From Constitution Str Taxi Rank, Uitenhage into Constitution Rd, into Chase Str into Caldedon Str, into Van Der Stel Str, into Daniel Pienaar, into Amanzi Estate, back to Coega Rd, into Addo Rd, into Maku Rd, into Ngonyama Rd, into Nomathamsanqa Rd to Addo Taxi Rank, Addo (pick up & drop off) and return via the same route.

#### **ROUTE 2**

From Constitution Str Taxi Rank, Uitenhage into Constitution Rd, into Upper Drostdy, into Caledon Str down Union to R333 into R20, into Coega Rd, into Addo Rd into Maku Rd, into Ngonyama Rd into Nomathamsanqa Rd, to Addo Taxi Rank, Addo (pick up & drop off) and return via the same route.

- 7.1.1.9. Uitenhage (Origin), Queenstown (Destination) ecbrcwd466(3100L93100HT10045927)From Kwamboya taxi rank, Kwanobuhle, into Mabandla Rd into Matanzima Rd, into Melbrookes Ave into Coega Rd onto N2 through Patterson, via Zuurberg, via Kommadagga, via Rippon, via Somerset-East, via Cookhouse (Shell Garage)(pick up & drop off) proceed to Uncedo Taxi Rank, Bedford (pick up & drop off), to Uncedo Taxi Rank, Queen Str, Adelaide (pick up & drop off) onto Uncedo Taxi Rank, Campbell Str, Fort Beaufort (pick up & drop off), via Balfour, via Seymour, to Whittle Sea Taxi Rank, (pick up & drop off) to Uncedo Taxi Rank, Somerset Str, Queenstown (drop off) and return via the same route.
- 1) AOECWDLB1498 2) TJ Jacobs 6203135643082

- 6) UITENHAGE UNCEDO SERVICE TAXI ASSOCIATION PO BOX 1384, UITENHAGE, UITENHAGE, 6230
- 3) 3 Kula Street, KwaNobuhle, Uitenhage, 6242 UITENHAGE UNCEDO SERVICE TAXI ASSOCIATION
  5) 1 x 15 (Seating)
  Gazette Number: PE6 (21 Sep 2018)

- 7.1.) Proposed List of Routes
- 7.1.1.) Minibus taxi-type service
- 7.1.1.1. Uitenhage (Origin), Queenstown (Destination) ecbrcwd466(3100L93100HT10045927)From Kwamboya taxi rank, Kwanobuhle, into Mabandla Rd into Matanzima Rd, into Melbrookes Ave into Coega Rd onto N2 through Patterson, via

<sup>4)</sup> not available New OL

Zuurberg, via Kommadagga, via Rippon, via Somerset-East, via Cookhouse (Shell Garage)(pick up & drop off) proceed to Uncedo Taxi Rank, Bedford (pick up & drop off), to Uncedo Taxi Rank, Queen Str, Adelaide (pick up & drop off) onto Uncedo Taxi Rank, Campbell Str, Fort Beaufort (pick up & drop off), via Balfour, via Seymour, to Whittle Sea Taxi Rank, (pick up & drop off) to Uncedo Taxi Rank, Somerset Str, Queenstown (drop off) and return via the same route.

7.1.1.2. Uitenhage (Origin), Johannesburg Other (Johannesburg South) (Destination) -

ecbrcwd467(3100L912059J10045928)ROUTE 1

From Constitution Rd taxi rank, Ultenhage via Paterson via Cookhouse via Bedford via Adelaide via Fort Beaufort proceed to Seymour to Whittlesea proceed to Queenstown and proceed to Aliwal North to Bloemfontein, proceed with N1 to Kokstad and to Park Station, Johannesburg (drop off) and return via the same route.

### ROUTE 2

From Constitution Rd taxi rank, Uitenhage via Jansenville via Graaff-Reinet via Middelburg via Noupoort via Colesburg via Springfontein via Bloemfontein to Kroonstad and to Park Station, Johannesburg (drop off) and return via the same route.

7.1.1.3. Uitenhage (Origin), Korsten (Nelson Mandela Rural) (Destination) - ecbrcwd462(3100L93200CY00045921)ROUTE 1 From Constitution Str taxi rank, Uitenhage into upper Drostdy Str, into Caledon Str, proceed to Union Rd and join Old Uitenhage Rd, into Algoa Rd into Commercial Rd into upper Kempston Rd into Stanford Rd into Berg Str Square taxi rank, Korsten (pick up & drop off)and return past Livingstone Hospital, right into Chase Str into Algoa Rd and into old Uitenhage Rd to Constitution Str taxi rank, Uitenhage.

## ROUTE 2

From Constitution Str taxi rank, Uitenhage into upper Drostdy Str into Caledon Str proceed to Union Rd and join old Uitenhage Rd into Algoa Rd into Chase Rd, into Keeton Str, into Lindsay Rd, into Stanford Rd, into Jackson Str, into Durban Rd, down Cottrell Str into Stanford Rd and turn into Berg Str Square taxi rank, Korsten (pick up & drop off) and return via Kempston Rd into Commercial Rd onto Uitenhage Rd, into Despatch Main Rd into Durban Rd into Drostdy and proceed to Constitution Str taxi rank, Uitenhage.

## **ROUTE 3**

From Constitution Str taxi rank, Uitenhage into Ralo Str (Kwamagxaki) into Koyana Str turn left at Njoli Square and proceed with upper Daku Rd into Struandale Rd proceed into Spondo Str, into Algoa Rd down Chase Str into Stanford Rd proceed and turn into Newell Str into Durban Rd down Cottrell Str into Stanford Rd to Berg Str Square taxi rank, Korsten (pick up & drop off) and return via the same route.

7.1.1.4. Uitenhage (Origin), Addo (Sunday's River Valley Rural) (Destination) - ecbrcwd464(3100L932006B10045923)ROUTE 1 From Constitution Str Taxi Rank, Uitenhage into Constitution Rd, into Chase Str into Caldedon Str, into Van Der Stel Str, into Daniel Pienaar, into Amanzi Estate, back to Coega Rd, into Addo Rd, into Maku Rd, into Ngonyama Rd, into Nomathamsanga Rd to Addo Taxi Rank, Addo (pick up & drop off) and return via the same route.

## ROUTE 2

From Constitution Str Taxi Rank, Uitenhage into Constitution Rd, into Upper Drostdy, into Caledon Str down Union to R333 into R20, into Coega Rd, into Addo Rd into Maku Rd, into Ngonyama Rd into Nomathamsanqa Rd, to Addo Taxi Rank, Addo (pick up & drop off) and return via the same route.

- 7.1.1.5. Uitenhage (Origin), Uitenhage (Destination) ecbrcwd458(3100L93100L900045916)From Constitution Str taxi rank, into Drostdy Str across Durban Str into Magennis Str into Melbrookes Str into Matanzima Rd, into Ponana Tini Rd, into Pityana Str into Dlala Str into Mtyingizane Str into Kinikini Str into Mondile Str into Philani Ntsika Str into Ngeyakhe Str into 1st Ave into 2nd Ave, into Ngeyakhe Str into Philani Ntsika Str, right into Lawrence Vinqi Str and return via the same route.
- 7.1.1.6. Uitenhage (Origin), Uitenhage (Via Point 1), Uitenhage (Destination) ecbrcwd457(3100L93100L900045915)From Constitution Str taxi rank, into Drostdy Str into Durban Str into Magennis Str into Melbrookes Str into Matanzima Rd into Jabavu Str into Mabandla Rd into Hopa Str into Bucwa Str into Philmon Kona Str into Zolile Nogcazi into Douz Str into Triza Str back to Zolile Nogcazi Str into Philmon Kona Str into Fundam Str into Bucwa Str into Bantom Str into Mabandla Rd into Matanzima Rd, Melbrookes Ave, into Magennis Str, Durban Str, Drostdy Str back to Constitution Str taxi rank.
- 7.1.1.7. Uitenhage (Origin), Durban Metro (Destination) ecbrcwd468(3100L921004R10045929)From Constitution Rd taxi rank, Uitenhage via Grahamstown via Peddie via King William's Town via Komga to Butterworth via Umtata go pass Qumbu pass Mount Ayliff via Kokstad via Port Shepstone and to Walmer Hostel, Durban (drop off) and return via the same route.
- 7.1.1.8. Uitenhage (Origin), Khayelitsha (Khayelitsha) (Destination) ecbrcwd469(3100L94200P910045930)From Kwamboya taxi rank, Kwanobuhle into Mabandla Rd into Matanzima Rd into Melbrookes Ave into Magennis Str into Durban Str into Cuyler Str onto Old Cape Rd via Rocklands via JeffreysBay via Hankey via Boskor past Humansdorp (N2) via Plettenberg Bay via Knysna (N2) via Thembalethu taxi rank, George (pick up & drop off) via Mossel Bay via Riversdale via Heidelberg (N2) via Swellendam via Riviersonderend via Caledon via Grabouw (N2) via Somerset West via Strand to Site "C" taxi rank, Khayelitsha, Cape Town (drop off & pick up) and return via the same route.
- 7.1.1.9. Uitenhage (Origin), Graaff-Reinet (Destination) ecbrcwd470(3100L931006B10045931)From Constitution Str taxi rank, Uitenhage into Drostdy Str, into Constitution Str into Market Str into Caledon Str, into Church Str onto Graaff-Reinet Rd,

right onto R75 via Kleinpoort, Wolwefontein, Jansenville onto Graaff-Reinet Uncedo taxi rank at Goedals Square (drop off & pick up) and return via the same route.

- AOECWDLB1498 2) SIMPIWE, ELLIOT ZATU 70122562500833) 42 MIMOSA ROAD, FAIRVIEW, PORT ELIZABETH, 6070 Western Suburbs Taxi Association
   not available New OL 5) 1 x 15 (Seating)
   Western Suburbs Taxi Association Highfield Road Kempstone Motors, Port Elizabeth , Port Elizabeth , 6001
   7.1.) Proposed List of Routes
   7.1.1. Minibus taxi-type service
   7.1.1. COTTERELL (Korsten) (Origin), Lorraine (Nelson Mandela Rural) (Destination)
  - ecbrcwd005(332I7O3200E100045274)From taxi rank on the corner of Cottrell Str and Highfield Rd into Cottrell Str into Durban Rd into Kempston Rd into Burt Dr into Disa Ave onto Freeway (N2), (or from taxi rank into Highfield Rd into Ablett Str into Standford Rd onto N2 Freeway – no pick up), left turn-off to Kragga Kamma turn at robot in Circular dr into Van Eck Str into Luneville Rd into Kragga Kamma Rd onto Freeway (N2), into Disa Ave into Burt Dr into Kempston Rd into Durban Rd to taxi rank at the corner of Cottrell Str and Highfield rd, Korsten

Return from Luneville Rd into Van Eck Str into Pine Ave into William Moffett Expressway to Old Cape Rd into Langenhoven Dr into Kempston Rd into Gately Rd into Cottrell Str into taxi rank at the corner of Cottrell Str and Highfield Rd, Korsten.

- 7.1.1.2. COTTERELL (Korsten) (Origin), THORNHILL (Mount Croix) (Destination) ecbrcwd006(332I7O3329YE00045275)From taxi rank on the corner of Cottrell Str and Highfield Rd, Korsten into Cottrell Str into Durban Rd into Kempston Rd into Burt Dr into Disa Ave onto Freeway (N2) into Old Cape Rd, (or from taxi rank into Highfield Rd into Ablett Str into Standford Rd onto N2 Freeway into Old Cape Rd no pick up) via Linton Grange, Kabega Park, Rowallan Park to Kuyga taxi rank, Greenbushes proceed to St. Albans, to Witteklip(Woodridge School) proceed to Thornhill station (pick up & drop off) and return via the same route.
- 7.1.1.3. COTTERELL (Korsten) (Origin), Draaifontein (Nelson Mandela Rural) (Destination) -

ecbrcwd003(332I363209U800045272)From taxi rank on the corner of Cottrell Str and Highfield Rd, Korsten into Cottrell Str into Durban Rd into Kempston Rd into Burt Dr into Disa Ave onto Freeway (N2), (or from taxi rank into Highfield Rd into Ablett Str into Standford Rd onto N2 Freeway – no pick up) left at turn-off to Kragga Kamma Rd, via Sunridge Park, Lorraine, Theescombe, Richmond, Lakeside, Colleen Glen to Seaview and Draaifontein area and return via the same route or

Return via Colleen Glen, Lakeside, Richmond, Theescombe, Lorraine, Sunridge Park into Kragga Kamma Rd onto Old Cape Road via Newton Park, Greenacres, down Langenhoven Dr into Kempston Rd into Durban Rd into Cottrell Str into taxi rank on the corner of Cottrell Str and Highfield Rd, Korsten.

- 7.1.1.4. COTTERELL (Korsten) (Origin), Kabega Park (Nelson Mandela Rural) (Destination) ecbrcwd004(332I7O3200E000045273)From taxi rank on the corner of Cottrell Str and Highfield Rd, Korsten into Cottrell Str into Durban Rd into Kempston Rd into Burt Dr into Disa Ave onto Freeway (N2), (or from taxi rank into Highfield Rd into Ablett Str into Standford Rd onto N2 Freeway – no pick up) into second turn-off into Samantha Rd into Frikkie Kotze Dr into Walker Dr (Sherwood area) into Devon Rd into Caledon Str into Headingley Rd into Penridge Rd into Delt Str into Avondale Rd, Kabega Park into Northumberland Ave into Old Cape Rd onto Freeway (N2) into Disa Ave into Burt Drive into Kempston Rd into Durban Rd into Cottrell Str into taxi rank on the corner of Cottrell Str and Highfield Road, Korsten.
- 7.1.1.5. Greenbushes (Nelson Mandela Rural) (Origin), Korsten (Nelson Mandela Rural) (Destination) ecbrcwd001(3209U33200CY00045270)From Kuyga taxi rank, Greenbushes into Old Cape Rd onto Freeway (N2), into Disa Ave into Burt Dr into Kempston Rd into Durban Rd, into Cottrell Str into taxi rank on the corner of Cottrell Str and Highfield Rd, Korsten and return via the same route.
- 7.1.1.6. Korsten (Nelson Mandela Rural) (Origin), Korsten (Nelson Mandela Rural) (Destination) ecbrcwd002(3200CY3200CY00045271)From taxi rank on the corner of Cottrell Str and Highfield Rd, Korsten into Cottrell Str into Durban Rd into Kempston Rd into Burt Dr into Disa Ave into Warbler Str (or from taxi rank into Highfield Rd into Ablett Str into Standford Rd onto N2 in Warbler Str – no pick up) to Westering area and return via Boshoff Str onto the Freeway (N2) into Disa Ave into Burt Drive into Kempston Rd into Durban Rd into Cottrell Str into the taxi rank on the corner of Cottrell Str and Highfield Road, Korsten.

1) AOECWDLB1498	2) MICHAEL	VAN NIEKERK	7507235270086	8 KRIEL	STREE	T, HILLSIDE, F	PORT ELIZAE	BETH, 6059
21				Western	Suburb	s Taxi Associat	tion	
<ol><li>not available</li></ol>	New OL		5)	1 x 15 (S	eating)			
6)			Ga	zette Nur	nber:	PE6 (21 Sep 2	2018)	

## 7.1.) Proposed List of Routes

## 7.1.1.) Minibus taxi-type service

- 7.1.1.1. Korsten (Nelson Mandela Rural) (Origin), Korsten (Nelson Mandela Rural) (Destination) ecbrcwd002(3200CY3200CY00045271)From taxi rank on the corner of Cottrell Str and Highfield Rd, Korsten into Cottrell Str into Durban Rd into Kempston Rd into Burt Dr into Disa Ave into Warbler Str (or from taxi rank into Highfield Rd into Ablett Str into Standford Rd onto N2 in Warbler Str – no pick up) to Westering area and return via Boshoff Str onto the Freeway (N2) into Disa Ave into Burt Drive into Kempston Rd into Durban Rd into Cottrell Str into the taxi rank on the corner of Cottrell Str and Highfield Road, Korsten.
- 7.1.1.2. Greenbushes (Nelson Mandela Rural) (Origin), Korsten (Nelson Mandela Rural) (Destination) ecbrcwd001(3209U33200CY00045270)From Kuyga taxi rank, Greenbushes into Old Cape Rd onto Freeway (N2), into Disa Ave into Burt Dr into Kempston Rd into Durban Rd, into Cottrell Str into taxi rank on the corner of Cottrell Str and Highfield Rd, Korsten and return via the same route.
- 7.1.1.3. COTTERELL (Korsten) (Origin), Kabega Park (Nelson Mandela Rural) (Destination) ecbrcwd004(332I7O3200E000045273)From taxi rank on the corner of Cottrell Str and Highfield Rd, Korsten into Cottrell Str into Durban Rd into Kempston Rd into Burt Dr into Disa Ave onto Freeway (N2), (or from taxi rank into Highfield Rd into Ablett Str into Standford Rd onto N2 Freeway – no pick up) into second turn-off into Samantha Rd into Frikkie Kotze Dr into Walker Dr (Sherwood area) into Devon Rd into Caledon Str into Headingley Rd into Penridge Rd into Delt Str into Avondale Rd, Kabega Park into Northumberland Ave into Old Cape Rd onto Freeway (N2) into Disa Ave into Burt Drive into Kempston Rd into Durban Rd into Cottrell Str into taxi rank on the corner of Cottrell Str and Highfield Road, Korsten.
- 7.1.1.4. COTTERELL (Korsten) (Origin), Draaifontein (Nelson Mandela Rural) (Destination) ecbrcwd003(332I363209U800045272)From taxi rank on the corner of Cottrell Str and Highfield Rd, Korsten into Cottrell Str into Durban Rd into Kempston Rd into Burt Dr into Disa Ave onto Freeway (N2), (or from taxi rank into Highfield Rd into Ablett Str into Standford Rd onto N2 Freeway – no pick up) left at turn-off to Kragga Kamma Rd, via Sunridge Park, Lorraine, Theescombe, Richmond, Lakeside, Colleen Glen to Seaview and Draaifontein area and return via the same route or

Return via Colleen Glen, Lakeside, Richmond, Theescombe, Lorraine, Sunridge Park into Kragga Kamma Rd onto Old Cape Road via Newton Park, Greenacres, down Langenhoven Dr into Kempston Rd into Durban Rd into Cottrell Str into taxi rank on the corner of Cottrell Str and Highfield Rd, Korsten.

- 7.1.1.5. COTTERELL (Korsten) (Origin), THORNHILL (Mount Croix) (Destination) ecbrcwd006(332I7O3329YE00045275)From taxi rank on the corner of Cottrell Str and Highfield Rd, Korsten into Cottrell Str into Durban Rd into Kempston Rd into Burt Dr into Disa Ave onto Freeway (N2) into Old Cape Rd, (or from taxi rank into Highfield Rd into Ablett Str into Standford Rd onto N2 Freeway into Old Cape Rd no pick up) via Linton Grange, Kabega Park, Rowallan Park to Kuyga taxi rank, Greenbushes proceed to St. Albans, to Witteklip(Woodridge School) proceed to Thornhill station (pick up & drop off) and return via the same route.
- 7.1.1.6. COTTERELL (Korsten) (Origin), Lorraine (Nelson Mandela Rural) (Destination) ecbrcwd005(332I7O3200E100045274)From taxi rank on the corner of Cottrell Str and Highfield Rd into Cottrell Str into Durban Rd into Kempston Rd into Burt Dr into Disa Ave onto Freeway (N2), (or from taxi rank into Highfield Rd into Ablett Str into Standford Rd onto N2 Freeway – no pick up), left turn-off to Kragga Kamma turn at robot in Circular dr into Van Eck Str into Luneville Rd into Kragga Kamma Rd onto Freeway (N2), into Disa Ave into Burt Dr into Kempston Rd into Durban Rd to taxi rank at the corner of Cottrell Str and Highfield rd, Korsten or

Return from Luneville Rd into Van Eck Str into Pine Ave into William Moffett Expressway to Old Cape Rd into Langenhoven Dr into Kempston Rd into Gately Rd into Cottrell Str into taxi rank at the corner of Cottrell Str and Highfield Rd, Korsten.

1) AOECWDLB1498 2) FARRINGTON MNCEDI MDOLO 22 6204195849080	<li>35 HANKEY AVENUE, BRIDGEMEAD, PORT ELIZABETH, 6025</li>
4) not available New OL	5) 1 x 4 (Seating)
6)	Gazette Number: PE6 (21 Sep 2018)
7.1.) Proposed List of Routes	

7.1.1.) Metered taxi

7.1.1.1. Area of Operation - FROM POINTS SITUATED WITHIN THE NELSON MANDELA METROPOLITAN AREA OF PORT ELIZABETH TO POINTS SITUATED WITHIN THE PROVINCE OF THE EASTERN CAPE AND RETURN. -ECBRCWDMCAB002(ECECBRCWDMCAB0128722)FROM POINTS SITUATED WITHIN THE NELSON MANDELA METROPOLITAN AREA OF PORT ELIZABETH TO POINTS SITUATED WITHIN THE PROVINCE OF THE EASTERN CAPE AND RETURN.

1) ADECWOLB1498 2) DEEAMTIME PROPERTIES 1) not available       1) 41 WINDSOR GLADES, SPRING FIELD ROAD, CHARLO, PORT ELIZABETH, 6070         1) Not available       New OL       0) 12 (4) (6) (2) (2) (2) (2) (2) (2) (2) (2) (2) (2	988	No. 41911	GOVERNMENT GAZE	TTE, 21 SEPTEMBER 2018
7.1.1.) Metered taxi         7.1.1.1. Area of Operation - FROM POINTS SITUATED WITHIN THE NELSON MANDELA METROPOLITAN AREA OF PORT ELIZABETH TO POINTS SITUATED WITHIN THE PROVINCE OF THE EASTERN CAPE AND RETURN. ELECTOPOLITAN AREA OF PORT ELIZABETH TO POINTS SITUATED WITHIN THE NELSON MAROELA METROPOLITAN AREA OF PORT ELIZABETH TO POINTS SITUATED WITHIN THE NELSON MAROELA METROPOLITAN AREA OF PORT ELIZABETH TO POINTS SITUATED WITHIN THE NELSON MAROELA METROPOLITAN AREA OF PORT ELIZABETH TO POINTS SITUATED WITHIN THE NELSON MAROELA METROPOLITAN AREA OF PORT ELIZABETH TO POINTS SITUATED WITHIN THE NELSON MANDELA METROPOLITAN AREA OF PORT ELIZABETH TO POINTS SITUATED WITHIN THE NELSON MANDELA METROPOLITAN AREA OF PORT ELIZABETH TO POINTS SITUATED WITHIN THE NELSON MANDELA METROPOLITAN AREA OF PORT ELIZABETH TO POINTS SITUATED WITHIN THE NELSON MANDELA METROPOLITAN AREA OF PORT ELIZABETH TO POINTS SITUATED WITHIN THE NELSON MANDELA METROPOLITAN AREA OF PORT ELIZABETH TO POINTS SITUATED WITHIN THE NELSON MANDELA METROPOLITAN AREA OF PORT ELIZABETH TO POINTS SITUATED WITHIN THE NELSON MANDELA METROPOLITAN AREA OF PORT ELIZABETH TO POINTS SITUATED WITHIN THE NELSON MANDELA METROPOLITAN AREA OF PORT ELIZABETH TO POINTS SITUATED WITHIN THE NELSON MANDELA METROPOLITAN AREA OF PORT ELIZABETH TO POINTS SITUATED WITHIN THE NELSON MANDELA METROPOLITAN AREA OF PORT ELIZABETH TO POINTS SITUATED WITHIN THE NELSON MANDELA METROPOLITAN AREA OF PORT ELIZABETH TO POINTS SITUATED WITHIN THE NELSON MANDELA METROPOLITAN AREA OF PORT ELIZABETH TO POINTS SITUATED WITHIN THE RELSON MANDELA METROPOLITAN AREA OF PORT ELIZABETH TO POINTS SITUATED WITHIN THE RELSON MANDELA METROPOLITAN AREA OF PORT ELIZABETH TO POINTS SITUATED WITHIN THE RELSON MANDELA METROPOLITAN AREA OF PORT ELIZABETH TO POINTS SITUATED WITHIN THE RELSON MANDELA METROPOLITAN AREA OF PORT ELIZABETH TO POINTS SITUATED WITHIN THE RELSON MANDELA METROPOLITAN AREA OF PORT ELIZABETH TO POINTS SITUATED WITHIN THE RELSON MA	23 4) not		200809651023	CHARLO, PORT ELIZABETH, 6070 5) 1 x 4 (Seating)
ELIZABETH TO POINTS SITUATED WITHIN THE PROVINCE OF THE EASTERN CAPE AND RETURN         ECBROKOMOCAB002(BECEGROKOWAGAB0128722/FROM POINTS SITUATED WITHIN THE RELSON MANDELA METROPOLITAN AREA OF PORT ELIZABETH TO POINTS SITUATED WITHIN THE PROVINCE OF THE EASTERN CAPE AND RETURN.         1) AOECWDLB1498 2) SIVE WOTSITSA 9404285921081       3) 34 Residential Road, Sydenham, PORT ELIZABETH, 6001         41       6001         41       6001         41       6001         6)       Gazette Number: PE6 (21 Sep 2018)         7.1.1) Proposed List of Routes       7.1.1         7.1.1) Meterod taxi       FEG (21 Sep 2018)         7.1.1) Area of Opration - FROM POINTS SITUATED WITHIN THE NELSON MANDELA METROPOLITAN AREA OF PORT ELIZABETH TO POINTS SITUATED WITHIN THE NEW ON MANDELA METROPOLITAN AREA OF PORT ELIZABETH TO POINTS SITUATED WITHIN THE PROVINCE OF THE EASTERN CAPE AND RETURN ECORCOMMAB002(ECE0E0RAVEMORAB0126/22/FROM FONTS SITUATED WITHIN THE NELSON MANDELA MORTURA AGO FORT ELIZABETH TO POINTS SITUATED WITHIN THE NELSON MANDELA METROPOLITAN AREA OF PORT ELIZABETH TO POINTS SITUATED WITHIN THE NELSON MANDELA METROPOLITAN AREA OF PORT ELIZABETH TO POINTS SITUATED WITHIN THE NELSON MANDELA METROPOLITAN AREA OF PORT ELIZABETH TO POINTS SITUATED WITHIN THE NELSON MANDELA METROPOLITAN AREA OF PORT ELIZABETH TO POINTS SITUATED WITHIN THE NELSON MANDELA METROPOLITAN AREA OF PORT ELIZABETH TO POINTS SITUATED WITHIN THE NELSON MANDELA METROPOLITAN AREA OF PORT ELIZABETH TO POINTS SITUATED WITHIN THE NELSON MANDELA METROPOLITAN AREA OF PORT ELIZABETH TO POINTS SITUATED WITHIN THE NELSON MANDELA METROPOLITAN AREA OF PORT ELIZABETH TO POINTS SITUATED WITHIN THE NELSON MANDELA METROPOLITAN AREA OF PORT	7.1.1.)	Metered taxi		
1       6001         4) not available       New OL       5) 1 x 4 (Seating)         6)       Gazette Number:       PE6 (21 Sep 2018)         7.1.) Metered taxi       7.1.1.1. Area of Operation - FROM POINTS SITUATED WITHIN THE NELSON MANDELA METROPOLITAN AREA OF PORT         ELIZABETH TO POINTS SITUATED WITHIN THE PROVINCE OF THE EASTERN CAPE AND RETURN.       ECBRCWDOCABOD(SECCEGRCWORCMORABO12872/FROM POINTS SITUATED WITHIN THE PREVIEW OF THE EASTERN CAPE AND RETURN.         1) AOECWDLB1498 2) Nicole Lauren Jansen 9502030084087       3) 14 DA SILVA ST, CHATTY, PORT ELIZABETH, 6059         43       6)       Gazette Number:       PE6 (21 Sep 2018)         7.1.1 Chatter service       5) 1 x 14 (Seating)       6         7.1.1 Chatter service       7.1.1.1. Nelson Mandels Metropolitan area (Origin), Nelson Mandela Metropolitan area (Destination) -       ECERCWOCHARTOG16300P03126137FR0M POINTS SITUATED WITHIN THE NELSON MANDELA METROPOLITAN AREA OF PORT ELIZABETH TO POINTS SITUATED WITHIN THE NELSON MANDELA METROPOLITAN AREA OF PORT ELIZABETH TO POINTS SITUATED WITHIN THE NELSON MANDELA METROPOLITAN AREA OF PORT ELIZABETH TO POINTS SITUATED WITHIN THE REPUBLIC OF SOUTH AFRICA AND RETURN.         1) AOECWDLB1498 2) CRAIG WILLIAM VAN WYK       3) 82 CAMARGUE STREET, PARSONS RIDGE, PORT 41/2 ABETH, 6001         1) AOECWDLB1498 2) CRAIG WILLIAM VAN WYK       3) 82 CAMARGUE STREET, PARSONS RIDGE, PORT 41/2 ABETH, 6001         1) AOECWDLB1498 2) CRAIG WILLIAM VAN WYK       3) 82 CAMARGUE STREET, PARSONS RIDGE, PORT 41/2 ABETH, 6001	7.1.1.1	ELIZABETH ECBRCWDI METROPOI	I TO POINTS SITUATED WITHIN THE PRO MCAB002(ECECBRCWDMCAB0128722)FF LITAN AREA OF PORT ELIZABETH TO PO	IVINCE OF THE EASTERN CAPE AND RETURN ROM POINTS SITUATED WITHIN THE NELSON MANDELA
6)       Gazette Number:       PE6 (21 Sep 2018)         7.1.) Proposed List of Routes       7.1.1.) Metered taxi         7.1.1.) Area of Operation - FROM POINTS SITUATED WITHIN THE NELSON MANDELA METROPOLITAN AREA OF PORT ELIZABETH TO POINTS SITUATED WITHIN THE PROVINCE OF THE EASTERN CAPE AND RETURN ECORCWDMCA8002(ECECERCWDMCA80242722)FROM POINTS SITUATED WITHIN THE PREJON MANDELA METROPOLITAN AREA OF PORT ELIZABETH TO POINTS SITUATED WITHIN THE PROVINCE OF THE EASTERN CAPE AND RETURN.         1) AOECCWDLB1498 2) Nicole Lauren Jansen 9502030084087 3) 14 DA SILVA ST. CHATTY, PORT ELIZABETH, 6059 43         4) not available       New OL       5) 1 x 14 (Seating) Gazette Number:         6)       Gazette Number:       PE6 (21 Sep 2018)         7.1.1. Orater service       7.1.1.1. Netson Mandela Metropolitan area (Origin), Netson Mandela Metropolitan area (Destination) - ECERCWDCHARTOO'(3100P03100P00128167)FROM POINTS SITUATED WITHIN THE NELSON MANDELA METROPOLITAN AREA OF PORT ELIZABETH TO POINTS SITUATED WITHIN THE NELSON MANDELA METROPOLITAN AREA OF PORT ELIZABETH TO POINTS SITUATED WITHIN THE REPUBLIC OF SOUTH AFRICA AND RETURN.         1) AOECWDLB1498 2) CRAIG WILLIAM VAN WYK 47       3) 82 CAMARGUE STREET, PARSONS RIDGE, PORT ELIZABETH, 6001         6)       Gazette Number:       PE6 (21 Sep 2018)         7.1.1.1. Area of Operation - FROM POINTS SITUATED WITHIN THE NELSON MANDELA METROPOLITAN AREA OF PORT ELIZABETH, 6001       5) 1 x 4 (Seating)         6)       Gazette Number:       PE6 (21 Sep 2018)         7.1.1.1. Area of Operation - FROM POINTS SITUATED WITHIN THE N	,	ECWDLB1498	2) SIVE WOTSITSA 9404285921081	
7.1.1.) Metered taxi         7.1.1.) Area of Operation - FROM POINTS SITUATED WITHIN THE NELSON MANDELA METROPOLITAN AREA OF PORT ELIZABETH TO POINTS SITUATED WITHIN THE PROVINCE OF THE EASTERN CAPE AND RETURN ECORCWDMCAB002(ECECBRCWDMCAB0128722)FROM POINTS SITUATED WITHIN THE NELSON MANDELA METROPOLITAN AREA OF PORT ELIZABETH TO POINTS SITUATED WITHIN THE PROVINCE OF THE EASTERN CAPE AND RETURN.         1) AOECWDLB1498 2) Nicole Lauren Jansen 9502030084087 3) 14 DA SILVA ST, CHATTY, PORT ELIZABETH, 6059 43         4) not available New OL 5) 1 x 14 (Seating) 6) Gazette Number: PE6 (21 Sep 2018)         7.1.1 Proposed List of Routes         7.1.1.1. Nelson Mandela Metropolitan area (Origin), Nelson Mandela Metropolitan area (Destination) - ECERCWDCHART001(3100P00100P00128167)/FROM POINTS SITUATED WITHIN THE NELSON MANDELA METROPOLITAN AREA OF PORT ELIZABETH TO POINTS SITUATED WITHIN THE REPUBLIC OF SOUTH AFRICA AND RETURN.         1) AOECWDLB1498 2) CRAIG WILLIAM VAN WYK 47 8710015091081       3) 82 CAMARGUE STREET, PARSONS RIDGE, PORT ELIZABETH TO POINTS SITUATED WITHIN THE REPUBLIC OF SOUTH AFRICA AND RETURN.         1) AOECWDLB1498 2) CRAIG WILLIAM VAN WYK 47 8710015091081       3) 82 CAMARGUE STREET, PARSONS RIDGE, PORT ELIZABETH TO POINTS SITUATED WITHIN THE NELSON MANDELA METROPOLITAN AREA OF PORT ELIZABETH TO POINTS SITUATED WITHIN THE REPODULITAN AREA OF PORT ELIZABETH TO POINTS SITUATED WITHIN THE PROVINCE OF THE EASTERN CAPE AND RETURN ECERCWDMCAB002(ECEBRCWDMCAB0128722)FROM POINTS SITUATED WITHIN THE NELSON MANDELA METROPOLITAN AREA OF PORT ELIZABETH TO POINTS SITUATED WITHIN THE NELSON MANDELA METROPOLITAN AREA OF PORT ELIZABETH TO POINTS SITUATED WITHIN THE RELSON MANDELA METROPOLITAN AREA OF PORT ELIZABETH TO POINTS SITUATED WITHIN THE NELSON MANDELA METROPOLITAN AR	,	available	New OL	
ELIZABETH TO POINTS SITUATED WITHIN THE PROVINCE OF THE EASTERN CAPE AND RETURN ECGRCWDMCAB002(ECECRACWDMCAB0128722)FROM POINTS SITUATED WITHIN THE PROVINCE OF THE EASTERN CAPE AND RETURN.         1) AOECWDLB1498 2) Nicole Lauren Jansen 9502030084087 3) 14 DA SILVA ST, CHATTY, PORT ELIZABETH, 6059 43         4) not available       New OL         5) 1 x 14 (Seating)         6)         7.1.) Proposed List of Routes         7.1.1. Nelson Mandela Metropolitan area (Origin), Nelson Mandela Metropolitan area (Destination) - ECGRCWDCLARTOOI (3100P03100P00128167)/FROM POINTS SITUATED WITHIN THE RELSON MANDELA METROPOLITAN AREA OF PORT ELIZABETH TO POINTS SITUATED WITHIN THE RELSON MANDELA METROPOLITAN AREA OF PORT ELIZABETH TO POINTS SITUATED WITHIN THE REPUBLIC OF SOUTH AFRICA AND RETURN.         1) AOECWDLB1498 2) CRAIG WILLIAM VAN WYK 47       3) 82 CAMARGUE STREET, PARSONS RIDGE, PORT ELIZABETH, 6001         6)       Gazette Number: PE6 (21 Sep 2018)         7.1.1. Metered taxi       5) 1 x 4 (Seating) G)         7.1.1. Area of Oparation - FROM POINTS SITUATED WITHIN THE NELSON MANDELA METROPOLITAN AREA OF PORT ELIZABETH TO POINTS SITUATED WITHIN THE NELSON MANDELA METROPOLITAN AREA OF PORT ELIZABETH TO POINTS SITUATED WITHIN THE PROVINCE OF THE EASTERN CAPE AND RETURN - ECGRCWDMCA8002(ECCECRCWDMCAB0128722)FROM POINTS SITUATED WITHIN THE NELSON MANDELA METROPOLITAN AREA OF PORT ELIZABETH TO POINTS SITUATED WITHIN THE NELSON MANDELA METROPOLITAN AREA OF PORT ELIZABETH TO POINTS SITUATED WITHIN THE NELSON MANDELA METROPOLITAN AREA OF PORT ELIZABETH TO POINTS SITUATED WITHIN THE RESUME AND RETURN - ECGRCWDMCA8002(ECCECRCWDMCAB0128722)FROM POINTS SITUATED WITHIN THE RESUM CAPE AND RETURN - ECGRC	,	·	of Routes	
43       43         43       1) not available       New OL       5) 1 x 14 (Seating)         6)       Gazette Number:       PE6 (21 Sep 2018)         7.1.) Proposed List of Routes       7.1.1.1       Charter service         7.1.1.1       Nelson Mandela Metropolitan area (Origin), Nelson Mandela Metropolitan area (Destination) - ECBRCWDCHART001(3100P003100P000128167)FROM POINTS SITUATED WITHIN THE NELSON MANDELA METROPOLITAN AREA OF PORT ELIZABETH TO POINTS SITUATED WITHIN THE REPUBLIC OF SOUTH AFRICA AND RETURN.         1) AOECWDLB1498 2) CRAIG WILLIAM VAN WYK 47       3) 82 CAMARGUE STREET, PARSONS RIDGE, PORT ELIZABETH 1001         4) not available       New OL       5) 1 x 4 (Seating)         6)       Gazette Number:       PE6 (21 Sep 2018)         7.1.1       Area of Operation - FROM POINTS SITUATED WITHIN THE NELSON MANDELA METROPOLITAN AREA OF PORT ELIZABETH 10 POINTS SITUATED WITHIN THE PROVINCE OF THE EASTERN CAPE AND RETURN ECBRCWDMCAB002(ECECBRCWDMCAB0128722)FROM POINTS SITUATED WITHIN THE NELSON MANDELA METROPOLITAN AREA OF PORT ELIZABETH TO POINTS SITUATED WITHIN THE PROVINCE OF THE EASTERN CAPE AND RETURN ECBRCWDLB1498 2) MS Mdzingwane 5606056025082       3) 6507 Site and Services, Kwa-Zakhele, Port Elizabeth, 6205 PORT ELIZABETH UNCEDO SERVICE TAXI ASSOCIATION         4) not available       New OL       5) 1 x 6 (Seating)       5) 1 x 6 (Seating)         6)       Gazette Number:       PE6 (21 Sep 2018)       7.1.) Proposed List of Routes	7.1.1.1	ELIZABETH ECBRCWDI METROPOI	I TO POINTS SITUATED WITHIN THE PRO MCAB002(ECECBRCWDMCAB0128722)FF LITAN AREA OF PORT ELIZABETH TO PO	IVINCE OF THE EASTERN CAPE AND RETURN ROM POINTS SITUATED WITHIN THE NELSON MANDELA
4) not available       New OL       5) 1 x 14 (Seating)         6)       Gazette Number:       PE6 (21 Sep 2018)         7.1.) Proposed List of Routes       7.1.1.) Charter service         7.1.1.) Nelson Mandela Metropolitan area (Origin), Nelson Mandela Metropolitan area (Destination) - ECBRCWDCHARTO01(3100P03100P00128167)FROM POINTS SITUATED WITHIN THE NELSON MANDELA METROPOLITAN AREA OF PORT ELIZABETH TO POINTS SITUATED WITHIN THE REPUBLIC OF SOUTH AFRICA AND RETURN.         1) AOECWDLB1498 2) CRAIG WILLIAM VAN WYK 47       3) 82 CAMARGUE STREET, PARSONS RIDGE, PORT ELIZABETH, 6001         4) not available       New OL       5) 1 x 4 (Seating)         6)       Gazette Number:       PE6 (21 Sep 2018)         7.1.1.) Metered taxi       7.1.1. Area of Operation - FROM POINTS SITUATED WITHIN THE NELSON MANDELA METROPOLITAN AREA OF PORT ELIZABETH TO POINTS SITUATED WITHIN THE PROVINCE OF THE EASTERN CAPE AND RETURN ECGRCWDMCAB002(ECECBRCWDMCAB0128722)FROM POINTS SITUATED WITHIN THE NELSON MANDELA METROPOLITAN AREA OF PORT ELIZABETH TO POINTS SITUATED WITHIN THE PROVINCE OF THE EASTERN CAPE AND RETURN ECGRCWDMCAB002(ECECBRCWDMCAB0128722)FROM POINTS SITUATED WITHIN THE NELSON MANDELA METROPOLITAN AREA OF PORT ELIZABETH TO POINTS SITUATED WITHIN THE PROVINCE OF THE EASTERN CAPE AND RETURN.         1) AOECWDLB1498 2) MS Mdzingwane 5606056025082 50       3) 6507 Site and Services, Kwa-Zakhele, Port Elizabeth, 6205 PORT ELIZABETH UNCEDO SERVICE TAXI ASSOCIATION         4) not available       New OL       5) 1 x 6 (Seating)         6)       1 x 6 (Seating)         6) <td>,</td> <td>ECWDLB1498</td> <td>2) Nicole Lauren Jansen 9502030084087</td> <td>3) 14 DA SILVA ST, CHATTY, PORT ELIZABETH, 6059</td>	,	ECWDLB1498	2) Nicole Lauren Jansen 9502030084087	3) 14 DA SILVA ST, CHATTY, PORT ELIZABETH, 6059
7.1.1.       Charter service         7.1.1.1.       Nelson Mandela Metropolitan area (Origin), Nelson Mandela Metropolitan area (Destination) -             ECBRCWDCHART001(3100P03100P000128167)FROM POINTS SITUATED WITHIN THE NELSON MANDELA             METROPOLITAN AREA OF PORT ELIZABETH TO POINTS SITUATED WITHIN THE REPUBLIC OF SOUTH AFRICA             AND RETURN.         1)       AOECWDLB1498 2)       CRAIG WILLIAM VAN WYK             AND RETURN.       3) 82 CAMARGUE STREET, PARSONS RIDGE, PORT             47             8710015091081             ELIZABETH, 6001             5) 1 x 4 (Seating)             6)             Gazette Number: PE6 (21 Sep 2018)             7.1.1)       Proposed List of Routes             7.1.1)       Proposed List of Routes             7.1.1.1. Area of Operation - FROM POINTS SITUATED WITHIN THE NELSON MANDELA METROPOLITAN AREA OF PORT             ELIZABETH TO POINTS SITUATED WITHIN THE NELSON MANDELA METROPOLITAN AREA OF PORT             ELIZABETH TO POINTS SITUATED WITHIN THE NELSON MANDELA METROPOLITAN AREA OF PORT             ELIZABETH TO POINTS SITUATED WITHIN THE NELSON MANDELA             METROPOLITAN AREA OF PORT ELIZABETH TO POINTS SITUATED WITHIN THE NELSON MANDELA             METROPOLITAN AREA OF PORT ELIZABETH TO POINTS SITUATED WITHIN THE NELSON MANDELA             METROPOLITAN AREA OF PORT ELIZABETH TO POINTS SITUATED WITHIN THE PROVINCE OF THE EASTERN             CAPE AND RETURN.          1)       AOECWDLB1498 2)       MS Mdzingwane 5606056025082             3) 6507 Site and Services, Kwa-Zakhele, Port Elizabeth,             6205 PORT ELIZABETH UNCEDO SERVICE TAXI             ASSOCIATION             4) not available             New OL             5) 1 x 6 (Seating)             6)             Gazette Number: PE6 (21 Sep 2018)             7.1.) Proposed List of Routes       <	4) not	available	New OL	
ECBRCWDCHART001(3100P03100P000128167)FROM POINTS SITUATED WITHIN THÉ NELSON MANDELA METROPOLITAN AREA OF PORT ELIZABETH TO POINTS SITUATED WITHIN THE REPUBLIC OF SOUTH AFRICA AND RETURN.         1) AOECWDLB1498 2) CRAIG WILLIAM VAN WYK 47 8710015091081       3) 82 CAMARGUE STREET, PARSONS RIDGE, PORT ELIZABETH, 6001         4) not available       New OL       5) 1 x 4 (Seating)         6)       Gazette Number: PE6 (21 Sep 2018)         7.1.) Proposed List of Routes       7.1.1.1. Area of Operation - FROM POINTS SITUATED WITHIN THE NELSON MANDELA METROPOLITAN AREA OF PORT ELIZABETH TO POINTS SITUATED WITHIN THE PROVINCE OF THE EASTERN CAPE AND RETURN ECBRCWDMCAB002(ECECBRCWDMCAB0128722)FROM POINTS SITUATED WITHIN THE NELSON MANDELA METROPOLITAN AREA OF PORT ELIZABETH TO POINTS SITUATED WITHIN THE PROVINCE OF THE EASTERN CAPE AND RETURN ECBRCWDMCAB002(ECECBRCWDMCAB0128722)FROM POINTS SITUATED WITHIN THE NELSON MANDELA METROPOLITAN AREA OF PORT ELIZABETH TO POINTS SITUATED WITHIN THE PROVINCE OF THE EASTERN CAPE AND RETURN.         1) AOECWDLB1498 2) MS Mdzingwane 5606056025082 50       3) 6507 Site and Services, Kwa-Zakhele, Port Elizabeth, 6205 PORT ELIZABETH UNCEDO SERVICE TAXI ASSOCIATION         4) not available       New OL       5) 1 x 6 (Seating) 6)       5) 1 x 6 (Seating)         6)       Gazette Number:       PE6 (21 Sep 2018)         7.1.) Proposed List of Routes       5) 1 x 6 (Seating)	,			
47       8710015091081       ELIZABETH, 6001         4) not available       New OL       5) 1 x 4 (Seating)         6)       Gazette Number:       PE6 (21 Sep 2018)         7.1.) Proposed List of Routes       7.1.1.) Metered taxi         7.1.1. Area of Operation - FROM POINTS SITUATED WITHIN THE NELSON MANDELA METROPOLITAN AREA OF PORT ELIZABETH TO POINTS SITUATED WITHIN THE PROVINCE OF THE EASTERN CAPE AND RETURN ECBRCWDMCAB002(ECECBRCWDMCAB0128722)FROM POINTS SITUATED WITHIN THE NELSON MANDELA METROPOLITAN AREA OF PORT ELIZABETH TO POINTS SITUATED WITHIN THE PROVINCE OF THE EASTERN CAPE AND RETURN.         1) AOECWDLB1498 2) MS Mdzingwane 5606056025082 50       3) 6507 Site and Services, Kwa-Zakhele, Port Elizabeth, 6205 PORT ELIZABETH UNCEDO SERVICE TAXI ASSOCIATION         4) not available       New OL       5) 1 x 6 (Seating)         6)       Gazette Number:       PE6 (21 Sep 2018)         7.1.) Proposed List of Routes       5) 1 x 6 (Seating)	7.1.1.1	ECBRCWD METROPOL	CHART001(3100P03100P000128167)FROI LITAN AREA OF PORT ELIZABETH TO PO	M POINTS SITUATED WITHIN THE NELSON MANDELA
6)       Gazette Number: PE6 (21 Sep 2018)         7.1.) Proposed List of Routes         7.1.1) Metered taxi         7.1.1.1. Area of Operation - FROM POINTS SITUATED WITHIN THE NELSON MANDELA METROPOLITAN AREA OF PORT ELIZABETH TO POINTS SITUATED WITHIN THE PROVINCE OF THE EASTERN CAPE AND RETURN ECBRCWDMCAB002(ECECBRCWDMCAB0128722)FROM POINTS SITUATED WITHIN THE NELSON MANDELA METROPOLITAN AREA OF PORT ELIZABETH TO POINTS SITUATED WITHIN THE PROVINCE OF THE EASTERN CAPE AND RETURN.         1) AOECWDLB1498 2) MS Mdzingwane 5606056025082 50       3) 6507 Site and Services, Kwa-Zakhele, Port Elizabeth, 6205 PORT ELIZABETH UNCEDO SERVICE TAXI ASSOCIATION         4) not available       New OL       5) 1 x 6 (Seating) Gazette Number: PE6 (21 Sep 2018)         7.1.) Proposed List of Routes       7.1.) Proposed List of Routes	,	ECWDLB1498	,	
7.1.1.) Metered taxi         7.1.1.1 Area of Operation - FROM POINTS SITUATED WITHIN THE NELSON MANDELA METROPOLITAN AREA OF PORT ELIZABETH TO POINTS SITUATED WITHIN THE PROVINCE OF THE EASTERN CAPE AND RETURN ECBRCWDMCAB002(ECECBRCWDMCAB0128722)FROM POINTS SITUATED WITHIN THE NELSON MANDELA METROPOLITAN AREA OF PORT ELIZABETH TO POINTS SITUATED WITHIN THE PROVINCE OF THE EASTERN CAPE AND RETURN.         1) AOECWDLB1498       2) MS Mdzingwane 5606056025082       3) 6507 Site and Services, Kwa-Zakhele, Port Elizabeth, 6205 PORT ELIZABETH UNCEDO SERVICE TAXI ASSOCIATION         4) not available       New OL       5) 1 x 6 (Seating)         6)       Gazette Number:       PE6 (21 Sep 2018)		available	New OL	
ELIZABETH TO POINTS SITUATED WITHIN THE PROVINCE OF THE EASTERN CAPE AND RETURN         ECBRCWDMCAB002(ECECBRCWDMCAB0128722)FROM POINTS SITUATED WITHIN THE NELSON MANDELA         METROPOLITAN AREA OF PORT ELIZABETH TO POINTS SITUATED WITHIN THE PROVINCE OF THE EASTERN         CAPE AND RETURN.         1) AOECWDLB1498 2) MS Mdzingwane 5606056025082       3) 6507 Site and Services, Kwa-Zakhele, Port Elizabeth, 6205 PORT ELIZABETH UNCEDO SERVICE TAXI ASSOCIATION         4) not available       New OL       5) 1 x 6 (Seating)         6)       Gazette Number: PE6 (21 Sep 2018)         7.1.) Proposed List of Routes       Fourtes	,		of Routes	
50       6205 PORT ELIZABETH UNCEDO SERVICE TAXI ASSOCIATION         4) not available       New OL         6)       5) 1 x 6 (Seating)         6)       Gazette Number:         7.1.) Proposed List of Routes	7.1.1.1	ELIZABETH ECBRCWDI METROPOL	I TO POINTS SITUATED WITHIN THE PRO MCAB002(ECECBRCWDMCAB0128722)FF LITAN AREA OF PORT ELIZABETH TO PO	IVINCE OF THE EASTERN CAPE AND RETURN ROM POINTS SITUATED WITHIN THE NELSON MANDELA
6) Gazette Number: PE6 (21 Sep 2018) 7.1.) Proposed List of Routes	,	ECWDLB1498	2) MS Mdzingwane 5606056025082	6205 PORT ELIZABETH UNCEDO SERVICE TAXI
	,	available	New OL	
	7.1.) I	Proposed List c	of Routes	66

.....

----

- 7.1.1.) Minibus taxi-type service
- 7.1.1.1. Njoli Square (Nelson Mandela Rural) (Origin), Umtata (Destination) ecbrcwd448(3209UO3100L110045905)From Njoli taxi rank, Kwazakhele down Daku Rd then onto the M17 into Addo Rd onto the N2 via Grahamstown, Raglan Str taxi rank (drop off & pick up) via Peddie taxi rank (drop off & pick up) via King William's Town, Market Square taxi rank (drop off & pick up) via Komga via Butterworth, Grubb Str taxi rank (drop off & pick up) then via Idutywa to Eagle Str taxi rank, Umtata (drop off & pick up) and return via the same route.
- 7.1.1.2. Njoli Square (Nelson Mandela Rural) (Origin), Johannesburg Other (Johannesburg South) (Destination) ecbrcwd444(3209UO12059J10045901)From Njoli taxi rank, Kwazakhele down Daku Rd then onto the M17 into Addo Rd onto the N2 Freeway, then onto the R67 via Whittlesea taxi rank (drop off & pick up) via Queenstown, turn onto the N6 via Aliwal North, via Rouxville, via Smithfield, via Reddersburg, via Bloemfontein, via Kroonstad, via Ventersburg then proceed to the Park Station taxi rank, Johannesburg (drop off & pick up) and return via Colesburg, onto the N9, via Noupoort, via Middelburg, via Cradock then onto the N10 via Cookhouse, via Paterson, onto the N2, into Addo Rd, onto M17 then into Daku Rd to Njoli taxi rank, Kwazakhele, Port Elizabeth.
- 7.1.1.3. Njoli Square (Nelson Mandela Rural) (Origin), East London (Destination) ecbrcwd445(3209UO31004U10045902)From Njoli taxi rank, Kwazakhele down Daku Rd then onto the M17 into Addo Rd onto the N2 via Ncanaha onto the R72 via Alexandria taxi rank (drop off & pick up) via Kenton-on-sea taxi rank (drop off & pick up) via Port Alfred taxi rank (drop off & pick up) proceed to North Str taxi rank, East London (drop off & pick up) and return via the same route.
- 7.1.1.4. Njoli Square (Nelson Mandela Rural) (Origin), Khayelitsha (Khayelitsha) (Destination) ecbrcwd443(3209UO4200P910045899)From Njoli taxi rank, Kwazakhele alond Daku Rd, into Struandale Rd, into Ntshekisa Rd, into Uitenhage Rd onto the N2, via Humansdorp, via Plettenberg Bay, Skosana taxi rank, (drop off & pick up) via Knysna, Nelson Str taxi rank (drop off & pick up) via George, Cradock Str taxi rank (drop off & pick up) via Mosselbay, Bill Jeffrey Dr taxi rank (drop off & pick up) via Riversdale, via Riviersonderend, via Swellendam, via Caledon, via Grabouw via Somerset West proceed to the Khayelitsha taxi rank, Cape Town (drop off & pick up) and return via the same route.

1) AOECWDLB1498 2) DREAMTIME PROPERTIES	3) 14 WINDSOR GLADES, SPRING FIELD ROAD ,
53 200809651023 4) not available New OL	CHARLO, PORT ELIZABETH, 6070 5) 1 x 4 (Seating)
6)	Gazette Number: PE6 (21 Sep 2018)
7.1.) Proposed List of Routes	

7.1.1.) Metered taxi

7.1.1.1. Area of Operation - FROM POINTS SITUATED WITHIN THE NELSON MANDELA METROPOLITAN AREA OF PORT ELIZABETH TO POINTS SITUATED WITHIN THE PROVINCE OF THE EASTERN CAPE AND RETURN. -ECBRCWDMCAB002(ECECBRCWDMCAB0128722)FROM POINTS SITUATED WITHIN THE NELSON MANDELA METROPOLITAN AREA OF PORT ELIZABETH TO POINTS SITUATED WITHIN THE PROVINCE OF THE EASTERN CAPE AND RETURN.

1) AOECWDLB1498 2) M.E. MBEKI 8003245913088 58	3) 95 MANGA STREET, STEVE TSHWETE, MOTHERWELL, PORT ELIZABETH, 6211 PORT ELIZABETH AND DISTRICTS TAXI ASSOCIATION
<ul><li>4) not available New OL</li><li>6)</li></ul>	5) 1 x 15 (Seating) Gazette Number: PE6 (21 Sep 2018)

7.1.) Proposed List of Routes

7.1.1.) Minibus taxi-type service

- 7.1.1.1. Veeplaas (Nelson Mandela Rural) (Origin), Griffin Street Taxi Rank (Port Elizabeth) (Destination) ecbrcwd030(32007X320AG900045308)From Crown taxi rank, Koyana Str, Veeplaas along Koyana Str into Njoli Rd into Ntshekisa str into Commercial Rd into Govan Mbeki Ave into Griffen Str taxi rank And return via the same route or via Settlers freeway into Commercial Rd into Uitenhage Rd into Spondo Str into Soweto Square into Mbane str into Koyana Str to Crown taxi rank, Koyana Str.
- 7.1.1.2. NU6 Motherwell (Nelson Mandela Rural) (Origin), Griffin Street Taxi Rank (Port Elizabeth) (Destination) ecbrcwd038(3209UR320AG900045315)From NU6 taxi rank, Weza Str, Motherwell into Nzunga Str onto M17 into old Grahamstown Rd through Swartkops, onto N2 freeway through to Griffen Str taxi rank and return via M17 into Nzunga Str into Weza Str into Nyara str into Kaulela Str into Tyityaba Str into Nkcembe Str to Xhama str taxi rank, N12, Motherwell.
- 7.1.1.3. Griffin Street Taxi Rank (Port Elizabeth) (Origin), Humansdorp (Destination) ecbrcwd062(320AG931008810045366)From Griffin Str taxi rank Holland Str into Govan Mbeki Ave onto Settlers Freeway, onto N2 via R330 to Hankey Main Rd taxi rank (pick up & drop off) proceed R330 to Meerblock taxi rank,

Jeffreys Bay (pick up & drop off) back onto R330 onto R102 to Humansdorp taxi rank (pick up & drop off) and return via R102 onto N2 to Griffen Str taxi rank, Port Elizabeth.

- 7.1.1.4. NJOLI (Kwazakhele) (Origin), Siwalala Taxi Rank (Destination) ecbrcwd057(332GEE30014l10045360)From Singlemen's Quarters taxi rank, Njoli Rd, Kwazakhele into Ntshekisa Str into Ferguson Rd into old Grahamstown rd onto N2 via Nanaga via Grahamstown via Peddie via King William's Town via Komga via Butterworth (drop off) via Idutywa (drop off), via Umtata Main rank, York rd (pick up & drop off) and return via the same route.
- 7.1.1.5. GOVAN MBEKI (PE-Central) (Origin), UPE (Urban) (Nelson Mandela Rural) (Destination) ecbrcwd042(332AG83209UN00045342)From Griffen str taxi rank, Holland Str into Govan Mbeki Ave onto Settlers freeway into Humewood Dr into 2nd Ave into College Campus, into 3rd Ave into Erasmus dr into Admirelity Dr into University Drive and turn at UPE Entrance and return via the same route.
- 7.1.1.6. MKWENKWE (KwaDwesi) (Origin), Griffin Street Taxi Rank (Port Elizabeth) (Destination) ecbrcwd046(332EVB320AG900045349)From Mkwenkwe str taxi rank, Kwadwesi along Mkwenkwe str cross Uitenhage rd into Ralo str into Bethelsdorp rd into Uitenhage rd into Commercial rd into Govan Mbeki Ave into Griffen str taxi rank and return via the same route.
- 7.1.1.7. Njoli Square (Nelson Mandela Rural) (Origin), Griffin Street Taxi Rank (Port Elizabeth) (Destination) ecbrcwd021(3209UO320AG900045298)From Njoli Square, Kwazakhele along Njoli Rd into Ntshekisa Str into Commercial Rd, Govan Mbeki Ave to Griffen Str Taxi Rank and return via Holland Str into Govan Mbeki Ave onto Settlers Freeway into Burman Road into Old Grahamstown Rd into Ferguson

via Mendi Rd into Ngesi str into Ntshekisa Rd into Njoli Road to Njoli Square, Kwazakhele.

1) AOECWDLB1498	8 2) WANDISILE TEMBANI 8302015	384086 3) 46 EXT.4, Joza Location, GRAHAMSTOWN, 6139
61		GRAHAMSTOWN TAXI ASSOCIATION
<ol><li>not available</li></ol>	New OL	5) 1 x 15 (Seating)
6)		Gazette Number: PE6 (21 Sep 2018)

7.1.) Proposed List of Routes

- 7.1.1.) Minibus taxi-type service
- 7.1.1.1. Grahamstown (Origin), Grahamstown (Destination) ecbrcwd086(31006E31006E00045447)1. From Queen Str taxi rank into Chapel Str into Beaufort Str and Raglan Rd into Albert Rd into "A" Street into Kenya into "B" Street into "D" Street then into Newtown Extension into Raglan Rd and return via the same route.

2. From Queen Str taxi rank into Chapel Str into Beaufort Str and Raglan Rd into Albert Rd into Mandela Rd - Tantyi, turn into Ncame Str, Joza into Sani Str, Extension 5, 6, 7 and 8, then turn into Vellem Str into Nompondo and return via the same route.

3. From Queen Str taxi rank into Chapel Str into Beaufort Str and Raglan Rd into Albert Rd into "B" Street into "D" Street then into Newtown Extension into Raglan Rd and return via the same route.

- 7.1.1.2. Grahamstown (Origin), Motherwell (Nelson Mandela Rural) (Destination) ecbrcwd087(31006E3200JS10045448)From taxi rank, Link str, Grahamstown into Beaufort str onto N2 freeway via Colchester to Ngxungxu taxi rank, Ngonyama str, Motherwell, Port Elizabeth (pick up & drop off) and return via the same route.
- 7.1.1.3. Grahamstown (Origin), Khayelitsha (Khayelitsha) (Destination) ecbrcwd088(31006E4200P910045449)From taxi rank, Link str, Grahamstown into Beaufort str onto N2 freeway via Colchester via Port Elizabeth via Hankey via Humansdorp via N2 Freeway via Kwanothula taxi rank, Plettenberg Bay (pick up & drop off) via taxi rank into Nielson Str, Knysna (pick up & drop off) via Thembalethu taxi rank, George (pick up & drop off) via Kwanonqaba taxi rank, Mossel Bay (pick up & drop off) proceed to Khayelitsha taxi rank, Cape Town (pick up & drop off) and return via the same route.
- 7.1.1.4. Grahamstown (Origin), King Williams Town Taxi Rank (Destination) ecbrcwd089(31006E30012U10045450)From taxi rank, Link str, Grahamstown via Beaufort str via Raglan rd onto N2 freeway via Peddie to King taxi rank, Tyler str, King William's Town (pick up & drop off) and return via the same route.
- 7.1.1.5. Grahamstown (Origin), Johannesburg Taxi Rank (Destination) ecbrcwd096(31006E1000Z310045458)From taxi rank, Link str, Grahamstown via Beaufort str via Raglan rd onto N2 freeway via Fort Beaufort via Seymore via Whittlesea, Queenstown via Jamestown via Aliwal North via Rouxville, via Bloemfontein proceed to Park Station taxi rank, Johannesburg (pick up & drop off) and return via the same route.
- 7.1.1.6. Grahamstown (Origin), Grahamstown (Grahamstown) (Destination) ecbrcwd0985(31006E32008300201545)From Queen Street Taxi Rank, join High Street, Elliff Street, via Hoegenoeg, Extension 10 and return on the same route.
- 7.1.1.7. Grahamstown (Origin), Grahamstown (Grahamstown) (Destination) ecbrcwd0986(31006E32008300201546)From Queens Street, join Beaufort Street, Raglan Road via Vukani Location, Kenya, "B" Street, "D" Street, Newtown Extension

join Raglan Road and return on the same route.

- 7.1.1.8. Grahamstown (Origin), Alicedale (Destination) ecbrcwd0989(31006E31000C00205274)From Link Street Taxi Rank, Grahamstown join Beaufort Street, join N2 to Nonzwakazi Taxi, Alicedale (drop off and pick up) and return via the same route.
- 7.1.1.9. Grahamstown (Origin), Grahamstown (Destination) ecbrcwd09890(31006E31006E00205287)From Link Street Taxi Rank, Grahamstown, join Beaufort Street and turn to Cradock Road to Riebeeck East Taxi Rank (drop off and pick up) and return via the same route.

1) AOECWDLB14 73	98 2) JOSHUA CHETTY 9403025504082	3) 40 Crammer str	eet, Malabar, PORT ELIZABETH, 6020
<ul><li>4) not available</li><li>6)</li></ul>	New OL	5) 1 x 4 (Seating) Gazette Number:	PE6 (21 Sep 2018)
7.1.) Proposed Lis 7.1.1.) Metered ta			
ELIZABE ECBRCW METROP	peration - FROM POINTS SITUATED WITHI TH TO POINTS SITUATED WITHIN THE PR /DMCAB002(ECECBRCWDMCAB0128722)F /OLITAN AREA OF PORT ELIZABETH TO PO ID RETURN.	OVINCE OF THE EA	STERN CAPE AND RETURN ATED WITHIN THE NELSON MANDELA
<ol> <li>AOECWDLB14 24</li> <li>not available</li> <li>o</li> </ol>	99 2) ABDUL KABEER JAGGERS 8505225177088 New OL		TREET, SALSONVILLE, CLEARY LIZABETH, 6059 PE6 (21 Sep 2018)
<ul><li>7.1.) Proposed Lis</li><li>7.1.1.) Charter se</li></ul>			0 ( 000 _0.0)
7.1.1.1. Nelson M ECBRCW	landela Metropolitan area (Origin), Nelson Ma /DCHART001(3100P03100P000128167)FRC ?OLITAN AREA OF PORT ELIZABETH TO P(	OM POINTS SITUATE	ED WITHIN THE NELSON MANDELA
 1) AOECWDLB14 25	99 2) ME Zomba 6205035681088	Elizabeth, 6211	STREET, NU7 MOTHERWELL, Port PORT ELIZABETH UNCEDO ASSOCIATION
4) LECWDLB1102 6)	270 Additional Authority	5) 1 x 15 (Seating)	
7.1.) Proposed Lis 7.1.1.) Minibus ta			
Kwazakh Drostdy S		do Str into Uitenhage	L900045876)From Njoli Square taxi rank, e Rd via Despatch then join Algoa Rd turn into gxaki Ralo Str then Koyana Str into Njoli Rd to
Motherwe	abeth (Origin), Port Elizabeth (Destination) - ea ell turn into Ngonyama Rd, then into Maku Rd ng Str into Govan Mbeki Ave, turn into Cawoo	into Addo Rd into NL	J2, turn left to city off ramp M4 to Sidon Str
ecbrcwd4 Rd onto t	ell (Nelson Mandela Rural) (Origin), Korsten (f 440(3200JS3200CY00045895)From Ngonyan he N2 join Uitenhage Rd turn left then turn rig ell Str to Berg Str taxi rank, Korsten and return	na taxi rank, Motherw ht into Cadle Str into	ell into Ngonyama Rd into Maku Rd into Addo
Njoli taxi taxi rank	are (Nelson Mandela Rural) (Origin), Queenst rank, Kwazakhele down Daku Rd then onto th (drop off & pick up) turn back onto the N2, and & pick up) via Seymore taxi rank (drop off & p	ne M17 into Addo Rd d join the R67, onto th	onto the N2 via Grahamstown, Raglan Str ne R63 via Fort Beaufort, Camble Str taxi rank

Victoria Rd city taxi rank, Queenstown (drop off & pick up) and return via the same route.

7.1.1.5. Njoli Square (Nelson Mandela Rural) (Origin), Khayelitsha (Khayelitsha) (Destination) -

- ecbrcwd443(3209UO4200P910045899)From Njoli taxi rank, Kwazakhele alond Daku Rd, into Struandale Rd, into Ntshekisa Rd, into Uitenhage Rd onto the N2, via Humansdorp, via Plettenberg Bay, Skosana taxi rank, (drop off & pick up) via Knysna, Nelson Str taxi rank (drop off & pick up) via George, Cradock Str taxi rank (drop off & pick up) via Mosselbay, Bill Jeffrey Dr taxi rank (drop off & pick up) via Riversdale, via Riviersonderend, via Swellendam, via Caledon, via Grabouw via Somerset West proceed to the Khayelitsha taxi rank, Cape Town (drop off & pick up) and return via the same route.
- 7.1.1.6. Port Elizabeth (Origin), Port Elizabeth (Destination) ecbrcwd435(3100NP3100NP00045884)From Ngonyama taxi rank, Motherwell into Ngonyama Rd into Maku Rd into Addo Rd onto the N2 turn left to Kempston Rd off ramp up CJ Langenhoven Rd turn left to Greenacres Shopping Complex taxi rank and return via the same Route
- 7.1.1.7. Port Elizabeth (Origin), Port Elizabeth (Destination) ecbrcwd434(3100NP3100NP00045883)From Ngonyama taxi rank, Motherwell into Ngonyama Rd into Maku Rd into Addo Rd onto the N2 turn left to city off ramp M4 turn left to Humewood then into University Rd proceed to UPE Entrance, Summerstrand (drop off only) and return via the same route.
- 7.1.1.8. Njoli Square (Nelson Mandela Rural) (Origin), East London (Destination) ecbrcwd445(3209UO31004U10045902)From Njoli taxi rank, Kwazakhele down Daku Rd then onto the M17 into Addo Rd onto the N2 via Ncanaha onto the R72 via Alexandria taxi rank (drop off & pick up) via Kenton-on-sea taxi rank (drop off & pick up) via Port Alfred taxi rank (drop off & pick up) proceed to North Str taxi rank, East London (drop off & pick up) and return via the same route.
- 7.1.1.9. Njoli Square (Nelson Mandela Rural) (Origin), Umtata (Destination) ecbrcwd448(3209UO3100L110045905)From Njoli taxi rank, Kwazakhele down Daku Rd then onto the M17 into Addo Rd onto the N2 via Grahamstown, Raglan Str taxi rank (drop off & pick up) via Peddie taxi rank (drop off & pick up) via King William's Town, Market Square taxi rank (drop off & pick up) via Komga via Butterworth, Grubb Str taxi rank (drop off & pick up) then via Idutywa to Eagle Str taxi rank, Umtata (drop off & pick up) and return via the same route.
- 7.2.) Current List of Routes
- 7.2.1.) Minibus taxi-type service
- 7.2.1.1. Motherwell (Nelson Mandela Rural) (Origin), Korsten (Nelson Mandela Rural) (Destination) ecbrcwd440(3200JS3200CY00045895)From Ngonyama taxi rank, Motherwell into Ngonyama Rd into Maku Rd into Addo Rd onto the N2 join Uitenhage Rd turn left then turn right into Cadle Str into Sutton Rd into Lindsay Rd into Standford Rd into Cottrell Str to Berg Str taxi rank, Korsten and return via the same route.
- 7.2.1.2. Njoli Square (Nelson Mandela Rural) (Origin), Queenstown (Destination) ecbrcwd442(3209UO3100HT10045898)From Njoli taxi rank, Kwazakhele down Daku Rd then onto the M17 into Addo Rd onto the N2 via Grahamstown, Raglan Str taxi rank (drop off & pick up) turn back onto the N2, and join the R67, onto the R63 via Fort Beaufort, Camble Str taxi rank (drop off & pick up) via Seymore taxi rank (drop off & pick up) via Whittlesea taxi rank (drop off & pick up) proceed to the Victoria Rd city taxi rank, Queenstown (drop off & pick up) and return via the same route.
- 7.2.1.3. Njoli Square (Nelson Mandela Rural) (Origin), Khayelitsha (Khayelitsha) (Destination) ecbrcwd443(3209UO4200P910045899)From Njoli taxi rank, Kwazakhele alond Daku Rd, into Struandale Rd, into Ntshekisa Rd, into Uitenhage Rd onto the N2, via Humansdorp, via Plettenberg Bay, Skosana taxi rank, (drop off & pick up) via Knysna, Nelson Str taxi rank (drop off & pick up) via George, Cradock Str taxi rank (drop off & pick up) via Mosselbay, Bill Jeffrey Dr taxi rank (drop off & pick up) via Riversdale, via Riviersonderend, via Swellendam, via Caledon, via Grabouw via Somerset West proceed to the Khayelitsha taxi rank, Cape Town (drop off & pick up) and return via the same route.
- 7.2.1.4. Port Elizabeth (Origin), Port Elizabeth (Destination) ecbrcwd435(3100NP3100NP00045884)From Ngonyama taxi rank, Motherwell into Ngonyama Rd into Maku Rd into Addo Rd onto the N2 turn left to Kempston Rd off ramp up CJ Langenhoven Rd turn left to Greenacres Shopping Complex taxi rank and return via the same Route
- 7.2.1.5. Port Elizabeth (Origin), Uitenhage (Destination) ecbrcwd429(3100NP3100L900045876)From Njoli Square taxi rank, Kwazakhele up Daku Rd, into Struandale Rd into Spondo Str into Uitenhage Rd via Despatch then join Algoa Rd turn into Drostdy Str into Constitution Rd taxi rank, Uitenhage and return via Kwamagxaki Ralo Str then Koyana Str into Njoli Rd to Njoli Square taxi rank.
- 7.2.1.6. Port Elizabeth (Origin), Port Elizabeth (Destination) ecbrcwd434(3100NP3100NP00045883)From Ngonyama taxi rank, Motherwell into Ngonyama Rd into Maku Rd into Addo Rd onto the N2 turn left to city off ramp M4 turn left to Humewood then into University Rd proceed to UPE Entrance, Summerstrand (drop off only) and return via the same route.
- 7.2.1.7. Port Elizabeth (Origin), Port Elizabeth (Destination) ecbrcwd428(3100NP3100NP00045875)From NU2 taxi rank, Motherwell turn into Ngonyama Rd, then into Maku Rd into Addo Rd into NU2, turn left to city off ramp M4 to Sidon Str into Darling Str into Govan Mbeki Ave, turn into Cawood Str, North End and return via the same route.

5) 1 x 4 (Seating)

Gazette Number: PE6 (21 Sep 2018)

- 1) AOECWDLB1499 2) MALIBONGWE TWANI 84052253910883) 1 Owen Street, Mount Croix, PORT ELIZABETH, 6001 29
- 4) not available New OL

6)

7.1.) Proposed List of Routes

7.1.1.) Metered taxi

7.1.1.1. Area of Operation - FROM POINTS SITUATED WITHIN THE NELSON MANDELA METROPOLITAN AREA OF PORT ELIZABETH TO POINTS SITUATED WITHIN THE PROVINCE OF THE EASTERN CAPE AND RETURN. -ECBRCWDMCAB002(ECECBRCWDMCAB0128722)FROM POINTS SITUATED WITHIN THE NELSON MANDELA METROPOLITAN AREA OF PORT ELIZABETH TO POINTS SITUATED WITHIN THE PROVINCE OF THE EASTERN CAPE AND RETURN.

1) AOECWDLB1499 2) SH Titi 5210015362080 40	3) 45 Cwili Str, NU5 Motherwell, Port Elizabeth, 6210 PORT ELIZABETH UNCEDO SERVICE TAXI ASSOCIATION
4) not available New OL	5) 1 x 14 (Seating)
6)	Gazette Number: PE6 (21 Sep 2018)

7.1.) Proposed List of Routes

- 7.1.1.) Minibus taxi-type service
- 7.1.1.1. Port Elizabeth (Origin), Port Elizabeth (Destination) ecbrcwd435(3100NP3100NP00045884)From Ngonyama taxi rank, Motherwell into Ngonyama Rd into Maku Rd into Addo Rd onto the N2 turn left to Kempston Rd off ramp up CJ Langenhoven Rd turn left to Greenacres Shopping Complex taxi rank and return via the same Route
- 7.1.1.2. Port Elizabeth (Origin), Port Elizabeth (Destination) ecbrcwd434(3100NP3100NP00045883)From Ngonyama taxi rank, Motherwell into Ngonyama Rd into Maku Rd into Addo Rd onto the N2 turn left to city off ramp M4 turn left to Humewood then into University Rd proceed to UPE Entrance, Summerstrand (drop off only) and return via the same route.
- 7.1.1.3. Njoli Square (Nelson Mandela Rural) (Origin), Khayelitsha (Khayelitsha) (Destination) ecbrcwd443(3209UO4200P910045899)From Njoli taxi rank, Kwazakhele alond Daku Rd, into Struandale Rd, into Ntshekisa Rd, into Uitenhage Rd onto the N2, via Humansdorp, via Plettenberg Bay, Skosana taxi rank, (drop off & pick up) via Knysna, Nelson Str taxi rank (drop off & pick up) via George, Cradock Str taxi rank (drop off & pick up) via Mosselbay, Bill Jeffrey Dr taxi rank (drop off & pick up) via Riversdale, via Riviersonderend, via Swellendam, via Caledon, via Grabouw via Somerset West proceed to the Khayelitsha taxi rank, Cape Town (drop off & pick up) and return via the same route.
- 7.1.1.4. Njoli Square (Nelson Mandela Rural) (Origin), Johannesburg Other (Johannesburg South) (Destination) ecbrcwd444(3209UO12059J10045901)From Njoli taxi rank, Kwazakhele down Daku Rd then onto the M17 into Addo Rd onto the N2 Freeway, then onto the R67 via Whittlesea taxi rank (drop off & pick up) via Queenstown, turn onto the N6 via Aliwal North, via Rouxville, via Smithfield, via Reddersburg, via Bloemfontein, via Kroonstad, via Ventersburg then proceed to the Park Station taxi rank, Johannesburg (drop off & pick up) and return via Colesburg, onto the N9, via Noupoort, via Middelburg, via Cradock then onto the N10 via Cookhouse, via Paterson, onto the N2, into Addo Rd, onto M17 then into Daku Rd to Njoli taxi rank, Kwazakhele, Port Elizabeth.
- 7.1.1.5. Njoli Square (Nelson Mandela Rural) (Origin), East London (Destination) ecbrcwd445(3209UO31004U10045902)From Njoli taxi rank, Kwazakhele down Daku Rd then onto the M17 into Addo Rd onto the N2 via Ncanaha onto the R72 via Alexandria taxi rank (drop off & pick up) via Kenton-on-sea taxi rank (drop off & pick up) via Port Alfred taxi rank (drop off & pick up) proceed to North Str taxi rank, East London (drop off & pick up) and return via the same route.
- 7.1.1.6. Port Elizabeth (Origin), Port Elizabeth (Destination) ecbrcwd428(3100NP3100NP00045875)From NU2 taxi rank, Motherwell turn into Ngonyama Rd, then into Maku Rd into Addo Rd into NU2, turn left to city off ramp M4 to Sidon Str into Darling Str into Govan Mbeki Ave, turn into Cawood Str, North End and return via the same route.
- 7.1.1.7. Port Elizabeth (Origin), Uitenhage (Destination) ecbrcwd429(3100NP3100L900045876)From Njoli Square taxi rank, Kwazakhele up Daku Rd, into Struandale Rd into Spondo Str into Uitenhage Rd via Despatch then join Algoa Rd turn into Drostdy Str into Constitution Rd taxi rank, Uitenhage and return via Kwamagxaki Ralo Str then Koyana Str into Njoli Rd to Njoli Square taxi rank.
- 7.1.1.8. Port Elizabeth (Origin), Port Elizabeth (Destination) ecbrcwd433(3100NP3100NP00045881)From Ngonyama taxi rank, Motherwell into Ngonyama Rd into Maku Rd into Addo Rd onto the N2 turn left to Kempston Rd off ramp up CJ Langenhoven Rd into Cape Rd into William Moffett Rd into Buffelsfontein Rd proceed till end of the Road at the Chinese Shop (Mount Pleasant) and return via the same route.

7.1.1.9. Njoli Square (Nelson Mandela Rural) (Origin), Umtata (Destination) - ecbrcwd448(3209UO3100L110045905)From Njoli taxi rank, Kwazakhele down Daku Rd then onto the M17 into Addo Rd onto the N2 via Grahamstown, Raglan Str taxi rank (drop off & pick up) via Peddie taxi rank (drop off & pick up) via King William's Town, Market Square taxi rank (drop off & pick up) via Komga via Butterworth, Grubb Str taxi rank (drop off & pick up) then via Idutywa to Eagle Str taxi rank, Umtata (drop off & pick up) and return via the same route.

1) AC 47		2) SHUAIB ABADER 8201195236084	3) 19 AMELIA STE ELIZABETH, 60	REET, GELVAN PARK, PORT 020
4) no	t available	New OL	5) 1 x 4 (Seating)	
6)			Gazette Number:	PE6 (21 Sep 2018)
,	Proposed List o ) Metered taxi			
7.1.1.	ELIZABETH ECBRCWD	eration - FROM POINTS SITUATED WITHIN H TO POINTS SITUATED WITHIN THE PRO MCAB002(ECECBRCWDMCAB0128722)F LITAN AREA OF PORT ELIZABETH TO PO RETURN.	OVINCE OF THE EA	STERN CAPE AND RETURN ATED WITHIN THE NELSON MANDELA

1) AOECWDLB1499 2) A Majola 7004105799089 51	3) 42 Chudleigh Street, Algoa Park, Port Elizabeth, 6001 PORT ELIZABETH UNCEDO SERVICE TAXI ASSOCIATION
<ol> <li>4) LECWDLB110957 Additional Authority</li> <li>6)</li> </ol>	5) 1 x 15 (Seating) Gazette Number: PE6 (21 Sep 2018)
0)	Gazelle Number. PE0 (21 Sep 2016)

7.1.) Proposed List of Routes

7.1.1.) Minibus taxi-type service

- 7.1.1.1. Port Elizabeth (Origin), Port Elizabeth (Destination) ecbrcwd433(3100NP3100NP00045881)From Ngonyama taxi rank, Motherwell into Ngonyama Rd into Maku Rd into Addo Rd onto the N2 turn left to Kempston Rd off ramp up CJ Langenhoven Rd into Cape Rd into William Moffett Rd into Buffelsfontein Rd proceed till end of the Road at the Chinese Shop (Mount Pleasant) and return via the same route.
- 7.1.1.2. Port Elizabeth (Origin), Uitenhage (Destination) ecbrcwd429(3100NP3100L900045876)From Njoli Square taxi rank, Kwazakhele up Daku Rd, into Struandale Rd into Spondo Str into Uitenhage Rd via Despatch then join Algoa Rd turn into Drostdy Str into Constitution Rd taxi rank, Uitenhage and return via Kwamagxaki Ralo Str then Koyana Str into Njoli Rd to Njoli Square taxi rank.
- 7.1.1.3. Port Elizabeth (Origin), Port Elizabeth (Destination) ecbrcwd428(3100NP3100NP00045875)From NU2 taxi rank, Motherwell turn into Ngonyama Rd, then into Maku Rd into Addo Rd into NU2, turn left to city off ramp M4 to Sidon Str into Darling Str into Govan Mbeki Ave, turn into Cawood Str, North End and return via the same route.
- 7.1.1.4. Njoli Square (Nelson Mandela Rural) (Origin), Johannesburg Other (Johannesburg South) (Destination) ecbrcwd444(3209UO12059J10045901)From Njoli taxi rank, Kwazakhele down Daku Rd then onto the M17 into Addo Rd onto the N2 Freeway, then onto the R67 via Whittlesea taxi rank (drop off & pick up) via Queenstown, turn onto the N6 via Aliwal North, via Rouxville, via Smithfield, via Reddersburg, via Bloemfontein, via Kroonstad, via Ventersburg then proceed to the Park Station taxi rank, Johannesburg (drop off & pick up) and return via Colesburg, onto the N9, via Noupoort, via Middelburg, via Cradock then onto the N10 via Cookhouse, via Paterson, onto the N2, into Addo Rd, onto M17 then into Daku Rd to Njoli taxi rank, Kwazakhele, Port Elizabeth.
- 7.1.1.5. Njoli Square (Nelson Mandela Rural) (Origin), East London (Destination) ecbrcwd445(3209UO31004U10045902)From Njoli taxi rank, Kwazakhele down Daku Rd then onto the M17 into Addo Rd onto the N2 via Ncanaha onto the R72 via Alexandria taxi rank (drop off & pick up) via Kenton-on-sea taxi rank (drop off & pick up) via Port Alfred taxi rank (drop off & pick up) proceed to North Str taxi rank, East London (drop off & pick up) and return via the same route.
- 7.1.1.6. Njoli Square (Nelson Mandela Rural) (Origin), Khayelitsha (Khayelitsha) (Destination) ecbrcwd443(3209UO4200P910045899)From Njoli taxi rank, Kwazakhele alond Daku Rd, into Struandale Rd, into Ntshekisa Rd, into Uitenhage Rd onto the N2, via Humansdorp, via Plettenberg Bay, Skosana taxi rank, (drop off & pick up) via Knysna, Nelson Str taxi rank (drop off & pick up) via George, Cradock Str taxi rank (drop off & pick up) via Mosselbay, Bill Jeffrey Dr taxi rank (drop off & pick up) via Riversdale, via Riviersonderend, via Swellendam, via Caledon, via Grabouw via Somerset West proceed to the Khayelitsha taxi rank, Cape Town (drop off & pick up) and return via the same route.
- 7.1.1.7. Port Elizabeth (Origin), Port Elizabeth (Destination) ecbrcwd434(3100NP3100NP00045883)From Ngonyama taxi rank, Motherwell into Ngonyama Rd into Maku Rd into Addo Rd onto the N2 turn left to city off ramp M4 turn left to Humewood

then into University Rd proceed to UPE Entrance, Summerstrand (drop off only) and return via the same route.

- 7.1.1.8. Port Elizabeth (Origin), Port Elizabeth (Destination) ecbrcwd435(3100NP3100NP00045884)From Ngonyama taxi rank, Motherwell into Ngonyama Rd into Maku Rd into Addo Rd onto the N2 turn left to Kempston Rd off ramp up CJ Langenhoven Rd turn left to Greenacres Shopping Complex taxi rank and return via the same Route
- 7.1.1.9. Njoli Square (Nelson Mandela Rural) (Origin), Umtata (Destination) ecbrcwd448(3209UO3100L110045905)From Njoli taxi rank, Kwazakhele down Daku Rd then onto the M17 into Addo Rd onto the N2 via Grahamstown, Raglan Str taxi rank (drop off & pick up) via Peddie taxi rank (drop off & pick up) via King William's Town, Market Square taxi rank (drop off & pick up) via Komga via Butterworth, Grubb Str taxi rank (drop off & pick up) then via Idutywa to Eagle Str taxi rank, Umtata (drop off & pick up) and return via the same route.
- 7.2.) Current List of Routes
- 7.2.1.) Minibus taxi-type service
- 7.2.1.1. Port Elizabeth (Origin), Port Elizabeth (Destination) ecbrcwd434(3100NP3100NP00045883)From Ngonyama taxi rank, Motherwell into Ngonyama Rd into Maku Rd into Addo Rd onto the N2 turn left to city off ramp M4 turn left to Humewood then into University Rd proceed to UPE Entrance, Summerstrand (drop off only) and return via the same route.
- 7.2.1.2. Port Elizabeth (Origin), Port Elizabeth (Destination) ecbrcwd433(3100NP3100NP00045881)From Ngonyama taxi rank, Motherwell into Ngonyama Rd into Maku Rd into Addo Rd onto the N2 turn left to Kempston Rd off ramp up CJ Langenhoven Rd into Cape Rd into William Moffett Rd into Buffelsfontein Rd proceed till end of the Road at the Chinese Shop (Mount Pleasant) and return via the same route.
- 7.2.1.3. Port Elizabeth (Origin), Port Elizabeth (Destination) ecbrcwd435(3100NP3100NP00045884)From Ngonyama taxi rank, Motherwell into Ngonyama Rd into Maku Rd into Addo Rd onto the N2 turn left to Kempston Rd off ramp up CJ Langenhoven Rd turn left to Greenacres Shopping Complex taxi rank and return via the same Route
- 7.2.1.4. Njoli Square (Nelson Mandela Rural) (Origin), Khayelitsha (Khayelitsha) (Destination) ecbrcwd443(3209UO4200P910045899)From Njoli taxi rank, Kwazakhele alond Daku Rd, into Struandale Rd, into Ntshekisa Rd, into Uitenhage Rd onto the N2, via Humansdorp, via Plettenberg Bay, Skosana taxi rank, (drop off & pick up) via Knysna, Nelson Str taxi rank (drop off & pick up) via George, Cradock Str taxi rank (drop off & pick up) via Mosselbay, Bill Jeffrey Dr taxi rank (drop off & pick up) via Riversdale, via Riviersonderend, via Swellendam, via Caledon, via Grabouw via Somerset West proceed to the Khayelitsha taxi rank, Cape Town (drop off & pick up) and return via the same route.
- 7.2.1.5. Njoli Square (Nelson Mandela Rural) (Origin), Johannesburg Other (Johannesburg South) (Destination) ecbrcwd444(3209UO12059J10045901)From Njoli taxi rank, Kwazakhele down Daku Rd then onto the M17 into Addo Rd onto the N2 Freeway, then onto the R67 via Whittlesea taxi rank (drop off & pick up) via Queenstown, turn onto the N6 via Aliwal North, via Rouxville, via Smithfield, via Reddersburg, via Bloemfontein, via Kroonstad, via Ventersburg then proceed to the Park Station taxi rank, Johannesburg (drop off & pick up) and return via Colesburg, onto the N9, via Noupoort, via Middelburg, via Cradock then onto the N10 via Cookhouse, via Paterson, onto the N2, into Addo Rd, onto M17 then into Daku Rd to Njoli taxi rank, Kwazakhele, Port Elizabeth.
- 7.2.1.6. Port Elizabeth (Origin), Port Elizabeth (Destination) ecbrcwd428(3100NP3100NP00045875)From NU2 taxi rank, Motherwell turn into Ngonyama Rd, then into Maku Rd into Addo Rd into NU2, turn left to city off ramp M4 to Sidon Str into Darling Str into Govan Mbeki Ave, turn into Cawood Str, North End and return via the same route.
- 7.2.1.7. Port Elizabeth (Origin), Uitenhage (Destination) ecbrcwd429(3100NP3100L900045876)From Njoli Square taxi rank, Kwazakhele up Daku Rd, into Struandale Rd into Spondo Str into Uitenhage Rd via Despatch then join Algoa Rd turn into Drostdy Str into Constitution Rd taxi rank, Uitenhage and return via Kwamagxaki Ralo Str then Koyana Str into Njoli Rd to Njoli Square taxi rank.

1) AOECWDLB1499 2) VUYISA DAYILE 8102275169080 53	3) 13 ASRAYI STREET, KWADWESI, PORT ELIZABETH, 6201 PORT ELIZABETH AND DISTRICTS TAXI ASSOCIATION
4) not available New OL	5) 1 x 15 (Seating)
6) PORT ELIZABETH AND DISTRICTS TAXI ASSOCIATION 801 CORNER HOUSE, MAIN STREET, PORT ELIZABETH,	Gazette Number: PE6 (21 Sep 2018)
6001	

7.1.) Proposed List of Routes

7.1.1.) Minibus taxi-type service

7.1.1.1. Soweto-on-Sea (Nelson Mandela Rural) (Origin), DURBAN (Korsten) (Destination) ecbrcwd026(3200D9332AQQ00045304)From Soweto taxi rank, Johnson Rd, Zwide along Johnson Road into Koyana Str into Spondo Str into Uitenhage Rd into Chase Str into Keeton Str into Lindsay Rd into Standford Rd into Durban Rd taxi rank, Korsten and return via the same route.

- 7.1.1.2. KwaNoxolo (Nelson Mandela Rural) (Origin), Griffin Street Taxi Rank (Port Elizabeth) (Destination) ecbrcwd032(320079320AG900045309)From KwaNoxolo Township taxi rank into old Uitenhage Rd through Kleinskool, Main Rd, Missionvale into Uitenhage Rd into Commercial Rd, into Govan Mbeki Ave into Griffen Str taxi rank and return via Holland str onto Settlers Freeway into Commercial Rd into Uitenhage Rd, Main Rd, Missionvale, Kleinskool to KwaNoxolo taxi rank.
- 7.1.1.3. Zwide (Nelson Mandela Rural) (Origin), DURBAN (Korsten) (Destination) ecbrcwd034(3200D8332AQQ00045311)From Lamani taxi rank, Koyana str, Zwide along Koyana Str into Spondo Str into Uitenhage Rd into Chase Str into Keeton Str into Lindsay Rd into Standford Rd into Durban Rd taxi rank, Korsten and return via the same route.
- 7.1.1.4. GOVAN MBEKI (PE-Central) (Origin), UPE (Urban) (Nelson Mandela Rural) (Destination) ecbrcwd042(332AG83209UN00045342)From Griffen str taxi rank, Holland Str into Govan Mbeki Ave onto Settlers freeway into Humewood Dr into 2nd Ave into College Campus, into 3rd Ave into Erasmus dr into Admirelity Dr into University Drive and turn at UPE Entrance and return via the same route.
- 7.1.1.5. MKWENKWE (KwaDwesi) (Origin), Griffin Street Taxi Rank (Port Elizabeth) (Destination) ecbrcwd046(332EVB320AG900045349)From Mkwenkwe str taxi rank, Kwadwesi along Mkwenkwe str cross Uitenhage rd into Ralo str into Bethelsdorp rd into Uitenhage rd into Commercial rd into Govan Mbeki Ave into Griffen str taxi rank and return via the same route.
- 7.1.1.6. NJOLI (Kwazakhele) (Origin), Durban Metro (Destination) ecbrcwd056(332GEE21004R10045359)From Singlemen's Quarters taxi rank, Njoli Rd, Kwazakhele into Ntshekisa Str into Ferguson Rd into old Grahamstown rd onto N2 via Nanaga via Grahamstown via Peddie via King William's Town via Komga via Butterworth (drop off) via Idutywa (drop off), via Umtata Main rank, York rd (drop off & pick up) via Qumbu (drop off) via Mount Frere via Mount Ayliff via Kokstad via Hardin via Port Shepstone via Empangeni to Beria Str taxi rank, Durban (pick up & drop off) and return via the same route.
- 7.1.1.7. NJOLI (Kwazakhele) (Origin), Engcobo (Destination) ecbrcwd058(332GEE31005D10045362)From Singlemen's Quarters taxi rank, Njoli rd, Kwazakhele into Ntshekisa Str into Ferguson Rd into old Grahamstown Rdn into Baxter Rd into Burman Rd onto N2 via Nanaga via Grahamstown, via Fort Beaufort via Seymour via Whittlesea via Queenstown via Cofimvaba to Engcobo High str taxi rank (pick up & drop off) and return via the same route.
- 7.1.1.8. NGONYAMA (Motherwell) (Origin), Uitenhage (Destination) ecbrcwd059(332KSP3100L900045363)From Ngxungxu taxi rank, NU1, Ngonyama str, Motherwell along Ngoyama str into Maku rd into Addo rd onto M20 onto M6 Despatch rd into Durban rd taxi rank, Uitenhage (pick up & drop off) and return via the same route.
- 7.1.1.9. Griffin Street Taxi Rank (Port Elizabeth) (Origin), Humansdorp (Destination) ecbrcwd062(320AG931008810045366)From Griffin Str taxi rank Holland Str into Govan Mbeki Ave onto Settlers Freeway, onto N2 via R330 to Hankey Main Rd taxi rank (pick up & drop off) proceed R330 to Meerblock taxi rank, Jeffreys Bay (pick up & drop off) back onto R330 onto R102 to Humansdorp taxi rank (pick up & drop off) and return via R102 onto N2 to Griffen Str taxi rank, Port Elizabeth.

1) AOECWDLB1499	9 2) YAMKELA LUVO MF	UNEKO KOHLIWE3) 39 ADMIRALTY WAY, SUMMERSTRAND, PORT
71	9210205690080	ELIZABETH, 6001
<ol> <li>not available</li> </ol>	New OL	5) 1 x 4 (Seating)

6)

7.1.) Proposed List of Routes

7.1.1.) Metered taxi

- 7.1.1.1. Area of Operation FROM POINTS SITUATED WITHIN THE NELSON MANDELA METROPOLITAN AREA OF PORT ELIZABETH TO POINTS SITUATED WITHIN THE PROVINCE OF THE EASTERN CAPE AND RETURN. -ECBRCWDMCAB002(ECECBRCWDMCAB0128722)FROM POINTS SITUATED WITHIN THE NELSON MANDELA METROPOLITAN AREA OF PORT ELIZABETH TO POINTS SITUATED WITHIN THE PROVINCE OF THE EASTERN CAPE AND RETURN.
- 1) AOECWDLB1499 2) LW Kana 7409165849080 76

4) not available New OL

- 6) PORT ELIZABETH AND DISTRICTS TAXI ASSOCIATION 801 CORNER HOUSE, MAIN STREET, PORT ELIZABETH, 6001
- 3) 10 Dingiswayo Street, New Brighton, Port Elizabeth, 6200 PORT ELIZABETH AND DISTRICTS TAXI ASSOCIATION
  5) 1 x 15 (Seating)

Gazette Number: PE6 (21 Sep 2018)

Gazette Number: PE6 (21 Sep 2018)

- 7.1.) Proposed List of Routes
- 7.1.1.) Minibus taxi-type service
- 7.1.1.1. NJOLI (Kwazakhele) (Origin), Engcobo (Destination) ecbrcwd058(332GEE31005D10045362)From Singlemen's Quarters taxi rank, Njoli rd, Kwazakhele into Ntshekisa Str into Ferguson Rd into old Grahamstown Rdn into Baxter Rd into Burman Rd onto N2 via Nanaga via Grahamstown, via Fort Beaufort via Seymour via Whittlesea via Queenstown via Cofimvaba to Engcobo High str taxi rank (pick up & drop off) and return via the same route.
- 7.1.1.2. NJOLI (Kwazakhele) (Origin), Durban Metro (Destination) ecbrcwd056(332GEE21004R10045359)From Singlemen's Quarters taxi rank, Njoli Rd, Kwazakhele into Ntshekisa Str into Ferguson Rd into old Grahamstown rd onto N2 via Nanaga via Grahamstown via Peddie via King William's Town via Komga via Butterworth (drop off) via Idutywa (drop off), via Umtata Main rank, York rd (drop off & pick up) via Qumbu (drop off) via Mount Frere via Mount Ayliff via Kokstad via Hardin via Port Shepstone via Empangeni to Beria Str taxi rank, Durban (pick up & drop off) and return via the same route.
- 7.1.1.3. Griffin Street Taxi Rank (Port Elizabeth) (Origin), Mount Pleasant B(Urban) (Nelson Mandela Rural) (Destination) ecbrcwd044(320AG93209US00045347)From Griffen Str taxi rank, Holland Str into Govan Mbeki Ave onto Settlers freeway into Walmer Boulevard into 5th Ave into Villiers Rd into 6th Ave into Main Road (Walmer) into William Moffat Str into Harold Str (Charlo) into Walter Rd into Buffelsfontein Rd (Mount Pleasant) into Athlone Str into Cyrill Str taxi rank and return via High Str same route or Buffelsfontein, Walmer Boulevard, onto Settlers freeway, Strand Str to Griffen Str taxi rank.
- 7.1.1.4. GOVAN MBEKI (PE-Central) (Origin), UPE (Urban) (Nelson Mandela Rural) (Destination) ecbrcwd042(332AG83209UN00045342)From Griffen str taxi rank, Holland Str into Govan Mbeki Ave onto Settlers freeway into Humewood Dr into 2nd Ave into College Campus, into 3rd Ave into Erasmus dr into Admirelity Dr into University Drive and turn at UPE Entrance and return via the same route.
- 7.1.1.5. NU6 Motherwell (Nelson Mandela Rural) (Origin), Griffin Street Taxi Rank (Port Elizabeth) (Destination) ecbrcwd038(3209UR320AG900045315)From NU6 taxi rank, Weza Str, Motherwell into Nzunga Str onto M17 into old Grahamstown Rd through Swartkops, onto N2 freeway through to Griffen Str taxi rank and return via M17 into Nzunga Str into Weza Str into Nyara str into Kaulela Str into Tyityaba Str into Nkcembe Str to Xhama str taxi rank, N12, Motherwell.
- 7.1.1.6. KwaNoxolo (Nelson Mandela Rural) (Origin), Griffin Street Taxi Rank (Port Elizabeth) (Destination) ecbrcwd032(320079320AG900045309)From KwaNoxolo Township taxi rank into old Uitenhage Rd through Kleinskool, Main Rd, Missionvale into Uitenhage Rd into Commercial Rd, into Govan Mbeki Ave into Griffen Str taxi rank and return via Holland str onto Settlers Freeway into Commercial Rd into Uitenhage Rd, Main Rd, Missionvale, Kleinskool to KwaNoxolo taxi rank.
- 7.1.1.7. Seyisi Square (Nelson Mandela Rural) (Origin), DURBAN (Korsten) (Destination) ecbrcwd024(3209UP332AQQ00045301)From Seyisi Square taxi rank, Kwazakhele along Seyisi Str into Maqanda Str into Moduka Str into Ntshekisa Str into Chase Str into Keeton Str into Rd into Standford Rd into Durban Road taxi rank. Korsten and return via the same route.
- 7.1.1.8. Griffin Street Taxi Rank (Port Elizabeth) (Origin), Humansdorp (Destination) ecbrcwd062(320AG931008810045366)From Griffin Str taxi rank Holland Str into Govan Mbeki Ave onto Settlers Freeway, onto N2 via R330 to Hankey Main Rd taxi rank (pick up & drop off) proceed R330 to Meerblock taxi rank, Jeffreys Bay (pick up & drop off) back onto R330 onto R102 to Humansdorp taxi rank (pick up & drop off) and return via R102 onto N2 to Griffen Str taxi rank, Port Elizabeth.

1) AOECWDLB1499 78	9 2) EMANEUL LAKAY 5711195083081	3) 23 PATRYS S1	REET, Mountain view, Uitenhage, 6229
<ol> <li>4) not available</li> <li>6)</li> </ol>	New OL	5) 1 x 4 (Seating) Gazette Number:	PE6 (21 Sep 2018)
7.1.) Proposed List 7.1.1.) Metered tax			
7.1.1.1. Area of Op	eration - FROM POINTS SITUATED WITH	IN THE NELSON MA	NDELA METROPOLITAN AREA OF PORT

ELIZABETH TO POINTS SITUATED WITHIN THE PROVINCE OF THE EASTERN CAPE AND RETURN. -ECBRCWDMCAB002(ECECBRCWDMCAB0128722)FROM POINTS SITUATED WITHIN THE NELSON MANDELA METROPOLITAN AREA OF PORT ELIZABETH TO POINTS SITUATED WITHIN THE PROVINCE OF THE EASTERN CAPE AND RETURN.

1) AOECWDLB1499 2) Nasen Valliathum Govender 80 6711035533088 New OL

4) not available

3) 44 HANNAH ROAD, BLUEWATERBAY, PORT ELIZABETH, 6200 5) 1 x 4 (Seating)

*.* 6)

Gazette Number: PE6 (21 Sep 2018)

7.1.) Proposed List of Routes

7.1.1.) Metered taxi

7.1.1.1. Area of Operation - FROM POINTS SITUATED WITHIN THE NELSON MANDELA METROPOLITAN AREA OF PORT ELIZABETH TO POINTS SITUATED WITHIN THE PROVINCE OF THE EASTERN CAPE AND RETURN. -ECBRCWDMCAB002(ECECBRCWDMCAB0128722)FROM POINTS SITUATED WITHIN THE NELSON MANDELA METROPOLITAN AREA OF PORT ELIZABETH TO POINTS SITUATED WITHIN THE PROVINCE OF THE EASTERN CAPE AND RETURN.

1) AOECWDLB1499 82	2) SISANDA QOKOSE 8001255643082	3) 57 GONGO STREET, NU5 MOTHERWELL, PORT ELIZABETH, 6211	
4) not available	New OL	5) 1 x 21 (Seating)	
6)		Gazette Number: PE6 (21 Sep 2018)	

7.1.) Proposed List of Routes

7.1.1.) Charter service

- 7.1.1.1. Nelson Mandela Metropolitan area (Origin), Nelson Mandela Metropolitan area (Destination) -ECBRCWDCHART001(3100P03100P000128167)FROM POINTS SITUATED WITHIN THE NELSON MANDELA METROPOLITAN AREA OF PORT ELIZABETH TO POINTS SITUATED WITHIN THE REPUBLIC OF SOUTH AFRICA AND RETURN.
- AOECWDLB1499 2) Mabhelandile Mjekula 751225335089 85
   a) 11024 Mahambehlala Street, KwaZakhele, Port Elizabeth, 6001 PORT ELIZABETH AND DISTRICTS TAXI ASSOCIATION
   b) PORT ELIZABETH AND DISTRICTS TAXI ASSOCIATION
   c) PORT ELIZABETH AND DISTRICTS TAXI ASSOCIATION
- 6) PORT ELIZABETH AND DISTRICTS TAXI ASSOCIATION G 801 CORNER HOUSE, MAIN STREET, PORT ELIZABETH, 6001

7.1.1.) Minibus taxi-type service

7.1.1.1. Njoli Square (Nelson Mandela Rural) (Origin), Griffin Street Taxi Rank (Port Elizabeth) (Destination) ecbrcwd021(3209UO320AG900045298)From Njoli Square, Kwazakhele along Njoli Rd into Ntshekisa Str into Commercial Rd, Govan Mbeki Ave to Griffen Str Taxi Rank and return via Holland Str into Govan Mbeki Ave onto Settlers Freeway into Burman Road into Old Grahamstown Rd into Ferguson

- via Mendi Rd into Ngesi str into Ntshekisa Rd into Njoli Road to Njoli Square,Kwazakhele.
- 7.1.1.2. KwaNoxolo (Nelson Mandela Rural) (Origin), Griffin Street Taxi Rank (Port Elizabeth) (Destination) ecbrcwd032(320079320AG900045309)From KwaNoxolo Township taxi rank into old Uitenhage Rd through Kleinskool, Main Rd, Missionvale into Uitenhage Rd into Commercial Rd, into Govan Mbeki Ave into Griffen Str taxi rank and return via Holland str onto Settlers Freeway into Commercial Rd into Uitenhage Rd, Main Rd, Missionvale, Kleinskool to KwaNoxolo taxi rank.
- 7.1.1.3. GOVAN MBEKI (PE-Central) (Origin), UPE (Urban) (Nelson Mandela Rural) (Destination) ecbrcwd041(332AG83209UN00045341)From Griffen str taxi rank, Holland Str into Govan Mbeki Ave onto Settlers Freeway into Humewood Dr into Admirelity Dr into University Dr and turn at UPE Entrance and return via the same route.
- 7.1.1.4. NU6 Motherwell (Nelson Mandela Rural) (Origin), Griffin Street Taxi Rank (Port Elizabeth) (Destination) ecbrcwd038(3209UR320AG900045315)From NU6 taxi rank, Weza Str, Motherwell into Nzunga Str onto M17 into old Grahamstown Rd through Swartkops, onto N2 freeway through to Griffen Str taxi rank and return via M17 into Nzunga Str into Weza Str into Nyara str into Kaulela Str into Tyityaba Str into Nkcembe Str to Xhama str taxi rank, N12, Motherwell.
- 7.1.1.5. Griffin Street Taxi Rank (Port Elizabeth) (Origin), East London (Destination) ecbrcwd055(320AG931004U10045358)From Griffen Str taxi rank Holland Str into Govan Mbeki Avenue onto Settlers Freeway, N2 north via Colchester, via Grahamstown, via Beaufort Street taxi rank (drop off) via Peddie taxi rank (drop off) to Cathcart Str taxi rank, King William's Town (pick up & drop off) proceed onto N2 to Mdantsane, Qumza High Way taxi rank, East London (pick up & drop off) and return via the same route.
- 7.1.1.6. NJOLI (Kwazakhele) (Origin), Durban Metro (Destination) ecbrcwd056(332GEE21004R10045359)From Singlemen's Quarters taxi rank, Njoli Rd, Kwazakhele into Ntshekisa Str into Ferguson Rd into old Grahamstown rd onto N2 via Nanaga via Grahamstown via Peddie via King William's Town via Komga via Butterworth (drop off) via Idutywa (drop off),

<sup>7.1.)</sup> Proposed List of Routes

via Umtata Main rank, York rd (drop off & pick up) via Qumbu (drop off) via Mount Frere via Mount Ayliff via Kokstad via Hardin via Port Shepstone via Empangeni to Beria Str taxi rank, Durban (pick up & drop off) and return via the same route.

- 7.1.1.7. MKWENKWE (KwaDwesi) (Origin), Griffin Street Taxi Rank (Port Elizabeth) (Destination) ecbrcwd046(332EVB320AG900045349)From Mkwenkwe str taxi rank, Kwadwesi along Mkwenkwe str cross Uitenhage rd into Ralo str into Bethelsdorp rd into Uitenhage rd into Commercial rd into Govan Mbeki Ave into Griffen str taxi rank and return via the same route.
- 7.1.1.8. NJOLI (Kwazakhele) (Origin), Engcobo (Destination) ecbrcwd058(332GEE31005D10045362)From Singlemen's Quarters taxi rank, Njoli rd, Kwazakhele into Ntshekisa Str into Ferguson Rd into old Grahamstown Rdn into Baxter Rd into Burman Rd onto N2 via Nanaga via Grahamstown, via Fort Beaufort via Seymour via Whittlesea via Queenstown via Cofimvaba to Engcobo High str taxi rank (pick up & drop off) and return via the same route.
- 7.1.1.9. Griffin Street Taxi Rank (Port Elizabeth) (Origin), Humansdorp (Destination) ecbrcwd062(320AG931008810045366)From Griffin Str taxi rank Holland Str into Govan Mbeki Ave onto Settlers Freeway, onto N2 via R330 to Hankey Main Rd taxi rank (pick up & drop off) proceed R330 to Meerblock taxi rank, Jeffreys Bay (pick up & drop off) back onto R330 onto R102 to Humansdorp taxi rank (pick up & drop off) and return via R102 onto N2 to Griffen Str taxi rank, Port Elizabeth.

1) AOECWDLB1499	2) LUANDA HONEST KANA 7104115573	084 12 JAMES STR	EET, ZWIDE, PORT ELIZABETH, 6001
86		PORT ELIZABE	TH AND DISTRICTS TAXI
		ASSOCIATION	
<ol><li>not available</li></ol>	New OL	5) 1 x 15 (Seating)	
6) PORT ELIZABETH	H AND DISTRICTS TAXI ASSOCIATION	Gazette Number:	PE6 (21 Sep 2018)
801 CORNER HO	USE, MAIN STREET, PORT ELIZABETH,		
6001			

7.1.) Proposed List of Routes

7.1.1.) Minibus taxi-type service

- 7.1.1.1. Griffin Street Taxi Rank (Port Elizabeth) (Origin), Humansdorp (Destination) ecbrcwd062(320AG931008810045366)From Griffin Str taxi rank Holland Str into Govan Mbeki Ave onto Settlers Freeway, onto N2 via R330 to Hankey Main Rd taxi rank (pick up & drop off) proceed R330 to Meerblock taxi rank, Jeffreys Bay (pick up & drop off) back onto R330 onto R102 to Humansdorp taxi rank (pick up & drop off) and return via R102 onto N2 to Griffen Str taxi rank, Port Elizabeth.
- 7.1.1.2. NJOLI (Kwazakhele) (Origin), Engcobo (Destination) ecbrcwd058(332GEE31005D10045362)From Singlemen's Quarters taxi rank, Njoli rd, Kwazakhele into Ntshekisa Str into Ferguson Rd into old Grahamstown Rdn into Baxter Rd into Burman Rd onto N2 via Nanaga via Grahamstown, via Fort Beaufort via Seymour via Whittlesea via Queenstown via Cofimvaba to Engcobo High str taxi rank (pick up & drop off) and return via the same route.
- 7.1.1.3. NGONYAMA (Motherwell) (Origin), Uitenhage (Destination) ecbrcwd059(332KSP3100L900045363)From Ngxungxu taxi rank, NU1, Ngonyama str, Motherwell along Ngoyama str into Maku rd into Addo rd onto M20 onto M6 Despatch rd into Durban rd taxi rank, Uitenhage (pick up & drop off) and return via the same route.
- 7.1.1.4. MKWENKWE (KwaDwesi) (Origin), Griffin Street Taxi Rank (Port Elizabeth) (Destination) ecbrcwd046(332EVB320AG900045349)From Mkwenkwe str taxi rank, Kwadwesi along Mkwenkwe str cross Uitenhage rd into Ralo str into Bethelsdorp rd into Uitenhage rd into Commercial rd into Govan Mbeki Ave into Griffen str taxi rank and return via the same route.
- 7.1.1.5. NJOLI (Kwazakhele) (Origin), Durban Metro (Destination) ecbrcwd056(332GEE21004R10045359)From Singlemen's Quarters taxi rank, Njoli Rd, Kwazakhele into Ntshekisa Str into Ferguson Rd into old Grahamstown rd onto N2 via Nanaga via Grahamstown via Peddie via King William's Town via Komga via Butterworth (drop off) via Idutywa (drop off), via Umtata Main rank, York rd (drop off & pick up) via Qumbu (drop off) via Mount Frere via Mount Ayliff via Kokstad via Hardin via Port Shepstone via Empangeni to Beria Str taxi rank, Durban (pick up & drop off) and return via the same route.
- 7.1.1.6. GOVAN MBEKI (PE-Central) (Origin), UPE (Urban) (Nelson Mandela Rural) (Destination) ecbrcwd042(332AG83209UN00045342)From Griffen str taxi rank, Holland Str into Govan Mbeki Ave onto Settlers freeway into Humewood Dr into 2nd Ave into College Campus, into 3rd Ave into Erasmus dr into Admirelity Dr into University Drive and turn at UPE Entrance and return via the same route.
- 7.1.1.7. Zwide (Nelson Mandela Rural) (Origin), DURBAN (Korsten) (Destination) ecbrcwd034(3200D8332AQQ00045311)From Lamani taxi rank, Koyana str, Zwide along Koyana Str into Spondo Str into Uitenhage Rd into Chase Str into Keeton Str into Lindsay Rd into Standford Rd into Durban Rd taxi rank, Korsten and return via the same route.
- 7.1.1.8. KwaNoxolo (Nelson Mandela Rural) (Origin), Griffin Street Taxi Rank (Port Elizabeth) (Destination) -

ecbrcwd032(320079320AG900045309)From KwaNoxolo Township taxi rank into old Uitenhage Rd through Kleinskool, Main Rd, Missionvale into Uitenhage Rd into Commercial Rd, into Govan Mbeki Ave into Griffen Str taxi rank and return via Holland str onto Settlers Freeway into Commercial Rd into Uitenhage Rd, Main Rd, Missionvale, Kleinskool to KwaNoxolo taxi rank.

- 7.1.1.9. Soweto-on-Sea (Nelson Mandela Rural) (Origin), DURBAN (Korsten) (Destination) ecbrcwd026(3200D9332AQQ00045304)From Soweto taxi rank, Johnson Rd, Zwide along Johnson Road into Koyana Str into Spondo Str into Uitenhage Rd into Chase Str into Keeton Str into Lindsay Rd into Standford Rd into Durban Rd taxi rank, Korsten and return via the same route.

1) AOECWDLB1499	2) LUANDA HONEST	KANA 71041155730 <b>8</b>	12 JAMES STRE	EET, ZWIDE, P	ORT ELIZABETH	, 6001
87			PORT ELIZABE	TH AND DISTF	RICTS TAXI	
			ASSOCIATION			
4) not available	New OL	5)	1 x 15 (Seating)			
6)		Ga	zette Number:	PE6 (21 Sep 2	2018)	

7.1.) Proposed List of Routes

7.1.1.) Minibus taxi-type service

- 7.1.1.1. Soweto-on-Sea (Nelson Mandela Rural) (Origin), DURBAN (Korsten) (Destination) ecbrcwd026(3200D9332AQQ00045304)From Soweto taxi rank, Johnson Rd, Zwide along Johnson Road into Koyana Str into Spondo Str into Uitenhage Rd into Chase Str into Keeton Str into Lindsay Rd into Standford Rd into Durban Rd taxi rank, Korsten and return via the same route.
- 7.1.1.2. KwaNoxolo (Nelson Mandela Rural) (Origin), Griffin Street Taxi Rank (Port Elizabeth) (Destination) ecbrcwd032(320079320AG900045309)From KwaNoxolo Township taxi rank into old Uitenhage Rd through Kleinskool, Main Rd, Missionvale into Uitenhage Rd into Commercial Rd, into Govan Mbeki Ave into Griffen Str taxi rank and return via Holland str onto Settlers Freeway into Commercial Rd into Uitenhage Rd, Main Rd, Missionvale, Kleinskool to KwaNoxolo taxi rank.
- 7.1.1.3. Zwide (Nelson Mandela Rural) (Origin), Griffin Street Taxi Rank (Port Elizabeth) (Destination) ecbrcwd033(3200D8320AG900045310)From Lamani taxi rank, Koyana str, Zwide along Koyana Str into Spondo Str into Uitenhage Rd into Commercial Rd into Govan Mbeki Ave into Griffen Str taxi rank and return via the same route.
- 7.1.1.4. GOVAN MBEKI (PE-Central) (Origin), UPE (Urban) (Nelson Mandela Rural) (Destination) ecbrcwd042(332AG83209UN00045342)From Griffen str taxi rank, Holland Str into Govan Mbeki Ave onto Settlers freeway into Humewood Dr into 2nd Ave into College Campus, into 3rd Ave into Erasmus dr into Admirelity Dr into University Drive and turn at UPE Entrance and return via the same route.
- 7.1.1.5. NJOLI (Kwazakhele) (Origin), Durban Metro (Destination) ecbrcwd056(332GEE21004R10045359)From Singlemen's Quarters taxi rank, Njoli Rd, Kwazakhele into Ntshekisa Str into Ferguson Rd into old Grahamstown rd onto N2 via Nanaga via Grahamstown via Peddie via King William's Town via Komga via Butterworth (drop off) via Idutywa (drop off), via Umtata Main rank, York rd (drop off & pick up) via Qumbu (drop off) via Mount Frere via Mount Ayliff via Kokstad via Hardin via Port Shepstone via Empangeni to Beria Str taxi rank, Durban (pick up & drop off) and return via the same route.
- 7.1.1.6. MKWENKWE (KwaDwesi) (Origin), Griffin Street Taxi Rank (Port Elizabeth) (Destination) ecbrcwd046(332EVB320AG900045349)From Mkwenkwe str taxi rank, Kwadwesi along Mkwenkwe str cross Uitenhage rd into Ralo str into Bethelsdorp rd into Uitenhage rd into Commercial rd into Govan Mbeki Ave into Griffen str taxi rank and return via the same route.
- 7.1.1.7. NGONYAMA (Motherwell) (Origin), Uitenhage (Destination) ecbrcwd059(332KSP3100L900045363)From Ngxungxu taxi rank, NU1, Ngonyama str, Motherwell along Ngoyama str into Maku rd into Addo rd onto M20 onto M6 Despatch rd into Durban rd taxi rank, Uitenhage (pick up & drop off) and return via the same route.
- 7.1.1.8. Griffin Street Taxi Rank (Port Elizabeth) (Origin), Humansdorp (Destination) ecbrcwd062(320AG931008810045366)From Griffin Str taxi rank Holland Str into Govan Mbeki Ave onto Settlers Freeway, onto N2 via R330 to Hankey Main Rd taxi rank (pick up & drop off) proceed R330 to Meerblock taxi rank, Jeffreys Bay (pick up & drop off) back onto R330 onto R102 to Humansdorp taxi rank (pick up & drop off) and return via R102 onto N2 to Griffen Str taxi rank, Port Elizabeth.
- 7.1.1.9. NJOLI (Kwazakhele) (Origin), Engcobo (Destination) ecbrcwd058(332GEE31005D10045362)From Singlemen's Quarters taxi rank, Njoli rd, Kwazakhele into Ntshekisa Str into Ferguson Rd into old Grahamstown Rdn into Baxter Rd into Burman Rd onto N2 via Nanaga via Grahamstown, via Fort Beaufort via Seymour via Whittlesea via Queenstown via Cofimvaba to Engcobo High str taxi rank (pick up & drop off) and return via the same route.

1) AOECWDLB1499 2) LUANDA HONEST KANA 71041155730**84** 12 JAMES STREET, ZWIDE, PORT ELIZABETH, 6001 88 PORT ELIZABETH AND DISTRICTS TAXI

4) not available New OL

6)

ASSOCIATION 5) 1 x 15 (Seating)

Gazette Number: PE6 (21 Sep 2018)

7.1.) Proposed List of Routes

7.1.1.) Minibus taxi-type service

- 7.1.1.1. NJOLI (Kwazakhele) (Origin), Engcobo (Destination) ecbrcwd058(332GEE31005D10045362)From Singlemen's Quarters taxi rank, Njoli rd, Kwazakhele into Ntshekisa Str into Ferguson Rd into old Grahamstown Rdn into Baxter Rd into Burman Rd onto N2 via Nanaga via Grahamstown, via Fort Beaufort via Seymour via Whittlesea via Queenstown via Cofimvaba to Engcobo High str taxi rank (pick up & drop off) and return via the same route.
- 7.1.1.2. Griffin Street Taxi Rank (Port Elizabeth) (Origin), Humansdorp (Destination) ecbrcwd062(320AG931008810045366)From Griffin Str taxi rank Holland Str into Govan Mbeki Ave onto Settlers Freeway, onto N2 via R330 to Hankey Main Rd taxi rank (pick up & drop off) proceed R330 to Meerblock taxi rank, Jeffreys Bay (pick up & drop off) back onto R330 onto R102 to Humansdorp taxi rank (pick up & drop off) and return via R102 onto N2 to Griffen Str taxi rank, Port Elizabeth.
- 7.1.1.3. MKWENKWE (KwaDwesi) (Origin), Griffin Street Taxi Rank (Port Elizabeth) (Destination) ecbrcwd046(332EVB320AG900045349)From Mkwenkwe str taxi rank, Kwadwesi along Mkwenkwe str cross Uitenhage rd into Ralo str into Bethelsdorp rd into Uitenhage rd into Commercial rd into Govan Mbeki Ave into Griffen str taxi rank and return via the same route.
- 7.1.1.4. NJOLI (Kwazakhele) (Origin), Durban Metro (Destination) ecbrcwd056(332GEE21004R10045359)From Singlemen's Quarters taxi rank, Njoli Rd, Kwazakhele into Ntshekisa Str into Ferguson Rd into old Grahamstown rd onto N2 via Nanaga via Grahamstown via Peddie via King William's Town via Komga via Butterworth (drop off) via Idutywa (drop off), via Umtata Main rank, York rd (drop off & pick up) via Qumbu (drop off) via Mount Frere via Mount Ayliff via Kokstad via Hardin via Port Shepstone via Empangeni to Beria Str taxi rank, Durban (pick up & drop off) and return via the same route.
- 7.1.1.5. Griffin Street Taxi Rank (Port Elizabeth) (Origin), East London (Destination) ecbrcwd055(320AG931004U10045358)From Griffen Str taxi rank Holland Str into Govan Mbeki Avenue onto Settlers Freeway, N2 north via Colchester, via Grahamstown, via Beaufort Street taxi rank (drop off) via Peddie taxi rank (drop off) to Cathcart Str taxi rank, King William's Town (pick up & drop off) proceed onto N2 to Mdantsane, Qumza High Way taxi rank, East London (pick up & drop off) and return via the same route.
- 7.1.1.6. GOVAN MBEKI (PE-Central) (Origin), UPE (Urban) (Nelson Mandela Rural) (Destination) ecbrcwd042(332AG83209UN00045342)From Griffen str taxi rank, Holland Str into Govan Mbeki Ave onto Settlers freeway into Humewood Dr into 2nd Ave into College Campus, into 3rd Ave into Erasmus dr into Admirelity Dr into University Drive and turn at UPE Entrance and return via the same route.
- 7.1.1.7. NU6 Motherwell (Nelson Mandela Rural) (Origin), Griffin Street Taxi Rank (Port Elizabeth) (Destination) ecbrcwd038(3209UR320AG900045315)From NU6 taxi rank, Weza Str, Motherwell into Nzunga Str onto M17 into old Grahamstown Rd through Swartkops, onto N2 freeway through to Griffen Str taxi rank and return via M17 into Nzunga Str into Weza Str into Nyara str into Kaulela Str into Tyityaba Str into Nkcembe Str to Xhama str taxi rank, N12, Motherwell.
- 7.1.1.8. KwaNoxolo (Nelson Mandela Rural) (Origin), Griffin Street Taxi Rank (Port Elizabeth) (Destination) ecbrcwd032(320079320AG900045309)From KwaNoxolo Township taxi rank into old Uitenhage Rd through Kleinskool, Main Rd, Missionvale into Uitenhage Rd into Commercial Rd, into Govan Mbeki Ave into Griffen Str taxi rank and return via Holland str onto Settlers Freeway into Commercial Rd into Uitenhage Rd, Main Rd, Missionvale, Kleinskool to KwaNoxolo taxi rank.
- 7.1.1.9. Njoli Square (Nelson Mandela Rural) (Origin), Griffin Street Taxi Rank (Port Elizabeth) (Destination) ecbrcwd021(3209UO320AG900045298)From Njoli Square, Kwazakhele along Njoli Rd into Ntshekisa Str into
  Commercial Rd,
  Govan Mbeki Ave to Griffen Str Taxi Rank and return via Holland Str into Govan Mbeki
  Ave onto Settlers Freeway into Burman Road into Old Grahamstown Rd into Ferguson
  via Mendi Rd into Ngesi str into Ntshekisa Rd into Njoli Road to Njoli Square,Kwazakhele.
- 1) AOECWDLB1499
   2) LR MTOTYWA 6207045697088
   3) PO BOX 6140, GRAHAMSTOWN, GRAHAMSTOWN, 6139 GRAHAMSTOWN UNCEDO SERVICE TAXI ASSOCIATION

   4) not available
   New OL
   5) 1 x 15 (Seating)

   6) GRAHAMSTOWN UNCEDO SERVICE TAXI ASSOCIATION P O BOX 140, GRAHAMSTOWN, GRAHAMSTOWN, 6140
   Gazette Number: PE6 (21 Sep 2018)

1001

No. 41911

7.1.) Proposed List of Routes

7.1.1.) Minibus taxi-type service

7.1.1.1. Grahamstown (Origin), Grahamstown (Destination) - ecbrcwd422(31006E31006E00045869)1. From Extension 6, 8 and 9 Joza Township taxi ranks via Sonny Str into Vellem Str, Nompondo Str down Mandela Str into Albert Str down Raglan and Beaufort Str into Hill Str or Bathurst Str into High Str into Somerset Str – up Cradock Rd to upside Army Base and back down Cradock Rd through Howick Str into Constitution and up Milner Str to Settlers Hospital and back into Bathurst Str into Raglan Rd up N2 into Ncame Str into Sonny Str to Extension 6, 8 and 9 Joza Township taxi rank.

From Extension 6, 8 and 9 Joza Township taxi rank via Sonny Str into Vellem,

Nompondo Str through Mandela and Albert Str into Raglan Road through Beaufort into Hill Str or Bathurst Str into High into Somerset Str via Constitution Str into Milner Str via Settlers Hospital and back up Ilchester down Taunton Rd and back down Templeton Drive into Park Rd into Caldicott into Albany Road into Fitchat Str via Mandela to Joza route and return via the same route.

2. From OK-Checkers taxi rank in High Str via Bathurst or Hill Str down Beaufort Str, Raglan Rd into Albert Str up Mandela Str down Ncame Str to Extension 7, 8 and 9 Joza Township taxi ranks and return via the same route.

 From Shoprite Taxi rank into Market Str into York Str down Beaufort Str joining Raglan Rd through Mandela Str and Sonny via Extension 5 to Extension 7, 8 and 9 Joza Township taxi rank and return via the same route. Or

From Shoprite Taxi rank down Market Str into York Str down Beaufort Str – Raglan Road into Albert Str up Victoria Road to Hlalani Location pass Lombo Str into Mandela Str via Xolani Location and return into "O" Str through Mandela Str to Shoprite Taxi rank and return.

4. From Queen Str Sheltered Taxi rank into Link Str though Beaufort Str and up Raglan Rd through N2 National Road into Ncame Str into Sonny Str via Extension 5 to Extension 6 and return via the same route.

- 7.1.1.2. Grahamstown (Origin), Khayelitsha (Khayelitsha) (Destination) ecbrcwd423(31006E4200P910045870)From Uncedo Taxi rank, upper Raglan Rd down Raglan Rd then straight up Beaufort Str and then turn onto N2 then turn via Motherwell or down Daku Rd taxi rank, Port Elizabeth (drop off & pick up) again up Daku Rd then turn Struandale Rd then turn Ntshekisa Rd then turn Uitenhage Rd then turn right Cape Rd then onto the N2 via Humansdorp to Skosana Taxi rank, Plettenberg Bay (pick up & drop off) via Nelson Str, Knysna to Cradock Str Taxi Rank, George (drop off & pick up) to taxi rank in Bill Jeffrey Drive, Mosselbay (pick up & drop off) via Riversdale, River Sonderend, via Swellendam, Caledon, Grabouw, Somerset West then to Khayelitsha taxi rank, Cape Town (pick up & drop off) and return via the same route.
- 7.1.1.3. Grahamstown (Origin), Durban Metro (Destination) ecbrcwd424(31006E21004R10045871)From Uncedo Taxi Rank upper Raglan Rd up Raglan Rd then M2 via Peddie Taxi rank (drop off & pick up) via King William's Town Market Square taxi rank (drop off & pick up) via Komga via Butterworth, Grubb Street taxi rank (drop off & pick up) then via Idutywa then to Umtata, Eagle Str taxi rank (drop off & pick up) then to Qumba via Mount Frere, via Mount Ayliff via Kokstad, via Hardin Port Shepstone to Swintin Str taxi rank next to Walmer Hostel, Durban (drop off & pick up) and return via the same route.
- 7.1.1.4. Grahamstown (Origin), Kwazakhele (Nelson Mandela Rural) (Destination) ecbrcwd425(31006E3200DA10045872)From Uncedo taxi rank upper Raglan Rd, down Raglan Rd joining Beaufort Str via Shoprite Local Taxi rank (pick up) up George Str onto N2 via Bathurst Taxi Rank (George Str) (drop off & pick up) via Port Alfred Taxi rank (drop off & pick up) and onto R72 via Kenton on Sea taxi rank (drop off & pick up) then onto R72 then turn left via Ncanara onto N2, then down Daku Rd to Njoli Square taxi rank, Kwazakhele, Port Elizabeth (drop off & pick up) and return via the same route.
- 7.1.1.5. Grahamstown (Origin), Queenstown (Destination) ecbrcwd426(31006E3100HT10045873)From Uncedo taxi rank, upper Raglan Rd, onto N2, onto R67, onto R63 via Fort Beaufort, Camble Str taxi rank (drop off & pick up) and turn Camble Str and onto R67 Alice Taxi rank (drop off & pick up) and return through R67 then Camble Str then onto R67 via Seymour Taxi Rank (drop off & pick up) via Whittlesea Taxi Rank (drop off & pick up) to Victoria Rd Taxi Rank, Queenstown (drop off & pick up) and return via the same route.
- 7.1.1.6. Grahamstown (Origin), Johannesburg Other (Johannesburg South) (Destination) ecbrcwd427(31006E12059J10045874)From Uncedo Taxi Rank upper Raglan Rd, then onto N2 onto R67, onto R63 via Fort Beaufort Camble Str taxi rank (drop off & pick up) turn Camble Str, onto R67 to Alice Taxi rank (drop off & pick up) and return through R67 then Camble Str, join R67 via Seymour Taxi Rank (drop off & pick up) and via Whittlesea Taxi rank (drop off & pick up) to Queenstown turn onto N6 via Aliwal North via Boxville via Smithfield via Reddersburg then via Bloemfontein via Kroonstad via Ventersburg to Johannesburg Park Station Taxi Rank (drop off & pick up) and return via the same route.

5) 1 x 4 (Seating) Gazette Number: PE6 (21 Sep 2018)

<sup>1)</sup> AOECWDLB1500 2) SIVIWE KENEL KOFI 8006276025086 3) NO 9 Roux street, Despatch, DESPATCH, 6220

<sup>14</sup> 

<sup>4)</sup> not available New OL

<sup>6)</sup> 

<ul><li>7.1.) Proposed List of Routes</li><li>7.1.1.) Metered taxi</li></ul>
7.1.1.1. Area of Operation - FROM POINTS SITUATED WITHIN THE NELSON MANDELA METROPOLITAN AREA OF PORT ELIZABETH TO POINTS SITUATED WITHIN THE PROVINCE OF THE EASTERN CAPE AND RETURN ECBRCWDMCAB002(ECECBRCWDMCAB0128722)FROM POINTS SITUATED WITHIN THE NELSON MANDELA METROPOLITAN AREA OF PORT ELIZABETH TO POINTS SITUATED WITHIN THE PROVINCE OF THE EASTERN CAPE AND RETURN.
1) AOECWDLB1500 2) AZRAA ABRAHAMS 9510200156080 3) 83 VAN DER KEMP STREET, PARKSIDE, PORT
15ELIZABETH, 60204) not availableNew OL5) 1 x 4 (Seating)
6) Gazette Number: PE6 (21 Sep 2018)
<ul><li>7.1.) Proposed List of Routes</li><li>7.1.1.) Metered taxi</li></ul>
7.1.1.1. Area of Operation - FROM POINTS SITUATED WITHIN THE NELSON MANDELA METROPOLITAN AREA OF PORT ELIZABETH TO POINTS SITUATED WITHIN THE PROVINCE OF THE EASTERN CAPE AND RETURN ECBRCWDMCAB002(ECECBRCWDMCAB0128722)FROM POINTS SITUATED WITHIN THE NELSON MANDELA METROPOLITAN AREA OF PORT ELIZABETH TO POINTS SITUATED WITHIN THE PROVINCE OF THE EASTERN CAPE AND RETURN.
1) AOECWDLB1500 2) DARREN DENVER DAVIDS 3) 117 AVALON CRESCENT, GELVANDALE, PORT
16         8708315225086         ELIZABETH, 6020           4) not available         New OL         5) 1 x 4 (Seating)
6) Gazette Number: PE6 (21 Sep 2018)
<ul><li>7.1.) Proposed List of Routes</li><li>7.1.1.) Metered taxi</li></ul>
7.1.1.1. Area of Operation - FROM POINTS SITUATED WITHIN THE NELSON MANDELA METROPOLITAN AREA OF PORT ELIZABETH TO POINTS SITUATED WITHIN THE PROVINCE OF THE EASTERN CAPE AND RETURN ECBRCWDMCAB002(ECECBRCWDMCAB0128722)FROM POINTS SITUATED WITHIN THE NELSON MANDELA METROPOLITAN AREA OF PORT ELIZABETH TO POINTS SITUATED WITHIN THE PROVINCE OF THE EASTERN CAPE AND RETURN.
1) AOECWDLB1500 2) THEMBEKA BEULLAH VELLEM 3) 176 Nyathi street, Motherwell, PORT ELIZABETH, 6211 23 7003230789080
4) not available         New OL         5) 1 x 4 (Seating)           6)         Gazette Number:         PE6 (21 Sep 2018)
<ul> <li>7.1.) Proposed List of Routes</li> <li>7.1.1.) Metered taxi</li> </ul>
<ul> <li>7.1.1.1 Area of Operation - FROM POINTS SITUATED WITHIN THE NELSON MANDELA METROPOLITAN AREA OF PORT ELIZABETH TO POINTS SITUATED WITHIN THE PROVINCE OF THE EASTERN CAPE AND RETURN ECBRCWDMCAB002(ECECBRCWDMCAB0128722)FROM POINTS SITUATED WITHIN THE NELSON MANDELA METROPOLITAN AREA OF PORT ELIZABETH TO POINTS SITUATED WITHIN THE PROVINCE OF THE EASTERN CAPE AND RETURN.</li> </ul>
1) AOECWDLB15002) GAVIN, LAWRENCE MULLER 64111652350893) P.O. BOX 1359, HUMANSDORP, HUMANSDORP, 6300 Humansdorp Taxi Association
4) not availableNew OL5) 1 x 4 (Seating)6)Gazette Number:PE6 (21 Sep 2018)
<ul><li>7.1.) Proposed List of Routes</li><li>7.1.1.) Minibus taxi-type service</li></ul>
7.1.1.1. Humansdorp (Origin), Kruisfontein (Humansdorp) (Destination) - ecbrcwd099(31008832001300045462)From Humansdorp taxi rank, Voortrekker rd, into Booysen str, into
81

Jacob str, Arcadia, into Felix str shelters, Kruisfontein (pick up & drop off along the route) and return via the same route.

- 7.1.1.2. Humansdorp (Origin), Jeffrey's Bay (Destination) ecbrcwd101(31008831008Y00045464)From Humansdorp taxi rank, Voortrekker rd onto the R102 proceed to the Friendly Grocer taxi rank, Jeffreys Bay (pick up & drop off) and return via the same route.
- 7.1.1.3. Humansdorp (Origin), Middelburg EC (Destination) ecbrcwd114(3100883100DM10045477)From Humansdorp taxi rank onto R102 onto R62 via Kareedouw via Misgund via Uniondale onto N9 via Aberdeen via Graaff-Reinet to Thembalethu taxi rank, Middleburg (pick up & drop off) and return via the same route.
- 7.1.1.4. Humansdorp (Origin), Khayelitsha (Khayelitsha) (Destination) ecbrcwd109(3100884200P910045472)From Humansdorp taxi rank, Voortrekker rd onto the R102 via Clarkson taxi rank (pick up & drop off) via Witelsbos shelters (pick up & drop off) via Thornham & Sundrift shelters (pick up & drop off) via Stormriver Post Office (pick up & drop off) via Boskor Factory Entrance (pick up & drop off) via Witcher factory, Coldstream (pick up & drop off) and then left onto the N2 Freeway via the Toll Gate via Kwanokuthula taxi rank, Plettenberg Bay (drop off) via Knysna taxi rank in Nelson street (drop off) via Thembalethu taxi rank, George (drop off) via Kwanonqaba taxi rank, Mossel Bay (drop off) to Khayelitsha taxi rank, Cape Town (drop off) and return via the same route.
- 7.1.1.5. Humansdorp (Origin), Middelburg EC (Destination) ecbrcwd108(3100883100DM10045471)From Humansdorp taxi rank, Voortrekker rd onto the N2 Freeway then onto the R334 via Rocklands, via Durban road taxi rank, Uitenhage (pick up & drop off) via Enon taxi rank, Kirkwood (pick up & drop off) via Wolwefontein, via Kwazamukucinga taxi rank, Jansenville (pick up & drop off) via Mark Plein taxi rank, Graaff-Reinet (drop off only) to Kwanonzame taxi rank, Middelburg (pick up & drop off) and return via the same route.
- 7.1.1.6. Humansdorp (Origin), Baviaans Rural (Destination) ecbrcwd111(31008831000Y10045474)From Humansdorp taxi rank onto the R102 via Clarkson shelters (pick up & drop off) via Woodlands shelters (pick up & drop off) via Witelsbos Post Office (pick up & drop off) via Thornham Sandrift (pick up & drop off) via Stormsriver Post Office (pick up & drop off) via Boskor Entrance (pick up & drop off) to Witcher Factory, Coldstream (pick up & drop off) and return via the same route.
- 7.1.1.7. Humansdorp (Origin), Pietersburg (Destination) ecbrcwd112(3100885100H410045475)From Humansdorp taxi rank onto the N2 via Port Elizabeth via Grahamstown via Fort Beaufort onto N5 via Queenstown via Aliwal North (pick up & drop off) via Bloemfontein onto N1 via Kroonstad via. Pretoria (pick up & drop off) proceed to Moria taxi rank, Pietersburg (pick up & drop off) and return via the same route.
- 7.1.1.8. Humansdorp (Origin), Griffin Street Taxi Rank (Port Elizabeth) (Destination) ecbrcwd104(310088320AG910045467)From Humansdorp taxi rank, Voortrekker rd onto the R102 via Jeffreys Bay, Friendly Grocer (pick up & drop off) then onto the N2 Freeway to Port Elizabeth onto Stanford rd, with stops at Cleary Park taxi rank (pick up & drop off), Livingstone Hospital (pick up & drop off), Mercantile Hospital (pick up & drop off) to Griffen Str taxi rank (pick up & drop off) and return via the same route.

1) AOECWDLB1500 2) GAVIN, LAWRENCE MULLER 42 6411165235089	<ol> <li>P.O. BOX 1359, HUMANSDORP, HUMANSDORP, 6300 Humansdorp Taxi Association</li> </ol>
4) not available New OL	5) 1 x 6 (Seating)
6) Humansdorp Taxi Association P.O Box 1359, Humansdorp, Humansdorp, 6300	Gazette Number: PE6 (21 Sep 2018)

7.1.) Proposed List of Routes

7.1.1.) Minibus taxi-type service

- 7.1.1.1. Humansdorp (Origin), Kareedouw (Destination) ecbrcwd103(31008831009810045466)From Humansdorp taxi rank, Voortrekker rd onto the R102, turn onto the R62 proceed to the Uitkyk taxi rank, Kareedouw (pick up and drop off) and return via the same route.
- 7.1.1.2. Humansdorp (Origin), Griffin Street Taxi Rank (Port Elizabeth) (Destination) ecbrcwd104(310088320AG910045467)From Humansdorp taxi rank, Voortrekker rd onto the R102 via Jeffreys Bay, Friendly Grocer (pick up & drop off) then onto the N2 Freeway to Port Elizabeth onto Stanford rd, with stops at Cleary Park taxi rank (pick up & drop off), Livingstone Hospital (pick up & drop off), Mercantile Hospital (pick up & drop off) to Griffen Str taxi rank (pick up & drop off) and return via the same route.
- 7.1.1.3. Humansdorp (Origin), Khayelitsha (Khayelitsha) (Destination) ecbrcwd109(3100884200P910045472)From Humansdorp taxi rank, Voortrekker rd onto the R102 via Clarkson taxi rank (pick up & drop off) via Witelsbos shelters (pick up & drop off) via Thornham & Sundrift shelters (pick up & drop off) via Stormriver Post Office (pick up & drop off) via Boskor Factory Entrance (pick up & drop off) via Witcher factory, Coldstream (pick up & drop off) and then left onto the N2 Freeway via the Toll Gate via Kwanokuthula taxi rank, Plettenberg Bay (drop off) via Knysna taxi rank in Nelson street (drop off) via Thembalethu taxi rank, George (drop off) via Kwanonqaba taxi rank, Mossel Bay (drop off) to Khayelitsha taxi rank, Cape Town (drop off) and return via the same route.
- 7.1.1.4. Humansdorp (Origin), Middelburg EC (Destination) ecbrcwd114(3100883100DM10045477)From Humansdorp taxi

rank onto R102 onto R62 via Kareedouw via Misgund via Uniondale onto N9 via Aberdeen via Graaff-Reinet to Thembalethu taxi rank, Middleburg (pick up & drop off) and return via the same route.

- 7.1.1.5. Humansdorp (Origin), St Francis Bay (Destination) ecbrcwd100(3100883100JP00045463)From Humansdorp taxi rank, Voortrekker rd, into main rd, via the Kwanomzamo township (pick up & drop off Main road) proceed to China Camp taxi rank, St Francis Bay (pick up & drop off) and return via the same route.
- 7.1.1.6. Humansdorp (Origin), Jeffrey's Bay (Destination) ecbrcwd101(31008831008Y00045464)From Humansdorp taxi rank, Voortrekker rd onto the R102 proceed to the Friendly Grocer taxi rank, Jeffreys Bay (pick up & drop off) and return via the same route.
- 7.1.1.7. Humansdorp (Origin), Kruisfontein (Humansdorp) (Destination) ecbrcwd099(31008832001300045462)From Humansdorp taxi rank, Voortrekker rd, into Booysen str, into Jacob str, Arcadia, into Felix str shelters, Kruisfontein (pick up & drop off along the route) and return via the same route.
- 1) AOECWDLB1500 2) MC Ngcanga 5407065320089 48

4) not available New OL

6) Uitenhage and District Taxi Association PO Box 1330, Uitenhage, Uitenhage, 6230 3) 1 LIBERTY STREET, BLIKKIESDORP, UITENHAGE, 6229 Uitenhage and District Taxi Association
5) 1 x 10 (Seating)
Gazette Number: PE6 (21 Sep 2018)

- 7.1.) Proposed List of Routes
- 7.1.1.) Minibus taxi-type service
- 7.1.1.1. Uitenhage (Origin), Graaff-Reinet (Destination) ecbrcwd384(3100L931006B10045822)From Durban Str Taxi Rank, Uitenhage into Durban Str into Market Str into Caledon Str into Church Str join Graaff-Reinet Rd onto the R75 via Bricks Field str, Jansenville (pick up & drop off) to Goedhals Square, Graaff-Reinet (pick up & drop off) and return via the same route.
- 7.1.1.2. Uitenhage (Origin), Uitenhage (Destination) ecbrcwd382(3100L93100L900045820)From Durban Str taxi rank into Caledon Str proceed into Market Str into Birds Str into John Str (pick up and drop off) proceed into Cuyler Str cross bridge to join Rocklands Rd (pick up and drop off) to Rocklands turn into Wide Horizon Rd and to all farms surroundings or proceed straight to Rocklands garage (pick up & drop off), proceed via Thornhill and all surroundings farms and via Fairview (pick up and drop off) proceed to St. Albans (pick up & drop off) and return via the same route.
- 7.1.1.3. Uitenhage (Origin), Umtata (Destination) ecbrcwd383(3100L93100LI10045821)From Durban Str Taxi Rank, Uitenhage into Durban Str into Drostdy Rd into Caledon Str to Riebeeck Hoogte into Daniel Pienaar Rd into Addo Rd into Coega Rd join the N2 via Beaufort str taxi rank, Grahamstown (pick up & drop off) via Peddie (pick up & drop off) via Walker str taxi rank, King William's Town (pick up & drop off) via Main str, Bisho (pick up & drop off) via Butterworth via Main str, Komga (pick up & drop off) via Main str, Idutywa (pick up & drop off) straight into Mandela Dr into the taxi rank at York Rd, Umtata (pick up & drop off)and return via the same route.
- 7.1.1.4. Uitenhage (Origin), Uitenhage (Destination) ecbrcwd380(3100L93100L900045818)From Durban Str Taxi rank into Durban Str into Gibon Str into Kamesh Rd then turn into 24th Ave into Maduna Rd into 20th Ave, Tambo Village, then join 24th Ave and return via the same route.
- 7.1.1.5. Uitenhage (Origin), Despatch (Destination) ecbrcwd381(3100L931004700045819)From Durban Str taxi rank proceed into Algoa Rd pass Goodyear and Volkswagen factories pass the bridge and turn into Botha Rd into Main Rd, Despatch proceed across the robot into Azalia Park and turn back into Main Rd, Despatch proceed until turn into Handel Str into Berg Str into Bergsig Str proceed to Daleview pass Resevoir Hills proceed and turn into Lorrie Rd pass Kayamnandi Cemetary into Thobil Busakwe Str down to 4-way stop proceed into Fort Calata Str proceed pass Nomathamsanqa School into Nonthinga Str proceed to J Moroko Str join Busakwe Str into Chief Albert Luthuli Rd into Voortrekker Str into Botha Str proceed into Durban Str to Durban str taxi rank, Uitenhage.
- 7.1.1.6. Uitenhage (Origin), Port Elizabeth (Destination) ecbrcwd378(3100L93100NP00045816)From Durban Str Taxi Rank, Uitenhage into Durban Str into Algoa Rd via Despatch join R75 then into Uitenhage Road via Kwamagxaki and Kwadwesi then into Govan Mbeki ave into Holland Str into Strand Str Taxi Rank, Port Elizabeth and return via the same route.
- 7.1.1.7. Uitenhage (Origin), Njoli Square (Nelson Mandela Rural) (Destination) ecbrcwd379(3100L93209UO00045817)From Durban Str Taxi Rank, Uitenhage into Durban Str into Algoa Rd via Despatch, join R75 into Ralo then into Koyana then into Njoli Square taxi rank and return via Daku Rd, Struandale Rd, Koyana Str and join R75 back to Durban Str Taxi Rank, Uitenhage.
- 7.1.1.8. Uitenhage (Origin), Uitenhage (Destination) ecbrcwd376(3100L93100L900045814)a) From Durban Str Taxi Rank into Durban Str into Magennis Rd into MelBrooks Rd into Matanzima Rd into Kama Str into Ngangelizwe into Ndlambe into Potao Str into Tshiwo Str into Phalo Str into Khozi into Hlungulu into Hintsa into Phalo Str into Matanzima Rd into Nkulu Str into Siwasa Str into Siwani into Tyhulu Str into Rayi Str into Relu Str joining Bucwa Str into Kwinana Str into Lindani

Cresc then into Mabandla Square and return via the same route.

b) From Durban Str Taxi Rank into Durban Str into Magennis Rd into Melbrooks Rd into Matanzima Rd into Mabandla Rd into Bantom Str cross Bucwa Str then cross Nkohli Str then cross Zolile Nogcazi Str down into Bantom to the end of Tyok's ville, then into Helen Joseph into Philemon Kona into Fundam into Bucwa into Kwinana into Lindani Cresc into Mabandla Square and return via the same route.

- 7.1.1.9. Uitenhage (Origin), Kirkwood (Destination) ecbrcwd377(3100L931009Q10045815)From Durban Str Taxi Rank, Uitenhage into lower Drostdy join Caledon into Church Str then Graaff-Reinet Rd, turn onto R75 to Moses Mabida taxi rank, Kirkwood (pick up & drop off) and return via the same route. Or alternatively via Addo taxi rank.
- 7.1.1.1 Uitenhage (Origin), Uitenhage (Destination) ecbrcwd375(3100L93100L900045813)a) From Durban Str Taxi Rank into Durban Str into Magennis Str into MelBrookes Ave cross the bridge into Matanzima Rd into Ponana Tini Rd into Zinto Str cross Pityana Str into Mondile Rd, join Ponana Tini Rd again and return via the same route.

b) From Durban Str Taxi Rank into Durban Str into Magennis Str into MelBrookes Ave cross the bridge into Matanzima Rd into Ponana Tini Rd into Mondile rd into Pilani Ntsiko Rd into Ngeyakhe Str into 1st Ave into Pilani Ntsiko Rd into Lawrence Vinqi Rd into Ponana Tini Rd and return via the same route.

c) From Durban Str Taxi Rank into Durban Str into Magennis Str into MelBrookes Ave cross the bridge into Matanzima Rd into Ponana Tini Rd into Mbengo Rd into Pilani Ntsiko Rd into Lawrence Vinqi into Ponana Tini Rd and return via the same route.

d) From Durban Str Taxi Rank into Durban Str into Magennis Str into MelBrooks Ave cross the bridge into Matanzima Rd into Ponana Tini Rd into Mondile str into Makapa Str into Dlala Str into Ponana Tini Rd and return via the same route or

From Makapa Str into Nyanda Str into Nxarane Str cross Pityana Str into Ponana Tini Rd and return to Durban Str Taxi Rank.

- 1) AOECWDLB1500 2) Michael Eric Daniels 7202205719086 49
- 4) not available New OL
- 6) GRAHAMSTOWN TAXI ASSOCIATION 7 LINK STREET, GRAHAMSTOWN, GRAHAMSTOWN, 6140

3) 6 HELLIER STREET, GRAHAMSTOWN, 6139 GRAHAMSTOWN TAXI ASSOCIATION
5) 1 x 6 (Seating)

Gazette Number: PE6 (21 Sep 2018)

- 7.1.) Proposed List of Routes
- 7.1.1.) Minibus taxi-type service
- 7.1.1.1. Grahamstown (Origin), Grahamstown (Destination) ecbrcwd086(31006E31006E00045447)1. From Queen Str taxi rank into Chapel Str into Beaufort Str and Raglan Rd into Albert Rd into "A" Street into Kenya into "B" Street into "D" Street then into Newtown Extension into Raglan Rd and return via the same route.

2. From Queen Str taxi rank into Chapel Str into Beaufort Str and Raglan Rd into Albert Rd into Mandela Rd -Tantyi, turn into Ncame Str, Joza into Sani Str, Extension 5, 6, 7 and 8, then turn into Vellem Str into Nompondo and return via the same route.

3. From Queen Str taxi rank into Chapel Str into Beaufort Str and Raglan Rd into Albert Rd into "B" Street into "D" Street then into Newtown Extension into Raglan Rd and return via the same route.

- 7.1.1.2. Grahamstown (Origin), Motherwell (Nelson Mandela Rural) (Destination) ecbrcwd087(31006E3200JS10045448)From taxi rank, Link str, Grahamstown into Beaufort str onto N2 freeway via Colchester to Ngxungxu taxi rank, Ngonyama str, Motherwell, Port Elizabeth (pick up & drop off) and return via the same route.
- 7.1.1.3. Grahamstown (Origin), Khayelitsha (Khayelitsha) (Destination) ecbrcwd088(31006E4200P910045449)From taxi rank, Link str, Grahamstown into Beaufort str onto N2 freeway via Colchester via Port Elizabeth via Hankey via Humansdorp via N2 Freeway via Kwanothula taxi rank, Plettenberg Bay (pick up & drop off) via taxi rank into Nielson Str, Knysna (pick up & drop off) via Thembalethu taxi rank, George (pick up & drop off) via Kwanonqaba taxi rank, Mossel Bay (pick up & drop off) proceed to Khayelitsha taxi rank, Cape Town (pick up & drop off) and return via the same route.
- 7.1.1.4. Grahamstown (Origin), Umtata (Destination) ecbrcwd094(31006E3100LI10045456)From taxi rank, Link str, Grahamstown via Beaufort str via Raglan rd onto N2 freeway via Peddie via King taxi rank, Tyler str, King William's Town (pick up & drop off) via Kei rd via Butterworth via Idutywa proceed to Golden Egg taxi rank, Umtata (pick up & drop off) and return via the same route.
- 7.1.1.5. Grahamstown (Origin), Johannesburg Taxi Rank (Destination) ecbrcwd096(31006E1000Z310045458)From taxi rank, Link str, Grahamstown via Beaufort str via Raglan rd onto N2 freeway via Fort Beaufort via Seymore via Whittlesea,

Queenstown via Jamestown via Aliwal North via Rouxville, via Bloemfontein proceed to Park Station taxi rank, Johannesburg (pick up & drop off) and return via the same route.

- 7.1.1.6. Grahamstown (Origin), Grahamstown (Grahamstown) (Destination) ecbrcwd0985(31006E32008300201545)From Queen Street Taxi Rank, join High Street, Elliff Street, via Hoegenoeg, Extension 10 and return on the same route.
- 7.1.1.7. Grahamstown (Origin), Grahamstown (Grahamstown) (Destination) ecbrcwd0986(31006E32008300201546)From Queens Street, join Beaufort Street, Raglan Road via Vukani Location, Kenya, "B" Street, "D" Street, Newtown Extension join Raglan Road and return on the same route.
- 7.1.1.8. Grahamstown (Origin), Alicedale (Destination) ecbrcwd0989(31006E31000C00205274)From Link Street Taxi Rank, Grahamstown join Beaufort Street, join N2 to Nonzwakazi Taxi, Alicedale (drop off and pick up) and return via the same route.
- AOECWDLB1500 2) T. NTSHANGASE 7510125801085 51
   10101 DUNA STREET, SEYISI, PORT ELIZABETH, 6001 PORT ELIZABETH AND DISTRICTS TAXI ASSOCIATION
   PORT ELIZABETH AND DISTRICTS TAXI ASSOCIATION 801 CORNER HOUSE, MAIN STREET, PORT ELIZABETH, 6001
   PORT ELIZABETH AND DISTRICTS TAXI ASSOCIATION 801 CORNER HOUSE, MAIN STREET, PORT ELIZABETH, 6001
- 7.1.) Proposed List of Routes
- 7.1.1.) Minibus taxi-type service
- 7.1.1.1. Njoli Square (Nelson Mandela Rural) (Origin), Griffin Street Taxi Rank (Port Elizabeth) (Destination) ecbrcwd021(3209UO320AG900045298)From Njoli Square, Kwazakhele along Njoli Rd into Ntshekisa Str into Commercial Rd, Govan Mbeki Ave to Griffen Str Taxi Rank and return via Holland Str into Govan Mbeki Ave onto Settlers Freeway into Burman Road into Old Grahamstown Rd into Ferguson
  - via Mendi Rd into Ngesi str into Ntshekisa Rd into Njoli Road to Njoli Square,Kwazakhele.
- 7.1.1.2. Veeplaas (Nelson Mandela Rural) (Origin), Griffin Street Taxi Rank (Port Elizabeth) (Destination) ecbrcwd030(32007X320AG900045308)From Crown taxi rank, Koyana Str, Veeplaas along Koyana Str into Njoli Rd into Ntshekisa str into Commercial Rd into Govan Mbeki Ave into Griffen Str taxi rank And return via the same route or via Settlers freeway into Commercial Rd into Uitenhage Rd into Spondo Str into Soweto Square into Mbane str into Koyana Str to Crown taxi rank, Koyana Str.
- 7.1.1.3. Njoli Square (Nelson Mandela Rural) (Origin), Korsten (Nelson Mandela Rural) (Destination) ecbrcwd022(3209UO3200CY00045299)From Njoli Square, Kwazakhele along Njoli Rd into Ntshekisa Str into Chase Str into Keeton Str into Lindsay Rd into Standford Rd into Durban Rd taxi rank, Korsten and return via the same route.
- 7.1.1.4. NU6 Motherwell (Nelson Mandela Rural) (Origin), Griffin Street Taxi Rank (Port Elizabeth) (Destination) ecbrcwd038(3209UR320AG900045315)From NU6 taxi rank, Weza Str, Motherwell into Nzunga Str onto M17 into old Grahamstown Rd through Swartkops, onto N2 freeway through to Griffen Str taxi rank and return via M17 into Nzunga Str into Weza Str into Nyara str into Kaulela Str into Tyityaba Str into Nkcembe Str to Xhama str taxi rank, N12, Motherwell.
- 7.1.1.5. MKWENKWE (KwaDwesi) (Origin), Griffin Street Taxi Rank (Port Elizabeth) (Destination) ecbrcwd046(332EVB320AG900045349)From Mkwenkwe str taxi rank, Kwadwesi along Mkwenkwe str cross Uitenhage rd into Ralo str into Bethelsdorp rd into Uitenhage rd into Commercial rd into Govan Mbeki Ave into Griffen str taxi rank and return via the same route.
- 7.1.1.6. Griffin Street Taxi Rank (Port Elizabeth) (Origin), Humansdorp (Destination) ecbrcwd062(320AG931008810045366)From Griffin Str taxi rank Holland Str into Govan Mbeki Ave onto Settlers Freeway, onto N2 via R330 to Hankey Main Rd taxi rank (pick up & drop off) proceed R330 to Meerblock taxi rank, Jeffreys Bay (pick up & drop off) back onto R330 onto R102 to Humansdorp taxi rank (pick up & drop off) and return via R102 onto N2 to Griffen Str taxi rank, Port Elizabeth.
- 7.1.1.7. NJOLI (Kwazakhele) (Origin), Siwalala Taxi Rank (Destination) ecbrcwd057(332GEE30014l10045360)From Singlemen's Quarters taxi rank, Njoli Rd, Kwazakhele into Ntshekisa Str into Ferguson Rd into old Grahamstown rd onto N2 via Nanaga via Grahamstown via Peddie via King William's Town via Komga via Butterworth (drop off) via Idutywa (drop off), via Umtata Main rank, York rd (pick up & drop off) and return via the same route.
- 7.1.1.8. NJOLI (Kwazakhele) (Origin), Engcobo (Destination) ecbrcwd058(332GEE31005D10045362)From Singlemen's Quarters taxi rank, Njoli rd, Kwazakhele into Ntshekisa Str into Ferguson Rd into old Grahamstown Rdn into Baxter Rd into Burman Rd onto N2 via Nanaga via Grahamstown, via Fort Beaufort via Seymour via Whittlesea via Queenstown via Cofimvaba to Engcobo High str taxi rank (pick up & drop off) and return via the same route.

ASSOCIATION 5) 1 x 15 (Seating)

3) 10101 DUNA STREET, SEYISI, PORT ELIZABETH, 6001 PORT ELIZABETH AND DISTRICTS TAXI

Gazette Number: PE6 (21 Sep 2018)

- 1) AOECWDLB1500 2) T. NTSHANGASE 7510125801085 53
- 4) not available New OL
- 6) PORT ELIZABETH AND DISTRICTS TAXI ASSOCIATION 801 CORNER HOUSE, MAIN STREET, PORT ELIZABETH, 6001
- 7.1.) Proposed List of Routes
- 7.1.1.) Minibus taxi-type service 7.1.1.1. NJOLI (Kwazakhele) (Origin), Engcobo (Destination) - ecbrcwd058(332GEE31005D10045362)From Singlemen's Quarters taxi rank, Njoli rd, Kwazakhele into Ntshekisa Str into Ferguson Rd into old Grahamstown Rdn into Baxter Rd into Burman Rd onto N2 via Nanaga via Grahamstown, via Fort Beaufort via Seymour via Whittlesea via Queenstown via Cofimvaba to Engcobo High str taxi rank (pick up & drop off) and return via the same route.
- 7.1.1.2. Griffin Street Taxi Rank (Port Elizabeth) (Origin), Humansdorp (Destination) ecbrcwd062(320AG931008810045366)From Griffin Str taxi rank Holland Str into Govan Mbeki Ave onto Settlers Freeway, onto N2 via R330 to Hankey Main Rd taxi rank (pick up & drop off) proceed R330 to Meerblock taxi rank, Jeffreys Bay (pick up & drop off) back onto R330 onto R102 to Humansdorp taxi rank (pick up & drop off) and return via R102 onto N2 to Griffen Str taxi rank, Port Elizabeth.
- 7.1.1.3. MKWENKWE (KwaDwesi) (Origin), Griffin Street Taxi Rank (Port Elizabeth) (Destination) ecbrcwd046(332EVB320AG900045349)From Mkwenkwe str taxi rank, Kwadwesi along Mkwenkwe str cross Uitenhage rd into Ralo str into Bethelsdorp rd into Uitenhage rd into Commercial rd into Govan Mbeki Ave into Griffen str taxi rank and return via the same route.
- 7.1.1.4. NJOLI (Kwazakhele) (Origin), Durban Metro (Destination) ecbrcwd056(332GEE21004R10045359)From Singlemen's Quarters taxi rank, Njoli Rd, Kwazakhele into Ntshekisa Str into Ferguson Rd into old Grahamstown rd onto N2 via Nanaga via Grahamstown via Peddie via King William's Town via Komga via Butterworth (drop off) via Idutywa (drop off), via Umtata Main rank, York rd (drop off & pick up) via Qumbu (drop off) via Mount Frere via Mount Ayliff via Kokstad via Hardin via Port Shepstone via Empangeni to Beria Str taxi rank, Durban (pick up & drop off) and return via the same route.
- 7.1.1.5. GOVAN MBEKI (PE-Central) (Origin), UPE (Urban) (Nelson Mandela Rural) (Destination) ecbrcwd042(332AG83209UN00045342)From Griffen str taxi rank, Holland Str into Govan Mbeki Ave onto Settlers freeway into Humewood Dr into 2nd Ave into College Campus, into 3rd Ave into Erasmus dr into Admirelity Dr into University Drive and turn at UPE Entrance and return via the same route.
- 7.1.1.6. Seyisi Square (Nelson Mandela Rural) (Origin), Griffin Street Taxi Rank (Port Elizabeth) (Destination) ecbrcwd023(3209UP320AG900045300)From Seyisi Square taxi rank, Kwazakhele along Seyisi Str into Maganda Str into Moduka Str into Ntshekisa Str into Commercial Rd into Govan Mbeki Ave to Griffin Str taxi rank and return via Holland Str into Govan Mbeki Ave onto Settlers Freeway into Burman Road into Old Grahamstown Rd into Ferguson Rd into Ave A into Tshangana Str into Maqanda Str into Seyisi Square taxi rank.
- 7.1.1.7. KwaNoxolo (Nelson Mandela Rural) (Origin), Griffin Street Taxi Rank (Port Elizabeth) (Destination) ecbrcwd032(320079320AG900045309)From KwaNoxolo Township taxi rank into old Uitenhage Rd through Kleinskool, Main Rd, Missionvale into Uitenhage Rd into Commercial Rd, into Govan Mbeki Ave into Griffen Str taxi rank and return via Holland str onto Settlers Freeway into Commercial Rd into Uitenhage Rd, Main Rd, Missionvale, Kleinskool to KwaNoxolo taxi rank.
- 7.1.1.8. Njoli Square (Nelson Mandela Rural) (Origin), Griffin Street Taxi Rank (Port Elizabeth) (Destination) ecbrcwd021(3209UO320AG900045298)From Njoli Square, Kwazakhele along Njoli Rd into Ntshekisa Str into Commercial Rd. Govan Mbeki Ave to Griffen Str Taxi Rank and return via Holland Str into Govan Mbeki Ave onto Settlers Freeway into Burman Road into Old Grahamstown Rd into Ferguson via Mendi Rd into Ngesi str into Ntshekisa Rd into Njoli Road to Njoli Square,Kwazakhele.

1) AOECWDLB1500	2) NINI MOLAOA MATSABISA	3) 81 Phangalala	street, Joeslovo, PORT ELIZABETH,
56	7409136087083	6201	
<ol> <li>4) not available</li> <li>6)</li> </ol>	New OL	5) 1 x 7 (Seating) Gazette Number:	PE6 (21 Sep 2018)

7.1.) Proposed List of Routes

7.1.1.) Charter service

7.1.1.1. Nelson Mandela Metropolitan area (Origin), Nelson Mandela Metropolitan area (Destination) -

ECBRCWDCHART001(3100P03100P000128167)FROM POINTS SITUATED WITHIN THE NELSON MANDELA METROPOLITAN AREA OF PORT ELIZABETH TO POINTS SITUATED WITHIN THE REPUBLIC OF SOUTH AFRICA AND RETURN.

1) AOEC 57	CWDLB1500	2) SANDRA LOUISE KRAMER 7708140136087	<ol> <li>54 Grysman Crescent, Palmridge, PORT ELIZABETH, 6059</li> </ol>
<ol> <li>4) not av</li> <li>6)</li> </ol>	vailable	New OL	5) 1 x 15 (Seating) Gazette Number: PE6 (21 Sep 2018)
0)			Gazette Number. FLO (21 Sep 2010)
,	oposed List o Charter servi		
	ECBRCWD	ITAN AREA OF PORT ELIZABETH TO PO	ndela Metropolitan area (Destination) - M POINTS SITUATED WITHIN THE NELSON MANDELA DINTS SITUATED WITHIN THE REPUBLIC OF SOUTH AFRICA
58		2) MZIMASI FIKIZOLO 7708045574085	3) 8998 MAVAVANA STREET, KWAZAKHELE, PORT ELIZABETH, 6001 PORT ELIZABETH AND DISTRICTS TAXI ASSOCIATION
	Γ ELIZABETH	New OL HAND DISTRICTS TAXI ASSOCIATION USE, MAIN STREET, PORT ELIZABETH,	5) 1 x 15 (Seating) Gazette Number: PE6 (21 Sep 2018)
6001			
,	oposed List o		
7.1.1.) N	Minibus taxi-t	ype service	
	ecbrcwd021 Commercial Govan Mbel Ave onto Se	(3209UO320AG900045298)From Njoli Squ	Grahamstown Rd into Ferguson
	ecbrcwd032 Main Rd, Mi via Holland	(320079320AG900045309)From KwaNoxol	eet Taxi Rank (Port Elizabeth) (Destination) - lo Township taxi rank into old Uitenhage Rd through Kleinskool, al Rd, into Govan Mbeki Ave into Griffen Str taxi rank and return I to KwaNoxolo taxi rank.
	ecbrcwd042 freeway into		r taxi rank, Holland Str into Govan Mbeki Ave onto Settlers Campus, into 3rd Ave into Erasmus dr into Admirelity Dr into
	ecbrcwd041		lson Mandela Rural) (Destination) - r taxi rank, Holland Str into Govan Mbeki Ave onto Settlers ersity Dr and turn at UPE Entrance and return via the same route.
	ecbrcwd038 Grahamstov	(3209UR320AG900045315)From NU6 taxi vn Rd through Swartkops, onto N2 freeway	n Street Taxi Rank (Port Elizabeth) (Destination) - rank, Weza Str, Motherwell into Nzunga Str onto M17 into old through to Griffen Str taxi rank and return via M17 into Nzunga Str ba Str into Nkcembe Str to Xhama str taxi rank, N12, Motherwell.
	Quarters tax Nanaga via via Umtata N	ti rank, Njoli Rd, Kwazakhele into Ntshekisa Grahamstown via Peddie via King William's Main rank, York rd (drop off & pick up) via Q	n) - ecbrcwd056(332GEE21004R10045359)From Singlemen's Str into Ferguson Rd into old Grahamstown rd onto N2 via Town via Komga via Butterworth (drop off) via Idutywa (drop off), umbu (drop off) via Mount Frere via Mount Ayliff via Kokstad via taxi rank, Durban (pick up & drop off) and return via the same
	ecbrcwd055 Freeway, N2	2 north via Colchester, via Grahamstown, v	ondon (Destination) - r taxi rank Holland Str into Govan Mbeki Avenue onto Settlers ia Beaufort Street taxi rank (drop off) via Peddie taxi rank (drop up & drop off) proceed onto N2 to Mdantsane, Qumza High Way

taxi rank, East London (pick up & drop off) and return via the same route.

- 7.1.1.8. Griffin Street Taxi Rank (Port Elizabeth) (Origin), Humansdorp (Destination) ecbrcwd062(320AG931008810045366)From Griffin Str taxi rank Holland Str into Govan Mbeki Ave onto Settlers
  - Freeway, onto N2 via R330 to Hankey Main Rd taxi rank (pick up & drop off) proceed R330 to Meerblock taxi rank, Jeffreys Bay (pick up & drop off) back onto R330 onto R102 to Humansdorp taxi rank (pick up & drop off) and return via R102 onto N2 to Griffen Str taxi rank, Port Elizabeth.
- 7.1.1.9. NJOLI (Kwazakhele) (Origin), Engcobo (Destination) ecbrcwd058(332GEE31005D10045362)From Singlemen's Quarters taxi rank, Njoli rd, Kwazakhele into Ntshekisa Str into Ferguson Rd into old Grahamstown Rdn into Baxter Rd into Burman Rd onto N2 via Nanaga via Grahamstown, via Fort Beaufort via Seymour via Whittlesea via Queenstown via Cofimvaba to Engcobo High str taxi rank (pick up & drop off) and return via the same route.

1) AOECWDLB1500 63	2) MNCEDISI HARDWARD JOHN 7211125289088	3) 20 MARLA STREET, BLUE WATER BAY, PORT ELIZABETH, 6210 PORT ELIZABETH UNCEDO	
		SERVICE TAXI ASSOCIATION	
<ol><li>not available</li></ol>	New OL	5) 1 x 15 (Seating)	
6) PORT ELIZABETH	I UNCEDO SERVICE TAXI ASSOCIATION	Gazette Number: PE6 (21 Sep 2018)	

- P.O. Box 145, Main street, Port Elizabeth, 6001
- 7.1.) Proposed List of Routes
- 7.1.1.) Minibus taxi-type service
- 7.1.1.1. Njoli Square (Nelson Mandela Rural) (Origin), East London (Destination) ecbrcwd445(3209UO31004U10045902)From Njoli taxi rank, Kwazakhele down Daku Rd then onto the M17 into Addo Rd onto the N2 via Ncanaha onto the R72 via Alexandria taxi rank (drop off & pick up) via Kenton-on-sea taxi rank (drop off & pick up) via Port Alfred taxi rank (drop off & pick up) proceed to North Str taxi rank, East London (drop off & pick up) and return via the same route.
- 7.1.1.2. Njoli Square (Nelson Mandela Rural) (Origin), Umtata (Destination) ecbrcwd448(3209UO3100LI10045905)From Njoli taxi rank, Kwazakhele down Daku Rd then onto the M17 into Addo Rd onto the N2 via Grahamstown, Raglan Str taxi rank (drop off & pick up) via Peddie taxi rank (drop off & pick up) via King William's Town, Market Square taxi rank (drop off & pick up) via Komga via Butterworth, Grubb Str taxi rank (drop off & pick up) then via Idutywa to Eagle Str taxi rank, Umtata (drop off & pick up) and return via the same route.
- 7.1.1.3. Port Elizabeth (Origin), Port Elizabeth (Destination) ecbrcwd428(3100NP3100NP00045875)From NU2 taxi rank, Motherwell turn into Ngonyama Rd, then into Maku Rd into Addo Rd into NU2, turn left to city off ramp M4 to Sidon Str into Darling Str into Govan Mbeki Ave, turn into Cawood Str, North End and return via the same route.
- 7.1.1.4. Port Elizabeth (Origin), Uitenhage (Destination) ecbrcwd429(3100NP3100L900045876)From Njoli Square taxi rank, Kwazakhele up Daku Rd, into Struandale Rd into Spondo Str into Uitenhage Rd via Despatch then join Algoa Rd turn into Drostdy Str into Constitution Rd taxi rank, Uitenhage and return via Kwamagxaki Ralo Str then Koyana Str into Njoli Rd to Njoli Square taxi rank.
- 7.1.1.5. Port Elizabeth (Origin), Port Elizabeth (Destination) ecbrcwd433(3100NP3100NP00045881)From Ngonyama taxi rank, Motherwell into Ngonyama Rd into Maku Rd into Addo Rd onto the N2 turn left to Kempston Rd off ramp up CJ Langenhoven Rd into Cape Rd into William Moffett Rd into Buffelsfontein Rd proceed till end of the Road at the Chinese Shop (Mount Pleasant) and return via the same route.
- 7.1.1.6. Njoli Square (Nelson Mandela Rural) (Origin), Johannesburg Other (Johannesburg South) (Destination) ecbrcwd444(3209UO12059J10045901)From Njoli taxi rank, Kwazakhele down Daku Rd then onto the M17 into Addo Rd onto the N2 Freeway, then onto the R67 via Whittlesea taxi rank (drop off & pick up) via Queenstown, turn onto the N6 via Aliwal North, via Rouxville, via Smithfield, via Reddersburg, via Bloemfontein, via Kroonstad, via Ventersburg then proceed to the Park Station taxi rank, Johannesburg (drop off & pick up) and return via Colesburg, onto the N9, via Noupoort, via Middelburg, via Cradock then onto the N10 via Cookhouse, via Paterson, onto the N2, into Addo Rd, onto M17 then into Daku Rd to Njoli taxi rank, Kwazakhele, Port Elizabeth.
- 7.1.1.7. Njoli Square (Nelson Mandela Rural) (Origin), Khayelitsha (Khayelitsha) (Destination) ecbrcwd443(3209UO4200P910045899)From Njoli taxi rank, Kwazakhele alond Daku Rd, into Struandale Rd, into Ntshekisa Rd, into Uitenhage Rd onto the N2, via Humansdorp, via Plettenberg Bay, Skosana taxi rank, (drop off & pick up) via Knysna, Nelson Str taxi rank (drop off & pick up) via George, Cradock Str taxi rank (drop off & pick up) via Mosselbay, Bill Jeffrey Dr taxi rank (drop off & pick up) via Riversdale, via Riviersonderend, via Swellendam, via Caledon, via Grabouw via Somerset West proceed to the Khayelitsha taxi rank, Cape Town (drop off & pick up) and return via the same route.
- 7.1.1.8. Port Elizabeth (Origin), Port Elizabeth (Destination) ecbrcwd434(3100NP3100NP00045883)From Ngonyama taxi rank, Motherwell into Ngonyama Rd into Maku Rd into Addo Rd onto the N2 turn left to city off ramp M4 turn left to Humewood then into University Rd proceed to UPE Entrance, Summerstrand (drop off only) and return via the same route.

7.1.1.9. Port Elizabeth (Origin), Port Elizabeth (Destination) - ecbrcwd435(3100NP3100NP00045884)From Ngonyama taxi rank, Motherwell into Ngonyama Rd into Maku Rd into Addo Rd onto the N2 turn left to Kempston Rd off ramp up CJ Langenhoven Rd turn left to Greenacres Shopping Complex taxi rank and return via the same Route

1) AOECWDLB1500 2) MNC 67 7211	EDISI HARDWARD JOHN 125289088	ELIZABETH, 62	REET, BLUE WATER BAY, PORT 210 PORT ELIZABETH UNCEDO I ASSOCIATION
4) not available New OL		5) 1 x 15 (Seating	)
6) PORT ELIZABETH UNCED P.O. Box 145, Main street, F	O SERVICE TAXI ASSOCIATIOI Port Elizabeth, 6001	N Gazette Number:	PE6 (21 Sep 2018)
<ul><li>7.1.) Proposed List of Routes</li><li>7.1.1.) Minibus taxi-type servious</li></ul>	се		
Motherwell into Ngon		Rd onto the N2 turn	100NP00045884)From Ngonyama taxi rank, left to Kempston Rd off ramp up CJ eturn via the same Route

- 7.1.1.2. Port Elizabeth (Origin), Port Elizabeth (Destination) ecbrcwd434(3100NP3100NP00045883)From Ngonyama taxi rank, Motherwell into Ngonyama Rd into Maku Rd into Addo Rd onto the N2 turn left to city off ramp M4 turn left to Humewood then into University Rd proceed to UPE Entrance, Summerstrand (drop off only) and return via the same route.
- 7.1.1.3. Port Elizabeth (Origin), Uitenhage (Destination) ecbrcwd429(3100NP3100L900045876)From Njoli Square taxi rank, Kwazakhele up Daku Rd, into Struandale Rd into Spondo Str into Uitenhage Rd via Despatch then join Algoa Rd turn into Drostdy Str into Constitution Rd taxi rank, Uitenhage and return via Kwamagxaki Ralo Str then Koyana Str into Njoli Rd to Njoli Square taxi rank.
- 7.1.1.4. Njoli Square (Nelson Mandela Rural) (Origin), Khayelitsha (Khayelitsha) (Destination) ecbrcwd443(3209UO4200P910045899)From Njoli taxi rank, Kwazakhele alond Daku Rd, into Struandale Rd, into Ntshekisa Rd, into Uitenhage Rd onto the N2, via Humansdorp, via Plettenberg Bay, Skosana taxi rank, (drop off & pick up) via Knysna, Nelson Str taxi rank (drop off & pick up) via George, Cradock Str taxi rank (drop off & pick up) via Mosselbay, Bill Jeffrey Dr taxi rank (drop off & pick up) via Riversdale, via Riviersonderend, via Swellendam, via Caledon, via Grabouw via Somerset West proceed to the Khayelitsha taxi rank, Cape Town (drop off & pick up) and return via the same route.
- 7.1.1.5. Njoli Square (Nelson Mandela Rural) (Origin), Johannesburg Other (Johannesburg South) (Destination) ecbrcwd444(3209UO12059J10045901)From Njoli taxi rank, Kwazakhele down Daku Rd then onto the M17 into Addo Rd onto the N2 Freeway, then onto the R67 via Whittlesea taxi rank (drop off & pick up) via Queenstown, turn onto the N6 via Aliwal North, via Rouxville, via Smithfield, via Reddersburg, via Bloemfontein, via Kroonstad, via Ventersburg then proceed to the Park Station taxi rank, Johannesburg (drop off & pick up) and return via Colesburg, onto the N9, via Noupoort, via Middelburg, via Cradock then onto the N10 via Cookhouse, via Paterson, onto the N2, into Addo Rd, onto M17 then into Daku Rd to Njoli taxi rank, Kwazakhele, Port Elizabeth.
- 7.1.1.6. Port Elizabeth (Origin), Port Elizabeth (Destination) ecbrcwd433(3100NP3100NP00045881)From Ngonyama taxi rank, Motherwell into Ngonyama Rd into Maku Rd into Addo Rd onto the N2 turn left to Kempston Rd off ramp up CJ Langenhoven Rd into Cape Rd into William Moffett Rd into Buffelsfontein Rd proceed till end of the Road at the Chinese Shop (Mount Pleasant) and return via the same route.
- 7.1.1.7. Port Elizabeth (Origin), Port Elizabeth (Destination) ecbrcwd428(3100NP3100NP00045875)From NU2 taxi rank, Motherwell turn into Ngonyama Rd, then into Maku Rd into Addo Rd into NU2, turn left to city off ramp M4 to Sidon Str into Darling Str into Govan Mbeki Ave, turn into Cawood Str, North End and return via the same route.
- 7.1.1.8. Njoli Square (Nelson Mandela Rural) (Origin), Umtata (Destination) ecbrcwd448(3209UO3100L110045905)From Njoli taxi rank, Kwazakhele down Daku Rd then onto the M17 into Addo Rd onto the N2 via Grahamstown, Raglan Str taxi rank (drop off & pick up) via Peddie taxi rank (drop off & pick up) via King William's Town, Market Square taxi rank (drop off & pick up) via Komga via Butterworth, Grubb Str taxi rank (drop off & pick up) then via Idutywa to Eagle Str taxi rank, Umtata (drop off & pick up) and return via the same route.
- 7.1.1.9. Njoli Square (Nelson Mandela Rural) (Origin), East London (Destination) ecbrcwd445(3209UO31004U10045902)From Njoli taxi rank, Kwazakhele down Daku Rd then onto the M17 into Addo Rd onto the N2 via Ncanaha onto the R72 via Alexandria taxi rank (drop off & pick up) via Kenton-on-sea taxi rank (drop off & pick up) via Port Alfred taxi rank (drop off & pick up) proceed to North Str taxi rank, East London (drop off & pick up) and return via the same route.

1) AOECWDLB1500 2) Thembisile Bonnus Maxazana 68 5507135721081 3) 50 Badela Street, Kwa-Magxaki, Port Elizabeth, 6001 PORT ELIZABETH UNCEDO SERVICE TAXI ASSOCIATION

5) 1 x 15 (Seating)

- 4) LECWDLB106854 Additional Authority
- PORT ELIZABETH UNCEDO SERVICE TAXI ASSOCIATION Gazette Number: PE6 (21 Sep 2018) P.O. Box 145, Main street, Port Elizabeth, 6001
- 7.1.) Proposed List of Routes
- 7.1.1.) Minibus taxi-type service
- 7.1.1.1. Port Elizabeth (Origin), Uitenhage (Destination) ecbrcwd429(3100NP3100L900045876)From Njoli Square taxi rank, Kwazakhele up Daku Rd, into Struandale Rd into Spondo Str into Uitenhage Rd via Despatch then join Algoa Rd turn into Drostdy Str into Constitution Rd taxi rank, Uitenhage and return via Kwamagxaki Ralo Str then Koyana Str into Njoli Rd to Njoli Square taxi rank.
- 7.1.1.2. Port Elizabeth (Origin), Port Elizabeth (Destination) ecbrcwd428(3100NP3100NP00045875)From NU2 taxi rank, Motherwell turn into Ngonyama Rd, then into Maku Rd into Addo Rd into NU2, turn left to city off ramp M4 to Sidon Str into Darling Str into Govan Mbeki Ave, turn into Cawood Str, North End and return via the same route.
- 7.1.1.3. Njoli Square (Nelson Mandela Rural) (Origin), Johannesburg Other (Johannesburg South) (Destination) ecbrcwd444(3209UO12059J10045901)From Njoli taxi rank, Kwazakhele down Daku Rd then onto the M17 into Addo Rd onto the N2 Freeway, then onto the R67 via Whittlesea taxi rank (drop off & pick up) via Queenstown, turn onto the N6 via Aliwal North, via Rouxville, via Smithfield, via Reddersburg, via Bloemfontein, via Kroonstad, via Ventersburg then proceed to the Park Station taxi rank, Johannesburg (drop off & pick up) and return via Colesburg, onto the N9, via Noupoort, via Middelburg, via Cradock then onto the N10 via Cookhouse, via Paterson, onto the N2, into Addo Rd, onto M17 then into Daku Rd to Njoli taxi rank, Kwazakhele, Port Elizabeth.
- 7.1.1.4. Njoli Square (Nelson Mandela Rural) (Origin), Khayelitsha (Khayelitsha) (Destination) ecbrcwd443(3209UO4200P910045899)From Njoli taxi rank, Kwazakhele alond Daku Rd, into Struandale Rd, into Ntshekisa Rd, into Uitenhage Rd onto the N2, via Humansdorp, via Plettenberg Bay, Skosana taxi rank, (drop off & pick up) via Knysna, Nelson Str taxi rank (drop off & pick up) via George, Cradock Str taxi rank (drop off & pick up) via Mosselbay, Bill Jeffrey Dr taxi rank (drop off & pick up) via Riversdale, via Riviersonderend, via Swellendam, via Caledon, via Grabouw via Somerset West proceed to the Khayelitsha taxi rank, Cape Town (drop off & pick up) and return via the same route.
- 7.1.1.5. Port Elizabeth (Origin), Port Elizabeth (Destination) ecbrcwd433(3100NP3100NP00045881)From Ngonyama taxi rank, Motherwell into Ngonyama Rd into Maku Rd into Addo Rd onto the N2 turn left to Kempston Rd off ramp up CJ Langenhoven Rd into Cape Rd into William Moffett Rd into Buffelsfontein Rd proceed till end of the Road at the Chinese Shop (Mount Pleasant) and return via the same route.
- 7.1.1.6. Port Elizabeth (Origin), Port Elizabeth (Destination) ecbrcwd434(3100NP3100NP00045883)From Ngonyama taxi rank, Motherwell into Ngonyama Rd into Maku Rd into Addo Rd onto the N2 turn left to city off ramp M4 turn left to Humewood then into University Rd proceed to UPE Entrance, Summerstrand (drop off only) and return via the same route.
- 7.1.1.7. Port Elizabeth (Origin), Port Elizabeth (Destination) ecbrcwd435(3100NP3100NP00045884)From Ngonyama taxi rank, Motherwell into Ngonyama Rd into Maku Rd into Addo Rd onto the N2 turn left to Kempston Rd off ramp up CJ Langenhoven Rd turn left to Greenacres Shopping Complex taxi rank and return via the same Route
- 7.2.) Current List of Routes
- 7.2.1.) Minibus taxi-type service
- 7.2.1.1. Port Elizabeth (Origin), Port Elizabeth (Destination) ecbrcwd428(3100NP3100NP00045875)From NU2 taxi rank, Motherwell turn into Ngonyama Rd, then into Maku Rd into Addo Rd into NU2, turn left to city off ramp M4 to Sidon Str into Darling Str into Govan Mbeki Ave, turn into Cawood Str, North End and return via the same route.
- 7.2.1.2. Port Elizabeth (Origin), Port Elizabeth (Destination) ecbrcwd434(3100NP3100NP00045883)From Ngonyama taxi rank, Motherwell into Ngonyama Rd into Maku Rd into Addo Rd onto the N2 turn left to city off ramp M4 turn left to Humewood then into University Rd proceed to UPE Entrance, Summerstrand (drop off only) and return via the same route.
- 7.2.1.3. Port Elizabeth (Origin), Port Elizabeth (Destination) ecbrcwd433(3100NP3100NP00045881)From Ngonyama taxi rank, Motherwell into Ngonyama Rd into Maku Rd into Addo Rd onto the N2 turn left to Kempston Rd off ramp up CJ Langenhoven Rd into Cape Rd into William Moffett Rd into Buffelsfontein Rd proceed till end of the Road at the Chinese Shop (Mount Pleasant) and return via the same route.
- 7.2.1.4. Port Elizabeth (Origin), Uitenhage (Destination) ecbrcwd429(3100NP3100L900045876)From Njoli Square taxi rank, Kwazakhele up Daku Rd, into Struandale Rd into Spondo Str into Uitenhage Rd via Despatch then join Algoa Rd turn into Drostdy Str into Constitution Rd taxi rank, Uitenhage and return via Kwamagxaki Ralo Str then Koyana Str into Njoli Rd to Njoli Square taxi rank.
- 7.2.1.5. Port Elizabeth (Origin), Port Elizabeth (Destination) ecbrcwd435(3100NP3100NP00045884)From Ngonyama taxi rank, Motherwell into Ngonyama Rd into Maku Rd into Addo Rd onto the N2 turn left to Kempston Rd off ramp up CJ Langenhoven Rd turn left to Greenacres Shopping Complex taxi rank and return via the same Route

- 7.2.1.6. Njoli Square (Nelson Mandela Rural) (Origin), Khayelitsha (Khayelitsha) (Destination) ecbrcwd443(3209UO4200P910045899)From Njoli taxi rank, Kwazakhele alond Daku Rd, into Struandale Rd, into Ntshekisa Rd, into Uitenhage Rd onto the N2, via Humansdorp, via Plettenberg Bay, Skosana taxi rank, (drop off & pick up) via Knysna, Nelson Str taxi rank (drop off & pick up) via George, Cradock Str taxi rank (drop off & pick up) via Mosselbay, Bill Jeffrey Dr taxi rank (drop off & pick up) via Riversdale, via Riviersonderend, via Swellendam, via Caledon, via Grabouw via Somerset West proceed to the Khayelitsha taxi rank, Cape Town (drop off & pick up) and return via the same route.
- 7.2.1.7. Njoli Square (Nelson Mandela Rural) (Origin), Johannesburg Other (Johannesburg South) (Destination) ecbrcwd444(3209UO12059J10045901)From Njoli taxi rank, Kwazakhele down Daku Rd then onto the M17 into Addo Rd onto the N2 Freeway, then onto the R67 via Whittlesea taxi rank (drop off & pick up) via Queenstown, turn onto the N6 via Aliwal North, via Rouxville, via Smithfield, via Reddersburg, via Bloemfontein, via Kroonstad, via Ventersburg then proceed to the Park Station taxi rank, Johannesburg (drop off & pick up) and return via Colesburg, onto the N9, via Noupoort, via Middelburg, via Cradock then onto the N10 via Cookhouse, via Paterson, onto the N2, into Addo Rd, onto M17 then into Daku Rd to Njoli taxi rank, Kwazakhele, Port Elizabeth.

1) AOECWDLB1500	2) MNCEDISI HARDWARD JOHN	3) 20 MARLA STRE	EET, BLUE WATER BAY, PORT
69	7211125289088	ELIZABETH, 621	0 PORT ELIZABETH UNCEDO
		SERVICE TAXI A	ASSOCIATION
<ol><li>not available</li></ol>	New OL	5) 1 x 15 (Seating)	
6) PORT ELIZABET	H UNCEDO SERVICE TAXI ASSOCIATION	Gazette Number:	PE6 (21 Sep 2018)
P.O. Box 145, Ma	in street, Port Elizabeth, 6001		

7.1.) Proposed List of Routes

7.1.1.) Minibus taxi-type service

- 7.1.1.1. Port Elizabeth (Origin), Port Elizabeth (Destination) ecbrcwd434(3100NP3100NP00045883)From Ngonyama taxi rank, Motherwell into Ngonyama Rd into Maku Rd into Addo Rd onto the N2 turn left to city off ramp M4 turn left to Humewood then into University Rd proceed to UPE Entrance, Summerstrand (drop off only) and return via the same route.
- 7.1.1.2. Port Elizabeth (Origin), Port Elizabeth (Destination) ecbrcwd435(3100NP3100NP00045884)From Ngonyama taxi rank, Motherwell into Ngonyama Rd into Maku Rd into Addo Rd onto the N2 turn left to Kempston Rd off ramp up CJ Langenhoven Rd turn left to Greenacres Shopping Complex taxi rank and return via the same Route
- 7.1.1.3. Port Elizabeth (Origin), Uitenhage (Destination) ecbrcwd429(3100NP3100L900045876)From Njoli Square taxi rank, Kwazakhele up Daku Rd, into Struandale Rd into Spondo Str into Uitenhage Rd via Despatch then join Algoa Rd turn into Drostdy Str into Constitution Rd taxi rank, Uitenhage and return via Kwamagxaki Ralo Str then Koyana Str into Njoli Rd to Njoli Square taxi rank.
- 7.1.1.4. Njoli Square (Nelson Mandela Rural) (Origin), Khayelitsha (Khayelitsha) (Destination) ecbrcwd443(3209UO4200P910045899)From Njoli taxi rank, Kwazakhele alond Daku Rd, into Struandale Rd, into Ntshekisa Rd, into Uitenhage Rd onto the N2, via Humansdorp, via Plettenberg Bay, Skosana taxi rank, (drop off & pick up) via Knysna, Nelson Str taxi rank (drop off & pick up) via George, Cradock Str taxi rank (drop off & pick up) via Mosselbay, Bill Jeffrey Dr taxi rank (drop off & pick up) via Riversdale, via Riviersonderend, via Swellendam, via Caledon, via Grabouw via Somerset West proceed to the Khayelitsha taxi rank, Cape Town (drop off & pick up) and return via the same route.
- 7.1.1.5. Njoli Square (Nelson Mandela Rural) (Origin), Johannesburg Other (Johannesburg South) (Destination) ecbrcwd444(3209UO12059J10045901)From Njoli taxi rank, Kwazakhele down Daku Rd then onto the M17 into Addo Rd onto the N2 Freeway, then onto the R67 via Whittlesea taxi rank (drop off & pick up) via Queenstown, turn onto the N6 via Aliwal North, via Rouxville, via Smithfield, via Reddersburg, via Bloemfontein, via Kroonstad, via Ventersburg then proceed to the Park Station taxi rank, Johannesburg (drop off & pick up) and return via Colesburg, onto the N9, via Noupoort, via Middelburg, via Cradock then onto the N10 via Cookhouse, via Paterson, onto the N2, into Addo Rd, onto M17 then into Daku Rd to Njoli taxi rank, Kwazakhele, Port Elizabeth.
- 7.1.1.6. Port Elizabeth (Origin), Port Elizabeth (Destination) ecbrcwd433(3100NP3100NP00045881)From Ngonyama taxi rank, Motherwell into Ngonyama Rd into Maku Rd into Addo Rd onto the N2 turn left to Kempston Rd off ramp up CJ Langenhoven Rd into Cape Rd into William Moffett Rd into Buffelsfontein Rd proceed till end of the Road at the Chinese Shop (Mount Pleasant) and return via the same route.
- 7.1.1.7. Port Elizabeth (Origin), Port Elizabeth (Destination) ecbrcwd428(3100NP3100NP00045875)From NU2 taxi rank, Motherwell turn into Ngonyama Rd, then into Maku Rd into Addo Rd into NU2, turn left to city off ramp M4 to Sidon Str into Darling Str into Govan Mbeki Ave, turn into Cawood Str, North End and return via the same route.
- 7.1.1.8. Njoli Square (Nelson Mandela Rural) (Origin), East London (Destination) ecbrcwd445(3209UO31004U10045902)From Njoli taxi rank, Kwazakhele down Daku Rd then onto the M17 into Addo Rd onto the N2 via Ncanaha onto the R72 via Alexandria taxi rank (drop off & pick up) via Kenton-on-sea taxi rank (drop off & pick up) via Port Alfred taxi rank (drop off

& pick up) proceed to North Str taxi rank, East London (drop off & pick up) and return via the same route.

7.1.1.9. Njoli Square (Nelson Mandela Rural) (Origin), Umtata (Destination) - ecbrcwd448(3209UO3100L110045905)From Njoli taxi rank, Kwazakhele down Daku Rd then onto the M17 into Addo Rd onto the N2 via Grahamstown, Raglan Str taxi rank (drop off & pick up) via Peddie taxi rank (drop off & pick up) via King William's Town, Market Square taxi rank (drop off & pick up) via Komga via Butterworth, Grubb Str taxi rank (drop off & pick up) then via Idutywa to Eagle Str taxi rank, Umtata (drop off & pick up) and return via the same route.

1)	AOECWDLB1500 70	2) T.V.P. GCUZE 7202155341089	,	F, SWARTKOPS VALLEY NU5, PORT 10 PORT ELIZABETH UNCEDO ASSOCIATION
4)	not available	New OL	5) 1 x 15 (Seating)	
		UNCEDO SERVICE TAXI ASSOCIATION n street, Port Elizabeth, 6001	Gazette Number:	PE6 (21 Sep 2018)

7.1.) Proposed List of Routes

7.1.1.) Minibus taxi-type service

- 7.1.1.1. Njoli Square (Nelson Mandela Rural) (Origin), Umtata (Destination) ecbrcwd448(3209UO3100L110045905)From Njoli taxi rank, Kwazakhele down Daku Rd then onto the M17 into Addo Rd onto the N2 via Grahamstown, Raglan Str taxi rank (drop off & pick up) via Peddie taxi rank (drop off & pick up) via King William's Town, Market Square taxi rank (drop off & pick up) via Komga via Butterworth, Grubb Str taxi rank (drop off & pick up) then via Idutywa to Eagle Str taxi rank, Umtata (drop off & pick up) and return via the same route.
- 7.1.1.2. Njoli Square (Nelson Mandela Rural) (Origin), East London (Destination) ecbrcwd445(3209UO31004U10045902)From Njoli taxi rank, Kwazakhele down Daku Rd then onto the M17 into Addo Rd onto the N2 via Ncanaha onto the R72 via Alexandria taxi rank (drop off & pick up) via Kenton-on-sea taxi rank (drop off & pick up) via Port Alfred taxi rank (drop off & pick up) proceed to North Str taxi rank, East London (drop off & pick up) and return via the same route.
- 7.1.1.3. Port Elizabeth (Origin), Port Elizabeth (Destination) ecbrcwd428(3100NP3100NP00045875)From NU2 taxi rank, Motherwell turn into Ngonyama Rd, then into Maku Rd into Addo Rd into NU2, turn left to city off ramp M4 to Sidon Str into Darling Str into Govan Mbeki Ave, turn into Cawood Str, North End and return via the same route.
- 7.1.1.4. Port Elizabeth (Origin), Port Elizabeth (Destination) ecbrcwd433(3100NP3100NP00045881)From Ngonyama taxi rank, Motherwell into Ngonyama Rd into Maku Rd into Addo Rd onto the N2 turn left to Kempston Rd off ramp up CJ Langenhoven Rd into Cape Rd into William Moffett Rd into Buffelsfontein Rd proceed till end of the Road at the Chinese Shop (Mount Pleasant) and return via the same route.
- 7.1.1.5. Port Elizabeth (Origin), Uitenhage (Destination) ecbrcwd429(3100NP3100L900045876)From Njoli Square taxi rank, Kwazakhele up Daku Rd, into Struandale Rd into Spondo Str into Uitenhage Rd via Despatch then join Algoa Rd turn into Drostdy Str into Constitution Rd taxi rank, Uitenhage and return via Kwamagxaki Ralo Str then Koyana Str into Njoli Rd to Njoli Square taxi rank.
- 7.1.1.6. Njoli Square (Nelson Mandela Rural) (Origin), Johannesburg Other (Johannesburg South) (Destination) ecbrcwd444(3209UO12059J10045901)From Njoli taxi rank, Kwazakhele down Daku Rd then onto the M17 into Addo Rd onto the N2 Freeway, then onto the R67 via Whittlesea taxi rank (drop off & pick up) via Queenstown, turn onto the N6 via Aliwal North, via Rouxville, via Smithfield, via Reddersburg, via Bloemfontein, via Kroonstad, via Ventersburg then proceed to the Park Station taxi rank, Johannesburg (drop off & pick up) and return via Colesburg, onto the N9, via Noupoort, via Middelburg, via Cradock then onto the N10 via Cookhouse, via Paterson, onto the N2, into Addo Rd, onto M17 then into Daku Rd to Njoli taxi rank, Kwazakhele, Port Elizabeth.
- 7.1.1.7. Njoli Square (Nelson Mandela Rural) (Origin), Khayelitsha (Khayelitsha) (Destination) ecbrcwd443(3209UO4200P910045899)From Njoli taxi rank, Kwazakhele alond Daku Rd, into Struandale Rd, into Ntshekisa Rd, into Uitenhage Rd onto the N2, via Humansdorp, via Plettenberg Bay, Skosana taxi rank, (drop off & pick up) via Knysna, Nelson Str taxi rank (drop off & pick up) via George, Cradock Str taxi rank (drop off & pick up) via Mosselbay, Bill Jeffrey Dr taxi rank (drop off & pick up) via Riversdale, via Riviersonderend, via Swellendam, via Caledon, via Grabouw via Somerset West proceed to the Khayelitsha taxi rank, Cape Town (drop off & pick up) and return via the same route.
- 7.1.1.8. Port Elizabeth (Origin), Port Elizabeth (Destination) ecbrcwd435(3100NP3100NP00045884)From Ngonyama taxi rank, Motherwell into Ngonyama Rd into Maku Rd into Addo Rd onto the N2 turn left to Kempston Rd off ramp up CJ Langenhoven Rd turn left to Greenacres Shopping Complex taxi rank and return via the same Route
- 7.1.1.9. Port Elizabeth (Origin), Port Elizabeth (Destination) ecbrcwd434(3100NP3100NP00045883)From Ngonyama taxi rank, Motherwell into Ngonyama Rd into Maku Rd into Addo Rd onto the N2 turn left to city off ramp M4 turn left to Humewood then into University Rd proceed to UPE Entrance, Summerstrand (drop off only) and return via the same route.

1) AOECWDLB1500	2)	MNCEDISI HARDWARD JOHN
72		7211125289088

 3) 20 MARLA STREET, BLUE WATER BAY, PORT ELIZABETH, 6210 PORT ELIZABETH UNCEDO SERVICE TAXI ASSOCIATION
 5) 1 x 15 (Section)

4) not available New OL

5) 1 x 15 (Seating) TAXLASSOCIATION Constantion

6) PORT ELIZABETH UNCEDO SERVICE TAXI ASSOCIATION Gazette Number: PE6 (21 Sep 2018) P.O. Box 145, Main street, Port Elizabeth, 6001

7.1.) Proposed List of Routes

- 7.1.1.) Minibus taxi-type service
- 7.1.1.1. Port Elizabeth (Origin), Port Elizabeth (Destination) ecbrcwd435(3100NP3100NP00045884)From Ngonyama taxi rank, Motherwell into Ngonyama Rd into Maku Rd into Addo Rd onto the N2 turn left to Kempston Rd off ramp up CJ Langenhoven Rd turn left to Greenacres Shopping Complex taxi rank and return via the same Route
- 7.1.1.2. Port Elizabeth (Origin), Port Elizabeth (Destination) ecbrcwd434(3100NP3100NP00045883)From Ngonyama taxi rank, Motherwell into Ngonyama Rd into Maku Rd into Addo Rd onto the N2 turn left to city off ramp M4 turn left to Humewood then into University Rd proceed to UPE Entrance, Summerstrand (drop off only) and return via the same route.
- 7.1.1.3. Njoli Square (Nelson Mandela Rural) (Origin), Khayelitsha (Khayelitsha) (Destination) ecbrcwd443(3209UO4200P910045899)From Njoli taxi rank, Kwazakhele alond Daku Rd, into Struandale Rd, into Ntshekisa Rd, into Uitenhage Rd onto the N2, via Humansdorp, via Plettenberg Bay, Skosana taxi rank, (drop off & pick up) via Knysna, Nelson Str taxi rank (drop off & pick up) via George, Cradock Str taxi rank (drop off & pick up) via Mosselbay, Bill Jeffrey Dr taxi rank (drop off & pick up) via Riversdale, via Riviersonderend, via Swellendam, via Caledon, via Grabouw via Somerset West proceed to the Khayelitsha taxi rank, Cape Town (drop off & pick up) and return via the same route.
- 7.1.1.4. Njoli Square (Nelson Mandela Rural) (Origin), Johannesburg Other (Johannesburg South) (Destination) ecbrcwd444(3209UO12059J10045901)From Njoli taxi rank, Kwazakhele down Daku Rd then onto the M17 into Addo Rd onto the N2 Freeway, then onto the R67 via Whittlesea taxi rank (drop off & pick up) via Queenstown, turn onto the N6 via Aliwal North, via Rouxville, via Smithfield, via Reddersburg, via Bloemfontein, via Kroonstad, via Ventersburg then proceed to the Park Station taxi rank, Johannesburg (drop off & pick up) and return via Colesburg, onto the N9, via Noupoort, via Middelburg, via Cradock then onto the N10 via Cookhouse, via Paterson, onto the N2, into Addo Rd, onto M17 then into Daku Rd to Njoli taxi rank, Kwazakhele, Port Elizabeth.
- 7.1.1.5. Port Elizabeth (Origin), Uitenhage (Destination) ecbrcwd429(3100NP3100L900045876)From Njoli Square taxi rank, Kwazakhele up Daku Rd, into Struandale Rd into Spondo Str into Uitenhage Rd via Despatch then join Algoa Rd turn into Drostdy Str into Constitution Rd taxi rank, Uitenhage and return via Kwamagxaki Ralo Str then Koyana Str into Njoli Rd to Njoli Square taxi rank.
- 7.1.1.6. Port Elizabeth (Origin), Port Elizabeth (Destination) ecbrcwd433(3100NP3100NP00045881)From Ngonyama taxi rank, Motherwell into Ngonyama Rd into Maku Rd into Addo Rd onto the N2 turn left to Kempston Rd off ramp up CJ Langenhoven Rd into Cape Rd into William Moffett Rd into Buffelsfontein Rd proceed till end of the Road at the Chinese Shop (Mount Pleasant) and return via the same route.
- 7.1.1.7. Port Elizabeth (Origin), Port Elizabeth (Destination) ecbrcwd428(3100NP3100NP00045875)From NU2 taxi rank, Motherwell turn into Ngonyama Rd, then into Maku Rd into Addo Rd into NU2, turn left to city off ramp M4 to Sidon Str into Darling Str into Govan Mbeki Ave, turn into Cawood Str, North End and return via the same route.
- 7.1.1.8. Njoli Square (Nelson Mandela Rural) (Origin), East London (Destination) ecbrcwd445(3209UO31004U10045902)From Njoli taxi rank, Kwazakhele down Daku Rd then onto the M17 into Addo Rd onto the N2 via Ncanaha onto the R72 via Alexandria taxi rank (drop off & pick up) via Kenton-on-sea taxi rank (drop off & pick up) via Port Alfred taxi rank (drop off & pick up) proceed to North Str taxi rank, East London (drop off & pick up) and return via the same route.
- 7.1.1.9. Njoli Square (Nelson Mandela Rural) (Origin), Umtata (Destination) ecbrcwd448(3209UO3100L110045905)From Njoli taxi rank, Kwazakhele down Daku Rd then onto the M17 into Addo Rd onto the N2 via Grahamstown, Raglan Str taxi rank (drop off & pick up) via Peddie taxi rank (drop off & pick up) via King William's Town, Market Square taxi rank (drop off & pick up) via Komga via Butterworth, Grubb Str taxi rank (drop off & pick up) then via Idutywa to Eagle Str taxi rank, Umtata (drop off & pick up) and return via the same route.

<ol> <li>AOECWDLB1500 2) African Renaissance Supplies</li></ol>	<ol> <li>3) PO BOX 8021, SCHAUDERVILLE, PORT ELIZABETH,</li></ol>
75 200503547923 <li>not available New OL</li> <li>6)</li>	6060 <li>5) 1 x 21 (Seating)</li> <li>Gazette Number: PE6 (21 Sep 2018)</li>
<ul><li>7.1.) Proposed List of Routes</li><li>7.1.1.) Charter service</li></ul>	

7.1.1.1. Nelson Mandela Metropolitan area (Origin), Nelson Mandela Metropolitan area (Destination) -

ECBRCWDCHART001(3100P03100P000128167)FROM POINTS SITUATED WITHIN THE NELSON MANDELA METROPOLITAN AREA OF PORT ELIZABETH TO POINTS SITUATED WITHIN THE REPUBLIC OF SOUTH AFRICA AND RETURN.

1) AOECWDLB1500 2) M E PAYI 5604015839081 76	3) 46 NGADLA STREET, NU 9 MOTHERWELL, PORT ELIZABETH, 6211 PORT ELIZABETH UNCEDO SERVICE TAXI ASSOCIATION
<ol> <li>LECWDLB107797 Additional Authority</li> <li>6)</li> </ol>	5) 1 x 15 (Seating) Gazette Number: PE6 (21 Sep 2018)
7.1.) Proposed List of Routes	

7.1.1.) Minibus taxi-type service

- 7.1.1.1. Njoli Square (Nelson Mandela Rural) (Origin), East London (Destination) ecbrcwd445(3209UO31004U10045902)From Njoli taxi rank, Kwazakhele down Daku Rd then onto the M17 into Addo Rd onto the N2 via Ncanaha onto the R72 via Alexandria taxi rank (drop off & pick up) via Kenton-on-sea taxi rank (drop off & pick up) via Port Alfred taxi rank (drop off & pick up) proceed to North Str taxi rank, East London (drop off & pick up) and return via the same route.
- 7.1.1.2. Njoli Square (Nelson Mandela Rural) (Origin), Umtata (Destination) ecbrcwd448(3209UO3100L110045905)From Njoli taxi rank, Kwazakhele down Daku Rd then onto the M17 into Addo Rd onto the N2 via Grahamstown, Raglan Str taxi rank (drop off & pick up) via Peddie taxi rank (drop off & pick up) via King William's Town, Market Square taxi rank (drop off & pick up) via Komga via Butterworth, Grubb Str taxi rank (drop off & pick up) then via Idutywa to Eagle Str taxi rank, Umtata (drop off & pick up) and return via the same route.
- 7.1.1.3. Port Elizabeth (Origin), Uitenhage (Destination) ecbrcwd429(3100NP3100L900045876)From Njoli Square taxi rank, Kwazakhele up Daku Rd, into Struandale Rd into Spondo Str into Uitenhage Rd via Despatch then join Algoa Rd turn into Drostdy Str into Constitution Rd taxi rank, Uitenhage and return via Kwamagxaki Ralo Str then Koyana Str into Njoli Rd to Njoli Square taxi rank.
- 7.1.1.4. Port Elizabeth (Origin), Port Elizabeth (Destination) ecbrcwd428(3100NP3100NP00045875)From NU2 taxi rank, Motherwell turn into Ngonyama Rd, then into Maku Rd into Addo Rd into NU2, turn left to city off ramp M4 to Sidon Str into Darling Str into Govan Mbeki Ave, turn into Cawood Str, North End and return via the same route.
- 7.1.1.5. Njoli Square (Nelson Mandela Rural) (Origin), Khayelitsha (Khayelitsha) (Destination) ecbrcwd443(3209UO4200P910045899)From Njoli taxi rank, Kwazakhele alond Daku Rd, into Struandale Rd, into Ntshekisa Rd, into Uitenhage Rd onto the N2, via Humansdorp, via Plettenberg Bay, Skosana taxi rank, (drop off & pick up) via Knysna, Nelson Str taxi rank (drop off & pick up) via George, Cradock Str taxi rank (drop off & pick up) via Mosselbay, Bill Jeffrey Dr taxi rank (drop off & pick up) via Riversdale, via Riviersonderend, via Swellendam, via Caledon, via Grabouw via Somerset West proceed to the Khayelitsha taxi rank, Cape Town (drop off & pick up) and return via the same route.
- 7.1.1.6. Njoli Square (Nelson Mandela Rural) (Origin), Johannesburg Other (Johannesburg South) (Destination) ecbrcwd444(3209UO12059J10045901)From Njoli taxi rank, Kwazakhele down Daku Rd then onto the M17 into Addo Rd onto the N2 Freeway, then onto the R67 via Whittlesea taxi rank (drop off & pick up) via Queenstown, turn onto the N6 via Aliwal North, via Rouxville, via Smithfield, via Reddersburg, via Bloemfontein, via Kroonstad, via Ventersburg then proceed to the Park Station taxi rank, Johannesburg (drop off & pick up) and return via Colesburg, onto the N9, via Noupoort, via Middelburg, via Cradock then onto the N10 via Cookhouse, via Paterson, onto the N2, into Addo Rd, onto M17 then into Daku Rd to Njoli taxi rank, Kwazakhele, Port Elizabeth.
- 7.1.1.7. Port Elizabeth (Origin), Port Elizabeth (Destination) ecbrcwd434(3100NP3100NP00045883)From Ngonyama taxi rank, Motherwell into Ngonyama Rd into Maku Rd into Addo Rd onto the N2 turn left to city off ramp M4 turn left to Humewood then into University Rd proceed to UPE Entrance, Summerstrand (drop off only) and return via the same route.
- 7.1.1.8. Port Elizabeth (Origin), Port Elizabeth (Destination) ecbrcwd433(3100NP3100NP00045881)From Ngonyama taxi rank, Motherwell into Ngonyama Rd into Maku Rd into Addo Rd onto the N2 turn left to Kempston Rd off ramp up CJ Langenhoven Rd into Cape Rd into William Moffett Rd into Buffelsfontein Rd proceed till end of the Road at the Chinese Shop (Mount Pleasant) and return via the same route.
- 7.1.1.9. Port Elizabeth (Origin), Port Elizabeth (Destination) ecbrcwd435(3100NP3100NP00045884)From Ngonyama taxi rank, Motherwell into Ngonyama Rd into Maku Rd into Addo Rd onto the N2 turn left to Kempston Rd off ramp up CJ Langenhoven Rd turn left to Greenacres Shopping Complex taxi rank and return via the same Route

#### 7.2.) Current List of Routes

- 7.2.1.) Minibus taxi-type service
- 7.2.1.1. Njoli Square (Nelson Mandela Rural) (Origin), Johannesburg Other (Johannesburg South) (Destination) -

ecbrcwd444(3209UO12059J10045901)From Njoli taxi rank, Kwazakhele down Daku Rd then onto the M17 into Addo Rd onto the N2 Freeway, then onto the R67 via Whittlesea taxi rank (drop off & pick up) via Queenstown, turn onto the N6 via Aliwal North, via Rouxville, via Smithfield, via Reddersburg, via Bloemfontein, via Kroonstad, via Ventersburg then proceed to the Park Station taxi rank, Johannesburg (drop off & pick up) and return via Colesburg, onto the N9, via Noupoort, via Middelburg, via Cradock then onto the N10 via Cookhouse, via Paterson, onto the N2, into Addo Rd, onto M17 then into Daku Rd to Njoli taxi rank, Kwazakhele, Port Elizabeth.

- 7.2.1.2. Njoli Square (Nelson Mandela Rural) (Origin), Khayelitsha (Khayelitsha) (Destination) ecbrcwd443(3209UO4200P910045899)From Njoli taxi rank, Kwazakhele alond Daku Rd, into Struandale Rd, into Ntshekisa Rd, into Uitenhage Rd onto the N2, via Humansdorp, via Plettenberg Bay, Skosana taxi rank, (drop off & pick up) via Knysna, Nelson Str taxi rank (drop off & pick up) via George, Cradock Str taxi rank (drop off & pick up) via Mosselbay, Bill Jeffrey Dr taxi rank (drop off & pick up) via Riversdale, via Riviersonderend, via Swellendam, via Caledon, via Grabouw via Somerset West proceed to the Khayelitsha taxi rank, Cape Town (drop off & pick up) and return via the same route.
- 7.2.1.3. Port Elizabeth (Origin), Port Elizabeth (Destination) ecbrcwd435(3100NP3100NP00045884)From Ngonyama taxi rank, Motherwell into Ngonyama Rd into Maku Rd into Addo Rd onto the N2 turn left to Kempston Rd off ramp up CJ Langenhoven Rd turn left to Greenacres Shopping Complex taxi rank and return via the same Route
- 7.2.1.4. Port Elizabeth (Origin), Uitenhage (Destination) ecbrcwd429(3100NP3100L900045876)From Njoli Square taxi rank, Kwazakhele up Daku Rd, into Struandale Rd into Spondo Str into Uitenhage Rd via Despatch then join Algoa Rd turn into Drostdy Str into Constitution Rd taxi rank, Uitenhage and return via Kwamagxaki Ralo Str then Koyana Str into Njoli Rd to Njoli Square taxi rank.
- 7.2.1.5. Port Elizabeth (Origin), Port Elizabeth (Destination) ecbrcwd433(3100NP3100NP00045881)From Ngonyama taxi rank, Motherwell into Ngonyama Rd into Maku Rd into Addo Rd onto the N2 turn left to Kempston Rd off ramp up CJ Langenhoven Rd into Cape Rd into William Moffett Rd into Buffelsfontein Rd proceed till end of the Road at the Chinese Shop (Mount Pleasant) and return via the same route.
- 7.2.1.6. Port Elizabeth (Origin), Port Elizabeth (Destination) ecbrcwd434(3100NP3100NP00045883)From Ngonyama taxi rank, Motherwell into Ngonyama Rd into Maku Rd into Addo Rd onto the N2 turn left to city off ramp M4 turn left to Humewood then into University Rd proceed to UPE Entrance, Summerstrand (drop off only) and return via the same route.
- 7.2.1.7. Port Elizabeth (Origin), Port Elizabeth (Destination) ecbrcwd428(3100NP3100NP00045875)From NU2 taxi rank, Motherwell turn into Ngonyama Rd, then into Maku Rd into Addo Rd into NU2, turn left to city off ramp M4 to Sidon Str into Darling Str into Govan Mbeki Ave, turn into Cawood Str, North End and return via the same route.

 1) AOECWDLB1500 77	2) African Renaissance Supplies 200503547923	3) PO BOX 8021, 6060	SCHAUDERVILLE, PORT ELIZABETH,
4) not available	New OL	5) 1 x 21 (Seating)	
6)		Gazette Number:	PE6 (21 Sep 2018)
7.1.) Proposed List o	f Routes		
7.1.1.) Charter service	ce		
ECBRCWDO		VI POINTS SITUATE	
1) AOECWDLB1500 78	2) CRAIG PETER MILES 7806235054080	3) 2 Rene , Close,	Cotswold, PORT ELIZABETH, 6045
4) not available	New OL	5) 1 x 4 (Seating)	
6)		Gazette Number:	PE6 (21 Sep 2018)
7.1.) Proposed List or	f Routes		
7.1.1.) Metered taxi			
	ration - FROM POINTS SITUATED WITHIN TO POINTS SITUATED WITHIN THE PRO		

ELIZABETH TO POINTS STUATED WITHIN THE PROVINCE OF THE EASTERN CAPE AND RETURN. -ECBRCWDMCAB002(ECECBRCWDMCAB0128722)FROM POINTS SITUATED WITHIN THE NELSON MANDELA METROPOLITAN AREA OF PORT ELIZABETH TO POINTS SITUATED WITHIN THE PROVINCE OF THE EASTERN CAPE AND RETURN.

- 1) AOECWDLB1500 2) V.E. MNTANGA 7810045256083 84
- 4) not available New OL
- 6) PORT ELIZABETH AND DISTRICTS TAXI ASSOCIATION 801 CORNER HOUSE, MAIN STREET, PORT ELIZABETH, 6001
- 7.1.) Proposed List of Routes
- 7.1.1.) Minibus taxi-type service

- 3) 170 MGWAQA STREET, MOTHERWELL, PORT ELIZABETH, 6001 PORT ELIZABETH AND DISTRICTS TAXI ASSOCIATION
- 5) 1 x 15 (Seating)

Gazette Number: PE6 (21 Sep 2018)

- BETH,
- 7.1.1.1. Njoli Square (Nelson Mandela Rural) (Origin), Griffin Street Taxi Rank (Port Elizabeth) (Destination) ecbrcwd021(3209UO320AG900045298)From Njoli Square, Kwazakhele along Njoli Rd into Ntshekisa Str into Commercial Rd, Govan Mbeki Ave to Griffen Str Taxi Rank and return via Holland Str into Govan Mbeki

Ave onto Settlers Freeway into Burman Road into Old Grahamstown Rd into Ferguson via Mendi Rd into Ngesi str into Ntshekisa Rd into Njoli Road to Njoli Square,Kwazakhele.

- 7.1.1.2. NJOLI (Kwazakhele) (Origin), Engcobo (Destination) ecbrcwd058(332GEE31005D10045362)From Singlemen's Quarters taxi rank, Njoli rd, Kwazakhele into Ntshekisa Str into Ferguson Rd into old Grahamstown Rdn into Baxter Rd into Burman Rd onto N2 via Nanaga via Grahamstown, via Fort Beaufort via Seymour via Whittlesea via Queenstown via Cofimvaba to Engcobo High str taxi rank (pick up & drop off) and return via the same route.
- 7.1.1.3. NJOLI (Kwazakhele) (Origin), Durban Metro (Destination) ecbrcwd056(332GEE21004R10045359)From Singlemen's Quarters taxi rank, Njoli Rd, Kwazakhele into Ntshekisa Str into Ferguson Rd into old Grahamstown rd onto N2 via Nanaga via Grahamstown via Peddie via King William's Town via Komga via Butterworth (drop off) via Idutywa (drop off), via Umtata Main rank, York rd (drop off & pick up) via Qumbu (drop off) via Mount Frere via Mount Ayliff via Kokstad via Hardin via Port Shepstone via Empangeni to Beria Str taxi rank, Durban (pick up & drop off) and return via the same route.
- 7.1.1.4. GOVAN MBEKI (PE-Central) (Origin), UPE (Urban) (Nelson Mandela Rural) (Destination) ecbrcwd042(332AG83209UN00045342)From Griffen str taxi rank, Holland Str into Govan Mbeki Ave onto Settlers freeway into Humewood Dr into 2nd Ave into College Campus, into 3rd Ave into Erasmus dr into Admirelity Dr into University Drive and turn at UPE Entrance and return via the same route.
- 7.1.1.5. Griffin Street Taxi Rank (Port Elizabeth) (Origin), East London (Destination) ecbrcwd055(320AG931004U10045358)From Griffen Str taxi rank Holland Str into Govan Mbeki Avenue onto Settlers Freeway, N2 north via Colchester, via Grahamstown, via Beaufort Street taxi rank (drop off) via Peddie taxi rank (drop off) to Cathcart Str taxi rank, King William's Town (pick up & drop off) proceed onto N2 to Mdantsane, Qumza High Way taxi rank, East London (pick up & drop off) and return via the same route.
- 7.1.1.6. NU6 Motherwell (Nelson Mandela Rural) (Origin), Griffin Street Taxi Rank (Port Elizabeth) (Destination) ecbrcwd038(3209UR320AG900045315)From NU6 taxi rank, Weza Str, Motherwell into Nzunga Str onto M17 into old Grahamstown Rd through Swartkops, onto N2 freeway through to Griffen Str taxi rank and return via M17 into Nzunga Str into Weza Str into Nyara str into Kaulela Str into Tyityaba Str into Nkcembe Str to Xhama str taxi rank, N12, Motherwell.
- 7.1.1.7. GOVAN MBEKI (PE-Central) (Origin), UPE (Urban) (Nelson Mandela Rural) (Destination) ecbrcwd041(332AG83209UN00045341)From Griffen str taxi rank, Holland Str into Govan Mbeki Ave onto Settlers Freeway into Humewood Dr into Admirelity Dr into University Dr and turn at UPE Entrance and return via the same route.
- 7.1.1.8. KwaNoxolo (Nelson Mandela Rural) (Origin), Griffin Street Taxi Rank (Port Elizabeth) (Destination) ecbrcwd032(320079320AG900045309)From KwaNoxolo Township taxi rank into old Uitenhage Rd through Kleinskool, Main Rd, Missionvale into Uitenhage Rd into Commercial Rd, into Govan Mbeki Ave into Griffen Str taxi rank and return via Holland str onto Settlers Freeway into Commercial Rd into Uitenhage Rd, Main Rd, Missionvale, Kleinskool to KwaNoxolo taxi rank.
- 7.1.1.9. Griffin Street Taxi Rank (Port Elizabeth) (Origin), Humansdorp (Destination) ecbrcwd062(320AG931008810045366)From Griffin Str taxi rank Holland Str into Govan Mbeki Ave onto Settlers Freeway, onto N2 via R330 to Hankey Main Rd taxi rank (pick up & drop off) proceed R330 to Meerblock taxi rank, Jeffreys Bay (pick up & drop off) back onto R330 onto R102 to Humansdorp taxi rank (pick up & drop off) and return via R102 onto N2 to Griffen Str taxi rank, Port Elizabeth.

1)	AOECWDLB1501	2) LAURENCE SIM	NIKIWE GWANISHENI 3)	30B BENSCHO	EMAN AVENUE, P	INE LANDS, PORT
	06	8203155764089		ELIZABETH, 60	000	
4)	not available	New OL	5)	1 x 4 (Seating)		
6)			Ga	zette Number:	PE6 (21 Sep 2018	3)

7.1.) Proposed List of Routes

## 7.1.1.) Metered taxi

7.1.1.1. Area of Operation - FROM POINTS SITUATED WITHIN THE NELSON MANDELA METROPOLITAN AREA OF PORT ELIZABETH TO POINTS SITUATED WITHIN THE PROVINCE OF THE EASTERN CAPE AND RETURN. -ECBRCWDMCAB002(ECECBRCWDMCAB0128722)FROM POINTS SITUATED WITHIN THE NELSON MANDELA METROPOLITAN AREA OF PORT ELIZABETH TO POINTS SITUATED WITHIN THE PROVINCE OF THE EASTERN CAPE AND RETURN.

1) AOECWDLB1501 07	2) T.D. Mgidi 8012135548086	<ol> <li>3) 116 Gotyiba Str 6211</li> </ol>	eet, Nu 11 Motherwell, Port Elizabeth,
<ol> <li>4) not available</li> <li>6)</li> </ol>	New OL	5) 1 x 15 (Seating) Gazette Number:	
7.1.) Proposed List o	of Routes		. 20(21:000 2010)
7.1.1.) Charter service			
ECBRCWD		M POINTS SITUATE	
 1) AOECWDLB1501 08	2) VUYOKAZI MAGXAGXA 79072202820	8 <b>0</b> ) 35 Frank landm 6070	an street, Fairview, PORT ELIZABETH,
4) not available	New OL	5) 1 x 4 (Seating)	
6)		Gazette Number:	PE6 (21 Sep 2018)
<ul><li>7.1.) Proposed List o</li><li>7.1.1.) Metered taxi</li></ul>	of Routes		
ELIZABETH ECBRCWDI	Aration - FROM POINTS SITUATED WITHIN I TO POINTS SITUATED WITHIN THE PRO MCAB002(ECECBRCWDMCAB0128722)FF LITAN AREA OF PORT ELIZABETH TO PO RETURN.	VINCE OF THE EAR ROM POINTS SITUA	STERN CAPE AND RETURN ATED WITHIN THE NELSON MANDELA
1) AOECWDLB1501 09	2) PB Goqoza 6008295639089		scent, Kwa-Magxaki, Port Elizabeth, ZABETH UNCEDO SERVICE TAXI
4) not available	New OL	5) 1 x 15 (Seating)	
	H UNCEDO SERVICE TAXI ASSOCIATION in street, Port Elizabeth, 6001	Gazette Number:	PE6 (21 Sep 2018)
7.1.) Proposed List o	of Routes		
7.1.1.) Minibus taxi-t	type service		
Motherwell i	th (Origin), Port Elizabeth (Destination) - ecl into Ngonyama Rd into Maku Rd into Addo F en Rd turn left to Greenacres Shopping Com	Rd onto the N2 turn I	
Motherwell i		Rd onto the N2 turn I	100NP00045883)From Ngonyama taxi rank, eft to city off ramp M4 turn left to Humewood nly) and return via the same route.
ecbrcwd443 Ntshekisa R up) via Knys Mosselbay,	sna, Nelson Str taxi rank (drop off & pick up) Bill Jeffrey Dr taxi rank (drop off & pick up) v v via Somerset West proceed to the Khayelii	ank, Kwazakhele alo ansdorp, via Plettenk via George, Cradoc via Riversdale, via Ri	ond Daku Rd, into Struandale Rd, into berg Bay, Skosana taxi rank, (drop off & pick
ecbrcwd444 onto the N2	e (Nelson Mandela Rural) (Origin), Johannes (3209UO12059J10045901)From Njoli taxi ra Freeway, then onto the R67 via Whittlesea orth, via Rouxville, via Smithfield, via Redde	ank, Kwazakhele dov taxi rank (drop off &	wn Daku Rd then onto the M17 into Addo Rd pick up) via Queenstown, turn onto the N6

proceed to the Park Station taxi rank, Johannesburg (drop off & pick up) and return via Colesburg, onto the N9, via Noupoort, via Middelburg, via Cradock then onto the N10 via Cookhouse, via Paterson, onto the N2, into Addo Rd, onto M17 then into Daku Rd to Njoli taxi rank, Kwazakhele, Port Elizabeth.

- 7.1.1.5. Port Elizabeth (Origin), Port Elizabeth (Destination) ecbrcwd428(3100NP3100NP00045875)From NU2 taxi rank, Motherwell turn into Ngonyama Rd, then into Maku Rd into Addo Rd into NU2, turn left to city off ramp M4 to Sidon Str into Darling Str into Govan Mbeki Ave, turn into Cawood Str, North End and return via the same route.
- 7.1.1.6. Port Elizabeth (Origin), Uitenhage (Destination) ecbrcwd429(3100NP3100L900045876)From Njoli Square taxi rank, Kwazakhele up Daku Rd, into Struandale Rd into Spondo Str into Uitenhage Rd via Despatch then join Algoa Rd turn into Drostdy Str into Constitution Rd taxi rank, Uitenhage and return via Kwamagxaki Ralo Str then Koyana Str into Njoli Rd to Njoli Square taxi rank.
- 7.1.1.7. Port Elizabeth (Origin), Port Elizabeth (Destination) ecbrcwd433(3100NP3100NP00045881)From Ngonyama taxi rank, Motherwell into Ngonyama Rd into Maku Rd into Addo Rd onto the N2 turn left to Kempston Rd off ramp up CJ Langenhoven Rd into Cape Rd into William Moffett Rd into Buffelsfontein Rd proceed till end of the Road at the Chinese Shop (Mount Pleasant) and return via the same route.
- 7.1.1.8. Njoli Square (Nelson Mandela Rural) (Origin), East London (Destination) ecbrcwd445(3209UO31004U10045902)From Njoli taxi rank, Kwazakhele down Daku Rd then onto the M17 into Addo Rd onto the N2 via Ncanaha onto the R72 via Alexandria taxi rank (drop off & pick up) via Kenton-on-sea taxi rank (drop off & pick up) via Port Alfred taxi rank (drop off & pick up) proceed to North Str taxi rank, East London (drop off & pick up) and return via the same route.
- 7.1.1.9. Njoli Square (Nelson Mandela Rural) (Origin), Umtata (Destination) ecbrcwd448(3209UO3100L110045905)From Njoli taxi rank, Kwazakhele down Daku Rd then onto the M17 into Addo Rd onto the N2 via Grahamstown, Raglan Str taxi rank (drop off & pick up) via Peddie taxi rank (drop off & pick up) via King William's Town, Market Square taxi rank (drop off & pick up) via Komga via Butterworth, Grubb Str taxi rank (drop off & pick up) then via Idutywa to Eagle Str taxi rank, Umtata (drop off & pick up) and return via the same route.
- 1) AOECWDLB15012) NS Nzuzo 6606060548086<br/>133) 165 Skefile Str, Zwide, Port Elizabeth, 6201 PORT<br/>ELIZABETH UNCEDO SERVICE TAXI ASSOCIATION4) not availableNew OL5) 1 x 15 (Seating)
- 6) PORT ELIZABETH UNCEDO SERVICE TAXI ASSOCIATION Gazette Number: PE6 (21 Sep 2018) P.O. Box 145, Main street, Port Elizabeth, 6001
- 7.1.) Proposed List of Routes
- 7.1.1.) Minibus taxi-type service
- 7.1.1.1. Njoli Square (Nelson Mandela Rural) (Origin), Umtata (Destination) ecbrcwd448(3209UO3100L110045905)From Njoli taxi rank, Kwazakhele down Daku Rd then onto the M17 into Addo Rd onto the N2 via Grahamstown, Raglan Str taxi rank (drop off & pick up) via Peddie taxi rank (drop off & pick up) via King William's Town, Market Square taxi rank (drop off & pick up) via Komga via Butterworth, Grubb Str taxi rank (drop off & pick up) then via Idutywa to Eagle Str taxi rank, Umtata (drop off & pick up) and return via the same route.
- 7.1.1.2. Njoli Square (Nelson Mandela Rural) (Origin), East London (Destination) ecbrcwd445(3209UO31004U10045902)From Njoli taxi rank, Kwazakhele down Daku Rd then onto the M17 into Addo Rd onto the N2 via Ncanaha onto the R72 via Alexandria taxi rank (drop off & pick up) via Kenton-on-sea taxi rank (drop off & pick up) via Port Alfred taxi rank (drop off & pick up) proceed to North Str taxi rank, East London (drop off & pick up) and return via the same route.
- 7.1.1.3. Port Elizabeth (Origin), Port Elizabeth (Destination) ecbrcwd428(3100NP3100NP00045875)From NU2 taxi rank, Motherwell turn into Ngonyama Rd, then into Maku Rd into Addo Rd into NU2, turn left to city off ramp M4 to Sidon Str into Darling Str into Govan Mbeki Ave, turn into Cawood Str, North End and return via the same route.
- 7.1.1.4. Port Elizabeth (Origin), Uitenhage (Destination) ecbrcwd429(3100NP3100L900045876)From Njoli Square taxi rank, Kwazakhele up Daku Rd, into Struandale Rd into Spondo Str into Uitenhage Rd via Despatch then join Algoa Rd turn into Drostdy Str into Constitution Rd taxi rank, Uitenhage and return via Kwamagxaki Ralo Str then Koyana Str into Njoli Rd to Njoli Square taxi rank.
- 7.1.1.5. Njoli Square (Nelson Mandela Rural) (Origin), Johannesburg Other (Johannesburg South) (Destination) ecbrcwd444(3209UO12059J10045901)From Njoli taxi rank, Kwazakhele down Daku Rd then onto the M17 into Addo Rd onto the N2 Freeway, then onto the R67 via Whittlesea taxi rank (drop off & pick up) via Queenstown, turn onto the N6 via Aliwal North, via Rouxville, via Smithfield, via Reddersburg, via Bloemfontein, via Kroonstad, via Ventersburg then proceed to the Park Station taxi rank, Johannesburg (drop off & pick up) and return via Colesburg, onto the N9, via Noupoort, via Middelburg, via Cradock then onto the N10 via Cookhouse, via Paterson, onto the N2, into Addo Rd, onto M17 then into Daku Rd to Njoli taxi rank, Kwazakhele, Port Elizabeth.
- 7.1.1.6. Njoli Square (Nelson Mandela Rural) (Origin), Khayelitsha (Khayelitsha) (Destination) ecbrcwd443(3209UO4200P910045899)From Njoli taxi rank, Kwazakhele alond Daku Rd, into Struandale Rd, into

Ntshekisa Rd, into Uitenhage Rd onto the N2, via Humansdorp, via Plettenberg Bay, Skosana taxi rank, (drop off & pick up) via Knysna, Nelson Str taxi rank (drop off & pick up) via George, Cradock Str taxi rank (drop off & pick up) via Mosselbay, Bill Jeffrey Dr taxi rank (drop off & pick up) via Riversdale, via Riviersonderend, via Swellendam, via Caledon, via Grabouw via Somerset West proceed to the Khayelitsha taxi rank, Cape Town (drop off & pick up) and return via the same route.

- 7.1.1.7. Port Elizabeth (Origin), Port Elizabeth (Destination) ecbrcwd434(3100NP3100NP00045883)From Ngonyama taxi rank, Motherwell into Ngonyama Rd into Maku Rd into Addo Rd onto the N2 turn left to city off ramp M4 turn left to Humewood then into University Rd proceed to UPE Entrance, Summerstrand (drop off only) and return via the same route.
- 7.1.1.8. Port Elizabeth (Origin), Port Elizabeth (Destination) ecbrcwd433(3100NP3100NP00045881)From Ngonyama taxi rank, Motherwell into Ngonyama Rd into Maku Rd into Addo Rd onto the N2 turn left to Kempston Rd off ramp up CJ Langenhoven Rd into Cape Rd into William Moffett Rd into Buffelsfontein Rd proceed till end of the Road at the Chinese Shop (Mount Pleasant) and return via the same route.
- 7.1.1.9. Port Elizabeth (Origin), Port Elizabeth (Destination) ecbrcwd435(3100NP3100NP00045884)From Ngonyama taxi rank, Motherwell into Ngonyama Rd into Maku Rd into Addo Rd onto the N2 turn left to Kempston Rd off ramp up CJ Langenhoven Rd turn left to Greenacres Shopping Complex taxi rank and return via the same Route

1) AOECWDLB1501 25	2) ALL AFRICA ADVENTURES CC 200103268623	3) P.O.BOX 2031,	WAVECREST, JEFFREYS BAY, 6331		
	New OL	5) 1 x 4 (Seating) Gazette Number:	PE6 (21 Sep 2018)		
7.1.) Proposed List of 7.1.1) Metered taxi	fRoutes				
POINTS SIT	ation - FROM POINTS SITUATED WITHIN UATED WITHIN THE PROVINCE OF THE I/CAB008(ECECBRCWDMCAB0128728)F FFREYS BAY TO POINTS SITUATED WI	EASTERN CAPE A	ND RETURN		
28	2) SHEREEN JONAS 9010230121089	ÉLIZABETH, 60	TREET, SALSONEVILLE, PORT )59		
<ol> <li>4) not available</li> <li>6)</li> </ol>	New OL	5) 1 x 4 (Seating) Gazette Number:	PE6 (21 Sep 2018)		
7.1.) Proposed List of 7.1.1) Metered taxi	fRoutes				
ELIZABETH ECBRCWDM	TO POINTS SITUATED WITHIN THE PRO MCAB002(ECECBRCWDMCAB0128722)F ITAN AREA OF PORT ELIZABETH TO PO	OVINCE OF THE EA			
1) AOECWDLB1501	2) VK TOM 6102125609089		) SERVICE, KWAZAKHELE, PORT		
32			000 PORT ELIZABETH AND XI ASSOCIATION		
,		5) 1 x 15 (Seating)			
,	I AND DISTRICTS TAXI ASSOCIATION JSE, MAIN STREET, PORT ELIZABETH,	Gazette Number:	PE6 (21 Sep 2018)		
7.1.) Proposed List of 7.1.1) Minibus taxi-ty					
7.1.1.1. Njoli Square (Nelson Mandela Rural) (Origin), Griffin Street Taxi Rank (Port Elizabeth) (Destination) - ecbrcwd021(3209UO320AG900045298)From Njoli Square, Kwazakhele along Njoli Rd into Ntshekisa Str into					

Commercial Rd, Govan Mbeki Ave to Griffen Str Taxi Rank and return via Holland Str into Govan Mbeki Ave onto Settlers Freeway into Burman Road into Old Grahamstown Rd into Ferguson via Mendi Rd into Ngesi str into Ntshekisa Rd into Njoli Road to Njoli Square,Kwazakhele.

- 7.1.1.2. Seyisi Square (Nelson Mandela Rural) (Origin), Griffin Street Taxi Rank (Port Elizabeth) (Destination) ecbrcwd023(3209UP320AG900045300)From Seyisi Square taxi rank, Kwazakhele along Seyisi Str into Maqanda Str into Moduka Str into Ntshekisa Str into Commercial Rd into Govan Mbeki Ave to Griffin Str taxi rank and return via Holland Str into Govan Mbeki Ave onto Settlers Freeway into Burman Road into Old Grahamstown Rd into Ferguson Rd into Ave A into Tshangana Str into Maqanda Str into Seyisi Square taxi rank.
- 7.1.1.3. XHAMA (Motherwell) (Origin), Griffin Street Taxi Rank (Port Elizabeth) (Destination) ecbrcwd040(3328W2320AG900045340)From Xhama Str taxi rank, NU12, Motherwell into Nkcembe str into Ngedle str into Addo rd onto N2 Freeway (Settlers) via Russell rd to Griffen str taxi rank and return via the same route.
- 7.1.1.4. NU6 Motherwell (Nelson Mandela Rural) (Origin), Griffin Street Taxi Rank (Port Elizabeth) (Destination) ecbrcwd038(3209UR320AG900045315)From NU6 taxi rank, Weza Str, Motherwell into Nzunga Str onto M17 into old Grahamstown Rd through Swartkops, onto N2 freeway through to Griffen Str taxi rank and return via M17 into Nzunga Str into Weza Str into Nyara str into Kaulela Str into Tyityaba Str into Nkcembe Str to Xhama str taxi rank, N12, Motherwell.
- 7.1.1.5. Motherwell (Nelson Mandela Rural) (Origin), DURBAN (Korsten) (Destination) ecbrcwd039(3200JS332AQQ00045316)From NU1 taxi rank, Motherwell along Ngonyama str into Maku rd into Addo rd onto N2 Freeway into Kempston rd into Durban rd taxi rank, Korsten and return via Kempston rd, N2, Addo rd, onto M17 into Tyinirha str into Ngonyama str to NU6 taxi rank.
- 7.1.1.6. NJOLI (Kwazakhele) (Origin), Engcobo (Destination) ecbrcwd058(332GEE31005D10045362)From Singlemen's Quarters taxi rank, Njoli rd, Kwazakhele into Ntshekisa Str into Ferguson Rd into old Grahamstown Rdn into Baxter Rd into Burman Rd onto N2 via Nanaga via Grahamstown, via Fort Beaufort via Seymour via Whittlesea via Queenstown via Cofimvaba to Engcobo High str taxi rank (pick up & drop off) and return via the same route.
- 7.1.1.7. NJOLI (Kwazakhele) (Origin), Siwalala Taxi Rank (Destination) ecbrcwd057(332GEE30014I10045360)From Singlemen's Quarters taxi rank, Njoli Rd, Kwazakhele into Ntshekisa Str into Ferguson Rd into old Grahamstown rd onto N2 via Nanaga via Grahamstown via Peddie via King William's Town via Komga via Butterworth (drop off) via Idutywa (drop off), via Umtata Main rank, York rd (pick up & drop off) and return via the same route.
- 7.1.1.8. Griffin Street Taxi Rank (Port Elizabeth) (Origin), Humansdorp (Destination) ecbrcwd062(320AG931008810045366)From Griffin Str taxi rank Holland Str into Govan Mbeki Ave onto Settlers Freeway, onto N2 via R330 to Hankey Main Rd taxi rank (pick up & drop off) proceed R330 to Meerblock taxi rank, Jeffreys Bay (pick up & drop off) back onto R330 onto R102 to Humansdorp taxi rank (pick up & drop off) and return via R102 onto N2 to Griffen Str taxi rank, Port Elizabeth.

1) AOECWDLB1501 2) VK TOM 6102125609089 33	3) 2742 SITE AND SERVICE, KWAZAKHELE, PORT ELIZABETH, 6000 PORT ELIZABETH AND DISTRICTS TAXI ASSOCIATION
4) not available New OL	5) 1 x 15 (Seating)
<ol> <li>PORT ELIZABETH AND DISTRICTS TAXI ASSOCIATION 801 CORNER HOUSE, MAIN STREET, PORT ELIZABETH, 6001</li> </ol>	Gazette Number: PE6 (21 Sep 2018)

7.1.) Proposed List of Routes

7.1.1.) Minibus taxi-type service

- 7.1.1.1. Griffin Street Taxi Rank (Port Elizabeth) (Origin), Humansdorp (Destination) ecbrcwd062(320AG931008810045366)From Griffin Str taxi rank Holland Str into Govan Mbeki Ave onto Settlers Freeway, onto N2 via R330 to Hankey Main Rd taxi rank (pick up & drop off) proceed R330 to Meerblock taxi rank, Jeffreys Bay (pick up & drop off) back onto R330 onto R102 to Humansdorp taxi rank (pick up & drop off) and return via R102 onto N2 to Griffen Str taxi rank, Port Elizabeth.
- 7.1.1.2. NJOLI (Kwazakhele) (Origin), Siwalala Taxi Rank (Destination) ecbrcwd057(332GEE30014I10045360)From Singlemen's Quarters taxi rank, Njoli Rd, Kwazakhele into Ntshekisa Str into Ferguson Rd into old Grahamstown rd onto N2 via Nanaga via Grahamstown via Peddie via King William's Town via Komga via Butterworth (drop off) via Idutywa (drop off), via Umtata Main rank, York rd (pick up & drop off) and return via the same route.
- 7.1.1.3. NJOLI (Kwazakhele) (Origin), Engcobo (Destination) ecbrcwd058(332GEE31005D10045362)From Singlemen's Quarters taxi rank, Njoli rd, Kwazakhele into Ntshekisa Str into Ferguson Rd into old Grahamstown Rdn into Baxter Rd into Burman Rd onto N2 via Nanaga via Grahamstown, via Fort Beaufort via Seymour via Whittlesea via Queenstown via Cofimvaba to Engcobo High str taxi rank (pick up & drop off) and return via the same route.
- 7.1.1.4. Motherwell (Nelson Mandela Rural) (Origin), DURBAN (Korsten) (Destination) ecbrcwd039(3200JS332AQQ00045316)From NU1 taxi rank, Motherwell along Ngonyama str into Maku rd into Addo rd onto N2 Freeway into Kempston rd into Durban rd taxi rank, Korsten and return via Kempston rd, N2, Addo rd, onto M17 into Tyinirha str into Ngonyama str to NU6 taxi rank.

- 7.1.1.5. XHAMA (Motherwell) (Origin), Griffin Street Taxi Rank (Port Elizabeth) (Destination) ecbrcwd040(3328W2320AG900045340)From Xhama Str taxi rank, NU12, Motherwell into Nkcembe str into Ngedle str into Addo rd onto N2 Freeway (Settlers) via Russell rd to Griffen str taxi rank and return via the same route.
- 7.1.1.6. KwaNoxolo (Nelson Mandela Rural) (Origin), Griffin Street Taxi Rank (Port Elizabeth) (Destination) ecbrcwd032(320079320AG900045309)From KwaNoxolo Township taxi rank into old Uitenhage Rd through Kleinskool, Main Rd, Missionvale into Uitenhage Rd into Commercial Rd, into Govan Mbeki Ave into Griffen Str taxi rank and return via Holland str onto Settlers Freeway into Commercial Rd into Uitenhage Rd, Main Rd, Missionvale, Kleinskool to KwaNoxolo taxi rank.
- 7.1.1.7. Zwide (Nelson Mandela Rural) (Origin), Griffin Street Taxi Rank (Port Elizabeth) (Destination) ecbrcwd033(3200D8320AG900045310)From Lamani taxi rank, Koyana str, Zwide along Koyana Str into Spondo Str into Uitenhage Rd into Commercial Rd into Govan Mbeki Ave into Griffen Str taxi rank and return via the same route.
- 7.1.1.8. Njoli Square (Nelson Mandela Rural) (Origin), Griffin Street Taxi Rank (Port Elizabeth) (Destination) ecbrcwd021(3209UO320AG900045298)From Njoli Square, Kwazakhele along Njoli Rd into Ntshekisa Str into Commercial Rd, Govan Mbeki Ave to Griffen Str Taxi Rank and return via Holland Str into Govan Mbeki Ave onto Settlers Freeway into Burman Road into Old Grahamstown Rd into Ferguson via Mendi Rd into Ngesi str into Ntshekisa Rd into Njoli Road to Njoli Square,Kwazakhele.

 1) AOECWDLB1501
 2) APIWE MKENTANE 8908115862084
 3) 204 Tonjeni street, Zwide, Port Elizabeth, 6201

 43
 4) not available
 New OL
 5) 1 x 4 (Seating)

 6)
 Gazette Number:
 PE6 (21 Sep 2018)

 7.1.) Proposed List of Routes
 Fourtes
 Fourtes

7.1.1.) Metered taxi

7.1.1.1. Area of Operation - FROM POINTS SITUATED WITHIN THE NELSON MANDELA METROPOLITAN AREA OF PORT ELIZABETH TO POINTS SITUATED WITHIN THE PROVINCE OF THE EASTERN CAPE AND RETURN. -ECBRCWDMCAB002(ECECBRCWDMCAB0128722)FROM POINTS SITUATED WITHIN THE NELSON MANDELA METROPOLITAN AREA OF PORT ELIZABETH TO POINTS SITUATED WITHIN THE PROVINCE OF THE EASTERN CAPE AND RETURN.

1) AOECWDLB1501 2) Nico Petrus Prins 6305125114089 57	<li>3) 9 PINCUSHION AVE, BETHELSDORP, PORT ELIZABETH, 6059</li>
<ul><li>4) not available New OL</li><li>6)</li></ul>	5) 1 x 4 (Seating) Gazette Number: PE6 (21 Sep 2018)
7.1.) Proposed List of Routes	

7.1.1.) Metered taxi

7.1.1.1. Area of Operation - FROM POINTS SITUATED WITHIN THE NELSON MANDELA METROPOLITAN AREA OF PORT ELIZABETH TO POINTS SITUATED WITHIN THE PROVINCE OF THE EASTERN CAPE AND RETURN. -ECBRCWDMCAB002(ECECBRCWDMCAB0128722)FROM POINTS SITUATED WITHIN THE NELSON MANDELA METROPOLITAN AREA OF PORT ELIZABETH TO POINTS SITUATED WITHIN THE PROVINCE OF THE EASTERN CAPE AND RETURN.

1) AOECWDLB1501 2) Nico Petrus Prins 6305125114089 58	<li>3) 9 PINCUSHION AVE, BETHELSDORP, PORT ELIZABETH, 6059</li>
<ul><li>4) not available New OL</li><li>6)</li></ul>	5) 1 x 4 (Seating) Gazette Number: PE6 (21 Sep 2018)
7.1.) Proposed List of Routes	

7.1.1.) Metered taxi

7.1.1.1. Area of Operation - FROM POINTS SITUATED WITHIN THE NELSON MANDELA METROPOLITAN AREA OF PORT ELIZABETH TO POINTS SITUATED WITHIN THE PROVINCE OF THE EASTERN CAPE AND RETURN. -ECBRCWDMCAB002(ECECBRCWDMCAB0128722)FROM POINTS SITUATED WITHIN THE NELSON MANDELA METROPOLITAN AREA OF PORT ELIZABETH TO POINTS SITUATED WITHIN THE PROVINCE OF THE EASTERN CAPE AND RETURN.

## **CONTINUES ON PAGE 1026 - PART 9**

This gazette is also available free online at www.gpwonline.co.za



# Government Gazette Staatskoerant REPUBLIC OF SOUTH AFRICA REPUBLIEK VAN SUID AFRIKA

	Vol. 639	21	September September	2018	No. 41911	
		Part	9 OF 9	$\supset$		
Q	N.B. The Government not be held responsib "Hard Copies" or "I submitted for publi	Printing V le for the Electronic cation pu	Vorks will quality of : Files" rposes	ISSN 16	82-5843	41911
	S HELPLINE: (	800-0	0123-22 I			re

 1) AOE 63	CWDLB1501	2) MICHAEL JAMES KIMBERLEY 8308105264088	3) 186 VILLIERS F 6070	ROAD, WALMER, PORT ELIZABETH,
4) not a 6)	vailable	New OL	5) 1 x 4 (Seating) Gazette Number:	PE6 (21 Sep 2018)
,	oposed List o	f Routes		. 20 (21 000 2010)
,	Metered taxi			
7.1.1.1.	ELIZABETH		OVINCE OF THE EAR ROM POINTS SITUA	STERN CAPE AND RETURN
 1) AOE 65	CWDLB1501	2) JAN JOHANNES 6503165755080	,	ET, CENTRAL, PORT ELIZABETH, I LONG DISTANCE TAXI
<ol> <li>4) not a</li> <li>6) NOR</li> </ol>		New OL DISTANCE TAXI ASSOCIATION PO BOX	5) 1 x 15 (Seating) Gazette Number:	
2207	8, MAIN STR	EET, PORT ELIZABETH, 6001		
,	oposed List o Minibus taxi-f			
7.1.1.1.	ecbrcwd191	lson Mandela Rural) (Origin), UPE (Urban) (3209UM3209UN00045578)From Norwich r and turn into rank at UPE and return via th	rank along Strand St	
7.1.1.2.	ecbrcwd193	lson Mandela Rural) (Origin), Forest Hill (N (3209UM3200CR00045580)From Norwich t Hill Drive until end at bus shelters and retu	rank along Strand St	reet into Walmer Boulevard into Mitchell Str,
7.1.1.3.	Norwich ran	lson Mandela Rural) (Origin), Uitenhage (D k along Strand Street into Russell Rd, into 0 o Old Uitenhage Rd, into Constitution rank,	Govan Mbeki Ave, Al	ong Commercial Rd, into Uitenhage Rd, into
7.1.1.4.	ecbrcwd195 Ave, into Vil	lson Mandela Rural) (Origin), Seaview (Sea (3209UM32001J00045583)From Norwich r iers Rd into Sixth Ave into Main Rd (Walme in Rd (Mount Pleasant) into Seaview Rd inte	ank along Strand Str er) into 17th Ave into	into M9 into Walmer Boulevard into Fifth
7.1.1.5.	ecbrcwd197 into Cape rd		rank along Strand Sti	al) (Destination) - · into Baakens str into Whites str into Rink str d into Greyville str into Rink str to Greenacres
7.1.1.6.	ecbrcwd199 into Govan I taxi rank, P Taxi Rank, S	Mbeki Ave into Mount Rd onto the N2, via H lettenberg Bay (drop off & pick up) via Knys	Taxi Rank into Strand lumansdorp Taxi Rar na Taxi Rank in Nels ff) via Mossel Bay Ta	d Str into Victoria Quay, into Manchester Str, nk (drop off & pick up) via the New Horizons con Street (drop off & pick up) via Norwich axi rank in Bill Jeffrey Dr (pick up & drop off)
7.1.1.7.	Taxi Rank ir Uitenhage R Jansenville	nto Strand Str into Victoria Quay, into Manch Rd via Constitution taxi rank, Uitenhage (picl	nester Str, into Govar < up & drop off) via G of Narsing & Snowdro	ilenconnor (R75) via Springbok Str, op Str, Graaff-Reinet (pick up & drop off) via
7.1.1.8.	Taxi Rank ir Paterson ra	Ison Mandela Rural) (Origin), Cradock (Des to Strand Str into Victoria Quay into Manch nk (pick up & drop off), via Cookhouse Stat Somerset East (pick up & drop off) to Beere	ester Str, into Govan ion (pick up & drop o	ff) via Norwich Long Distance Taxi Rank,
7.1.1.9.	Norwich (Ne	lson Mandela Rural) (Origin), Graaff-Reine	t (Destination) - ecbro	cwd208(3209UM31006B10045606)From

7.1.1.9. Norwich (Nelson Mandela Rural) (Origin), Graaff-Reinet (Destination) - ecbrcwd208(3209UM31006B10045606)From Norwich Taxi Rank into Strand Str into Victoria Quay into Manchester Str, Into Govan Mbeki Ave onto N2 North via 102 Colchester via Paterson rank (pick up & drop off)(N10) via Cookhouse station (pick up & drop off) via Francis Str taxi rank, Somerset East (pick up & drop off) via Pearston (pick up & drop off) to taxi rank on corner of Narsing & Snowdrop Str, Graaff-Reinet (pick up & drop off) and return via Jansenville, Glenconnor, Uitenhage to Strand Str, Port Elizabeth.

ASSOCIATION

5) 1 x 13 (Seating)

3) 13 MTATI STREET, ZWIDE, Port Elizabeth, 6200

PORT ELIZABETH AND DISTRICTS TAXI

Gazette Number: PE6 (21 Sep 2018)

- 1) AOECWDLB1501 2) M MAMASE 5502285680088 66
- 4) not available New OL
- 6) PORT ELIZABETH AND DISTRICTS TAXI ASSOCIATION 801 CORNER HOUSE, MAIN STREET, PORT ELIZABETH, 6001

- 7.1.1.) Minibus taxi-type service
- 7.1.1.1. KwaNoxolo (Nelson Mandela Rural) (Origin), Griffin Street Taxi Rank (Port Elizabeth) (Destination) ecbrcwd032(320079320AG900045309)From KwaNoxolo Township taxi rank into old Uitenhage Rd through Kleinskool, Main Rd, Missionvale into Uitenhage Rd into Commercial Rd, into Govan Mbeki Ave into Griffen Str taxi rank and return via Holland str onto Settlers Freeway into Commercial Rd into Uitenhage Rd, Main Rd, Missionvale, Kleinskool to KwaNoxolo taxi rank.
- 7.1.1.2. Soweto-on-Sea (Nelson Mandela Rural) (Origin), DURBAN (Korsten) (Destination) ecbrcwd026(3200D9332AQQ00045304)From Soweto taxi rank, Johnson Rd, Zwide along Johnson Road into Koyana Str into Spondo Str into Uitenhage Rd into Chase Str into Keeton Str into Lindsay Rd into Standford Rd into Durban Rd taxi rank, Korsten and return via the same route.
- 7.1.1.3. Zwide (Nelson Mandela Rural) (Origin), DURBAN (Korsten) (Destination) ecbrcwd034(3200D8332AQQ00045311)From Lamani taxi rank, Koyana str, Zwide along Koyana Str into Spondo Str into Uitenhage Rd into Chase Str into Keeton Str into Lindsay Rd into Standford Rd into Durban Rd taxi rank, Korsten and return via the same route.
- 7.1.1.4. NJOLI (Kwazakhele) (Origin), Engcobo (Destination) ecbrcwd058(332GEE31005D10045362)From Singlemen's Quarters taxi rank, Njoli rd, Kwazakhele into Ntshekisa Str into Ferguson Rd into old Grahamstown Rdn into Baxter Rd into Burman Rd onto N2 via Nanaga via Grahamstown, via Fort Beaufort via Seymour via Whittlesea via Queenstown via Cofimvaba to Engcobo High str taxi rank (pick up & drop off) and return via the same route.
- 7.1.1.5. NGONYAMA (Motherwell) (Origin), Uitenhage (Destination) ecbrcwd059(332KSP3100L900045363)From Ngxungxu taxi rank, NU1, Ngonyama str, Motherwell along Ngoyama str into Maku rd into Addo rd onto M20 onto M6 Despatch rd into Durban rd taxi rank, Uitenhage (pick up & drop off) and return via the same route.
- 7.1.1.6. MKWENKWE (KwaDwesi) (Origin), Griffin Street Taxi Rank (Port Elizabeth) (Destination) ecbrcwd046(332EVB320AG900045349)From Mkwenkwe str taxi rank, Kwadwesi along Mkwenkwe str cross Uitenhage rd into Ralo str into Bethelsdorp rd into Uitenhage rd into Commercial rd into Govan Mbeki Ave into Griffen str taxi rank and return via the same route.
- 7.1.1.7. GOVAN MBEKI (PE-Central) (Origin), UPE (Urban) (Nelson Mandela Rural) (Destination) ecbrcwd042(332AG83209UN00045342)From Griffen str taxi rank, Holland Str into Govan Mbeki Ave onto Settlers freeway into Humewood Dr into 2nd Ave into College Campus, into 3rd Ave into Erasmus dr into Admirelity Dr into University Drive and turn at UPE Entrance and return via the same route.
- 7.1.1.8. NJOLI (Kwazakhele) (Origin), Durban Metro (Destination) ecbrcwd056(332GEE21004R10045359)From Singlemen's Quarters taxi rank, Njoli Rd, Kwazakhele into Ntshekisa Str into Ferguson Rd into old Grahamstown rd onto N2 via Nanaga via Grahamstown via Peddie via King William's Town via Komga via Butterworth (drop off) via Idutywa (drop off), via Umtata Main rank, York rd (drop off & pick up) via Qumbu (drop off) via Mount Frere via Mount Ayliff via Kokstad via Hardin via Port Shepstone via Empangeni to Beria Str taxi rank, Durban (pick up & drop off) and return via the same route.
- 7.1.1.9. Griffin Street Taxi Rank (Port Elizabeth) (Origin), Humansdorp (Destination) ecbrcwd062(320AG931008810045366)From Griffin Str taxi rank Holland Str into Govan Mbeki Ave onto Settlers Freeway, onto N2 via R330 to Hankey Main Rd taxi rank (pick up & drop off) proceed R330 to Meerblock taxi rank, Jeffreys Bay (pick up & drop off) back onto R330 onto R102 to Humansdorp taxi rank (pick up & drop off) and return via R102 onto N2 to Griffen Str taxi rank, Port Elizabeth.

1) AOECWDLB1501	2) MPENDULO EMMANUEL SIMA	3) P.O. BOX 1108	HUMANSDORP, HUMANSDORP,
87	8307145658085	6300	
<ol> <li>4) not available</li> <li>6)</li> </ol>	New OL	5) 1 x 15 (Seating) Gazette Number:	PE6 (21 Sep 2018)

<sup>7.1.)</sup> Proposed List of Routes

Gazette Number: PE6 (21 Sep 2018)

ELIZABETH, 6200 5) 1 x 4 (Seating)

3) 17 SEVENTH STREET, NEW BRIGTHON, PORT

~,

### 7.1.) Proposed List of Routes

7.1.1.) Charter service

7.1.1.1. Humansdorp (Origin), Humansdorp (Destination) - ECBRCWDCHART015(31008831008800128188)FROM POINTS SITUATED WITHIN THE KOUGA MUNICIPAL AREA OF HUMANSDORP TO POINTS SITUATED WITHIN THE REPUBLIC OF SOUTH AFRICA AND RETURN.

## 1) AOECWDLB1501 2) NALEDI TAWANA 9001140269084

92

- 4) not available New OL
- 6)

#### 7.1.) Proposed List of Routes

7.1.1.) Metered taxi

7.1.1.1. Area of Operation - FROM POINTS SITUATED WITHIN THE NELSON MANDELA METROPOLITAN AREA OF PORT ELIZABETH TO POINTS SITUATED WITHIN THE PROVINCE OF THE EASTERN CAPE AND RETURN. -ECBRCWDMCAB002(ECECBRCWDMCAB0128722)FROM POINTS SITUATED WITHIN THE NELSON MANDELA METROPOLITAN AREA OF PORT ELIZABETH TO POINTS SITUATED WITHIN THE PROVINCE OF THE EASTERN CAPE AND RETURN.

1) AOECWDLB1501 94	2) RS Baskiti 6909205724087	, , ,	J 4B Motherwell, Port Elizabeth, 6211 TH UNCEDO SERVICE TAXI
		ASSOCIATION	
<ol><li>not available</li></ol>	New OL	5) 1 x 21 (Seating)	
6) PORT ELIZABETH	HUNCEDO SERVICE TAXI ASSOCIATION	Gazette Number:	PE6 (21 Sep 2018)
P.O. Box 145, Mai	n street, Port Elizabeth, 6001		

7.1.) Proposed List of Routes

7.1.1.) Minibus taxi-type service

- 7.1.1.1. Port Elizabeth (Origin), Port Elizabeth (Destination) ecbrcwd428(3100NP3100NP00045875)From NU2 taxi rank, Motherwell turn into Ngonyama Rd, then into Maku Rd into Addo Rd into NU2, turn left to city off ramp M4 to Sidon Str into Darling Str into Govan Mbeki Ave, turn into Cawood Str, North End and return via the same route.
- 7.1.1.2. Port Elizabeth (Origin), Uitenhage (Destination) ecbrcwd429(3100NP3100L900045876)From Njoli Square taxi rank, Kwazakhele up Daku Rd, into Struandale Rd into Spondo Str into Uitenhage Rd via Despatch then join Algoa Rd turn into Drostdy Str into Constitution Rd taxi rank, Uitenhage and return via Kwamagxaki Ralo Str then Koyana Str into Njoli Rd to Njoli Square taxi rank.
- 7.1.1.3. Port Elizabeth (Origin), Port Elizabeth (Destination) ecbrcwd435(3100NP3100NP00045884)From Ngonyama taxi rank, Motherwell into Ngonyama Rd into Maku Rd into Addo Rd onto the N2 turn left to Kempston Rd off ramp up CJ Langenhoven Rd turn left to Greenacres Shopping Complex taxi rank and return via the same Route
- 7.1.1.4. Port Elizabeth (Origin), Port Elizabeth (Destination) ecbrcwd433(3100NP3100NP00045881)From Ngonyama taxi rank, Motherwell into Ngonyama Rd into Maku Rd into Addo Rd onto the N2 turn left to Kempston Rd off ramp up CJ Langenhoven Rd into Cape Rd into William Moffett Rd into Buffelsfontein Rd proceed till end of the Road at the Chinese Shop (Mount Pleasant) and return via the same route.
- 7.1.1.5. Port Elizabeth (Origin), Port Elizabeth (Destination) ecbrcwd434(3100NP3100NP00045883)From Ngonyama taxi rank, Motherwell into Ngonyama Rd into Maku Rd into Addo Rd onto the N2 turn left to city off ramp M4 turn left to Humewood then into University Rd proceed to UPE Entrance, Summerstrand (drop off only) and return via the same route.
- 7.1.1.6. Njoli Square (Nelson Mandela Rural) (Origin), Khayelitsha (Khayelitsha) (Destination) ecbrcwd443(3209UO4200P910045899)From Njoli taxi rank, Kwazakhele alond Daku Rd, into Struandale Rd, into Ntshekisa Rd, into Uitenhage Rd onto the N2, via Humansdorp, via Plettenberg Bay, Skosana taxi rank, (drop off & pick up) via Knysna, Nelson Str taxi rank (drop off & pick up) via George, Cradock Str taxi rank (drop off & pick up) via Mosselbay, Bill Jeffrey Dr taxi rank (drop off & pick up) via Riversdale, via Riviersonderend, via Swellendam, via Caledon, via Grabouw via Somerset West proceed to the Khayelitsha taxi rank, Cape Town (drop off & pick up) and return via the same route.
- 7.1.1.7. Njoli Square (Nelson Mandela Rural) (Origin), Johannesburg Other (Johannesburg South) (Destination) ecbrcwd444(3209UO12059J10045901)From Njoli taxi rank, Kwazakhele down Daku Rd then onto the M17 into Addo Rd onto the N2 Freeway, then onto the R67 via Whittlesea taxi rank (drop off & pick up) via Queenstown, turn onto the N6 via Aliwal North, via Rouxville, via Smithfield, via Reddersburg, via Bloemfontein, via Kroonstad, via Ventersburg then

proceed to the Park Station taxi rank, Johannesburg (drop off & pick up) and return via Colesburg, onto the N9, via Noupoort, via Middelburg, via Cradock then onto the N10 via Cookhouse, via Paterson, onto the N2, into Addo Rd, onto M17 then into Daku Rd to Njoli taxi rank, Kwazakhele, Port Elizabeth.

7.1.1.8. Njoli Square (Nelson Mandela Rural) (Origin), Umtata (Destination) - ecbrcwd448(3209UO3100L110045905)From Njoli taxi rank, Kwazakhele down Daku Rd then onto the M17 into Addo Rd onto the N2 via Grahamstown, Raglan Str taxi rank (drop off & pick up) via Peddie taxi rank (drop off & pick up) via King William's Town, Market Square taxi rank (drop off & pick up) via Komga via Butterworth, Grubb Str taxi rank (drop off & pick up) then via Idutywa to Eagle Str taxi rank, Umtata (drop off & pick up) and return via the same route.

1) AOECWDLB1501 95	2) MALIBONGWE EMANUEL SOJOLA 9304055310087	<ol> <li>22 Brenda Road</li> <li>6212</li> </ol>	d, Bluewaterbay, PORT ELIZABETH,
<ol> <li>4) not available</li> <li>6)</li> </ol>	New OL	5) 1 x 4 (Seating) Gazette Number:	PE6 (21 Sep 2018)

7.1.) Proposed List of Routes

7.1.1.) Metered taxi

7.1.1.1. Area of Operation - FROM POINTS SITUATED WITHIN THE NELSON MANDELA METROPOLITAN AREA OF PORT ELIZABETH TO POINTS SITUATED WITHIN THE PROVINCE OF THE EASTERN CAPE AND RETURN. -ECBRCWDMCAB002(ECECBRCWDMCAB0128722)FROM POINTS SITUATED WITHIN THE NELSON MANDELA METROPOLITAN AREA OF PORT ELIZABETH TO POINTS SITUATED WITHIN THE PROVINCE OF THE EASTERN CAPE AND RETURN.

1)	AOECWDLB1501	2) RS Baskiti 6909205724087	3) 5 Tsomo Str, NL	J 4B Motherwell, Port Elizabeth, 6211
	96		PORT ELIZABE	TH UNCEDO SERVICE TAXI
			ASSOCIATION	
4)	not available	New OL	5) 1 x 15 (Seating)	
6)	PORT ELIZABETH	I UNCEDO SERVICE TAXI ASSOCIATION	Gazette Number:	PE6 (21 Sep 2018)

6) PORT ELIZABETH UNCEDO SERVICE TAXI ASSOCIATION Gazette Number: PE6 (21 Sep 2018) P.O. Box 145, Main street, Port Elizabeth, 6001

- 7.1.1.) Minibus taxi-type service
- 7.1.1.1. Njoli Square (Nelson Mandela Rural) (Origin), Johannesburg Other (Johannesburg South) (Destination) ecbrcwd444(3209UO12059J10045901)From Njoli taxi rank, Kwazakhele down Daku Rd then onto the M17 into Addo Rd onto the N2 Freeway, then onto the R67 via Whittlesea taxi rank (drop off & pick up) via Queenstown, turn onto the N6 via Aliwal North, via Rouxville, via Smithfield, via Reddersburg, via Bloemfontein, via Kroonstad, via Ventersburg then proceed to the Park Station taxi rank, Johannesburg (drop off & pick up) and return via Colesburg, onto the N9, via Noupoort, via Middelburg, via Cradock then onto the N10 via Cookhouse, via Paterson, onto the N2, into Addo Rd, onto M17 then into Daku Rd to Njoli taxi rank, Kwazakhele, Port Elizabeth.
- 7.1.1.2. Njoli Square (Nelson Mandela Rural) (Origin), Khayelitsha (Khayelitsha) (Destination) ecbrcwd443(3209UO4200P910045899)From Njoli taxi rank, Kwazakhele alond Daku Rd, into Struandale Rd, into Ntshekisa Rd, into Uitenhage Rd onto the N2, via Humansdorp, via Plettenberg Bay, Skosana taxi rank, (drop off & pick up) via Knysna, Nelson Str taxi rank (drop off & pick up) via George, Cradock Str taxi rank (drop off & pick up) via Mosselbay, Bill Jeffrey Dr taxi rank (drop off & pick up) via Riversdale, via Riviersonderend, via Swellendam, via Caledon, via Grabouw via Somerset West proceed to the Khayelitsha taxi rank, Cape Town (drop off & pick up) and return via the same route.
- 7.1.1.3. Port Elizabeth (Origin), Port Elizabeth (Destination) ecbrcwd434(3100NP3100NP00045883)From Ngonyama taxi rank, Motherwell into Ngonyama Rd into Maku Rd into Addo Rd onto the N2 turn left to city off ramp M4 turn left to Humewood then into University Rd proceed to UPE Entrance, Summerstrand (drop off only) and return via the same route.
- 7.1.1.4. Port Elizabeth (Origin), Port Elizabeth (Destination) ecbrcwd433(3100NP3100NP00045881)From Ngonyama taxi rank, Motherwell into Ngonyama Rd into Maku Rd into Addo Rd onto the N2 turn left to Kempston Rd off ramp up CJ Langenhoven Rd into Cape Rd into William Moffett Rd into Buffelsfontein Rd proceed till end of the Road at the Chinese Shop (Mount Pleasant) and return via the same route.
- 7.1.1.5. Port Elizabeth (Origin), Port Elizabeth (Destination) ecbrcwd435(3100NP3100NP00045884)From Ngonyama taxi rank, Motherwell into Ngonyama Rd into Maku Rd into Addo Rd onto the N2 turn left to Kempston Rd off ramp up CJ Langenhoven Rd turn left to Greenacres Shopping Complex taxi rank and return via the same Route
- 7.1.1.6. Port Elizabeth (Origin), Port Elizabeth (Destination) ecbrcwd428(3100NP3100NP00045875)From NU2 taxi rank, Motherwell turn into Ngonyama Rd, then into Maku Rd into Addo Rd into NU2, turn left to city off ramp M4 to Sidon Str into Darling Str into Govan Mbeki Ave, turn into Cawood Str, North End and return via the same route.

<sup>7.1.)</sup> Proposed List of Routes

- 7.1.1.7. Port Elizabeth (Origin), Uitenhage (Destination) ecbrcwd429(3100NP3100L900045876)From Njoli Square taxi rank, Kwazakhele up Daku Rd, into Struandale Rd into Spondo Str into Uitenhage Rd via Despatch then join Algoa Rd turn into Drostdy Str into Constitution Rd taxi rank, Uitenhage and return via Kwamagxaki Ralo Str then Koyana Str into Njoli Rd to Njoli Square taxi rank.
- 7.1.1.8. Njoli Square (Nelson Mandela Rural) (Origin), Umtata (Destination) ecbrcwd448(3209UO3100L110045905)From Njoli taxi rank, Kwazakhele down Daku Rd then onto the M17 into Addo Rd onto the N2 via Grahamstown, Raglan Str taxi rank (drop off & pick up) via Peddie taxi rank (drop off & pick up) via King William's Town, Market Square taxi rank (drop off & pick up) via Komga via Butterworth, Grubb Str taxi rank (drop off & pick up) then via Idutywa to Eagle Str taxi rank, Umtata (drop off & pick up) and return via the same route.
- 1) AOECWDLB1501 2) V.E. MNTANGA 7810045256083 97
- 4) not available New OL

- 3) 170 MGWAQA STREET, MOTHERWELL, PORT ELIZABETH, 6001 PORT ELIZABETH AND DISTRICTS TAXI ASSOCIATION
   5) 1 x 15 (Seating) Gazette Number: PE6 (21 Sep 2018)
- 6) PORT ELIZABETH AND DISTRICTS TAXI ASSOCIATION 801 CORNER HOUSE, MAIN STREET, PORT ELIZABETH, 6001
- 7.1.) Proposed List of Routes
- 7.1.1.) Minibus taxi-type service
- 7.1.1.1. Njoli Square (Nelson Mandela Rural) (Origin), Griffin Street Taxi Rank (Port Elizabeth) (Destination) ecbrcwd021(3209UO320AG900045298)From Njoli Square, Kwazakhele along Njoli Rd into Ntshekisa Str into Commercial Rd, Govan Mbeki Ave to Griffen Str Taxi Rank and return via Holland Str into Govan Mbeki

Ave onto Settlers Freeway into Burman Road into Old Grahamstown Rd into Ferguson via Mendi Rd into Ngesi str into Ntshekisa Rd into Njoli Road to Njoli Square,Kwazakhele.

- 7.1.1.2. NJOLI (Kwazakhele) (Origin), Durban Metro (Destination) ecbrcwd056(332GEE21004R10045359)From Singlemen's Quarters taxi rank, Njoli Rd, Kwazakhele into Ntshekisa Str into Ferguson Rd into old Grahamstown rd onto N2 via Nanaga via Grahamstown via Peddie via King William's Town via Komga via Butterworth (drop off) via Idutywa (drop off), via Umtata Main rank, York rd (drop off & pick up) via Qumbu (drop off) via Mount Frere via Mount Ayliff via Kokstad via Hardin via Port Shepstone via Empangeni to Beria Str taxi rank, Durban (pick up & drop off) and return via the same route.
- 7.1.1.3. Griffin Street Taxi Rank (Port Elizabeth) (Origin), East London (Destination) ecbrcwd055(320AG931004U10045358)From Griffen Str taxi rank Holland Str into Govan Mbeki Avenue onto Settlers Freeway, N2 north via Colchester, via Grahamstown, via Beaufort Street taxi rank (drop off) via Peddie taxi rank (drop off) to Cathcart Str taxi rank, King William's Town (pick up & drop off) proceed onto N2 to Mdantsane, Qumza High Way taxi rank, East London (pick up & drop off) and return via the same route.
- 7.1.1.4. NJOLI (Kwazakhele) (Origin), Engcobo (Destination) ecbrcwd058(332GEE31005D10045362)From Singlemen's Quarters taxi rank, Njoli rd, Kwazakhele into Ntshekisa Str into Ferguson Rd into old Grahamstown Rdn into Baxter Rd into Burman Rd onto N2 via Nanaga via Grahamstown, via Fort Beaufort via Seymour via Whittlesea via Queenstown via Cofimvaba to Engcobo High str taxi rank (pick up & drop off) and return via the same route.
- 7.1.1.5. NU6 Motherwell (Nelson Mandela Rural) (Origin), Griffin Street Taxi Rank (Port Elizabeth) (Destination) ecbrcwd038(3209UR320AG900045315)From NU6 taxi rank, Weza Str, Motherwell into Nzunga Str onto M17 into old Grahamstown Rd through Swartkops, onto N2 freeway through to Griffen Str taxi rank and return via M17 into Nzunga Str into Weza Str into Nyara str into Kaulela Str into Tyityaba Str into Nkcembe Str to Xhama str taxi rank, N12, Motherwell.
- 7.1.1.6. GOVAN MBEKI (PE-Central) (Origin), UPE (Urban) (Nelson Mandela Rural) (Destination) ecbrcwd041(332AG83209UN00045341)From Griffen str taxi rank, Holland Str into Govan Mbeki Ave onto Settlers Freeway into Humewood Dr into Admirelity Dr into University Dr and turn at UPE Entrance and return via the same route.
- 7.1.1.7. GOVAN MBEKI (PE-Central) (Origin), UPE (Urban) (Nelson Mandela Rural) (Destination) ecbrcwd042(332AG83209UN00045342)From Griffen str taxi rank, Holland Str into Govan Mbeki Ave onto Settlers freeway into Humewood Dr into 2nd Ave into College Campus, into 3rd Ave into Erasmus dr into Admirelity Dr into University Drive and turn at UPE Entrance and return via the same route.
- 7.1.1.8. KwaNoxolo (Nelson Mandela Rural) (Origin), Griffin Street Taxi Rank (Port Elizabeth) (Destination) ecbrcwd032(320079320AG900045309)From KwaNoxolo Township taxi rank into old Uitenhage Rd through Kleinskool, Main Rd, Missionvale into Uitenhage Rd into Commercial Rd, into Govan Mbeki Ave into Griffen Str taxi rank and return via Holland str onto Settlers Freeway into Commercial Rd into Uitenhage Rd, Main Rd, Missionvale, Kleinskool to KwaNoxolo taxi rank.
- 7.1.1.9. Griffin Street Taxi Rank (Port Elizabeth) (Origin), Humansdorp (Destination) -

ecbrcwd062(320AG931008810045366)From Griffin Str taxi rank Holland Str into Govan Mbeki Ave onto Settlers Freeway, onto N2 via R330 to Hankey Main Rd taxi rank (pick up & drop off) proceed R330 to Meerblock taxi rank, Jeffreys Bay (pick up & drop off) back onto R330 onto R102 to Humansdorp taxi rank (pick up & drop off) and return via R102 onto N2 to Griffen Str taxi rank, Port Elizabeth.

1) AOECWDLB1502 08	2 2) LONWABO MKONZA 8602235658080	3) 58 JEJANA CR ELIZABETH, 62		
4) not available	New OL	5) 1 x 4 (Seating)		
6)		Gazette Number:	PE6 (21 Sep 2018)	
7.1.) Proposed List of 7.1.1.) Metered taxi				
ELIZABETH ECBRCWD	eration - FROM POINTS SITUATED WITHIN H TO POINTS SITUATED WITHIN THE PRO MCAB002(ECECBRCWDMCAB0128722)F LITAN AREA OF PORT ELIZABETH TO PO RETURN.	OVINCE OF THE EA	STERN CAPE AND RETURN ATED WITHIN THE NELSON MANDELA	l.
1) AOECWDLB1502 12	2 2) F Burgins 7002185253084	3) 16 SALEM STR ELIZABETH, 60	REET, WESTERING, PORT	
4) not available	New OL	5) 1 x 4 (Seating)	20	
6)		Gazette Number:	PE6 (21 Sep 2018)	
7.1.) Proposed List ( 7.1.1.) Metered taxi				
ELIZABETH ECBRCWD	eration - FROM POINTS SITUATED WITHIN + TO POINTS SITUATED WITHIN THE PRO MCAB002(ECECBRCWDMCAB0128722)F LITAN AREA OF PORT ELIZABETH TO PO RETURN.	OVINCE OF THE EA ROM POINTS SITU	STERN CAPE AND RETURN ATED WITHIN THE NELSON MANDELA	۱.
1) AOECWDLB1502 19	2 2) B JONKERS 7807245101085		AS, KRUISFONTEIN, HUMANSDORP,	
4) not available	New OL	5) 1 x 13 (Seating)	•	
6) Humansdorp Taxi Humansdorp, 630	i Association P.O Box 1359, Humansdorp, 00	Gazette Number:	PE6 (21 Sep 2018)	
7.1.) Proposed List	of Routes			
7.1.1.) Minibus taxi-	type service			
Humansdor	p (Origin), Kruisfontein (Humansdorp) (Dest p taxi rank, Voortrekker rd, into Booysen str vrcadia, into Felix str shelters, Kruisfontein (p	, into		ute.
	p (Origin), Jeffrey's Bay (Destination) - ecbr rd onto the R102 proceed to the Friendly G			
Voortrekker	p (Origin), Patensie (Destination) - ecbrcwd rd onto the R331 via the Hankey taxi rank i xi rank, Ramaposa Location (pick up & drop	n Màin road (pick up	& drop off) and proceed on the R331 to	
onto the N2	rp (Origin), Port Shepstone (Destination) - ec via Port Elizabeth via Grahamstown via Bis i rank, Port Shepstone (pick up & drop off) a	ho via Butterworth v	a Umtata via Mount Frere via Bizana to	rank
onto R102 d	p (Origin), Oudtshoorn (Destination) - ecbrc onto R62 via Kareedouw via Joubertina via / d return via the same route.	(	, , ,	
	p (Origin), Griffin Street Taxi Rank (Port Eliz 4(310088320AG910045467)From Humansd			
			107	

Friendly Grocer (pick up & drop off) then onto the N2 Freeway to Port Elizabeth onto Stanford rd, with stops at Cleary Park taxi rank (pick up & drop off), Livingstone Hospital (pick up & drop off), Mercantile Hospital (pick up & drop off) to Griffen Str taxi rank (pick up & drop off) and return via the same route.

- 7.1.1.7. Humansdorp (Origin), Middelburg EC (Destination) ecbrcwd108(3100883100DM10045471)From Humansdorp taxi rank, Voortrekker rd onto the N2 Freeway then onto the R334 via Rocklands, via Durban road taxi rank, Uitenhage (pick up & drop off) via Enon taxi rank, Kirkwood (pick up & drop off) via Wolwefontein, via Kwazamukucinga taxi rank, Jansenville (pick up & drop off) via Mark Plein taxi rank, Graaff-Reinet (drop off only) to Kwanonzame taxi rank, Middelburg (pick up & drop off) and return via the same route.
- 7.1.1.8. Humansdorp (Origin), Khayelitsha (Khayelitsha) (Destination) ecbrcwd109(3100884200P910045472)From Humansdorp taxi rank, Voortrekker rd onto the R102 via Clarkson taxi rank (pick up & drop off) via Witelsbos shelters (pick up & drop off) via Thornham & Sundrift shelters (pick up & drop off) via Stormriver Post Office (pick up & drop off) via Boskor Factory Entrance (pick up & drop off) via Witcher factory, Coldstream (pick up & drop off) and then left onto the N2 Freeway via the Toll Gate via Kwanokuthula taxi rank, Plettenberg Bay (drop off) via Knysna taxi rank in Nelson street (drop off) via Thembalethu taxi rank, George (drop off) via Kwanonqaba taxi rank, Mossel Bay (drop off) to Khayelitsha taxi rank, Cape Town (drop off) and return via the same route.
- AOECWDLB1502 2) Mthetho Mphahlaza 5205195183082 22
   A) 31 Sithongwa Street, Kwa Dwesi, Port Elizabeth, 6001 PORT ELIZABETH AND DISTRICTS TAXI ASSOCIATION
   PORT ELIZABETH AND DISTRICTS TAXI ASSOCIATION 801 CORNER HOUSE, MAIN STREET, PORT ELIZABETH, 6001
   A) 31 Sithongwa Street, Kwa Dwesi, Port Elizabeth, 6001 PORT ELIZABETH AND DISTRICTS TAXI ASSOCIATION
   A) 31 Sithongwa Street, Kwa Dwesi, Port Elizabeth, 6001
   A) 31 Sithongwa Street, Kwa Dwesi, Port Elizabeth, 6001
- 7.1.) Proposed List of Routes
- 7.1.1.) Minibus taxi-type service
- 7.1.1.1. GOVAN MBEKI (PE-Central) (Origin), UPE (Urban) (Nelson Mandela Rural) (Destination) ecbrcwd042(332AG83209UN00045342)From Griffen str taxi rank, Holland Str into Govan Mbeki Ave onto Settlers freeway into Humewood Dr into 2nd Ave into College Campus, into 3rd Ave into Erasmus dr into Admirelity Dr into University Drive and turn at UPE Entrance and return via the same route.
- 7.1.1.2. NU6 Motherwell (Nelson Mandela Rural) (Origin), Griffin Street Taxi Rank (Port Elizabeth) (Destination) ecbrcwd038(3209UR320AG900045315)From NU6 taxi rank, Weza Str, Motherwell into Nzunga Str onto M17 into old Grahamstown Rd through Swartkops, onto N2 freeway through to Griffen Str taxi rank and return via M17 into Nzunga Str into Weza Str into Nyara str into Kaulela Str into Tyityaba Str into Nkcembe Str to Xhama str taxi rank, N12, Motherwell.
- 7.1.1.3. NJOLI (Kwazakhele) (Origin), Engcobo (Destination) ecbrcwd058(332GEE31005D10045362)From Singlemen's Quarters taxi rank, Njoli rd, Kwazakhele into Ntshekisa Str into Ferguson Rd into old Grahamstown Rdn into Baxter Rd into Burman Rd onto N2 via Nanaga via Grahamstown, via Fort Beaufort via Seymour via Whittlesea via Queenstown via Cofimvaba to Engcobo High str taxi rank (pick up & drop off) and return via the same route.
- 7.1.1.4. NJOLI (Kwazakhele) (Origin), Siwalala Taxi Rank (Destination) ecbrcwd057(332GEE30014l10045360)From Singlemen's Quarters taxi rank, Njoli Rd, Kwazakhele into Ntshekisa Str into Ferguson Rd into old Grahamstown rd onto N2 via Nanaga via Grahamstown via Peddie via King William's Town via Komga via Butterworth (drop off) via Idutywa (drop off), via Umtata Main rank, York rd (pick up & drop off) and return via the same route.
- 7.1.1.5. MKWENKWE (KwaDwesi) (Origin), Griffin Street Taxi Rank (Port Elizabeth) (Destination) ecbrcwd046(332EVB320AG900045349)From Mkwenkwe str taxi rank, Kwadwesi along Mkwenkwe str cross Uitenhage rd into Ralo str into Bethelsdorp rd into Uitenhage rd into Commercial rd into Govan Mbeki Ave into Griffen str taxi rank and return via the same route.
- 7.1.1.6. Griffin Street Taxi Rank (Port Elizabeth) (Origin), Mount Pleasant B(Urban) (Nelson Mandela Rural) (Destination) ecbrcwd044(320AG93209US00045347)From Griffen Str taxi rank, Holland Str into Govan Mbeki Ave onto Settlers freeway into Walmer Boulevard into 5th Ave into Villiers Rd into 6th Ave into Main Road (Walmer) into William Moffat Str into Harold Str (Charlo) into Walter Rd into Buffelsfontein Rd (Mount Pleasant) into Athlone Str into Cyrill Str taxi rank and return via High Str same route or Buffelsfontein, Walmer Boulevard, onto Settlers freeway, Strand Str to Griffen Str taxi rank.
- 7.1.1.7. Njoli Square (Nelson Mandela Rural) (Origin), Griffin Street Taxi Rank (Port Elizabeth) (Destination) ecbrcwd021(3209UO320AG900045298)From Njoli Square, Kwazakhele along Njoli Rd into Ntshekisa Str into Commercial Rd, Govan Mbeki Ave to Griffen Str Taxi Rank and return via Holland Str into Govan Mbeki Ave onto Settlers Freeway into Burman Road into Old Grahamstown Rd into Ferguson via Mendi Rd into Ngesi str into Ntshekisa Rd into Njoli Road to Njoli Square,Kwazakhele.

- 7.1.1.8. Griffin Street Taxi Rank (Port Elizabeth) (Origin), Humansdorp (Destination)
  - ecbrcwd062(320AG931008810045366)From Griffin Str taxi rank Holland Str into Govan Mbeki Ave onto Settlers Freeway, onto N2 via R330 to Hankey Main Rd taxi rank (pick up & drop off) proceed R330 to Meerblock taxi rank, Jeffreys Bay (pick up & drop off) back onto R330 onto R102 to Humansdorp taxi rank (pick up & drop off) and return via R102 onto N2 to Griffen Str taxi rank, Port Elizabeth.

23	2) Sicelo Moses Gangxa 9004245458081 New OL	ELIZABETH, 62 5) 1 x 4 (Seating)	
<ul><li>7.1.) Proposed List o</li><li>7.1.1.) Metered taxi</li></ul>	f Routes		· (- · )
ELIZABETH ECBRCWDM	ration - FROM POINTS SITUATED WITHIN TO POINTS SITUATED WITHIN THE PRO MCAB002(ECECBRCWDMCAB0128722)FF ITAN AREA OF PORT ELIZABETH TO PO RETURN.	VINCE OF THE EAS ROM POINTS SITUA	STERN CAPE AND RETURN TED WITHIN THE NELSON MANDELA
 43	2) Cyril, Thomas Sayers 6112035187084 New OL	,	nue, Adcockvale, Port Elizabeth, 6020 Distance Taxi Association
6) 7.1.) Proposed List o		Gazette Number:	PE6 (21 Sep 2018)
7.1.1.) Minibus taxi-t 7.1.1.1. Korsten (Nel	ype service Ison Mandela Rural) (Origin), Cleary Park (N	lelson Mandela Rura	al) (Destination) -

- Park (Nelson Mandela Rural) (Orgin), Cleary Park (Nelson Mandela Rural) (Destination) ecbrcwd074(3200CY3209PK00045431)From taxi rank in Claire Str, Korsten into Cottrell Str into Highfield Rd into Ablett Str into Standford Rd into Aubrey Str or Beetlestone Rd into Kobus Rd into Gail Rd or into Baatjies Str, Helenvale into Fitchards Str Terminus into Old Standford Rd back into Standford Rd into University Rd and into Cleary Park Taxi rank and return via the same route.
- 7.1.1.2. Korsten (Nelson Mandela Rural) (Origin), Timothy Valley (Port Elizabeth) (Destination) ecbrcwd075(3200CY320AGE00045433)From taxi rank in Claire Str, Korsten into Cottrell Str into Durban or Standford Rd Straight to Cleary Park taxi rank through Salsoneville into Rensburg Str, Arcadia into Soudien Rd into William Slabbert Dr, Bloemendal to Timothy Valley (Ext 21) and return via the same route.
- 7.1.1.3. Greenacres (Nelson Mandela Rural) (Origin), Timothy Valley (Port Elizabeth) (Destination) ecbrcwd081(3209PF320AGE00045439)From Greenacres taxi rank into Ring Rd into C.J. Langenhoven Dr into Durban Rd into Cottrell Str into Highfield Rd into Ablett Str into Standford Rd into Aubrey Str into Beetlestone Rd into Kobus Rd into Gail Rd into Helenvale terminus into Standford Rd to Cleary Park taxi rank through Salsoneville into Rensburg Str, Arcadia into Soudien Rd into William Slabbert Dr, Bloemendal to Timothy Valley (Ext 21) and return via the same route.
- 7.1.1.4. Korsten (Nelson Mandela Rural) (Origin), Walmer (Nelson Mandela Rural) (Destination) ecbrcwd076(3200CY3200CH00045434)From taxi rank in Claire Str, Korsten into Cottrell Str into Durban Rd into Langenhoven Dr into Norvic Lane into Haven Rd into Ring Rd proceed into Pickering Str into Second Ave into Frank Str into Sixth Ave into Cape Rd into William Moffet Express Way into Allan Dr into Wheeler Dr into Mildon Rd into Channon Str into William Moffet Express Way into Main Road Walmer to Walmer Park Shopping Complex.

Return : From Walmer Park Shopping Complex into William Moffet Express Way into Circular Dr into A.G. Visser Lane into Overbaakens Rd into William Moffet Express Way towards shopping complex right at San Africa out at San Africa into William Moffet Express Way into Cape Rd into Langenhoven Dr into Durban Rd into Cottrell Str into taxi rank, Claire Str, Korsten.

Alternative Return Route : From William Moffet Express Way into Cape Rd into Sixth Ave into Burt Dr into Langenhoven Dr into Durban Rd into Cottrell Str into taxi rank, Claire Str, Korsten.

- 7.1.1.5. Korsten (Nelson Mandela Rural) (Origin), Greenacres (Nelson Mandela Rural) (Destination) ecbrcwd080(3200CY3209PF00045438)From taxi rank in Claire Str, Korsten into Cottrell Str into Durban Rd into C.J. Langenhoven Dr into Ring Rd into Greenacres taxi rank and return via the same route.
- 7.1.1.6. Korsten (Nelson Mandela Rural) (Origin), Norwich (Nelson Mandela Rural) (Destination) ecbrcwd077(3200CY3209UM00045435)From taxi rank in Claire Str, Korsten into Highfield Rd into Haworthia Dr into Saliehout Str, u-turn at Stream Str back into Saliehout Str into Haworthia Dr into Gail Rd into Saggitarius Rd, u-turn into Saggitarius Str into Gail Rd into Haworthia Dr into Calendula Dr, u-turn at Linum Str back into Calendula Dr into

Haworthia Dr into Highfield Rd into Cottrell Str into Standford Rd via Harrower Rd via Fettes Rd via Kempston Rd via Uitenhage Rd via Govan Mbeki Ave via Holland Str via Russell Rd into Strand Str to Norwich taxi rank and return via the same route.

- 7.1.1.7. Korsten (Nelson Mandela Rural) (Origin), Bethelsdorp (Nelson Mandela Rural) (Destination) ecbrcwd078(3200CY32007C00045436)From taxi rank in Claire Str, Korsten into Cottrell Str into Durban Rd or Standford Rd straight to Cleary Park Taxi Rank into Rensburg Street into Soudien Rd into Akeer Str into Lawrence Erasmus Dr to Ext. 27/28/29/31/32/33/34 into Rensburg Str into Barberry Dr into Velocia Dr into Strelitzia Str into Barberry Dr into Pincushion Str into Rensburg Str into Butterlilly into Barberry Dr into Rensburg Str and return via the same route.
- 7.1.1.8. Korsten (Nelson Mandela Rural) (Origin), Uitenhage (Destination) ecbrcwd079(3200CY3100L900045437)From taxi rank in Claire Str, Korsten into Cottrell Str into Durban Rd or Standford Rd proceed into Rensburg Str into Soudien Rd and then into Old Uitenhage Rd to Durban Rd taxi rank, Uitenhage and return via the same route.
- 7.1.1.9. Greenacres (Nelson Mandela Rural) (Origin), North End (Nelson Mandela Rural) (Destination) ecbrcwd082(3209PF3200D400045440)From Greenacres taxi rank into Cape Rd into Albany Rd into Govan Mbeki Ave to Pier 14 proceed into Theale Str back into Govan Mbeki Ave and return via the same route.
- 7.1.1.1 Norwich (Nelson Mandela Rural) (Origin), Timothy Valley (Port Elizabeth) (Destination) ecbrcwd084(3209UM320AGE00045445)From Norwich taxi rank into Strand Str into Holland Str pass Griffen Str taxi rank into Govan Mbeki Ave onto N2 freeway untill Standford Rd offramp into Standford Rd to Cleary Park taxi rank through Salsoneville into Rensburg Str, Arcadia into Soudien Rd into William Slabbert Dr, Bloemendal to Timothy Valley (Ext 21) and return via the same route.
- 7.1.1.1 Norwich (Nelson Mandela Rural) (Origin), Timothy Valley (Port Elizabeth) (Destination) ecbrcwd085(3209UM320AGE00045446)From Norwich taxi rank into Strand Str into Russell Rd into Govan Mbeki Ave into Theale Str into Fettes Rd into Harrower Rd into Cottrell Str into Highfield Rd into Ablett Str into Standford Rd (or alternatively from Govan Mbeki Ave into Uitenhage Rd into Kempston Rd into Standford Rd) into Aubrey Str into Beetlestone Rd into Kobus Rd into Gail Rd into Helenvale terminus into Standford Rd to Cleary Park taxi rank through Salsoneville into Rensburg Str, Arcadia into Soudien Rd into William Slabbert Dr, Bloemendal to Timothy Valley (Ext 21) and return via the same route.
- 7.1.1.1 Norwich (Nelson Mandela Rural) (Origin), Greenacres (Nelson Mandela Rural) (Destination) ecbrcwd083(3209UM3209PF00045441)From Norwich taxi rank into Strand Str into Grace Str into Govan Mbeki Ave into Whites Rd into Western Rd into Rink Str or around Park Dr and into Rink Str into Cape Rd or straight into Westbourne Rd into Buckingham Rd or from Cape Rd into Albany Rd and into Buckingham Rd into Mount Rd into Cape Rd into Conningham Rd into Norvic Lane and into Rochelle Rd into Pimlicko Str into Ring Rd into Greenacres Taxi Rank and return via the same route.

1) AOECWDLB1502 2) VINCENT EUGENE BOESAK 44 8901085198084	3) 26 Litch Street, Jacksonville, PORT ELIZABETH, 6059
<ul><li>4) not available New OL</li><li>6)</li></ul>	5) 1 x 15 (Seating) Gazette Number: PE6 (21 Sep 2018)
<ul><li>7.1.) Proposed List of Routes</li><li>7.1.1.) Charter service</li></ul>	
	ndela Metropolitan area (Destination) - M POINTS SITUATED WITHIN THE NELSON MANDELA DINTS SITUATED WITHIN THE REPUBLIC OF SOUTH AFRICA
<ol> <li>AOECWDLB1502 2) Cyril, Thomas Sayers 6112035187084 46</li> <li>not available New OL</li> </ol>	<ol> <li>Middleton Avenue, Adcockvale, Port Elizabeth, 6020 East Cape Long Distance Taxi Association</li> <li>1 x 13 (Seating)</li> </ol>
<ul> <li>6) East Cape Long Distance Taxi Association 14 Yew Street, Sanctor, Port Elizabeth, 6020</li> </ul>	Gazette Number: PE6 (21 Sep 2018)
<ul><li>7.1.) Proposed List of Routes</li><li>7.1.1.) Minibus taxi-type service</li></ul>	
Whites Rd into Western Rd into Rink Str or around Park into Buckingham Rd or from Cape Rd into Albany Rd ar	Nelson Mandela Rural) (Destination) - taxi rank into Strand Str into Grace Str into Govan Mbeki Ave into k Dr and into Rink Str into Cape Rd or straight into Westbourne Rd nd into Buckingham Rd into Mount Rd into Cape Rd into I into Pimlicko Str into Ring Rd into Greenacres Taxi Rank and
	110

return via the same route.

- 7.1.1.2. Norwich (Nelson Mandela Rural) (Origin), Timothy Valley (Port Elizabeth) (Destination) ecbrcwd084(3209UM320AGE00045445)From Norwich taxi rank into Strand Str into Holland Str pass Griffen Str taxi rank into Govan Mbeki Ave onto N2 freeway untill Standford Rd offramp into Standford Rd to Cleary Park taxi rank through Salsoneville into Rensburg Str, Arcadia into Soudien Rd into William Slabbert Dr, Bloemendal to Timothy Valley (Ext 21) and return via the same route.
- 7.1.1.3. Norwich (Nelson Mandela Rural) (Origin), Timothy Valley (Port Elizabeth) (Destination) ecbrcwd085(3209UM320AGE00045446)From Norwich taxi rank into Strand Str into Russell Rd into Govan Mbeki Ave into Theale Str into Fettes Rd into Harrower Rd into Cottrell Str into Highfield Rd into Ablett Str into Standford Rd (or alternatively from Govan Mbeki Ave into Uitenhage Rd into Kempston Rd into Standford Rd) into Aubrey Str into Beetlestone Rd into Kobus Rd into Gail Rd into Helenvale terminus into Standford Rd to Cleary Park taxi rank through Salsoneville into Rensburg Str, Arcadia into Soudien Rd into William Slabbert Dr, Bloemendal to Timothy Valley (Ext 21) and return via the same route.
- 7.1.1.4. Korsten (Nelson Mandela Rural) (Origin), Uitenhage (Destination) ecbrcwd079(3200CY3100L900045437)From taxi rank in Claire Str, Korsten into Cottrell Str into Durban Rd or Standford Rd proceed into Rensburg Str into Soudien Rd and then into Old Uitenhage Rd to Durban Rd taxi rank, Uitenhage and return via the same route.
- 7.1.1.5. Korsten (Nelson Mandela Rural) (Origin), Greenacres (Nelson Mandela Rural) (Destination) ecbrcwd080(3200CY3209PF00045438)From taxi rank in Claire Str, Korsten into Cottrell Str into Durban Rd into C.J. Langenhoven Dr into Ring Rd into Greenacres taxi rank and return via the same route.
- 7.1.1.6. Korsten (Nelson Mandela Rural) (Origin), Norwich (Nelson Mandela Rural) (Destination) ecbrcwd077(3200CY3209UM00045435)From taxi rank in Claire Str, Korsten into Highfield Rd into Haworthia Dr into Saliehout Str, u-turn at Stream Str back into Saliehout Str into Haworthia Dr into Gail Rd into Saggitarius Rd, u-turn into Saggitarius Str into Gail Rd into Haworthia Dr into Calendula Dr, u-turn at Linum Str back into Calendula Dr into Haworthia Dr into Highfield Rd into Cottrell Str into Standford Rd via Harrower Rd via Fettes Rd via Kempston Rd via Uitenhage Rd via Govan Mbeki Ave via Holland Str via Russell Rd into Strand Str to Norwich taxi rank and return via the same route.
- 7.1.1.7. Korsten (Nelson Mandela Rural) (Origin), Bethelsdorp (Nelson Mandela Rural) (Destination) ecbrcwd078(3200CY32007C00045436)From taxi rank in Claire Str, Korsten into Cottrell Str into Durban Rd or Standford Rd straight to Cleary Park Taxi Rank into Rensburg Street into Soudien Rd into Akeer Str into Lawrence Erasmus Dr to Ext. 27/28/29/31/32/33/34 into Rensburg Str into Barberry Dr into Velocia Dr into Strelitzia Str into Barberry Dr into Pincushion Str into Rensburg Str into Butterlilly into Barberry Dr into Rensburg Str and return via the same route.
- 7.1.1.8. Korsten (Nelson Mandela Rural) (Origin), Cleary Park (Nelson Mandela Rural) (Destination) ecbrcwd074(3200CY3209PK00045431)From taxi rank in Claire Str, Korsten into Cottrell Str into Highfield Rd into Ablett Str into Standford Rd into Aubrey Str or Beetlestone Rd into Kobus Rd into Gail Rd or into Baatjies Str, Helenvale into Fitchards Str Terminus into Old Standford Rd back into Standford Rd into University Rd and into Cleary Park Taxi rank and return via the same route.
- 7.1.1.9. Greenacres (Nelson Mandela Rural) (Origin), Timothy Valley (Port Elizabeth) (Destination) ecbrcwd081(3209PF320AGE00045439)From Greenacres taxi rank into Ring Rd into C.J. Langenhoven Dr into Durban Rd into Cottrell Str into Highfield Rd into Ablett Str into Standford Rd into Aubrey Str into Beetlestone Rd into Kobus Rd into Gail Rd into Helenvale terminus into Standford Rd to Cleary Park taxi rank through Salsoneville into Rensburg Str, Arcadia into Soudien Rd into William Slabbert Dr, Bloemendal to Timothy Valley (Ext 21) and return via the same route.
- 7.1.1.1 Greenacres (Nelson Mandela Rural) (Origin), North End (Nelson Mandela Rural) (Destination) ecbrcwd082(3209PF3200D400045440)From Greenacres taxi rank into Cape Rd into Albany Rd into Govan Mbeki Ave to Pier 14 proceed into Theale Str back into Govan Mbeki Ave and return via the same route.
- 7.1.1.1 Korsten (Nelson Mandela Rural) (Origin), Timothy Valley (Port Elizabeth) (Destination) ecbrcwd075(3200CY320AGE00045433)From taxi rank in Claire Str, Korsten into Cottrell Str into Durban or Standford Rd Straight to Cleary Park taxi rank through Salsoneville into Rensburg Str, Arcadia into Soudien Rd into William Slabbert Dr, Bloemendal to Timothy Valley (Ext 21) and return via the same route.
- 7.1.1.1 Korsten (Nelson Mandela Rural) (Origin), Walmer (Nelson Mandela Rural) (Destination) ecbrcwd076(3200CY3200CH00045434)From taxi rank in Claire Str, Korsten into Cottrell Str into Durban Rd into Langenhoven Dr into Norvic Lane into Haven Rd into Ring Rd proceed into Pickering Str into Second Ave into Frank Str into Sixth Ave into Cape Rd into William Moffet Express Way into Allan Dr into Wheeler Dr into Mildon Rd into Channon Str into William Moffet Express Way into Main Road Walmer to Walmer Park Shopping Complex.

Return : From Walmer Park Shopping Complex into William Moffet Express Way into Circular Dr into A.G. Visser Lane into Overbaakens Rd into William Moffet Express Way towards shopping complex right at San Africa out at San Africa into William Moffet Express Way into Cape Rd into Langenhoven Dr into Durban Rd into Cottrell Str into taxi rank, Claire Str, Korsten.

Alternative Return Route : From William Moffet Express Way into Cape Rd into Sixth Ave into Burt Dr into Langenhoven Dr into Durban Rd into Cottrell Str into taxi rank, Claire Str, Korsten.

3) 9452 Buyambo Street, Kwazakhele, Port Elizabeth,

- 1) AOECWDLB1502 2) S E Makwetu 3401040369081 52 6205 PORT ELIZABETH AND DISTRICTS TAXI ASSOCIATION 5) 1 x 11 (Seating) 4) not available New OL 6) PORT ELIZABETH AND DISTRICTS TAXI ASSOCIATION Gazette Number: PE6 (21 Sep 2018) 801 CORNER HOUSE, MAIN STREET, PORT ELIZABETH, 6001 7.1.) Proposed List of Routes 7.1.1.) Minibus taxi-type service 7.1.1.1. Griffin Street Taxi Rank (Port Elizabeth) (Origin), Humansdorp (Destination) ecbrcwd062(320AG931008810045366)From Griffin Str taxi rank Holland Str into Govan Mbeki Ave onto Settlers Freeway, onto N2 via R330 to Hankey Main Rd taxi rank (pick up & drop off) proceed R330 to Meerblock taxi rank, Jeffreys Bay (pick up & drop off) back onto R330 onto R102 to Humansdorp taxi rank (pick up & drop off) and return via R102 onto N2 to Griffen Str taxi rank, Port Elizabeth. 7.1.1.2. MKWENKWE (KwaDwesi) (Origin), Griffin Street Taxi Rank (Port Elizabeth) (Destination) ecbrcwd046(332EVB320AG900045349)From Mkwenkwe str taxi rank, Kwadwesi along Mkwenkwe str cross Uitenhage rd into Ralo str into Bethelsdorp rd into Uitenhage rd into Commercial rd into Govan Mbeki Ave into Griffen str taxi rank and return via the same route. 7.1.1.3. NJOLI (Kwazakhele) (Origin), Siwalala Taxi Rank (Destination) - ecbrcwd057(332GEE30014I10045360)From Singlemen's Quarters taxi rank, Njoli Rd, Kwazakhele into Ntshekisa Str into Ferguson Rd into old Grahamstown rd onto N2 via Nanaga via Grahamstown via Peddie via King William's Town via Komga via Butterworth (drop off) via Idutywa (drop off), via Umtata Main rank, York rd (pick up & drop off) and return via the same route. 7.1.1.4. NJOLI (Kwazakhele) (Origin), Engcobo (Destination) - ecbrcwd058(332GEE31005D10045362)From Singlemen's Quarters taxi rank, Njoli rd, Kwazakhele into Ntshekisa Str into Ferguson Rd into old Grahamstown Rdn into Baxter Rd into Burman Rd onto N2 via Nanaga via Grahamstown, via Fort Beaufort via Seymour via Whittlesea via Queenstown via Cofimvaba to Engcobo High str taxi rank (pick up & drop off) and return via the same route. 7.1.1.5. NU6 Motherwell (Nelson Mandela Rural) (Origin), Griffin Street Taxi Rank (Port Elizabeth) (Destination) ecbrcwd038(3209UR320AG900045315)From NU6 taxi rank, Weza Str. Motherwell into Nzunga Str onto M17 into old Grahamstown Rd through Swartkops, onto N2 freeway through to Griffen Str taxi rank and return via M17 into Nzunga Str into Weza Str into Nyara str into Kaulela Str into Tyityaba Str into Nkcembe Str to Xhama str taxi rank, N12, Motherwell. 7.1.1.6. Veeplaas (Nelson Mandela Rural) (Origin), Griffin Street Taxi Rank (Port Elizabeth) (Destination) ecbrcwd030(32007X320AG900045308)From Crown taxi rank, Koyana Str, Veeplaas along Koyana Str into Njoli Rd into Ntshekisa str into Commercial Rd into Govan Mbeki Ave into Griffen Str taxi rank And return via the same route or via Settlers freeway into Commercial Rd into Uitenhage Rd into Spondo Str into Soweto Square into Mbane str into Koyana Str to Crown taxi rank, Koyana Str. 7.1.1.7. Seyisi Square (Nelson Mandela Rural) (Origin), DURBAN (Korsten) (Destination) ecbrcwd024(3209UP332AQQ00045301)From Seyisi Square taxi rank, Kwazakhele along Seyisi Str into Maqanda Str into Moduka Str into Ntshekisa Str into Chase Str into Keeton Str into Rd into Standford Rd into Durban Road taxi rank, Korsten and return via the same route. 7.1.1.8. Seyisi Square (Nelson Mandela Rural) (Origin), Griffin Street Taxi Rank (Port Elizabeth) (Destination) ecbrcwd023(3209UP320AG900045300)From Seyisi Square taxi rank, Kwazakhele along Seyisi Str into Maqanda Str into Moduka Str into Ntshekisa Str into Commercial Rd into Govan Mbeki Ave to Griffin Str taxi rank and return via Holland Str into Govan Mbeki Ave onto Settlers Freeway into Burman Road into Old Grahamstown Rd into Ferguson Rd into Ave A into Tshangana Str into Maqanda Str into Seyisi Square taxi rank. 1) AOECWDLB1502 2) S E Makwetu 3401040369081 3) 9452 Buyambo Street, Kwazakhele, Port Elizabeth, 53 6205 PORT ELIZABETH AND DISTRICTS TAXI ASSOCIATION
- 4) not available New OL

7.1.) Proposed List of Routes

6) PORT ELIZABETH AND DISTRICTS TAXI ASSOCIATION 801 CORNER HOUSE, MAIN STREET, PORT ELIZABETH, 6001

112

5) 1 x 15 (Seating)

Gazette Number: PE6 (21 Sep 2018)

#### 7.1.1.) Minibus taxi-type service

- 7.1.1.1. Seyisi Square (Nelson Mandela Rural) (Origin), Griffin Street Taxi Rank (Port Elizabeth) (Destination) ecbrcwd023(3209UP320AG900045300)From Seyisi Square taxi rank, Kwazakhele along Seyisi Str into Maqanda Str into Moduka Str into Ntshekisa Str into Commercial Rd into Govan Mbeki Ave to Griffin Str taxi rank and return via Holland Str into Govan Mbeki Ave onto Settlers Freeway into Burman Road into Old Grahamstown Rd into Ferguson Rd into Ave A into Tshangana Str into Maqanda Str into Seyisi Square taxi rank.
- 7.1.1.2. Seyisi Square (Nelson Mandela Rural) (Origin), DURBAN (Korsten) (Destination) ecbrcwd024(3209UP332AQQ00045301)From Seyisi Square taxi rank, Kwazakhele along Seyisi Str into Maqanda Str into Moduka Str into Ntshekisa Str into Chase Str into Keeton Str into Rd into Standford Rd into Durban Road taxi rank. Korsten and return via the same route.
- 7.1.1.3. Veeplaas (Nelson Mandela Rural) (Origin), Griffin Street Taxi Rank (Port Elizabeth) (Destination) ecbrcwd030(32007X320AG900045308)From Crown taxi rank, Koyana Str, Veeplaas along Koyana Str into Njoli Rd into Ntshekisa str into Commercial Rd into Govan Mbeki Ave into Griffen Str taxi rank And return via the same route or via Settlers freeway into Commercial Rd into Uitenhage Rd into Spondo Str into Soweto Square into Mbane str into Koyana Str to Crown taxi rank, Koyana Str.
- 7.1.1.4. NU6 Motherwell (Nelson Mandela Rural) (Origin), Griffin Street Taxi Rank (Port Elizabeth) (Destination) ecbrcwd038(3209UR320AG900045315)From NU6 taxi rank, Weza Str, Motherwell into Nzunga Str onto M17 into old Grahamstown Rd through Swartkops, onto N2 freeway through to Griffen Str taxi rank and return via M17 into Nzunga Str into Weza Str into Nyara str into Kaulela Str into Tyityaba Str into Nkcembe Str to Xhama str taxi rank, N12, Motherwell.
- 7.1.1.5. NJOLI (Kwazakhele) (Origin), Engcobo (Destination) ecbrcwd058(332GEE31005D10045362)From Singlemen's Quarters taxi rank. Nioli rd. Kwazakhele into Ntshekisa Str into Ferguson Rd into old Grahamstown Rdn into Baxter Rd into Burman Rd onto N2 via Nanaga via Grahamstown, via Fort Beaufort via Seymour via Whittlesea via Queenstown via Cofimvaba to Engcobo High str taxi rank (pick up & drop off) and return via the same route.
- 7.1.1.6. MKWENKWE (KwaDwesi) (Origin), Griffin Street Taxi Rank (Port Elizabeth) (Destination) ecbrcwd046(332EVB320AG900045349)From Mkwenkwe str taxi rank, Kwadwesi along Mkwenkwe str cross Uitenhage rd into Ralo str into Bethelsdorp rd into Uitenhage rd into Commercial rd into Govan Mbeki Ave into Griffen str taxi rank and return via the same route.
- 7.1.1.7. NJOLI (Kwazakhele) (Origin), Siwalala Taxi Rank (Destination) ecbrcwd057(332GEE30014I10045360)From Singlemen's Quarters taxi rank, Njoli Rd, Kwazakhele into Ntshekisa Str into Ferguson Rd into old Grahamstown rd onto N2 via Nanaga via Grahamstown via Peddie via King William's Town via Komga via Butterworth (drop off) via Idutywa (drop off), via Umtata Main rank, York rd (pick up & drop off) and return via the same route.

7.1.1.8. Griffin Street Taxi Rank (Port Elizabeth) (Origin), Humansdorp (Destination) ecbrcwd062(320AG931008810045366)From Griffin Str taxi rank Holland Str into Govan Mbeki Ave onto Settlers Freeway, onto N2 via R330 to Hankey Main Rd taxi rank (pick up & drop off) proceed R330 to Meerblock taxi rank, Jeffreys Bay (pick up & drop off) back onto R330 onto R102 to Humansdorp taxi rank (pick up & drop off) and return via R102 onto N2 to Griffen Str taxi rank, Port Elizabeth.

- 3) 167 NKADIMENG STREET, JOE SLOVO WEST. Port 1) AOECWDLB1502 2) Thozamile Mabhega 7211085777080 Elizabeth, 6000 PORT ELIZABETH AND DISTRICTS 55 TAXI ASSOCIATION 4) not available New OL
- 6) PORT ELIZABETH AND DISTRICTS TAXI ASSOCIATION 801 CORNER HOUSE, MAIN STREET, PORT ELIZABETH, 6001
- 5) 1 x 15 (Seating) Gazette Number: PE6 (21 Sep 2018)

- 7.1.) Proposed List of Routes
- 7.1.1.) Minibus taxi-type service
- 7.1.1.1. Griffin Street Taxi Rank (Port Elizabeth) (Origin), Humansdorp (Destination) ecbrcwd062(320AG931008810045366)From Griffin Str taxi rank Holland Str into Govan Mbeki Ave onto Settlers Freeway, onto N2 via R330 to Hankey Main Rd taxi rank (pick up & drop off) proceed R330 to Meerblock taxi rank, Jeffreys Bay (pick up & drop off) back onto R330 onto R102 to Humansdorp taxi rank (pick up & drop off) and return via R102 onto N2 to Griffen Str taxi rank, Port Elizabeth.
- 7.1.1.2. NJOLI (Kwazakhele) (Origin), Durban Metro (Destination) ecbrcwd056(332GEE21004R10045359)From Singlemen's Quarters taxi rank, Njoli Rd, Kwazakhele into Ntshekisa Str into Ferguson Rd into old Grahamstown rd onto N2 via Nanaga via Grahamstown via Peddie via King William's Town via Komga via Butterworth (drop off) via Idutywa (drop off), via Umtata Main rank, York rd (drop off & pick up) via Qumbu (drop off) via Mount Frere via Mount Ayliff via Kokstad via Hardin via Port Shepstone via Empangeni to Beria Str taxi rank, Durban (pick up & drop off) and return via the same route

- 7.1.1.3. Griffin Street Taxi Rank (Port Elizabeth) (Origin), East London (Destination) ecbrcwd055(320AG931004U10045358)From Griffen Str taxi rank Holland Str into Govan Mbeki Avenue onto Settlers Freeway, N2 north via Colchester, via Grahamstown, via Beaufort Street taxi rank (drop off) via Peddie taxi rank (drop off) to Cathcart Str taxi rank, King William's Town (pick up & drop off) proceed onto N2 to Mdantsane, Qumza High Way taxi rank, East London (pick up & drop off) and return via the same route.
- 7.1.1.4. NJOLI (Kwazakhele) (Origin), Engcobo (Destination) ecbrcwd058(332GEE31005D10045362)From Singlemen's Quarters taxi rank, Njoli rd, Kwazakhele into Ntshekisa Str into Ferguson Rd into old Grahamstown Rdn into Baxter Rd into Burman Rd onto N2 via Nanaga via Grahamstown, via Fort Beaufort via Seymour via Whittlesea via Queenstown via Cofimvaba to Engcobo High str taxi rank (pick up & drop off) and return via the same route.
- 7.1.1.5. NU6 Motherwell (Nelson Mandela Rural) (Origin), Griffin Street Taxi Rank (Port Elizabeth) (Destination) ecbrcwd038(3209UR320AG900045315)From NU6 taxi rank, Weza Str, Motherwell into Nzunga Str onto M17 into old Grahamstown Rd through Swartkops, onto N2 freeway through to Griffen Str taxi rank and return via M17 into Nzunga Str into Weza Str into Nyara str into Kaulela Str into Tyityaba Str into Nkcembe Str to Xhama str taxi rank, N12, Motherwell.
- 7.1.1.6. GOVAN MBEKI (PE-Central) (Origin), UPE (Urban) (Nelson Mandela Rural) (Destination) ecbrcwd042(332AG83209UN00045342)From Griffen str taxi rank, Holland Str into Govan Mbeki Ave onto Settlers freeway into Humewood Dr into 2nd Ave into College Campus, into 3rd Ave into Erasmus dr into Admirelity Dr into University Drive and turn at UPE Entrance and return via the same route.
- 7.1.1.7. GOVAN MBEKI (PE-Central) (Origin), UPE (Urban) (Nelson Mandela Rural) (Destination) ecbrcwd041(332AG83209UN00045341)From Griffen str taxi rank, Holland Str into Govan Mbeki Ave onto Settlers Freeway into Humewood Dr into Admirelity Dr into University Dr and turn at UPE Entrance and return via the same route.
- 7.1.1.8. KwaNoxolo (Nelson Mandela Rural) (Origin), Griffin Street Taxi Rank (Port Elizabeth) (Destination) ecbrcwd032(320079320AG900045309)From KwaNoxolo Township taxi rank into old Uitenhage Rd through Kleinskool, Main Rd, Missionvale into Uitenhage Rd into Commercial Rd, into Govan Mbeki Ave into Griffen Str taxi rank and return via Holland str onto Settlers Freeway into Commercial Rd into Uitenhage Rd, Main Rd, Missionvale, Kleinskool to KwaNoxolo taxi rank.

3) 167 NKADIMENG STREET, JOE SLOVO WEST, Port

TAXI ASSOCIATION 5) 1 x 15 (Seating)

Gazette Number: PE6 (21 Sep 2018)

Elizabeth, 6000 PORT ELIZABETH AND DISTRICTS

- 7.1.1.9. Njoli Square (Nelson Mandela Rural) (Origin), Griffin Street Taxi Rank (Port Elizabeth) (Destination) ecbrcwd021(3209UO320AG900045298)From Njoli Square, Kwazakhele along Njoli Rd into Ntshekisa Str into Commercial Rd, Govan Mbeki Ave to Griffen Str Taxi Rank and return via Holland Str into Govan Mbeki Ave onto Settlers Freeway into Burman Road into Old Grahamstown Rd into Ferguson via Mendi Rd into Ngesi str into Ntshekisa Rd into Njoli Road to Njoli Square,Kwazakhele.
- 1) AOECWDLB1502 2) Thozamile Mabheqa 7211085777080 56
- 4) not available New OL
- 6) PORT ELIZABETH AND DISTRICTS TAXI ASSOCIATION 801 CORNER HOUSE, MAIN STREET, PORT ELIZABETH, 6001

7.1.) Proposed List of Routes

- 7.1.1.) Minibus taxi-type service
- 7.1.1.1. Njoli Square (Nelson Mandela Rural) (Origin), Griffin Street Taxi Rank (Port Elizabeth) (Destination) ecbrcwd021(3209UO320AG900045298)From Njoli Square, Kwazakhele along Njoli Rd into Ntshekisa Str into Commercial Rd, Govan Mbeki Ave to Griffen Str Taxi Rank and return via Holland Str into Govan Mbeki Ave onto Settlers Freeway into Burman Road into Old Grahamstown Rd into Ferguson via Mendi Rd into Ngesi str into Ntshekisa Rd into Njoli Road to Njoli Square,Kwazakhele.
- 7.1.1.2. KwaNoxolo (Nelson Mandela Rural) (Origin), Griffin Street Taxi Rank (Port Elizabeth) (Destination) ecbrcwd032(320079320AG900045309)From KwaNoxolo Township taxi rank into old Uitenhage Rd through Kleinskool, Main Rd, Missionvale into Uitenhage Rd into Commercial Rd, into Govan Mbeki Ave into Griffen Str taxi rank and return via Holland str onto Settlers Freeway into Commercial Rd into Uitenhage Rd, Main Rd, Missionvale, Kleinskool to KwaNoxolo taxi rank.
- 7.1.1.3. Soweto-on-Sea (Nelson Mandela Rural) (Origin), DURBAN (Korsten) (Destination) ecbrcwd026(3200D9332AQQ00045304)From Soweto taxi rank, Johnson Rd, Zwide along Johnson Road into Koyana Str into Spondo Str into Uitenhage Rd into Chase Str into Keeton Str into Lindsay Rd into Standford Rd into Durban Rd taxi rank, Korsten and return via the same route.
- 7.1.1.4. GOVAN MBEKI (PE-Central) (Origin), UPE (Urban) (Nelson Mandela Rural) (Destination) -

ecbrcwd042(332AG83209UN00045342)From Griffen str taxi rank, Holland Str into Govan Mbeki Ave onto Settlers freeway into Humewood Dr into 2nd Ave into College Campus, into 3rd Ave into Erasmus dr into Admirelity Dr into University Drive and turn at UPE Entrance and return via the same route.

- 7.1.1.5. NU6 Motherwell (Nelson Mandela Rural) (Origin), Griffin Street Taxi Rank (Port Elizabeth) (Destination) ecbrcwd038(3209UR320AG900045315)From NU6 taxi rank, Weza Str, Motherwell into Nzunga Str onto M17 into old Grahamstown Rd through Swartkops, onto N2 freeway through to Griffen Str taxi rank and return via M17 into Nzunga Str into Weza Str into Nyara str into Kaulela Str into Tyityaba Str into Nkcembe Str to Xhama str taxi rank, N12, Motherwell.
- 7.1.1.6. NGONYAMA (Motherwell) (Origin), Uitenhage (Destination) ecbrcwd059(332KSP3100L900045363)From Ngxungxu taxi rank, NU1, Ngonyama str, Motherwell along Ngoyama str into Maku rd into Addo rd onto M20 onto M6 Despatch rd into Durban rd taxi rank, Uitenhage (pick up & drop off) and return via the same route.
- 7.1.1.7. NJOLI (Kwazakhele) (Origin), Engcobo (Destination) ecbrcwd058(332GEE31005D10045362)From Singlemen's Quarters taxi rank, Njoli rd, Kwazakhele into Ntshekisa Str into Ferguson Rd into old Grahamstown Rdn into Baxter Rd into Burman Rd onto N2 via Nanaga via Grahamstown, via Fort Beaufort via Seymour via Whittlesea via Queenstown via Cofimvaba to Engcobo High str taxi rank (pick up & drop off) and return via the same route.
- 7.1.1.8. NJOLI (Kwazakhele) (Origin), Durban Metro (Destination) ecbrcwd056(332GEE21004R10045359)From Singlemen's Quarters taxi rank, Njoli Rd, Kwazakhele into Ntshekisa Str into Ferguson Rd into old Grahamstown rd onto N2 via Nanaga via Grahamstown via Peddie via King William's Town via Komga via Butterworth (drop off) via Idutywa (drop off), via Umtata Main rank, York rd (drop off & pick up) via Qumbu (drop off) via Mount Frere via Mount Ayliff via Kokstad via Hardin via Port Shepstone via Empangeni to Beria Str taxi rank, Durban (pick up & drop off) and return via the same route.
- 7.1.1.9. Griffin Street Taxi Rank (Port Elizabeth) (Origin), Humansdorp (Destination) ecbrcwd062(320AG931008810045366)From Griffin Str taxi rank Holland Str into Govan Mbeki Ave onto Settlers Freeway, onto N2 via R330 to Hankey Main Rd taxi rank (pick up & drop off) proceed R330 to Meerblock taxi rank, Jeffreys Bay (pick up & drop off) back onto R330 onto R102 to Humansdorp taxi rank (pick up & drop off) and return via R102 onto N2 to Griffen Str taxi rank, Port Elizabeth.

1) AOECWDLB1502 59	2) GODFREY LUVUYO RAMNCWANA 8303216176081	3) 8 Geodea court	ts, Northend, PORT ELIZABETH, 6200
4) not available 6)	New OL	5) 1 x 4 (Seating) Gazette Number:	PE6 (21 Sep 2018)

7.1.) Proposed List of Routes

7.1.1.) Metered taxi

7.1.1.1. Area of Operation - FROM POINTS SITUATED WITHIN THE NELSON MANDELA METROPOLITAN AREA OF PORT ELIZABETH TO POINTS SITUATED WITHIN THE PROVINCE OF THE EASTERN CAPE AND RETURN. -ECBRCWDMCAB002(ECECBRCWDMCAB0128722)FROM POINTS SITUATED WITHIN THE NELSON MANDELA METROPOLITAN AREA OF PORT ELIZABETH TO POINTS SITUATED WITHIN THE PROVINCE OF THE EASTERN CAPE AND RETURN.

## QUEENSTOWN

Address to which representations must be submitted: Department of Roads & Transport, Province of the Eastern Cape, Private Bag X7185, Queenstown, 5320, South Africa.

## CHRIS HANI DISTRICT

- 1) AOECCHLB14873 2) M E Xalabile 5403035877084
- 4) not available New OL
- 6)

2

- 7.1.) Proposed List of Routes
- 7.1.1.) Minibus taxi-type service

- 3) P O B OX 4, ENGCOBO, ENGCOBO, 5050 United Engcobo Taxi Association 5) 1 x 15 (Seating) Gazette Number: QTN3 (30 Aug 2018)
- 7.1.1.1. Engcobo (Origin), Durban Taxi Rank (Destination) ecbrcchd2440(31005D20018410200557)From Engcobo Taxi Rang towards Mganduli via Idutywa, Port St Johns, Lusikisiki, Flagstaff, Bizana, Port Edward or via Bulwa, Underberg, Bethlehem, Villiers, Standerton or towards Umtata via Tsolo Qumbu, Mount Frere, Mount Ayliff, Kokstad, Umzimkulu, Ixopo, Pietermaritzburg or via Portshepston to Durban and return either way.
- 7.1.1.2. Engcobo (Origin), Cape Town Taxi Rank(Cape Town) (Destination) ecbrcchd2441(31005D4000WB10200558)From Engcobo Taxi Rank via Tsomo, Cofimvaba, Queenstown, take R61 via Tarkastad, Cradock join Graaff-Reinet, Aberdeen, Bloemfontein, Leeu-Gamka, Laingsburg, Toiseriver, Worcester, Paarl take N6 via Cathcart, Stutterheim, King William's Town, East London, Port Alfred, Alexandria, or join R67 via Whittlesea, Fort Beaufort, Grahamstown, join N2 via Port Elizabeth, Humansdorp, Plettenberg bay, Knysna, Wilderness, George, Mosselbay, Riversdale, Heideberg, Swellendam via Montagu or join R72 via Durbanville, Bellville, Milnerton, Kraaifontein, Kuilsriver, Stellenbosch join N2 via Caledon, Campsbay, Grabouw, Somerset west, Strand or join R397 via Molteno, Burgersdorp, Bethuli, Steynsberg, Middleburg or join N9 via Willowmore, Uniondale join N12 via Oudtshoorn, join R62 via Ladysmith, via Ceres, Wellington, Boland area, Khayelitsha, Nyanga, Phillipi, Langa to Cape Town and return either way.
- 7.1.1.3. Engcobo (Origin), JOHANNESBURG PARK CITY MAIN TAXI RANK (Destination) ecbrcchd2442(31005D1001S010200559)From Engcobo via Elliot, Barkly East, Lady Grey, Sterkspruit, Zastron, Wepener, Hobhouse, Tweespruit, Verkeerdevlei, join N1 via Lady Brand, Clocolan, Wellington, Senekal, Heilbron, Sasolburg, Vereeniging, Natalspruit, Germiston, Voslorus, Daveyton, Witbank or via Indwe, Dordrecht, Jamestown, Aliwal North, Rouxville, Smithfield, Redersburg, Bloemfontein, join N1 via Wynburg, Ventersburg, Kroonstad, Pretoria, Polokwane, or via Brandfort, Theunissen, Welkom, Virginia, Orkney, Klerksdorp, Ventersdorp, Rustenburg, Northern, Thabazimbi, Liphalele, or via Parys, Fochville Carletonville to Johannesburg and return either way
- 7.1.1.4. Engcobo (Origin), Kokstad (Destination) ecbrcchd238(31005D21009Z10047010)Passengers and their personal effects from Ngcobo join R61 to Umthatha join N2 to Tsolo, Qumbu, Mt'Frere, Mt' Ayliff, Kokstad, Mgababa and return
- 7.1.1.5. Engcobo (Origin), Paarl (Destination) ecbrcchd239(31005D4100GH10047011)From Ngcobo taxi rank join R61 to Tsomo, Cofimvaba, Queenstown, Tarkatad, Cradock, Graafreinet, Arbedeen, Beaufort West, Lynsburg, Toiseriver, Wocester, Paarl and return
- 7.1.1.6. Engcobo (Origin), Cape Town CBD (City of Cape Town) (Destination) ecbrcchd240(31005D4209SS10047012)From Ngcobo taxi rank join R61 to Umthatha via Mqanduli, join N2 to Idutywa, Butterworth, East London, King Williams'town, Grahamstown, Port Elizabeth, Cape Town and return.
- 7.1.1.7. Engcobo (Origin), Bizana (Destination) ecbrcchd241(31005D31001F10047013)From Ngcobo taxi rank join R61 to Umthatha Lebode, Ngqeleni, Port St Johns, Flagstaff, Bizana and return
- 7.1.1.8. Engcobo (Origin), Pretoria (Destination) ecbrcchd242(31005D1100HM10047014)From Ngcobo taxi rank join N1 to Bloemfontein, Germiston, Johannesburg, Pretoria and return.
- 7.1.1.9. Engcobo (Origin), Pietermaritzburg (PMB/Msunduzi) (Destination) ecbrcchd243(31005D22068T10047015)From Ngcobo taxi rank join R61 to Umthatha join N2 to Umzimkhulu join R56 to Matatiele, Mt'Fletcher, Ixhopo, Richmond, Pietermaritzburg and return
- Engcobo (Origin), Welkom (Via Point 1), Rustenburg (Via Point 2), Klerksdorp (Destination) -7.1.1.1 ecbrcchd244(31005D61009S10047016)From Ngcobo taxi rank join R30 to Welkom, Rusternburg, Klerksdorp and return on the same route

1) AOECCHLB14875 2) MICHAEL NDODOMZI NGWANE		3) P.O. BOX 506, COFIMVABA, COFIMVABA, 5380
2	7401195513083	COFIMVABA TAXI ASSOCIATION
<ol><li>not available</li></ol>	New OL	5) 1 x 13 (Seating)
6)		Gazette Number: QTN3 (30 Aug 2018)

6)

7.1.) Proposed List of Routes

7.1.1.) Minibus taxi-type service

7.1.1.1. Cofimvaba (Origin), Cape Town CBD (City of Cape Town) (Destination) - ecbrcud116(3100394209SS10047001)Taxi passengers and their personal effects from Cofimvaba taxi rank join R61 and N6 to Queenstown, Tarkastad, Cradock, Graafreinet join N9 to Arbdeen, Beaufort West, Langeen, Lainsburg, Tourism, Deperence, Worcester, Paarl, Khayelitsha,

Langa, Gugulethu, Nyanga, Capetown and return the same route

- 7.1.1.2. Cofimvaba (Origin), Durban Metro (Destination) ecbrcud117(31003921004R10047002)From Cofimvaba taxi rank join R61 to Ngcobo, Umthatha, join N2 via Tsolo to Qumbu, Mt Frere, Mt'Ayliff, Kokstad, Umzimkhulu join R56 to Durban.
- 7.1.1.3. Cofimvaba (Origin), Pretoria (Destination) ecbrcud118(3100391100HM10047005)From Cofimvaba taxi rank join R61 and N6 to Queenstown, Jamestown Aliwal North, Rouxville, Smithfield, Reedersburg, Bloemfontein, Welkom, Orkney, Klerksdorp, Rustenburg, join N1 to Johannesburg, Kroonstad, Parys, Vereeniging, Sasol, Pretoria and retun.
- 7.1.1.4. Cofimvaba (Origin), East London (Destination) ecbrcud119(31003931004U10047006)From Cofimvaba taxi rank join R61 and T36 to Tsomo, Ngqamakwe, Ndabakazi, join N2 to Kei River to East London and return.
- 7.1.1.5. Cofimvaba (Origin), Butterworth (Destination) ecbrcud120(31003931002F10047007)From Cofimvaba taxi rank join R61 and T36 to Tsomo, NNdabakazi to Butterworth and return.
- 7.1.1.6. Cofimvaba (Origin), King Williams Town (Destination) ecbrcud121(31003931009P10047008)From Cofimvaba taxi rank join R61 and N6 to Cathcart, Stutterheim to King William's town and return
- 7.1.1.7. Cofimvaba (Origin), Port Elizabeth (Destination) ecbrcud122(3100393100NP10047009)From Cofimvaba taxi rank join T61 and N6 to Cathcart, Seymour, Fort Beafort, Grahamstown join N2 to Port Elizabeth and return on the same route with passengers.
- 7.1.1.8. Cofimvaba Taxi Rank (Origin), JOHANNESBURG PARK CITY MAIN TAXI RANK (Destination) ecbrcud12210(3001E61001S010222036)From Cofimvaba Taxi Rank join R61 via Queenstown pick up and drop off then join N6 to Jamestown via Aliwal North, Rouxville, Smithfield, Redersburg, Bloemfontein, turn right to Hayer Road drop off in Bloemfontein Train Station, pick up, turn right and join Raymond Mhlaba Street, join N1 via Winburg, Ventersburg, Kroonstad, join Villiers Street to Johannesburg Park City Taxi Rank, drop off and load and return back the same route to Cofimvaba Taxi Rank or from Cofimvaba join R61 to Ngcobo turn left then proceed to Cala, Elliot, Indwe, join R58 to Barkly East via Lady Gray, turn right to R392 via Herschel, join R726 to Zastrol, Van Standers, Wepener, Hope House, Ladybrand, Clocoland, Fixburg, join R26 via Fouriesburg, Bethlehem, Twelling, Villiers, join N3 via Hidleburg,Germiston, Bosburg, Albarton to Johannesburg Park Station Taxi Rank, drop off and load and return back the same route to Cofimvaba Taxi Rank
- 7.1.1.9. Cofimvaba Taxi Rank (Origin), Cape Town Taxi Rank(Cape Town) (Destination) ecbrcud12211(3001E64000WB10222038)From Cofimvaba Taxi Rank join R61 via Queenstown pick up at BP Garage, join R67 via Sada, pick up and proceed to Seymour, Fort Beaufort, via Grahamstown, join N2 to Port Elizabeth, Humansdorp, Plettenberg Bay, Knysna, George, Moselbay, drop off and pick up via Hiddleburg, drop off via Swelendam drop off, join R60 to Robertson, drop off and pick up join N2 to Caledon, drop off, join R320 via Harimanus drop off via Hawston, join N2 to Board river via Grabouw, Somerset West, Firgrove to Cape Town allocated Taxi Rank drop off and load and return back pick up from all allocated Taxi Ranks to Cofimvaba Taxi Rank.
- 7.1.1.1 Cofimvaba Taxi Rank (Origin), Rustenburg Taxi Rank(Rustenburg) (Destination) ecbrcud12212(3001E66000YJ10222039)From Cofimvaba Taxi Rank join R61 via Queenstown pick up at Train Station, via Jamestown, Aliwal North pick at Engine Garage, Rouxville, Smithfield, pass Riederburg, turn left take N1 via Bloemfontein, turn left join R30 via Brandfort, pass Theunissen, join R73 via Virginia Taxi Rank via Thabong, join R34 via Odendaalsrus, drop off at Taxi Rank via Bothaville, Orkney, drop off at Engine Garage via Kleksdorp Mines drop off, via Ventersdorp, via Derby turn left to R52 Rustenburg Mines, join M4 Marikana, via Brits, Bob Mines, Siza, Jabula, Ntabeni No. 6, No. 8, join R510 Northam drop off and return to Rustenburg Taxi Rank drop off and pick up from all drop offs and return back to Cofimvaba pick up from all Taxi Ranks.
- 7.1.1.1 Cofimvaba Taxi Rank (Origin), Middelburg MP (Destination) ecbrcud12215(3001E68100DN10235551)From Cofimvaba Taxi Rank join R61 via Queenstown pick at BP Garage via Jamestown, Aliwal North, Rouxville turn right R726 via Zastrom, Van Standerson, Wepener, Hobhouse, turn left to R709 via Thabanchu, join M8 Tweespruit, Lady Brand, clocoland, join R703 via Ficksburg, join R26 via Fouriesburg, Bethlehem, join M5 via Harrismith, turn left to Warden, join R34 via Vrede, join R546 via Standerton drop off at Temporary Rank, join R23 to Heidelberg, Nigel, join M17 via Springs, Delmas Taxi Rank drop off join M12 to Ogies Temporary Taxi Rank drop off join R545 to Kriel Taxi Rank drop off join R544 Emalahleni, Middelburg Taxi Rank drop off join N4 Secunda Taxi Rank drop off and pick up and return back to Cofimvaba and pick up from drop offs taxi Rank
- 7.1.1.1 Cofimvaba Taxi Rank (Origin), Welkom (Destination) ecbrcud12213(3001E67100MF10222040)From Cofimvaba Taxi Rank join R61 via Queenstown, pick up at Rail Way Station, join N6 via Jamestown pick up at Caltex Garage, via Aliwal North, pick at Engine Garage, via Rouxville, Smithfield, Reddersburg, Church Street, drop off Majakathatha Taxi Rank join Havery Road drop off at Rail Way Station, pick up join Raymond Mhlaba, join N1 turn left to R30 via Brandfort, drop off via Theunissen drop off at the Garage via Virginia Taxi Rank drop off, join R73 at Welkom Mines drop off, Thabong drop off, Kutlwanong drop off, Seplas drop off, Welkom Taxi Rank drop off and pick up and return back the same route to Cofimvaba pick up from all drop off points.
- 7.1.1.1 Cofimvaba Taxi Rank (Origin), CARLETONVILLE MAIN TAXI RANK (Destination) ecbrcud12214(3001E610000M10222042)From Cofimvaba Taxi Rank, join R61 via Queenstown join N6, via Jamestown,

Rouxville, Smithfield, Reddersburg, Church Street via Bloemfontein, turn right to Raymond Mhlaba Street, proceed to N1 pass Verkeerdevier, via Winberg, drop off at Total Garage, proceed straight via Venterburg, via Kroonstad, join R721 via Vredefort, proceed to Parys, join R53 via Potchefstroom, join R500 via Vanderbijlpark, proceed and join R59 via Vereeniging, drop off, proceed to Sebokeng, drop off, join N12 via Lenasia, drop off and proceed to Westonaria, drop off and proceed to Fochville, drop off proceed to Carletonville Taxi Rank drop off join R500 Randfontein drop off, join N14 via Roodepoort, drop off and back to Carletonville Taxi Rank load and return to Cofimvaba (load to all pick up points and authorized taxi ranks)

O. BOX 506, COFIMVABA, COFIMVABA, 5380
OFIMVABA TAXI ASSOCIATION
x 15 (Seating)
tte Number: QTN3 (30 Aug 2018)

7.1.) Proposed List of Routes

7.1.1.) Minibus taxi-type service

7.1.1.1. Cofimvaba Taxi Rank (Origin), CARLETONVILLE MAIN TAXI RANK (Destination) -

- ecbrcud12214(3001E610000M10222042)From Cofimvaba Taxi Rank, join R61 via Queenstown join N6, via Jamestown, Rouxville, Smithfield, Reddersburg, Church Street via Bloemfontein, turn right to Raymond Mhlaba Street, proceed to N1 pass Verkeerdevier, via Winberg, drop off at Total Garage, proceed straight via Venterburg, via Kroonstad, join R721 via Vredefort, proceed to Parys, join R53 via Potchefstroom, join R500 via Vanderbijlpark, proceed and join R59 via Vereeniging, drop off, proceed to Sebokeng, drop off, join N12 via Lenasia, drop off and proceed to Westonaria, drop off and proceed to Fochville, drop off proceed to Carletonville Taxi Rank drop off join R500 Randfontein drop off, join N14 via Roodepoort, drop off and back to Carletonville Taxi Rank load and return to Cofimvaba (load to all pick up points and authorized taxi ranks)
- 7.1.1.2. Cofimvaba Taxi Rank (Origin), Middelburg MP (Destination) ecbrcud12215(3001E68100DN10235551)From Cofimvaba Taxi Rank join R61 via Queenstown pick at BP Garage via Jamestown, Aliwal North, Rouxville turn right R726 via Zastrom, Van Standerson, Wepener, Hobhouse, turn left to R709 via Thabanchu, join M8 Tweespruit, Lady Brand, clocoland, join R703 via Ficksburg, join R26 via Fouriesburg, Bethlehem, join M5 via Harrismith, turn left to Warden, join R34 via Vrede, join R546 via Standerton drop off at Temporary Rank, join R23 to Heidelberg, Nigel, join M17 via Springs, Delmas Taxi Rank drop off join M12 to Ogies Temporary Taxi Rank drop off join R545 to Kriel Taxi Rank drop off join R544 Emalahleni, Middelburg Taxi Rank drop off join N4 Secunda Taxi Rank drop off and pick up and return back to Cofimvaba and pick up from drop offs taxi Rank
- 7.1.1.3. Cofimvaba Taxi Rank (Origin), Rustenburg Taxi Rank(Rustenburg) (Destination) ecbrcud12212(3001E66000YJ10222039)From Cofimvaba Taxi Rank join R61 via Queenstown pick up at Train Station, via Jamestown, Aliwal North pick at Engine Garage, Rouxville, Smithfield, pass Riederburg, turn left take N1 via Bloemfontein, turn left join R30 via Brandfort, pass Theunissen, join R73 via Virginia Taxi Rank via Thabong, join R34 via Odendaalsrus, drop off at Taxi Rank via Bothaville, Orkney, drop off at Engine Garage via Kleksdorp Mines drop off, via Ventersdorp, via Derby turn left to R52 Rustenburg Mines, join M4 Marikana, via Brits, Bob Mines, Siza, Jabula, Ntabeni No. 6, No. 8, join R510 Northam drop off and return to Rustenburg Taxi Rank drop off and pick up from all drop offs and return back to Cofimvaba pick up from all Taxi Ranks.
- 7.1.1.4. Cofimvaba Taxi Rank (Origin), Welkom (Destination) ecbrcud12213(3001E67100MF10222040)From Cofimvaba Taxi Rank join R61 via Queenstown, pick up at Rail Way Station, join N6 via Jamestown pick up at Caltex Garage, via Aliwal North, pick at Engine Garage, via Rouxville, Smithfield, Reddersburg, Church Street, drop off Majakathatha Taxi Rank join Havery Road drop off at Rail Way Station, pick up join Raymond Mhlaba, join N1 turn left to R30 via Brandfort, drop off via Theunissen drop off at the Garage via Virginia Taxi Rank drop off, join R73 at Welkom Mines drop off, Thabong drop off, Kutlwanong drop off, Seplas drop off, Welkom Taxi Rank drop off and pick up and return back the same route to Cofimvaba pick up from all drop off points.
- 7.1.1.5. Cofimvaba Taxi Rank (Origin), JOHANNESBURG PARK CITY MAIN TAXI RANK (Destination) ecbrcud12210(3001E61001S010222036)From Cofimvaba Taxi Rank join R61 via Queenstown pick up and drop off then join N6 to Jamestown via Aliwal North, Rouxville, Smithfield, Redersburg, Bloemfontein, turn right to Hayer Road drop off in Bloemfontein Train Station, pick up, turn right and join Raymond Mhlaba Street, join N1 via Winburg, Ventersburg, Kroonstad, join Villiers Street to Johannesburg Park City Taxi Rank, drop off and load and return back the same route to Cofimvaba Taxi Rank or from Cofimvaba join R61 to Ngcobo turn left then proceed to Cala, Elliot, Indwe, join R58 to Barkly East via Lady Gray, turn right to R392 via Herschel, join R726 to Zastrol, Van Standers, Wepener, Hope House, Ladybrand, Clocoland, Fixburg, join R26 via Fouriesburg, Bethlehem, Twelling, Villiers, join N3 via Hidleburg,Germiston, Bosburg, Albarton to Johannesburg Park Station Taxi Rank, drop off and load and return back the same route to Cofimvaba Taxi Rank
- 7.1.1.6. Cofimvaba Taxi Rank (Origin), Cape Town Taxi Rank(Cape Town) (Destination) ecbrcud12211(3001E64000WB10222038)From Cofimvaba Taxi Rank join R61 via Queenstown pick up at BP Garage, join R67 via Sada, pick up and proceed to Seymour, Fort Beaufort, via Grahamstown, join N2 to Port Elizabeth, Humansdorp, Plettenberg Bay, Knysna, George, Moselbay, drop off and pick up via Hiddleburg, drop off via Swelendam drop off, join R60 to Robertson, drop off and pick up join N2 to Caledon, drop off, join R320 via Harimanus drop off via

Hawston, join N2 to Board river via Grabouw, Somerset West, Firgrove to Cape Town allocated Taxi Rank drop off and load and return back pick up from all allocated Taxi Ranks to Cofimvaba Taxi Rank.

- 7.1.1.7. Cofimvaba (Origin), Cape Town CBD (City of Cape Town) (Destination) ecbrcud116(3100394209SS10047001)Taxi passengers and their personal effects from Cofimvaba taxi rank join R61 and N6 to Queenstown, Tarkastad, Cradock, Graafreinet join N9 to Arbdeen, Beaufort West, Langeen, Lainsburg, Tourism, Deperence, Worcester, Paarl, Khayelitsha, Langa, Gugulethu, Nyanga, Capetown and return the same route
- 7.1.1.8. Cofimvaba (Origin), King Williams Town (Destination) ecbrcud121(31003931009P10047008)From Cofimvaba taxi rank join R61 and N6 to Cathcart, Stutterheim to King William's town and return
- 7.1.1.9. Cofimvaba (Origin), Port Elizabeth (Destination) ecbrcud122(3100393100NP10047009)From Cofimvaba taxi rank join T61 and N6 to Cathcart, Seymour, Fort Beafort, Grahamstown join N2 to Port Elizabeth and return on the same route with passengers.
- 7.1.1.1 Cofimvaba (Origin), East London (Destination) ecbrcud119(31003931004U10047006)From Cofimvaba taxi rank join R61 and T36 to Tsomo, Ngqamakwe, Ndabakazi, join N2 to Kei River to East London and return.
- 7.1.1.1 Cofimvaba (Origin), Butterworth (Destination) ecbrcud120(31003931002F10047007)From Cofimvaba taxi rank join R61 and T36 to Tsomo, NNdabakazi to Butterworth and return.
- 7.1.1.1 Cofimvaba (Origin), Durban Metro (Destination) ecbrcud117(31003921004R10047002)From Cofimvaba taxi rank join R61 to Ngcobo, Umthatha, join N2 via Tsolo to Qumbu, Mt Frere, Mt'Ayliff, Kokstad, Umzimkhulu join R56 to Durban.
- Cofimvaba (Origin), Pretoria (Destination) ecbrcud118(3100391100HM10047005)From Cofimvaba taxi rank join R61 7.1.1.1 and N6 to Queenstown, Jamestown Aliwal North, Rouxville, Smithfield, Reedersburg, Bloemfontein, Welkom, Orkney, Klerksdorp, Rustenburg, join N1 to Johannesburg, Kroonstad, Parys, Vereeniging, Sasol, Pretoria and retun.

1) AOECCHLB148762) S MRWEBI 8306085263088	<ol> <li>P.O. BOX 125, LADY FRERE, LADY FRERE, 5410</li></ol>	
9	Lady Frere Taxi Association	
<ol> <li>4) not available</li> <li>New OL</li> <li>6)</li> </ol>	5) 1 x 15 (Seating) Gazette Number: QTN3 (30 Aug 2018)	

7.1.) Proposed List of Routes

- 7.1.1.) Minibus taxi-type service
- 7.1.1.1. Lady Frere Taxi Rank (Origin), Cape Town Taxi Rank(Cape Town) (Destination) -
- ecbrcchd0651(30014K4000WB10199034)From Lady Frere Taxi Rank join R396 via Queenstown, join R61 via Tarkastad, Cradock, join N9 via GraafF-Reinet, Aberdeen, or join N6 via Cartcath, Stuttereim, King William's Town, Bisho, East London, join R72 via Port Alfred, Alexandria, or join R61 via Beafort West, join N1 via Lainsburg, Worcester, Wellington, Paarl, Durbanville, Bellville, Milnerton, Kraaifontein, Kuilsriver, Stellenbosch, or join R67 via Whittlesea, Fort Beaufort, Grahamstown, join N2 via Port Elizabeth, Humansdorp, Plettenberg Bay, Knysna, Wilderness, George, Mosselbay, Riversdale, Heidelberg, Swellendam, join R60 via Montagu, or join R318 via Ashton, Villiersdorp, join N2 via Caledon, Cansbaai, Hermanus, Grabouw, Somerset West, Strand, or join R397 via Molteno, Burgersdorp, Bethulie, join R56 via Stynsburg, Middelburg, Hanover, De Aar, Britstown, Upington, Springbok, Malmersbury, Houtbay, Simonstown, or join N9 via Arbedeen, Willowmore, Uniondale, join N12 via Oudshoorn, join R62 via Ladysmith or via Ceres, Wellington, Boland Areas, Khayelitsha, Nyanga, Phillipi, Langa to Cape Town and return either way.
- 7.1.1.2. Lady Frere (Origin), Askeaton (Emalahleni Rural) (Destination) ecbrcchd046(3100BC320AGP00046024)From authorized Lady Frere Rank, along R396 to Mkapusi, Driver's Drift and Askeaton and return.
- 7.1.1.3. Lady Frere (Origin), Bolotwa (Destination) ecbrcchd047(3100BC3100NY10046025)From authorized Lady Frere Rank, along R396, join unmarked gravel road to Bolotwa and return.
- 7.1.1.4. Lady Frere (Origin), Indwe (Destination) ecbrcchd048(3100BC31008I00046026)From authorized Lady Frere Rank, along R396, join secondary road to Indwe Rank and return.
- 7.1.1.5. Lady Frere (Origin), Cofimvaba (Destination) ecbrcchd049(3100BC31003910046027) From authorized Lady Frere Rank, along R396, join unmarked gravel road, join R61 to Cofimvaba Rank and return.
- 7.1.1.6. Lady Frere (Origin), Queenstown (Destination) ecbrcchd050(3100BC3100HT10046028)From authorized Lady Frere Rank, along R396 to authorized Queenstown Rank and return.
- 7.1.1.7. Lady Frere (Origin), King Williams Town (Destination) ecbrcchd051(3100BC31009P10046029)From authorized Ladv Frere Rank, along R396 to Queenstown, along N6 to Stutterheim, along R346 to authorized King Williams Town Rank and return.

- 7.1.1.8. Lady Frere (Origin), East London (Destination) ecbrcchd052(3100BC31004U10046030)From authorized Lady Frere Rank, along R396 to Queenstown, along N6, join Northeast Expressway to authorized East London Rank and return.
- 7.1.1.9. Lady Frere (Origin), Cala (Destination) ecbrcchd053(3100BC31002G10046031)From authorized Lady Frere Rank, along R396 to Cala Rank and return.
- 7.1.1.1 Lady Frere (Origin), Umtata (Destination) ecbrcchd054(3100BC3100LI10046032)From authorized Lady Frere Rank, along R396, join unmarked gravel road to R61 via Cofimvaba to authorized Umtata Rank and return.
- 7.1.1.1 Lady Frere (Origin), Sterkspruit (Destination) ecbrcchd055(3100BC3100K110046033)From authorized Lady Frere Rank, along R396 to Elliot, along R58 via Barkly East, join R392 to authorized Sterkspruit Rank and return.
- 7.1.1.1 Lady Frere (Origin), Port Elizabeth (Destination) ecbrcchd056(3100BC3100NP10046034)From authorized Lady Frere Rank, along R396 to Queenstown, along N6 via Stutterheim, join R346 to King Williams Town, along N2 via Grahamstown to authorized Port Elizabeth Rank and return.
- 7.1.1.1 Lady Frere (Origin), George (Destination) ecbrcchd057(3100BC41006410046035)From authorized Lady Frere Rank, along R396 to Queenstown, along N6 via Stutterheim, join R346 to King Williams Town, along N2 via Grahamstown, Port Elizabeth and Knysna to authorized George Rank and return.
- 7.1.1.1 Lady Frere (Origin), Mosselbay (Destination) ecbrcchd058(3100BC4100EE10046036)From authorized Lady Frere Rank, along R396 to Queenstown, along N6 via Stutterheim, join R346 to King Williams Town, along N2 via Port Elizabeth and George to authorized Mosselbay Rank and return.
- 7.1.1.1 Lady Frere (Origin), Paarl (Destination) ecbrcchd059(3100BC4100GH10046037)From authorized Lady Frere Rank, along R396 to Queenstown, along N6, along R61 via Cradock, join N9 to Aberdeen, along R61 to Beaufort West, along N1 via Laingsburg to authorized Paarl Rank and return.
- 7.1.1.1 Lady Frere (Origin), Cape Town CBD (City of Cape Town) (Destination) ecbrcchd060(3100BC4209SS10046038)From authorized Lady Frere Rank, along R396 to Queenstown, along N6 via Stutterheim, join R346 to King Williams Town, along N2 via Port Elizabeth, Mosselbay and Somerset West to authorized Cape Town Rank and return.
- 7.1.1.1 Lady Frere (Origin), Cape Town CBD (City of Cape Town) (Destination) ecbrcchd061(3100BC4209SS10046039)From authorized Lady Frere Rank, along R396 to Queenstown, along N6, along R61 via Cradock, join N9 to Aberdeen, along R61 to Beaufort West, along N1 via Laingsburg and Paarl to authorized Cape Town Rank and return.
- 7.1.1.1 Lady Frere (Origin), Welkom (Destination) ecbrcchd062(3100BC7100MF10046040)From authorized Lady Frere Rank, along R396 to Elliot, along R58 via Barkley East to Aliwal North, along N6 to Bloemfontein, along R30 via Theunissen to authorized Welkom Rank and return.
- 7.1.1.1 Lady Frere (Origin), Johannesburg Other (Johannesburg South) (Destination) ecbrcchd063(3100BC12059J10046041)From authorized Lady Frere Rank, along R396 to Elliot, along R58 via Barkley East to Aliwal North, along N6, join N1 bypassing Bloemfontein via Kroonstad and Vanderbijlpark to authorized Johannesburg Rank and return.
- 7.1.1.2 Lady Frere (Origin), Johannesburg Other (Johannesburg South) (Destination) ecbrcchd064(3100BC12059J10046042)From authorized Lady Frere Rank, along R396 to Elliot, along R58 via Barkley East to Aliwal North, along N6 to Bloemfontein, along R30 via Theunissen and Orkney to Klerksdorp, along N12 via Potchefstroom to authorized Johannesburg Rank and return.
- 7.1.1.2 Lady Frere (Origin), Durban Metro (Destination) ecbrcchd065(3100BC21004R10046043)From authorized Lady Frere Rank, along unmarked gravel road, along R61 via Cofimvaba to Umtata, along N2 via Port Shepstone to authorized Durban Rank and return.
- 7.1.1.2 Lady Frere AA (Lady Frere) (Origin), Lady Frere Taxi Rank (Destination) ecbrcchd0652(3201IO30014K00199035)From Percy, Trust, Hala No. 1 Hala No. 2 or join Secondary Road towards Indwe or unmarked gravel road via Maqashu, Ezingqolweni, Lower Ndonga, Seplan, Lubisi, Askeaton, or from Ngcuka, Ngqoko, Bengu, Lanti, Mbinzana, Luqolo, Rwantsana, Tshatshu, Nkolonga, Sikhwanqeni, Nqiningana, Bolotwa, Mpotulo, Xonxa, Kundulu, Gqebenya, Matyantya, Macibini, Mckaysnek, Dubeni, Mtsheko, or from Cacadu, Mount Arthur, Makapusi, Jojweni, Vaalbank, Zingquthu, Swartwater, Qoqodala, Tsembeyi, Buffeldorrens, Mgqukhwebe, Bankies, Mhlanga, Macubeni, Guba, Maqubela, Greyspan, Cumakala, Ngqanda to Lady Frere and return either way.
- 7.1.1.2 Lady Frere (Origin), Musina Rural (Destination) ecbrcchd0650(3100BC5100EP10199027)From Lady Frere Taxi Rank join R396 via Queenstown, join N6 via Jamestown, Aliwal North, Rouxville, Smithfield, Reddersburg, Bloemfontein, or join N8 via Kimberley, join N1 via Ventersburg, Kroonstad, or join R26 via Zastron, Wepener, join R702 vis Dewetsdorp, or join R26 via Hobhouse, Tweespruit, join R707 via Senekal, Petrustein, Helbron, Vereeniging, Meyerton, Alberton, Germiston, Boksburg, Benoni, Brakpan, Springs, Kempton Park, Tembisa, Sandton, Randburg, Krugersdorp, Randfontein, Johannesburg, Soweto, Westonaria, Carletonville, Rustenburg, or join R30 via Virginia, Welkom, Odendaalrus, Bothaville, Orkney, Stilfontein, Kleksdorp, Potchestroom, Sasolburg, Sebokeng, Vandebilpark, Lichtenburg,

Swartruggens, Pretoria, or join R26 via Hobhouse, Lady Brand, Ficksburg, Fourisburg, Bethlehem, Harrismith, Vrede, Standerton, Ermelo, join N17 via Bethal, Secunda, Middelburg, join N4 via Komatipoort, or join R392 via Dordrecht, Indwe, Cala, join R56 via Elliot, Ugie, Maclear, Mount Fletcher, Matatiele, Kokstad, or join R61 via Cofimvaba, Engcobo, or join R409 via Tsomo, join N2 via Butterworth, Idutywa, Umtata, Tsolo, Qumbu, Kokstad, join R56 via Umzimkulu, Harding, Port Shepstone, Richmond, Durban, Richards Bay, Howick, Escourt, Ladysmith, or via Marikana, Britz, Garankuwa, Mabopane, Themba, Warmbath, Madimolle, Polokwane, Mokopane to Musina and return either way

1) AOECCHLB14877 2) S JELWANA 9408236304081 3	3) MBENGE ADMIN.AREA, CALA, 5455
<ul><li>4) not available New OL</li><li>6)</li></ul>	5) 1 x 15 (Seating) Gazette Number: QTN3 (30 Aug 2018)
7.1.) Proposed List of Routes	

- 7.1.1.) Charter service
- 7.1.1.1. Cala (Origin), Cala (Destination) ecbrcchdchar006(31002G31002G00133781)The conveyence of persons and their personal effects on pre-arranged trips from Xalanga municipality to points within RSA and return back , no passengers to be picked up on the route

1) AOECCHLB1487	7 2) PHAKAMILE PATRICK MANKAYI	3) 1986 FOLOSE STREET, MOLTENO, MOLTENO, 5500
4	6412045785087	QUEENSTOWN UNCEDO TAXI ASSOCIATION
<ol><li>not available</li></ol>	New OL	5) 1 x 15 (Seating)
6)		Gazette Number: QTN3 (30 Aug 2018)

7.1.) Proposed List of Routes

7.1.1.) Minibus taxi-type service

- 7.1.1.1. Queenstown Taxi Rank (Origin), Durban Taxi Rank (Destination) ecbrcchd1392(30012K20018410219227)From Queenstown taxi rank along N6 join R396 via Lsdy Frere,Cala, join R56 via Elliot,Ugie, Maclear, Mt.Fletcher Matatiele, Cederville,Kokstad,join R56 via UMzimkhulu,Harding,Port Shepstone,Richmond and Durban,Brook street taxi rank drop and pickup and return on the same route
- 7.1.1.2. Queenstown Taxi Rank (Origin), Cape Town Taxi Rank(Cape Town) (Destination) ecbrcchd1391(30012K4000WB10219226)From authorised Queenstown taxi rank join R61 via Tarkastad,Cradock,join N9 via Graaf-Reinet,Aberdeen,turn right and join R61 via Beaufort West,join N1 via Laingsburg,Worcester, Wellington,Paarl,Durbanville,Milnerton,Kraaifontein,Kuilsriver,Stellenbosch,or via Fort Beaufort,Grahamstown,on N2,via Port Elizaneth,Humansdorp,Plettenbergbay,Swellendam,join Wilderness,Geoge,Mosselbay,riverdale,Heidelberg,Swellendam,join,R318 via Montagu,Robertson,Aston, Villiersdorp,Caledon,join N2 via Cansbaai, Hermanus, Grabouw,Somerset West,Strand,Ceres,Wellington,Bolalnd areas, Khayelitsha taxi rank drop and pickup,Nyanga taxi rank drop Phillip taxi rank drop,Langa taxi rank drop or join R367 via Molteno,Burgersdorp,Bethuli,join N1 via Richmond,Middleburg join N10 via Hannover,De Aar,Beaufort West to Cape Town Down Station drop and pickup and return on the same route or from ?Queenstown taxi rand alongN6 via Stutterhem join R346 to King Williamstown, along N2 via Port Elizabeth,Mosselbay and Mosselbay and Somerset West to Cape Town Down Station taxi rank drop and pickup and return on the same route
- 7.1.1.3. Queenstown Taxi Rank (Origin), Cala (Destination) ecbrcchd1390(30012K31002G10219225)From authorised Queenstown taxi rank along N6 join R396 via Lady Frere to Cala taxi rank Mtata road drop and pickup and return on the same route
- 7.1.1.4. Queenstown Taxi Rank (Origin), Upington Taxi Rank (Destination) ecbrcchd1393(30012K9001BT10219229)From Queenstown taxi rank along N6 join R56 via Sterkstroom, Molteno,Steynsburg, middleburg, Colesburg,turn to Hannover, De-Aar, Brixtown, Prieska,Grobelaar Shoop to Uppington taxi rank or along N6 join R61 via Tarkastad,Cradock Middleburg,Colesburg to Uppington taxi rank and return on the same route
- 7.1.1.5. Queenstown Taxi Rank (Origin), Umtata Main Rank (Destination) ecbrcchd1394(30012K30014B10219230)From Queenstown taxi rank along N6 join R61 via Cofimvaba, join Tsomo Road, via Ngqamakwe to Ndabakazi junction join N2 via Butterworth, Idutywa to Umtata taxi rank and back on the same route
- 7.1.1.6. Queenstown Taxi Rank (Origin), Bloemfontein (Destination) ecbrcchd1395(30012K71001G10219231)From Queenstown taxi rank along N6 via Jamestown, Aliwal Noth Rouxville ,Smithfield ,Reddersburg to Bloemfontein Bastioin Square taxi rank drop and pickup and return on the same route
- 7.1.1.7. Queenstown Taxi Rank (Origin), Witbank (Destination) ecbrcchd1396(30012K8100MX10219233)From Queenstown taxi rank,along N6 via Jamestown,Aliwal North,Rouxvile,join Smithfield,Reddersburg,Bloemfontein,drop and pickup at Baston Square taxi or join N8 via Kimberly,join N1 via Ventersburg,Kroonstad,or join R26 via Zastron,Wepener,join R10 via Ventersburg,Kroonstad,or join R26 via Brandford, Theunissen,join R30

via Virginia,Welkom,Odendaalsrus,Bothaville,Orkney,Stillfontein,Klerksdorp,Ventersdorp,Rustenburg,or via Potchefstroom,Sasolburg,Sebokeng,Vanderbylpark,Litchenburg,Swartruggen,or take R26 via Hobhouse,LadyBrand,Ficksburg,Bethlehem,Harrismith,Vrede,Standerton,Ermelo,take N17,via Batplas,Barberton,Bethal,Secunda drop and pickup at Secunda taxi rank,join R35 via Middleburg,Nelsprui,or join R26 via,Hobhouse,Tweespruit, join R705 via Senekal,Petrustein,Helbron,Vereeniging,Meyerton,Alberton,Germiston,Boksburg,Benoni, Brakpan,Springs,Kempton Park,Tembisa,Sandton,Randburg,Krugersdorp,Roodepoort,Randfontein,Johannesburg,drop and pickup,at Park Station,Soweto,Bekkersdaal,Carltonvile,Rustenburg,Marikana, Brits,Garankuwa,Mabopane,Temba,Warmbath,Modimolle, Polokwane,Musina,or join N4 via Komatipoort to Witbank Ulda Road taxi rank drop and pickup and return on the same route

- 7.1.1.8. Queenstown (Origin), Mosselbay (Destination) ecbrcchd128(3100HT4100EE10046140)From authorized Queenstown Rank, along N6, along R61 via Cradock, join N9, along N9 via Graaff Reinet and Uniondale, join N12, along N12 to George, along N2 to authorized Mosselbay Rank and return.
- 7.1.1.9. Queenstown (Origin), Mosselbay (Destination) ecbrcchd127(3100HT4100EE10046139)From authorized Queenstown Rank, along N6 to R61, along R61 to R67, along R67 via Whittlesea, join N2 via Grahamstown, Port Elizabeth and George to authorized Mosselbay Rank and return.
- 7.1.1.1 Queenstown (Origin), George (Destination) ecbrcchd126(3100HT41006410046137)From authorized Queenstown Rank, along N6, along R61 via Cradock, join N9, along N9 via Graaff Reinet and Uniondale, join N12, along N12 to authorized George Rank and return.
- 7.1.1.1 Queenstown (Origin), George (Destination) ecbrcchd125(3100HT41006410046136)From authorized Queenstown Rank, along N6 to R61, along R61 to R67, along R67 via Whittlesea, join N2 via Grahamstown, Port Elizabeth and Knysna to authorized George Rank and return.
- 7.1.1.1 Queenstown (Origin), Port Elizabeth (Destination) ecbrcchd124(3100HT3100NP10046135)From authorized Queenstown Rank, along N6 to R61, along R61 to R67, along R67 via Whittlesea, join N2 via Grahamstown to authorized Port Elizabeth Rank and return.
- 7.1.1.1 Queenstown (Origin), Burgersdorp (Destination) ecbrcchd123(3100HT31002C10046134)From authorized Queenstown Rank, along N6, join R56 to Molteno, along R397 to authorized Burgersdorp Rank and return.
- 7.1.1.1 Queenstown (Origin), Steynsburg (Destination) ecbrcchd122(3100HT3100K310046133)From authorized Queenstown Rank, along N6, join R56 via Molteno to authorized Steynsburg Rank and return.
- 7.1.1.1 Queenstown (Origin), Sterkstroom (Destination) ecbrcchd121(3100HT3100K210046132)From authorized Queenstown Rank, along N6, join R56 to authorized Sterkstroom Rank and return.
- 7.1.1.1 Queenstown (Origin), Dordrecht (Destination) ecbrcchd120(3100HT31004H10046131)From authorized Queenstown Rank, along R392 to authorized Dordrecht Rank and return.
- 7.1.1.1 Queenstown (Origin), Lady Frere (Destination) ecbrcchd119(3100HT3100BC10046130)From authorized Queenstown Rank, along N6, join R396 to authorized Lady Frere Rank and return.
- 7.1.1.1 Queenstown (Origin), East London (Destination) ecbrcchd118(3100HT31004U10046129)From authorized Queenstown Rank, along N6 via Stutterheim, join Northeast Expressway, along Fitzpatrick Road to authorized East London Rank and return.
- 7.1.1.1 Queenstown (Origin), Mdantsane (East London) (Destination) ecbrcchd117(3100HT3204IW10046128)From authorized Queenstown Rank, along N6 to Stutterheim, join R346 to King Williams Town, along N2 to authorized Mdantsane Rank and return.
- 7.1.1.2 Queenstown (Origin), King Williams Town (Destination) ecbrcchd116(3100HT31009P10046127)From authorized Queenstown Rank, along N6 to Stutterheim, join R346 to authorized King Williams Town Rank and return.
- 7.1.1.2 Queenstown (Origin), Cradock (Destination) ecbrcchd115(3100HT31003H10046126)From authorized Queenstown Rank, along R61 via Tarkastad to Cradock and return.
- 7.1.1.2 Queenstown (Origin), Tarkastad (Destination) ecbrcchd114(3100HT3100KJ10046125)From authorized Queenstown Rank, along R61 to Tarkastad and return.
- 7.1.1.2 Queenstown (Origin), Butterworth (Destination) ecbrcchd113(3100HT31002F10046124)From authorized Queenstown Rank, along N6, along R61, join Tsomo Raod via Nqamakwe to Ndabakazi junction, join N2 to authorized Butterworth Rank and return.
- 7.1.1.2 Queenstown (Origin), Cofimvaba (Destination) ecbrcchd112(3100HT31003910046123)From authorized Queenstown Rank, along N6, join R61 to Cofimvaba Rank and return.

- 7.1.1.2 Queenstown (Origin), Whittlesea/Sada (Destination) ecbrcchd111(3100HT3100MO00046122)From authorized Queenstown Rank, along N6, join R67 to authorized Whittlesea Rank and return.
- 7.1.1.2 Queenstown (Origin), Thornhill (Tsolwana Rural) (Destination) ecbrcchd110(3100HT3200IJ10046121)From authorized Queenstown Rank, along R61 to Thornhill Rank and return.
- 7.1.1.2 Queenstown (Origin), Ilinge (Queenstown) (Destination) ecbrcchd109(3100HT320AGM00046120)From authorized Queenstown rank, along N6 to Lessyton, Ezibeleni and Ilinge and return.
- 7.1.1.2 Queenstown (Origin), Queenstown (Destination) ecbrcchd108(3100HT3100HT00046119)From authorized Queenstown Rank, along Victoria Road to Mlungisi and return.
- 7.1.1.2 Queenstown (Origin), Durban CBD (Durban Metro) (Destination) ecbrcchd138(3100HT2206LS10046151)From authorized Queenstown Rank, along N6, along R61 via Cofimvaba to Umtata, along N2 via Qumbu and Mount Frere, bypassing Kokstad, along R56 via Umzimkulu and Pietermaritzburg, along N3 to authorized Durban Rank and return.
- 7.1.1.3 Queenstown (Origin), Umtata (Destination) ecbrcchd137(3100HT3100LI10046150)From authorized Queenstown Rank, along N6, along R61 via Cofimvaba and Engcobo to authorized Umtata Rank and return.
- 7.1.1.3 Queenstown (Origin), Umtata (Destination) ecbrcchd136(3100HT3100LI10046149)From authorized Queenstown Rank, along N6, along R61, join Tsomo Raod via Nqamakwe to Ndabakazi junction, join N2, join Tsomo Raod via Nqamakwe to Ndabakazi junction, join N2 via Butterworth to authorized Umtata Rank and return.
- 7.1.1.3 Queenstown (Origin), Johannesburg Other (Johannesburg South) (Destination) ecbrcchd135(3100HT12059J10046148)From authorized Queenstown Rank, along N6 via Aliwal North to Bloemfontein, along R30 via Theunissen and Orkney to Klerksdorp, along N12 via Potchefstroom to authorized Johannesburg Rank and return.
- 7.1.1.3 Queenstown (Origin), Johannesburg Other (Johannesburg South) (Destination) ecbrcchd134(3100HT12059J10046147)From authorized Queenstown Rank, along N6 via Aliwal North and Smithfield, join the N1 and bypass Bloemfontein, along N1 via Kroonstad and the Kroonval Toll Gate to authorized Johannesburg Rank and return.
- 7.1.1.3 Queenstown (Origin), Welkom (Destination) ecbrcchd133(3100HT7100MF10046145)From authorized Queenstown Rank, along N6 via Aliwal North to Bloemfontein, along R30 via Theunissen to authorized Welkom Rank and return.
- 7.1.1.3 Queenstown (Origin), Sterkspruit (Destination) ecbrcchd132(3100HT3100K110046144)From authorized Queenstown Rank, along N6 via Jamestown to Aliwal North, along R58, along R392 via Herschel to authorized Sterkspruit Rank and return.
- 7.1.1.3 Queenstown (Origin), Cape Town CBD (City of Cape Town) (Destination) ecbrcchd131(3100HT4209SS10046143)From authorized Queenstown Rank, along N6, join R61 via Cradock, join N9 to Aberdeen, along R61 to Beaufort West, along N1 via Laingsburg and Paarl to authorized Cape Town Rank and return.
- 7.1.1.3 Queenstown (Origin), Cape Town CBD (City of Cape Town) (Destination) ecbrcchd130(3100HT4209SS10046142)From authorized Queenstown Rank, along N6, join R61 via Cradock, join N9 via Graaff-Reinet and Uniondale, join N12 to Geoge, along N2 via Mossel Bay and Somerset West to authorized Cape Town Rank and return.
- 7.1.1.3 Queenstown (Origin), Cape Town CBD (City of Cape Town) (Destination) ecbrcchd129(3100HT4209SS10046141)From authorized Queenstown Rank, along N6, join R61, join R67 via Whittlesea, join N2 via Grahamstown and Somerset West to authorized Cape Town Rank and return.

1) AOECCHLB14878 2) XOLISILE GALI 6908055634081 6	3) 615 MAHLUTSHANA STREET, BONGWENI LOCATION, QUEENSTOWN, 5320 QUEENSTOWN UNCEDO TAXI ASSOCIATION
4) not available New OL	5) 1 x 15 (Seating)
6)	Gazette Number: QTN3 (30 Aug 2018)

7.1.) Proposed List of Routes

7.1.1.) Minibus taxi-type service

- 7.1.1.1. Queenstown (Origin), Umtata (Destination) ecbrcchd137(3100HT3100LI10046150)From authorized Queenstown Rank, along N6, along R61 via Cofimvaba and Engcobo to authorized Umtata Rank and return.
- 7.1.1.2. Queenstown (Origin), Durban CBD (Durban Metro) (Destination) ecbrcchd138(3100HT2206LS10046151)From authorized Queenstown Rank, along N6, along R61 via Cofimvaba to Umtata, along N2 via Qumbu and Mount Frere, bypassing Kokstad, along R56 via Umzimkulu and Pietermaritzburg, along N3 to authorized Durban Rank and return.

- 7.1.1.3. Queenstown (Origin), Queenstown (Destination) ecbrcchd108(3100HT3100HT00046119)From authorized Queenstown Rank, along Victoria Road to Mlungisi and return.
- 7.1.1.4. Queenstown (Origin), Ilinge (Queenstown) (Destination) ecbrcchd109(3100HT320AGM00046120)From authorized Queenstown rank, along N6 to Lessyton, Ezibeleni and Ilinge and return.
- 7.1.1.5. Queenstown (Origin), Thornhill (Tsolwana Rural) (Destination) ecbrcchd110(3100HT3200IJ10046121)From authorized Queenstown Rank, along R61 to Thornhill Rank and return.
- 7.1.1.6. Queenstown (Origin), Whittlesea/Sada (Destination) ecbrcchd111(3100HT3100MO00046122)From authorized Queenstown Rank, along N6, join R67 to authorized Whittlesea Rank and return.
- 7.1.1.7. Queenstown (Origin), Cofimvaba (Destination) ecbrcchd112(3100HT31003910046123)From authorized Queenstown Rank, along N6, join R61 to Cofimvaba Rank and return.
- 7.1.1.8. Queenstown (Origin), Butterworth (Destination) ecbrcchd113(3100HT31002F10046124)From authorized Queenstown Rank, along N6, along R61, join Tsomo Raod via Nqamakwe to Ndabakazi junction, join N2 to authorized Butterworth Rank and return.
- 7.1.1.9. Queenstown (Origin), Tarkastad (Destination) ecbrcchd114(3100HT3100KJ10046125)From authorized Queenstown Rank, along R61 to Tarkastad and return.
- 7.1.1.1 Queenstown (Origin), Cradock (Destination) ecbrcchd115(3100HT31003H10046126)From authorized Queenstown Rank, along R61 via Tarkastad to Cradock and return.
- 7.1.1.1 Queenstown (Origin), King Williams Town (Destination) ecbrcchd116(3100HT31009P10046127)From authorized Queenstown Rank, along N6 to Stutterheim, join R346 to authorized King Williams Town Rank and return.
- 7.1.1.1 Queenstown (Origin), Mdantsane (East London) (Destination) ecbrcchd117(3100HT3204IW10046128)From authorized Queenstown Rank, along N6 to Stutterheim, join R346 to King Williams Town, along N2 to authorized Mdantsane Rank and return.
- 7.1.1.1 Queenstown (Origin), East London (Destination) ecbrcchd118(3100HT31004U10046129)From authorized Queenstown Rank, along N6 via Stutterheim, join Northeast Expressway, along Fitzpatrick Road to authorized East London Rank and return.
- 7.1.1.1 Queenstown (Origin), Lady Frere (Destination) ecbrcchd119(3100HT3100BC10046130)From authorized Queenstown Rank, along N6, join R396 to authorized Lady Frere Rank and return.
- 7.1.1.1 Queenstown (Origin), Dordrecht (Destination) ecbrcchd120(3100HT31004H10046131)From authorized Queenstown Rank, along R392 to authorized Dordrecht Rank and return.
- 7.1.1.1 Queenstown (Origin), Sterkstroom (Destination) ecbrcchd121(3100HT3100K210046132)From authorized Queenstown Rank, along N6, join R56 to authorized Sterkstroom Rank and return.
- 7.1.1.1 Queenstown (Origin), Steynsburg (Destination) ecbrcchd122(3100HT3100K310046133)From authorized Queenstown Rank, along N6, join R56 via Molteno to authorized Steynsburg Rank and return.
- 7.1.1.1 Queenstown (Origin), Burgersdorp (Destination) ecbrcchd123(3100HT31002C10046134)From authorized Queenstown Rank, along N6, join R56 to Molteno, along R397 to authorized Burgersdorp Rank and return.
- 7.1.1.1 Queenstown (Origin), Port Elizabeth (Destination) ecbrcchd124(3100HT3100NP10046135)From authorized Queenstown Rank, along N6 to R61, along R61 to R67, along R67 via Whittlesea, join N2 via Grahamstown to authorized Port Elizabeth Rank and return.
- 7.1.1.2 Queenstown (Origin), George (Destination) ecbrcchd125(3100HT41006410046136)From authorized Queenstown Rank, along N6 to R61, along R61 to R67, along R67 via Whittlesea, join N2 via Grahamstown, Port Elizabeth and Knysna to authorized George Rank and return.
- 7.1.1.2 Queenstown (Origin), George (Destination) ecbrcchd126(3100HT41006410046137)From authorized Queenstown Rank, along N6, along R61 via Cradock, join N9, along N9 via Graaff Reinet and Uniondale, join N12, along N12 to authorized George Rank and return.
- 7.1.1.2 Queenstown (Origin), Mosselbay (Destination) ecbrcchd127(3100HT4100EE10046139)From authorized Queenstown Rank, along N6 to R61, along R61 to R67, along R67 via Whittlesea, join N2 via Grahamstown, Port Elizabeth and George to authorized Mosselbay Rank and return.
- 7.1.1.2 Queenstown (Origin), Mosselbay (Destination) ecbrcchd128(3100HT4100EE10046140)From authorized Queenstown Rank, along N6, along R61 via Cradock, join N9, along N9 via Graaff Reinet and Uniondale, join N12, along N12 to

George, along N2 to authorized Mosselbay Rank and return.

- 7.1.1.2 Queenstown (Origin), Cape Town CBD (City of Cape Town) (Destination) ecbrcchd129(3100HT4209SS10046141)From authorized Queenstown Rank, along N6, join R61, join R67 via Whittlesea, join N2 via Grahamstown and Somerset West to authorized Cape Town Rank and return.
- 7.1.1.2 Queenstown (Origin), Cape Town CBD (City of Cape Town) (Destination) ecbrcchd130(3100HT4209SS10046142)From authorized Queenstown Rank, along N6, join R61 via Cradock, join N9 via Graaff-Reinet and Uniondale, join N12 to Geoge, along N2 via Mossel Bay and Somerset West to authorized Cape Town Rank and return.
- 7.1.1.2 Queenstown (Origin), Cape Town CBD (City of Cape Town) (Destination) ecbrcchd131(3100HT4209SS10046143)From authorized Queenstown Rank, along N6, join R61 via Cradock, join N9 to Aberdeen, along R61 to Beaufort West, along N1 via Laingsburg and Paarl to authorized Cape Town Rank and return.
- 7.1.1.2 Queenstown (Origin), Sterkspruit (Destination) ecbrcchd132(3100HT3100K110046144)From authorized Queenstown Rank, along N6 via Jamestown to Aliwal North, along R58, along R392 via Herschel to authorized Sterkspruit Rank and return.
- 7.1.1.2 Queenstown (Origin), Welkom (Destination) ecbrcchd133(3100HT7100MF10046145)From authorized Queenstown Rank, along N6 via Aliwal North to Bloemfontein, along R30 via Theunissen to authorized Welkom Rank and return.
- 7.1.1.2 Queenstown (Origin), Johannesburg Other (Johannesburg South) (Destination) ecbrcchd134(3100HT12059J10046147)From authorized Queenstown Rank, along N6 via Aliwal North and Smithfield, join the N1 and bypass Bloemfontein, along N1 via Kroonstad and the Kroonval Toll Gate to authorized Johannesburg Rank and return.
- 7.1.1.3 Queenstown (Origin), Johannesburg Other (Johannesburg South) (Destination) ecbrcchd135(3100HT12059J10046148)From authorized Queenstown Rank, along N6 via Aliwal North to Bloemfontein, along R30 via Theunissen and Orkney to Klerksdorp, along N12 via Potchefstroom to authorized Johannesburg Rank and return.
- 7.1.1.3 Queenstown (Origin), Umtata (Destination) ecbrcchd136(3100HT3100LI10046149)From authorized Queenstown Rank, along N6, along R61, join Tsomo Raod via Nqamakwe to Ndabakazi junction, join N2, join Tsomo Raod via Nqamakwe to Ndabakazi junction, join N2 via Butterworth to authorized Umtata Rank and return.
- 7.1.1.3 Queenstown Taxi Rank (Origin), Cala (Destination) ecbrcchd1390(30012K31002G10219225)From authorised Queenstown taxi rank along N6 join R396 via Lady Frere to Cala taxi rank Mtata road drop and pickup and return on the same route
- 7.1.1.3 Queenstown Taxi Rank (Origin), Cape Town Taxi Rank(Cape Town) (Destination) ecbrcchd1391(30012K4000WB10219226)From authorised Queenstown taxi rank join R61 via Tarkastad,Cradock,join N9 via Graaf-Reinet,Aberdeen,turn right and join R61 via Beaufort West,join N1 via Laingsburg,Worcester, Wellington,Paarl,Durbanville,Milnerton,Kraaifontein,Kuilsriver,Stellenbosch,or via Fort Beaufort,Grahamstown,on N2,via Port Elizaneth,Humansdorp,Plettenbergbay,Swellendam,join Wilderness,Geoge,Mosselbay,riverdale,Heidelberg,Swellendam,join,R318 via Montagu,Robertson,Aston, Villiersdorp,Caledon,join N2 via Cansbaai, Hermanus, Grabouw,Somerset West,Strand,Ceres,Wellington,Bolalnd areas, Khayelitsha taxi rank drop and pickup,Nyanga taxi rank drop Phillip taxi rank drop,Langa taxi rank drop or join R367 via Molteno,Burgersdorp,Bethuli,join N1 via Richmond,Middleburg join N10 via Hannover,De Aar,Beaufort West to Cape Town Down Station drop and pickup and return on the same route or from ?Queenstown taxi rand alongN6 via Stutterhem join R346 to King Williamstown, along N2 via Port Elizabeth,Mosselbay and Mosselbay and Somerset West to Cape Town Down Station taxi rank drop and pickup and return on the same route
- 7.1.1.3 Queenstown Taxi Rank (Origin), Durban Taxi Rank (Destination) ecbrcchd1392(30012K20018410219227)From Queenstown taxi rank along N6 join R396 via Lsdy Frere,Cala, join R56 via Elliot,Ugie, Maclear, Mt.Fletcher Matatiele, Cederville,Kokstad,join R56 via UMzimkhulu,Harding,Port Shepstone,Richmond and Durban,Brook street taxi rank drop and pickup and return on the same route
- 7.1.1.3 Queenstown Taxi Rank (Origin), Upington Taxi Rank (Destination) ecbrcchd1393(30012K9001BT10219229)From Queenstown taxi rank along N6 join R56 via Sterkstroom, Molteno, Steynsburg, middleburg, Colesburg, turn to Hannover, De-Aar, Brixtown, Prieska, Grobelaar Shoop to Uppington taxi rank or along N6 join R61 via Tarkastad, Cradock Middleburg, Colesburg to Uppington taxi rank and return on the same route
- 7.1.1.3 Queenstown Taxi Rank (Origin), Umtata Main Rank (Destination) ecbrcchd1394(30012K30014B10219230)From Queenstown taxi rank along N6 join R61 via Cofimvaba, join Tsomo Road, via Ngqamakwe to Ndabakazi junction join N2 via Butterworth, Idutywa to Umtata taxi rank and back on the same route
- 7.1.1.3 Queenstown Taxi Rank (Origin), Bloemfontein (Destination) ecbrcchd1395(30012K71001G10219231)From Queenstown taxi rank along N6 via Jamestown, Aliwal Noth Rouxville ,Smithfield ,Reddersburg to Bloemfontein Bastioin Square taxi rank drop and pickup and return on the same route

7.1.1.3 Queenstown Taxi Rank (Origin), Witbank (Destination) - ecbrcchd1396(30012K8100MX10219233)From Queenstown taxi rank, along N6 via Jamestown, Aliwal North, Rouxvile, join Smithfield, Reddersburg, Bloemfontein, drop and pickup at Baston Square taxi or join N8 via Kimberly, join N1 via Ventersburg, Kroonstad, or join R26 via Zastron, Wepener, join R1 via Ventersburg, Kroonstad, or join R26 via Zastron, Wepener, join R702 via Dewersdorp, or via Brandford, Theunissen, join R30 via Virginia, Welkom, Odendaalsrus, Bothaville, Orkney, Stillfontein, Klerksdorp, Ventersdorp, Rustenburg, or via Potchefstroom, Sasolburg, Sebokeng, Vanderbylpark, Litchenburg, Swartruggen, or take R26 via Hobhouse, LadyBrand, Ficksburg, Bethlehem, Harrismith, Vrede, Standerton, Ermelo, take N17, via Batplas, Barberton, Bethal, Secunda drop and pickup at Secunda taxi rank, join R35 via Middleburg, Nelsprui, or join R26 via, Hobhouse, Tweespruit, join R705 via Senekal, Petrustein, Helbron, Vereeniging, Meyerton, Alberton, Germiston, Boksburg, Benoni, Brakpan, Springs, Kempton Park, Tembisa, Sandton, Randburg, Krugersdorp, Roodepoort, Randfontein, Johannesburg, drop and pickup, at Park Station, Soweto, Bekkersdaal, Carltonvile, Rustenburg, Marikana, Brits, Garankuwa, Mabopane, Temba, Warmbath, Modimolle, Polokwane, Musina, or join N4 via Komatipoort to Witbank Ulda Road taxi rank drop and pickup and return on the same route

1) AOECCHLB14878 9	2) SIVIWE DALASILE 7309256114081	3) P.O. BOX 4, EN Engcobo Taxi A	GCOBO, ENGCOBO, 5050 United ssociation
<ol> <li>4) not available</li> <li>6)</li> </ol>	New OL	5) 1 x 15 (Seating) Gazette Number:	QTN3 (30 Aug 2018)

7.1.) Proposed List of Routes

- 7.1.1.) Minibus taxi-type service
- 7.1.1.1. Engcobo (Origin), Kokstad (Destination) ecbrcchd238(31005D21009Z10047010)Passengers and their personal effects from Ngcobo join R61 to Umthatha join N2 to Tsolo, Qumbu, Mt'Frere, Mt' Ayliff, Kokstad, Mgababa and return
- 7.1.1.2. Engcobo (Origin), Paarl (Destination) ecbrcchd239(31005D4100GH10047011)From Ngcobo taxi rank join R61 to Tsomo, Cofimvaba, Queenstown, Tarkatad, Cradock, Graafreinet, Arbedeen, Beaufort West, Lynsburg, Toiseriver, Wocester, Paarl and return
- 7.1.1.3. Engcobo (Origin), Cape Town CBD (City of Cape Town) (Destination) ecbrcchd240(31005D4209SS10047012)From Ngcobo taxi rank join R61 to Umthatha via Mqanduli, join N2 to Idutywa, Butterworth, East London, King Williams'town, Grahamstown, Port Elizabeth, Cape Town and return.
- 7.1.1.4. Engcobo (Origin), Cape Town Taxi Rank(Cape Town) (Destination) ecbrcchd2441(31005D4000WB10200558)From Engcobo Taxi Rank via Tsomo, Cofimvaba, Queenstown, take R61 via Tarkastad, Cradock join Graaff-Reinet, Aberdeen, Bloemfontein, Leeu-Gamka, Laingsburg, Toiseriver, Worcester, Paarl take N6 via Cathcart, Stutterheim, King William's Town, East London, Port Alfred, Alexandria, or join R67 via Whittlesea, Fort Beaufort, Grahamstown, join N2 via Port Elizabeth, Humansdorp, Plettenberg bay, Knysna, Wilderness, George, Mosselbay, Riversdale, Heideberg, Swellendam via Montagu or join R72 via Durbanville, Bellville, Milnerton, Kraaifontein, Kuilsriver, Stellenbosch join N2 via Caledon, Campsbay, Grabouw, Somerset west, Strand or join R397 via Molteno, Burgersdorp, Bethuli, Steynsberg, Middleburg or join N9 via Willowmore, Uniondale join N12 via Oudtshoorn, join R62 via Ladysmith, via Ceres, Wellington, Boland area, Khayelitsha, Nyanga, Phillipi, Langa to Cape Town and return either way.
- 7.1.1.5. Engcobo (Origin), JOHANNESBURG PARK CITY MAIN TAXI RANK (Destination) ecbrcchd2442(31005D1001S010200559)From Engcobo via Elliot, Barkly East, Lady Grey, Sterkspruit, Zastron, Wepener, Hobhouse, Tweespruit, Verkeerdevlei, join N1 via Lady Brand, Clocolan, Wellington, Senekal, Heilbron, Sasolburg, Vereeniging, Natalspruit, Germiston, Voslorus, Daveyton, Witbank or via Indwe, Dordrecht, Jamestown, Aliwal North, Rouxville, Smithfield, Redersburg, Bloemfontein, join N1 via Wynburg, Ventersburg, Kroonstad, Pretoria, Polokwane, or via Brandfort, Theunissen, Welkom, Virginia, Orkney, Klerksdorp, Ventersdorp, Rustenburg, Northern, Thabazimbi, Liphalele, or via Parys, Fochville Carletonville to Johannesburg and return either way
- 7.1.1.6. Engcobo (Origin), Durban Taxi Rank (Destination) ecbrcchd2440(31005D20018410200557)From Engcobo Taxi Rang towards Mqanduli via Idutywa, Port St Johns, Lusikisiki, Flagstaff, Bizana, Port Edward or via Bulwa, Underberg, Bethlehem, Villiers, Standerton or towards Umtata via Tsolo Qumbu, Mount Frere, Mount Ayliff, Kokstad, Umzimkulu, Ixopo, Pietermaritzburg or via Portshepston to Durban and return either way.
- 7.1.1.7. Engcobo (Origin), Bizana (Destination) ecbrcchd241(31005D31001F10047013)From Ngcobo taxi rank join R61 to Umthatha Lebode, Ngqeleni, Port St Johns, Flagstaff, Bizana and return
- 7.1.1.8. Engcobo (Origin), Pretoria (Destination) ecbrcchd242(31005D1100HM10047014)From Ngcobo taxi rank join N1 to Bloemfontein, Germiston, Johannesburg, Pretoria and return.
- 7.1.1.9. Engcobo (Origin), Pietermaritzburg (PMB/Msunduzi) (Destination) ecbrcchd243(31005D22068T10047015)From Ngcobo taxi rank join R61 to Umthatha join N2 to Umzimkhulu join R56 to Matatiele, Mt'Fletcher, Ixhopo, Richmond, Pietermaritzburg and return

7.1.1.1 Engcobo (Origin), Welkom (Via Point 1), Rustenburg (Via Point 2), Klerksdorp (Destination) ecbrcchd244(31005D61009S10047016)From Ngcobo taxi rank join R30 to Welkom, Rusternburg, Klerksdorp and return on the same route

1)	AOECCHLB14879	2) LIZWE SOBANTU 8212135866088	3) P.O. BOX 4, EN	GCOBO, ENGCOBO, 5050 United
	4		Engcobo Taxi As	ssociation
4)	not available	New OL	5) 1 x 6 (Seating)	
6)			Gazette Number:	QTN3 (30 Aug 2018)

7.1.) Proposed List of Routes

- 7.1.1.) Minibus taxi-type service
- 7.1.1.1. Engcobo (Origin), Cape Town Taxi Rank(Cape Town) (Destination) ecbrcchd2441(31005D4000WB10200558)From Engcobo Taxi Rank via Tsomo, Cofimvaba, Queenstown, take R61 via Tarkastad, Cradock join Graaff-Reinet, Aberdeen, Bloemfontein, Leeu-Gamka, Laingsburg, Toiseriver, Worcester, Paarl take N6 via Cathcart, Stutterheim, King William's Town, East London, Port Alfred, Alexandria, or join R67 via Whittlesea, Fort Beaufort, Grahamstown, join N2 via Port Elizabeth, Humansdorp, Plettenberg bay, Knysna, Wilderness, George, Mosselbay, Riversdale, Heideberg, Swellendam via Montagu or join R72 via Durbanville, Bellville, Milnerton, Kraaifontein, Kuilsriver, Stellenbosch join N2 via Caledon, Campsbay, Grabouw, Somerset west, Strand or join R397 via Molteno, Burgersdorp, Bethuli, Steynsberg, Middleburg or join N9 via Willowmore, Uniondale join N12 via Oudtshoorn, join R62 via Ladysmith, via Ceres, Wellington, Boland area, Khayelitsha, Nyanga, Phillipi, Langa to Cape Town and return either way.
- 7.1.1.2. Engcobo (Origin), Durban Taxi Rank (Destination) ecbrcchd2440(31005D20018410200557)From Engcobo Taxi Rang towards Mqanduli via Idutywa, Port St Johns, Lusikisiki, Flagstaff, Bizana, Port Edward or via Bulwa, Underberg, Bethlehem, Villiers, Standerton or towards Umtata via Tsolo Qumbu, Mount Frere, Mount Ayliff, Kokstad, Umzimkulu, Ixopo, Pietermaritzburg or via Portshepston to Durban and return either way.
- 7.1.1.3. Engcobo (Origin), Kokstad (Destination) ecbrcchd238(31005D21009Z10047010)Passengers and their personal effects from Ngcobo join R61 to Umthatha join N2 to Tsolo, Qumbu, Mt'Frere, Mt' Ayliff, Kokstad, Mgababa and return
- 7.1.1.4. Engcobo (Origin), Pretoria (Destination) ecbrcchd242(31005D1100HM10047014)From Ngcobo taxi rank join N1 to Bloemfontein, Germiston, Johannesburg, Pretoria and return.
- 7.1.1.5. Engcobo (Origin), Cape Town CBD (City of Cape Town) (Destination) ecbrcchd240(31005D4209SS10047012)From Ngcobo taxi rank join R61 to Umthatha via Mqanduli, join N2 to Idutywa, Butterworth, East London, King Williams'town, Grahamstown, Port Elizabeth, Cape Town and return.
- 7.1.1.6. Engcobo (Origin), JOHANNESBURG PARK CITY MAIN TAXI RANK (Destination) ecbrcchd2442(31005D1001S010200559)From Engcobo via Elliot, Barkly East, Lady Grey, Sterkspruit, Zastron, Wepener, Hobhouse, Tweespruit, Verkeerdevlei, join N1 via Lady Brand, Clocolan, Wellington, Senekal, Heilbron, Sasolburg, Vereeniging, Natalspruit, Germiston, Voslorus, Daveyton, Witbank or via Indwe, Dordrecht, Jamestown, Aliwal North, Rouxville, Smithfield, Redersburg, Bloemfontein, join N1 via Wynburg, Ventersburg, Kroonstad, Pretoria, Polokwane, or via Brandfort, Theunissen, Welkom, Virginia, Orkney, Klerksdorp, Ventersdorp, Rustenburg, Northern, Thabazimbi, Liphalele, or via Parys, Fochville Carletonville to Johannesburg and return either way
- 7.1.1.7. Engcobo (Origin), Paarl (Destination) ecbrcchd239(31005D4100GH10047011)From Ngcobo taxi rank join R61 to Tsomo, Cofimvaba, Queenstown, Tarkatad, Cradock, Graafreinet, Arbedeen, Beaufort West, Lynsburg, Toiseriver, Wocester, Paarl and return
- 7.1.1.8. Engcobo (Origin), Welkom (Via Point 1), Rustenburg (Via Point 2), Klerksdorp (Destination) ecbrcchd244(31005D61009S10047016)From Ngcobo taxi rank join R30 to Welkom, Rusternburg, Klerksdorp and return on the same route
- 7.1.1.9. Engcobo (Origin), Bizana (Destination) ecbrcchd241(31005D31001F10047013)From Ngcobo taxi rank join R61 to Umthatha Lebode, Ngqeleni, Port St Johns, Flagstaff, Bizana and return
- 7.1.1.1 Engcobo (Origin), Pietermaritzburg (PMB/Msunduzi) (Destination) ecbrcchd243(31005D22068T10047015)From Ngcobo taxi rank join R61 to Umthatha join N2 to Umzimkhulu join R56 to Matatiele, Mt'Fletcher, Ixhopo, Richmond, Pietermaritzburg and return
- 1) AOECCHLB14893 2) D. Ntibane 6406255847082

4) not available New OL

6)

3) P.O Box 128, Englobo, Englobo, 5050 United Engcobo Taxi Association
5) 1 x 21 (Seating)
Gazette Number: QTN3 (30 Aug 2018)

- 7.1.) Proposed List of Routes
- 7.1.1.) Minibus taxi-type service
- 7.1.1.1. Engcobo (Origin), Cape Town Taxi Rank(Cape Town) (Destination) ecbrcchd2441(31005D4000WB10200558)From Engcobo Taxi Rank via Tsomo, Cofimvaba, Queenstown, take R61 via Tarkastad, Cradock join Graaff-Reinet, Aberdeen, Bloemfontein, Leeu-Gamka, Laingsburg, Toiseriver, Worcester, Paarl take N6 via Cathcart, Stutterheim, King William's Town, East London, Port Alfred, Alexandria, or join R67 via Whittlesea, Fort Beaufort, Grahamstown, join N2 via Port Elizabeth, Humansdorp, Plettenberg bay, Knysna, Wilderness, George, Mosselbay, Riversdale, Heideberg, Swellendam via Montagu or join R72 via Durbanville, Bellville, Milnerton, Kraaifontein, Kuilsriver, Stellenbosch join N2 via Caledon, Campsbay, Grabouw, Somerset west, Strand or join R397 via Molteno, Burgersdorp, Bethuli, Steynsberg, Middleburg or join N9 via Willowmore, Uniondale join N12 via Oudtshoorn, join R62 via Ladysmith, via Ceres, Wellington, Boland area, Khayelitsha, Nyanga, Phillipi, Langa to Cape Town and return either way.
- 7.1.1.2. Engcobo (Origin), Durban Taxi Rank (Destination) ecbrcchd2440(31005D20018410200557)From Engcobo Taxi Rang towards Mqanduli via Idutywa, Port St Johns, Lusikisiki, Flagstaff, Bizana, Port Edward or via Bulwa, Underberg, Bethlehem, Villiers, Standerton or towards Umtata via Tsolo Qumbu, Mount Frere, Mount Ayliff, Kokstad, Umzimkulu, Ixopo, Pietermaritzburg or via Portshepston to Durban and return either way.
- 7.1.1.3. Engcobo (Origin), JOHANNESBURG PARK CITY MAIN TAXI RANK (Destination) ecbrcchd2442(31005D1001S010200559)From Engcobo via Elliot, Barkly East, Lady Grey, Sterkspruit, Zastron, Wepener, Hobhouse, Tweespruit, Verkeerdevlei, join N1 via Lady Brand, Clocolan, Wellington, Senekal, Heilbron, Sasolburg, Vereeniging, Natalspruit, Germiston, Voslorus, Daveyton, Witbank or via Indwe, Dordrecht, Jamestown, Aliwal North, Rouxville, Smithfield, Redersburg, Bloemfontein, join N1 via Wynburg, Ventersburg, Kroonstad, Pretoria, Polokwane, or via Brandfort, Theunissen, Welkom, Virginia, Orkney, Klerksdorp, Ventersdorp, Rustenburg, Northern, Thabazimbi, Liphalele, or via Parys, Fochville Carletonville to Johannesburg and return either way
- 7.1.1.4. Engcobo (Origin), Kokstad (Destination) ecbrcchd238(31005D21009Z10047010)Passengers and their personal effects from Ngcobo join R61 to Umthatha join N2 to Tsolo, Qumbu, Mt'Frere, Mt' Ayliff, Kokstad, Mgababa and return
- 7.1.1.5. Engcobo (Origin), Paarl (Destination) ecbrcchd239(31005D4100GH10047011)From Ngcobo taxi rank join R61 to Tsomo, Cofimvaba, Queenstown, Tarkatad, Cradock, Graafreinet, Arbedeen, Beaufort West, Lynsburg, Toiseriver, Wocester, Paarl and return
- 7.1.1.6. Engcobo (Origin), Cape Town CBD (City of Cape Town) (Destination) ecbrcchd240(31005D4209SS10047012)From Ngcobo taxi rank join R61 to Umthatha via Mqanduli, join N2 to Idutywa, Butterworth, East London, King Williams'town, Grahamstown, Port Elizabeth, Cape Town and return.
- 7.1.1.7. Engcobo (Origin), Bizana (Destination) ecbrcchd241(31005D31001F10047013)From Ngcobo taxi rank join R61 to Umthatha Lebode, Ngqeleni, Port St Johns, Flagstaff, Bizana and return
- 7.1.1.8. Engcobo (Origin), Pretoria (Destination) ecbrcchd242(31005D1100HM10047014)From Ngcobo taxi rank join N1 to Bloemfontein, Germiston, Johannesburg, Pretoria and return.
- 7.1.1.9. Engcobo (Origin), Pietermaritzburg (PMB/Msunduzi) (Destination) ecbrcchd243(31005D22068T10047015)From Ngcobo taxi rank join R61 to Umthatha join N2 to Umzimkhulu join R56 to Matatiele, Mt'Fletcher, Ixhopo, Richmond, Pietermaritzburg and return
- 7.1.1.1 Engcobo (Origin), Welkom (Via Point 1), Rustenburg (Via Point 2), Klerksdorp (Destination) ecbrcchd244(31005D61009S10047016)From Ngcobo taxi rank join R30 to Welkom, Rusternburg, Klerksdorp and return on the same route

1) AOECCHLB14893 2) D. Ntibane 6406255847082	3) P.O Box 128, Englobo, Englobo, 5050 United Engcobo
7	Taxi Association
4) not available New OL	5) 1 x 15 (Seating)
6)	Gazette Number: QTN3 (30 Aug 2018)

```
7.1.) Proposed List of Routes
```

7.1.1.) Minibus taxi-type service

- 7.1.1.1. Engcobo (Origin), Durban Taxi Rank (Destination) ecbrcchd2440(31005D20018410200557)From Engcobo Taxi Rang towards Mqanduli via Idutywa, Port St Johns, Lusikisiki, Flagstaff, Bizana, Port Edward or via Bulwa, Underberg, Bethlehem, Villiers, Standerton or towards Umtata via Tsolo Qumbu, Mount Frere, Mount Ayliff, Kokstad, Umzimkulu, Ixopo, Pietermaritzburg or via Portshepston to Durban and return either way.
- 7.1.1.2. Engcobo (Origin), Cape Town Taxi Rank(Cape Town) (Destination) ecbrcchd2441(31005D4000WB10200558)From Engcobo Taxi Rank via Tsomo, Cofimvaba, Queenstown, take R61 via Tarkastad, Cradock join Graaff-Reinet, Aberdeen, Bloemfontein, Leeu-Gamka, Laingsburg, Toiseriver, Worcester, Paarl take N6 via Cathcart, Stutterheim, King William's Town, East London, Port Alfred, Alexandria, or join R67 via Whittlesea, Fort Beaufort, Grahamstown, join N2 via Port

Elizabeth, Humansdorp, Plettenberg bay, Knysna, Wilderness, George, Mosselbay, Riversdale, Heideberg, Swellendam via Montagu or join R72 via Durbanville, Bellville, Milnerton, Kraaifontein, Kuilsriver, Stellenbosch join N2 via Caledon, Campsbay, Grabouw, Somerset west, Strand or join R397 via Molteno, Burgersdorp, Bethuli, Steynsberg, Middleburg or join N9 via Willowmore, Uniondale join N12 via Oudtshoorn, join R62 via Ladysmith, via Ceres, Wellington, Boland area, Khayelitsha, Nyanga, Phillipi, Langa to Cape Town and return either way.

- 7.1.1.3. Engcobo (Origin), JOHANNESBURG PARK CITY MAIN TAXI RANK (Destination) ecbrcchd2442(31005D1001S010200559)From Engcobo via Elliot, Barkly East, Lady Grey, Sterkspruit, Zastron, Wepener, Hobhouse, Tweespruit, Verkeerdevlei, join N1 via Lady Brand, Clocolan, Wellington, Senekal, Heilbron, Sasolburg, Vereeniging, Natalspruit, Germiston, Voslorus, Daveyton, Witbank or via Indwe, Dordrecht, Jamestown, Aliwal North, Rouxville, Smithfield, Redersburg, Bloemfontein, join N1 via Wynburg, Ventersburg, Kroonstad, Pretoria, Polokwane, or via Brandfort, Theunissen, Welkom, Virginia, Orkney, Klerksdorp, Ventersdorp, Rustenburg, Northern, Thabazimbi, Liphalele, or via Parys, Fochville Carletonville to Johannesburg and return either way
- 7.1.1.4. Engcobo (Origin), Pietermaritzburg (PMB/Msunduzi) (Destination) ecbrcchd243(31005D22068T10047015)From Ngcobo taxi rank join R61 to Umthatha join N2 to Umzimkhulu join R56 to Matatiele, Mt'Fletcher, Ixhopo, Richmond, Pietermaritzburg and return
- 7.1.1.5. Engcobo (Origin), Welkom (Via Point 1), Rustenburg (Via Point 2), Klerksdorp (Destination) ecbrcchd244(31005D61009S10047016)From Ngcobo taxi rank join R30 to Welkom, Rusternburg, Klerksdorp and return on the same route
- 7.1.1.6. Engcobo (Origin), Cape Town CBD (City of Cape Town) (Destination) ecbrcchd240(31005D4209SS10047012)From Ngcobo taxi rank join R61 to Umthatha via Mqanduli, join N2 to Idutywa, Butterworth, East London, King Williams'town, Grahamstown, Port Elizabeth, Cape Town and return.
- 7.1.1.7. Engcobo (Origin), Pretoria (Destination) ecbrcchd242(31005D1100HM10047014)From Ngcobo taxi rank join N1 to Bloemfontein, Germiston, Johannesburg, Pretoria and return.
- 7.1.1.8. Engcobo (Origin), Bizana (Destination) ecbrcchd241(31005D31001F10047013)From Ngcobo taxi rank join R61 to Umthatha Lebode, Ngqeleni, Port St Johns, Flagstaff, Bizana and return
- 7.1.1.9. Engcobo (Origin), Kokstad (Destination) ecbrcchd238(31005D21009Z10047010)Passengers and their personal effects from Ngcobo join R61 to Umthatha join N2 to Tsolo, Qumbu, Mt'Frere, Mt' Ayliff, Kokstad, Mgababa and return
- 7.1.1.1 Engcobo (Origin), Paarl (Destination) ecbrcchd239(31005D4100GH10047011)From Ngcobo taxi rank join R61 to Tsomo, Cofimvaba, Queenstown, Tarkatad, Cradock, Graafreinet, Arbedeen, Beaufort West, Lynsburg, Toiseriver, Wocester, Paarl and return

1) AOECCHLB148932) T Faleni 6412126540088 8	<ol> <li>P O BOX 4, ENGCOBO, ENGCOBO, 5050 United Engcobo Taxi Association</li> </ol>
4) not available New OL	5) 1 x 15 (Seating)
6)	Gazette Number: QTN3 (30 Aug 2018)

7.1.) Proposed List of Routes

7.1.1.) Minibus taxi-type service

- 7.1.1.1. Engcobo (Origin), JOHANNESBURG PARK CITY MAIN TAXI RANK (Destination) ecbrcchd2442(31005D1001S010200559)From Engcobo via Elliot, Barkly East, Lady Grey, Sterkspruit, Zastron, Wepener, Hobhouse, Tweespruit, Verkeerdevlei, join N1 via Lady Brand, Clocolan, Wellington, Senekal, Heilbron, Sasolburg, Vereeniging, Natalspruit, Germiston, Voslorus, Daveyton, Witbank or via Indwe, Dordrecht, Jamestown, Aliwal North, Rouxville, Smithfield, Redersburg, Bloemfontein, join N1 via Wynburg, Ventersburg, Kroonstad, Pretoria, Polokwane, or via Brandfort, Theunissen, Welkom, Virginia, Orkney, Klerksdorp, Ventersdorp, Rustenburg, Northern, Thabazimbi, Liphalele, or via Parys, Fochville Carletonville to Johannesburg and return either way
- 7.1.1.2. Engcobo (Origin), Cape Town Taxi Rank(Cape Town) (Destination) ecbrcchd2441(31005D4000WB10200558)From Engcobo Taxi Rank via Tsomo, Cofimvaba, Queenstown, take R61 via Tarkastad, Cradock join Graaff-Reinet, Aberdeen, Bloemfontein, Leeu-Gamka, Laingsburg, Toiseriver, Worcester, Paarl take N6 via Cathcart, Stutterheim, King William's Town, East London, Port Alfred, Alexandria, or join R67 via Whittlesea, Fort Beaufort, Grahamstown, join N2 via Port Elizabeth, Humansdorp, Plettenberg bay, Knysna, Wilderness, George, Mosselbay, Riversdale, Heideberg, Swellendam via Montagu or join R72 via Durbanville, Bellville, Milnerton, Kraaifontein, Kuilsriver, Stellenbosch join N2 via Caledon, Campsbay, Grabouw, Somerset west, Strand or join R397 via Molteno, Burgersdorp, Bethuli, Steynsberg, Middleburg or join N9 via Willowmore, Uniondale join N12 via Oudtshoorn, join R62 via Ladysmith, via Ceres, Wellington, Boland area, Khayelitsha, Nyanga, Phillipi, Langa to Cape Town and return either way.
- 7.1.1.3. Engcobo (Origin), Durban Taxi Rank (Destination) ecbrcchd2440(31005D20018410200557)From Engcobo Taxi Rang towards Mqanduli via Idutywa, Port St Johns, Lusikisiki, Flagstaff, Bizana, Port Edward or via Bulwa, Underberg, Bethlehem, Villiers, Standerton or towards Umtata via Tsolo Qumbu, Mount Frere, Mount Ayliff, Kokstad, Umzimkulu,

Ixopo, Pietermaritzburg or via Portshepston to Durban and return either way.

- 7.1.1.4. Engcobo (Origin), Welkom (Via Point 1), Rustenburg (Via Point 2), Klerksdorp (Destination) ecbrcchd244(31005D61009S10047016)From Ngcobo taxi rank join R30 to Welkom, Rusternburg, Klerksdorp and return on the same route
- 7.1.1.5. Engcobo (Origin), Pietermaritzburg (PMB/Msunduzi) (Destination) ecbrcchd243(31005D22068T10047015)From Ngcobo taxi rank join R61 to Umthatha join N2 to Umzimkhulu join R56 to Matatiele, Mt'Fletcher, Ixhopo, Richmond, Pietermaritzburg and return
- 7.1.1.6. Engcobo (Origin), Cape Town CBD (City of Cape Town) (Destination) ecbrcchd240(31005D4209SS10047012)From Ngcobo taxi rank join R61 to Umthatha via Mqanduli, join N2 to Idutywa, Butterworth, East London, King Williams'town, Grahamstown, Port Elizabeth, Cape Town and return.
- 7.1.1.7. Engcobo (Origin), Pretoria (Destination) ecbrcchd242(31005D1100HM10047014)From Ngcobo taxi rank join N1 to Bloemfontein, Germiston, Johannesburg, Pretoria and return.
- 7.1.1.8. Engcobo (Origin), Bizana (Destination) ecbrcchd241(31005D31001F10047013)From Ngcobo taxi rank join R61 to Umthatha Lebode, Ngqeleni, Port St Johns, Flagstaff, Bizana and return
- 7.1.1.9. Engcobo (Origin), Kokstad (Destination) ecbrcchd238(31005D21009Z10047010)Passengers and their personal effects from Ngcobo join R61 to Umthatha join N2 to Tsolo, Qumbu, Mt'Frere, Mt' Ayliff, Kokstad, Mgababa and return

3) 66 KEI CRESCENT, KOMANI PARK, QUEENSTOWN, 5319 QUEENSTOWN UNCEDO TAXI ASSOCIATION

Gazette Number: QTN3 (30 Aug 2018)

7.1.1.1 Engcobo (Origin), Paarl (Destination) - ecbrcchd239(31005D4100GH10047011)From Ngcobo taxi rank join R61 to Tsomo, Cofimvaba, Queenstown, Tarkatad, Cradock, Graafreinet, Arbedeen, Beaufort West, Lynsburg, Toiseriver, Wocester, Paarl and return

1) AOECCHLB14894 2)	Mahlathini Mac'ford Sibozo
3	7006175671080

4) not available New OL

6)

7.1.) Proposed List of Routes

7.1.1.) Minibus taxi-type service

7.1.1.1. Queenstown (Origin), Durban CBD (Durban Metro) (Destination) - ecbrcchd138(3100HT2206LS10046151)From authorized Queenstown Rank, along N6, along R61 via Cofimvaba to Umtata, along N2 via Qumbu and Mount Frere, bypassing Kokstad, along R56 via Umzimkulu and Pietermaritzburg, along N3 to authorized Durban Rank and return.

5) 1 x 15 (Seating)

- 7.1.1.2. Queenstown (Origin), Steynsburg (Destination) ecbrcchd122(3100HT3100K310046133)From authorized Queenstown Rank, along N6, join R56 via Molteno to authorized Steynsburg Rank and return.
- 7.1.1.3. Queenstown (Origin), Burgersdorp (Destination) ecbrcchd123(3100HT31002C10046134)From authorized Queenstown Rank, along N6, join R56 to Molteno, along R397 to authorized Burgersdorp Rank and return.
- 7.1.1.4. Queenstown (Origin), George (Destination) ecbrcchd125(3100HT41006410046136)From authorized Queenstown Rank, along N6 to R61, along R61 to R67, along R67 via Whittlesea, join N2 via Grahamstown, Port Elizabeth and Knysna to authorized George Rank and return.
- 7.1.1.5. Queenstown (Origin), George (Destination) ecbrcchd126(3100HT41006410046137)From authorized Queenstown Rank, along N6, along R61 via Cradock, join N9, along N9 via Graaff Reinet and Uniondale, join N12, along N12 to authorized George Rank and return.
- 7.1.1.6. Queenstown (Origin), Mosselbay (Destination) ecbrcchd127(3100HT4100EE10046139)From authorized Queenstown Rank, along N6 to R61, along R61 to R67, along R67 via Whittlesea, join N2 via Grahamstown, Port Elizabeth and George to authorized Mosselbay Rank and return.
- 7.1.1.7. Queenstown (Origin), Mosselbay (Destination) ecbrcchd128(3100HT4100EE10046140)From authorized Queenstown Rank, along N6, along R61 via Cradock, join N9, along N9 via Graaff Reinet and Uniondale, join N12, along N12 to George, along N2 to authorized Mosselbay Rank and return.
- 7.1.1.8. Queenstown (Origin), Cape Town CBD (City of Cape Town) (Destination) ecbrcchd129(3100HT4209SS10046141)From authorized Queenstown Rank, along N6, join R61, join R67 via Whittlesea, join N2 via Grahamstown and Somerset West to authorized Cape Town Rank and return.
- 7.1.1.9. Queenstown (Origin), Cape Town CBD (City of Cape Town) (Destination) ecbrcchd130(3100HT4209SS10046142)From authorized Queenstown Rank, along N6, join R61 via Cradock, join N9 via Graaff-Reinet and Uniondale, join N12 to

Geoge, along N2 via Mossel Bay and Somerset West to authorized Cape Town Rank and return.

- 7.1.1.1 Queenstown (Origin), Port Elizabeth (Destination) ecbrcchd124(3100HT3100NP10046135)From authorized Queenstown Rank, along N6 to R61, along R61 to R67, along R67 via Whittlesea, join N2 via Grahamstown to authorized Port Elizabeth Rank and return.
- 7.1.1.1 Queenstown (Origin), Cape Town CBD (City of Cape Town) (Destination) ecbrcchd131(3100HT4209SS10046143)From authorized Queenstown Rank, along N6, join R61 via Cradock, join N9 to Aberdeen, along R61 to Beaufort West, along N1 via Laingsburg and Paarl to authorized Cape Town Rank and return.
- 7.1.1.1 Queenstown (Origin), Sterkspruit (Destination) ecbrcchd132(3100HT3100K110046144)From authorized Queenstown Rank, along N6 via Jamestown to Aliwal North, along R58, along R392 via Herschel to authorized Sterkspruit Rank and return.
- 7.1.1.1 Queenstown (Origin), Welkom (Destination) ecbrcchd133(3100HT7100MF10046145)From authorized Queenstown Rank, along N6 via Aliwal North to Bloemfontein, along R30 via Theunissen to authorized Welkom Rank and return.
- 7.1.1.1 Queenstown (Origin), Johannesburg Other (Johannesburg South) (Destination) ecbrcchd134(3100HT12059J10046147)From authorized Queenstown Rank, along N6 via Aliwal North and Smithfield, join the N1 and bypass Bloemfontein, along N1 via Kroonstad and the Kroonval Toll Gate to authorized Johannesburg Rank and return.
- 7.1.1.1 Queenstown (Origin), Johannesburg Other (Johannesburg South) (Destination) ecbrcchd135(3100HT12059J10046148)From authorized Queenstown Rank, along N6 via Aliwal North to Bloemfontein, along R30 via Theunissen and Orkney to Klerksdorp, along N12 via Potchefstroom to authorized Johannesburg Rank and return.
- 7.1.1.1 Queenstown (Origin), Umtata (Destination) ecbrcchd136(3100HT3100LI10046149)From authorized Queenstown Rank, along N6, along R61, join Tsomo Raod via Nqamakwe to Ndabakazi junction, join N2, join Tsomo Raod via Nqamakwe to Ndabakazi junction, join N2 via Butterworth to authorized Umtata Rank and return.
- 7.1.1.1 Queenstown (Origin), Umtata (Destination) ecbrcchd137(3100HT3100LI10046150)From authorized Queenstown Rank, along N6, along R61 via Cofimvaba and Engcobo to authorized Umtata Rank and return.
- 7.1.1.1 Queenstown (Origin), Ilinge (Queenstown) (Destination) ecbrcchd109(3100HT320AGM00046120)From authorized Queenstown rank, along N6 to Lessyton, Ezibeleni and Ilinge and return.
- 7.1.1.1 Queenstown (Origin), Thornhill (Tsolwana Rural) (Destination) ecbrcchd110(3100HT3200IJ10046121)From authorized Queenstown Rank, along R61 to Thornhill Rank and return.
- 7.1.1.2 Queenstown (Origin), Whittlesea/Sada (Destination) ecbrcchd111(3100HT3100MO00046122)From authorized Queenstown Rank, along N6, join R67 to authorized Whittlesea Rank and return.
- 7.1.1.2 Queenstown (Origin), Cofimvaba (Destination) ecbrcchd112(3100HT31003910046123)From authorized Queenstown Rank, along N6, join R61 to Cofimvaba Rank and return.
- 7.1.1.2 Queenstown (Origin), Butterworth (Destination) ecbrcchd113(3100HT31002F10046124)From authorized Queenstown Rank, along N6, along R61, join Tsomo Raod via Nqamakwe to Ndabakazi junction, join N2 to authorized Butterworth Rank and return.
- 7.1.1.2 Queenstown (Origin), Tarkastad (Destination) ecbrcchd114(3100HT3100KJ10046125)From authorized Queenstown Rank, along R61 to Tarkastad and return.
- 7.1.1.2 Queenstown (Origin), Queenstown (Destination) ecbrcchd108(3100HT3100HT00046119)From authorized Queenstown Rank, along Victoria Road to Mlungisi and return.
- 7.1.1.2 Queenstown (Origin), Cradock (Destination) ecbrcchd115(3100HT31003H10046126)From authorized Queenstown Rank, along R61 via Tarkastad to Cradock and return.
- 7.1.1.2 Queenstown (Origin), King Williams Town (Destination) ecbrcchd116(3100HT31009P10046127)From authorized Queenstown Rank, along N6 to Stutterheim, join R346 to authorized King Williams Town Rank and return.
- 7.1.1.2 Queenstown (Origin), Mdantsane (East London) (Destination) ecbrcchd117(3100HT3204IW10046128)From authorized Queenstown Rank, along N6 to Stutterheim, join R346 to King Williams Town, along N2 to authorized Mdantsane Rank and return.
- 7.1.1.2 Queenstown (Origin), East London (Destination) ecbrcchd118(3100HT31004U10046129)From authorized Queenstown Rank, along N6 via Stutterheim, join Northeast Expressway, along Fitzpatrick Road to authorized East London Rank and return.

- 7.1.1.2 Queenstown (Origin), Lady Frere (Destination) ecbrcchd119(3100HT3100BC10046130)From authorized Queenstown Rank, along N6, join R396 to authorized Lady Frere Rank and return.
- 7.1.1.3 Queenstown (Origin), Dordrecht (Destination) ecbrcchd120(3100HT31004H10046131)From authorized Queenstown Rank, along R392 to authorized Dordrecht Rank and return.
- 7.1.1.3 Queenstown (Origin), Sterkstroom (Destination) ecbrcchd121(3100HT3100K210046132)From authorized Queenstown Rank, along N6, join R56 to authorized Sterkstroom Rank and return.
- 7.1.1.3 Queenstown Taxi Rank (Origin), Witbank (Destination) ecbrcchd1396(30012K8100MX10219233)From Queenstown taxi rank,along N6 via Jamestown,Aliwal North,Rouxvile,join Smithfield,Reddersburg,Bloemfontein,drop and pickup at Baston Square taxi or join N8 via Kimberly,join N1 via Ventersburg,Kroonstad,or join R26 via Zastron,Wepener,join N1 via Ventersburg,Kroonstad,or join R26 via Zastron,Wepener,join R30 via Virginia,Welkom,Odendaalsrus,Bothaville,Orkney,Stillfontein,Klerksdorp,Ventersdorp,Rustenburg,or via Potchefstroom,Sasolburg,Sebokeng,Vanderbylpark,Litchenburg,Swartruggen,or take R26 via Hobhouse,LadyBrand,Ficksburg,Bethlehem,Harrismith,Vrede,Standerton,Ermelo,take N17,via Batplas,Barberton,Bethal,Secunda drop and pickup at Secunda taxi rank,join R35 via Middleburg,Nelsprui,or join R26 via,Hobhouse,Tweespruit, join R705 via Senekal,Petrustein,Helbron,Vereeniging,Meyerton,Alberton,Germiston,Boksburg,Grop and pickup,at Park Station,Soweto,Bekkersdaal,Carltonvile,Rustenburg,Marikana, Brits,Garankuwa,Mabopane,Temba,Warmbath,Modimolle, Polokwane,Musina,or join N4 via Komatipoort to Witbank Ulda Road taxi rank drop and pickup and return on the same route
- 7.1.1.3 Queenstown Taxi Rank (Origin), Cala (Destination) ecbrcchd1390(30012K31002G10219225)From authorised Queenstown taxi rank along N6 join R396 via Lady Frere to Cala taxi rank Mtata road drop and pickup and return on the same route
- 7.1.1.3 Queenstown Taxi Rank (Origin), Cape Town Taxi Rank(Cape Town) (Destination) ecbrcchd1391(30012K4000WB10219226)From authorised Queenstown taxi rank join R61 via Tarkastad,Cradock,join N9 via Graaf-Reinet,Aberdeen,turn right and join R61 via Beaufort West,join N1 via Laingsburg,Worcester, Wellington,Paarl,Durbanville,Milnerton,Kraaifontein,Kuilsriver,Stellenbosch,or via Fort Beaufort,Grahamstown,on N2,via Port Elizaneth,Humansdorp,Plettenbergbay,Swellendam,join Wilderness,Geoge,Mosselbay,riverdale,Heidelberg,Swellendam,join,R318 via Montagu,Robertson,Aston, Villiersdorp,Caledon,join N2 via Cansbaai, Hermanus, Grabouw,Somerset West,Strand,Ceres,Wellington,Bolalnd areas, Khayelitsha taxi rank drop and pickup,Nyanga taxi rank drop Phillip taxi rank drop,Langa taxi rank drop or join R367 via Molteno,Burgersdorp,Bethuli,join N1 via Richmond,Middleburg join N10 via Hannover,De Aar,Beaufort West to Cape Town Down Station drop and pickup and return on the same route or from ?Queenstown taxi rand alongN6 via Stutterhem join R346 to King Williamstown, along N2 via Port Elizabeth,Mosselbay and Mosselbay and Somerset West to Cape Town Down Station taxi rank drop and pickup and return on the same route
- 7.1.1.3 Queenstown Taxi Rank (Origin), Durban Taxi Rank (Destination) ecbrcchd1392(30012K20018410219227)From Queenstown taxi rank along N6 join R396 via Lsdy Frere, Cala, join R56 via Elliot, Ugie, Maclear, Mt.Fletcher Matatiele, Cederville, Kokstad, join R56 via UMzimkhulu, Harding, Port Shepstone, Richmond and Durban, Brook street taxi rank drop and pickup and return on the same route
- 7.1.1.3 Queenstown Taxi Rank (Origin), Upington Taxi Rank (Destination) ecbrcchd1393(30012K9001BT10219229)From Queenstown taxi rank along N6 join R56 via Sterkstroom, Molteno,Steynsburg, middleburg, Colesburg,turn to Hannover, De-Aar, Brixtown, Prieska,Grobelaar Shoop to Uppington taxi rank or along N6 join R61 via Tarkastad,Cradock Middleburg,Colesburg to Uppington taxi rank and return on the same route
- 7.1.1.3 Queenstown Taxi Rank (Origin), Umtata Main Rank (Destination) ecbrcchd1394(30012K30014B10219230)From Queenstown taxi rank along N6 join R61 via Cofimvaba, join Tsomo Road, via Ngqamakwe to Ndabakazi junction join N2 via Butterworth, Idutywa to Umtata taxi rank and back on the same route
- 7.1.1.3 Queenstown Taxi Rank (Origin), Bloemfontein (Destination) ecbrcchd1395(30012K71001G10219231)From Queenstown taxi rank along N6 via Jamestown, Aliwal Noth Rouxville ,Smithfield ,Reddersburg to Bloemfontein Bastioin Square taxi rank drop and pickup and return on the same route

1) AOECCHLB148 4	94 2) Mahlathini Mac'ford Sibozo 7006175671080	3) 66 KEI CRESCENT, KOMANI PARK, QUEENSTOWN, 5319 QUEENSTOWN UNCEDO TAXI ASSOCIATION
<ol> <li>4) not available</li> <li>6)</li> </ol>	New OL	5) 1 x 21 (Seating) Gazette Number:
0)		

7.1.) Proposed List of Routes

<sup>7.1.1.)</sup> Minibus taxi-type service

- 7.1.1.1. Queenstown Taxi Rank (Origin), Bloemfontein (Destination) ecbrcchd1395(30012K71001G10219231)From Queenstown taxi rank along N6 via Jamestown, Aliwal Noth Rouxville ,Smithfield ,Reddersburg to Bloemfontein Bastioin Square taxi rank drop and pickup and return on the same route
- 7.1.1.2. Queenstown Taxi Rank (Origin), Witbank (Destination) ecbrcchd1396(30012K8100MX10219233)From Queenstown taxi rank, along N6 via Jamestown, Aliwal North, Rouxvile, join Smithfield, Reddersburg, Bloemfontein, drop and pickup at Baston Square taxi or join N8 via Kimberly, join N1 via Ventersburg, Kroonstad, or join R26 via Zastron, Wepener, join R10 via Ventersburg, Kroonstad, or join R26 via Zastron, Wepener, join R702 via Dewersdorp, or via Brandford, Theunissen, join R30 via Virginia, Welkom, Odendaalsrus, Bothaville, Orkney, Stillfontein, Klerksdorp, Ventersdorp, Rustenburg, or via Potchefstroom, Sasolburg, Sebokeng, Vanderbylpark, Litchenburg, Swartruggen, or take R26 via Hobhouse, LadyBrand, Ficksburg, Bethlehem, Harrismith, Vrede, Standerton, Ermelo, take N17, via Batplas, Barberton, Bethal, Secunda drop and pickup at Secunda taxi rank, join R35 via Middleburg, Nelsprui, or join R26 via, Hobhouse, Tweespruit, join R705 via Senekal, Petrustein, Helbron, Vereeniging, Meyerton, Alberton, Germiston, Boksburg, Benoni, Brakpan, Springs, Kempton Park, Tembisa, Sandton, Randburg, Krugersdorp, Roodepoort, Randfontein, Johannesburg, drop and pickup, at Park Station, Soweto, Bekkersdaal, Carltonvile, Rustenburg, Marikana, Brits, Garankuwa, Mabopane, Temba, Warmbath, Modimolle, Polokwane, Musina, or join N4 via Komatipoort to Witbank Ulda Road taxi rank drop and pickup and return on the same route
- 7.1.1.3. Queenstown Taxi Rank (Origin), Cala (Destination) ecbrcchd1390(30012K31002G10219225)From authorised Queenstown taxi rank along N6 join R396 via Lady Frere to Cala taxi rank Mtata road drop and pickup and return on the same route
- 7.1.1.4. Queenstown Taxi Rank (Origin), Cape Town Taxi Rank(Cape Town) (Destination) ecbrcchd1391(30012K4000WB10219226)From authorised Queenstown taxi rank join R61 via Tarkastad,Cradock,join N9 via Graaf-Reinet,Aberdeen,turn right and join R61 via Beaufort West,join N1 via Laingsburg,Worcester, Wellington,Paarl,Durbanville,Milnerton,Kraaifontein,Kuilsriver,Stellenbosch,or via Fort Beaufort,Grahamstown,on N2,via Port Elizaneth,Humansdorp,Plettenbergbay,Swellendam,join,R318 via Montagu,Robertson,Aston, Villiersdorp,Caledon,join N2 via Cansbaai, Hermanus, Grabouw,Somerset West,Strand,Ceres,Wellington,Bolalnd areas, Khayelitsha taxi rank drop and pickup,Nyanga taxi rank drop Phillip taxi rank drop,Langa taxi rank drop or join R367 via Molteno,Burgersdorp,Bettuli,join N1 via Richmond,Middleburg join N10 via Hannover,De Aar,Beaufort West to Cape Town Down Station drop and pickup and return on the same route or from ?Queenstown taxi rand alongN6 via Stutterhem join R346 to King Williamstown, along N2 via Port Elizabeth,Mosselbay and Mosselbay and Somerset West to Cape Town Down Station taxi rank drop and pickup and return on the same route
- 7.1.1.5. Queenstown Taxi Rank (Origin), Durban Taxi Rank (Destination) ecbrcchd1392(30012K20018410219227)From Queenstown taxi rank along N6 join R396 via Lsdy Frere, Cala, join R56 via Elliot, Ugie, Maclear, Mt.Fletcher Matatiele, Cederville, Kokstad, join R56 via UMzimkhulu, Harding, Port Shepstone, Richmond and Durban, Brook street taxi rank drop and pickup and return on the same route
- 7.1.1.6. Queenstown Taxi Rank (Origin), Upington Taxi Rank (Destination) ecbrcchd1393(30012K9001BT10219229)From Queenstown taxi rank along N6 join R56 via Sterkstroom, Molteno, Steynsburg, middleburg, Colesburg, turn to Hannover, De-Aar, Brixtown, Prieska, Grobelaar Shoop to Uppington taxi rank or along N6 join R61 via Tarkastad, Cradock Middleburg, Colesburg to Uppington taxi rank and return on the same route
- 7.1.1.7. Queenstown Taxi Rank (Origin), Umtata Main Rank (Destination) ecbrcchd1394(30012K30014B10219230)From Queenstown taxi rank along N6 join R61 via Cofimvaba, join Tsomo Road, via Ngqamakwe to Ndabakazi junction join N2 via Butterworth, Idutywa to Umtata taxi rank and back on the same route
- 7.1.1.8. Queenstown (Origin), Whittlesea/Sada (Destination) ecbrcchd111(3100HT3100MO00046122)From authorized Queenstown Rank, along N6, join R67 to authorized Whittlesea Rank and return.
- 7.1.1.9. Queenstown (Origin), Cofimvaba (Destination) ecbrcchd112(3100HT31003910046123)From authorized Queenstown Rank, along N6, join R61 to Cofimvaba Rank and return.
- 7.1.1.1 Queenstown (Origin), Butterworth (Destination) ecbrcchd113(3100HT31002F10046124)From authorized Queenstown Rank, along N6, along R61, join Tsomo Raod via Nqamakwe to Ndabakazi junction, join N2 to authorized Butterworth Rank and return.
- 7.1.1.1 Queenstown (Origin), Tarkastad (Destination) ecbrcchd114(3100HT3100KJ10046125)From authorized Queenstown Rank, along R61 to Tarkastad and return.
- 7.1.1.1 Queenstown (Origin), Cradock (Destination) ecbrcchd115(3100HT31003H10046126)From authorized Queenstown Rank, along R61 via Tarkastad to Cradock and return.
- 7.1.1.1 Queenstown (Origin), Queenstown (Destination) ecbrcchd108(3100HT3100HT00046119)From authorized Queenstown Rank, along Victoria Road to Mlungisi and return.

- 7.1.1.1 Queenstown (Origin), King Williams Town (Destination) ecbrcchd116(3100HT31009P10046127)From authorized Queenstown Rank, along N6 to Stutterheim, join R346 to authorized King Williams Town Rank and return.
- 7.1.1.1 Queenstown (Origin), Ilinge (Queenstown) (Destination) ecbrcchd109(3100HT320AGM00046120)From authorized Queenstown rank, along N6 to Lessyton, Ezibeleni and Ilinge and return.
- 7.1.1.1 Queenstown (Origin), Thornhill (Tsolwana Rural) (Destination) ecbrcchd110(3100HT3200IJ10046121)From authorized Queenstown Rank, along R61 to Thornhill Rank and return.
- 7.1.1.1 Queenstown (Origin), Mdantsane (East London) (Destination) ecbrcchd117(3100HT3204IW10046128)From authorized Queenstown Rank, along N6 to Stutterheim, join R346 to King Williams Town, along N2 to authorized Mdantsane Rank and return.
- 7.1.1.1 Queenstown (Origin), East London (Destination) ecbrcchd118(3100HT31004U10046129)From authorized Queenstown Rank, along N6 via Stutterheim, join Northeast Expressway, along Fitzpatrick Road to authorized East London Rank and return.
- 7.1.1.1 Queenstown (Origin), Lady Frere (Destination) ecbrcchd119(3100HT3100BC10046130)From authorized Queenstown Rank, along N6, join R396 to authorized Lady Frere Rank and return.
- 7.1.1.2 Queenstown (Origin), Dordrecht (Destination) ecbrcchd120(3100HT31004H10046131)From authorized Queenstown Rank, along R392 to authorized Dordrecht Rank and return.
- 7.1.1.2 Queenstown (Origin), Sterkstroom (Destination) ecbrcchd121(3100HT3100K210046132)From authorized Queenstown Rank, along N6, join R56 to authorized Sterkstroom Rank and return.
- 7.1.1.2 Queenstown (Origin), Steynsburg (Destination) ecbrcchd122(3100HT3100K310046133)From authorized Queenstown Rank, along N6, join R56 via Molteno to authorized Steynsburg Rank and return.
- 7.1.1.2 Queenstown (Origin), Burgersdorp (Destination) ecbrcchd123(3100HT31002C10046134)From authorized Queenstown Rank, along N6, join R56 to Molteno, along R397 to authorized Burgersdorp Rank and return.
- 7.1.1.2 Queenstown (Origin), Port Elizabeth (Destination) ecbrcchd124(3100HT3100NP10046135)From authorized Queenstown Rank, along N6 to R61, along R61 to R67, along R67 via Whittlesea, join N2 via Grahamstown to authorized Port Elizabeth Rank and return.
- 7.1.1.2 Queenstown (Origin), George (Destination) ecbrcchd125(3100HT41006410046136)From authorized Queenstown Rank, along N6 to R61, along R61 to R67, along R67 via Whittlesea, join N2 via Grahamstown, Port Elizabeth and Knysna to authorized George Rank and return.
- 7.1.1.2 Queenstown (Origin), George (Destination) ecbrcchd126(3100HT41006410046137)From authorized Queenstown Rank, along N6, along R61 via Cradock, join N9, along N9 via Graaff Reinet and Uniondale, join N12, along N12 to authorized George Rank and return.
- 7.1.1.2 Queenstown (Origin), Mosselbay (Destination) ecbrcchd127(3100HT4100EE10046139)From authorized Queenstown Rank, along N6 to R61, along R61 to R67, along R67 via Whittlesea, join N2 via Grahamstown, Port Elizabeth and George to authorized Mosselbay Rank and return.
- 7.1.1.2 Queenstown (Origin), Mosselbay (Destination) ecbrcchd128(3100HT4100EE10046140)From authorized Queenstown Rank, along N6, along R61 via Cradock, join N9, along N9 via Graaff Reinet and Uniondale, join N12, along N12 to George, along N2 to authorized Mosselbay Rank and return.
- 7.1.1.2 Queenstown (Origin), Cape Town CBD (City of Cape Town) (Destination) ecbrcchd129(3100HT4209SS10046141)From authorized Queenstown Rank, along N6, join R61, join R67 via Whittlesea, join N2 via Grahamstown and Somerset West to authorized Cape Town Rank and return.
- 7.1.1.3 Queenstown (Origin), Cape Town CBD (City of Cape Town) (Destination) ecbrcchd130(3100HT4209SS10046142)From authorized Queenstown Rank, along N6, join R61 via Cradock, join N9 via Graaff-Reinet and Uniondale, join N12 to Geoge, along N2 via Mossel Bay and Somerset West to authorized Cape Town Rank and return.
- 7.1.1.3 Queenstown (Origin), Cape Town CBD (City of Cape Town) (Destination) ecbrcchd131(3100HT4209SS10046143)From authorized Queenstown Rank, along N6, join R61 via Cradock, join N9 to Aberdeen, along R61 to Beaufort West, along N1 via Laingsburg and Paarl to authorized Cape Town Rank and return.
- 7.1.1.3 Queenstown (Origin), Sterkspruit (Destination) ecbrcchd132(3100HT3100K110046144)From authorized Queenstown Rank, along N6 via Jamestown to Aliwal North, along R58, along R392 via Herschel to authorized Sterkspruit Rank and return.
- 7.1.1.3 Queenstown (Origin), Welkom (Destination) ecbrcchd133(3100HT7100MF10046145) From authorized Queenstown

Rank, along N6 via Aliwal North to Bloemfontein, along R30 via Theunissen to authorized Welkom Rank and return.

- 7.1.1.3 Queenstown (Origin), Johannesburg Other (Johannesburg South) (Destination) ecbrcchd134(3100HT12059J10046147)From authorized Queenstown Rank, along N6 via Aliwal North and Smithfield, join the N1 and bypass Bloemfontein, along N1 via Kroonstad and the Kroonval Toll Gate to authorized Johannesburg Rank and return.
- 7.1.1.3 Queenstown (Origin), Johannesburg Other (Johannesburg South) (Destination) ecbrcchd135(3100HT12059J10046148)From authorized Queenstown Rank, along N6 via Aliwal North to Bloemfontein, along R30 via Theunissen and Orkney to Klerksdorp, along N12 via Potchefstroom to authorized Johannesburg Rank and return.
- 7.1.1.3 Queenstown (Origin), Umtata (Destination) ecbrcchd136(3100HT3100LI10046149)From authorized Queenstown Rank, along N6, along R61, join Tsomo Raod via Nqamakwe to Ndabakazi junction, join N2, join Tsomo Raod via Nqamakwe to Ndabakazi junction, join N2 via Butterworth to authorized Umtata Rank and return.
- 7.1.1.3 Queenstown (Origin), Umtata (Destination) ecbrcchd137(3100HT3100LI10046150)From authorized Queenstown Rank, along N6, along R61 via Cofimvaba and Engcobo to authorized Umtata Rank and return.
- 7.1.1.3 Queenstown (Origin), Durban CBD (Durban Metro) (Destination) ecbrcchd138(3100HT2206LS10046151)From authorized Queenstown Rank, along N6, along R61 via Cofimvaba to Umtata, along N2 via Qumbu and Mount Frere, bypassing Kokstad, along R56 via Umzimkulu and Pietermaritzburg, along N3 to authorized Durban Rank and return.

1) AOECCHLB14894 2) Mahlathini Mac'ford Sibozo	3) 66 KEI CRESCENT, KOMANI PARK, QUEENSTOWN,
5 7006175671080	5319 QUEENSTOWN UNCEDO TAXI ASSOCIATION
4) not available New OL	5) 1 x 15 (Seating)
6)	Gazette Number: QTN3 (30 Aug 2018)

7.1.) Proposed List of Routes

- 7.1.1.1. Queenstown (Origin), Mdantsane (East London) (Destination) ecbrcchd117(3100HT3204IW10046128)From authorized Queenstown Rank, along N6 to Stutterheim, join R346 to King Williams Town, along N2 to authorized Mdantsane Rank and return.
- 7.1.1.2. Queenstown (Origin), Lady Frere (Destination) ecbrcchd119(3100HT3100BC10046130)From authorized Queenstown Rank, along N6, join R396 to authorized Lady Frere Rank and return.
- 7.1.1.3. Queenstown (Origin), Dordrecht (Destination) ecbrcchd120(3100HT31004H10046131)From authorized Queenstown Rank, along R392 to authorized Dordrecht Rank and return.
- 7.1.1.4. Queenstown (Origin), Sterkstroom (Destination) ecbrcchd121(3100HT3100K210046132)From authorized Queenstown Rank, along N6, join R56 to authorized Sterkstroom Rank and return.
- 7.1.1.5. Queenstown (Origin), East London (Destination) ecbrcchd118(3100HT31004U10046129)From authorized Queenstown Rank, along N6 via Stutterheim, join Northeast Expressway, along Fitzpatrick Road to authorized East London Rank and return.
- 7.1.1.6. Queenstown (Origin), King Williams Town (Destination) ecbrcchd116(3100HT31009P10046127)From authorized Queenstown Rank, along N6 to Stutterheim, join R346 to authorized King Williams Town Rank and return.
- 7.1.1.7. Queenstown (Origin), Queenstown (Destination) ecbrcchd108(3100HT3100HT00046119)From authorized Queenstown Rank, along Victoria Road to Mlungisi and return.
- 7.1.1.8. Queenstown (Origin), Ilinge (Queenstown) (Destination) ecbrcchd109(3100HT320AGM00046120)From authorized Queenstown rank, along N6 to Lessyton, Ezibeleni and Ilinge and return.
- 7.1.1.9. Queenstown (Origin), Butterworth (Destination) ecbrcchd113(3100HT31002F10046124)From authorized Queenstown Rank, along N6, along R61, join Tsomo Raod via Nqamakwe to Ndabakazi junction, join N2 to authorized Butterworth Rank and return.
- 7.1.1.1 Queenstown (Origin), Cradock (Destination) ecbrcchd115(3100HT31003H10046126)From authorized Queenstown Rank, along R61 via Tarkastad to Cradock and return.
- 7.1.1.1 Queenstown (Origin), Tarkastad (Destination) ecbrcchd114(3100HT3100KJ10046125)From authorized Queenstown Rank, along R61 to Tarkastad and return.

<sup>7.1.1.)</sup> Minibus taxi-type service

- 7.1.1.1 Queenstown (Origin), Cofimvaba (Destination) ecbrcchd112(3100HT31003910046123)From authorized Queenstown Rank, along N6, join R61 to Cofimvaba Rank and return.
- 7.1.1.1 Queenstown (Origin), Thornhill (Tsolwana Rural) (Destination) ecbrcchd110(3100HT3200IJ10046121)From authorized Queenstown Rank, along R61 to Thornhill Rank and return.
- 7.1.1.1 Queenstown (Origin), Whittlesea/Sada (Destination) ecbrcchd111(3100HT3100MO00046122)From authorized Queenstown Rank, along N6, join R67 to authorized Whittlesea Rank and return.
- 7.1.1.1 Queenstown (Origin), Umtata (Destination) ecbrcchd136(3100HT3100LI10046149)From authorized Queenstown Rank, along N6, along R61, join Tsomo Raod via Nqamakwe to Ndabakazi junction, join N2, join Tsomo Raod via Nqamakwe to Ndabakazi junction, join N2 via Butterworth to authorized Umtata Rank and return.
- 7.1.1.1 Queenstown (Origin), Umtata (Destination) ecbrcchd137(3100HT3100LI10046150)From authorized Queenstown Rank, along N6, along R61 via Cofimvaba and Engcobo to authorized Umtata Rank and return.
- 7.1.1.1 Queenstown (Origin), Johannesburg Other (Johannesburg South) (Destination) ecbrcchd134(3100HT12059J10046147)From authorized Queenstown Rank, along N6 via Aliwal North and Smithfield, join the N1 and bypass Bloemfontein, along N1 via Kroonstad and the Kroonval Toll Gate to authorized Johannesburg Rank and return.
- 7.1.1.1 Queenstown (Origin), Johannesburg Other (Johannesburg South) (Destination) ecbrcchd135(3100HT12059J10046148)From authorized Queenstown Rank, along N6 via Aliwal North to Bloemfontein, along R30 via Theunissen and Orkney to Klerksdorp, along N12 via Potchefstroom to authorized Johannesburg Rank and return.
- 7.1.1.1 Queenstown (Origin), Sterkspruit (Destination) ecbrcchd132(3100HT3100K110046144)From authorized Queenstown Rank, along N6 via Jamestown to Aliwal North, along R58, along R392 via Herschel to authorized Sterkspruit Rank and return.
- 7.1.1.2 Queenstown (Origin), Welkom (Destination) ecbrcchd133(3100HT7100MF10046145)From authorized Queenstown Rank, along N6 via Aliwal North to Bloemfontein, along R30 via Theunissen to authorized Welkom Rank and return.
- 7.1.1.2 Queenstown (Origin), Port Elizabeth (Destination) ecbrcchd124(3100HT3100NP10046135)From authorized Queenstown Rank, along N6 to R61, along R61 to R67, along R67 via Whittlesea, join N2 via Grahamstown to authorized Port Elizabeth Rank and return.
- 7.1.1.2 Queenstown (Origin), George (Destination) ecbrcchd125(3100HT41006410046136)From authorized Queenstown Rank, along N6 to R61, along R61 to R67, along R67 via Whittlesea, join N2 via Grahamstown, Port Elizabeth and Knysna to authorized George Rank and return.
- 7.1.1.2 Queenstown (Origin), Cape Town CBD (City of Cape Town) (Destination) ecbrcchd130(3100HT4209SS10046142)From authorized Queenstown Rank, along N6, join R61 via Cradock, join N9 via Graaff-Reinet and Uniondale, join N12 to Geoge, along N2 via Mossel Bay and Somerset West to authorized Cape Town Rank and return.
- 7.1.1.2 Queenstown (Origin), Cape Town CBD (City of Cape Town) (Destination) ecbrcchd131(3100HT4209SS10046143)From authorized Queenstown Rank, along N6, join R61 via Cradock, join N9 to Aberdeen, along R61 to Beaufort West, along N1 via Laingsburg and Paarl to authorized Cape Town Rank and return.
- 7.1.1.2 Queenstown (Origin), Mosselbay (Destination) ecbrcchd128(3100HT4100EE10046140)From authorized Queenstown Rank, along N6, along R61 via Cradock, join N9, along N9 via Graaff Reinet and Uniondale, join N12, along N12 to George, along N2 to authorized Mosselbay Rank and return.
- 7.1.1.2 Queenstown (Origin), Cape Town CBD (City of Cape Town) (Destination) ecbrcchd129(3100HT4209SS10046141)From authorized Queenstown Rank, along N6, join R61, join R67 via Whittlesea, join N2 via Grahamstown and Somerset West to authorized Cape Town Rank and return.
- 7.1.1.2 Queenstown (Origin), George (Destination) ecbrcchd126(3100HT41006410046137)From authorized Queenstown Rank, along N6, along R61 via Cradock, join N9, along N9 via Graaff Reinet and Uniondale, join N12, along N12 to authorized George Rank and return.
- 7.1.1.2 Queenstown (Origin), Mosselbay (Destination) ecbrcchd127(3100HT4100EE10046139)From authorized Queenstown Rank, along N6 to R61, along R61 to R67, along R67 via Whittlesea, join N2 via Grahamstown, Port Elizabeth and George to authorized Mosselbay Rank and return.
- 7.1.1.2 Queenstown (Origin), Steynsburg (Destination) ecbrcchd122(3100HT3100K310046133)From authorized Queenstown Rank, along N6, join R56 via Molteno to authorized Steynsburg Rank and return.
- 7.1.1.3 Queenstown (Origin), Burgersdorp (Destination) ecbrcchd123(3100HT31002C10046134) From authorized Queenstown

Rank, along N6, join R56 to Molteno, along R397 to authorized Burgersdorp Rank and return.

- 7.1.1.3 Queenstown (Origin), Durban CBD (Durban Metro) (Destination) ecbrcchd138(3100HT2206LS10046151)From authorized Queenstown Rank, along N6, along R61 via Cofimvaba to Umtata, along N2 via Qumbu and Mount Frere, bypassing Kokstad, along R56 via Umzimkulu and Pietermaritzburg, along N3 to authorized Durban Rank and return.
- 7.1.1.3 Queenstown Taxi Rank (Origin), Cala (Destination) ecbrcchd1390(30012K31002G10219225)From authorised Queenstown taxi rank along N6 join R396 via Lady Frere to Cala taxi rank Mtata road drop and pickup and return on the same route
- 7.1.1.3 Queenstown Taxi Rank (Origin), Cape Town Taxi Rank(Cape Town) (Destination) ecbrcchd1391(30012K4000WB10219226)From authorised Queenstown taxi rank join R61 via Tarkastad,Cradock,join N9 via Graaf-Reinet,Aberdeen,turn right and join R61 via Beaufort West,join N1 via Laingsburg,Worcester, Wellington,Paarl,Durbanville,Milnerton,Kraaifontein,Kuilsriver,Stellenbosch,or via Fort Beaufort,Grahamstown,on N2,via Port Elizaneth,Humansdorp,Plettenbergbay,Swellendam,join Wilderness,Geoge,Mosselbay,riverdale,Heidelberg,Swellendam,join,R318 via Montagu,Robertson,Aston, Villiersdorp,Caledon,join N2 via Cansbaai, Hermanus, Grabouw,Somerset West,Strand,Ceres,Wellington,Bolalnd areas, Khayelitsha taxi rank drop and pickup,Nyanga taxi rank drop Phillip taxi rank drop,Langa taxi rank drop or join R367 via Molteno,Burgersdorp,Bethuli,join N1 via Richmond,Middleburg join N10 via Hannover,De Aar,Beaufort West to Cape Town Down Station drop and pickup and return on the same route or from ?Queenstown taxi rand alongN6 via Stutterhem join R346 to King Williamstown, along N2 via Port Elizabeth,Mosselbay and Mosselbay and Somerset West to Cape Town Down Station taxi rank drop and pickup and return on the same route
- 7.1.1.3 Queenstown Taxi Rank (Origin), Bloemfontein (Destination) ecbrcchd1395(30012K71001G10219231)From Queenstown taxi rank along N6 via Jamestown, Aliwal Noth Rouxville ,Smithfield ,Reddersburg to Bloemfontein Bastioin Square taxi rank drop and pickup and return on the same route
- 7.1.1.3 Queenstown Taxi Rank (Origin), Upington Taxi Rank (Destination) ecbrcchd1393(30012K9001BT10219229)From Queenstown taxi rank along N6 join R56 via Sterkstroom, Molteno, Steynsburg, middleburg, Colesburg, turn to Hannover, De-Aar, Brixtown, Prieska, Grobelaar Shoop to Uppington taxi rank or along N6 join R61 via Tarkastad, Cradock Middleburg, Colesburg to Uppington taxi rank and return on the same route
- 7.1.1.3 Queenstown Taxi Rank (Origin), Durban Taxi Rank (Destination) ecbrcchd1392(30012K20018410219227)From Queenstown taxi rank along N6 join R396 via Lsdy Frere, Cala, join R56 via Elliot, Ugie, Maclear, Mt.Fletcher Matatiele, Cederville, Kokstad, join R56 via UMzimkhulu, Harding, Port Shepstone, Richmond and Durban, Brook street taxi rank drop and pickup and return on the same route
- 7.1.1.3 Queenstown Taxi Rank (Origin), Umtata Main Rank (Destination) ecbrcchd1394(30012K30014B10219230)From Queenstown taxi rank along N6 join R61 via Cofimvaba, join Tsomo Road, via Ngqamakwe to Ndabakazi junction join N2 via Butterworth, Idutywa to Umtata taxi rank and back on the same route

7.1.1.3 Queenstown Taxi Rank (Origin), Witbank (Destination) - ecbrcchd1396(30012K8100MX10219233)From Queenstown taxi rank,along N6 via Jamestown,Aliwal North,Rouxvile,join Smithfield,Reddersburg,Bloemfontein,drop and pickup at Baston Square taxi or join N8 via Kimberly,join N1 via Ventersburg,Kroonstad,or join R26 via Zastron,Wepener,join N1 via Ventersburg,Kroonstad,or join R26 via Zastron,Wepener,join R702 via Dewersdorp,or via Brandford, Theunissen,join R30 via Virginia,Welkom,Odendaalsrus,Bothaville,Orkney,Stillfontein,Klerksdorp,Ventersdorp,Rustenburg,or via Potchefstroom,Sasolburg,Sebokeng,Vanderbylpark,Litchenburg,Swartruggen,or take R26 via Hobhouse,LadyBrand,Ficksburg,Bethlehem,Harrismith,Vrede,Standerton,Ermelo,take N17,via Batplas,Barberton,Bethal,Secunda drop and pickup at Secunda taxi rank,join R35 via Middleburg,Nelsprui,or join R26 via,Hobhouse,Tweespruit, join R705 via Senekal,Petrustein,Helbron,Vereeniging,Meyerton,Alberton,Germiston,Boksburg,Benoni, Brakpan,Springs,Kempton Park,Tembisa,Sandton,Randburg,Krugersdorp,Roodepoort,Randfontein,Johannesburg,drop and pickup, at Park Station,Soweto,Bekkersdaal,Carltonvile,Rustenburg,Marikana, Brits,Garankuwa,Mabopane,Temba,Warmbath,Modimolle, Polokwane,Musina,or join N4 via Komatipoort to Witbank Ulda Road taxi rank drop and pickup and return on the same route

1) AOECCHLB14901	2) PUTSELELE GWADA 7203055424082	3) HOUSE NO. 8666, UNATHI MKEFA, EZIBELENI, 5326	
6		QUEENSTOWN UNCEDO TAXI ASSOCIATION	
<ol><li>not available</li></ol>	New OL	5) 1 x 15 (Seating)	
6)		Gazette Number: QTN3 (30 Aug 2018)	

7.1.) Proposed List of Routes

7.1.1.) Minibus taxi-type service

7.1.1.1. Queenstown Taxi Rank (Origin), Bloemfontein (Destination) - ecbrcchd1395(30012K71001G10219231)From Queenstown taxi rank along N6 via Jamestown, Aliwal Noth Rouxville ,Smithfield ,Reddersburg to Bloemfontein Bastioin Square taxi rank drop and pickup and return on the same route

7.1.1.2. Queenstown Taxi Rank (Origin), Witbank (Destination) - ecbrcchd1396(30012K8100MX10219233)From Queenstown taxi rank, along N6 via Jamestown, Aliwal North, Rouxvile, join Smithfield, Reddersburg, Bloemfontein, drop and pickup at Baston Square taxi or join N8 via Kimberly, join N1 via Ventersburg, Kroonstad, or join R26 via Zastron, Wepener, join R10 via Ventersburg, Kroonstad, or join R26 via Zastron, Wepener, join R702 via Dewersdorp, or via Brandford, Theunissen, join R30 via Virginia, Welkom, Odendaalsrus, Bothaville, Orkney, Stillfontein, Klerksdorp, Ventersdorp, Rustenburg, or via Potchefstroom, Sasolburg, Sebokeng, Vanderbylpark, Litchenburg, Swartruggen, or take R26 via Hobhouse, LadyBrand, Ficksburg, Bethlehem, Harrismith, Vrede, Standerton, Ermelo, take N17, via Batplas, Barberton, Bethal, Secunda drop and pickup at Secunda taxi rank, join R35 via Middleburg, Nelsprui, or join R26 via, Hobhouse, Tweespruit, join R705 via Senekal, Petrustein, Helbron, Vereeniging, Meyerton, Alberton, Germiston, Boksburg, Benoni, Brakpan, Springs, Kempton Park, Tembias, Sandton, Randburg, Krugersdorp, Roodepoort, Randfontein, Johannesburg, drop and pickup, at Park Station, Soweto, Bekkersdaal, Carltonvile, Rustenburg, Marikana, Brits, Garankuwa, Mabopane, Temba, Warmbath, Modimolle, Polokwane, Musina, or join N4 via Komatipoort to Witbank Ulda Road taxi rank drop and pickup and return on the same route

- 7.1.1.3. Queenstown Taxi Rank (Origin), Upington Taxi Rank (Destination) ecbrcchd1393(30012K9001BT10219229)From Queenstown taxi rank along N6 join R56 via Sterkstroom, Molteno, Steynsburg, middleburg, Colesburg, turn to Hannover, De-Aar, Brixtown, Prieska, Grobelaar Shoop to Uppington taxi rank or along N6 join R61 via Tarkastad, Cradock Middleburg, Colesburg to Uppington taxi rank and return on the same route
- 7.1.1.4. Queenstown Taxi Rank (Origin), Umtata Main Rank (Destination) ecbrcchd1394(30012K30014B10219230)From Queenstown taxi rank along N6 join R61 via Cofimvaba, join Tsomo Road, via Ngqamakwe to Ndabakazi junction join N2 via Butterworth, Idutywa to Umtata taxi rank and back on the same route
- 7.1.1.5. Queenstown Taxi Rank (Origin), Cape Town Taxi Rank(Cape Town) (Destination) ecbrcchd1391(30012K4000WB10219226)From authorised Queenstown taxi rank join R61 via Tarkastad,Cradock,join N9 via Graaf-Reinet,Aberdeen,turn right and join R61 via Beaufort West,join N1 via Laingsburg,Worcester, Wellington,Paarl,Durbanville,Milnerton,Kraaifontein,Kuilsriver,Stellenbosch,or via Fort Beaufort,Grahamstown,on N2,via Port Elizaneth,Humansdorp,Plettenbergbay,Swellendam,join Wilderness,Geoge,Mosselbay,riverdale,Heidelberg,Swellendam,join,R318 via Montagu,Robertson,Aston, Villiersdorp,Caledon,join N2 via Cansbaai, Hermanus, Grabouw,Somerset West,Strand,Ceres,Wellington,Bolalnd areas, Khayelitsha taxi rank drop and pickup,Nyanga taxi rank drop Phillip taxi rank drop,Langa taxi rank drop or join R367 via Molteno,Burgersdorp,Bethuli,join N1 via Richmond,Middleburg join N10 via Hannover,De Aar,Beaufort West to Cape Town Down Station drop and pickup and return on the same route or from ?Queenstown taxi rand alongN6 via Stutterhem join R346 to King Williamstown, along N2 via Port Elizabeth,Mosselbay and Mosselbay and Somerset West to Cape Town Down Station taxi rank drop and pickup and return on the same route
- 7.1.1.6. Queenstown Taxi Rank (Origin), Durban Taxi Rank (Destination) ecbrcchd1392(30012K20018410219227)From Queenstown taxi rank along N6 join R396 via Lsdy Frere, Cala, join R56 via Elliot, Ugie, Maclear, Mt.Fletcher Matatiele, Cederville, Kokstad, join R56 via UMzimkhulu, Harding, Port Shepstone, Richmond and Durban, Brook street taxi rank drop and pickup and return on the same route
- 7.1.1.7. Queenstown Taxi Rank (Origin), Cala (Destination) ecbrcchd1390(30012K31002G10219225)From authorised Queenstown taxi rank along N6 join R396 via Lady Frere to Cala taxi rank Mtata road drop and pickup and return on the same route
- 7.1.1.8. Queenstown (Origin), Queenstown (Destination) ecbrcchd108(3100HT3100HT00046119)From authorized Queenstown Rank, along Victoria Road to Mlungisi and return.
- 7.1.1.9. Queenstown (Origin), Umtata (Destination) ecbrcchd137(3100HT3100L110046150)From authorized Queenstown Rank, along N6, along R61 via Cofimvaba and Engcobo to authorized Umtata Rank and return.
- 7.1.1.1 Queenstown (Origin), Durban CBD (Durban Metro) (Destination) ecbrcchd138(3100HT2206LS10046151)From authorized Queenstown Rank, along N6, along R61 via Cofimvaba to Umtata, along N2 via Qumbu and Mount Frere, bypassing Kokstad, along R56 via Umzimkulu and Pietermaritzburg, along N3 to authorized Durban Rank and return.
- 7.1.1.1 Queenstown (Origin), Johannesburg Other (Johannesburg South) (Destination) ecbrcchd135(3100HT12059J10046148)From authorized Queenstown Rank, along N6 via Aliwal North to Bloemfontein, along R30 via Theunissen and Orkney to Klerksdorp, along N12 via Potchefstroom to authorized Johannesburg Rank and return.
- 7.1.1.1 Queenstown (Origin), Umtata (Destination) ecbrcchd136(3100HT3100LI10046149)From authorized Queenstown Rank, along N6, along R61, join Tsomo Raod via Nqamakwe to Ndabakazi junction, join N2, join Tsomo Raod via Nqamakwe to Ndabakazi junction, join N2 via Butterworth to authorized Umtata Rank and return.
- 7.1.1.1 Queenstown (Origin), Welkom (Destination) ecbrcchd133(3100HT7100MF10046145)From authorized Queenstown Rank, along N6 via Aliwal North to Bloemfontein, along R30 via Theunissen to authorized Welkom Rank and return.
- 7.1.1.1 Queenstown (Origin), Johannesburg Other (Johannesburg South) (Destination) -

ecbrcchd134(3100HT12059J10046147)From authorized Queenstown Rank, along N6 via Aliwal North and Smithfield, join the N1 and bypass Bloemfontein, along N1 via Kroonstad and the Kroonval Toll Gate to authorized Johannesburg Rank and return.

- 7.1.1.1 Queenstown (Origin), Cape Town CBD (City of Cape Town) (Destination) ecbrcchd131(3100HT4209SS10046143)From authorized Queenstown Rank, along N6, join R61 via Cradock, join N9 to Aberdeen, along R61 to Beaufort West, along N1 via Laingsburg and Paarl to authorized Cape Town Rank and return.
- 7.1.1.1 Queenstown (Origin), Sterkspruit (Destination) ecbrcchd132(3100HT3100K110046144)From authorized Queenstown Rank, along N6 via Jamestown to Aliwal North, along R58, along R392 via Herschel to authorized Sterkspruit Rank and return.
- 7.1.1.1 Queenstown (Origin), Cape Town CBD (City of Cape Town) (Destination) ecbrcchd129(3100HT4209SS10046141)From authorized Queenstown Rank, along N6, join R61, join R67 via Whittlesea, join N2 via Grahamstown and Somerset West to authorized Cape Town Rank and return.
- 7.1.1.1 Queenstown (Origin), Cape Town CBD (City of Cape Town) (Destination) ecbrcchd130(3100HT4209SS10046142)From authorized Queenstown Rank, along N6, join R61 via Cradock, join N9 via Graaff-Reinet and Uniondale, join N12 to Geoge, along N2 via Mossel Bay and Somerset West to authorized Cape Town Rank and return.
- 7.1.1.1 Queenstown (Origin), Mosselbay (Destination) ecbrcchd127(3100HT4100EE10046139)From authorized Queenstown Rank, along N6 to R61, along R61 to R67, along R67 via Whittlesea, join N2 via Grahamstown, Port Elizabeth and George to authorized Mosselbay Rank and return.
- 7.1.1.2 Queenstown (Origin), Mosselbay (Destination) ecbrcchd128(3100HT4100EE10046140)From authorized Queenstown Rank, along N6, along R61 via Cradock, join N9, along N9 via Graaff Reinet and Uniondale, join N12, along N12 to George, along N2 to authorized Mosselbay Rank and return.
- 7.1.1.2 Queenstown (Origin), George (Destination) ecbrcchd125(3100HT41006410046136)From authorized Queenstown Rank, along N6 to R61, along R61 to R67, along R67 via Whittlesea, join N2 via Grahamstown, Port Elizabeth and Knysna to authorized George Rank and return.
- 7.1.1.2 Queenstown (Origin), George (Destination) ecbrcchd126(3100HT41006410046137)From authorized Queenstown Rank, along N6, along R61 via Cradock, join N9, along N9 via Graaff Reinet and Uniondale, join N12, along N12 to authorized George Rank and return.
- 7.1.1.2 Queenstown (Origin), Burgersdorp (Destination) ecbrcchd123(3100HT31002C10046134)From authorized Queenstown Rank, along N6, join R56 to Molteno, along R397 to authorized Burgersdorp Rank and return.
- 7.1.1.2 Queenstown (Origin), Port Elizabeth (Destination) ecbrcchd124(3100HT3100NP10046135)From authorized Queenstown Rank, along N6 to R61, along R61 to R67, along R67 via Whittlesea, join N2 via Grahamstown to authorized Port Elizabeth Rank and return.
- 7.1.1.2 Queenstown (Origin), Sterkstroom (Destination) ecbrcchd121(3100HT3100K210046132)From authorized Queenstown Rank, along N6, join R56 to authorized Sterkstroom Rank and return.
- 7.1.1.2 Queenstown (Origin), Steynsburg (Destination) ecbrcchd122(3100HT3100K310046133)From authorized Queenstown Rank, along N6, join R56 via Molteno to authorized Steynsburg Rank and return.
- 7.1.1.2 Queenstown (Origin), Lady Frere (Destination) ecbrcchd119(3100HT3100BC10046130)From authorized Queenstown Rank, along N6, join R396 to authorized Lady Frere Rank and return.
- 7.1.1.2 Queenstown (Origin), Dordrecht (Destination) ecbrcchd120(3100HT31004H10046131)From authorized Queenstown Rank, along R392 to authorized Dordrecht Rank and return.
- 7.1.1.2 Queenstown (Origin), Mdantsane (East London) (Destination) ecbrcchd117(3100HT3204IW10046128)From authorized Queenstown Rank, along N6 to Stutterheim, join R346 to King Williams Town, along N2 to authorized Mdantsane Rank and return.
- 7.1.1.3 Queenstown (Origin), East London (Destination) ecbrcchd118(3100HT31004U10046129)From authorized Queenstown Rank, along N6 via Stutterheim, join Northeast Expressway, along Fitzpatrick Road to authorized East London Rank and return.
- 7.1.1.3 Queenstown (Origin), Cradock (Destination) ecbrcchd115(3100HT31003H10046126)From authorized Queenstown Rank, along R61 via Tarkastad to Cradock and return.
- 7.1.1.3 Queenstown (Origin), King Williams Town (Destination) ecbrcchd116(3100HT31009P10046127)From authorized Queenstown Rank, along N6 to Stutterheim, join R346 to authorized King Williams Town Rank and return.

- 7.1.1.3 Queenstown (Origin). Butterworth (Destination) ecbrcchd113(3100HT31002F10046124) From authorized Queenstown Rank, along N6, along R61, join Tsomo Raod via Ngamakwe to Ndabakazi junction, join N2 to authorized Butterworth Rank and return.
- 7.1.1.3 Queenstown (Origin), Tarkastad (Destination) - ecbrcchd114(3100HT3100KJ10046125)From authorized Queenstown Rank, along R61 to Tarkastad and return.
- 7.1.1.3 Queenstown (Origin), Whittlesea/Sada (Destination) ecbrcchd111(3100HT3100MO00046122)From authorized Queenstown Rank, along N6, join R67 to authorized Whittlesea Rank and return.
- 7.1.1.3 Queenstown (Origin), Cofimvaba (Destination) ecbrcchd112(3100HT31003910046123)From authorized Queenstown Rank, along N6, join R61 to Cofimvaba Rank and return.
- 7.1.1.3 Queenstown (Origin), Ilinge (Queenstown) (Destination) ecbrcchd109(3100HT320AGM00046120)From authorized Queenstown rank, along N6 to Lessyton, Ezibeleni and Ilinge and return.
- 7.1.1.3 Queenstown (Origin), Thornhill (Tsolwana Rural) (Destination) - ecbrcchd110(3100HT3200IJ10046121)From authorized Queenstown Rank, along R61 to Thornhill Rank and return.

1) AOECCHLB14905 2) MATOLONKE NOMBILA 6704055103088) P.O. BOX 4, ENGCOBO, ENGCOBO, 5050 United Engcobo Taxi Association 4) not available New OL

6)

5) 1 x 15 (Seating) Gazette Number: QTN3 (30 Aug 2018)

7.1.) Proposed List of Routes

- 7.1.1.) Minibus taxi-type service
- 7.1.1.1. Engcobo (Origin), Paarl (Destination) ecbrcchd239(31005D4100GH10047011)From Ngcobo taxi rank join R61 to Tsomo, Cofimvaba, Queenstown, Tarkatad, Cradock, Graafreinet, Arbedeen, Beaufort West, Lynsburg, Toiseriver, Wocester, Paarl and return
- 7.1.1.2. Engcobo (Origin), Cape Town CBD (City of Cape Town) (Destination) ecbrcchd240(31005D4209SS10047012)From Ngcobo taxi rank join R61 to Umthatha via Mganduli, join N2 to Idutywa, Butterworth, East London, King Williams'town, Grahamstown, Port Elizabeth, Cape Town and return.
- 7.1.1.3. Engcobo (Origin), Pietermaritzburg (PMB/Msunduzi) (Destination) ecbrcchd243(31005D22068T10047015)From Ngcobo taxi rank join R61 to Umthatha join N2 to Umzimkhulu join R56 to Matatiele, Mt'Fletcher, Ixhopo, Richmond, Pietermaritzburg and return
- 7.1.1.4. Engcobo (Origin), Welkom (Via Point 1), Rustenburg (Via Point 2), Klerksdorp (Destination) ecbrcchd244(31005D61009S10047016)From Ngcobo taxi rank join R30 to Welkom, Rusternburg, Klerksdorp and return on the same route
- 7.1.1.5. Engcobo (Origin), Bizana (Destination) ecbrcchd241(31005D31001F10047013)From Ngcobo taxi rank join R61 to Umthatha Lebode, Ngqeleni, Port St Johns, Flagstaff, Bizana and return
- 7.1.1.6. Engcobo (Origin), Pretoria (Destination) ecbrcchd242(31005D1100HM10047014)From Ngcobo taxi rank join N1 to Bloemfontein, Germiston, Johannesburg, Pretoria and return.
- 7.1.1.7. Engcobo (Origin), JOHANNESBURG PARK CITY MAIN TAXI RANK (Destination) ecbrcchd2442(31005D1001S010200559)From Engcobo via Elliot, Barkly East, Lady Grey, Sterkspruit, Zastron, Wepener, Hobhouse, Tweespruit, Verkeerdevlei, join N1 via Lady Brand, Clocolan, Wellington, Senekal, Heilbron, Sasolburg, Vereeniging, Natalspruit, Germiston, Voslorus, Daveyton, Witbank or via Indwe, Dordrecht, Jamestown, Aliwal North, Rouxville, Smithfield, Redersburg, Bloemfontein, join N1 via Wynburg, Ventersburg, Kroonstad, Pretoria, Polokwane, or via Brandfort, Theunissen, Welkom, Virginia, Orkney, Klerksdorp, Ventersdorp, Rustenburg, Northern, Thabazimbi, Liphalele, or via Parys, Fochville Carletonville to Johannesburg and return either way
- 7.1.1.8. Engcobo (Origin), Kokstad (Destination) ecbrcchd238(31005D21009Z10047010)Passengers and their personal effects from Ngcobo join R61 to Umthatha join N2 to Tsolo, Qumbu, Mt'Frere, Mt' Ayliff, Kokstad, Mgababa and return
- 7.1.1.9. Engcobo (Origin), Durban Taxi Rank (Destination) ecbrcchd2440(31005D20018410200557)From Engcobo Taxi Rang towards Mganduli via Idutywa, Port St Johns, Lusikisiki, Flagstaff, Bizana, Port Edward or via Bulwa, Underberg, Bethlehem, Villiers, Standerton or towards Umtata via Tsolo Qumbu, Mount Frere, Mount Ayliff, Kokstad, Umzimkulu, Ixopo, Pietermaritzburg or via Portshepston to Durban and return either way.
- 7.1.1.1 Engcobo (Origin), Cape Town Taxi Rank(Cape Town) (Destination) ecbrcchd2441(31005D4000WB10200558)From Engcobo Taxi Rank via Tsomo, Cofimvaba, Queenstown, take R61 via Tarkastad, Cradock join Graaff-Reinet, Aberdeen,

Bloemfontein, Leeu-Gamka, Laingsburg, Toiseriver, Worcester, Paarl take N6 via Cathcart, Stutterheim, King William's Town, East London, Port Alfred, Alexandria, or join R67 via Whittlesea, Fort Beaufort, Grahamstown, join N2 via Port Elizabeth, Humansdorp, Plettenberg bay, Knysna, Wilderness, George, Mosselbay, Riversdale, Heideberg, Swellendam via Montagu or join R72 via Durbanville, Bellville, Milnerton, Kraaifontein, Kuilsriver, Stellenbosch join N2 via Caledon, Campsbay, Grabouw, Somerset west, Strand or join R397 via Molteno, Burgersdorp, Bethuli, Steynsberg, Middleburg or join N9 via Willowmore, Uniondale join N12 via Oudtshoorn, join R62 via Ladysmith, via Ceres, Wellington, Boland area, Khayelitsha, Nyanga, Phillipi, Langa to Cape Town and return either way.

5) 1 x 21 (Seating)

5) 1 x 21 (Seating)

Gazette Number: QTN3 (30 Aug 2018)

Gazette Number: QTN3 (30 Aug 2018)

Gazette Number: QTN3 (30 Aug 2018)

1) AOECCHLB14907 2) SANDISO NGXANGU 8202028084089 3) P.O. BOX 34, ENGCOBO, 5050

1

4) not available New OL

6)

4

7.1.) Proposed List of Routes

7.1.1.) Charter service

7.1.1.1. Engcobo (Origin), Engcobo (Destination) - ecbrcchdchar019(31005D31005D00136379)The conveyence of persons and their personal effects on pre-arranged trips from from Engcobo to points within RSA and return back.

1) AOECCHLB14907 2) LUFUNDISO NCAPAYI 84061058750833) P.O BOX 34, ENGCOBO, 5050

4) not available New OL6)

7.1.) Proposed List of Routes

7.1.1.) Charter service

7.1.1.1. Engcobo (Origin), Engcobo (Destination) - ecbrcchdchar019(31005D31005D00136379)The conveyence of persons and their personal effects on pre-arranged trips from from Engcobo to points within RSA and return back.

 AOECCHLB14913 2) SIYABULELA MVUZO 7803285398087 3) P.O. BOX 98, LADY FRERE, LADY FRERE, 5410 Lady 4
 Prere Taxi Association
 not available
 New OL
 1 x 21 (Seating)

7.1.) Proposed List of Routes

7.1.1.) Minibus taxi-type service

7.1.1.1. Lady Frere Taxi Rank (Origin), Cape Town Taxi Rank(Cape Town) (Destination) -

ecbrcchd0651(30014K4000WB10199034)From Lady Frere Taxi Rank join R396 via Queenstown, join R61 via Tarkastad, Cradock, join N9 via GraafF-Reinet, Aberdeen, or join N6 via Cartcath, Stuttereim, King William's Town, Bisho, East London, join R72 via Port Alfred, Alexandria, or join R61 via Beafort West, join N1 via Lainsburg, Worcester, Wellington, Paarl, Durbanville, Bellville, Milnerton, Kraaifontein, Kuilsriver, Stellenbosch, or join R67 via Whittlesea, Fort Beaufort, Grahamstown, join N2 via Port Elizabeth, Humansdorp, Plettenberg Bay, Knysna, Wilderness, George, Mosselbay, Riversdale, Heidelberg, Swellendam, join R60 via Montagu, or join R318 via Ashton, Villiersdorp, join N2 via Caledon, Cansbaai, Hermanus, Grabouw, Somerset West, Strand, or join R397 via Molteno, Burgersdorp, Bethulie, join R56 via Stynsburg, Middelburg, Hanover, De Aar, Britstown, Upington, Springbok, Malmersbury, Houtbay, Simonstown, or join N9 via Arbedeen, Willowmore, Uniondale, join N12 via Oudshoorn, join R62 via Ladysmith or via Ceres, Wellington, Boland Areas, Khayelitsha, Nyanga, Phillipi, Langa to Cape Town and return either way.

- 7.1.1.2. Lady Frere (Origin), Durban Metro (Destination) ecbrcchd065(3100BC21004R10046043)From authorized Lady Frere Rank, along unmarked gravel road, along R61 via Cofimvaba to Umtata, along N2 via Port Shepstone to authorized Durban Rank and return.
- 7.1.1.3. Lady Frere (Origin), Johannesburg Other (Johannesburg South) (Destination) ecbrcchd063(3100BC12059J10046041)From authorized Lady Frere Rank, along R396 to Elliot, along R58 via Barkley East to Aliwal North, along N6, join N1 bypassing Bloemfontein via Kroonstad and Vanderbijlpark to authorized Johannesburg Rank and return.
- 7.1.1.4. Lady Frere (Origin), Johannesburg Other (Johannesburg South) (Destination) ecbrcchd064(3100BC12059J10046042)From authorized Lady Frere Rank, along R396 to Elliot, along R58 via Barkley East to Aliwal North, along N6 to Bloemfontein, along R30 via Theunissen and Orkney to Klerksdorp, along N12 via Potchefstroom to authorized Johannesburg Rank and return.

- 7.1.1.5. Lady Frere (Origin), Paarl (Destination) ecbrcchd059(3100BC4100GH10046037)From authorized Lady Frere Rank, along R396 to Queenstown, along N6, along R61 via Cradock, join N9 to Aberdeen, along R61 to Beaufort West, along N1 via Laingsburg to authorized Paarl Rank and return.
- 7.1.1.6. Lady Frere (Origin), Cape Town CBD (City of Cape Town) (Destination) ecbrcchd060(3100BC4209SS10046038)From authorized Lady Frere Rank, along R396 to Queenstown, along N6 via Stutterheim, join R346 to King Williams Town, along N2 via Port Elizabeth, Mosselbay and Somerset West to authorized Cape Town Rank and return.
- 7.1.1.7. Lady Frere (Origin), Cape Town CBD (City of Cape Town) (Destination) ecbrcchd061(3100BC4209SS10046039)From authorized Lady Frere Rank, along R396 to Queenstown, along N6, along R61 via Cradock, join N9 to Aberdeen, along R61 to Beaufort West, along N1 via Laingsburg and Paarl to authorized Cape Town Rank and return.
- 7.1.1.8. Lady Frere (Origin), Welkom (Destination) ecbrcchd062(3100BC7100MF10046040)From authorized Lady Frere Rank, along R396 to Elliot, along R58 via Barkley East to Aliwal North, along N6 to Bloemfontein, along R30 via Theunissen to authorized Welkom Rank and return.
- 7.1.1.9. Lady Frere (Origin), Askeaton (Emalahleni Rural) (Destination) ecbrcchd046(3100BC320AGP00046024)From authorized Lady Frere Rank, along R396 to Mkapusi, Driver's Drift and Askeaton and return.
- 7.1.1.1 Lady Frere (Origin), Bolotwa (Destination) ecbrcchd047(3100BC3100NY10046025)From authorized Lady Frere Rank, along R396, join unmarked gravel road to Bolotwa and return.
- 7.1.1.1 Lady Frere (Origin), Indwe (Destination) ecbrcchd048(3100BC31008I00046026)From authorized Lady Frere Rank, along R396, join secondary road to Indwe Rank and return.
- 7.1.1.1 Lady Frere (Origin), Cofimvaba (Destination) ecbrcchd049(3100BC31003910046027)From authorized Lady Frere Rank, along R396, join unmarked gravel road, join R61 to Cofimvaba Rank and return.
- 7.1.1.1 Lady Frere (Origin), Queenstown (Destination) ecbrcchd050(3100BC3100HT10046028)From authorized Lady Frere Rank, along R396 to authorized Queenstown Rank and return.
- 7.1.1.1 Lady Frere (Origin), King Williams Town (Destination) ecbrcchd051(3100BC31009P10046029)From authorized Lady Frere Rank, along R396 to Queenstown, along N6 to Stutterheim, along R346 to authorized King Williams Town Rank and return.
- 7.1.1.1 Lady Frere (Origin), East London (Destination) ecbrcchd052(3100BC31004U10046030)From authorized Lady Frere Rank, along R396 to Queenstown, along N6, join Northeast Expressway to authorized East London Rank and return.
- 7.1.1.1 Lady Frere (Origin), Cala (Destination) ecbrcchd053(3100BC31002G10046031)From authorized Lady Frere Rank, along R396 to Cala Rank and return.
- 7.1.1.1 Lady Frere (Origin), Umtata (Destination) ecbrcchd054(3100BC3100LI10046032)From authorized Lady Frere Rank, along R396, join unmarked gravel road to R61 via Cofimvaba to authorized Umtata Rank and return.
- 7.1.1.1 Lady Frere (Origin), Sterkspruit (Destination) ecbrcchd055(3100BC3100K110046033)From authorized Lady Frere Rank, along R396 to Elliot, along R58 via Barkly East, join R392 to authorized Sterkspruit Rank and return.
- 7.1.1.1 Lady Frere (Origin), Port Elizabeth (Destination) ecbrcchd056(3100BC3100NP10046034)From authorized Lady Frere Rank, along R396 to Queenstown, along N6 via Stutterheim, join R346 to King Williams Town, along N2 via Grahamstown to authorized Port Elizabeth Rank and return.
- 7.1.1.2 Lady Frere (Origin), George (Destination) ecbrcchd057(3100BC41006410046035)From authorized Lady Frere Rank, along R396 to Queenstown, along N6 via Stutterheim, join R346 to King Williams Town, along N2 via Grahamstown, Port Elizabeth and Knysna to authorized George Rank and return.
- 7.1.1.2 Lady Frere (Origin), Mosselbay (Destination) ecbrcchd058(3100BC4100EE10046036)From authorized Lady Frere Rank, along R396 to Queenstown, along N6 via Stutterheim, join R346 to King Williams Town, along N2 via Port Elizabeth and George to authorized Mosselbay Rank and return.
- 7.1.1.2 Lady Frere (Origin), Musina Rural (Destination) ecbrcchd0650(3100BC5100EP10199027)From Lady Frere Taxi Rank join R396 via Queenstown, join N6 via Jamestown, Aliwal North, Rouxville, Smithfield, Reddersburg, Bloemfontein, or join N8 via Kimberley, join N1 via Ventersburg, Kroonstad, or join R26 via Zastron, Wepener, join R702 vis Dewetsdorp, or join R26 via Hobhouse, Tweespruit, join R707 via Senekal, Petrustein, Helbron, Vereeniging, Meyerton, Alberton, Germiston, Boksburg, Benoni, Brakpan, Springs, Kempton Park, Tembisa, Sandton, Randburg, Krugersdorp, Randfontein, Johannesburg, Soweto, Westonaria, Carletonville, Rustenburg, or join R30 via Virginia, Welkom, Odendaalrus, Bothaville, Orkney, Stilfontein, Kleksdorp, Potchestroom, Sasolburg, Sebokeng, Vandebilpark, Lichtenburg, Swartruggens, Pretoria, or join R26 via Hobhouse, Lady Brand, Ficksburg, Fourisburg, Bethlehem, Harrismith, Vrede, Standerton, Ermelo, join N17 via Bethal, Secunda, Middelburg, join N4 via Komatipoort, or join R392 via Dordrecht, Indwe, Cala, join R56 via Elliot, Ugie, Maclear, Mount Fletcher, Matatiele, Kokstad, or join R61 via Cofimvaba, Engcobo,

or join R409 via Tsomo, join N2 via Butterworth, Idutywa, Umtata, Tsolo, Qumbu, Kokstad, join R56 via Umzimkulu, Harding, Port Shepstone, Richmond, Durban, Richards Bay, Howick, Escourt, Ladysmith, or via Marikana, Britz, Garankuwa, Mabopane, Themba, Warmbath, Madimolle, Polokwane, Mokopane to Musina and return either way

7.1.1.2 Lady Frere AA (Lady Frere) (Origin), Lady Frere Taxi Rank (Destination) - ecbrcchd0652(3201IO30014K00199035)From Percy, Trust, Hala No. 1 Hala No. 2 or join Secondary Road towards Indwe or unmarked gravel road via Maqashu, Ezingqolweni, Lower Ndonga, Seplan, Lubisi, Askeaton, or from Ngcuka, Ngqoko, Bengu, Lanti, Mbinzana, Luqolo, Rwantsana, Tshatshu, Nkolonga, Sikhwanqeni, Nqiningana, Bolotwa, Mpotulo, Xonxa, Kundulu, Gqebenya, Matyantya, Macibini, Mckaysnek, Dubeni, Mtsheko, or from Cacadu, Mount Arthur, Makapusi, Jojweni, Vaalbank, Zingquthu, Swartwater, Qoqodala, Tsembeyi, Buffeldorrens, Mgqukhwebe, Bankies, Mhlanga, Macubeni, Guba, Maqubela, Greyspan, Cumakala, Ngqanda to Lady Frere and return either way.

1) AOECCHLB1491	52) Kanye Pietform Ncapayi 561226519708	343) P O BOX 4, EN	GCOBO, ENGCOBO, 5050 United
0		Engcobo Taxi A	ssociation
<ol><li>not available</li></ol>	New OL	5) 1 x 15 (Seating)	)
6)		Gazette Number:	QTN3 (30 Aug 2018)

7.1.) Proposed List of Routes

7.1.1.) Minibus taxi-type service

- 7.1.1.1. Engcobo (Origin), Kokstad (Destination) ecbrcchd238(31005D21009Z10047010)Passengers and their personal effects from Ngcobo join R61 to Umthatha join N2 to Tsolo, Qumbu, Mt'Frere, Mt' Ayliff, Kokstad, Mgababa and return
- 7.1.1.2. Engcobo (Origin), Paarl (Destination) ecbrcchd239(31005D4100GH10047011)From Ngcobo taxi rank join R61 to Tsomo, Cofimvaba, Queenstown, Tarkatad, Cradock, Graafreinet, Arbedeen, Beaufort West, Lynsburg, Toiseriver, Wocester, Paarl and return
- 7.1.1.3. Engcobo (Origin), Durban Taxi Rank (Destination) ecbrcchd2440(31005D20018410200557)From Engcobo Taxi Rang towards Mqanduli via Idutywa, Port St Johns, Lusikisiki, Flagstaff, Bizana, Port Edward or via Bulwa, Underberg, Bethlehem, Villiers, Standerton or towards Umtata via Tsolo Qumbu, Mount Frere, Mount Ayliff, Kokstad, Umzimkulu, Ixopo, Pietermaritzburg or via Portshepston to Durban and return either way.
- 7.1.1.4. Engcobo (Origin), Welkom (Via Point 1), Rustenburg (Via Point 2), Klerksdorp (Destination) ecbrcchd244(31005D61009S10047016)From Ngcobo taxi rank join R30 to Welkom, Rusternburg, Klerksdorp and return on the same route
- 7.1.1.5. Engcobo (Origin), Pretoria (Destination) ecbrcchd242(31005D1100HM10047014)From Ngcobo taxi rank join N1 to Bloemfontein, Germiston, Johannesburg, Pretoria and return.
- 7.1.1.6. Engcobo (Origin), Pietermaritzburg (PMB/Msunduzi) (Destination) ecbrcchd243(31005D22068T10047015)From Ngcobo taxi rank join R61 to Umthatha join N2 to Umzimkhulu join R56 to Matatiele, Mt'Fletcher, Ixhopo, Richmond, Pietermaritzburg and return
- 7.1.1.7. Engcobo (Origin), Cape Town CBD (City of Cape Town) (Destination) ecbrcchd240(31005D4209SS10047012)From Ngcobo taxi rank join R61 to Umthatha via Mqanduli, join N2 to Idutywa, Butterworth, East London, King Williams'town, Grahamstown, Port Elizabeth, Cape Town and return.
- 7.1.1.8. Engcobo (Origin), Bizana (Destination) ecbrcchd241(31005D31001F10047013)From Ngcobo taxi rank join R61 to Umthatha Lebode, Ngqeleni, Port St Johns, Flagstaff, Bizana and return
- 7.1.1.9. Engcobo (Origin), Cape Town Taxi Rank(Cape Town) (Destination) ecbrcchd2441(31005D4000WB10200558)From Engcobo Taxi Rank via Tsomo, Cofimvaba, Queenstown, take R61 via Tarkastad, Cradock join Graaff-Reinet, Aberdeen, Bloemfontein, Leeu-Gamka, Laingsburg, Toiseriver, Worcester, Paarl take N6 via Cathcart, Stutterheim, King William's Town, East London, Port Alfred, Alexandria, or join R67 via Whittlesea, Fort Beaufort, Grahamstown, join N2 via Port Elizabeth, Humansdorp, Plettenberg bay, Knysna, Wilderness, George, Mosselbay, Riversdale, Heideberg, Swellendam via Montagu or join R72 via Durbanville, Bellville, Milnerton, Kraaifontein, Kuilsriver, Stellenbosch join N2 via Caledon, Campsbay, Grabouw, Somerset west, Strand or join R397 via Molteno, Burgersdorp, Bethuli, Steynsberg, Middleburg or join N9 via Willowmore, Uniondale join N12 via Oudtshoorn, join R62 via Ladysmith, via Ceres, Wellington, Boland area, Khayelitsha, Nyanga, Phillipi, Langa to Cape Town and return either way.

## 7.1.1.1 Engcobo (Origin), JOHANNESBURG PARK CITY MAIN TAXI RANK (Destination) ecbrcchd2442(31005D1001S010200559)From Engcobo via Elliot, Barkly East, Lady Grey, Sterkspruit, Zastron, Wepener, Hobhouse, Tweespruit, Verkeerdevlei, join N1 via Lady Brand, Clocolan, Wellington, Senekal, Heilbron, Sasolburg, Vereeniging, Natalspruit, Germiston, Voslorus, Daveyton, Witbank or via Indwe, Dordrecht, Jamestown, Aliwal North, Rouxville, Smithfield, Redersburg, Bloemfontein, join N1 via Wynburg, Ventersburg, Kroonstad, Pretoria, Polokwane, or via Brandfort, Theunissen, Welkom, Virginia, Orkney, Klerksdorp, Ventersdorp, Rustenburg, Northern, Thabazimbi, Liphalele, or via Parys, Fochville Carletonville to Johannesburg and return either way

1) AOECCHLB1491 3	8 2) SUENTJIE NGQAKOTYE 830320578	20 <b>89</b> P.O. BOX 4, ENG Engcobo Taxi As	· · ·
<ol><li>not available</li></ol>	New OL	<ol><li>5) 1 x 15 (Seating)</li></ol>	
6)		Gazette Number:	QTN3 (30 Aug 2018)
7.1.) Proposed List 7.1.1.) Minibus taxi			
7.1.1.1. Engcobo (Origin), Kokstad (Destination) - ecbrcchd238(31005D21009Z10047010)Passengers and their personal effects from Ngcobo join R61 to Umthatha join N2 to Tsolo, Qumbu, Mt'Frere, Mt' Ayliff, Kokstad, Mgababa and return			
7.1.1.2. Engcobo (Origin), Paarl (Destination) - ecbrcchd239(31005D4100GH10047011)From Ngcobo taxi rank join R61 to Tsomo, Cofimvaba, Queenstown, Tarkatad, Cradock, Graafreinet, Arbedeen, Beaufort West, Lynsburg, Toiseriver, Wocester, Paarl and return			

- 7.1.1.3. Engcobo (Origin), Pretoria (Destination) ecbrcchd242(31005D1100HM10047014)From Ngcobo taxi rank join N1 to Bloemfontein, Germiston, Johannesburg, Pretoria and return.
- 7.1.1.4. Engcobo (Origin), Pietermaritzburg (PMB/Msunduzi) (Destination) ecbrcchd243(31005D22068T10047015)From Ngcobo taxi rank join R61 to Umthatha join N2 to Umzimkhulu join R56 to Matatiele, Mt'Fletcher, Ixhopo, Richmond, Pietermaritzburg and return
- 7.1.1.5. Engcobo (Origin), Cape Town CBD (City of Cape Town) (Destination) ecbrcchd240(31005D4209SS10047012)From Ngcobo taxi rank join R61 to Umthatha via Mqanduli, join N2 to Idutywa, Butterworth, East London, King Williams'town, Grahamstown, Port Elizabeth, Cape Town and return.
- 7.1.1.6. Engcobo (Origin), Bizana (Destination) ecbrcchd241(31005D31001F10047013)From Ngcobo taxi rank join R61 to Umthatha Lebode, Ngqeleni, Port St Johns, Flagstaff, Bizana and return
- 7.1.1.7. Engcobo (Origin), Welkom (Via Point 1), Rustenburg (Via Point 2), Klerksdorp (Destination) ecbrcchd244(31005D61009S10047016)From Ngcobo taxi rank join R30 to Welkom, Rusternburg, Klerksdorp and return on the same route
- 7.1.1.8. Engcobo (Origin), Cape Town Taxi Rank(Cape Town) (Destination) ecbrcchd2441(31005D4000WB10200558)From Engcobo Taxi Rank via Tsomo, Cofimvaba, Queenstown, take R61 via Tarkastad, Cradock join Graaff-Reinet, Aberdeen, Bloemfontein, Leeu-Gamka, Laingsburg, Toiseriver, Worcester, Paarl take N6 via Cathcart, Stutterheim, King William's Town, East London, Port Alfred, Alexandria, or join R67 via Whittlesea, Fort Beaufort, Grahamstown, join N2 via Port Elizabeth, Humansdorp, Plettenberg bay, Knysna, Wilderness, George, Mosselbay, Riversdale, Heideberg, Swellendam via Montagu or join R72 via Durbanville, Bellville, Milnerton, Kraaifontein, Kuilsriver, Stellenbosch join N2 via Caledon, Campsbay, Grabouw, Somerset west, Strand or join R397 via Molteno, Burgersdorp, Bethuli, Steynsberg, Middleburg or join N9 via Willowmore, Uniondale join N12 via Oudtshoorn, join R62 via Ladysmith, via Ceres, Wellington, Boland area, Khayelitsha, Nyanga, Phillipi, Langa to Cape Town and return either way.
- 7.1.1.9. Engcobo (Origin), JOHANNESBURG PARK CITY MAIN TAXI RANK (Destination) ecbrcchd2442(31005D1001S010200559)From Engcobo via Elliot, Barkly East, Lady Grey, Sterkspruit, Zastron, Wepener, Hobhouse, Tweespruit, Verkeerdevlei, join N1 via Lady Brand, Clocolan, Wellington, Senekal, Heilbron, Sasolburg, Vereeniging, Natalspruit, Germiston, Voslorus, Daveyton, Witbank or via Indwe, Dordrecht, Jamestown, Aliwal North, Rouxville, Smithfield, Redersburg, Bloemfontein, join N1 via Wynburg, Ventersburg, Kroonstad, Pretoria, Polokwane, or via Brandfort, Theunissen, Welkom, Virginia, Orkney, Klerksdorp, Ventersdorp, Rustenburg, Northern, Thabazimbi, Liphalele, or via Parys, Fochville Carletonville to Johannesburg and return either way
- 7.1.1.1 Engcobo (Origin), Durban Taxi Rank (Destination) ecbrcchd2440(31005D20018410200557)From Engcobo Taxi Rang towards Mqanduli via Idutywa, Port St Johns, Lusikisiki, Flagstaff, Bizana, Port Edward or via Bulwa, Underberg, Bethlehem, Villiers, Standerton or towards Umtata via Tsolo Qumbu, Mount Frere, Mount Ayliff, Kokstad, Umzimkulu, Ixopo, Pietermaritzburg or via Portshepston to Durban and return either way.

1) AOECCHLB14920 2) M. KEDAMA 6509165678081	<ol> <li>2 SKHAWINISTREET, NEW REST, WELLINGTON,</li></ol>	
9	7655 Lady Frere Taxi Association	
<ul><li>4) not available New OL</li><li>6)</li></ul>	5) 1 x 15 (Seating) Gazette Number: QTN3 (30 Aug 2018)	

7.1.) Proposed List of Routes

7.1.1.) Minibus taxi-type service

7.1.1.1. Lady Frere (Origin), Musina Rural (Destination) - ecbrcchd0650(3100BC5100EP10199027)From Lady Frere Taxi Rank join R396 via Queenstown, join N6 via Jamestown, Aliwal North, Rouxville, Smithfield, Reddersburg, Bloemfontein, or join

N8 via Kimberley, join N1 via Ventersburg, Kroonstad, or join R26 via Zastron, Wepener, join R702 vis Dewetsdorp, or join R26 via Hobhouse, Tweespruit, join R707 via Senekal, Petrustein, Helbron, Vereeniging, Meyerton, Alberton, Germiston, Boksburg, Benoni, Brakpan, Springs, Kempton Park, Tembisa, Sandton, Randburg, Krugersdorp, Randfontein, Johannesburg, Soweto, Westonaria, Carletonville, Rustenburg, or join R30 via Virginia, Welkom, Odendaalrus, Bothaville, Orkney, Stilfontein, Kleksdorp, Potchestroom, Sasolburg, Sebokeng, Vandebilpark, Lichtenburg, Swartruggens, Pretoria, or join R26 via Hobhouse, Lady Brand, Ficksburg, Fourisburg, Bethlehem, Harrismith, Vrede, Standerton, Ermelo, join N17 via Bethal, Secunda, Middelburg, join N4 via Komatipoort, or join R39 via Dordrecht, Indwe, Cala, join R56 via Elliot, Ugie, Maclear, Mount Fletcher, Matatiele, Kokstad, or join R61 via Cofimvaba, Engcobo, or join R409 via Tsomo, join N2 via Butterworth, Idutywa, Umtata, Tsolo, Qumbu, Kokstad, join R56 via Umzimkulu, Harding, Port Shepstone, Richmond, Durban, Richards Bay, Howick, Escourt, Ladysmith, or via Marikana, Britz, Garankuwa, Mabopane, Themba, Warmbath, Madimolle, Polokwane, Mokopane to Musina and return either way

- 7.1.1.2. Lady Frere AA (Lady Frere) (Origin), Lady Frere Taxi Rank (Destination) ecbrcchd0652(3201IO30014K00199035)From Percy, Trust, Hala No. 1 Hala No. 2 or join Secondary Road towards Indwe or unmarked gravel road via Maqashu, Ezingqolweni, Lower Ndonga, Seplan, Lubisi, Askeaton, or from Ngcuka, Ngqoko, Bengu, Lanti, Mbinzana, Luqolo, Rwantsana, Tshatshu, Nkolonga, Sikhwanqeni, Nqiningana, Bolotwa, Mpotulo, Xonxa, Kundulu, Gqebenya, Matyantya, Macibini, Mckaysnek, Dubeni, Mtsheko, or from Cacadu, Mount Arthur, Makapusi, Jojweni, Vaalbank, Zingquthu, Swartwater, Qoqodala, Tsembeyi, Buffeldorrens, Mgqukhwebe, Bankies, Mhlanga, Macubeni, Guba, Maqubela, Greyspan, Cumakala, Ngqanda to Lady Frere and return either way.
- 7.1.1.3. Lady Frere (Origin), Durban Metro (Destination) ecbrcchd065(3100BC21004R10046043)From authorized Lady Frere Rank, along unmarked gravel road, along R61 via Cofimvaba to Umtata, along N2 via Port Shepstone to authorized Durban Rank and return.
- 7.1.1.4. Lady Frere (Origin), Johannesburg Other (Johannesburg South) (Destination) ecbrcchd063(3100BC12059J10046041)From authorized Lady Frere Rank, along R396 to Elliot, along R58 via Barkley East to Aliwal North, along N6, join N1 bypassing Bloemfontein via Kroonstad and Vanderbijlpark to authorized Johannesburg Rank and return.
- 7.1.1.5. Lady Frere (Origin), Johannesburg Other (Johannesburg South) (Destination) ecbrcchd064(3100BC12059J10046042)From authorized Lady Frere Rank, along R396 to Elliot, along R58 via Barkley East to Aliwal North, along N6 to Bloemfontein, along R30 via Theunissen and Orkney to Klerksdorp, along N12 via Potchefstroom to authorized Johannesburg Rank and return.
- 7.1.1.6. Lady Frere (Origin), Welkom (Destination) ecbrcchd062(3100BC7100MF10046040)From authorized Lady Frere Rank, along R396 to Elliot, along R58 via Barkley East to Aliwal North, along N6 to Bloemfontein, along R30 via Theunissen to authorized Welkom Rank and return.
- 7.1.1.7. Lady Frere (Origin), Cape Town CBD (City of Cape Town) (Destination) ecbrcchd061(3100BC4209SS10046039)From authorized Lady Frere Rank, along R396 to Queenstown, along N6, along R61 via Cradock, join N9 to Aberdeen, along R61 to Beaufort West, along N1 via Laingsburg and Paarl to authorized Cape Town Rank and return.
- 7.1.1.8. Lady Frere (Origin), Mosselbay (Destination) ecbrcchd058(3100BC4100EE10046036)From authorized Lady Frere Rank, along R396 to Queenstown, along N6 via Stutterheim, join R346 to King Williams Town, along N2 via Port Elizabeth and George to authorized Mosselbay Rank and return.
- 7.1.1.9. Lady Frere (Origin), Paarl (Destination) ecbrcchd059(3100BC4100GH10046037)From authorized Lady Frere Rank, along R396 to Queenstown, along N6, along R61 via Cradock, join N9 to Aberdeen, along R61 to Beaufort West, along N1 via Laingsburg to authorized Paarl Rank and return.
- 7.1.1.1 Lady Frere (Origin), Cape Town CBD (City of Cape Town) (Destination) ecbrcchd060(3100BC4209SS10046038)From authorized Lady Frere Rank, along R396 to Queenstown, along N6 via Stutterheim, join R346 to King Williams Town, along N2 via Port Elizabeth, Mosselbay and Somerset West to authorized Cape Town Rank and return.
- 7.1.1.1 Lady Frere (Origin), George (Destination) ecbrcchd057(3100BC41006410046035)From authorized Lady Frere Rank, along R396 to Queenstown, along N6 via Stutterheim, join R346 to King Williams Town, along N2 via Grahamstown, Port Elizabeth and Knysna to authorized George Rank and return.
- 7.1.1.1 Lady Frere (Origin), Sterkspruit (Destination) ecbrcchd055(3100BC3100K110046033)From authorized Lady Frere Rank, along R396 to Elliot, along R58 via Barkly East, join R392 to authorized Sterkspruit Rank and return.
- 7.1.1.1 Lady Frere (Origin), Port Elizabeth (Destination) ecbrcchd056(3100BC3100NP10046034)From authorized Lady Frere Rank, along R396 to Queenstown, along N6 via Stutterheim, join R346 to King Williams Town, along N2 via Grahamstown to authorized Port Elizabeth Rank and return.
- 7.1.1.1 Lady Frere (Origin), Umtata (Destination) ecbrcchd054(3100BC3100LI10046032)From authorized Lady Frere Rank, along R396, join unmarked gravel road to R61 via Cofimvaba to authorized Umtata Rank and return.
- 7.1.1.1 Lady Frere (Origin), Cala (Destination) ecbrcchd053(3100BC31002G10046031)From authorized Lady Frere Rank,

along R396 to Cala Rank and return.

- 7.1.1.1 Lady Frere (Origin), Queenstown (Destination) ecbrcchd050(3100BC3100HT10046028)From authorized Lady Frere Rank, along R396 to authorized Queenstown Rank and return.
- 7.1.1.1 Lady Frere (Origin), King Williams Town (Destination) ecbrcchd051(3100BC31009P10046029)From authorized Lady Frere Rank, along R396 to Queenstown, along N6 to Stutterheim, along R346 to authorized King Williams Town Rank and return.
- 7.1.1.1 Lady Frere (Origin), East London (Destination) ecbrcchd052(3100BC31004U10046030)From authorized Lady Frere Rank, along R396 to Queenstown, along N6, join Northeast Expressway to authorized East London Rank and return.
- 7.1.1.1 Lady Frere (Origin), Cofimvaba (Destination) ecbrcchd049(3100BC31003910046027)From authorized Lady Frere Rank, along R396, join unmarked gravel road, join R61 to Cofimvaba Rank and return.
- 7.1.1.2 Lady Frere (Origin), Bolotwa (Destination) ecbrcchd047(3100BC3100NY10046025)From authorized Lady Frere Rank, along R396, join unmarked gravel road to Bolotwa and return.
- 7.1.1.2 Lady Frere (Origin), Indwe (Destination) ecbrcchd048(3100BC31008I00046026)From authorized Lady Frere Rank, along R396, join secondary road to Indwe Rank and return.
- 7.1.1.2 Lady Frere (Origin), Askeaton (Emalahleni Rural) (Destination) ecbrcchd046(3100BC320AGP00046024)From authorized Lady Frere Rank, along R396 to Mkapusi, Driver's Drift and Askeaton and return.
- 7.1.1.2 Lady Frere Taxi Rank (Origin), Cape Town Taxi Rank(Cape Town) (Destination) ecbrcchd0651(30014K4000WB10199034)From Lady Frere Taxi Rank join R396 via Queenstown, join R61 via Tarkastad, Cradock, join N9 via GraafF-Reinet, Aberdeen, or join N6 via Cartcath, Stuttereim, King William's Town, Bisho, East London, join R72 via Port Alfred, Alexandria, or join R61 via Beafort West, join N1 via Lainsburg, Worcester, Wellington, Paarl, Durbanville, Bellville, Milnerton, Kraaifontein, Kuilsriver, Stellenbosch, or join R67 via Whittlesea, Fort Beaufort, Grahamstown, join N2 via Port Elizabeth, Humansdorp, Plettenberg Bay, Knysna, Wilderness, George, Mosselbay, Riversdale, Heidelberg, Swellendam, join R60 via Montagu, or join R318 via Ashton, Villiersdorp, join N2 via Caledon, Cansbaai, Hermanus, Grabouw, Somerset West, Strand, or join R397 via Molteno, Burgersdorp, Bethulie, join R56 via Stynsburg, Mildelburg, Hanover, De Aar, Britstown, Upington, Springbok, Malmersbury, Houtbay, Simonstown, or join N9 via Arbedeen, Willowmore, Uniondale, join N12 via Oudshoorn, join R62 via Ladysmith or via Ceres, Wellington, Boland Areas, Khayelitsha, Nyanga, Phillipi, Langa to Cape Town and return either way.

1) AOECCHLB14927 4	2) NM MPAKA 5209270736087	, , ,	COFIMVABA, COFIMVABA, 5380 AXI ASSOCIATION
<ol> <li>4) not available</li> <li>6)</li> </ol>	New OL	5) 1 x 13 (Seating) Gazette Number:	QTN3 (30 Aug 2018)

7.1.) Proposed List of Routes

7.1.1.) Minibus taxi-type service

7.1.1.1. Cofimvaba Taxi Rank (Origin), JOHANNESBURG PARK CITY MAIN TAXI RANK (Destination) ecbrcud12210(3001E61001S010222036)From Cofimvaba Taxi Rank join R61 via Queenstown pick up and drop off then join N6 to Jamestown via Aliwal North, Rouxville, Smithfield, Redersburg, Bloemfontein, turn right to Hayer Road drop off in Bloemfontein Train Station, pick up, turn right and join Raymond Mhlaba Street, join N1 via Winburg, Ventersburg, Kroonstad, join Villiers Street to Johannesburg Park City Taxi Rank, drop off and load and return back the same route to Cofimvaba Taxi Rank or from Cofimvaba join R61 to Ngcobo turn left then proceed to Cala, Elliot, Indwe, join R58 to Barkly East via Lady Gray, turn right to R392 via Herschel, join R726 to Zastrol, Van Standers, Wepener, Hope House, Ladybrand, Clocoland, Fixburg, join R26 via Fouriesburg, Bethlehem, Twelling, Villiers, join N3 via Hidleburg,Germiston, Bosburg, Albarton to Johannesburg Park Station Taxi Rank, drop off and load and return back the same route to Cofimvaba Taxi Rank

- 7.1.1.2. Cofimvaba Taxi Rank (Origin), Cape Town Taxi Rank(Cape Town) (Destination) ecbrcud12211(3001E64000WB10222038)From Cofimvaba Taxi Rank join R61 via Queenstown pick up at BP Garage, join R67 via Sada, pick up and proceed to Seymour, Fort Beaufort, via Grahamstown, join N2 to Port Elizabeth, Humansdorp, Plettenberg Bay, Knysna, George, Moselbay, drop off and pick up via Hiddleburg, drop off via Swelendam drop off, join R60 to Robertson, drop off and pick up join N2 to Caledon, drop off, join R320 via Harimanus drop off via Hawston, join N2 to Board river via Grabouw, Somerset West, Firgrove to Cape Town allocated Taxi Rank drop off and load and return back pick up from all allocated Taxi Ranks to Cofimvaba Taxi Rank.
- 7.1.1.3. Cofimvaba Taxi Rank (Origin), Rustenburg Taxi Rank(Rustenburg) (Destination) ecbrcud12212(3001E66000YJ10222039)From Cofimvaba Taxi Rank join R61 via Queenstown pick up at Train Station, via Jamestown, Aliwal North pick at Engine Garage, Rouxville, Smithfield, pass Riederburg, turn left take N1 via Bloemfontein, turn left join R30 via Brandfort, pass Theunissen, join R73 via Virginia Taxi Rank via Thabong, join R34 via Odendaalsrus, drop off at Taxi Rank via Bothaville, Orkney, drop off at Engine Garage via Kleksdorp Mines drop off, via

**1072** No. 41911

Ventersdorp, via Derby turn left to R52 Rustenburg Mines, join M4 Marikana, via Brits, Bob Mines, Siza, Jabula, Ntabeni No. 6, No. 8, join R510 Northam drop off and return to Rustenburg Taxi Rank drop off and pick up from all drop offs and return back to Cofimvaba pick up from all Taxi Ranks.

- 7.1.1.4. Cofimvaba Taxi Rank (Origin), Welkom (Destination) ecbrcud12213(3001E67100MF10222040)From Cofimvaba Taxi Rank join R61 via Queenstown, pick up at Rail Way Station, join N6 via Jamestown pick up at Caltex Garage, via Aliwal North, pick at Engine Garage, via Rouxville, Smithfield, Reddersburg, Church Street, drop off Majakathatha Taxi Rank join Havery Road drop off at Rail Way Station, pick up join Raymond Mhlaba, join N1 turn left to R30 via Brandfort, drop off via Theunissen drop off at the Garage via Virginia Taxi Rank drop off, join R73 at Welkom Mines drop off, Thabong drop off, Kutlwanong drop off, Seplas drop off, Welkom Taxi Rank drop off and pick up and return back the same route to Cofimvaba pick up from all drop off points.
- 7.1.1.5. Cofimvaba Taxi Rank (Origin), CARLETONVILLE MAIN TAXI RANK (Destination) ecbrcud12214(3001E610000M10222042)From Cofimvaba Taxi Rank, join R61 via Queenstown join N6, via Jamestown, Rouxville, Smithfield, Reddersburg, Church Street via Bloemfontein, turn right to Raymond Mhlaba Street, proceed to N1 pass Verkeerdevier, via Winberg, drop off at Total Garage, proceed straight via Venterburg, via Kroonstad, join R721 via Vredefort, proceed to Parys, join R53 via Potchefstroom, join R500 via Vanderbijlpark, proceed and join R59 via Vereeniging, drop off, proceed to Sebokeng, drop off, join N12 via Lenasia, drop off and proceed to Westonaria, drop off and proceed to Fochville, drop off proceed to Carletonville Taxi Rank drop off join R500 Randfontein drop off, join N14 via Roodepoort, drop off and back to Carletonville Taxi Rank load and return to Cofimvaba (load to all pick up points and authorized taxi ranks)
- 7.1.1.6. Cofimvaba Taxi Rank (Origin), Middelburg MP (Destination) ecbrcud12215(3001E68100DN10235551)From Cofimvaba Taxi Rank join R61 via Queenstown pick at BP Garage via Jamestown, Aliwal North, Rouxville turn right R726 via Zastrom, Van Standerson, Wepener, Hobhouse, turn left to R709 via Thabanchu, join M8 Tweespruit, Lady Brand, clocoland, join R703 via Ficksburg, join R26 via Fouriesburg, Bethlehem, join M5 via Harrismith, turn left to Warden, join R34 via Vrede, join R546 via Standerton drop off at Temporary Rank, join R23 to Heidelberg, Nigel, join M17 via Springs, Delmas Taxi Rank drop off join M12 to Ogies Temporary Taxi Rank drop off join R545 to Kriel Taxi Rank drop off join R544 Emalahleni, Middelburg Taxi Rank drop off join N4 Secunda Taxi Rank drop off and pick up and return back to Cofimvaba and pick up from drop offs taxi Rank
- 7.1.1.7. Cofimvaba (Origin), Port Elizabeth (Destination) ecbrcud122(3100393100NP10047009)From Cofimvaba taxi rank join T61 and N6 to Cathcart, Seymour, Fort Beafort, Grahamstown join N2 to Port Elizabeth and return on the same route with passengers.
- 7.1.1.8. Cofimvaba (Origin), King Williams Town (Destination) ecbrcud121(31003931009P10047008)From Cofimvaba taxi rank join R61 and N6 to Cathcart, Stutterheim to King William's town and return
- 7.1.1.9. Cofimvaba (Origin), Butterworth (Destination) ecbrcud120(31003931002F10047007)From Cofimvaba taxi rank join R61 and T36 to Tsomo, NNdabakazi to Butterworth and return.
- 7.1.1.1 Cofimvaba (Origin), East London (Destination) ecbrcud119(31003931004U10047006)From Cofimvaba taxi rank join R61 and T36 to Tsomo, Ngqamakwe, Ndabakazi, join N2 to Kei River to East London and return.
- 7.1.1.1 Cofimvaba (Origin), Pretoria (Destination) ecbrcud118(3100391100HM10047005)From Cofimvaba taxi rank join R61 and N6 to Queenstown, Jamestown Aliwal North, Rouxville, Smithfield, Reedersburg, Bloemfontein, Welkom, Orkney, Klerksdorp, Rustenburg, join N1 to Johannesburg, Kroonstad, Parys, Vereeniging, Sasol, Pretoria and retun.
- 7.1.1.1 Cofimvaba (Origin), Durban Metro (Destination) ecbrcud117(31003921004R10047002)From Cofimvaba taxi rank join R61 to Ngcobo, Umthatha, join N2 via Tsolo to Qumbu, Mt Frere, Mt'Ayliff, Kokstad, Umzimkhulu join R56 to Durban.
- 7.1.1.1 Cofimvaba (Origin), Cape Town CBD (City of Cape Town) (Destination) ecbrcud116(3100394209SS10047001)Taxi passengers and their personal effects from Cofimvaba taxi rank join R61 and N6 to Queenstown, Tarkastad, Cradock, Graafreinet join N9 to Arbdeen, Beaufort West, Langeen, Lainsburg, Tourism, Deperence, Worcester, Paarl, Khayelitsha, Langa, Gugulethu, Nyanga, Capetown and return the same route

1) AOECCHLB1493	32) NICK, MIKE MBONDI 5804115944084	3) P.O. BOX541, E	ENGCOBO, ENGCOBO, 5050 United
3		Engcobo Taxi A	ssociation
<ol><li>not available</li></ol>	New OL	5) 1 x 15 (Seating)	
6)		Gazette Number:	QTN3 (30 Aug 2018)

7.1.) Proposed List of Routes

7.1.1.) Minibus taxi-type service

7.1.1.1. Engcobo (Origin), JOHANNESBURG PARK CITY MAIN TAXI RANK (Destination) ecbrcchd2442(31005D1001S010200559)From Engcobo via Elliot, Barkly East, Lady Grey, Sterkspruit, Zastron, Wepener, Hobhouse, Tweespruit, Verkeerdevlei, join N1 via Lady Brand, Clocolan, Wellington, Senekal, Heilbron, Sasolburg, Vereeniging, Natalspruit, Germiston, Voslorus, Daveyton, Witbank or via Indwe, Dordrecht, Jamestown, Aliwal

North, Rouxville, Smithfield, Redersburg, Bloemfontein, join N1 via Wynburg, Ventersburg, Kroonstad, Pretoria, Polokwane, or via Brandfort, Theunissen, Welkom, Virginia, Orkney, Klerksdorp, Ventersdorp, Rustenburg, Northern, Thabazimbi, Liphalele, or via Parys, Fochville Carletonville to Johannesburg and return either way

- 7.1.1.2. Engcobo (Origin), Durban Taxi Rank (Destination) ecbrcchd2440(31005D20018410200557)From Engcobo Taxi Rang towards Mqanduli via Idutywa, Port St Johns, Lusikisiki, Flagstaff, Bizana, Port Edward or via Bulwa, Underberg, Bethlehem, Villiers, Standerton or towards Umtata via Tsolo Qumbu, Mount Frere, Mount Ayliff, Kokstad, Umzimkulu, Ixopo, Pietermaritzburg or via Portshepston to Durban and return either way.
- 7.1.1.3. Engcobo (Origin), Cape Town Taxi Rank(Cape Town) (Destination) ecbrcchd2441(31005D4000WB10200558)From Engcobo Taxi Rank via Tsomo, Cofimvaba, Queenstown, take R61 via Tarkastad, Cradock join Graaff-Reinet, Aberdeen, Bloemfontein, Leeu-Gamka, Laingsburg, Toiseriver, Worcester, Paarl take N6 via Cathcart, Stutterheim, King William's Town, East London, Port Alfred, Alexandria, or join R67 via Whittlesea, Fort Beaufort, Grahamstown, join N2 via Port Elizabeth, Humansdorp, Plettenberg bay, Knysna, Wilderness, George, Mosselbay, Riversdale, Heideberg, Swellendam via Montagu or join R72 via Durbanville, Bellville, Milnerton, Kraaifontein, Kuilsriver, Stellenbosch join N2 via Caledon, Campsbay, Grabouw, Somerset west, Strand or join R397 via Molteno, Burgersdorp, Bethuli, Steynsberg, Middleburg or join N9 via Willowmore, Uniondale join N12 via Oudtshoorn, join R62 via Ladysmith, via Ceres, Wellington, Boland area, Khayelitsha, Nyanga, Phillipi, Langa to Cape Town and return either way.
- 7.1.1.4. Engcobo (Origin), Pretoria (Destination) ecbrcchd242(31005D1100HM10047014)From Ngcobo taxi rank join N1 to Bloemfontein, Germiston, Johannesburg, Pretoria and return.
- 7.1.1.5. Engcobo (Origin), Pietermaritzburg (PMB/Msunduzi) (Destination) ecbrcchd243(31005D22068T10047015)From Ngcobo taxi rank join R61 to Umthatha join N2 to Umzimkhulu join R56 to Matatiele, Mt'Fletcher, Ixhopo, Richmond, Pietermaritzburg and return
- 7.1.1.6. Engcobo (Origin), Welkom (Via Point 1), Rustenburg (Via Point 2), Klerksdorp (Destination) ecbrcchd244(31005D61009S10047016)From Ngcobo taxi rank join R30 to Welkom, Rusternburg, Klerksdorp and return on the same route
- 7.1.1.7. Engcobo (Origin), Kokstad (Destination) ecbrcchd238(31005D21009Z10047010)Passengers and their personal effects from Ngcobo join R61 to Umthatha join N2 to Tsolo, Qumbu, Mt'Frere, Mt' Ayliff, Kokstad, Mgababa and return
- 7.1.1.8. Engcobo (Origin), Paarl (Destination) ecbrcchd239(31005D4100GH10047011)From Ngcobo taxi rank join R61 to Tsomo, Cofimvaba, Queenstown, Tarkatad, Cradock, Graafreinet, Arbedeen, Beaufort West, Lynsburg, Toiseriver, Wocester, Paarl and return
- 7.1.1.9. Engcobo (Origin), Bizana (Destination) ecbrcchd241(31005D31001F10047013)From Ngcobo taxi rank join R61 to Umthatha Lebode, Ngqeleni, Port St Johns, Flagstaff, Bizana and return
- 7.1.1.1 Engcobo (Origin), Cape Town CBD (City of Cape Town) (Destination) ecbrcchd240(31005D4209SS10047012)From Ngcobo taxi rank join R61 to Umthatha via Mqanduli, join N2 to Idutywa, Butterworth, East London, King Williams'town, Grahamstown, Port Elizabeth, Cape Town and return.

1) AOECCHLB14933 2) MG Nomana 6208085995085		3) Box 808, Cala, 0	Cala, 5455 Xalanga Taxi Association
5 4) not available New OL 6)		5) 1 x 15 (Seating) Gazette Number:	QTN3 (30 Aug 2018)

7.1.) Proposed List of Routes

- 7.1.1.) Minibus taxi-type service
- 7.1.1.1. Cala Taxi Rank (Origin), MESSINA TAXI RANK (Destination) ecbrcchd0238(3001DW5001CQ10201441)From Cala Taxi Rank along R396 via Elliot, via Barkley East, Aliwal North, or via Indwe, Dordrecht, Jamestown, Rouxville, Smithfield, Redersburg, Bloemfontein, or join N8 via Kimberley, join N1 via Ventersburg, Kroonstad, or join R392 via Herschel, Sterkspruit, or join R26 via Zastron, Wepener, join R07 via Senekal, Petrustein, Helbrow, Vereeniging, Meyerton, Alberton, Germiston, Boksburg, Benoni, Brakpan, Springs, Kemptonpark, Tembisa, Sandton, Randburg, Krugersdorp, Randfontein, Johannesburg, Soweto, Westonaria, Carletonville, Rustenburg or join R30 via Virginia, Welkom, Odendaalsrus, Bothaville, Orkney, Stilfontein, Klerksdorp, Potchefstroom, Sasolburg, Sebokeng, Vanderbeilpark, Lichtenburg, Swartruggens, Pretoria or join R26 via Lady Brand, Ficksburg, Fouriesburg, Bethlehem, Harrismith, Vrede, Standerton, Ermelo, join N17 via Bethal, Secunda, Middleburg, join N4 via Komartipoort, or join R302 via Ugie, Maclear, Mount Fletcher, Matatiele, Kokstad, or join R61 via Cofimvaba, Engcobo, Umtata or join R409 via Tsomo, join N2 via Butterworth, Idutywa, Tsolo, Qumbu or join R56 towards Umzimkulu, Harding, Portshepston, Richmond, Durban, Richardsbay, Howick, Escourt, Ladysmith, or via Marikana, Brits, Garankuwa, Mabopane, Themba, Wambath, Modimolle, Polokwane to Musina and return either way.
- 7.1.1.2. Cala Taxi Rank (Origin), Cape Town Taxi Rank(Cape Town) (Destination) ecbkrcchd0239(3001DW4000WB10201444)From Cala Taxi Rank via Lady Frere join R396 via Queenstown, take R61

via Tarkastad, Cradock, join N9 via Graaff-Reinet, Aberdeen or join N6 via Cathcart, Stutterheim, King William's Town, East London, Port Alfred, Alexandria or take R67 via Whittlesea, Fortbeaufort, Grahamstown, join N2 via Port Elizabeth, Humansdorp, Plettenberg bay, Knysna, Wilderness, George, Mosselbay, Riversdale, Heideberg, Swellendam, Montagu or join R72 via Durbanville, Bellville, Milnerton, Kraaifontein, Kuilsriver, Stellenbosch or join R318 via Molteno, Burgersdorp, Bethuli, join R56 via Steynsburg, Middleburg, De Aar, Britstown, Upington, Springbok, Malmasberry, Houtbay, Simonstown, or join N9 via Aberdeen, Willmore, Uniondale, join N12 via Oudtshoorn, join R62 via Ladysmith or via Ceres, Wellington, Boland Areas, Khayelitsha, Nyanga, Phillipi, Langa to Cape Town and return either way.

- 7.1.1.3. Cala (Origin), Elliot (Destination) ecbrcchd226(31002G31005400046249)From Cala Rank, along R396 to Elliot Rank and return.
- 7.1.1.4. Cala (Origin), Cala (Destination) ecbrcchd227(31002G31002G00046250)From Cala Rank to Askeaton, Indwana, Seplana, Zuphaphasi, Manzimahle, Langanci, Mthingwevu, Taleni, Nbenge, Nyalasa, Sifondile, Mceula, Zikhonwane, Lafuta, Tsengiwe, Ncora, Mbewula, Manzimdaka, Mnxe, Mgwalana, Rabers and Endwana.
- 7.1.1.5. Cala (Origin), Cofimvaba (Destination) ecbrcchd228(31002G31003910046251)From Cala Rank, along R396, join unmarked gravel road, along R61 to Cofimvaba Rank and return.
- 7.1.1.6. Cala (Origin), Tsomo (Destination) ecbrcchd229(31002G3100L210046252)From Cala Rank, along unmarked road, join R61 to Tsomo and return.
- 7.1.1.7. Cala (Origin), Engcobo (Destination) ecbrcchd230(31002G31005D10046259)From Cala Rank, along R396, join unmarked road via Cala Pass to Engcobo and return.
- 7.1.1.8. Cala (Origin), Lady Frere (Destination) ecbrcchd231(31002G3100BC10046260)From Cala Rank, along R396 to Lady Frere Rank and return.
- 7.1.1.9. Cala (Origin), Indwe (Destination) ecbrcchd232(31002G31008I10046261)From Cala Rank, along R396, join secondary road to Indwe Rank and return.
- 7.1.1.1 Cala (Origin), Dordrecht (Destination) ecbrcchd233(31002G31004H10046262)From Cala Rank, along R396, join secondary road to Indwe, along R56 to Dordrecht Rank and return.
- 7.1.1.1 Cala (Origin), Cape Town CBD (City of Cape Town) (Destination) ecbrcchd234(31002G4209SS10046263)From Cala Rank, along R396 to Queenstown, along N6 via Stutterheim, join R346 to King Williams Town, along N2 via Port Elizabeth, Mosselbay and Somerset West to authorized Cape Town Rank and return.
- 7.1.1.1 Cala (Origin), Cape Town CBD (City of Cape Town) (Destination) ecbrcchd235(31002G4209SS10046264)From Cala Rank, along R396 to Queenstown, along N6, along R61 via Cradock, join N9 to Aberdeen, along R61 to Beaufort West, along N1 via Laingsburg and Paarl to authorized Cape Town Rank and return.
- 7.1.1.1 Cala (Origin), Johannesburg Other (Johannesburg South) (Destination) ecbrcchd236(31002G12059J10046265)From Cala Rank, along R396 to Elliot, along R58 via Barkley East to Aliwal North, along N6, join N1 bypassing Bloemfontein via Kroonstad and Vanderbijlpark to authorized Johannesburg Rank and return.
- 7.1.1.1 Cala (Origin), Johannesburg Other (Johannesburg South) (Destination) ecbrcchd237(31002G12059J10046266)From Cala Rank, along R396 to Elliot, along R58 via Barkley East to Aliwal North, along N6 to Bloemfontein, along R30 via Theunissen and Orkney to Klerksdorp, along N12 via Potchefstroom to authorized Johannesburg Rank and return.

1) AOECCHLB14941 2) Luxolo 6	Alton Fuba 6812195652088	3) P.O. Box 85, Whittlesea, Whittlesea, 5360 HEWU TAXI ASSOCIATION
4) not available New OL		5) 1 x 13 (Seating)
6)		Gazette Number: QTN3 (30 Aug 2018)

7.1.) Proposed List of Routes

7.1.1.) Minibus taxi-type service

7.1.1.1. Whittlesea (Hewu) (Origin), Rustenburg Taxi Rank(Rustenburg) (Destination) -

ecbrcchd0011(3001DS6000YJ10190050)From Whittlesea taxi rank to Rustenburg taking R67 towards Queenstown, via Queenstion along N6 towards Jamestown, via Jamestown, Alwal North, Rouxville, along R28 towards Wepenaar, via Wepenaar, Houbhouse, Ladybrandt, Ficksburg, Clocolan, Bethelehem, Waden, Frede, Standerton, Bethalie, Emerlo, Caroline, Nelspruit, Middleberg, Secunda, Witbank, Polokwana or along N6 via Smithfield, Reddersburg, Bloemfontein, join N1 towards Kroonstad via Brandford, Theunesson, Virginia, Welkom, Bothaville, Oddendaalsrust, Klerksdorp, Johannesburg, Pretoria, Orkney, Ventersdorp, Debby to Rustenburg and return either way on the same routes

7.1.1.2. Whittlesea (Hewu) (Origin), Cape Town Taxi Rank(Cape Town) (Destination) ecbrcchd0012(3001DS4000WB10190052)From Whittlesea to Cape Town along R67 via Queenstown, Sterkstroom,

Molteno, Burgesdorp, Venterstad, Colesburg, Middleburg Cape, or along R61 via Tarkastad, Cradock, Graaf-Reinet, Aberdeen, Willowmore, George, Oudtshoorn, Uniondale, Mosselbay, Riversdale, Stellenbosch, Strand or Beaufort West, Wocerster, Robertson, Paarl, Belville, Khayelitsha, Phillipi, Nyanga, Langa to Cape Town and return either way on the same routes

- 7.1.1.3. Whittlesea (Hewu) (Origin), Durban Taxi Rank (Destination) ecbrcchd0021(3001DS20018410201389)From Whittlesea Taxi Rank join R66 via Queenstown, join R392 via Dordrecht, Maclear, Tsolo, join R61 via Cofimvaba, Engcobo, Umtata, Tsomo, Ngqamakwe, Ndabakazi, join N2 via Butterworth, Idutywa, Tsolo, Qumbu, Mount Frere, Mount Ayliff, Kokstad, join R56 via Umzimkhulu, Harding, Port Shepstone, Umzinto, Ixopo, Amanzimtoti, Isipingo, Umlazi, via Richmnond, Pietermaritzburg to Durban and return either way on the same route.
- 7.1.1.4. Whittlesea (Hewu) (Origin), MESSINA TAXI RANK (Destination) ecbrcchd0022(3001DS5001CQ10201391)From Whittlesea Taxi Rank join R67 via Queenstown, join N6 via Jamestown, Aliwal North, Rouxville, Smithfield, Reddersburg, Bloemfontein, join N1 via Ventersburg, Kroonstad, or join R26 via Zastron, Wepener, join R702 via Dewetsdorp, or via Bramfort, Theunissen, join R30 via Virginia, Welkom, Odendaalsrus, Bothaville, Orkney, Stifontein, Klerksdorp, Ventersdorp, Rustenburg, or via Potchefstroom, Sasolburg, Sebokeng, Vanderbylpark, Lichtenburg, Swartruggens, or take R26 via Hobhouse, Ladybrand, Fickburg, Foriesburg, Bethlehem, Harrismith, Vrede, Standerton, Ermelo, take N17 via Batplas, Barberton, Bethal, Secunda, join R35 via Middelburg, Nelspruit, or join R26 via Hobhouse, Tweespruit, join R707 via Senekal, Petrustein, Helbron, Vereenging, Meyerton, Alberton, Germiston, Boksburg, Benni, Brakpan, Springs, Kempton Park, Tembias, Sandton, Randburg, Krugersdorp, Roodepoort, Randfontein, Johannesburg, Soweto, Westonaria, Carletonville, Rustenburg, Marikana, Britz, Garankuwa, Mabopane, Themba, Wambath, Modimolle, Polokwane, to Musina and return either way on the same route.
- 7.1.1.5. Whittlesea (Hewu) (Origin), Cape Town Taxi Rank(Cape Town) (Destination) ecbrcchd0023(3001DS4000WB10201392)From Whittlesea Taxi Rank via Queenstown join R61 via Tarkastad, Cradock, join N9 via Graaff-Reinet, Aberdeen, turn right and join R61 via Beaufort West, join N1 via Laingsburg, Worcester, Wellington, Paarl, Durbanville, Milnerton, Kraaifontein, Kuilsriver, Stellenbosch, or via Fort Beaufort, Grahamstown, join N2 via Port Elizabeth, Humansdorp, Plettenbergbay, Knysna, Wilderness, George, Mosselbay, Riversdale, Heidelberg, Swellendam, join R318 via Montagu, Robertson, Ashton, Villersdorp, Caledon, join N2 via Cansbaai, Hermanus, Grabouw, Somerset West, Strand, Ceres, Wellington, Boland Areas, Khayelitsha, Nyanga, Phillipi, Langa, or join R397 via Molteno, Burgersdorp, Bethuli, join N1 via Richmond, Middleburg, join N10 via Hannover, join N1 via Richmond, De Aar, Beaufort West to Cape Town and return either way on the same route.
- 7.1.1.6. Whittlesea/Sada (Origin), Whittlesea/Sada (Destination) ecbrcchd011(3100MO3100MO00045989)From authorized Whittlesea Rank, along R67 to Lambo, McBride, Mkula, Kamastone, Didimana, Gonshini, Sada, Dyamala, Engojimi, Enbekweni, Qxton, Yonda, Zweledinga, Hakney, Muswa, Echibini and Eardley and return.
- 7.1.1.7. Whittlesea/Sada (Origin), Queenstown (Destination) ecbrcchd012(3100MO3100HT00045990)From authorized Whittlesea Rank, along R67, join R61 to authorized Queenstown Rank and return.
- 7.1.1.8. Whittlesea/Sada (Origin), King Williams Town (Destination) ecbrcchd013(3100MO31009P10045991)From authorized Whittlesea Rank, along R67, join R345 to Cathcart, along N6 to Stutterheim, along R346 to authorized King Williams Town Rank and return.
- 7.1.1.9. Whittlesea/Sada (Origin), King Williams Town (Destination) ecbrcchd014(3100MO31009P10045992)From authorized Whittlesea Rank, along R67 to Fort Beaufort, along R63 via Alice to authorized King Williams Town Rank and return.
- 7.1.1.1 Whittlesea/Sada (Origin), Johannesburg Other (Johannesburg South) (Destination) ecbrcchd015(3100MO12059J10045993)From authorized Whittlesea Rank, along R67, join R61 to Queenstown, along N6 via Aliwal North and Smithfield, join the N1 and bypass Bloemfontein, along N1 via Kroonstad and the Kroonval Toll Gate to authorized Johannesburg Rank and return.
- 7.1.1.1 Whittlesea/Sada (Origin), Port Elizabeth (Destination) ecbrcchd016(3100MO3100NP10045994)From authorized Whittlesea Rank, along R67 via Fort Beaufort, join N2 via Grahamstown to authorized Port Elizabeth Rank and return.
- 7.1.1.1 Whittlesea/Sada (Origin), Mosselbay (Destination) ecbrcchd017(3100MO4100EE10045995)From authorized Whittlesea Rank, along R67 via Fort Beaufort, join N2 via Grahamstown, Port Elizabeth and George to authorized Mosselbay Rank and return.
- 7.1.1.1 Whittlesea/Sada (Origin), Cape Town CBD (City of Cape Town) (Destination) ecbrcchd018(3100MO4209SS10045996)From authorized Whittlesea Rank, along R67 via Fort Beaufort, join N2 via Grahamstown, Port Elizabeth, Mosselbay and Somerset West to authorized Cape Town Rank and return.
- 7.1.1.1 Whittlesea/Sada (Origin), Cape Town CBD (City of Cape Town) (Destination) ecbrcchd019(3100MO4209SS10045997)From authorized Whittlesea Rank, along R67, join R61, along R61 via Cradock, join N9 to Aberdeen, along R61 to Beaufort West, along N1 via Laingsburg and Paarl to authorized Cape Town Rank and return.

1) AOECCHLB14944 2) Sydney Malusi Sopaqa 7610106147084 3) P.O. BOX 24, LADY FRERE, LADY FRERE, 5410 Lady 6 Frere Taxi Association

0

6)

not available New OL

Frere Taxi Association 5) 1 x 15 (Seating) Gazette Number: QTN3 (30 Aug 2018)

7.1.) Proposed List of Routes

7.1.1.) Minibus taxi-type service

- 7.1.1.1. Lady Frere AA (Lady Frere) (Origin), Lady Frere Taxi Rank (Destination) ecbrcchd0652(3201IO30014K00199035)From Percy, Trust, Hala No. 1 Hala No. 2 or join Secondary Road towards Indwe or unmarked gravel road via Maqashu, Ezingqolweni, Lower Ndonga, Seplan, Lubisi, Askeaton, or from Ngcuka, Ngqoko, Bengu, Lanti, Mbinzana, Luqolo, Rwantsana, Tshatshu, Nkolonga, Sikhwanqeni, Nqiningana, Bolotwa, Mpotulo, Xonxa, Kundulu, Gqebenya, Matyantya, Macibini, Mckaysnek, Dubeni, Mtsheko, or from Cacadu, Mount Arthur, Makapusi, Jojweni, Vaalbank, Zingquthu, Swartwater, Qoqodala, Tsembeyi, Buffeldorrens, Mgqukhwebe, Bankies, Mhlanga, Macubeni, Guba, Maqubela, Greyspan, Cumakala, Ngqanda to Lady Frere and return either way.
- 7.1.1.2. Lady Frere (Origin), Musina Rural (Destination) ecbrcchd0650(3100BC5100EP10199027)From Lady Frere Taxi Rank join R396 via Queenstown, join N6 via Jamestown, Aliwal North, Rouxville, Smithfield, Reddersburg, Bloemfontein, or join N8 via Kimberley, join N1 via Ventersburg, Kroonstad, or join R26 via Zastron, Wepener, join R702 vis Dewetsdorp, or join R26 via Hobhouse, Tweespruit, join R707 via Senekal, Petrustein, Helbron, Vereeniging, Meyerton, Alberton, Germiston, Boksburg, Benoni, Brakpan, Springs, Kempton Park, Tembisa, Sandton, Randburg, Krugersdorp, Randfontein, Johannesburg, Soweto, Westonaria, Carletonville, Rustenburg, or join R30 via Virginia, Welkom, Odendaalrus, Bothaville, Orkney, Stilfontein, Kleksdorp, Potchestroom, Sasolburg, Sebokeng, Vandebilpark, Lichtenburg, Swartruggens, Pretoria, or join R26 via Hobhouse, Lady Brand, Ficksburg, Fourisburg, Bethlehem, Harrismith, Vrede, Standerton, Ermelo, join N17 via Bethal, Secunda, Middelburg, join N4 via Komatipoort, or join R392 via Dordrecht, Indwe, Cala, join R56 via Elliot, Ugie, Maclear, Mount Fletcher, Matatiele, Kokstad, or join R61 via Cofimvaba, Engcobo, or join R409 via Tsomo, join N2 via Butterworth, Idutywa, Umtata, Tsolo, Qumbu, Kokstad, join R56 via Umzimkulu, Harding, Port Shepstone, Richmond, Durban, Richards Bay, Howick, Escourt, Ladysmith, or via Marikana, Britz, Garankuwa, Mabopane, Themba, Warmbath, Madimolle, Polokwane, Mokopane to Musina and return either way
- 7.1.1.3. Lady Frere (Origin), Bolotwa (Destination) ecbrcchd047(3100BC3100NY10046025)From authorized Lady Frere Rank, along R396, join unmarked gravel road to Bolotwa and return.
- 7.1.1.4. Lady Frere (Origin), Indwe (Destination) ecbrcchd048(3100BC31008I00046026)From authorized Lady Frere Rank, along R396, join secondary road to Indwe Rank and return.
- 7.1.1.5. Lady Frere (Origin), Cofimvaba (Destination) ecbrcchd049(3100BC31003910046027)From authorized Lady Frere Rank, along R396, join unmarked gravel road, join R61 to Cofimvaba Rank and return.
- 7.1.1.6. Lady Frere (Origin), Queenstown (Destination) ecbrcchd050(3100BC3100HT10046028)From authorized Lady Frere Rank, along R396 to authorized Queenstown Rank and return.
- 7.1.1.7. Lady Frere (Origin), King Williams Town (Destination) ecbrcchd051(3100BC31009P10046029)From authorized Lady Frere Rank, along R396 to Queenstown, along N6 to Stutterheim, along R346 to authorized King Williams Town Rank and return.
- 7.1.1.8. Lady Frere (Origin), East London (Destination) ecbrcchd052(3100BC31004U10046030)From authorized Lady Frere Rank, along R396 to Queenstown, along N6, join Northeast Expressway to authorized East London Rank and return.
- 7.1.1.9. Lady Frere (Origin), Cala (Destination) ecbrcchd053(3100BC31002G10046031)From authorized Lady Frere Rank, along R396 to Cala Rank and return.
- 7.1.1.1 Lady Frere (Origin), Umtata (Destination) ecbrcchd054(3100BC3100LI10046032)From authorized Lady Frere Rank, along R396, join unmarked gravel road to R61 via Cofimvaba to authorized Umtata Rank and return.
- 7.1.1.1 Lady Frere (Origin), Sterkspruit (Destination) ecbrcchd055(3100BC3100K110046033)From authorized Lady Frere Rank, along R396 to Elliot, along R58 via Barkly East, join R392 to authorized Sterkspruit Rank and return.
- 7.1.1.1 Lady Frere (Origin), Port Elizabeth (Destination) ecbrcchd056(3100BC3100NP10046034)From authorized Lady Frere Rank, along R396 to Queenstown, along N6 via Stutterheim, join R346 to King Williams Town, along N2 via Grahamstown to authorized Port Elizabeth Rank and return.
- 7.1.1.1 Lady Frere (Origin), George (Destination) ecbrcchd057(3100BC41006410046035)From authorized Lady Frere Rank, along R396 to Queenstown, along N6 via Stutterheim, join R346 to King Williams Town, along N2 via Grahamstown, Port Elizabeth and Knysna to authorized George Rank and return.
- 7.1.1.1 Lady Frere (Origin), Mosselbay (Destination) ecbrcchd058(3100BC4100EE10046036)From authorized Lady Frere Rank, along R396 to Queenstown, along N6 via Stutterheim, join R346 to King Williams Town, along N2 via Port Elizabeth and George to authorized Mosselbay Rank and return.

- 7.1.1.1 Lady Frere (Origin), Paarl (Destination) ecbrcchd059(3100BC4100GH10046037)From authorized Lady Frere Rank, along R396 to Queenstown, along N6, along R61 via Cradock, join N9 to Aberdeen, along R61 to Beaufort West, along N1 via Laingsburg to authorized Paarl Rank and return.
- 7.1.1.1 Lady Frere (Origin), Cape Town CBD (City of Cape Town) (Destination) ecbrcchd060(3100BC4209SS10046038)From authorized Lady Frere Rank, along R396 to Queenstown, along N6 via Stutterheim, join R346 to King Williams Town, along N2 via Port Elizabeth, Mosselbay and Somerset West to authorized Cape Town Rank and return.
- 7.1.1.1 Lady Frere (Origin), Cape Town CBD (City of Cape Town) (Destination) ecbrcchd061(3100BC4209SS10046039)From authorized Lady Frere Rank, along R396 to Queenstown, along N6, along R61 via Cradock, join N9 to Aberdeen, along R61 to Beaufort West, along N1 via Laingsburg and Paarl to authorized Cape Town Rank and return.
- 7.1.1.1 Lady Frere (Origin), Welkom (Destination) ecbrcchd062(3100BC7100MF10046040)From authorized Lady Frere Rank, along R396 to Elliot, along R58 via Barkley East to Aliwal North, along N6 to Bloemfontein, along R30 via Theunissen to authorized Welkom Rank and return.
- 7.1.1.1 Lady Frere (Origin), Johannesburg Other (Johannesburg South) (Destination) ecbrcchd063(3100BC12059J10046041)From authorized Lady Frere Rank, along R396 to Elliot, along R58 via Barkley East to Aliwal North, along N6, join N1 bypassing Bloemfontein via Kroonstad and Vanderbijlpark to authorized Johannesburg Rank and return.
- 7.1.1.2 Lady Frere (Origin), Johannesburg Other (Johannesburg South) (Destination) ecbrcchd064(3100BC12059J10046042)From authorized Lady Frere Rank, along R396 to Elliot, along R58 via Barkley East to Aliwal North, along N6 to Bloemfontein, along R30 via Theunissen and Orkney to Klerksdorp, along N12 via Potchefstroom to authorized Johannesburg Rank and return.
- 7.1.1.2 Lady Frere (Origin), Durban Metro (Destination) ecbrcchd065(3100BC21004R10046043)From authorized Lady Frere Rank, along unmarked gravel road, along R61 via Cofimvaba to Umtata, along N2 via Port Shepstone to authorized Durban Rank and return.
- 7.1.1.2 Lady Frere (Origin), Askeaton (Emalahleni Rural) (Destination) ecbrcchd046(3100BC320AGP00046024)From authorized Lady Frere Rank, along R396 to Mkapusi, Driver's Drift and Askeaton and return.

7.1.1.2 Lady Frere Taxi Rank (Origin), Cape Town Taxi Rank(Cape Town) (Destination) ecbrcchd0651(30014K4000WB10199034)From Lady Frere Taxi Rank join R396 via Queenstown, join R61 via Tarkastad, Cradock, join N9 via GraafF-Reinet, Aberdeen, or join N6 via Cartcath, Stuttereim, King William's Town, Bisho, East London, join R72 via Port Alfred, Alexandria, or join R61 via Beafort West, join N1 via Lainsburg, Worcester, Wellington, Paarl, Durbanville, Bellville, Milnerton, Kraaifontein, Kuilsriver, Stellenbosch, or join R67 via Whittlesea, Fort Beaufort, Grahamstown, join N2 via Port Elizabeth, Humansdorp, Plettenberg Bay, Knysna, Wilderness, George, Mosselbay, Riversdale, Heidelberg, Swellendam, join R60 via Montagu, or join R318 via Ashton, Villiersdorp, join N2 via Caledon, Cansbaai, Hermanus, Grabouw, Somerset West, Strand, or join R397 via Molteno, Burgersdorp, Bethulie, join R56 via Stynsburg, Middelburg, Hanover, De Aar, Britstown, Upington, Springbok, Malmersbury, Houtbay, Simonstown, or join N9 via Arbedeen, Willowmore, Uniondale, join N12 via Oudshoorn, join R62 via Ladysmith or via Ceres, Wellington, Boland Areas, Khayelitsha, Nyanga, Phillipi, Langa to Cape Town and return either way.

4) not available

6)

5) 1 x 15 (Seating) Gazette Number: QTN3 (30 Aug 2018)

7.1.) Proposed List of Routes

7.1.1.) Minibus taxi-type service

- 7.1.1.1. Cofimvaba Taxi Rank (Origin), Middelburg MP (Destination) ecbrcud12215(3001E68100DN10235551)From Cofimvaba Taxi Rank join R61 via Queenstown pick at BP Garage via Jamestown, Aliwal North, Rouxville turn right R726 via Zastrom, Van Standerson, Wepener, Hobhouse, turn left to R709 via Thabanchu, join M8 Tweespruit, Lady Brand, clocoland, join R703 via Ficksburg, join R26 via Fouriesburg, Bethlehem, join M5 via Harrismith, turn left to Warden, join R34 via Vrede, join R546 via Standerton drop off at Temporary Rank, join R23 to Heidelberg, Nigel, join M17 via Springs, Delmas Taxi Rank drop off join M12 to Ogies Temporary Taxi Rank drop off join R545 to Kriel Taxi Rank drop off join R544 Emalahleni, Middelburg Taxi Rank drop off join N4 Secunda Taxi Rank drop off and pick up and return back to Cofimvaba and pick up from drop offs taxi Rank
- 7.1.1.2. Cofimvaba Taxi Rank (Origin), CARLETONVILLE MAIN TAXI RANK (Destination) ecbrcud12214(3001E610000M10222042)From Cofimvaba Taxi Rank, join R61 via Queenstown join N6, via Jamestown, Rouxville, Smithfield, Reddersburg, Church Street via Bloemfontein, turn right to Raymond Mhlaba Street, proceed to N1 pass Verkeerdevier, via Winberg, drop off at Total Garage, proceed straight via Venterburg, via Kroonstad, join R721 via Vredefort, proceed to Parys, join R53 via Potchefstroom, join R500 via Vanderbijlpark, proceed and join R59 via

<sup>1)</sup> AOECCHLB14944 2) NOMVULAZANA TEFINI 6406110944082) P.O. BOX 506, COFIMVABA, COFIMVABA, 5380 8 COFIMVABA TAXI ASSOCIATION New OL

Vereeniging, drop off, proceed to Sebokeng, drop off, join N12 via Lenasia, drop off and proceed to Westonaria, drop off and proceed to Fochville, drop off proceed to Carletonville Taxi Rank drop off join R500 Randfontein drop off, join N14 via Roodepoort, drop off and back to Carletonville Taxi Rank load and return to Cofimvaba (load to all pick up points and authorized taxi ranks)

- 7.1.1.3. Cofimvaba Taxi Rank (Origin), Welkom (Destination) ecbrcud12213(3001E67100MF10222040)From Cofimvaba Taxi Rank join R61 via Queenstown, pick up at Rail Way Station, join N6 via Jamestown pick up at Caltex Garage, via Aliwal North, pick at Engine Garage, via Rouxville, Smithfield, Reddersburg, Church Street, drop off Majakathatha Taxi Rank join Havery Road drop off at Rail Way Station, pick up join Raymond Mhlaba, join N1 turn left to R30 via Brandfort, drop off via Theunissen drop off at the Garage via Virginia Taxi Rank drop off, join R73 at Welkom Mines drop off, Thabong drop off, Kutlwanong drop off, Seplas drop off, Welkom Taxi Rank drop off and pick up and return back the same route to Cofimvaba pick up from all drop off points.
- 7.1.1.4. Cofimvaba Taxi Rank (Origin), Rustenburg Taxi Rank(Rustenburg) (Destination) ecbrcud12212(3001E66000YJ10222039)From Cofimvaba Taxi Rank join R61 via Queenstown pick up at Train Station, via Jamestown, Aliwal North pick at Engine Garage, Rouxville, Smithfield, pass Riederburg, turn left take N1 via Bloemfontein, turn left join R30 via Brandfort, pass Theunissen, join R73 via Virginia Taxi Rank via Thabong, join R34 via Odendaalsrus, drop off at Taxi Rank via Bothaville, Orkney, drop off at Engine Garage via Kleksdorp Mines drop off, via Ventersdorp, via Derby turn left to R52 Rustenburg Mines, join M4 Marikana, via Brits, Bob Mines, Siza, Jabula, Ntabeni No. 6, No. 8, join R510 Northam drop off and return to Rustenburg Taxi Rank drop off and pick up from all drop offs and return back to Cofimvaba pick up from all Taxi Ranks.
- 7.1.1.5. Cofimvaba Taxi Rank (Origin), Cape Town Taxi Rank(Cape Town) (Destination) ecbrcud12211(3001E64000WB10222038)From Cofimvaba Taxi Rank join R61 via Queenstown pick up at BP Garage, join R67 via Sada, pick up and proceed to Seymour, Fort Beaufort, via Grahamstown, join N2 to Port Elizabeth, Humansdorp, Plettenberg Bay, Knysna, George, Moselbay, drop off and pick up via Hiddleburg, drop off via Swelendam drop off, join R60 to Robertson, drop off and pick up join N2 to Caledon, drop off, join R320 via Harimanus drop off via Hawston, join N2 to Board river via Grabouw, Somerset West, Firgrove to Cape Town allocated Taxi Rank drop off and load and return back pick up from all allocated Taxi Ranks to Cofimvaba Taxi Rank.
- 7.1.1.6. Cofimvaba Taxi Rank (Origin), JOHANNESBURG PARK CITY MAIN TAXI RANK (Destination) ecbrcud12210(3001E61001S010222036)From Cofimvaba Taxi Rank join R61 via Queenstown pick up and drop off then join N6 to Jamestown via Aliwal North, Rouxville, Smithfield, Redersburg, Bloemfontein, turn right to Hayer Road drop off in Bloemfontein Train Station, pick up, turn right and join Raymond Mhlaba Street, join N1 via Winburg, Ventersburg, Kroonstad, join Villiers Street to Johannesburg Park City Taxi Rank, drop off and load and return back the same route to Cofimvaba Taxi Rank or from Cofimvaba join R61 to Ngcobo turn left then proceed to Cala, Elliot, Indwe, join R58 to Barkly East via Lady Gray, turn right to R392 via Herschel, join R726 to Zastrol, Van Standers, Wepener, Hope House, Ladybrand, Clocoland, Fixburg, join R26 via Fouriesburg, Bethlehem, Twelling, Villiers, join N3 via Hidleburg,Germiston, Bosburg, Albarton to Johannesburg Park Station Taxi Rank, drop off and load and return back the same route to Cofimvaba Taxi Rank
- 7.1.1.7. Cofimvaba (Origin), Port Elizabeth (Destination) ecbrcud122(3100393100NP10047009)From Cofimvaba taxi rank join T61 and N6 to Cathcart, Seymour, Fort Beafort, Grahamstown join N2 to Port Elizabeth and return on the same route with passengers.
- 7.1.1.8. Cofimvaba (Origin), King Williams Town (Destination) ecbrcud121(31003931009P10047008)From Cofimvaba taxi rank join R61 and N6 to Cathcart, Stutterheim to King William's town and return
- 7.1.1.9. Cofimvaba (Origin), Butterworth (Destination) ecbrcud120(31003931002F10047007)From Cofimvaba taxi rank join R61 and T36 to Tsomo, NNdabakazi to Butterworth and return.
- 7.1.1.1 Cofimvaba (Origin), East London (Destination) ecbrcud119(31003931004U10047006)From Cofimvaba taxi rank join R61 and T36 to Tsomo, Ngqamakwe, Ndabakazi, join N2 to Kei River to East London and return.
- 7.1.1.1 Cofimvaba (Origin), Pretoria (Destination) ecbrcud118(3100391100HM10047005)From Cofimvaba taxi rank join R61 and N6 to Queenstown, Jamestown Aliwal North, Rouxville, Smithfield, Reedersburg, Bloemfontein, Welkom, Orkney, Klerksdorp, Rustenburg, join N1 to Johannesburg, Kroonstad, Parys, Vereeniging, Sasol, Pretoria and retun.
- 7.1.1.1 Cofimvaba (Origin), Durban Metro (Destination) ecbrcud117(31003921004R10047002)From Cofimvaba taxi rank join R61 to Ngcobo, Umthatha, join N2 via Tsolo to Qumbu, Mt Frere, Mt'Ayliff, Kokstad, Umzimkhulu join R56 to Durban.
- 7.1.1.1 Cofimvaba (Origin), Cape Town CBD (City of Cape Town) (Destination) ecbrcud116(3100394209SS10047001)Taxi passengers and their personal effects from Cofimvaba taxi rank join R61 and N6 to Queenstown, Tarkastad, Cradock, Graafreinet join N9 to Arbdeen, Beaufort West, Langeen, Lainsburg, Tourism, Deperence, Worcester, Paarl, Khayelitsha, Langa, Gugulethu, Nyanga, Capetown and return the same route

1) AOECCHLB14945 2) K Tshukuse 4602285498084 0  P.O.Box 244, Ilinge, Queenstown, 5320 MACHIBINI-ILINGE TAXI ORGANISATION

5) 1 x 15 (Seating)

Gazette Number: QTN3 (30 Aug 2018)

4) not available New OL

6)

7.1.) Proposed List of Routes

- 7.1.1.) Minibus taxi-type service
- 7.1.1.1. Machibini (Origin), Messina (Destination) ecbrochd0722(3001DR5100DI10209172)From Machibini taking DR08571 and join N6/R61 via Queenstown, Jamestown, Aliwal North, Rouxville, Smithfield, Reddersberg, via Mangaung, Bloemfontein, join N1 via Kroonstad, Viljoenskroon, Vanderbijlpark, Vereeniging, Sharpville, Sebokeng, Evaton, Helderberg, Nigel, Devos, Alberton, Carletonville, Germiston, Springs, Benoni, Delmas, Johannesburg, join M1 via Soweto, Roodeport, Randfontein, Randburg, Krufersdorp, Britz, Mahikeng, Marikana, Rustenburg, Notham, or join R41 via Lady Frere, Cala join R56 via Elliot, turn left near Spar and join R58 via Barkley East, Lady Grey, Aliwal North, or join R41 and turn right and join R56 towards Dordrecht, Indwe, Elliot, or from R58 turn rigth towards Herschel, via Sterkspruit, Zastron, or join R30 cia Ventersdorp, Coligny, Koster, Lichtenburg, Bakerville, Mafikeng, Notham, Gambly, Marikana, via Rustenburg, Makgolwaneng, Thabazimbi, Modintle, or join R21 via Kempton Park, Tembisa, Pretoria, Ga-Rankuwa, Mabopane, Soshanguve, Marokolng, Temba, Bela-Bela, Morgophong, Mokopane, Seshego, Tzaneen, Duivelskloof, Soekmekaar, or via Brandfort, Theunissen, Virginia, Welkom, Oendalsrus, Alanridge, Vredfort, Parys, Vierfontein, Orkney, Klerksdorp, Stilfontein, Potchefstroom, Delmas, Ogies, Westonoria, Orange Farm, Johannesburg, join N1 via Polokwana, Makhado, Thohoyandou or join Road towards Thaba Nchu, via Botshabelo, or join join R26 via Zastron, Wepenaar, join R701 via Hobhouse, Ladybrandt, Chlokolan, Ficksburg, Fourisburg, Clarens, Kestel, Bethelehem, Waden, Reitz, Cornelia, Villiers, Standerton, Morgenza, Emerlo, Bethal, Hendriena, Stoffberg, Globlersdal, Malherble's Halt, Roedlan, Zebediela, Tzaneen, Duivelskloof, Soekmekaar, Makhado, Thohoyandou to Messina, drop off and pick up and return either way on the same route.
- 7.1.1.2. Machibini (Origin), Cape Town Taxi Rank(Cape Town) (Destination) ecbrochd0723(3001DR4000WB10209173)From Machibini taking DR08571 join N6/R61 via Queenstown, via King William's Town, Peddie, Grahamstown, Port Elizabeth, Jeffrey's Bay, Humansdorp, Storms River, Plettenberg Bay, Knysna, Wilderness, George, Mossel Bay, Riversdale, Herdelberg, Swellendam, via Montagu, Robertson, Ashton, Villiersdorp, Gransbaai, Macassar, via Khayelitsha, Phillipi, (Joe Gqabi Rank), via Nyanga Rank, drop off, Gugulethu, Langa Rank drop off or from R61 join R67 towards Whittlesea via Fort Beaufort, Adelaide, Bedford, Cookhouse, Somerset East, join N9 via Abardeen, Graaff-Reinet, Beaufort West, Laingsburg, Worcester, Paarl, Belville, Kuilsrivier, Mfuleni, Delft, Khayelitsha, Phillipi, Nyanga, Gufulethu, Langa or join R61 via Queenstown, Tarkastad, Cradock, join N1 via Graaff-Reinet or join N6 towards Jamestown, turn left and join R397 via Sterkstroom, Molteno, Burgersdorp, Bethulie, join R56 via Steynsburg, Middleburg, join N10 via Hanover, De Aar, Britstown, Priska, Upington, join N14 via Springbok, join N7 via Malmesbury, Danoon, Tygerburg, Milnerton, Houtbay, Simonstown to Cape Town Taxi Rank, drop off and pick up and return either way on the same route.
- 7.1.1.3. Machibini (Origin), Durban Taxi Rank (Destination) ecbrochd0724(3001DR20018410209174)From Machibini taking DR08571 join R61 via Cofimvaba, Ngcobo or via Tsomo, Ngqamakhwe, via Butterworth, Idutywa, Mthatha, Tsolo, Qumbu, Mount Frere, Mount Ayliff, Kokstad, Harding, Portshepstone, Scotburough, Umgababa, Manzimtoti, Cleremont, Umlazi or join R61 Mthatha, via Port St Johns, Lusikisiki, Flagstaff, Bizana, Margate, Port Shepstone or join R54 from Kokstad via Mzimkhulu, Ixopo, Richmond, Pietermaritzburg, join N3 via Pinetown or join R41 via Lady Frere, Cala join R56 via Elliot, Ugie, Maclear, Mount Fletcher, Matatiele, Kokstad, Harding, Port Shepstone, Scotburough, Umgababa, Manzimtoti, Cleremont, Umlazi to Durban Taxi Rank, drop off and pick up and return either way on the same route.
- 7.1.1.4. Machibini (Origin), Queenstown (Destination) ecbrcochd0725(3001DR3100HT00209175)From Machibini, Mamfeneni, Mampondweni, Kopisi, Strongyard, Fransbury, Mtebele, Tyutyutyu taking DR08571, via Ilinge, join R61 to Queenstown drop off and pick up and return on the same route.
- 7.1.1.5. Machibini (Origin), Lady Frere (Destination) ecbrochd0726(3001DR3100BC10209176)From Machibini, Mamfeneni, Mampondweni, Kopisi, Strongyard, Fransbury, Mtebele, Tyutyutyu, taking DR08571 join R41 to Lady Frere, drop off and pick up and return on the same route.

1) AOECCHLB14954 2) XOLA BRILLIANT MBENGO		3) P.O.BOX 277, DORDRECHT, EASTERN CAPE, 5320	
0	8303095401089	Vaalbank Taxi Association	
<ol><li>not available</li></ol>	New OL	5) 1 x 15 (Seating)	
6)		Gazette Number: QTN3 (30 Aug 2018)	

7.1.) Proposed List of Routes

7.1.1.) Minibus taxi-type service

7.1.1.1. Lady Frere Taxi Rank (Origin), Cape Town Taxi Rank(Cape Town) (Destination) ecbrcchd2120(30014K4000WB10200424)From Vaalbank Taxi Rank via Lady Frere join R396 via Queenstown, take R61 via Tarkastad, Cradock, join N9 via Graaff-Reinet, Aberdeen, or join N6 via Cathcart, Stutterheim, King William's Town, East London, Port Alfred, Alexandria, or join R67 via Whittlesea, Fort Beaufort, Grahamstown, join N2 via Port Elizabeth, Humansdorp, Plettenberg Bay, Knysna, Wilderness, George, Mosselbay, Riversdale, Heideberg, Swellendam, via Montagu, or join R72 via Durbanville, Bellville, Milnerton, Kraaifontein, Kuilsriver, Stellenbosch, or join R318 via Ashton, Villersdorp, join N2 via Caledon, Cansbaai, Grabouw, Somerset West, Strand or join R397 via Molteno, Burgersdorp, Bethuli, join R56 via Steynsburg, Middleburg, De Aar, Britstown, Upington, Springbok, Malmasberry, Houtbay, Simonstown or join N9 via Arbedeen, Willmore, Uniondale, join N12 via Oudtshoorn, join R62 via Ladysmith, or via Ceres, Wellington, Boland Areas, Khayelitsha, Nyanga, Phillipi, Langa to Cape Town and return either way.

- 7.1.1.2. Lady Frere Taxi Rank (Origin), MESSINA TAXI RANK (Destination) ecbrcchd2121(30014K5001CQ10200436)From Vaalbank Taxi Rank via Lady Frere join R396 via Queenstown via Jamestown, Aliwal North, Rouxville, Smithfield, Redderburg, Bloemfontein, or join N8 via Kimberley, join N1 via Ventersburg, Kroonstad, or join R26 via Zastron, Wepener, join R702 via Dewetsdorp or join R26 via Hobhouse, Tweespruit, join R707 via Senekal, Petrustein, Helbrow, Vereeniging, Meyerton, Alberton, Germiston, Boksburg, Benoni, Brakpan, Springs, Kemptonpark, Tembisa, Sandton, Randburg, Krugersdorp, Randfontein, Johannesburg, Soweto, Westonaria, Carletonville, Rustenburg, or join R30 via Virginia, Welkom, Odendaalsrus, Bothaville, Orkney, Stilfontein, Klerksdorp, Potchefstroom, Sasolburg, Sebokeng, Vanderbeilpark, Lichtenburg, Swartruggens, Pretoria, or join R26 via Hobhouse, Lady Brand, Ficksburg, Fouriesburg, Bethlehem, Harrismith, Vrede, Standerton, Ermelo, join N17 via Bethal, Secunda, Middleburg, join N4 via Komatipoort, or join R392 via Dordrecht, Indwe, Cala, join R56 via Elliot, Ugie, Maclear, Mount Fletcher, Matatiele, Kokstad, or join R61 via Cofimvaba, Engcobo, or join R409 via Tsomo, join N2 via Butterworth, Idutywa, Umtata, Tsolo, Qumbu, or join R56 towards Umzimkulu, Harding, Portshepston, Richmond, Durban, Richardsbay, Howick, Escourt, Ladysmith, or via Marikana, Britz, Garankuwa, Mabopane, Themba, Wambath, Modimolle, Polokwane to Musina and return either way.
- 7.1.1.3. Queenstown (Origin), Vaalbank (Queenstown) (Destination) ecbrcchd212(3100HT320AGR00047758)From authorized Queenstown Rank, along N6 to Vaalbank and return (May operate in reverse direction).
- 7.1.1.4. Queenstown (Origin), Ezibeleni AA (Queenstown) (Destination) ecbrcchd211(3100HT32041500046233)From authorized Queenstown rank, along N6 to Lessyton and Ezibeleni and return.
- 7.1.1.5. Queenstown (Origin), Molteno (Destination) ecbrcchd213(3100HT3100E510046235)From authorized Queenstown Rank, along N6, join R56 to Molteno and return.
- 7.1.1.6. Queenstown (Origin), Johannesburg Other (Johannesburg South) (Destination) ecbrcchd214(3100HT12059J10046236)From authorized Queenstown Rank, along N6 via Aliwal North to Rouxville, along R26 via Wepener, Bethlehem, Frankfort, Vanderbijlpark and Vereeniging to authorized Johannesburg Rank and return.
- 7.1.1.7. Queenstown (Origin), Port Elizabeth (Destination) ecbrcchd124(3100HT3100NP10046135)From authorized Queenstown Rank, along N6 to R61, along R61 to R67, along R67 via Whittlesea, join N2 via Grahamstown to authorized Port Elizabeth Rank and return.
- 7.1.1.8. Queenstown (Origin), George (Destination) ecbrcchd125(3100HT41006410046136)From authorized Queenstown Rank, along N6 to R61, along R61 to R67, along R67 via Whittlesea, join N2 via Grahamstown, Port Elizabeth and Knysna to authorized George Rank and return.
- 7.1.1.9. Queenstown (Origin), George (Destination) ecbrcchd126(3100HT41006410046137)From authorized Queenstown Rank, along N6, along R61 via Cradock, join N9, along N9 via Graaff Reinet and Uniondale, join N12, along N12 to authorized George Rank and return.
- 7.1.1.1 Queenstown (Origin), Mosselbay (Destination) ecbrcchd127(3100HT4100EE10046139)From authorized Queenstown Rank, along N6 to R61, along R61 to R67, along R67 via Whittlesea, join N2 via Grahamstown, Port Elizabeth and George to authorized Mosselbay Rank and return.
- 7.1.1.1 Queenstown (Origin), Mosselbay (Destination) ecbrcchd128(3100HT4100EE10046140)From authorized Queenstown Rank, along N6, along R61 via Cradock, join N9, along N9 via Graaff Reinet and Uniondale, join N12, along N12 to George, along N2 to authorized Mosselbay Rank and return.
- 7.1.1.1 Queenstown (Origin), Cape Town CBD (City of Cape Town) (Destination) ecbrcchd129(3100HT4209SS10046141)From authorized Queenstown Rank, along N6, join R61, join R67 via Whittlesea, join N2 via Grahamstown and Somerset West to authorized Cape Town Rank and return.
- 7.1.1.1 Queenstown (Origin), Cape Town CBD (City of Cape Town) (Destination) ecbrcchd130(3100HT4209SS10046142)From authorized Queenstown Rank, along N6, join R61 via Cradock, join N9 via Graaff-Reinet and Uniondale, join N12 to Geoge, along N2 via Mossel Bay and Somerset West to authorized Cape Town Rank and return.
- 7.1.1.1 Queenstown (Origin), Cape Town CBD (City of Cape Town) (Destination) ecbrcchd131(3100HT4209SS10046143)From authorized Queenstown Rank, along N6, join R61 via Cradock, join N9 to Aberdeen, along R61 to Beaufort West, along N1 via Laingsburg and Paarl to authorized Cape Town Rank and return.
- 7.1.1.1 Queenstown (Origin), Sterkspruit (Destination) ecbrcchd132(3100HT3100K110046144)From authorized Queenstown Rank, along N6 via Jamestown to Aliwal North, along R58, along R392 via Herschel to authorized Sterkspruit Rank and return.
- 7.1.1.1 Queenstown (Origin), Welkom (Destination) ecbrcchd133(3100HT7100MF10046145)From authorized Queenstown Rank, along N6 via Aliwal North to Bloemfontein, along R30 via Theunissen to authorized Welkom Rank and return.

- 7.1.1.1 Queenstown (Origin), Johannesburg Other (Johannesburg South) (Destination) ecbrcchd134(3100HT12059J10046147)From authorized Queenstown Rank, along N6 via Aliwal North and Smithfield, join the N1 and bypass Bloemfontein, along N1 via Kroonstad and the Kroonval Toll Gate to authorized Johannesburg Rank and return.
- 7.1.1.1 Queenstown (Origin), Johannesburg Other (Johannesburg South) (Destination) ecbrcchd135(3100HT12059J10046148)From authorized Queenstown Rank, along N6 via Aliwal North to Bloemfontein, along R30 via Theunissen and Orkney to Klerksdorp, along N12 via Potchefstroom to authorized Johannesburg Rank and return.
- 7.1.1.1 Queenstown (Origin), Umtata (Destination) ecbrcchd136(3100HT3100LI10046149)From authorized Queenstown Rank, along N6, along R61, join Tsomo Raod via Nqamakwe to Ndabakazi junction, join N2, join Tsomo Raod via Nqamakwe to Ndabakazi junction, join N2 via Butterworth to authorized Umtata Rank and return.
- 7.1.1.2 Queenstown (Origin), Umtata (Destination) ecbrcchd137(3100HT3100L110046150)From authorized Queenstown Rank, along N6, along R61 via Cofimvaba and Engcobo to authorized Umtata Rank and return.
- 7.1.1.2 Queenstown (Origin), Durban CBD (Durban Metro) (Destination) ecbrcchd138(3100HT2206LS10046151)From authorized Queenstown Rank, along N6, along R61 via Cofimvaba to Umtata, along N2 via Qumbu and Mount Frere, bypassing Kokstad, along R56 via Umzimkulu and Pietermaritzburg, along N3 to authorized Durban Rank and return.
- 7.1.1.2 Lady Frere AA (Lady Frere) (Origin), Lady Frere Taxi Rank (Destination) ecbrcchd2122(3201IO30014K00200439)From Jojweni, Zigquthu, Zwartwater, Qoqodala, Tsembeyi, Buffeldorrens, Mgqukhwebe, Bankies, Mhlanga, Macubeni, Guba, Maqubela, Greyspan, Cumakala, Ngqanda, Zingcaceni, Manyosi, Bhoqo, Ngonyama, Dubeni, Matyhantya, Makhapusi, Percy, Trust, Hala No. 1, Hala No. 2, or join second road towards Indwe, or unmarked gravel road via Maqashu, Ezingqolweni, Lower Ndonga, Soplan, Lubisi, Askenton, or via Ngcuka, Ngqoko, Bengu, Lanti, Mbinzana, Luqololo, Rwantsana, Tshatshu, Nkolonga, Sikhwanqeni, Nqiningana, Bolotwa, Mpotulo, Xonxa, Kundulu, Gqebenya, Cacadu, Mount Authur to Vaalbank Taxi Rank and return either way.
- 7.1.1.2 Queenstown (Origin), Cofimvaba (Destination) ecbrcchd112(3100HT31003910046123)From authorized Queenstown Rank, along N6, join R61 to Cofimvaba Rank and return.
- 7.1.1.2 Queenstown (Origin), Butterworth (Destination) ecbrcchd113(3100HT31002F10046124)From authorized Queenstown Rank, along N6, along R61, join Tsomo Raod via Nqamakwe to Ndabakazi junction, join N2 to authorized Butterworth Rank and return.
- 7.1.1.2 Queenstown (Origin), Tarkastad (Destination) ecbrcchd114(3100HT3100KJ10046125)From authorized Queenstown Rank, along R61 to Tarkastad and return.
- 7.1.1.2 Queenstown (Origin), King Williams Town (Destination) ecbrcchd116(3100HT31009P10046127)From authorized Queenstown Rank, along N6 to Stutterheim, join R346 to authorized King Williams Town Rank and return.
- 7.1.1.2 Queenstown (Origin), East London (Destination) ecbrcchd118(3100HT31004U10046129)From authorized Queenstown Rank, along N6 via Stutterheim, join Northeast Expressway, along Fitzpatrick Road to authorized East London Rank and return.
- 7.1.1.2 Queenstown (Origin), Lady Frere (Destination) ecbrcchd119(3100HT3100BC10046130)From authorized Queenstown Rank, along N6, join R396 to authorized Lady Frere Rank and return.
- 7.1.1.2 Queenstown (Origin), Sterkstroom (Destination) ecbrcchd121(3100HT3100K210046132)From authorized Queenstown Rank, along N6, join R56 to authorized Sterkstroom Rank and return.
- 7.1.1.3 Queenstown (Origin), Steynsburg (Destination) ecbrcchd122(3100HT3100K310046133)From authorized Queenstown Rank, along N6, join R56 via Molteno to authorized Steynsburg Rank and return.
- 7.1.1.3 Queenstown (Origin), Burgersdorp (Destination) ecbrcchd123(3100HT31002C10046134)From authorized Queenstown Rank, along N6, join R56 to Molteno, along R397 to authorized Burgersdorp Rank and return.

1) AOECCHLB14954 2 1	2) L NGWENZE 8406067013087	, ,	OFIMVABA, COFIMVABA, 5380 XI ASSOCIATION
<ul><li>4) not available</li><li>6)</li></ul>		5) 1 x 15 (Seating) Gazette Number:	QTN3 (30 Aug 2018)

7.1.) Proposed List of Routes

7.1.1.) Minibus taxi-type service

7.1.1.1. Cofimvaba Taxi Rank (Origin), JOHANNESBURG PARK CITY MAIN TAXI RANK (Destination) -

ecbrcud12210(3001E61001S010222036)From Cofimvaba Taxi Rank join R61 via Queenstown pick up and drop off then join N6 to Jamestown via Aliwal North, Rouxville, Smithfield, Redersburg, Bloemfontein, turn right to Hayer Road drop off in Bloemfontein Train Station, pick up, turn right and join Raymond Mhlaba Street, join N1 via Winburg, Ventersburg, Kroonstad, join Villiers Street to Johannesburg Park City Taxi Rank, drop off and load and return back the same route to Cofimvaba Taxi Rank or from Cofimvaba join R61 to Ngcobo turn left then proceed to Cala, Elliot, Indwe, join R58 to Barkly East via Lady Gray, turn right to R392 via Herschel, join R726 to Zastrol, Van Standers, Wepener, Hope House, Ladybrand, Clocoland, Fixburg, join R26 via Fouriesburg, Bethlehem, Twelling, Villiers, join N3 via Hidleburg,Germiston, Bosburg, Albarton to Johannesburg Park Station Taxi Rank, drop off and load and return back the same route to Cofimvaba Taxi Rank

- 7.1.1.2. Cofimvaba Taxi Rank (Origin), Cape Town Taxi Rank(Cape Town) (Destination) ecbrcud12211(3001E64000WB10222038)From Cofimvaba Taxi Rank join R61 via Queenstown pick up at BP Garage, join R67 via Sada, pick up and proceed to Seymour, Fort Beaufort, via Grahamstown, join N2 to Port Elizabeth, Humansdorp, Plettenberg Bay, Knysna, George, Moselbay, drop off and pick up via Hiddleburg, drop off via Swelendam drop off, join R60 to Robertson, drop off and pick up join N2 to Caledon, drop off, join R320 via Harimanus drop off via Hawston, join N2 to Board river via Grabouw, Somerset West, Firgrove to Cape Town allocated Taxi Rank drop off and load and return back pick up from all allocated Taxi Ranks to Cofimvaba Taxi Rank.
- 7.1.1.3. Cofimvaba Taxi Rank (Origin), Rustenburg Taxi Rank(Rustenburg) (Destination) ecbrcud12212(3001E66000YJ10222039)From Cofimvaba Taxi Rank join R61 via Queenstown pick up at Train Station, via Jamestown, Aliwal North pick at Engine Garage, Rouxville, Smithfield, pass Riederburg, turn left take N1 via Bloemfontein, turn left join R30 via Brandfort, pass Theunissen, join R73 via Virginia Taxi Rank via Thabong, join R34 via Odendaalsrus, drop off at Taxi Rank via Bothaville, Orkney, drop off at Engine Garage via Kleksdorp Mines drop off, via Ventersdorp, via Derby turn left to R52 Rustenburg Mines, join M4 Marikana, via Brits, Bob Mines, Siza, Jabula, Ntabeni No. 6, No. 8, join R510 Northam drop off and return to Rustenburg Taxi Rank drop off and pick up from all drop offs and return back to Cofimvaba pick up from all Taxi Ranks.
- 7.1.1.4. Cofimvaba Taxi Rank (Origin), Welkom (Destination) ecbrcud12213(3001E67100MF10222040)From Cofimvaba Taxi Rank join R61 via Queenstown, pick up at Rail Way Station, join N6 via Jamestown pick up at Caltex Garage, via Aliwal North, pick at Engine Garage, via Rouxville, Smithfield, Reddersburg, Church Street, drop off Majakathatha Taxi Rank join Havery Road drop off at Rail Way Station, pick up join Raymond Mhlaba, join N1 turn left to R30 via Brandfort, drop off via Theunissen drop off at the Garage via Virginia Taxi Rank drop off, join R73 at Welkom Mines drop off, Thabong drop off, Kutlwanong drop off, Seplas drop off, Welkom Taxi Rank drop off and pick up and return back the same route to Cofimvaba pick up from all drop off points.
- 7.1.1.5. Cofimvaba Taxi Rank (Origin), CARLETONVILLE MAIN TAXI RANK (Destination) ecbrcud12214(3001E610000M10222042)From Cofimvaba Taxi Rank, join R61 via Queenstown join N6, via Jamestown, Rouxville, Smithfield, Reddersburg, Church Street via Bloemfontein, turn right to Raymond Mhlaba Street, proceed to N1 pass Verkeerdevier, via Winberg, drop off at Total Garage, proceed straight via Venterburg, via Kroonstad, join R721 via Vredefort, proceed to Parys, join R53 via Potchefstroom, join R500 via Vanderbijlpark, proceed and join R59 via Vereeniging, drop off, proceed to Sebokeng, drop off, join N12 via Lenasia, drop off and proceed to Westonaria, drop off and proceed to Fochville, drop off proceed to Carletonville Taxi Rank drop off join R500 Randfontein drop off, join N14 via Roodepoort, drop off and back to Carletonville Taxi Rank load and return to Cofimvaba (load to all pick up points and authorized taxi ranks)
- 7.1.1.6. Cofimvaba Taxi Rank (Origin), Middelburg MP (Destination) ecbrcud12215(3001E68100DN10235551)From Cofimvaba Taxi Rank join R61 via Queenstown pick at BP Garage via Jamestown, Aliwal North, Rouxville turn right R726 via Zastrom, Van Standerson, Wepener, Hobhouse, turn left to R709 via Thabanchu, join M8 Tweespruit, Lady Brand, clocoland, join R703 via Ficksburg, join R26 via Fouriesburg, Bethlehem, join M5 via Harrismith, turn left to Warden, join R34 via Vrede, join R546 via Standerton drop off at Temporary Rank, join R23 to Heidelberg, Nigel, join M17 via Springs, Delmas Taxi Rank drop off join M12 to Ogies Temporary Taxi Rank drop off join R545 to Kriel Taxi Rank drop off join R544 Emalahleni, Middelburg Taxi Rank drop off join N4 Secunda Taxi Rank drop off and pick up and return back to Cofimvaba and pick up from drop offs taxi Rank
- 7.1.1.7. Cofimvaba (Origin), Cape Town CBD (City of Cape Town) (Destination) ecbrcud116(3100394209SS10047001)Taxi passengers and their personal effects from Cofimvaba taxi rank join R61 and N6 to Queenstown, Tarkastad, Cradock, Graafreinet join N9 to Arbdeen, Beaufort West, Langeen, Lainsburg, Tourism, Deperence, Worcester, Paarl, Khayelitsha, Langa, Gugulethu, Nyanga, Capetown and return the same route
- 7.1.1.8. Cofimvaba (Origin), Durban Metro (Destination) ecbrcud117(31003921004R10047002)From Cofimvaba taxi rank join R61 to Ngcobo, Umthatha, join N2 via Tsolo to Qumbu, Mt Frere, Mt'Ayliff, Kokstad, Umzimkhulu join R56 to Durban.
- 7.1.1.9. Cofimvaba (Origin), Pretoria (Destination) ecbrcud118(3100391100HM10047005)From Cofimvaba taxi rank join R61 and N6 to Queenstown, Jamestown Aliwal North, Rouxville, Smithfield, Reedersburg, Bloemfontein, Welkom, Orkney, Klerksdorp, Rustenburg, join N1 to Johannesburg, Kroonstad, Parys, Vereeniging, Sasol, Pretoria and retun.
- 7.1.1.1 Cofimvaba (Origin), East London (Destination) ecbrcud119(31003931004U10047006)From Cofimvaba taxi rank join R61 and T36 to Tsomo, Ngqamakwe, Ndabakazi, join N2 to Kei River to East London and return.

- 7.1.1.1 Cofimvaba (Origin), Butterworth (Destination) ecbrcud120(31003931002F10047007)From Cofimvaba taxi rank join R61 and T36 to Tsomo, NNdabakazi to Butterworth and return.
- 7.1.1.1 Cofimvaba (Origin), King Williams Town (Destination) ecbrcud121(31003931009P10047008)From Cofimvaba taxi rank join R61 and N6 to Cathcart, Stutterheim to King William's town and return
- 7.1.1.1 Cofimvaba (Origin), Port Elizabeth (Destination) ecbrcud122(3100393100NP10047009)From Cofimvaba taxi rank join T61 and N6 to Cathcart, Seymour, Fort Beafort, Grahamstown join N2 to Port Elizabeth and return on the same route with passengers.

1) AOECCHLB14954 2) MS MFAMA 7302085552084 2	3) 30 ROSS STREET, WHITTLESE, WHITTLESEA, 5360 WHITTLESEA UNCEDO SERVICE TAXI ASSOCIATION
<ul><li>4) not available New OL</li><li>6)</li></ul>	5) 1 x 15 (Seating) Gazette Number: QTN3 (30 Aug 2018)

7.1.) Proposed List of Routes

7.1.1.) Minibus taxi-type service

7.1.1.1. Whittlesea (Hewu) (Origin), MESSINA TAXI RANK (Destination) - ecbrccd502(3001DS5001CQ10201387)From Whittlesea Taxi Rank join R67 via Queenstown, join N6 via Jamestown, Aliwal North, Rouxville, Smithfield, Reddersburg, Bloemfontein, join N1 via Ventersburg, Kroonstad or join R26 via Zastron, Wepener, join R702 via Dewetsdorp, or via Branford, Theunissen, join R30 via Virginia, Welkom, Odendaalsrus, Bothaville, Orkney, Stilfontein, Klerksdorp, Ventersdorp, Rustenburg or via Potchefstroom, Sasolburg, Sebokeng, Vandebylpark, Lichtenburg, Swartruggens, or take R26 via Hobhouse, Ladybrand, Ficksburg, Fouriesburg, Bethlehem, Harrismith, Vrede, Standerton, Ermelo, take N17 via Batplas, Barberton, Bethal, Secunda, join R35 via Middelburg, Nelspruit, or join R26 via Hobhouse, Tweespruit, join R707 via Senekal, Petrustein, Helbron, Vereeniging, Meyerton, Alberton, Germiston, Boksburg, Benoni, Brakpan, Springs, Kempton Park, Tembisa, Sandton, Randburg, Krugersdorp, Roodepoort, Randfontein, Johannesburg, Soweto, Westonaria, Carletonville, Rustenburg, Marikana, Britz, Garankuwa, Mabopane, Themba, Wambath, Modimolle, Polokwane to Musina and return either way on the same route.

7.1.1.2. Whittlesea (Hewu) (Origin), Cape Town Taxi Rank(Cape Town) (Destination) -

ecbrccd503(3001DS4000WB10201388)From Whittlesea Taxi Rank via Queenstown join R61 via Tarkastad, Cradock, join N9 via Graaff-Reinet, Aberdeen, turn right and join R61 via Beaufort West, join N1 via Laingsburg, Worcester, Wellington, Paarl, Durbanville, Milnerton, Kraaifontein, Kuilsriver, Stellenbosch, or via Fort Beaufort, Grahamstown join N2 via Port Elizabeth, Humansdorp, Plettenbergbay, Knysna, Wilderness, George, Mosselbay, Riversdale, Heidelberg, Swellendam, join R318 via Montagu, Robertson, Ashton, Villersdorp, Caledon, join N2 via Cansbaai, Hermanus, Grabouw, Somerset West, Strand, Ceres, Wellington, Boland Areas, Khayelitsha, Nyanga, Phillipi, Langa or join R397 via Molteno, Burgersdorp, Bethuli, join N1 via Richmond, Middleburg join N10 via Hannover, join N1 via Richmond, De Aar, Beaufort West to Cape Town and return either way on the same route.

- 7.1.1.3. Whittlesea/Sada (Origin), Whittlesea/Sada (Destination) ecbrcchd215(3100MO3100MO00046238)From authorized Whittlesea Rank, along R67 to Sada and Ekuphumleni and return.
- 7.1.1.4. Whittlesea/Sada (Origin), Lady Frere (Destination) ecbrcchd216(3100MO3100BC10046239)From authorized Whittlesea Rank, along R67, join R61 to Queenstown, along R396 to authorized Lady Frere Rank and return.
- 7.1.1.5. Whittlesea/Sada (Origin), Butterworth (Destination) ecbrcchd217(3100MO31002F10046240)From authorized Whittlesea Rank, along R67, join R345 to Cathcart, along R351, join R61 via Tsomo and Nqamakwe, join N2 to authorized Butterworth Rank and return.
- 7.1.1.6. Whittlesea/Sada (Origin), East London (Destination) ecbrcchd218(3100MO31004U10046241)From authorized Whittlesea Rank, along R67, join R345 to Cathcart, along N6, join Northeast Expressway to authorized East London Rank and return.
- 7.1.1.7. Whittlesea/Sada (Origin), Fort Beaufort (Destination) ecbrcchd219(3100MO31005Q10046242)From authorized Whittlesea Rank, along R67 to authorized Fort Beaufort Rank and return.
- 7.1.1.8. Whittlesea/Sada (Origin), Grahamstown (Destination) ecbrcchd220(3100MO31006E10046243)From authorized Whittlesea Rank, along R67 via Fort Beaufort, join N2 to authorized Grahamstown Rank and return.
- 7.1.1.9. Whittlesea/Sada (Origin), George (Destination) ecbrcchd222(3100MO41006410046244)From authorized Whittlesea Rank, along R67, join R61 via Cradock, join N9, along N9 via Graaff Reinet and Uniondale, join N12, along N12 to authorized George Rank and return.
- 7.1.1.1 Whittlesea/Sada (Origin), George (Destination) ecbrcchd221(3100MO41006410046245)From authorized Whittlesea Rank, along R67 via Fort Beaufort, join N2 via Grahamstown, Port Elizabeth and Knysna to authorized George Rank and return.

- 7.1.1.1 Whittlesea (Uncedo) (Origin), King Williams Town (Destination) ecbrccd512(3001DU31009P10138505)From authorized Whittlesea rank, along R67 join R345 towards Carthcart turn right and join N6 towards Stutterheim turn right and join R346 to authorized King William's Town rank ONLY off-loading passengers on demarcated taxi stops WITHOUT loading enroute to the destination and return the same route backwards
- 7.1.1.1 Whittlesea (Uncedo) (Origin), Queenstown Taxi Rank (Destination) ecbrccd511(30012K3100MO00138503)From authorized Whittlesea rank joining R61 to authorized Queenstown rank off-loading and loading passengers on designated taxi stops enroute to the destination and return the same route backwards WITHOUT Loading enroute.
- 7.1.1.1 Whittlesea (Hewu) (Origin), Durban Taxi Rank (Destination) ecbrccd501(3001DS20018410201386)From Whittlesea Taxi Rank join R66 via Queenstown, join R392 via Dordrecht, Maclear, Tsolo, join N2, join R61 via Cofimvaba, Engcobo, Umtata, Tsomo, Ngqamakwe, Ndabakazi, join N2 via Butterworth, Idutywa, Tsolo, Qumbu, Mount Frere, Mount Ayliff, Kokstad, join R56 via UMzimkhulu, Harding, Port Shepstone, Umzinto, Ixopo, Amanzimtoti, Isipingo, Umlazi, via Richmond, Pietermaritzburg to Durban and return either way on the same routes.
- 7.1.1.1 Whittlesea/Sada (Origin), PARK CITY MAIN TAXI RANK (Johannesburg) (Destination) ecbrcch510(3100MO1000Z710138491)From authorized whittlesea rank along R67 join R61 towards Queenstown and join N6 towards James town, Alwal North, Rouxville,Smithfield, Reddersburg, bypass Bloemfontein join N1 towards Kroonstad to authorized rank in Johannesburg ONL off-loading WITHOUT loadind enroute and return the same rooute backwards
- 7.1.1.1 Whittlesea/Sada (Origin), Umtata (Destination) ecbrcchd225(3100MO3100LI10046248)From authorized Whittlesea Rank, along R67, join R345 to Cathcart, along R351, join R61 via Engcobo to authorized Umtata Rank and return.
- 7.1.1.1 Whittlesea/Sada (Origin), Cape Town CBD (City of Cape Town) (Destination) ecbrcchd223(3100MO4209SS10046246)From authorized Whittlesea Rank, along R67, join R61 via Cradock, join N9, along N9 via Graaff Reinet and Uniondale, join N12 towards George, join N2 towards Mosselbay, Somerset West to authorized Cape Town Rank ONLY off-loading on demarcated taxi stops WITHOUT loading and return the same route backwards.
- 7.1.1.1 Whittlesea/Sada (Origin), Umtata (Destination) ecbrcchd224(3100MO3100LI10046247)From authorized Whittlesea Rank, along R67, join R345 to Cathcart, join R351, along R61, join Tsomo Raod via Nqamakwe to Ndabakazi junction, join N2, join Tsomo Raod via Nqamakwe to Ndabakazi junction, join N2 via Butterworth to authorized Umtata Rank and return.

1) AOECCHLB14956 2) S SIQWAYI 67010174040853) P.O. BOX 348, E4Engcobo Taxi A:4) not availableNew OL6)Gazette Number:

3) P.O. BOX 348, ENGCOBO, ENGCOBO, 5050 United Engcobo Taxi Association
5) 1 x 6 (Seating)
Gazette Number: QTN3 (30 Aug 2018)

- 7.1.) Proposed List of Routes
- 7.1.1.) Minibus taxi-type service
- 7.1.1.1. Engcobo (Origin), Pietermaritzburg (PMB/Msunduzi) (Destination) ecbrcchd243(31005D22068T10047015)From Ngcobo taxi rank join R61 to Umthatha join N2 to Umzimkhulu join R56 to Matatiele, Mt'Fletcher, Ixhopo, Richmond, Pietermaritzburg and return
- 7.1.1.2. Engcobo (Origin), Welkom (Via Point 1), Rustenburg (Via Point 2), Klerksdorp (Destination) ecbrcchd244(31005D61009S10047016)From Ngcobo taxi rank join R30 to Welkom, Rusternburg, Klerksdorp and return on the same route
- 7.1.1.3. Engcobo (Origin), Kokstad (Destination) ecbrcchd238(31005D21009Z10047010)Passengers and their personal effects from Ngcobo join R61 to Umthatha join N2 to Tsolo, Qumbu, Mt'Frere, Mt' Ayliff, Kokstad, Mgababa and return
- 7.1.1.4. Engcobo (Origin), Paarl (Destination) ecbrcchd239(31005D4100GH10047011)From Ngcobo taxi rank join R61 to Tsomo, Cofimvaba, Queenstown, Tarkatad, Cradock, Graafreinet, Arbedeen, Beaufort West, Lynsburg, Toiseriver, Wocester, Paarl and return
- 7.1.1.5. Engcobo (Origin), Cape Town CBD (City of Cape Town) (Destination) ecbrcchd240(31005D4209SS10047012)From Ngcobo taxi rank join R61 to Umthatha via Mqanduli, join N2 to Idutywa, Butterworth, East London, King Williams'town, Grahamstown, Port Elizabeth, Cape Town and return.
- 7.1.1.6. Engcobo (Origin), Bizana (Destination) ecbrcchd241(31005D31001F10047013)From Ngcobo taxi rank join R61 to Umthatha Lebode, Ngqeleni, Port St Johns, Flagstaff, Bizana and return
- 7.1.1.7. Engcobo (Origin), Pretoria (Destination) ecbrcchd242(31005D1100HM10047014) From Ngcobo taxi rank join N1 to

Bloemfontein, Germiston, Johannesburg, Pretoria and return.

- 7.1.1.8. Engcobo (Origin), Cape Town Taxi Rank(Cape Town) (Destination) ecbrcchd2441(31005D4000WB10200558)From Engcobo Taxi Rank via Tsomo, Cofimvaba, Queenstown, take R61 via Tarkastad, Cradock join Graaff-Reinet, Aberdeen, Bloemfontein, Leeu-Gamka, Laingsburg, Toiseriver, Worcester, Paarl take N6 via Cathcart, Stutterheim, King William's Town, East London, Port Alfred, Alexandria, or join R67 via Whittlesea, Fort Beaufort, Grahamstown, join N2 via Port Elizabeth, Humansdorp, Plettenberg bay, Knysna, Wilderness, George, Mosselbay, Riversdale, Heideberg, Swellendam via Montagu or join R72 via Durbanville, Bellville, Milnerton, Kraaifontein, Kuilsriver, Stellenbosch join N2 via Caledon, Campsbay, Grabouw, Somerset west, Strand or join R397 via Molteno, Burgersdorp, Bethuli, Steynsberg, Middleburg or join N9 via Willowmore, Uniondale join N12 via Oudtshoorn, join R62 via Ladysmith, via Ceres, Wellington, Boland area, Khayelitsha, Nyanga, Phillipi, Langa to Cape Town and return either way.
- 7.1.1.9. Engcobo (Origin), JOHANNESBURG PARK CITY MAIN TAXI RANK (Destination) ecbrcchd2442(31005D1001S010200559)From Engcobo via Elliot, Barkly East, Lady Grey, Sterkspruit, Zastron, Wepener, Hobhouse, Tweespruit, Verkeerdevlei, join N1 via Lady Brand, Clocolan, Wellington, Senekal, Heilbron, Sasolburg, Vereeniging, Natalspruit, Germiston, Voslorus, Daveyton, Witbank or via Indwe, Dordrecht, Jamestown, Aliwal North, Rouxville, Smithfield, Redersburg, Bloemfontein, join N1 via Wynburg, Ventersburg, Kroonstad, Pretoria, Polokwane, or via Brandfort, Theunissen, Welkom, Virginia, Orkney, Klerksdorp, Ventersdorp, Rustenburg, Northern, Thabazimbi, Liphalele, or via Parys, Fochville Carletonville to Johannesburg and return either way
- 7.1.1.1 Engcobo (Origin), Durban Taxi Rank (Destination) ecbrcchd2440(31005D20018410200557)From Engcobo Taxi Rang towards Mqanduli via Idutywa, Port St Johns, Lusikisiki, Flagstaff, Bizana, Port Edward or via Bulwa, Underberg, Bethlehem, Villiers, Standerton or towards Umtata via Tsolo Qumbu, Mount Frere, Mount Ayliff, Kokstad, Umzimkulu, Ixopo, Pietermaritzburg or via Portshepston to Durban and return either way.

1) AOECCHLB14957 2) Q NKQAYI 5006025770084<br/>73) P.O. BOX 146, ENGCOBO, ENGCOBO, 5050 United<br/>Engcobo Taxi Association4) not availableNew OL5) 1 x 15 (Seating)6)Gazette Number:QTN3 (30 Aug 2018)

- 7.1.) Proposed List of Routes
- 7.1.1.) Minibus taxi-type service
- 7.1.1.1. Engcobo (Origin), Durban Taxi Rank (Destination) ecbrcchd2440(31005D20018410200557)From Engcobo Taxi Rang towards Mqanduli via Idutywa, Port St Johns, Lusikisiki, Flagstaff, Bizana, Port Edward or via Bulwa, Underberg, Bethlehem, Villiers, Standerton or towards Umtata via Tsolo Qumbu, Mount Frere, Mount Ayliff, Kokstad, Umzimkulu, Ixopo, Pietermaritzburg or via Portshepston to Durban and return either way.
- 7.1.1.2. Engcobo (Origin), Cape Town Taxi Rank(Cape Town) (Destination) ecbrcchd2441(31005D4000WB10200558)From Engcobo Taxi Rank via Tsomo, Cofimvaba, Queenstown, take R61 via Tarkastad, Cradock join Graaff-Reinet, Aberdeen, Bloemfontein, Leeu-Gamka, Laingsburg, Toiseriver, Worcester, Paarl take N6 via Cathcart, Stutterheim, King William's Town, East London, Port Alfred, Alexandria, or join R67 via Whittlesea, Fort Beaufort, Grahamstown, join N2 via Port Elizabeth, Humansdorp, Plettenberg bay, Knysna, Wilderness, George, Mosselbay, Riversdale, Heideberg, Swellendam via Montagu or join R72 via Durbanville, Bellville, Milnerton, Kraaifontein, Kuilsriver, Stellenbosch join N2 via Caledon, Campsbay, Grabouw, Somerset west, Strand or join R397 via Molteno, Burgersdorp, Bethuli, Steynsberg, Middleburg or join N9 via Willowmore, Uniondale join N12 via Oudtshoorn, join R62 via Ladysmith, via Ceres, Wellington, Boland area, Khayelitsha, Nyanga, Phillipi, Langa to Cape Town and return either way.
- 7.1.1.3. Engcobo (Origin), JOHANNESBURG PARK CITY MAIN TAXI RANK (Destination) -
- ecbrcchd2442(31005D1001S010200559)From Engcobo via Elliot, Barkly East, Lady Grey, Sterkspruit, Zastron, Wepener, Hobhouse, Tweespruit, Verkeerdevlei, join N1 via Lady Brand, Clocolan, Wellington, Senekal, Heilbron, Sasolburg, Vereeniging, Natalspruit, Germiston, Voslorus, Daveyton, Witbank or via Indwe, Dordrecht, Jamestown, Aliwal North, Rouxville, Smithfield, Redersburg, Bloemfontein, join N1 via Wynburg, Ventersburg, Kroonstad, Pretoria, Polokwane, or via Brandfort, Theunissen, Welkom, Virginia, Orkney, Klerksdorp, Ventersdorp, Rustenburg, Northern, Thabazimbi, Liphalele, or via Parys, Fochville Carletonville to Johannesburg and return either way
- 7.1.1.4. Engcobo (Origin), Kokstad (Destination) ecbrcchd238(31005D21009Z10047010)Passengers and their personal effects from Ngcobo join R61 to Umthatha join N2 to Tsolo, Qumbu, Mt'Frere, Mt' Ayliff, Kokstad, Mgababa and return
- 7.1.1.5. Engcobo (Origin), Paarl (Destination) ecbrcchd239(31005D4100GH10047011)From Ngcobo taxi rank join R61 to Tsomo, Cofimvaba, Queenstown, Tarkatad, Cradock, Graafreinet, Arbedeen, Beaufort West, Lynsburg, Toiseriver, Wocester, Paarl and return
- 7.1.1.6. Engcobo (Origin), Cape Town CBD (City of Cape Town) (Destination) ecbrcchd240(31005D4209SS10047012)From Ngcobo taxi rank join R61 to Umthatha via Mqanduli, join N2 to Idutywa, Butterworth, East London, King Williams'town, Grahamstown, Port Elizabeth, Cape Town and return.
- 7.1.1.7. Engcobo (Origin), Bizana (Destination) ecbrcchd241(31005D31001F10047013)From Ngcobo taxi rank join R61 to

Umthatha Lebode, Nggeleni, Port St Johns, Flagstaff, Bizana and return

- 7.1.1.8. Engcobo (Origin), Pretoria (Destination) ecbrcchd242(31005D1100HM10047014)From Ngcobo taxi rank join N1 to Bloemfontein, Germiston, Johannesburg, Pretoria and return.
- 7.1.1.9. Engcobo (Origin), Pietermaritzburg (PMB/Msunduzi) (Destination) ecbrcchd243(31005D22068T10047015)From Ngcobo taxi rank join R61 to Umthatha join N2 to Umzimkhulu join R56 to Matatiele, Mt'Fletcher, Ixhopo, Richmond, Pietermaritzburg and return
- 7.1.1.1 Engcobo (Origin), Welkom (Via Point 1), Rustenburg (Via Point 2), Klerksdorp (Destination) ecbrcchd244(31005D61009S10047016)From Ngcobo taxi rank join R30 to Welkom, Rusternburg, Klerksdorp and return on the same route

1) AOECCHLB149612) FELELA NYATELA 6212155990083	<ol> <li>P.O. BOX 244, ENGCOBO, ENGCOBO, 5050 United</li></ol>
2	Engcobo Taxi Association
<ul><li>4) not available New OL</li><li>6)</li></ul>	5) 1 x 15 (Seating) Gazette Number: QTN3 (30 Aug 2018)

7.1.) Proposed List of Routes

- 7.1.1.) Minibus taxi-type service
- 7.1.1.1. Engcobo (Origin), Durban Taxi Rank (Destination) ecbrcchd2440(31005D20018410200557)From Engcobo Taxi Rang towards Mqanduli via Idutywa, Port St Johns, Lusikisiki, Flagstaff, Bizana, Port Edward or via Bulwa, Underberg, Bethlehem, Villiers, Standerton or towards Umtata via Tsolo Qumbu, Mount Frere, Mount Ayliff, Kokstad, Umzimkulu, Ixopo, Pietermaritzburg or via Portshepston to Durban and return either way.
- 7.1.1.2. Engcobo (Origin), Cape Town Taxi Rank(Cape Town) (Destination) ecbrcchd2441(31005D4000WB10200558)From Engcobo Taxi Rank via Tsomo, Cofimvaba, Queenstown, take R61 via Tarkastad, Cradock join Graaff-Reinet, Aberdeen, Bloemfontein, Leeu-Gamka, Laingsburg, Toiseriver, Worcester, Paarl take N6 via Cathcart, Stutterheim, King William's Town, East London, Port Alfred, Alexandria, or join R67 via Whittlesea, Fort Beaufort, Grahamstown, join N2 via Port Elizabeth, Humansdorp, Plettenberg bay, Knysna, Wilderness, George, Mosselbay, Riversdale, Heideberg, Swellendam via Montagu or join R72 via Durbanville, Bellville, Milnerton, Kraaifontein, Kuilsriver, Stellenbosch join N2 via Caledon, Campsbay, Grabouw, Somerset west, Strand or join R397 via Molteno, Burgersdorp, Bethuli, Steynsberg, Middleburg or join N9 via Willowmore, Uniondale join N12 via Oudtshoorn, join R62 via Ladysmith, via Ceres, Wellington, Boland area, Khayelitsha, Nyanga, Phillipi, Langa to Cape Town and return either way.
- 7.1.1.3. Engcobo (Origin), JOHANNESBURG PARK CITY MAIN TAXI RANK (Destination) ecbrcchd2442(31005D1001S010200559)From Engcobo via Elliot, Barkly East, Lady Grey, Sterkspruit, Zastron, Wepener, Hobhouse, Tweespruit, Verkeerdevlei, join N1 via Lady Brand, Clocolan, Wellington, Senekal, Heilbron, Sasolburg, Vereeniging, Natalspruit, Germiston, Voslorus, Daveyton, Witbank or via Indwe, Dordrecht, Jamestown, Aliwal North, Rouxville, Smithfield, Redersburg, Bloemfontein, join N1 via Wynburg, Ventersburg, Kroonstad, Pretoria, Polokwane, or via Brandfort, Theunissen, Welkom, Virginia, Orkney, Klerksdorp, Ventersdorp, Rustenburg, Northern, Thabazimbi, Liphalele, or via Parys, Fochville Carletonville to Johannesburg and return either way
- 7.1.1.4. Engcobo (Origin), Bizana (Destination) ecbrcchd241(31005D31001F10047013)From Ngcobo taxi rank join R61 to Umthatha Lebode, Ngqeleni, Port St Johns, Flagstaff, Bizana and return
- 7.1.1.5. Engcobo (Origin), Pretoria (Destination) ecbrcchd242(31005D1100HM10047014)From Ngcobo taxi rank join N1 to Bloemfontein, Germiston, Johannesburg, Pretoria and return.
- 7.1.1.6. Engcobo (Origin), Cape Town CBD (City of Cape Town) (Destination) ecbrcchd240(31005D4209SS10047012)From Ngcobo taxi rank join R61 to Umthatha via Mqanduli, join N2 to Idutywa, Butterworth, East London, King Williams'town, Grahamstown, Port Elizabeth, Cape Town and return.
- 7.1.1.7. Engcobo (Origin), Kokstad (Destination) ecbrcchd238(31005D21009Z10047010)Passengers and their personal effects from Ngcobo join R61 to Umthatha join N2 to Tsolo, Qumbu, Mt'Frere, Mt' Ayliff, Kokstad, Mgababa and return
- 7.1.1.8. Engcobo (Origin), Paarl (Destination) ecbrcchd239(31005D4100GH10047011)From Ngcobo taxi rank join R61 to Tsomo, Cofimvaba, Queenstown, Tarkatad, Cradock, Graafreinet, Arbedeen, Beaufort West, Lynsburg, Toiseriver, Wocester, Paarl and return
- 7.1.1.9. Engcobo (Origin), Welkom (Via Point 1), Rustenburg (Via Point 2), Klerksdorp (Destination) ecbrcchd244(31005D61009S10047016)From Ngcobo taxi rank join R30 to Welkom, Rusternburg, Klerksdorp and return on the same route
- 7.1.1.1 Engcobo (Origin), Pietermaritzburg (PMB/Msunduzi) (Destination) ecbrcchd243(31005D22068T10047015)From Ngcobo taxi rank join R61 to Umthatha join N2 to Umzimkhulu join R56 to Matatiele, Mt'Fletcher, Ixhopo, Richmond,

Pietermaritzburg and return

1) AOECCHLB14963 2) BJ NAIDOO 6703045377085 7	<ol> <li>R403 WHITE CITY, QUEENSTOWN, QUEENSTOWN, 5320 QUEENSTOWN UNCEDO TAXI ASSOCIATION</li> </ol>
<ul><li>4) not available New OL</li><li>6)</li></ul>	5) 1 x 15 (Seating) Gazette Number: QTN3 (30 Aug 2018)
<ul><li>7.1.) Proposed List of Routes</li><li>7.1.1.) Minibus taxi-type service</li></ul>	
7.1.1.1. Queenstown (Origin), Thornhill (Tsolwana Rural) (Des Queenstown Rank, along R61 to Thornhill Rank and r	stination) - ecbrcchd110(3100HT3200IJ10046121)From authorized eturn.
7.1.1.2. Queenstown (Origin), Whittlesea/Sada (Destination) - Queenstown Rank, along N6, join R67 to authorized V	
7.1.1.3. Queenstown (Origin), Tarkastad (Destination) - ecbroo Rank, along R61 to Tarkastad and return.	chd114(3100HT3100KJ10046125)From authorized Queenstown
7.1.1.4. Queenstown (Origin), Cradock (Destination) - ecbrcch Rank, along R61 via Tarkastad to Cradock and return	
7.1.1.5. Queenstown (Origin), Cofimvaba (Destination) - ecbro Rank, along N6, join R61 to Cofimvaba Rank and retu	chd112(3100HT31003910046123)From authorized Queenstown Irn.
	cchd113(3100HT31002F10046124)From authorized Queenstown makwe to Ndabakazi junction, join N2 to authorized Butterworth
	tination) - ecbrcchd117(3100HT3204IW10046128)From authorized 6 to King Williams Town, along N2 to authorized Mdantsane Rank
7.1.1.8. Queenstown (Origin), King Williams Town (Destination Queenstown Rank, along N6 to Stutterheim, join R34	
7.1.1.9. Queenstown (Origin), Queenstown (Destination) - ecc Rank, along Victoria Road to Mlungisi and return.	rcchd108(3100HT3100HT00046119)From authorized Queenstown
7.1.1.1 Queenstown (Origin), Ilinge (Queenstown) (Destinatio Queenstown rank, along N6 to Lessyton, Ezibeleni an	n) - ecbrcchd109(3100HT320AGM00046120)From authorized d linge and return.
	brcchd124(3100HT3100NP10046135)From authorized 7, along R67 via Whittlesea, join N2 via Grahamstown to
	d125(3100HT41006410046136)From authorized Queenstown Rank, hittlesea, join N2 via Grahamstown, Port Elizabeth and Knysna to
7.1.1.1 Queenstown (Origin), Steynsburg (Destination) - ecbr Rank, along N6, join R56 via Molteno to authorized St	cchd122(3100HT3100K310046133)From authorized Queenstown eynsburg Rank and return.
7.1.1.1 Queenstown (Origin), Burgersdorp (Destination) - ecb Rank, along N6, join R56 to Molteno, along R397 to a	rcchd123(3100HT31002C10046134)From authorized Queenstown uthorized Burgersdorp Rank and return.
7.1.1.1 Queenstown (Origin), Dordrecht (Destination) - ecbror Rank, along R392 to authorized Dordrecht Rank and	chd120(3100HT31004H10046131)From authorized Queenstown return.
7.1.1.1 Queenstown (Origin), Sterkstroom (Destination) - ecb Rank, along N6, join R56 to authorized Sterkstroom R	rcchd121(3100HT3100K210046132)From authorized Queenstown ank and return.
	rcchd118(3100HT31004U10046129)From authorized Queenstown ssway, along Fitzpatrick Road to authorized East London Rank and
7.1.1.1 Queenstown (Origin), Lady Frere (Destination) - ecbro	chd119(3100HT3100BC10046130)From authorized Queenstown 47

Rank, along N6, join R396 to authorized Lady Frere Rank and return.

- 7.1.1.1 Queenstown Taxi Rank (Origin), Upington Taxi Rank (Destination) ecbrcchd1393(30012K9001BT10219229)From Queenstown taxi rank along N6 join R56 via Sterkstroom, Molteno,Steynsburg, middleburg, Colesburg,turn to Hannover, De-Aar, Brixtown, Prieska,Grobelaar Shoop to Uppington taxi rank or along N6 join R61 via Tarkastad,Cradock Middleburg,Colesburg to Uppington taxi rank and return on the same route
- 7.1.1.2 Queenstown Taxi Rank (Origin), Umtata Main Rank (Destination) ecbrcchd1394(30012K30014B10219230)From Queenstown taxi rank along N6 join R61 via Cofimvaba, join Tsomo Road, via Ngqamakwe to Ndabakazi junction join N2 via Butterworth, Idutywa to Umtata taxi rank and back on the same route
- 7.1.1.2 Queenstown Taxi Rank (Origin), Bloemfontein (Destination) ecbrcchd1395(30012K71001G10219231)From Queenstown taxi rank along N6 via Jamestown, Aliwal Noth Rouxville ,Smithfield ,Reddersburg to Bloemfontein Bastioin Square taxi rank drop and pickup and return on the same route

7.1.1.2 Queenstown Taxi Rank (Origin), Witbank (Destination) - ecbrcchd1396(30012K8100MX10219233)From Queenstown taxi rank, along N6 via Jamestown, Aliwal North, Rouxvile, join Smithfield, Reddersburg, Bloemfontein, drop and pickup at Baston Square taxi or join N8 via Kimberly, join N1 via Ventersburg, Kroonstad, or join R26 via Zastron, Wepener, join N1 via Ventersburg, Kroonstad, or join R26 via Zastron, Wepener, join R702 via Dewersdorp, or via Brandford, Theunissen, join R30 via Virginia, Welkom, Odendaalsrus, Bothaville, Orthney, Stillfontein, Klerksdorp, Ventersdorp, Rustenburg, or via Potchefstroom, Sasolburg, Sebokeng, Vanderbylpark, Litchenburg, Swartruggen, or take R26 via Hobhouse, LadyBrand, Ficksburg, Bethlehem, Harrismith, Vrede, Standerton, Ermelo, take N17, via Batplas, Barberton, Bethlal, Secunda drop and pickup at Secunda taxi rank, join R35 via Middleburg, Nelsprui, or join R26 via, Hobhouse, Tweespruit, join R705 via Senekal, Petrustein, Helbron, Vereeniging, Meyerton, Alberton, Germiston, Boksburg, Benoni, Brakpan, Springs, Kempton Park, Tembisa, Sandton, Randburg, Krugersdorp, Roodepoort, Randfontein, Johannesburg, drop and pickup, at Park Station, Soweto, Bekkersdaal, Carltonvile, Rustenburg, Marikana, Brits, Garankuwa, Mabopane, Temba, Warmbath, Modimolle, Polokwane, Musina, or join N4 via Komatipoort to Witbank Ulda Road taxi rank drop and pickup and return on the same route

- 7.1.1.2 Queenstown Taxi Rank (Origin), Cape Town Taxi Rank(Cape Town) (Destination) ecbrcchd1391(30012K4000WB10219226)From authorised Queenstown taxi rank join R61 via Tarkastad,Cradock,join N9 via Graaf-Reinet,Aberdeen,turn right and join R61 via Beaufort West,join N1 via Laingsburg,Worcester, Wellington,Paarl,Durbanville,Milnerton,Kraaifontein,Kuilsriver,Stellenbosch,or via Fort Beaufort,Grahamstown,on N2,via Port Elizaneth,Humansdorp,Plettenbergbay,Swellendam,join,R318 via Montagu,Robertson,Aston, Villiersdorp,Caledon,join N2 via Cansbaai, Hermanus, Grabouw,Somerset West,Strand,Ceres,Wellington,Bolalnd areas, Khayelitsha taxi rank drop and pickup,Nyanga taxi rank drop Phillip taxi rank drop,Langa taxi rank drop or join R367 via Molteno,Burgersdorp,Bethuli,join N1 via Richmond,Middleburg join N10 via Hannover,De Aar,Beaufort West to Cape Town Down Station drop and pickup and return on the same route or from ?Queenstown taxi rand alongN6 via Stutterhem join R346 to King Williamstown, along N2 via Port Elizabeth,Mosselbay and Mosselbay and Somerset West to Cape Town Down Station taxi rank drop and pickup and return on the same route
- 7.1.1.2 Queenstown Taxi Rank (Origin), Durban Taxi Rank (Destination) ecbrcchd1392(30012K20018410219227)From Queenstown taxi rank along N6 join R396 via Lsdy Frere,Cala, join R56 via Elliot,Ugie, Maclear, Mt.Fletcher Matatiele, Cederville,Kokstad,join R56 via UMzimkhulu,Harding,Port Shepstone,Richmond and Durban,Brook street taxi rank drop and pickup and return on the same route
- 7.1.1.2 Queenstown Taxi Rank (Origin), Cala (Destination) ecbrcchd1390(30012K31002G10219225)From authorised Queenstown taxi rank along N6 join R396 via Lady Frere to Cala taxi rank Mtata road drop and pickup and return on the same route
- 7.1.1.2 Queenstown (Origin), Cape Town CBD (City of Cape Town) (Destination) ecbrcchd131(3100HT4209SS10046143)From authorized Queenstown Rank, along N6, join R61 via Cradock, join N9 to Aberdeen, along R61 to Beaufort West, along N1 via Laingsburg and Paarl to authorized Cape Town Rank and return.
- 7.1.1.2 Queenstown (Origin), Sterkspruit (Destination) ecbrcchd132(3100HT3100K110046144)From authorized Queenstown Rank, along N6 via Jamestown to Aliwal North, along R58, along R392 via Herschel to authorized Sterkspruit Rank and return.
- 7.1.1.2 Queenstown (Origin), Welkom (Destination) ecbrcchd133(3100HT7100MF10046145)From authorized Queenstown Rank, along N6 via Aliwal North to Bloemfontein, along R30 via Theunissen to authorized Welkom Rank and return.
- 7.1.1.2 Queenstown (Origin), Johannesburg Other (Johannesburg South) (Destination) ecbrcchd134(3100HT12059J10046147)From authorized Queenstown Rank, along N6 via Aliwal North and Smithfield, join the N1 and bypass Bloemfontein, along N1 via Kroonstad and the Kroonval Toll Gate to authorized Johannesburg Rank and return.
- 7.1.1.3 Queenstown (Origin), Johannesburg Other (Johannesburg South) (Destination) -

ecbrcchd135(3100HT12059J10046148)From authorized Queenstown Rank, along N6 via Aliwal North to Bloemfontein, along R30 via Theunissen and Orkney to Klerksdorp, along N12 via Potchefstroom to authorized Johannesburg Rank and return.

- 7.1.1.3 Queenstown (Origin), Umtata (Destination) ecbrcchd136(3100HT3100LI10046149)From authorized Queenstown Rank, along N6, along R61, join Tsomo Raod via Nqamakwe to Ndabakazi junction, join N2, join Tsomo Raod via Nqamakwe to Ndabakazi junction, join N2 via Butterworth to authorized Umtata Rank and return.
- 7.1.1.3 Queenstown (Origin), Umtata (Destination) ecbrcchd137(3100HT3100L110046150)From authorized Queenstown Rank, along N6, along R61 via Cofimvaba and Engcobo to authorized Umtata Rank and return.
- 7.1.1.3 Queenstown (Origin), Durban CBD (Durban Metro) (Destination) ecbrcchd138(3100HT2206LS10046151)From authorized Queenstown Rank, along N6, along R61 via Cofimvaba to Umtata, along N2 via Qumbu and Mount Frere, bypassing Kokstad, along R56 via Umzimkulu and Pietermaritzburg, along N3 to authorized Durban Rank and return.
- 7.1.1.3 Queenstown (Origin), Cape Town CBD (City of Cape Town) (Destination) ecbrcchd130(3100HT4209SS10046142)From authorized Queenstown Rank, along N6, join R61 via Cradock, join N9 via Graaff-Reinet and Uniondale, join N12 to Geoge, along N2 via Mossel Bay and Somerset West to authorized Cape Town Rank and return.
- 7.1.1.3 Queenstown (Origin), Mosselbay (Destination) ecbrcchd128(3100HT4100EE10046140)From authorized Queenstown Rank, along N6, along R61 via Cradock, join N9, along N9 via Graaff Reinet and Uniondale, join N12, along N12 to George, along N2 to authorized Mosselbay Rank and return.
- 7.1.1.3 Queenstown (Origin), Cape Town CBD (City of Cape Town) (Destination) ecbrcchd129(3100HT4209SS10046141)From authorized Queenstown Rank, along N6, join R61, join R67 via Whittlesea, join N2 via Grahamstown and Somerset West to authorized Cape Town Rank and return.
- 7.1.1.3 Queenstown (Origin), George (Destination) ecbrcchd126(3100HT41006410046137)From authorized Queenstown Rank, along N6, along R61 via Cradock, join N9, along N9 via Graaff Reinet and Uniondale, join N12, along N12 to authorized George Rank and return.
- 7.1.1.3 Queenstown (Origin), Mosselbay (Destination) ecbrcchd127(3100HT4100EE10046139)From authorized Queenstown Rank, along N6 to R61, along R61 to R67, along R67 via Whittlesea, join N2 via Grahamstown, Port Elizabeth and George to authorized Mosselbay Rank and return.

1) AOECCHLB14964 2) MBUSI ARCHIBALD JACA	3) Box 196, Tsomo, Tsomo, 5400 TSOMO TAXI
1 7611015234088	ASSOCIATION
4) not available New OL	5) 1 x 15 (Seating)
6)	Gazette Number: QTN3 (30 Aug 2018)

7.1.) Proposed List of Routes

- 7.1.1.1. Tsomo (Origin), Port Elizabeth (Destination) ecbrcchd207(3100L23100NP10046228)From Tsomo Rank, along T1, join N2 to Komga, along R63 to King Williams Town, join N2 to authorized Port Elizabeth Rank and return.
- 7.1.1.2. Tsomo (Origin), Cape Town CBD (City of Cape Town) (Destination) ecbrcchd208(3100L24209SS10046230)From Tsomo Rank, along T1, along R61, along N6 to Queenstown, along R61 via Cradock to N9, along N9 via Graaff-Reinet to Aberdeen, along R61 to Beaufort West, along N1 through Laingsburg and Paarl to authorized Cape Town Rank and return.
- 7.1.1.3. Tsomo (Origin), Johannesburg Other (Johannesburg South) (Destination) ecbrcchd209(3100L212059J10046231)From Tsomo Rank, along T1, along R61, join N6 via Queenstown, join N1 bypassing Bloemfontein via Kroonstad to authorized Johannesburg Rank and return.
- 7.1.1.4. Tsomo (Origin), Durban Metro (Destination) ecbrcchd210(3100L221004R10046232)From Tsomo Rank, along T1, along R61 via Engcobo to Umtata, along N2 via Mount Frere and Port Shepstone to authorized Durban Rank and return.
- 7.1.1.5. Tsomo (Origin), Tsomo (Destination) ecbrcchd200(3100L23100L200046220)From Tsomo Rank to Gqogqora or Ncora and return.
- 7.1.1.6. Tsomo (Origin), Cofimvaba (Destination) ecbrcchd201(3100L231003900046221)From Tsomo Rank, along T1, along R61 to Cofimvaba Rank and return.
- 7.1.1.7. Tsomo (Origin), Engcobo (Destination) ecbrcchd202(3100L231005D10046222)From Tsomo Rank, along T1, along R61 to Engcobo Rank and return.

<sup>7.1.1.)</sup> Minibus taxi-type service

1090 No. 41911

- 7.1.1.8. Tsomo (Origin), Butterworth (Destination) ecbrcchd203(3100L231002F10046223)From Tsomo Rank, along T1, join N2 to Butterworth and return.
- 7.1.1.9. Tsomo (Origin), Kentani (Destination) ecbrcchd204(3100L231009G10046224)From Tsomo Rank, along T1, join N2 to Butterworth, along gravel road to Kentani and return.
- 7.1.1.1 Tsomo (Origin), Nqamakwe AA (Mnquma Rural) (Destination) ecbrcchd205(3100L23202OK10046226)From Tsomo Rank, along T1 to Nqamakwe and return.
- 7.1.1.1 Tsomo (Origin), East London (Destination) ecbrcchd206(3100L231004U10046227)From Tsomo Rank, along T1, along N2, join Northeast Expressway to authorized East London Rank and return.

1) AOECCHLB149	64 2) LONWABO WISEMAN MKUNYANA	3) EAST BANK LOCATION, P.O. BOX 71, TSOMO, 5400
2	8805205838083	TSOMO TAXI ASSOCIATION
<ol><li>not available</li></ol>	New OL	5) 1 x 15 (Seating)
6)		Gazette Number: QTN3 (30 Aug 2018)

7.1.) Proposed List of Routes

7.1.1.) Minibus taxi-type service

7.1.1.1. Tsomo (Origin), East London (Destination) - ecbrcchd206(3100L231004U10046227)From Tsomo Rank, along T1, along N2, join Northeast Expressway to authorized East London Rank and return.

- 7.1.1.2. Tsomo (Origin), Port Elizabeth (Destination) ecbrcchd207(3100L23100NP10046228)From Tsomo Rank, along T1, join N2 to Komga, along R63 to King Williams Town, join N2 to authorized Port Elizabeth Rank and return.
- 7.1.1.3. Tsomo (Origin), Kentani (Destination) ecbrcchd204(3100L231009G10046224)From Tsomo Rank, along T1, join N2 to Butterworth, along gravel road to Kentani and return.
- 7.1.1.4. Tsomo (Origin), Nqamakwe AA (Mnquma Rural) (Destination) ecbrcchd205(3100L23202OK10046226)From Tsomo Rank, along T1 to Nqamakwe and return.
- 7.1.1.5. Tsomo (Origin), Engcobo (Destination) ecbrcchd202(3100L231005D10046222)From Tsomo Rank, along T1, along R61 to Engcobo Rank and return.
- 7.1.1.6. Tsomo (Origin), Butterworth (Destination) ecbrcchd203(3100L231002F10046223)From Tsomo Rank, along T1, join N2 to Butterworth and return.
- 7.1.1.7. Tsomo (Origin), Tsomo (Destination) ecbrcchd200(3100L23100L200046220)From Tsomo Rank to Gqogqora or Ncora and return.
- 7.1.1.8. Tsomo (Origin), Cofimvaba (Destination) ecbrcchd201(3100L231003900046221)From Tsomo Rank, along T1, along R61 to Cofimvaba Rank and return.
- 7.1.1.9. Tsomo (Origin), Durban Metro (Destination) ecbrcchd210(3100L221004R10046232)From Tsomo Rank, along T1, along R61 via Engcobo to Umtata, along N2 via Mount Frere and Port Shepstone to authorized Durban Rank and return.
- 7.1.1.1 Tsomo (Origin), Cape Town CBD (City of Cape Town) (Destination) ecbrcchd208(3100L24209SS10046230)From Tsomo Rank, along T1, along R61, along N6 to Queenstown, along R61 via Cradock to N9, along N9 via Graaff-Reinet to Aberdeen, along R61 to Beaufort West, along N1 through Laingsburg and Paarl to authorized Cape Town Rank and return.
- 7.1.1.1 Tsomo (Origin), Johannesburg Other (Johannesburg South) (Destination) ecbrcchd209(3100L212059J10046231)From Tsomo Rank, along T1, along R61, join N6 via Queenstown, join N1 bypassing Bloemfontein via Kroonstad to authorized Johannesburg Rank and return.

1) AOECCHLB14964	12) Sydney Malusi Sopaqa 7610106147084	4 3) P.O. BOX 24, L	ADY FRERE, LADY FRERE, 5410 Lady
3		Frere Taxi Asso	ciation
<ol><li>not available</li></ol>	New OL	5) 1 x 13 (Seating)	
6)		Gazette Number:	QTN3 (30 Aug 2018)

7.1.) Proposed List of Routes

7.1.1.) Minibus taxi-type service

7.1.1.1. Lady Frere AA (Lady Frere) (Origin), Lady Frere Taxi Rank (Destination) - ecbrcchd0652(3201IO30014K00199035)From

Percy, Trust, Hala No. 1 Hala No. 2 or join Secondary Road towards Indwe or unmarked gravel road via Maqashu, Ezingqolweni, Lower Ndonga, Seplan, Lubisi, Askeaton, or from Ngcuka, Ngqoko, Bengu, Lanti, Mbinzana, Luqolo, Rwantsana, Tshatshu, Nkolonga, Sikhwanqeni, Nqiningana, Bolotwa, Mpotulo, Xonxa, Kundulu, Gqebenya, Matyantya, Macibini, Mckaysnek, Dubeni, Mtsheko, or from Cacadu, Mount Arthur, Makapusi, Jojweni, Vaalbank, Zingquthu, Swartwater, Qoqodala, Tsembeyi, Buffeldorrens, Mgqukhwebe, Bankies, Mhlanga, Macubeni, Guba, Maqubela, Greyspan, Cumakala, Ngqanda to Lady Frere and return either way.

- 7.1.1.2. Lady Frere (Origin), Musina Rural (Destination) ecbrcchd0650(3100BC5100EP10199027)From Lady Frere Taxi Rank join R396 via Queenstown, join N6 via Jamestown, Aliwal North, Rouxville, Smithfield, Reddersburg, Bloemfontein, or join N8 via Kimberley, join N1 via Ventersburg, Kroonstad, or join R26 via Zastron, Wepener, join R702 vis Dewetsdorp, or join R26 via Hobhouse, Tweespruit, join R707 via Senekal, Petrustein, Helbron, Vereeniging, Meyerton, Alberton, Germiston, Boksburg, Benoni, Brakpan, Springs, Kempton Park, Tembisa, Sandton, Randburg, Krugersdorp, Randfontein, Johannesburg, Soweto, Westonaria, Carletonville, Rustenburg, or join R30 via Virginia, Welkom, Odendaalrus, Bothaville, Orkney, Stilfontein, Kleksdorp, Potchestroom, Sasolburg, Sebokeng, Vandebilpark, Lichtenburg, Swartruggens, Pretoria, or join R26 via Hobhouse, Lady Brand, Ficksburg, Fourisburg, Bethlehem, Harrismith, Vrede, Standerton, Ermelo, join N17 via Bethal, Secunda, Middelburg, join N4 via Komatipoort, or join R392 via Dordrecht, Indwe, Cala, join R56 via Elliot, Ugie, Maclear, Mount Fletcher, Matatiele, Kokstad, or join R61 via Cofimvaba, Engcobo, or join R409 via Tsomo, join N2 via Butterworth, Idutywa, Umtata, Tsolo, Qumbu, Kokstad, join R56 via Umzimkulu, Harding, Port Shepstone, Richmond, Durban, Richards Bay, Howick, Escourt, Ladysmith, or via Marikana, Britz, Garankuwa, Mabopane, Themba, Warmbath, Madimolle, Polokwane, Mokopane to Musina and return either way
- 7.1.1.3. Lady Frere (Origin), Askeaton (Emalahleni Rural) (Destination) ecbrcchd046(3100BC320AGP00046024)From authorized Lady Frere Rank, along R396 to Mkapusi, Driver's Drift and Askeaton and return.
- 7.1.1.4. Lady Frere (Origin), Bolotwa (Destination) ecbrcchd047(3100BC3100NY10046025)From authorized Lady Frere Rank, along R396, join unmarked gravel road to Bolotwa and return.
- 7.1.1.5. Lady Frere (Origin), Queenstown (Destination) ecbrcchd050(3100BC3100HT10046028)From authorized Lady Frere Rank, along R396 to authorized Queenstown Rank and return.
- 7.1.1.6. Lady Frere (Origin), King Williams Town (Destination) ecbrcchd051(3100BC31009P10046029)From authorized Lady Frere Rank, along R396 to Queenstown, along N6 to Stutterheim, along R346 to authorized King Williams Town Rank and return.
- 7.1.1.7. Lady Frere (Origin), Indwe (Destination) ecbrcchd048(3100BC31008I00046026)From authorized Lady Frere Rank, along R396, join secondary road to Indwe Rank and return.
- 7.1.1.8. Lady Frere (Origin), Cofimvaba (Destination) ecbrcchd049(3100BC31003910046027)From authorized Lady Frere Rank, along R396, join unmarked gravel road, join R61 to Cofimvaba Rank and return.
- 7.1.1.9. Lady Frere (Origin), Mosselbay (Destination) ecbrcchd058(3100BC4100EE10046036)From authorized Lady Frere Rank, along R396 to Queenstown, along N6 via Stutterheim, join R346 to King Williams Town, along N2 via Port Elizabeth and George to authorized Mosselbay Rank and return.
- 7.1.1.1 Lady Frere (Origin), Paarl (Destination) ecbrcchd059(3100BC4100GH10046037)From authorized Lady Frere Rank, along R396 to Queenstown, along N6, along R61 via Cradock, join N9 to Aberdeen, along R61 to Beaufort West, along N1 via Laingsburg to authorized Paarl Rank and return.
- 7.1.1.1 Lady Frere (Origin), Port Elizabeth (Destination) ecbrcchd056(3100BC3100NP10046034)From authorized Lady Frere Rank, along R396 to Queenstown, along N6 via Stutterheim, join R346 to King Williams Town, along N2 via Grahamstown to authorized Port Elizabeth Rank and return.
- 7.1.1.1 Lady Frere (Origin), George (Destination) ecbrcchd057(3100BC41006410046035)From authorized Lady Frere Rank, along R396 to Queenstown, along N6 via Stutterheim, join R346 to King Williams Town, along N2 via Grahamstown, Port Elizabeth and Knysna to authorized George Rank and return.
- 7.1.1.1 Lady Frere (Origin), Umtata (Destination) ecbrcchd054(3100BC3100LI10046032)From authorized Lady Frere Rank, along R396, join unmarked gravel road to R61 via Cofimvaba to authorized Umtata Rank and return.
- 7.1.1.1 Lady Frere (Origin), Sterkspruit (Destination) ecbrcchd055(3100BC3100K110046033)From authorized Lady Frere Rank, along R396 to Elliot, along R58 via Barkly East, join R392 to authorized Sterkspruit Rank and return.
- 7.1.1.1 Lady Frere (Origin), East London (Destination) ecbrcchd052(3100BC31004U10046030)From authorized Lady Frere Rank, along R396 to Queenstown, along N6, join Northeast Expressway to authorized East London Rank and return.
- 7.1.1.1 Lady Frere (Origin), Cala (Destination) ecbrcchd053(3100BC31002G10046031)From authorized Lady Frere Rank, along R396 to Cala Rank and return.
- 7.1.1.1 Lady Frere (Origin), Johannesburg Other (Johannesburg South) (Destination) -

ecbrcchd064(3100BC12059J10046042)From authorized Lady Frere Rank, along R396 to Elliot, along R58 via Barkley East to Aliwal North, along N6 to Bloemfontein, along R30 via Theunissen and Orkney to Klerksdorp, along N12 via Potchefstroom to authorized Johannesburg Rank and return.

- 7.1.1.1 Lady Frere (Origin), Durban Metro (Destination) ecbrcchd065(3100BC21004R10046043)From authorized Lady Frere Rank, along unmarked gravel road, along R61 via Cofimvaba to Umtata, along N2 via Port Shepstone to authorized Durban Rank and return.
- 7.1.1.1 Lady Frere (Origin), Welkom (Destination) ecbrcchd062(3100BC7100MF10046040)From authorized Lady Frere Rank, along R396 to Elliot, along R58 via Barkley East to Aliwal North, along N6 to Bloemfontein, along R30 via Theunissen to authorized Welkom Rank and return.
- 7.1.1.2 Lady Frere (Origin), Johannesburg Other (Johannesburg South) (Destination) ecbrcchd063(3100BC12059J10046041)From authorized Lady Frere Rank, along R396 to Elliot, along R58 via Barkley East to Aliwal North, along N6, join N1 bypassing Bloemfontein via Kroonstad and Vanderbijlpark to authorized Johannesburg Rank and return.
- 7.1.1.2 Lady Frere (Origin), Cape Town CBD (City of Cape Town) (Destination) ecbrcchd060(3100BC4209SS10046038)From authorized Lady Frere Rank, along R396 to Queenstown, along N6 via Stutterheim, join R346 to King Williams Town, along N2 via Port Elizabeth, Mosselbay and Somerset West to authorized Cape Town Rank and return.
- 7.1.1.2 Lady Frere (Origin), Cape Town CBD (City of Cape Town) (Destination) ecbrcchd061(3100BC4209SS10046039)From authorized Lady Frere Rank, along R396 to Queenstown, along N6, along R61 via Cradock, join N9 to Aberdeen, along R61 to Beaufort West, along N1 via Laingsburg and Paarl to authorized Cape Town Rank and return.
- 7.1.1.2 Lady Frere Taxi Rank (Origin), Cape Town Taxi Rank(Cape Town) (Destination) ecbrcchd0651(30014K4000WB10199034)From Lady Frere Taxi Rank join R396 via Queenstown, join R61 via Tarkastad, Cradock, join N9 via GraafF-Reinet, Aberdeen, or join N6 via Cartcath, Stuttereim, King William's Town, Bisho, East London, join R72 via Port Alfred, Alexandria, or join R61 via Beafort West, join N1 via Lainsburg, Worcester, Wellington, Paarl, Durbanville, Bellville, Milnerton, Kraaifontein, Kuilsriver, Stellenbosch, or join R67 via Whittlesea, Fort Beaufort, Grahamstown, join N2 via Port Elizabeth, Humansdorp, Plettenberg Bay, Knysna, Wilderness, George, Mosselbay, Riversdale, Heidelberg, Swellendam, join R60 via Montagu, or join R318 via Ashton, Villiersdorp, join N2 via Caledon, Cansbaai, Hermanus, Grabouw, Somerset West, Strand, or join R397 via Molteno, Burgersdorp, Bethulie, join R56 via Stynsburg, Middelburg, Hanover, De Aar, Britstown, Upington, Springbok, Malmersbury, Houtbay, Simonstown, or join N9 via Arbedeen, Willowmore, Uniondale, join N12 via Oudshoorn, join R62 via Ladysmith or via Ceres, Wellington, Boland Areas, Khayelitsha, Nyanga, Phillipi, Langa to Cape Town and return either way.

1) AOECCHLB14965 2) ATHENKOSI NCALO 9312265597088	3) P.O. BOX 24, LADY FRERE, LADY FRERE, 5410 Lady
5	Frere Taxi Association
4) not available New OL	5) 1 x 15 (Seating)
6)	Gazette Number: QTN3 (30 Aug 2018)

7.1.) Proposed List of Routes

7.1.1.) Minibus taxi-type service

7.1.1.1. Lady Frere Taxi Rank (Origin), Cape Town Taxi Rank(Cape Town) (Destination) -

ecbrcchd0651(30014K4000WB10199034)From Lady Frere Taxi Rank join R396 via Queenstown, join R61 via Tarkastad, Cradock, join N9 via GraafF-Reinet, Aberdeen, or join N6 via Cartcath, Stuttereim, King William's Town, Bisho, East London, join R72 via Port Alfred, Alexandria, or join R61 via Beafort West, join N1 via Lainsburg, Worcester, Wellington, Paarl, Durbanville, Bellville, Milnerton, Kraaifontein, Kuilsriver, Stellenbosch, or join R67 via Whittlesea, Fort Beaufort, Grahamstown, join N2 via Port Elizabeth, Humansdorp, Plettenberg Bay, Knysna, Wilderness, George, Mosselbay, Riversdale, Heidelberg, Swellendam, join R60 via Montagu, or join R318 via Ashton, Villiersdorp, join N2 via Caledon, Cansbaai, Hermanus, Grabouw, Somerset West, Strand, or join R397 via Molteno, Burgersdorp, Bethulie, join R56 via Stynsburg, Middelburg, Hanover, De Aar, Britstown, Upington, Springbok, Malmersbury, Houtbay, Simonstown, or join N9 via Arbedeen, Willowmore, Uniondale, join N12 via Oudshoorn, join R62 via Ladysmith or via Ceres, Wellington, Boland Areas, Khayelitsha, Nyanga, Phillipi, Langa to Cape Town and return either way.

7.1.1.2. Lady Frere (Origin), Musina Rural (Destination) - ecbrcchd0650(3100BC5100EP10199027)From Lady Frere Taxi Rank join R396 via Queenstown, join N6 via Jamestown, Aliwal North, Rouxville, Smithfield, Reddersburg, Bloemfontein, or join N8 via Kimberley, join N1 via Ventersburg, Kroonstad, or join R26 via Zastron, Wepener, join R702 vis Dewetsdorp, or join R26 via Hobhouse, Tweespruit, join R707 via Senekal, Petrustein, Helbron, Vereeniging, Meyerton, Alberton, Germiston, Boksburg, Benoni, Brakpan, Springs, Kempton Park, Tembisa, Sandton, Randburg, Krugersdorp, Randfontein, Johannesburg, Soweto, Westonaria, Carletonville, Rustenburg, or join R30 via Virginia, Welkom, Odendaalrus, Bothaville, Orkney, Stilfontein, Kleksdorp, Potchestroom, Sasolburg, Sebokeng, Vandebilpark, Lichtenburg, Swartruggens, Pretoria, or join R16 via Hobhouse, Lady Brand, Ficksburg, Fourisburg, Bethlehem, Harrismith, Vrede, Standerton, Ermelo, join N17 via Bethal, Secunda, Middelburg, join N4 via Komatipoort, or join R392 via Dordrecht, Indwe, Cala, join R56 via Elliot, Ugie, Maclear, Mount Fletcher, Matatiele, Kokstad, or join R61 via Cofimvaba, Engcobo, or join R409 via Tsomo, join N2 via Butterworth, Idutywa, Umtata, Tsolo, Qumbu, Kokstad, join R56 via Umzimkulu,

Harding, Port Shepstone, Richmond, Durban, Richards Bay, Howick, Escourt, Ladysmith, or via Marikana, Britz, Garankuwa, Mabopane, Themba, Warmbath, Madimolle, Polokwane, Mokopane to Musina and return either way

- 7.1.1.3. Lady Frere AA (Lady Frere) (Origin), Lady Frere Taxi Rank (Destination) ecbrcchd0652(3201IO30014K00199035)From Percy, Trust, Hala No. 1 Hala No. 2 or join Secondary Road towards Indwe or unmarked gravel road via Maqashu, Ezingqolweni, Lower Ndonga, Seplan, Lubisi, Askeaton, or from Ngcuka, Ngqoko, Bengu, Lanti, Mbinzana, Luqolo, Rwantsana, Tshatshu, Nkolonga, Sikhwanqeni, Nqiningana, Bolotwa, Mpotulo, Xonxa, Kundulu, Gqebenya, Matyantya, Macibini, Mckaysnek, Dubeni, Mtsheko, or from Cacadu, Mount Arthur, Makapusi, Jojweni, Vaalbank, Zingquthu, Swartwater, Qoqodala, Tsembeyi, Buffeldorrens, Mgqukhwebe, Bankies, Mhlanga, Macubeni, Guba, Maqubela, Greyspan, Cumakala, Ngqanda to Lady Frere and return either way.
- 7.1.1.4. Lady Frere (Origin), Durban Metro (Destination) ecbrcchd065(3100BC21004R10046043)From authorized Lady Frere Rank, along unmarked gravel road, along R61 via Cofimvaba to Umtata, along N2 via Port Shepstone to authorized Durban Rank and return.
- 7.1.1.5. Lady Frere (Origin), Johannesburg Other (Johannesburg South) (Destination) ecbrcchd064(3100BC12059J10046042)From authorized Lady Frere Rank, along R396 to Elliot, along R58 via Barkley East to Aliwal North, along N6 to Bloemfontein, along R30 via Theunissen and Orkney to Klerksdorp, along N12 via Potchefstroom to authorized Johannesburg Rank and return.
- 7.1.1.6. Lady Frere (Origin), Cape Town CBD (City of Cape Town) (Destination) ecbrcchd061(3100BC4209SS10046039)From authorized Lady Frere Rank, along R396 to Queenstown, along N6, along R61 via Cradock, join N9 to Aberdeen, along R61 to Beaufort West, along N1 via Laingsburg and Paarl to authorized Cape Town Rank and return.
- 7.1.1.7. Lady Frere (Origin), Welkom (Destination) ecbrcchd062(3100BC7100MF10046040)From authorized Lady Frere Rank, along R396 to Elliot, along R58 via Barkley East to Aliwal North, along N6 to Bloemfontein, along R30 via Theunissen to authorized Welkom Rank and return.
- 7.1.1.8. Lady Frere (Origin), Johannesburg Other (Johannesburg South) (Destination) ecbrcchd063(3100BC12059J10046041)From authorized Lady Frere Rank, along R396 to Elliot, along R58 via Barkley East to Aliwal North, along N6, join N1 bypassing Bloemfontein via Kroonstad and Vanderbijlpark to authorized Johannesburg Rank and return.
- 7.1.1.9. Lady Frere (Origin), Cape Town CBD (City of Cape Town) (Destination) ecbrcchd060(3100BC4209SS10046038)From authorized Lady Frere Rank, along R396 to Queenstown, along N6 via Stutterheim, join R346 to King Williams Town, along N2 via Port Elizabeth, Mosselbay and Somerset West to authorized Cape Town Rank and return.
- 7.1.1.1 Lady Frere (Origin), Mosselbay (Destination) ecbrcchd058(3100BC4100EE10046036)From authorized Lady Frere Rank, along R396 to Queenstown, along N6 via Stutterheim, join R346 to King Williams Town, along N2 via Port Elizabeth and George to authorized Mosselbay Rank and return.
- 7.1.1.1 Lady Frere (Origin), Paarl (Destination) ecbrcchd059(3100BC4100GH10046037)From authorized Lady Frere Rank, along R396 to Queenstown, along N6, along R61 via Cradock, join N9 to Aberdeen, along R61 to Beaufort West, along N1 via Laingsburg to authorized Paarl Rank and return.
- 7.1.1.1 Lady Frere (Origin), George (Destination) ecbrcchd057(3100BC41006410046035)From authorized Lady Frere Rank, along R396 to Queenstown, along N6 via Stutterheim, join R346 to King Williams Town, along N2 via Grahamstown, Port Elizabeth and Knysna to authorized George Rank and return.
- 7.1.1.1 Lady Frere (Origin), Port Elizabeth (Destination) ecbrcchd056(3100BC3100NP10046034)From authorized Lady Frere Rank, along R396 to Queenstown, along N6 via Stutterheim, join R346 to King Williams Town, along N2 via Grahamstown to authorized Port Elizabeth Rank and return.
- 7.1.1.1 Lady Frere (Origin), Cala (Destination) ecbrcchd053(3100BC31002G10046031)From authorized Lady Frere Rank, along R396 to Cala Rank and return.
- 7.1.1.1 Lady Frere (Origin), Umtata (Destination) ecbrcchd054(3100BC3100LI10046032)From authorized Lady Frere Rank, along R396, join unmarked gravel road to R61 via Cofimvaba to authorized Umtata Rank and return.
- 7.1.1.1 Lady Frere (Origin), Sterkspruit (Destination) ecbrcchd055(3100BC3100K110046033)From authorized Lady Frere Rank, along R396 to Elliot, along R58 via Barkly East, join R392 to authorized Sterkspruit Rank and return.
- 7.1.1.1 Lady Frere (Origin), East London (Destination) ecbrcchd052(3100BC31004U10046030)From authorized Lady Frere Rank, along R396 to Queenstown, along N6, join Northeast Expressway to authorized East London Rank and return.
- 7.1.1.1 Lady Frere (Origin), Queenstown (Destination) ecbrcchd050(3100BC3100HT10046028)From authorized Lady Frere Rank, along R396 to authorized Queenstown Rank and return.
- 7.1.1.1 Lady Frere (Origin), King Williams Town (Destination) ecbrcchd051(3100BC31009P10046029)From authorized Lady

Frere Rank, along R396 to Queenstown, along N6 to Stutterheim, along R346 to authorized King Williams Town Rank and return.

- 7.1.1.2 Lady Frere (Origin), Cofimvaba (Destination) ecbrcchd049(3100BC31003910046027)From authorized Lady Frere Rank, along R396, join unmarked gravel road, join R61 to Cofimvaba Rank and return.
- 7.1.1.2 Lady Frere (Origin), Indwe (Destination) ecbrcchd048(3100BC31008I00046026)From authorized Lady Frere Rank, along R396, join secondary road to Indwe Rank and return.
- 7.1.1.2 Lady Frere (Origin), Askeaton (Emalahleni Rural) (Destination) ecbrcchd046(3100BC320AGP00046024)From authorized Lady Frere Rank, along R396 to Mkapusi, Driver's Drift and Askeaton and return.
- 7.1.1.2 Lady Frere (Origin), Bolotwa (Destination) ecbrcchd047(3100BC3100NY10046025)From authorized Lady Frere Rank, along R396, join unmarked gravel road to Bolotwa and return.

1)	AOECCHLB14969	2) L.L. QONGQO 6010195871085	3) P.O. BOX 96, c	ofimvaba, 5050 United Engcobo Taxi
	8		Association	
4)	not available	New OL	5) 1 x 15 (Seating)	)
6)			Gazette Number:	QTN3 (30 Aug 2018)

7.1.) Proposed List of Routes

- 7.1.1.) Minibus taxi-type service
- 7.1.1.1. Engcobo (Origin), Cape Town CBD (City of Cape Town) (Destination) ecbrcchd240(31005D4209SS10047012)From Ngcobo taxi rank join R61 to Umthatha via Mqanduli, join N2 to Idutywa, Butterworth, East London, King Williams'town, Grahamstown, Port Elizabeth, Cape Town and return.
- 7.1.1.2. Engcobo (Origin), Bizana (Destination) ecbrcchd241(31005D31001F10047013)From Ngcobo taxi rank join R61 to Umthatha Lebode, Ngqeleni, Port St Johns, Flagstaff, Bizana and return
- 7.1.1.3. Engcobo (Origin), Paarl (Destination) ecbrcchd239(31005D4100GH10047011)From Ngcobo taxi rank join R61 to Tsomo, Cofimvaba, Queenstown, Tarkatad, Cradock, Graafreinet, Arbedeen, Beaufort West, Lynsburg, Toiseriver, Wocester, Paarl and return
- 7.1.1.4. Engcobo (Origin), Kokstad (Destination) ecbrcchd238(31005D21009Z10047010)Passengers and their personal effects from Ngcobo join R61 to Umthatha join N2 to Tsolo, Qumbu, Mt'Frere, Mt' Ayliff, Kokstad, Mgababa and return
- 7.1.1.5. Engcobo (Origin), Cape Town Taxi Rank(Cape Town) (Destination) ecbrcchd2441(31005D4000WB10200558)From Engcobo Taxi Rank via Tsomo, Cofimvaba, Queenstown, take R61 via Tarkastad, Cradock join Graaff-Reinet, Aberdeen, Bloemfontein, Leeu-Gamka, Laingsburg, Toiseriver, Worcester, Paarl take N6 via Cathcart, Stutterheim, King William's Town, East London, Port Alfred, Alexandria, or join R67 via Whittlesea, Fort Beaufort, Grahamstown, join N2 via Port Elizabeth, Humansdorp, Plettenberg bay, Knysna, Wilderness, George, Mosselbay, Riversdale, Heideberg, Swellendam via Montagu or join R72 via Durbanville, Bellville, Milnerton, Kraaifontein, Kuilsriver, Stellenbosch join N2 via Caledon, Campsbay, Grabouw, Somerset west, Strand or join R397 via Molteno, Burgersdorp, Bethuli, Steynsberg, Middleburg or join N9 via Willowmore, Uniondale join N12 via Oudtshoorn, join R62 via Ladysmith, via Ceres, Wellington, Boland area, Khayelitsha, Nyanga, Phillipi, Langa to Cape Town and return either way.
- 7.1.1.6. Engcobo (Origin), JOHANNESBURG PARK CITY MAIN TAXI RANK (Destination) ecbrcchd2442(31005D1001S010200559)From Engcobo via Elliot, Barkly East, Lady Grey, Sterkspruit, Zastron, Wepener, Hobhouse, Tweespruit, Verkeerdevlei, join N1 via Lady Brand, Clocolan, Wellington, Senekal, Heilbron, Sasolburg, Vereeniging, Natalspruit, Germiston, Voslorus, Daveyton, Witbank or via Indwe, Dordrecht, Jamestown, Aliwal North, Rouxville, Smithfield, Redersburg, Bloemfontein, join N1 via Wynburg, Ventersburg, Kroonstad, Pretoria, Polokwane, or via Brandfort, Theunissen, Welkom, Virginia, Orkney, Klerksdorp, Ventersdorp, Rustenburg, Northern, Thabazimbi, Liphalele, or via Parys, Fochville Carletonville to Johannesburg and return either way
- 7.1.1.7. Engcobo (Origin), Durban Taxi Rank (Destination) ecbrcchd2440(31005D20018410200557)From Engcobo Taxi Rang towards Mqanduli via Idutywa, Port St Johns, Lusikisiki, Flagstaff, Bizana, Port Edward or via Bulwa, Underberg, Bethlehem, Villiers, Standerton or towards Umtata via Tsolo Qumbu, Mount Frere, Mount Ayliff, Kokstad, Umzimkulu, Ixopo, Pietermaritzburg or via Portshepston to Durban and return either way.
- 7.1.1.8. Engcobo (Origin), Welkom (Via Point 1), Rustenburg (Via Point 2), Klerksdorp (Destination) ecbrcchd244(31005D61009S10047016)From Ngcobo taxi rank join R30 to Welkom, Rusternburg, Klerksdorp and return on the same route
- 7.1.1.9. Engcobo (Origin), Pietermaritzburg (PMB/Msunduzi) (Destination) ecbrcchd243(31005D22068T10047015)From Ngcobo taxi rank join R61 to Umthatha join N2 to Umzimkhulu join R56 to Matatiele, Mt'Fletcher, Ixhopo, Richmond, Pietermaritzburg and return

7.1.1.1 Engcobo (Origin), Pretoria (Destination) - ecbrcchd242(31005D1100HM10047014)From Ngcobo taxi rank join N1 to Bloemfontein, Germiston, Johannesburg, Pretoria and return.

1) AOECCHLB1497 5	'9 2) M. Mpafa 6802056493086	<ol> <li>P.O Box 74, Englobo, Englobo, 5050 United Engcobo Taxi Association</li> </ol>
4) not available	New OL	5) 1 x 6 (Seating)
6)		Gazette Number: QTN3 (30 Aug 2018)

7.1.) Proposed List of Routes

- 7.1.1.) Minibus taxi-type service
- 7.1.1.1. Engcobo (Origin), Pretoria (Destination) ecbrcchd242(31005D1100HM10047014)From Ngcobo taxi rank join N1 to Bloemfontein, Germiston, Johannesburg, Pretoria and return.
- 7.1.1.2. Engcobo (Origin), Pietermaritzburg (PMB/Msunduzi) (Destination) ecbrcchd243(31005D22068T10047015)From Ngcobo taxi rank join R61 to Umthatha join N2 to Umzimkhulu join R56 to Matatiele, Mt'Fletcher, Ixhopo, Richmond, Pietermaritzburg and return
- 7.1.1.3. Engcobo (Origin), Welkom (Via Point 1), Rustenburg (Via Point 2), Klerksdorp (Destination) ecbrcchd244(31005D61009S10047016)From Ngcobo taxi rank join R30 to Welkom, Rusternburg, Klerksdorp and return on the same route
- 7.1.1.4. Engcobo (Origin), Durban Taxi Rank (Destination) ecbrcchd2440(31005D20018410200557)From Engcobo Taxi Rang towards Mqanduli via Idutywa, Port St Johns, Lusikisiki, Flagstaff, Bizana, Port Edward or via Bulwa, Underberg, Bethlehem, Villiers, Standerton or towards Umtata via Tsolo Qumbu, Mount Frere, Mount Ayliff, Kokstad, Umzimkulu, Ixopo, Pietermaritzburg or via Portshepston to Durban and return either way.
- 7.1.1.5. Engcobo (Origin), JOHANNESBURG PARK CITY MAIN TAXI RANK (Destination) ecbrcchd2442(31005D1001S010200559)From Engcobo via Elliot, Barkly East, Lady Grey, Sterkspruit, Zastron, Wepener, Hobhouse, Tweespruit, Verkeerdevlei, join N1 via Lady Brand, Clocolan, Wellington, Senekal, Heilbron, Sasolburg, Vereeniging, Natalspruit, Germiston, Voslorus, Daveyton, Witbank or via Indwe, Dordrecht, Jamestown, Aliwal North, Rouxville, Smithfield, Redersburg, Bloemfontein, join N1 via Wynburg, Ventersburg, Kroonstad, Pretoria, Polokwane, or via Brandfort, Theunissen, Welkom, Virginia, Orkney, Klerksdorp, Ventersdorp, Rustenburg, Northern, Thabazimbi, Liphalele, or via Parys, Fochville Carletonville to Johannesburg and return either way
- 7.1.1.6. Engcobo (Origin), Cape Town Taxi Rank(Cape Town) (Destination) ecbrcchd2441(31005D4000WB10200558)From Engcobo Taxi Rank via Tsomo, Cofimvaba, Queenstown, take R61 via Tarkastad, Cradock join Graaff-Reinet, Aberdeen, Bloemfontein, Leeu-Gamka, Laingsburg, Toiseriver, Worcester, Paarl take N6 via Cathcart, Stutterheim, King William's Town, East London, Port Alfred, Alexandria, or join R67 via Whittlesea, Fort Beaufort, Grahamstown, join N2 via Port Elizabeth, Humansdorp, Plettenberg bay, Knysna, Wilderness, George, Mosselbay, Riversdale, Heideberg, Swellendam via Montagu or join R72 via Durbanville, Bellville, Milnerton, Kraaifontein, Kuilsriver, Stellenbosch join N2 via Caledon, Campsbay, Grabouw, Somerset west, Strand or join R397 via Molteno, Burgersdorp, Bethuli, Steynsberg, Middleburg or join N9 via Willowmore, Uniondale join N12 via Oudtshoorn, join R62 via Ladysmith, via Ceres, Wellington, Boland area, Khayelitsha, Nyanga, Phillipi, Langa to Cape Town and return either way.
- 7.1.1.7. Engcobo (Origin), Paarl (Destination) ecbrcchd239(31005D4100GH10047011)From Ngcobo taxi rank join R61 to Tsomo, Cofimvaba, Queenstown, Tarkatad, Cradock, Graafreinet, Arbedeen, Beaufort West, Lynsburg, Toiseriver, Wocester, Paarl and return
- 7.1.1.8. Engcobo (Origin), Bizana (Destination) ecbrcchd241(31005D31001F10047013)From Ngcobo taxi rank join R61 to Umthatha Lebode, Ngqeleni, Port St Johns, Flagstaff, Bizana and return
- 7.1.1.9. Engcobo (Origin), Cape Town CBD (City of Cape Town) (Destination) ecbrcchd240(31005D4209SS10047012)From Ngcobo taxi rank join R61 to Umthatha via Mqanduli, join N2 to Idutywa, Butterworth, East London, King Williams'town, Grahamstown, Port Elizabeth, Cape Town and return.
- 7.1.1.1 Engcobo (Origin), Kokstad (Destination) ecbrcchd238(31005D21009Z10047010)Passengers and their personal effects from Ngcobo join R61 to Umthatha join N2 to Tsolo, Qumbu, Mt'Frere, Mt' Ayliff, Kokstad, Mgababa and return

1) AOECCHLB14	982 2) . PEYIS TRADING AND PROJECTS	3) 95 HONEY STR., QUEENSTOWN, 5320
4	Z090434550018	
<ol><li>not available</li></ol>	New OL	5) 1 x 32 (Seating)
6)		Gazette Number: QTN3 (30 Aug 2018)

7.1.) Proposed List of Routes

## 7.1.1.) Charter service

7.1.1.1. Queenstown (Origin), Queenstown (Destination) - ecbrcchdchar007(3100HT3100HT00133837)The conveyence of persons and their personal effects on pre-arranged trips from Queenstown to points within RSA and return with the same

1) AOECCHLB149822) A PEYI 7611245633083 6	3) NO. 29 DAHLIA STREET, ALOEVALE, QUEENSTOWN, 5320 QUEENSTOWN UNCEDO TAXI ASSOCIATION
<ul><li>4) not available New OL</li><li>6)</li></ul>	5) 1 x 21 (Seating) Gazette Number: QTN3 (30 Aug 2018)
<ul><li>7.1.) Proposed List of Routes</li><li>7.1.1.) Minibus taxi-type service</li></ul>	

7.1.1.1. Queenstown Taxi Rank (Origin), Witbank (Destination) - ecbrcchd1396(30012K8100MX10219233)From Queenstown taxi rank, along N6 via Jamestown, Aliwal North, Rouxvile, join Smithfield, Reddersburg, Bloemfontein, drop and pickup at Baston Square taxi or join N8 via Kimberly, join N1 via Ventersburg, Kroonstad, or join R26 via Zastron, Wepener, join N1 via Ventersburg, Kroonstad, or join R26 via Zastron, Wepener, join R702 via Dewersdorp, or via Brandford, Theunissen, join R30 via Virginia, Welkom, Odendaalsrus, Bothaville, Orkney, Stillfontein, Klerksdorp, Ventersdorp, Rustenburg, or via Potchefstroom, Sasolburg, Sebokeng, Vanderbylpark, Litchenburg, Swartruggen, or take R26 via Hobhouse, LadyBrand, Ficksburg, Bethlehem, Harrismith, Vrede, Standerton, Ermelo, take N17, via Batplas, Barberton, Bethal, Secunda drop and pickup at Secunda taxi rank, join R35 via Middleburg, Nelsprui, or join R26 via, Hobhouse, Tweespruit, join R705 via Senekal, Petrustein, Helbron, Vereeniging, Meyerton, Alberton, Germiston, Boksburg, Benoni, Brakpan, Springs, Kempton Park, Tembisa, Sandton, Randburg, Krugersdorp, Roodepoort, Randfontein, Johannesburg, drop and pickup, at Park Station, Soweto, Bekkersdaal, Carltonvile, Rustenburg, Marikana, Brits, Garankuwa, Mabopane, Temba, Warmbath, Modimolle, Polokwane, Musina, or join N4 via Komatipoort to Witbank Ulda Road taxi rank drop and pickup and return on the same route

- 7.1.1.2. Queenstown Taxi Rank (Origin), Umtata Main Rank (Destination) ecbrcchd1394(30012K30014B10219230)From Queenstown taxi rank along N6 join R61 via Cofimvaba, join Tsomo Road, via Ngqamakwe to Ndabakazi junction join N2 via Butterworth, Idutywa to Umtata taxi rank and back on the same route
- 7.1.1.3. Queenstown Taxi Rank (Origin), Bloemfontein (Destination) ecbrcchd1395(30012K71001G10219231)From Queenstown taxi rank along N6 via Jamestown, Aliwal Noth Rouxville ,Smithfield ,Reddersburg to Bloemfontein Bastioin Square taxi rank drop and pickup and return on the same route
- 7.1.1.4. Queenstown Taxi Rank (Origin), Durban Taxi Rank (Destination) ecbrcchd1392(30012K20018410219227)From Queenstown taxi rank along N6 join R396 via Lsdy Frere,Cala, join R56 via Elliot,Ugie, Maclear, Mt.Fletcher Matatiele, Cederville,Kokstad,join R56 via UMzimkhulu,Harding,Port Shepstone,Richmond and Durban,Brook street taxi rank drop and pickup and return on the same route
- 7.1.1.5. Queenstown Taxi Rank (Origin), Upington Taxi Rank (Destination) ecbrcchd1393(30012K9001BT10219229)From Queenstown taxi rank along N6 join R56 via Sterkstroom, Molteno,Steynsburg, middleburg, Colesburg,turn to Hannover, De-Aar, Brixtown, Prieska,Grobelaar Shoop to Uppington taxi rank or along N6 join R61 via Tarkastad,Cradock Middleburg,Colesburg to Uppington taxi rank and return on the same route
- 7.1.1.6. Queenstown Taxi Rank (Origin), Cala (Destination) ecbrcchd1390(30012K31002G10219225)From authorised Queenstown taxi rank along N6 join R396 via Lady Frere to Cala taxi rank Mtata road drop and pickup and return on the same route
- 7.1.1.7. Queenstown Taxi Rank (Origin), Cape Town Taxi Rank(Cape Town) (Destination) ecbrcchd1391(30012K4000WB10219226)From authorised Queenstown taxi rank join R61 via Tarkastad,Cradock,join N9 via Graaf-Reinet,Aberdeen,turn right and join R61 via Beaufort West,join N1 via Laingsburg,Worcester, Wellington,Paarl,Durbanville,Milnerton,Kraaifontein,Kuilsriver,Stellenbosch,or via Fort Beaufort,Grahamstown,on N2,via Port Elizaneth,Humansdorp,Plettenbergbay,Swellendam,join Wilderness,Geoge,Mosselbay,riverdale,Heidelberg,Swellendam,join,R318 via Montagu,Robertson,Aston, Villiersdorp,Caledon,join N2 via Cansbaai, Hermanus, Grabouw,Somerset West,Strand,Ceres,Wellington,Bolalnd areas, Khayelitsha taxi rank drop and pickup,Nyanga taxi rank drop Phillip taxi rank drop,Langa taxi rank drop or join R367 via Molteno,Burgersdorp,Bethuli,join N1 via Richmond,Middleburg join N10 via Hannover,De Aar,Beaufort West to Cape Town Down Station drop and pickup and return on the same route or from ?Queenstown taxi rand alongN6 via Stutterhem join R346 to King Williamstown, along N2 via Port Elizabeth,Mosselbay and Mosselbay and Somerset West to Cape Town Down Station taxi rank drop and pickup and return on the same route
- 7.1.1.8. Queenstown (Origin), Lady Frere (Destination) ecbrcchd119(3100HT3100BC10046130)From authorized Queenstown Rank, along N6, join R396 to authorized Lady Frere Rank and return.
- 7.1.1.9. Queenstown (Origin), Dordrecht (Destination) ecbrcchd120(3100HT31004H10046131)From authorized Queenstown

Rank, along R392 to authorized Dordrecht Rank and return.

- 7.1.1.1 Queenstown (Origin), Sterkstroom (Destination) ecbrcchd121(3100HT3100K210046132)From authorized Queenstown Rank, along N6, join R56 to authorized Sterkstroom Rank and return.
- 7.1.1.1 Queenstown (Origin), Steynsburg (Destination) ecbrcchd122(3100HT3100K310046133)From authorized Queenstown Rank, along N6, join R56 via Molteno to authorized Steynsburg Rank and return.
- 7.1.1.1 Queenstown (Origin), Burgersdorp (Destination) ecbrcchd123(3100HT31002C10046134)From authorized Queenstown Rank, along N6, join R56 to Molteno, along R397 to authorized Burgersdorp Rank and return.
- 7.1.1.1 Queenstown (Origin), Port Elizabeth (Destination) ecbrcchd124(3100HT3100NP10046135)From authorized Queenstown Rank, along N6 to R61, along R61 to R67, along R67 via Whittlesea, join N2 via Grahamstown to authorized Port Elizabeth Rank and return.
- 7.1.1.1 Queenstown (Origin), George (Destination) ecbrcchd125(3100HT41006410046136)From authorized Queenstown Rank, along N6 to R61, along R61 to R67, along R67 via Whittlesea, join N2 via Grahamstown, Port Elizabeth and Knysna to authorized George Rank and return.
- 7.1.1.1 Queenstown (Origin), George (Destination) ecbrcchd126(3100HT41006410046137)From authorized Queenstown Rank, along N6, along R61 via Cradock, join N9, along N9 via Graaff Reinet and Uniondale, join N12, along N12 to authorized George Rank and return.
- 7.1.1.1 Queenstown (Origin), Ilinge (Queenstown) (Destination) ecbrcchd109(3100HT320AGM00046120)From authorized Queenstown rank, along N6 to Lessyton, Ezibeleni and Ilinge and return.
- 7.1.1.1 Queenstown (Origin), Thornhill (Tsolwana Rural) (Destination) ecbrcchd110(3100HT3200IJ10046121)From authorized Queenstown Rank, along R61 to Thornhill Rank and return.
- 7.1.1.1 Queenstown (Origin), Mdantsane (East London) (Destination) ecbrcchd117(3100HT3204IW10046128)From authorized Queenstown Rank, along N6 to Stutterheim, join R346 to King Williams Town, along N2 to authorized Mdantsane Rank and return.
- 7.1.1.1 Queenstown (Origin), East London (Destination) ecbrcchd118(3100HT31004U10046129)From authorized Queenstown Rank, along N6 via Stutterheim, join Northeast Expressway, along Fitzpatrick Road to authorized East London Rank and return.
- 7.1.1.2 Queenstown (Origin), Butterworth (Destination) ecbrcchd113(3100HT31002F10046124)From authorized Queenstown Rank, along N6, along R61, join Tsomo Raod via Nqamakwe to Ndabakazi junction, join N2 to authorized Butterworth Rank and return.
- 7.1.1.2 Queenstown (Origin), Tarkastad (Destination) ecbrcchd114(3100HT3100KJ10046125)From authorized Queenstown Rank, along R61 to Tarkastad and return.
- 7.1.1.2 Queenstown (Origin), Cradock (Destination) ecbrcchd115(3100HT31003H10046126)From authorized Queenstown Rank, along R61 via Tarkastad to Cradock and return.
- 7.1.1.2 Queenstown (Origin), King Williams Town (Destination) ecbrcchd116(3100HT31009P10046127)From authorized Queenstown Rank, along N6 to Stutterheim, join R346 to authorized King Williams Town Rank and return.
- 7.1.1.2 Queenstown (Origin), Whittlesea/Sada (Destination) ecbrcchd111(3100HT3100MO00046122)From authorized Queenstown Rank, along N6, join R67 to authorized Whittlesea Rank and return.
- 7.1.1.2 Queenstown (Origin), Cofimvaba (Destination) ecbrcchd112(3100HT31003910046123)From authorized Queenstown Rank, along N6, join R61 to Cofimvaba Rank and return.
- 7.1.1.2 Queenstown (Origin), Queenstown (Destination) ecbrcchd108(3100HT3100HT00046119)From authorized Queenstown Rank, along Victoria Road to Mlungisi and return.
- 7.1.1.2 Queenstown (Origin), Mosselbay (Destination) ecbrcchd127(3100HT4100EE10046139)From authorized Queenstown Rank, along N6 to R61, along R61 to R67, along R67 via Whittlesea, join N2 via Grahamstown, Port Elizabeth and George to authorized Mosselbay Rank and return.
- 7.1.1.2 Queenstown (Origin), Mosselbay (Destination) ecbrcchd128(3100HT4100EE10046140)From authorized Queenstown Rank, along N6, along R61 via Cradock, join N9, along N9 via Graaff Reinet and Uniondale, join N12, along N12 to George, along N2 to authorized Mosselbay Rank and return.
- 7.1.1.2 Queenstown (Origin), Cape Town CBD (City of Cape Town) (Destination) ecbrcchd129(3100HT4209SS10046141)From authorized Queenstown Rank, along N6, join R61, join R67 via Whittlesea, join N2 via Grahamstown and Somerset West

to authorized Cape Town Rank and return.

- 7.1.1.3 Queenstown (Origin), Cape Town CBD (City of Cape Town) (Destination) ecbrcchd130(3100HT4209SS10046142)From authorized Queenstown Rank, along N6, join R61 via Cradock, join N9 via Graaff-Reinet and Uniondale, join N12 to Geoge, along N2 via Mossel Bay and Somerset West to authorized Cape Town Rank and return.
- 7.1.1.3 Queenstown (Origin), Cape Town CBD (City of Cape Town) (Destination) ecbrcchd131(3100HT4209SS10046143)From authorized Queenstown Rank, along N6, join R61 via Cradock, join N9 to Aberdeen, along R61 to Beaufort West, along N1 via Laingsburg and Paarl to authorized Cape Town Rank and return.
- 7.1.1.3 Queenstown (Origin), Sterkspruit (Destination) ecbrcchd132(3100HT3100K110046144)From authorized Queenstown Rank, along N6 via Jamestown to Aliwal North, along R58, along R392 via Herschel to authorized Sterkspruit Rank and return.
- 7.1.1.3 Queenstown (Origin), Welkom (Destination) ecbrcchd133(3100HT7100MF10046145)From authorized Queenstown Rank, along N6 via Aliwal North to Bloemfontein, along R30 via Theunissen to authorized Welkom Rank and return.
- 7.1.1.3 Queenstown (Origin), Johannesburg Other (Johannesburg South) (Destination) ecbrcchd134(3100HT12059J10046147)From authorized Queenstown Rank, along N6 via Aliwal North and Smithfield, join the N1 and bypass Bloemfontein, along N1 via Kroonstad and the Kroonval Toll Gate to authorized Johannesburg Rank and return.
- 7.1.1.3 Queenstown (Origin), Umtata (Destination) ecbrcchd137(3100HT3100LI10046150)From authorized Queenstown Rank, along N6, along R61 via Cofimvaba and Engcobo to authorized Umtata Rank and return.
- 7.1.1.3 Queenstown (Origin), Durban CBD (Durban Metro) (Destination) ecbrcchd138(3100HT2206LS10046151)From authorized Queenstown Rank, along N6, along R61 via Cofimvaba to Umtata, along N2 via Qumbu and Mount Frere, bypassing Kokstad, along R56 via Umzimkulu and Pietermaritzburg, along N3 to authorized Durban Rank and return.
- 7.1.1.3 Queenstown (Origin), Johannesburg Other (Johannesburg South) (Destination) ecbrcchd135(3100HT12059J10046148)From authorized Queenstown Rank, along N6 via Aliwal North to Bloemfontein, along R30 via Theunissen and Orkney to Klerksdorp, along N12 via Potchefstroom to authorized Johannesburg Rank and return.
- 7.1.1.3 Queenstown (Origin), Umtata (Destination) ecbrcchd136(3100HT3100LI10046149)From authorized Queenstown Rank, along N6, along R61, join Tsomo Raod via Nqamakwe to Ndabakazi junction, join N2, join Tsomo Raod via Nqamakwe to Ndabakazi junction, join N2 via Butterworth to authorized Umtata Rank and return.

1) AOECCHLB14982 2) NDOLOTYI ARRIE MEMA 7 5208235598087	3) C 19 MADAKENI, WHITTLESEA, WHITTLESEA, 5360 WHITTLESEA UNCEDO SERVICE TAXI ASSOCIATION
<ul><li>4) not available New OL</li><li>6)</li></ul>	5) 1 x 21 (Seating) Gazette Number: QTN3 (30 Aug 2018)

7.1.) Proposed List of Routes

7.1.1.) Minibus taxi-type service

- 7.1.1.1. Whittlesea/Sada (Origin), Umtata (Destination) ecbrcchd224(3100MO3100LI10046247)From authorized Whittlesea Rank, along R67, join R345 to Cathcart, join R351, along R61, join Tsomo Raod via Nqamakwe to Ndabakazi junction, join N2, join Tsomo Raod via Nqamakwe to Ndabakazi junction, join N2 via Butterworth to authorized Umtata Rank and return.
- 7.1.1.2. Whittlesea/Sada (Origin), Umtata (Destination) ecbrcchd225(3100MO3100LI10046248)From authorized Whittlesea Rank, along R67, join R345 to Cathcart, along R351, join R61 via Engcobo to authorized Umtata Rank and return.
- 7.1.1.3. Whittlesea (Hewu) (Origin), Durban Taxi Rank (Destination) ecbrccd501(3001DS20018410201386)From Whittlesea Taxi Rank join R66 via Queenstown, join R392 via Dordrecht, Maclear, Tsolo, join N2, join R61 via Cofimvaba, Engcobo, Umtata, Tsomo, Ngqamakwe, Ndabakazi, join N2 via Butterworth, Idutywa, Tsolo, Qumbu, Mount Frere, Mount Ayliff, Kokstad, join R56 via UMzimkhulu, Harding, Port Shepstone, Umzinto, Ixopo, Amanzimtoti, Isipingo, Umlazi, via Richmond, Pietermaritzburg to Durban and return either way on the same routes.
- 7.1.1.4. Whittlesea (Hewu) (Origin), MESSINA TAXI RANK (Destination) ecbrccd502(3001DS5001CQ10201387)From Whittlesea Taxi Rank join R67 via Queenstown, join N6 via Jamestown, Aliwal North, Rouxville, Smithfield, Reddersburg, Bloemfontein, join N1 via Ventersburg, Kroonstad or join R26 via Zastron, Wepener, join R702 via Dewetsdorp, or via Branford, Theunissen, join R30 via Virginia, Welkom, Odendaalsrus, Bothaville, Orkney, Stilfontein, Klerksdorp, Ventersdorp, Rustenburg or via Potchefstroom, Sasolburg, Sebokeng, Vandebylpark, Lichtenburg, Swartruggens, or take R26 via Hobhouse, Ladybrand, Ficksburg, Fouriesburg, Bethlehem, Harrismith, Vrede, Standerton, Ermelo, take N17 via Batplas, Barberton, Bethal, Secunda, join R35 via Middelburg, Nelspruit, or join R26 via Hobhouse, Tweespruit, join R707

via Senekal, Petrustein, Helbron, Vereeniging, Meyerton, Alberton, Germiston, Boksburg, Benoni, Brakpan, Springs, Kempton Park, Tembisa, Sandton, Randburg, Krugersdorp, Roodepoort, Randfontein, Johannesburg, Soweto, Westonaria, Carletonville, Rustenburg, Marikana, Britz, Garankuwa, Mabopane, Themba, Wambath, Modimolle, Polokwane to Musina and return either way on the same route.

- 7.1.1.5. Whittlesea (Uncedo) (Origin), Queenstown Taxi Rank (Destination) ecbrccd511(30012K3100MO00138503)From authorized Whittlesea rank joining R61 to authorized Queenstown rank off-loading and loading passengers on designated taxi stops enroute to the destination and return the same route backwards WITHOUT Loading enroute.
- 7.1.1.6. Whittlesea (Uncedo) (Origin), King Williams Town (Destination) ecbrccd512(3001DU31009P10138505)From authorized Whittlesea rank, along R67 join R345 towards Carthcart turn right and join N6 towards Stutterheim turn right and join R346 to authorized King William's Town rank ONLY off-loading passengers on demarcated taxi stops WITHOUT loading enroute to the destination and return the same route backwards
- 7.1.1.7. Whittlesea/Sada (Origin), PARK CITY MAIN TAXI RANK (Johannesburg) (Destination) ecbrcch510(3100MO1000Z710138491)From authorized whittlesea rank along R67 join R61 towards Queenstown and join N6 towards James town, Alwal North, Rouxville,Smithfield, Reddersburg, bypass Bloemfontein join N1 towards Kroonstad to authorized rank in Johannesburg ONL off-loading WITHOUT loadind enroute and return the same rooute backwards
- 7.1.1.8. Whittlesea/Sada (Origin), Whittlesea/Sada (Destination) ecbrcchd215(3100MO3100MO00046238)From authorized Whittlesea Rank, along R67 to Sada and Ekuphumleni and return.
- 7.1.1.9. Whittlesea/Sada (Origin), George (Destination) ecbrcchd221(3100MO41006410046245)From authorized Whittlesea Rank, along R67 via Fort Beaufort, join N2 via Grahamstown, Port Elizabeth and Knysna to authorized George Rank and return.
- 7.1.1.1 Whittlesea/Sada (Origin), Cape Town CBD (City of Cape Town) (Destination) ecbrcchd223(3100MO4209SS10046246)From authorized Whittlesea Rank, along R67, join R61 via Cradock, join N9, along N9 via Graaff Reinet and Uniondale, join N12 towards George, join N2 towards Mosselbay, Somerset West to authorized Cape Town Rank ONLY off-loading on demarcated taxi stops WITHOUT loading and return the same route backwards.
- 7.1.1.1 Whittlesea/Sada (Origin), Grahamstown (Destination) ecbrcchd220(3100MO31006E10046243)From authorized Whittlesea Rank, along R67 via Fort Beaufort, join N2 to authorized Grahamstown Rank and return.
- 7.1.1.1 Whittlesea/Sada (Origin), George (Destination) ecbrcchd222(3100MO41006410046244)From authorized Whittlesea Rank, along R67, join R61 via Cradock, join N9, along N9 via Graaff Reinet and Uniondale, join N12, along N12 to authorized George Rank and return.
- 7.1.1.1 Whittlesea/Sada (Origin), East London (Destination) ecbrcchd218(3100MO31004U10046241)From authorized Whittlesea Rank, along R67, join R345 to Cathcart, along N6, join Northeast Expressway to authorized East London Rank and return.
- 7.1.1.1 Whittlesea/Sada (Origin), Fort Beaufort (Destination) ecbrcchd219(3100MO31005Q10046242)From authorized Whittlesea Rank, along R67 to authorized Fort Beaufort Rank and return.
- 7.1.1.1 Whittlesea/Sada (Origin), Lady Frere (Destination) ecbrcchd216(3100MO3100BC10046239)From authorized Whittlesea Rank, along R67, join R61 to Queenstown, along R396 to authorized Lady Frere Rank and return.
- 7.1.1.1 Whittlesea/Sada (Origin), Butterworth (Destination) ecbrcchd217(3100MO31002F10046240)From authorized Whittlesea Rank, along R67, join R345 to Cathcart, along R351, join R61 via Tsomo and Nqamakwe, join N2 to authorized Butterworth Rank and return.
- 7.1.1.1 Whittlesea (Hewu) (Origin), Cape Town Taxi Rank(Cape Town) (Destination) ecbrccd503(3001DS4000WB10201388)From Whittlesea Taxi Rank via Queenstown join R61 via Tarkastad, Cradock, join N9 via Graaff-Reinet, Aberdeen, turn right and join R61 via Beaufort West, join N1 via Laingsburg, Worcester, Wellington, Paarl, Durbanville, Milnerton, Kraaifontein, Kuilsriver, Stellenbosch, or via Fort Beaufort, Grahamstown join N2 via Port Elizabeth, Humansdorp, Plettenbergbay, Knysna, Wilderness, George, Mosselbay, Riversdale, Heidelberg, Swellendam, join R318 via Montagu, Robertson, Ashton, Villersdorp, Caledon, join N2 via Cansbaai, Hermanus, Grabouw, Somerset West, Strand, Ceres, Wellington, Boland Areas, Khayelitsha, Nyanga, Phillipi, Langa or join R397 via Molteno, Burgersdorp, Bethuli, join N1 via Richmond, Middleburg join N10 via Hannover, join N1 via Richmond, De Aar, Beaufort West to Cape Town and return either way on the same route.

1) AOECCHLB1498	3 2) SIDIMA SONDARA 6703215658082	3) 27 MARKET ST	REET, INDWE,	INDWE, 5445	INDWE
2		TAXI ASSOCIA	TION		
<ol><li>not available</li></ol>	New OL	5) 1 x 15 (Seating)	)		
6)		Gazette Number:	OTN3 (30 Aua	2018)	

Culotto Humbon Q 1110 (00 / tug 20 10)

۰,

7.1.) Proposed List of Routes

7.1.1.) Minibus taxi-type service

- 7.1.1.1. Indwe Taxi Rank (Origin), Cape Town Taxi Rank(Cape Town) (Destination) ecbrcchd0046(30013C4000WB10201398)From Indwe Taxi Rank join R56 towards Dordrecht, Molteno, Steynsburg, Middleburg, join N10 via Hannover, join N1 via Richmond, Three Sisters, Beaufort West, Laingsburg, Worcester, Paarl or join N9 via Graaff-Reinet, Arbedeen or join R392 via Queenstown or join R61 via Tarkastad, Cradock or join R67 via Whittlesea, Fortbeaufort, Grahamstown, join N2 towards Port Elizabeth, Humansdorp, Plettenberg bay, Knysna, Wilderness, George, Mosselbay, Riversdale, Heidelberg, Swellendam, join R318 via Montagu, Robertson, Ashton, Villersdorp, Caledon, Cansbaai, Harmanus, Grabouw, Somerset West, Strand, Ceres, Boland Areas, Khayelitsha, Nyanga, Phillipi, Langa, Mfuleni, Mitchelsplain or join R56 via De Aar, Britstown, Prieska, Upington or join N7 via Malmasberry, Houtbay, Simonstown or join N9 via Willowmore, Uniondale or join N12 via Oudtshoorn, Ladysmith to Cape Town Taxi Rank and return either way on the same route.
- 7.1.1.2. Indwe Taxi Rank (Origin), MESSINA TAXI RANK (Destination) ecbrcchd0047(30013C5001CQ10201400)From Indwe Taxi Rank join R56 via Dordrecht join N6 via Jamestown, Aliwal North, Rouxville, Smithfield, Redersburg, Bloemfontein join N1 via Ventersburg, Kroonstad, Johannesburg or join R56 via Elliot, Barkley East, turn right via Sterkspruit, Zastron, Wepener, Lady Brand, Dewetsdorp, Hobhouse, Tweespruit, Senekal, Petrustein, Helbron, Sasolburg, Vereeniging, Germiston, Meyerton, Alberton, Boksburg, Benoni, Brakpan, Springs, Kempton Park, Tembisa, Sandton, Randburg, Krugersdorp, Roodepoort, Randfontein, Soweto, Westonaria, Carletonville, Rustenburg, Marikana, Brits, Garankuwa, Mabopane, Themba, Modimolle or join R30 via Virginia, Welkom, Odendaalsrus, Bothaville, Orkney, Stilfontein, Klerksdorp, Potchefstroom, Sebokeng, Vanderbeilpark, Lichtenburg, Parys, Foschville, Evaton, Nigel, Springs or join R26 via Lady brand, Ficksburg, Fouriesburg, Bethlehem, Harrismith, Vrede, Standerton, Ermelo join N17 via Bethel, Secunda join R35 via Middleburg join N4 towards via Komatipoort to Musina and return either way on the same route.
- 7.1.1.3. Indwe Taxi Rank (Origin), Durban Taxi Rank (Destination) ecbrcchd0048(30013C20018410201403)From Indwe Taxi Rank join R56 via Elliot, Ugie, Maclear, Mount Fletcher, Matatiele, Kokstad or towards Tsolo join N2 via Engcobo, Umtata, Qumbu, Mount Ayliff or towards UMzimkhulu, Harding, Port Shepstone, Richmond, Pietmaritzburg, join N3 to Durban Taxi Rank and return either way on the same route.
- 7.1.1.4. Indwe Taxi Rank (Origin), Indwe (Indwe) (Destination) ecbrcchd0049(30013C3202NR00201407)From Indwe Taxi Rank via Vukani Village, Guba Farms, Guba Hoek, Platkop, Machibeni, Mhlanga, Mgwalana, Lupapasi, Mceula, Hala No. 1 Hala No. 2, Ida Farms, and all surrounding farms and return back to Indwe Taxi Rank either way.
- 7.1.1.5. Indwe (Origin), Dordrecht (Destination) ecbrcchd038(31008I31004H00046016)From Indwe Rank, along R56, dropping off and picking up passengers at Farms, continue along R56 to Dordrecht Rank and return.
- 7.1.1.6. Indwe (Origin), Lady Frere (Destination) ecbrcchd039(31008I3100BC00046017)From Indwe Rank, along R56, dropping off and picking up passengers at Villages, join R396 to Villages, continue along R396 to Lady Frere Rank and return.
- 7.1.1.7. Indwe (Origin), Elliot (Destination) ecbrcchd040(31008I31005410046018)From Indwe Rank, along R56, dropping off and picking up passengers at Ida, continue along R56 to Elliot Rank and return.
- 7.1.1.8. Indwe (Origin), Cala (Destination) ecbrcchd041(31008I31002G10046019)From Indwe Rank, along R56, dropping off and picking up passengers at Villages, join R396 to Villages, continue along R396 to Cala Rank and return.
- 7.1.1.9. Indwe (Origin), Queenstown (Destination) ecbrcchd042(31008l3100HT10046020)From Indwe Rank, along R56, join R392, join R396 to authorized Queenstown Rank and return.
- 7.1.1.1 Indwe (Origin), Cape Town CBD (City of Cape Town) (Destination) ecbrcchd043(31008l4209SS10046021)From authorized indwe Rank, along R56 via Molteno to Middelburg, along R398 to N1, along N1 via Beaufort West and Laingsburg to authorized Cape Town Rank and return.
- 7.1.1.1 Indwe (Origin), Johannesburg Other (Johannesburg South) (Destination) ecbrcchd044(31008I12059J10046022)From authorized Indwe Rank, along R56, join N6 via Aliwal North and Smithfield, join the N1 and bypass Bloemfontein, along N1 via Kroonstad to authorized Johannesburg Rank and return.
- 7.1.1.1 Indwe (Origin), Durban Metro (Destination) ecbrcchd045(31008l21004R10046023)From authorized Indwe Rank, along R56 via Elliot, along R396 via Maclear and Tsolo, join N2 via Port Shepstone to authorized Durban Rank and return.

This gazette is also available free online at www.gpwonline.co.za

## WARNING!!!

## To all suppliers and potential suppliers of goods to the Government Printing Works

The Government Printing Works would like to warn members of the public against an organised syndicate(s) scamming unsuspecting members of the public and claiming to act on behalf of the Government Printing Works.

One of the ways in which the syndicate operates is by requesting quotations for various goods and services on a quotation form with the logo of the Government Printing Works. Once the official order is placed the syndicate requesting upfront payment before delivery will take place. Once the upfront payment is done the syndicate do not deliver the goods and service provider then expect payment from Government Printing Works.

Government Printing Works condemns such illegal activities and encourages service providers to confirm the legitimacy of purchase orders with GPW SCM, prior to processing and delivery of goods.

To confirm the legitimacy of purchase orders, please contact:

Renny Chetty (012) 748-6375 (Renny.Chetty@gpw.gov.za),

Anna-Marie du Toit (012) 748-6292 (Anna-Marie.DuToit@gpw.gov.za) and

Siraj Rizvi (012) 748-6380 (Siraj.Rizvi@gpw.gov.za)

Printed by and obtainable from the Government Printer, Bosman Street, Private Bag X85, Pretoria, 0001 Contact Centre Tel: 012-748 6200. eMail: info.egazette@gpw.gov.za Publications: Tel: (012) 748 6053, 748 6061, 748 6065